Front Range Mobility Group	Central 70 Project Draft Project Management Plan			
Document Owner:		Revision – 0		
Approved by:		Revision Date:	Review by:	
Approved by:		Release Date: TBD		

O&M Team Roles and Responsibilities during the Operating Period						
Title of Key Personnel or other Positions	Responsibility	Reports to [Additional Coordination Inside of the FRMG Organization with]				
Maintenance Superintendent/ Monitoring Technician	 Ensuring that all O&M Work as identified in the OMP satisfy the approved plans, specifications, and applicable codes Reviewing, maintaining, and updating the O&M Work Schedule identified in the OMP and ensuring milestone and Completion dates are met Hiring and managing both staff and hourly employees to meet the O&M Work Performance Requirements identified in the OMP Preparing and Implementing a Health and Safety Plan (HASP) The successful execution of all operations by ensuring that safety measures meet or exceed the parameters set out by corporate safety manual Ensuring that all O&M Work as identified in the MMP satisfy the approved plans, specifications and applicable codes Reviewing, maintaining and updating the O&M Work Schedule identified in the MMP, and ensuring milestone 	O&M Manager				
	 and Completion dates are met Hiring and managing both staff and hourly employees to meet the O&M Work Performance Requirements identified in the MMP Overseeing the care and maintenance of heavy equipment and light-duty vehicles on the Project Assignment of Work Orders based on Identification and Categorization of Defects Full Responsibilities of the Monitoring Technician 					
Courtesy Patrol Operators	Continuously patrolling within the Project during peak and non-peak traffic hours and weekends Providing towing and motorist assistance services Providing towing services for the Tolled Express Lane(s) and General Purpose Lane(s) Providing on-call severe weather emergency or planned Special Event towing services Quickly locating, assisting, and/or removing any disabled vehicles on-site as soon as possible	Health and Safety / Operations Superintendent				
Winter Operators	Operations of Winter Maintenance Fleet	Maintenance Superintendent				
Maintenance	Maintenance of Elements	Maintenance				
Technicians	Inspection, Identification, and Categorization of Defects	Superintendent				
Dispatchers/CCMS Staff	 Operations and Monitoring of CCMS Dispatch of FRMG's Courtesy Patrol Vehicles Logging MMIS data from Maintenance Technicians 	Health and Safety / Operations Superintendent				

Front Range Mobility Group	Central 70 Project Draft Project Management Plan			
Document Owner:		Revision – 0		
Approved by:		Revision Date:	Review by:	
Approved by:		Release Date: TBD		

1.1.f. Design Management

FRMG's design management approach is focused on two primary objectives: 1) Development of a fully integrated design for the Project, and 2) Delivery of high-quality Release For Construction Documents and related design products. To accomplish this, the design process is considered in the four distinct elements discussed below: Design Management Team, Design Integration, Construction Documents, and Quality Process Controls as further described below.

Design Management Team

The Design Manager is responsible for the direction, delivery, and quality of the overall design process. In this role, the Design Manager maintains a close working relationship with the Design-Build Manager, the Design-Build Coordinator, and the Construction Manager, all of whom will be co-located in FRMG's Project office. Issues such as construction schedule, permitting status, community activities, environmental commitments, and ongoing field work will be discussed and tracked in regular weekly meetings. This is enhanced through routine communications that naturally occur with colocation.

The Design Management Team consists of the Design Manager, the Deputy Design Manager for Production (DDMP), and the Deputy Design Manager for Operations (DDMO). The Design Process Control Manager (DPCM) is an adjunct member of the team, while reporting directly to the Project Quality Manager (PQM). The entire Design Team works collaboratively to plan, manage, and perform the design work through necessary divisions of responsibility. The Design Manager leads the Design Team and provides direction aligned with the near-term needs and long-term plans of the Design-Build Manager and team. This includes delivery schedules, design resources, quality processes, and supporting services. Of particular note is the assignment of senior staff to the design process control team shown as the Discipline Process Experts on the Design Team Organization chart (Section 1.1.b, Figure B-1) who are responsible for performing design checks and integration of subconsultants into the overall Design Team.

The Deputy Design Manager for Operations is responsible for contract management and other supporting services necessary for successful control of the design program. This includes working with the Lead Contractor on the administration of the design contract, including administering invoices and management of design subconsultant contracts.

The Deputy Design Manager for Production is responsible for managing the design staff in the development of design products leading to RFC documents. The DDMP leads Design Teams aligned with the Construction Contractor's organization. The DDMP interfaces with the DPCM to coordinate when design packages are ready for process control review. The DDPM will be part of design review meetings with the Department, including Comment Resolution.

Area Design Managers (ADM) who report directly to the DDMP are responsible for the development of multidiscipline designs that support planned construction activities in both scope and schedule. The ADMs also participate in design review meetings with the Department and Task Force Meetings. The DDMP also works with a team of Design Discipline Leads (DDL), who are responsible for setting standards for the design, providing oversight, and ensuring the consistent application of design inputs across all area design teams.

Front Range Mobility Group	Central 70 Project Draft Project Management Plan		
Document Owner:		Revision – 0	
Approved by:		Revision Date:	Review by:
Approved by:		Release Date: TBD	

Throughout the design process, the DDMP is the primary interface with staff from the Construction Contractor; the Department; and stakeholders who participate in Task Force Meetings, design review meetings, and other Project-wide activities. This role is critical for integrating the wide range of Project issues, commitments, and concerns identified through these joint activities. The DDMP is responsible for implementing actions to incorporate appropriate features in the design products.

The Design Process Control Manager is responsible for the quality of the processes, procedures, and products of the design program. The DPCM reports directly to the PQM, to remain independent of design management and production. The DPCM coordinates with the Design Management Team regarding implementation of the Stage 1 Quality Management Plan for the design program. Design Process Experts (DPEs) will be assigned by the DPCM to support the design process controls. The DPEs will conduct design product reviews and provide audits for compliance with quality processes and procedures.

Design and Construction Integration

Design Team Management and much of the design production team as well as staff of the Department will be collocated with the Construction Contractor's team for continuous and immediate face-to-face communications among all Project team members. Operating in this proximity provides an ideal situation for over-the-shoulder reviews to routinely identify issues, assess possible approaches, and select effective solutions quickly. The results are then seamlessly integrated into the design process and reflected in fully coordinated design packages.

More formally, Task Force Meetings, Design Progress Review Meetings, and other Project activities will provide opportunities to collectively address individual and overlapping Project issues. These will include constructability, operations and maintenance, environmental compliance, right-of-way requirements, community concerns, third-party issues, and other items that affect design activities and the development of integrated design products.

The DDMP is responsible for capturing issues raised at Project meetings and tracking their integration into the design process. The DDMP will communicate freely throughout FRMG's organization to ensure that the issues are clearly defined, and it will provide specific direction to the Area Design Managers and Design Discipline Leads for action within the Design Teams.

The ADMs, DDLs, and other Design Team members will attend the Project meetings to interact directly with stakeholders and fully understand the issues raised, along with proposed solutions. They will take this knowledge to the design production staff for action.

Design Progress Review Meetings will be held and documented as described in Schedule 8. These meetings are planned to coincide with the 90% level of design development.

Design and O&M interface

Due to the vertical integration of the FRMG team, the involvement of the operations and maintenance perspective has occurred from the beginning of the design process. The inclusion of the responsibility for O&M activities within the Project Agreement necessitates upfront consideration of entire life cycle costs. All the design concepts presented in this Proposal,

Front Range Mobility Group	Central 70 Project Draft Project Management Plan			
Document Owner:		Revision – 0		
Approved by:		Revision Date:	Review by:	
Approved by:		Release Date: TBD		

including the very important pavement and Cover elements, have seen an exceptional level of interface with, and input from, our O&M experts.

Going forward, any adjustments to the original design concepts will require an O&M sign-off to assure that those life cycle considerations remain at the forefront. The O&M team, including the O&M Manager and other assigned resources, will be regular and active participants in the Task Force Meetings.

Interface Meetings

The formal interface meetings expected with the Department during the design process are summarized below in Table 2. An agenda will be prepared, and each meeting will discuss the status of the design and coordinate the design development between design disciplines. The meetings also will cover constructability issues and identify any outstanding issues to be addressed. Meeting minutes will be developed and submitted to the Department for Acceptance no more than four Working Days after each meeting. In addition to the more formal meetings, participation of Department staff at the Project office will facilitate further collaboration and overthe-shoulder reviews. The details of the proposed Weekly Task Force Meetings are described in Section 1.1.i, Table 5.

Table 2. Interface Meetings.

Interface Meetings	Frequency	Attendees	Topics for Discussion	Meeting Deliverables and Due Dates
Task Force Meetings	Weekly	The Department Construction Personnel Quality Management O&M Personnel Environmental Personnel Design Team Personnel Stakeholders and other affected agencies	Status of the design Coordination between design disciplines Constructability issues Project-wide issues Identify any questions associated with design requirements Schedule	Meeting Agenda Meeting Minutes submitted to the Department for Acceptance Final Minutes submitted to the Department monthly
Design Progress Review Meetings	At the 90% design level	Department Personnel Design Team Personnel Construction Personnel Key Stakeholders	Review of the design documents for compliance with Project Agreement requirements Integration of project issues into the design Comments regarding the presentation of details, specifications, etc.	Meeting minutes submitted to the Department for Acceptance
Final (100% Level) Review Meeting	At the 100% Level	Department Personnel Design Team Personnel Construction Personnel Key Stakeholders		
Ad Hoc Meetings	As needed	Issue-Specific Personnel Department Personnel Design Team Personnel Construction Personnel	Address the issue at hand Assess options Identify solutions	

Front Range Mobility Group	Central 70 Project Draft Project Management Plan			
Document Owner:		Revision – 0		
Approved by:		Revision Date:	Review by:	
Approved by:		Release Date: TBD		

In addition to the established meetings and document submission, we understand that the Department will perform design verification reviews on the products of design; therefore, the documents for the Design Progress Review Meeting and Final (100% Level) Review Meeting will be submitted a minimum of five working days in advance.

Release for Construction Documents

Ultimately, the benefits of effective design management, integration of Project issues, and control of design processes and procedures are reflected in the development of the Release-for-Construction Documents and supporting design products that will be used to construct the Project. The development of fully integrated designs and high-quality plan sets is a critical step towards the construction of Project improvements that meet all Project Agreement requirements and exceed the Department's expectations for the Project, as well as its interactions with the community. The design products are those defined in the Project Agreement and its Schedules, particularly Schedule 10, and any others found to be necessary to address Project issues. The Deliverable Requirements Tracking List (DRTL) contains the design submittals identified at the outset of the Project. It is aligned with the Baseline Schedule, and both will be updated monthly to reflect actual conditions during the Construction Period.

The DDMP directs the Area Design Managers for overall management of the design staff and for production activities. The ADMs are responsible for management of the design staff assigned to their area teams. This includes staff for all disciplines, including those of subconsultants, most of whom work together in FRMG's Project office. It also includes design staff who may be working in other locations. Regardless of employer or location, the ADMs manage all staff on their team equally and consistently in accordance with procedures in the Stage 1 QMP.

The ADMs are assigned to Project Areas that align with the Construction Contractor's construction program. They are responsible for understanding the Design-Builder's delivery plan and the need for design products to match the construction schedule. The ADMs direct their design teams in the development of multidiscipline design products that are fully coordinated between design disciplines within their Area and that address Project issues advanced by the Task Forces and other Project team members. This requires continual collaboration within their Area Design Team to address issues by each discipline while incorporating necessary features and avoiding conflicts with other discipline designs. It also requires coordination with other ADMs to ensure that issues are addressed in similar ways throughout the Project.

The ADMs coordinate with the DPCM to plan for quality reviews of design products at each stage of design development, including RFC Documents. This includes products from the Construction Contractor and O&M Team, such as materials testing plans and operating plans. Upon acceptance of RFC Documents by the Department, the ADMs participate in their formal submittal and issuance. The ADMs' responsibility continues with services during construction, such as shop drawing reviews, and with necessary revisions to RFC Documents after their release to the field.

The DDMP works with the DDLs for consistent application of discipline-specific design requirements across the entire Project. The DDLs are responsible for working with the DPEs to implement procedures for checking and reviews, and for issuing RFC Documents. The DDLs may be part of an area Design Team but will work across all Design Teams to ensure

Front Range Mobility Group	Central 70 Project Draft Project Management Plan			
Document Owner:		Revision – 0		
Approved by:		Revision Date:	Review by:	
Approved by:		Release Date: TBD		

consistency in processes and products across the Project, including design work by Subconsultants. The DDLs coordinate product reviews by the DPEs and will assist in responses to discipline-specific comments. DDLs participate in interdisciplinary reviews to facilitate integration of design components across all disciplines to avoid gaps, overlaps, conflicts, and inconsistencies with plan sets.

DDLs attend Task Force Meetings, design progress meetings, and other Project meetings to be fully informed on all Project issues and to propose potential solutions. Directions provided through these meetings will be taken to the design teams for implementation. DDLs will continue to assist beyond issuance of RFC Documents to respond to requests for information from the field, review shop drawings, and address requests for design revisions to RFC Documents after issuance.

Design products are aligned with the geographic Areas of the Project and are included in the Baseline Schedule and the DRTL. Submittals are planned to respect Department and third-party review times, and to conform with concurrent review limitations in the Project Agreement. With this approach, design will proceed in Area segments simultaneously. To optimize the schedule, early design packages are based on the need for construction activities to meet essential requirements, such as limited work windows near Swansea School.

Design submittals for each segment will be packaged consistently and submitted in compliance with submittal limitations for review by specialty experts. Prior to submittal for Department review, each design package will undergo reviews in accordance with the Stage 1 QMP. The reviews include discipline quality, constructability, maintainability, interdisciplinary, environmental, O&M, and ROW. Deficiencies found in these reviews will be corrected before submitting to the Department and will be recorded to incorporate best practices in future submittals.

Lront Dondo	Central 70 Project Draft Project Management Plan		
Mobility Group	Draft F	roject Management i	rian
Document Owner:		Revision – 0	
Approved by:		Revision Date:	Review by:
Approved by:		Release Date: TBD	

Quality Management Process

The Stage 1 QMP includes the quality management procedures and plans for design FRMG will use to manage and deliver the Project and incorporate industry best practices, and to comply with the ISO 9001:2015 Standard. The approach on quality is a continuous, frequent, and open communication between the Department, other stakeholders, and their Project team counterparts at all levels of the Project. FRMG's Executive Management will ensure that the Project Quality Policy is implemented at all levels of the organization.

During Stage 1, Design Work Plans are based on the allocation of resources to produce design products with identified requirements for process control, IQC, and design reviews. Design Quality Procedures identified in the Stage 1 QMP provide the guide for developing those Design Work Plans. The Design Work Plan elements consider design inputs, production methods, design outputs, schedule, and quality. They are implemented at the lowest reasonable level.

Monthly, the PQM will review the status and acceptability of the Work performed. As part of the Project Monthly Report, the PQM will issue a letter certifying Work completed in compliance with the Project Agreement. In addition, the PQM will identify outstanding Work identified as not meeting the requirements of the Project Agreement.

The design quality aspects of the Stage 1 QMP are implemented and managed by the Design Process Control Manager, who reports directly to FRMG Executive Management through the PQM and coordinates closely with the IDQM.

Quality Process Controls

The Design Process Control Manager will manage the design quality program as required by the Stage 1 Quality Management Plan. During Stage 1, Design Work Plans and Design Quality Procedures identified in the QMP provide the guide for developing those Work plans. The Design Work Plans are implemented at the lowest possible level. The Stage 1 QMP is fully described in Appendix D: Draft Stage 1 Quality Management Plan of FRMG's overall Proposal. Key elements of the Stage 1 QMP include the separation of the design and quality process, timing of design checking, process control reviews, and design package submittal process and approvals. The DPCM participates in Design Management Team activities to stay abreast of the status and direction of the design program, while reporting directly to the PQM to maintain independence from design decisions and production activities. As described above, the DPCM is part of the Lead Engineer's management team but has no role in the scheduling of design work, performance of design activities, or production of design products.

The DPCM manages a team of independent design Discipline Process Experts aligned with the technical requirements of the Project. The DPEs work together to verify that the design inputs library captures the design requirements of the Project Agreement — including references to industry standards, regulations, and specifications — and that these are applied consistently in all designs. The DPEs provide training for the design staff, including all Subconsultants, regarding application of design inputs and output requirements, Project Control processes, and procedures, along with expectations for delivery of quality products. During design, the DPEs conduct quality reviews of design products at the 30%, 90%, 100%, and RFC design levels, details of which may be found in the Design Process Control Plan in the appendix to the Stage 1

Front Range Mobility Group	Central 70 Project Draft Project Management Plan			
Document Owner:		Revision – 0		
Approved by:		Revision Date:	Review by:	
Approved by:		Release Date: TBD		

QMP. The DPEs also conduct periodic random audits of compliance with design processes and procedures.

The results of quality reviews are reviewed and certified by the DM before transmitting the design products for processing and submittal to the Department for formal review. The Design Process Control Manager has the authority to stop work on any nonconforming design and has the responsibility to implement remedial activities to remedy the situation.

Independent Quality Control Program

The Independent Quality Control Firm (IQCF) will perform IQC inspections during all phases of the Work from NTP 1 until Final Acceptance.

The IDQM will oversee the Lead Engineer's implementation of the Stage 1 QMP and will perform periodic audits of the Lead Engineer's quality activities. The audits will address the alignment with the design quality procedures and processes as well as compliance with Project Agreement requirements.

IQC inspections and tests will be performed by the IQCF under the direction of the IQCM.



Front Range Mobility Group	Central 70 Project Draft Project Management Plan			
Document Owner:		Revision – 0		
Approved by:		Revision Date:	Review by:	
Approved by:		Release Date: TBD		

1.1.g. Construction Management Process

Integration with Design Team

The construction management process begins with construction staff being integrated with the Design Team. This includes utilizing a collocated office, which allows over-the-shoulder reviews during Task Force Meetings and formalized constructability reviews for a more constructible design.

Independence of Process Control and Independent Quality Control Personnel

Figure 9 below, as well as the Section 1.1.d, Figure 6, Project Quality Organization Chart illustrate the separation of the Process Control and Independent Quality Control personnel, as well as the overall separation of the quality function from the execution portion of the Project. Both organizations report up through the Project Quality Manager, who reports to the Developer Executive Management, as well as the Department. However, FRMG's PC and IQC operations are separate. IQC personnel are not responsible for, nor do they perform, PC activities.

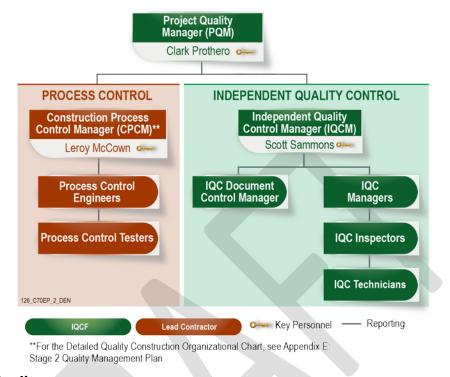
- PC Procedures are split from the IQC Procedures in the QMP. PC is responsible for the CQP-0200 PC Procedures.
- IQC is responsible for the CQP-300 IQC Procedures.

There is coordination and communication between the two groups, but each entity has its own responsibilities and commitments.

The IQC function is being delivered by the Independent Quality Control Firm (IQCF) of Raba Kistner Infrastructure. Inc and VIVID Engineering Group, Inc. These firms will perform IQC inspections during all phases of the Work from NTP1 until Final Acceptance. The IQCF also will maintain the primary Electronic Records Management System for receiving, storing, transmitting, and tracking all quality records. The PC group is focused on quality control aspects, while the IQC is the quality assurance role.

Front Range Mobility Group	Central 70 Project Draft Project Management Plan			
Document Owner:		Revision – 0		
Approved by:		Revision Date:	Review by:	
Approved by:		Release Date: TBD		

Figure 9. Independent of Quality Control, Process Control and IQC



PQM Role/Audits

Monthly, the PQM will review the status and acceptability of the Work performed. As part of the Project Monthly Report, the PQM will issue a letter certifying the Work was completed in compliance with the Project Agreement. In addition, the PQM will identify outstanding Work that has been identified as not meeting the requirements of the Project Agreement.

The PQM will audit the PC inspection and testing program, including inspection and test documentation for adequacy and conformance to the Stage 1 and Stage 2 QMP. On a random basis, the IQCM, CPCM, IDQM, and/or the DPCM or their designee will audit specific PC processes. These audits will consist of a review of PC documentation demonstrating control of the Work and an inspection by PQM to confirm that the PC processes, procedures, inspections, and tests are complete and adequate to support acceptance of the Work. These inspections may be conducted at specific Quality Hold Points in the Work or as designated by an auditor.

Management from the organization/Subcontractor of the audited activity, along with the DPCM, CPCM, IDQM, or IQCM, will review, determine, and schedule any appropriate corrective actions. Corrective actions will be documented on CQP-0130-2 Construction Audit Findings Report (AFR). The AFR will include identification of who is assigned responsibility for resolution of the audit finding, how the audit finding was or will be corrected, and what has been implemented to prevent further similar audit findings.

The audit team will assure that corrective action is identified for each audit finding and confirm that the corrective action is accomplished. Such confirmation may require a follow-up re-audit;

Front Range Mobility Group	Central 70 Project Draft Project Management Plan		
Document Owner:		Revision – 0	
Approved by:		Revision Date:	Review by:
Approved by:		Release Date: TBD	

written documentation of the corrective action from the audited organization and IQCM and/or IDQM; or other appropriate means.

Construction Work Plans – Quality Interface

During the construction phase, FRMG implements the Work Planning and PC Inspection Process to ensure the compatibility of design, construction, installation, public information, inspection, and testing procedures. The readiness review meetings held prior to the start of a specific critical work activity ensure that all personnel involved have the same understanding of the intent, design criteria, specifications, and other details that need to be followed. These are further detailed in the PC Inspection Process procedures in the QMP.

Construction Work Plans comprise a major tool in the Project's QMS. The Construction Quality Procedure (CQP) numbered CQP-0229, Work Planning, details the requirements for developing a Construction Work Plan. The four major elements that a good Work Plan addresses are safety, quality, schedule, and productivity. FRMG will prepare a Construction Work Plan to identify the inspection and activities to be performed by the PC Coordinator(s), the Construction Manager(s), and the Subcontractors during the performance of the Work. The Construction Work Plan includes identifying pertinent quality requirements including the inspection and testing requirements, which will include the following:

- Identification of the individuals or groups responsible for performing the inspection
- Item to be inspected
- Location of the inspection (on/off-site)
- Identification of characteristics and activities to be inspected
- A description of the method of inspection
- Process control criteria
- · Identification of required procedures, drawings, and specifications
- The frequencies of the required inspections
- Identify Quality Hold Points for PC and IQC inspection and testing
- IQC requirements
- Testing frequencies

Process Control

Throughout the Construction Period, CPCM and their staff will be monitoring and reviewing work as it happens. Inspections and tests of the Work will be accomplished under the direction of the CPCM. Construction PC staff will review the results of all inspections for conformance to the acceptance criteria and will be retained in Aconex. The CPCM notifies the IQCF of the completion and results (Pass/Fail) of PC testing, inspections, and when a Quality Hold Point is reached. The scheduling of IQC testing by PC is defined in CQP-0225, PC Notification for IQC Inspection, Sampling and Testing.

PC's testing will be performed by a testing firm(s) employed by the Lead Contractor that will work under the direction of the CPCM. Test frequencies will at a minimum be consistent with those specified in the CDOT Field Materials Manual and CDOT Standard Specifications for Road and Bridge Construction. Fluctuations in performance, Work complexity, and increased risk may increase minimum testing requirements.

Front Range Mobility Group	Central 70 Project Draft Project Management Plan		
Document Owner:		Revision – 0	
Approved by:		Revision Date:	Review by:
Approved by:		Release Date: TBD	

PC materials testing for Suppliers may be provided by the Suppliers themselves or by the testing firm(s) employed by the Lead Contractor, in compliance with the QMP, as determined on a case-by-case basis depending on the individual Suppliers' capabilities, schedule, and other relevant factors.

The CPCM will oversee the tracking and use of material control charts. Control charts will be developed for applicable products with significant quantities to justify the use of control charts to monitor and track the variation of materials over time. Examples of materials that may utilize control charts are asphalt mix properties, concrete compressive strength per mix design, aggregate base course gradations, and other considerations. Control charts and analytical data will be made available to the Department within 24 hours of request.

IQC Activities

Running parallel and separate to the PC inspection and testing of the work is the IQC Program.

IQC inspections and tests will be performed by the IQCF, under the direction of the IQCM, who is an employee of the IQCF and reports to the PQM and the Department. The IQCM will be responsible managing the IQC aspects of the Stage 2 QMP to verify and document conformance of the Work to the requirements of the Project Agreement, the RFC documents, and the referenced rules and regulations. Quality Control testing performed by the IQCF may be validated and/or verified by the Department Owner Verification Testing in accordance with the Department's Quality Assurance Program. The IQC inspection and test results will be collected electronically in real time, using tablets and laptop computers, within ELVIS, and they will be provided to the Department through Aconex and Quality Records Database as applicable. Procedures for IQC Inspections, Sampling and Testing are CQP-0300s IQC Procedures. For a full list of CQP-0300 procedures, refer to Stage 2 Appendices: Construction Quality Procedures. Some examples of IQC procedures are:

- CQP-0300 IQC Quantity Tracking for Test Frequencies
- CQP-0301 IQC Construction Quality Hold Points
- CQP-0302 IQC Deviation from RFC Plans and/or Specifications
- CQP-0304 IQC Punch List Procedure
- CQP-0310 IQC Daily Inspection Report Process
- CQP-0320 IQC Source Inspection

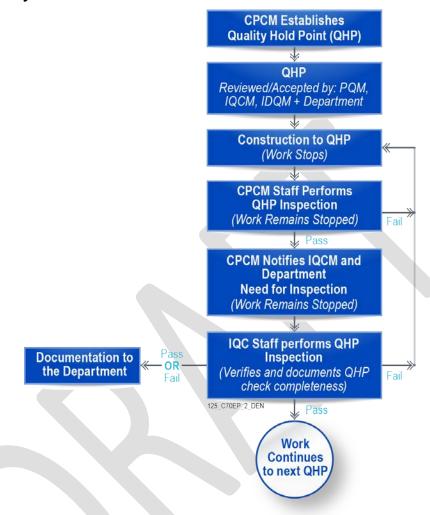
The auditor and the IQCM or IDQM will sign and date a report indicating satisfactory resolution and disposition of audit findings, and will send written notification to the PQM and the manager of the activity audited, along with all other parties who received the original audit report findings.

Quality Hold Points

Where mandatory inspection or test Quality Hold Points are required, the Area Construction Superintendents, Subcontractors, or Suppliers will not proceed without the specific consent of the CPCM after acceptance by the IQCF or their representative(s), as appropriate. The specific Quality Hold Points will be indicated in the Construction Work Plan and communicated during readiness review meetings. Acceptance or Rejection of specified Quality Hold Points by the IQCF will be recorded and documented to the Department. **Figure 10** below (Quality Hold Point Process) illustrates this steps in this process.

Front Range Mobility Group	Central 70 Project Draft Project Management Plan		
Document Owner:		Revision – 0	
Approved by:		Revision Date:	Review by:
Approved by:		Release Date: TBD	

Figure 10. Quality Hold Point Process.



Developer's Coordination Plan

The organizational charts presented in Sections 1.1.a-e of this PMP, depict the primary lines of communication that will be maintained throughout the Project, as well as the roles and responsibilities critical to keep the team focused on their tasks. These charts and corresponding position responsibilities form the basis of FRMG's coordination plan. FRMG understands that effective communication and coordination is accomplished when individuals understand who, when, and where to report job site issues. This coordination is important within the Developer's overall organization and to external stakeholders including, but not limited to, the Department, Governmental Authorities, third-party utilities, and the Railroads along the corridor.

As shown in the organization chart in Section 2.1.1.a, the Project Manager/CEO (Alvaro Muelas) is the primary interface between the Department and the Developer's organization. There is also a direct reporting line to the Department from the Project Quality Manager (Clark

Front Range Mobility Group	Central 70 Project Draft Project Management Plan		
Document Owner:		Revision – 0	
Approved by:		Revision Date:	Review by:
Approved by:		Release Date: TBD	

Prothero). Alvaro Muelas, with supporting documentation from his team, will be responsible for keeping the Department apprised of the overall status of the Project. Updates on activities related to external communications to and from project stakeholders will be reported up from the Project Communication Manager (Kathy Berumen). The Developer's Technical Director will report on status of safety, design, and construction, with upward reporting coming from the Design-Build Manager (Jan Bohn). All updates related to quality on the Project, both PC and IQC, will be reported directly to the Department from the Project Quality Manager.

FRMG will include several ways to ensure communication of upcoming work throughout the Project. This will be achieved with FRMG team communications such as weekly construction/scheduling meetings, daily schedules, pre-activity meetings, checklists, and Work item tracking, as well as other means; these are detailed further in supporting plans such as the Quality Management Plan and the Strategic Communications Plan. There are also interface meetings with the Department, such as Task Force Meetings, Monthly Project Status meetings, etc. Third parties such as the Railroads and utility companies will be invited to participate in meetings that will provide information pertinent to their facility. The proposed Project Task Force Meeting schedule is described in Section 1.1.I – Table 5. The complete Project meeting schedule will be finalized and coordinated the Department with the final submittal of the PMP.

Developer's Management Approach

FRMG's management team retains overall responsibility for the management of the development process. The key individuals include Alvaro Muelas as Project Manager/CEO and Jan Bohn as Design-Build Manager for the Work. The Project Quality Manager (PQM) is Clark Prothero. As stated above, Alvaro Muelas will have overall responsibility for the Project, and will serve as the Department's single point of contact on all matters. Jan is responsible for ensuring the execution of the Construction Work and will report to Alvaro as well as the Developer's Technical Director.

Under FRMG's approach, the Lead Contractor will perform the O&M Work During Construction, which will be led by the O&M Lead During Construction. The Design-Build Manager will be responsible for integration of all activities by Lead Contractor's Subcontractors.

Flatiron/Dragados/AECOM is a fully integrated joint venture which will be licensed and registered to operate in the State (the Lead Contractor). A Design-Build Executive Committee composed of company executives from each of the Lead Contractor firms will provide a level of oversight to the Lead Contractor that enforces the commitments of Lead Contractor under the terms of its agreement. The Lead Engineer (and joint venture of CH2M/AECOM) will support the Lead Contractor and will manage all aspects of the permanent design, including support during construction.

The Lead Operator (a joint venture of ACS/HOCHTIEF/AECOM) will be responsible for the O&M Work After Construction and until the end of Term. To achieve the Department's objectives, the O&M team will be composed of experienced personnel who possess expertise in managing contracts and providing routine maintenance, rehabilitation, traffic operations, and incident response. The Lead Operator will be led by the O&M Manager.

Front Range Mobility Group	Central 70 Project Draft Project Management Plan		
Document Owner:		Revision – 0	
Approved by:		Revision Date:	Review by:
Approved by:		Release Date: TBD	

Throughout the Term of the Project, the Lead Contractor and Lead Operator will subcontract portions of the Work and will manage these subcontracts to ensure that they comply with all requirements of the Project Agreement.

During all phases of the Project, communication from FRMG to the Department will be conducted through the Project Manager/CEO. All communications from the Developer Related Entities will be vetted through the Project Manager/CEO, or his designees, prior to submission to the Department.

Task forces composed of members of the Developer, Lead Operator, Lead Contractor, and Lead Engineer will provide input for the Project. During the design development, members of the construction and O&M teams will participate in design reviews to provide input and coordination of construction, O&M, and lifecycle requirements. Information and recommendations provided by the Lead Contractor and Lead Operator during design reviews will be tracked in design review comment sheets and incorporated into the design as appropriate.

Construction Management Structure

The construction management organization structure (depicted in Figure 5 in Section 1.1.c) is modeled from years of successful delivery of P3 and design-build projects. The structure is set up to clearly define hierarchy, assign accountability, eliminate conflicting interests, and maximize communication between all members of the team, inclusive of the Developer and the Independent Quality Control Firm.

Our structure is set up to emphasize that safety is a core value and that getting the public and our employees home every night is the top priority. To ensure independence, the Safety Manager reports directly to the Design-Build Executive Committee and not through the Design-Build Manager. Whether it be additional investment in training programs or holding employees accountable for not following procedure, this reporting structure provides the Safety Manager with direct access to all the resources and support necessary to modify and enhance the safety program in ways that best meet the needs of the employees.

The Design-Build Manager reports directly to the Developer's Technical Director and the Design Build Executive Committee and has direct coordination with the Environmental Manager and Project Communications Manager. He is supported by a team of six key members: the Design Manager, Construction Manager, Design-Build Coordinator, Senior Project Engineer, Deputy Design-Build Manager, and the O&M Lead During Construction. The Design-Build Coordinator specifically coordinate between the Lead Designer and Construction Manager, and reports directly to the Design-Build Manager. Some key components of this role are to ensure the design is being delivered per schedule, constructability reviews are being performed, and assistance is provided with any necessary coordination efforts external to the Design Team, such as permitting. The Design-Build Coordinator is supported by a team of discipline coordinators with specific expertise in each major work element to lead design refinements and constructability reviews as design packages are submitted for review. This position is the key conduit of communication between the Design Team and the Construction Team.

The Construction Manager oversees construction operations on the Project. It is important to point out that the Construction Manager has a direct coordination tie to the Construction

Front Range Mobility Group	Central 70 Project Draft Project Management Plan		
Document Owner:		Revision – 0	
Approved by:		Revision Date:	Review by:
Approved by:		Release Date: TBD	

Process Control Manager. This coordination keeps the Construction Manager current on all quality-related issues. Being informed and current on quality issues, in conjunction with oversight responsibilities for the construction operations, makes this key position the ideal member to advocate for quality on the Project.

The Project is divided into five Areas (Area 1 and Area 2-5) (Reference Figure 11 below); the Construction Manager is supported by one manager each for Area 1 and Area 2-5 (Area Managers). This structure assigns the Area Managers complete responsibility for a geographic area, while the Construction Manager facilitates the sharing of resources between Areas as necessary. Each Area Manager will have a second tier of management specific to each major discipline of work, e.g., Drainage Manager, Structures Manager, etc. Each of these managers is in turn supported by discipline-specific Superintendent(s) and Field Engineer(s). The discipline-specific Managers will focus solely on their scope of work, optimizing the execution, while the Area Managers will ensure coordination within the Area.

To ensure the success of the two Area Managers, further support is provided by the Maintenance of Traffic (MOT) Manager and the Equipment Manager. The MOT Manager and Area Managers engage in regular communication in advance of upcoming work such that the MOT Manager can coordinate up to the Project Communication Manager, the O&M Lead During Construction and others, ensuring Project stakeholders are aware of pending changes in traffic patterns. The Equipment Manager manages both the plant and equipment resources and, through the purchasing agent, the small tools and supplies inventory necessary to construct the Project.

Construction operations are supported by both the Deputy Design-Build Manager and the Senior Project Engineer. The Deputy Design Build Manager oversees the group of managers providing support to the construction team, but the Deputy Design-Build Manager is not specifically involved in self-performed production work. The includes overseeing the team responsible for items such as acquisition of additional Right-of-Way and/or easements; Utility Work Orders for third-party utility relocations; management of DBE goals; ITS/tolling coordination; internal business functions (accounts payable, payroll, etc.); and similar support functions. The Deputy Design-Build Manager is in a close coordination role with the Construction Manager to clear any "roadblocks" ahead of construction and to communicate the progress and status of these functions, as many are critical activities that need to be cleared for construction to commence. The Senior Project Engineer provides support to the construction operations by overseeing the management of the survey; project controls (schedule, cost controls, and document control); and any construction design needed for the project, such as temporary shoring, bridge falsework and form design.

The O&M Lead During Construction is responsible for day-to-day operations and maintenance during construction, and reports directly to the Design Build Manager. This reporting structure permits the O&M Lead During Construction to manage the O&M program independent of the construction operations. The O&M Manager communicates with the Construction Manager to coordinate shared resources such as traffic control and construction labor to support the O&M program during construction. The O&M Lead During Construction coordinates with the O&M Manager.

Identification of Advanced Work

Front Dange	Central 70 Project Draft Project Management Plan		
Document Owner:	Revision – 0		
Approved by:	Revision Date:	Review by:	
Approved by:	Release Date: TBD		

Project Agreement Schedule 9, Section 3.b provides the context within which FRMG may commence or perform a restricted activity prior to otherwise being permitted to do so pursuant to Section 3.a of Schedule 9. The procedure defines the process for FRMG to perform restricted activities on an at-risk basis, prior to completion of design, called the Early Release of Work. It also provides for the issuance of related Released for Construction documents. When the critical path of the Project schedule necessitates that such work begins early, these activities may occur following a risk assessment prior to finalization of the design documents or other authorizations.

FRMG anticipates that a variety of early-release work activities will be necessary to advance the schedule in the early months of Project delivery and *prior to* NTP1. The early release work activities are expected to include the following:

- Advancement of design work
- Photo logging, video recordings of facility, and inventories of existing conditions
- Control and topographic surveys
- Geotechnical investigations
- Utility potholing and surveys for location determination
- Drainage system investigations
- Demolition and site clearance
- Foundation packages to start construction of bridges or walls

It is anticipated that design activities for some Project elements will begin prior to the issuance of NTP 1. It is not expected that the Department's formal review or Acceptance will be required prior to NTP 1; however, FRMG will encourage over-the-shoulder reviews by the Department.

Summary of Major Project Phases, Delineation of Work Zones, and Design Packages

The I-70 East project's preferred alternative is the Partial Cover Lowered Alternative with Managed Lanes Option. The Central 70 Project implements the western segment of the I-70 East project. The 9.4-mile long project limits extend from just east of I-25 to just west of Chambers Road. A signature feature of the Project is the removal of the I-70 viaduct and reconstruction of I-70 in a lowered section between Brighton Blvd. and Colorado Boulevard. For approximately 1,000 feet, from Columbine Street to Clayton Street, the lowered freeway is enclosed and is covered with a park.

From west to east, the Project corridor differs in the nature and complexity of the proposed improvements. To better understand the elements unique to each segment of the Project corridor, as shown on **Figure 11** – FRMG Project Areas, FRMG has divided the Project into five areas. Descriptions of each area and its associated work elements are discussed below.

FRMG's design and construction packages for the Project will be organized it into five Areas. These areas are not identical to the Department's RFP Project Areas, but will closely follow them:

- Area 1 (I-25 to Colorado Blvd.) and Cover
- Area 2 (Colorado Blvd. to Sand Creek Bridge)
- Area 3 (Sand Creek Bridge to Havana Interchange)

Front Range Mobility Group	Central 70 Project Draft Project Management Plan		
Document Owner:		Revision – 0	
Approved by:		Revision Date:	Review by:
Approved by:		Release Date: TBD	

- Area 4 (Havana St. Interchange)
- Area 5 (Havana Interchange to Chambers Road)

Figure 11. FRMG Project Areas



Each Area's design and construction package will be broken down by disciplines: Drainage, Utilities, I-70 Mainline, Local Agency roadways, walls, structures, landscape, urban design, Cover MEP, etc.

These Area discipline packages might be broken up into sub-packages if required to meet the construction demands. Our Proposal Schedule includes design packages to meet the sequencing requirements, which will be refined in our final Baseline Schedule. Early activities will be prioritized to support approvals required for permitting, railroad work, utility relocations, and right-of-way acquisition.

The completion of design packages will be driven by the overall construction schedule. We will package components of Work that facilitate construction in a given area of the Project. A preliminary draft of the Deliverable Requirements Tracking List (DRTL) that includes details of all the design packages, along with other required submittals, is attached to this PMP as Attachment 1. The design packages detailed in the DRTL will be combined into Reviewable Deliverable packages based on the construction schedule priorities and FRMG discussions with the Department regarding their available resources. This process will take into consideration how best to schedule, prioritize, and coordinate the Reviewable Deliverables to allow for an efficient and orderly process, and to create packages that do not exceed the limits set forth in Section 8 of Schedule 9.

FRMG's design management team will attend the Weekly Schedule Update Meeting and provide input and updates that would impact the schedule both positive and/or negatively. Included in this process will be the discussion on how best to tailor the design Reviewable Deliverables such that the packages are sized to provide a steady stream of work to the construction team while complying with the Department's sequencing requirements.

Front Range Mobility Group	Central 70 Project Draft Project Management Plan		
Document Owner:		Revision – 0	
Approved by:		Revision Date:	Review by:
Approved by:		Release Date: TBD	

Work Zones are organized into three geographic MOT zones, made up of the five project Areas:

- Work Zone 1, comprising Area 1, starts at I-25 to east of Colorado Boulevard.
- Work Zone 2, comprising Area 2, begins east of Colorado Boulevard and ends at Sandy Creek Bridge.
- Work Zone 3, comprising Areas 3-5, encompasses the remaining work from Sandy Creek Bridge to Chambers Road.

Areas 3-5 have less local road crossings and are less complex; for this reason, these areas are combined into Work Zone 3. A more detailed description of Areas 1-5 follows below.

Area 1 (I-25 to Colorado Blvd.)

Starting near the ramp gore east of I-25, Area 1 construction extends to just east of Colorado Blvd. The first mile of the Project is the restriping of existing I-70 to develop the Tolled Express Lane configuration. At this point, reconstruction of I-70 to create a lowered section continues for 1.6 miles to the east side of Colorado Blvd. The total length in Area 1 is 2.6 miles.



I-70 over Brighton Blvd. Bridge is where the elevated portion of I-70 begins to transition to the lowered section. FRMG's design shifts the alignment of I-70 to the north from that shown in the Project's Reference Drawings. The realignment allows for nearly full construction of the lowered section of I-70 in a single phase by reducing overlap with the existing I-70 viaduct structure. Major Project features in Area 1 include:

- Reconstruction of I-70 from Brighton Blvd. to Colorado Blvd.
- I-70 Tolled Express Lanes on the inside of the general purpose lanes
- Interchange improvements at Brighton Blvd., Steele St./Vasquez Blvd., and Colorado Blvd.: Brighton Blvd. and Colorado Blvd. will be full interchanges; Steele/Vasquez will be a half diamond interchange, providing the eastbound exit ramp and westbound entrance ramp
- A portion of the Lowered Section of I-70 that will be enclosed: Recreational
 amenities will be constructed on the Cover; the I-70 design will accommodate an
 additional future Cover between Steele St. and Cook St.
- Cross street bridges at York, Josephine, Columbine, Clayton, Fillmore, Steele, Cook, and Monroe Streets: East-west connectivity of the community is accomplished by a couplet of 46th Avenue North (westbound) and South (eastbound, with some twoway segments); the connectivity of 46th Avenue North is broken at the Swansea Elementary School to provide direct pedestrian access to the Cover's park from the school
- Union Pacific Railroad Bridge over I-70 near Brighton Blvd., serving the UPRR's primary yards
- BNSF Railroad Bridge over I-70 for the spur track next to Monroe St.

Area 2 (Colorado Blvd. to Sand Creek Bridge)

Area 2 of the Project begins immediately east of Colorado Blvd. At this point, the profile of I-70 transitions from the lowered configuration to the existing on-grade portion of I-70. Area 2 ends at the Sand Creek Bridge, for a segment length of approximately 2.0 miles. Major Project features in Area 2 include:

Front Range Mobility Group	Central 70 Project Draft Project Management Plan		
Document Owner:		Revision – 0	
Approved by:		Revision Date:	Review by:
Approved by:		Release Date: TBD	

- Improved I-70 alignment between Dahlia St. and Holly St. to increase the highway's design speed
- I-70 Tolled Express Lanes developed on the inside of the general purpose lanes
- Reconstruction of the frontage road system for Stapleton Drive North and South; bridges at Dahlia St. and Monaco St. provide local connectivity between Stapleton Drive North and South
- Maintaining the Denver Rock Island Railroad crossing under I-70 east of Quebec St. (a switching point for the railroad)
- Improved I-70 bridges over Dahlia, Holly, and Quebec Streets
- A new Holly St. Interchange with full connectivity to I-70

Area 3 (Sand Creek Bridge to Havana Interchange)

Starting at the Sand Creek Bridge, Area 3 extends for approximately 1.5 miles to the Havana St. Interchange. Major Project features in Area 3 include:

- Mill and overlay of the existing highway with full-depth widening along the edges
- I-70 Tolled Express Lanes on the inside of the general purpose lanes
- Slope correction of the highway surface to provide proper drainage of the widened pavement section
- Reconstruction of the eastbound I-270 lanes to eastbound I-70, including replacement and realignment of the existing bridge

Area 4 (Havana St. Interchange)

Area 4 is approximately 0.6-mile long and surrounds the Havana St./I-70 Interchange, which was recently reconstructed by CDOT. Major Project features in Area 4 include:

- Restriping of I-70 to match the Tolled Express Lane configuration of the Project
- I-70 Tolled Express Lanes on the inside of the general purpose lanes
- Completion of roadway widening initiated in the earlier CDOT project

Area 5 (Havana Interchange to Chambers Road)

Area 5 extends for approximately 2.7 miles, from the Havana St. Interchange to the Project's terminus at Chambers Road. Major Project features in Area 5 include:

- I-70 Tolled Express Lanes developed on the inside of the general purpose lanes
- Mill and overlay of I-70, with full-depth widening along the edges
- Full reconstruction of I-70 at Peoria St.
- Full-depth widening at the I-70/I-225 interchange
- Restriping near Chambers Road to return to the existing I-70 lane configuration

Front Range Mobility Group	Central 70 Project Draft Project Management Plan		
Document Owner:		Revision – 0	
Approved by:		Revision Date:	Review by:
Approved by:		Release Date: TBD	

1.1.h. Operations and Maintenance Management

FRMG will undertake the O&M Work in accordance with Schedule 11 to ensure that the Project is operated, maintained, and managed in a safe, effective, and reliable condition for the duration of the Construction Period and the Operating Period. Our Draft Operations and Maintenance Plan (OMP) and Draft Maintenance Management Plan (MMP) were developed based on the specific needs of the Project, and by drawing on the extensive experience of FRMG's members in performing work on highways similar to the Project.

FRMG's commitment to integrate the O&M Work into each stage of the Project began during the Proposal phase, during which FRMG established a technical interface working group led by our Developer and Lead Operator members, focusing on life cycle considerations and O&M Elements. The extensive collaboration throughout this period will continue into the Construction Period and Operating Period to ensure that the long-term performance of the Project and its Elements is a priority focus in the finalization of our design.

FRMG's Developer and Lead Operator employees will be an integral part of the team not only for executing the O&M Work, but also for contributions to the design and construction aspects. Our efforts to optimize the Project from a whole-life perspective will continue in each phase of the Project's delivery via key interfaces, including:

- Coordination between representatives of the Lead Operator and the Lead Designer during the Construction Period to provide final design review and input
- Coordination between the O&M Manager and the O&M Lead During Construction to provide guidance and oversight in the performance of its obligations regarding O&M Work During Construction
- Assistance in the preparation, implementation, and updating (as and when necessary) of key elements and processes related to asset management, including those detailed further in FRMG's Durability Plan, Baseline Asset Condition Inspection Plan, Cover Top O&M Plan, OMP, and MMP
- Coordination between the Project Quality Manager and the Lead Operator to ensure that O&M Work is conducted in accordance with FRMG's Quality Management Plan, including Renewal Work

Table 3 below includes a summary description of the key processes within FRMG's Operations Management Plan:

Table 3. Key Operations Management Plan Processes.

	Operations Management Plan Processes			
Мо	Monitoring Operational Performance Reference Location: OMP Section a			
	Process Description: As part of the process to Monitor Operational Performance, FRMG will utilize a 24/7 staff to patrol and monitor the project corridor. FRMG will utilize a dedicated maintenance facility and a dedicated complement of equipment as part of this process.			

***	1-2				
Front Range Mobility Group		al 70 Project Project Managem	nent l	Plan	
Document Owner:	-	Revision – 0			
Approved by:		Revision Date:		Review by:	
Approved by:		Release Date: TBD			
Organizational Struct	ure to Ensi	ure 24-Hour Response		Reference Location: OMP Section b	
provide routine op resources, to ensu 11 requirements. I	Process Description: The organization structure delivers the personnel required to provide routine operations and maintenance, as well as critical staffing and other resources, to ensure 24-hour response to incidents and emergencies per the Schedule 11 requirements. FRMG will provide the management, supervision, professional and technical services, quality control, labor, materials, equipment, and training necessary to accomplish this.				
Monitoring Safety and	d Operation	nal Performance		Reference Location: OMP Section c	
achieve top-notch will include perforr	operational nance stand	ards with threshold con	manne nditions	r, procedures for each activity	
Staffing				Reference Location: OMP Section d	
required to provide FRMG will provide	e critical statement	fing and resources nec	essary sional a	1.4 depict the personnel for effective operations. and technical services, quality to accomplish this.	
Incident Response, N	lanagemen	t and Reporting		Reference Location: OMP Section e	
continual readines form of proper rep responders will be	s through et orting. Cour instrumenta	tesy Patrol communicat al in allowing for correct	nd cons tions w mobili	t response program is stant communication in the ith dispatchers and O&M zation of manpower and specialized emergency	

subcontract support when needed.

Traffic Operations Restrictions Reference Location: OMP Section f

Process Description: Given the anticipated volume of traffic and unique operational constraints, night operations will be required to complete most maintenance activities safely and efficiently. The Operations Superintendent, or his or her designee, will coordinate any lane closures with CDOT and CDOT TMC in accordance with lane closure restrictions and requirements.

Operations Performance Monitoring	Reference Location:
	OMP Section g

Process Description: FRMG's approach to monitor the Project performance and inspect the assets on a routine scheduled basis is proactive and aimed at correcting observed



Central 70 Project Draft Project Management Plan

	, <u> </u>	
Document Owner:	Revision – 0	
Approved by:	Revision Date:	Review by:
Approved by:	Release Date: TBD	

deficiencies before operational or maintainability issues arise. FRMG's Operations Superintendent will manage the processes related to traffic management, lane closures, and Incident response and is responsible for the monitoring of the Project's operations.

Plans and Procedures to Meet Notification and Database Requirements

Reference Location: OMP Section h

Process Description: Notification of the Enterprises by FRMG will take place via different procedures depending on the nature of the notification. This notification may take place via email, phone call, and through FRMG's Noncompliance and Closure Database. Upon identification of a Noncompliance Event, FRMG will notify the Enterprises as soon as reasonably practicable, but at all times within 24 hours of FRMG becoming aware of the event.

Operating Protocols, Agreements, and Interaction with Various Entities

Reference Location: OMP Section i

Process Description: Protocols for interaction with (and implementation of) agreements with various entities will be based on ready and appropriate communication and coordination between FRMG, the Department, the Enterprises, Railroads, and utility owners, along with other relevant stakeholders such as local government agencies, residents, and commercial neighborhoods. Interaction related to operations and maintenance activities and related communications are handled in compliance with applicable Third-Party Agreements including the Denver Intergovernmental Agreement, the E-470 related agreements, the railroad agreements, and the Cover Maintenance Agreement.

Standard Operating and Communications Procedures

Reference Location: OMP Section j

Process Description: Communication procedures have been developed based on experience and the requirements of Schedule 11. The following processes outline the basis for various levels of the Communication protocols:

Dedicated Emergency Contact Phone Number

 FRMG will establish a dedicated emergency contact phone number to assist in the coordination, command and support of emergency preparedness, response, and recovery activities performed by FRMG.

Communication during Emergency Preparation

 Proper training and effective communication is key to the establishment of a ready state from which FRMG can be prepared for emergency work and emergency situations.

General Communication with Stakeholders

 An updated contact sheet of appropriate strategic communications personnel for the Project will be maintained, updated annually throughout the term, and at such other times as are reasonably required to ensure that such information remains up to date.

Front Range Mobility Group	Central 70 Project Draft Project Management Plan		
Document Owner:		Revision – 0	
Approved by:		Revision Date:	Review by:
Approved by:		Release Date: TBD	

Communication During Emergency Response

 Courtesy Patrol communications with FRMG dispatch, CTMC, FRMG Management, and O&M responders will be instrumental in allowing for correct mobilization of manpower and equipment resources for urgent response.

Planning and Coordination with Governmental Authorities

Reference Location: OMP Section k

Process Description: Effective communications protocols will be the basis for planning and coordination with government authorities. The O&M Manager will develop and carry out a systematic schedule of contacts with appropriate local and state officials. These include, among others, Colorado State Patrol, local law enforcement, fire and rescue, state emergency management, and other safety and enforcement officials. An initial set of meetings with local government authorities will be arranged to introduce FRMG as a member of the community and to explain FRMG's purpose on the Project corridor and how it may relate to their organization. FRMG will coordinate with these organizations on Incident response and routine meetings to ensure the Department's objectives are being met.

Coordination with the Colorado Traffic Management Center

Reference Location: OMP Section I

Process Description: The primary liaison with the CTMC on all policy and operating decisions will be the O&M Manager. This role has the authority to commit FRMG on all operations during both Construction and Operating Periods. The O&M Manager or their designate (including the O&M Lead During Construction) will meet regularly with his or her counterpart at the CTMC and reach out when appropriate to address new issues. Additionally, the O&M Manager will be available at all times to address any immediate requests for coordination.

Vehicle Accident Patterns

Reference Location: OMP Section m

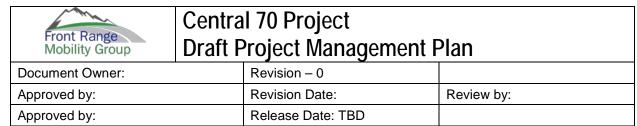
Process Description: FRMG will review accident data collected by the Department and local enforcement agencies to monitor operational performance related to site-specific traffic safety. FRMG will review data collected to identify patterns. FRMG will pay particular attention to "run-off-road" or barrier impact accidents, as these usually result in the most fatalities on high-speed facilities. FRMG will complete a review of all accident locations resulting in fatalities.

Hazardous Substances

Reference Location: OMP

Section n

Process Description: FRMG will be responsible for (and maintain compliance with) all provisions set out in each of the Approved or Accepted MMP, SAP, HASP, CDOT's *Procedures for Hazardous Materials Spills That Occur on State and Federal Highways within Colorado as a Result of a Highway Transportation Incident for traffic incidents and the SPCC Plan. This includes identification, containment, and disposal of hazardous substances.*



Investigation of Reports of Complaints Reference Location: OMP Section o

Process Description: FRMG will use several methods to receive and process customer complaints. A toll-free number will be advertised and displayed on all FRMG equipment. All advertising provides a telephone number, address, and the name of a person to whom requests should be directed. FRMG will install developer identification signs depicting the name and contact information for FRMG. Through the Maintenance Management Information System (MMIS) service request module, the system documents and tracks all Project service requests from customers and clients. The documentation of all calls and requests for action on the system are entered into the computerized service request program at the call center. The MMIS system logs the time and date of the request and thereafter begins tracking FRMG's action.

External Communications System Messaging

Process Description: The primary source of identifying FRMG external communication

Reference Location: OMP p

system messaging will be the Maintenance and Operations Communications Plan (MOCP). This MOCP will be used throughout the duration of the Operating Period to manage and implement the PI process.

The Project Communications Manager (PCM) will be responsible for overseeing all FRMG communications efforts during the term. In addition, FRMG will provide a full-time Spanish/English bilingual Community Liaison with experience in (and knowledge of) the Swansea-Elyria neighborhoods. The Community Liaison will coordinate closely with the Department and be responsible throughout the term for ensuring that local residents, businesses, and nonprofit groups are informed about the Project and have a single point of contact for all questions and concerns.

System Failures Reference Location: OMP Section q

Process Description: FRMG will detect and resolve failures in strict compliance with all requirements of Schedule 11. Emphasis will be placed on those involving critical systems such as safety systems, tunnel systems, and MEP systems. The procedures will be configured and installed in the control systems applications, such as the SCADA for the tunnel and MEP systems. The response plans and actions in the procedures could be configured to be automatic without operator confirmation or require a manual confirmation in the software application, as appropriate, depending on the nature of the action.

Fuel Spills or Other Contamination Causing Events	Reference Location: OMP
	Section r

Process Description: Fuel spills and other contamination-causing event response and cleanup will be managed as prescribed in Section 1.14. Further information will be found in FRMG's Spill Prevention Control Countermeasure Plan

Front Range Mobility Group	Central 70 Project Draft Project Management Plan		
Document Owner:		Revision – 0	
Approved by:		Revision Date:	Review by:
Approved by:		Release Date: TBD	

Training on the National Traffic Incident Management Responder Training Course Reference Location: OMP Section s

Process Description: To better coordinate with local agencies, FRMG staff designated as Incident responders or that may be required to fill the role of Incident responders will complete on-site training in National TIMS. In addition to the L12/L32A/L32B classes, as appropriate and where made available by CDOT, training will include IS 100, 200 & 700. This training will apply to personnel for both the Construction and Operating Periods.

Snow and Ice Control Plan Reference Location: OMP Appendix A

Process Description: FRMG's snow and ice control Plan and updates will address requirements for operations, management, equipment, maintenance yards, materials, staffing, and any other items necessary to meet or exceed the Department's requirements for snow and ice control services.

FRMG will submit an annual update to this snow and ice control Plan by September 1 of each year for acceptance by the Department. FRMG's snow and ice procedures will be implemented for the I-70 mainline and other infrastructure elements and portions of the CDOT roadways identified in the O&M limits reference Drawings.

Incident Response Plan Reference Location: OMP Appendix B

Process Description: The Incident Response Plan demonstrates how FRMG will comply with Incident management requirements of the Project Agreement, good industry practices, and the requirements and needs of relevant government authorities. The plan demonstrates FRMG's understanding of these requirements. FRMG will establish a dedicated emergency contact phone number to assist in the coordination, command, and support of emergency preparedness, response, and recovery activities performed by FRMG.

Courtesy Patrol Service Plan Reference Location: OMP Appendix C

Process Description: FRMG will provide a Courtesy Patrol Service to reduce congestion and potential safety risks to motorists during Construction and the Operating Period. As an overview, FRMG will provide the following general Courtesy Patrol Services, always acknowledging that Courtesy Patrols are the face of CDOT to the motoring public, providing assistance when motorists are stranded or disabled. Courtesy Patrol's oversight includes the responsibilities to:

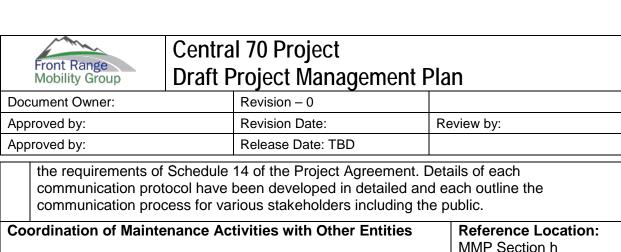
- Locate a disabled vehicle on the shoulder of the highway segment
- Locate a disabled vehicle in traffic on the highway segment
- Assist motorists, and/or local agencies or emergency services as requested, concerning an accident or other emergency on the highway segment
- Remove debris or other hazards from the roadway
- Collect and report data to FRMG dispatchers and CTMC

Front Range Mobility Group	Central 70 Project Draft Project Management Plan		
Document Owner:		Revision – 0	
Approved by:		Revision Date:	Review by:
Approved by:		Release Date: TBD	

Table 4 below includes a summary description of the key processes within FRMG's Maintenance Management Plan.

Table 4. Key Processes Maintenance Management Plan.

Maintenance Management Plan Proce	esses			
nspection of Work	Reference Location: MMP Section b			
Process Description: FRMG will perform routine inspection MMP to identify all O&M defects. Operations and maintenar general inspections will include details of the manner of inspectionsures), the weather conditions, and any other unusual defector will perform routine inspections such that Categoridentified and repaired within the applicable defect remedy process.	nce records with respect to pection (e.g., types of etails of the inspection. The ory 1 and 2 Defects are			
D&M Safety Plan	Reference Location: MMP Appendix C			
Process Description: A fully developed Occupational Safety and Health Manual has been provided as part of the MMP Appendix. The Occupational Safety and Health Manual sets the goals for safety for the project during operations. An overarching safety policy has been drafted and must be followed by all FRMG employees.				
D&M Quality Management Plan	Reference Location: MMP Appendix D			
Process Description: A fully developed O&M Quality Mana provided as part of the MMP Appendix. Details of the Quality Control Process for all operational works have been thorough	y Assurance and Quality			
D&M Limits	Reference Location: MMP Appendix E			
Process Description: O&M Limit drawings have been prov Appendix and will be updated to reflect the final design.	rided as part of the MMP			
laintenance and Storage Facilities	Reference Location: MMP Section f			
Process Description: After financial close, contingent upor maintenance yard, FRMG will acquire or rent an industrial yard from which to stage its operations.				
The location will be selected to ensure all response time per be met and to allow for minimal response times in general to	•			
Communications and Coordination for Scheduling Repairs and Closures for Maintenance	Reference Location: MMP Section g			
Process Description: FRMG will be responsible for develo	pment and implementation of			



Process Description: Prior to implementing a lane Closure or a temporary diversion of traffic required for the implementation of heavy repairs, renewals, or replacement work, FRMG liaises with the relevant stakeholders (including emergency services, local agencies, governmental authorities, utility owners, and Railroads) to define and agree upon traffic management and temporary signing measures for the duration of the Closure and/or diversion.

Identifying and Recording O&M Defects Reference Location: MMP Section i

Process Description: FRMG will maintain clear knowledge of the condition of highway, structures, and other assets, and how they are performing. All management decisions regarding maintenance, rehabilitation, and renewal revolve around these two knowledge sets. FRMG will perform regular condition and performance monitoring inspections to monitor both operating condition and remaining life of its assets. Daily observations of asset condition are made by maintenance crews, Courtesy Patrol Drivers, and FRMG management.

Responding to O&M Defects Reference Location: MMP Section i

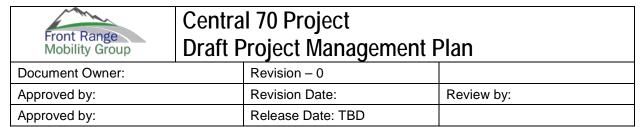
Process Description: Category 1 defects receive immediate attention and at all times require communication to in-house crews for response. FRMG utilizes multipurpose crews, working from a crew cab/ flatbed equipment platform, for immediate response to multiple activities. Depending on the allowable response time, these crews can be dispatched immediately for one-hour items. Category 2 defects with long completion times will be cross-referenced for permanent repair in the annual work plan and may be expedited for repair based on safety and/or serviceability.

Monitoring and Maintaining Reference Location: MMP Section k

Process Description: Through the monitoring and maintaining of procedures detailed in the MMP, FRMG will ensure timely satisfaction of general requirements and performance requirements, along with defect remedy periods. Each asset is monitored through various inspection processes detailed in the MMP. During this time, if any asset is not meeting the performance requirements, it is identified for future or immediate repair.

Traffic Control and Management Reference Location: MMP Section I

Process Description: Prior to substantial completion, the traffic management plan will be updated to reflect the final configuration of the Project and the requirements



applicable during the Operating Period. The Traffic Management Plan follows the requirements and processes set out in schedule 10, section 2, related to maintenance of traffic.

Investigation and Response to Complaints or Reports

Reference Location: MMP Section m

Process Description: FRMG will use a call-out tree to ensure timely and appropriate availability of personnel to investigate complaints. The call-out tree provides the respondent at the call center clear direction on the names for all individuals within FRMG, as well as identifying areas of responsibility. Call center personnel will be trained to evaluate the nature of the complaint.

Routine Maintenance and Renewal Work

Reference Location: MMP Section n

Process Description: FRMG's work plans and schedules for routine maintenance activities and Renewal Work have been outlined in section 1.14 of the MMP.

Life Cycle Assumptions and Renewal Work

Reference Location:

MMP Section o

Process Description: FRMG's Life Cycle Cost analysis is based on a holistic asset management approach. FRMG uses asset management plans and systems to better manage asset renewals and replacement, and to integrate broader long-term objectives such as handback requirements. Each asset is monitored throughout the term and included in the required five-year rolling renewal work schedule. The schedule and work program related to the Renewal Work is adjusted based on inspection data collected throughout the term.

Record Keeping

Reference Location:

MMP Section p

Process Description: All relevant document records such as work orders, service requests, completions and inspection reports, compliance reports, and quality control program summaries are stored in MMIS and reviewed for compliance. Additional stored records include issue logs, correspondence with third parties, and complaints. Service requests and work order modules maintain permanent records for auditing of all activities and performance. Ad hoc reporting will be generated to provide summary of performance, incidents, work plans, and response times.

Tracking

Reference Location:

MMP Section q

Process Description: A key element of FRMG's Project strategy is rooted in its information management system as represented by the MMIS. FRMG's management system provides continuity to information collection, knowledge, and management. MMIS technology will be at the core of FRMG's success, along with its reputation for always meeting and exceeding customer quality requirements. Data will be entered by

	Man and a second	Centra	I 70 Project			
	Front Range Mobility Group		Project Management F	Plai	n	
Doc	ument Owner:		Revision – 0			
App	roved by:		Revision Date:	Re	view by:	
Арр	roved by:		Release Date: TBD			
		•	n detection of a defect. The def util it is repaired or mitigated for			
Mai	ntaining Spare Part	s and Inve	entory		Reference Location: MMP Section r	
	including items such will assemble a list inventory before ope consider the spare i	n as guardi of all requi erations be nventory re	's maintenance facilities will storail, salt, sand, lighting appurted red minimum levels of inventoragin. While purchasing items for equirements, along with a detalerials utilized on the Project.	nan y ite or co	ces, and tools. FRMG ems and stock the enstruction, FRMG will	
Mai	ntenance Managem	ent Inforn	nation System		Reference Location: MMP Section s	
	Process Description: The MMIS will be fully populated with a geographic information systems based inventory, the performance and measurement criteria, preplanned inspection and work schedules, and the preplanned rehabilitation plan. Data will be entered by maintenance technicians upon detection of a defect. The defect of the asset will be tracked through the system until it is repaired or mitigated for future repair.					
Tra	Transition to Maintenance Activities Reference Location: MMP Section t					
	Process Description: Transitioning from the Construction Period to the operations Period, an OMR Committee consisting of representatives from the CCD, CDOT, and FRMG will be formed no later than 90 days before Substantial Completion of the Project. Through their interface with the design and construction teams, they will develop an understanding of the Project and the corresponding requirements and the conditions at the beginning of the Operating Period. Both the Design Manager and the Construction Manager will be available and will participate in coordination meetings with the O&M Manager and the O&M Team to facilitate efficient turnover.					
Mai	ntenance and Servi	ce Manua	Is		Reference Location: MMP Section u	
	Process Description: FRMG will include maintenance and service manuals that will address detailed technical and servicing descriptions for all Elements assessed, as well as software and equipment required for the O&M Work.					
Elei	ments Maintained b	the Dev	eloper		Reference Location: MMP Section v	
	Process Description: A detailed table of "Elements Maintained by the Developer" has been provided in section 1.22 of the MMP. This includes each Element, a general description, the level of maintenance, and a summary of maintenance tasks.					

Maintained Elements Manufacturers/Vendors

Reference Location: MMP Section w

The same of the sa	Central 70 Project			
Front Range Mobility Group	Draft Project Managem	ent Plan		
Document Owner:	Revision – 0			
Approved by:	Revision Date:	Review by:		
Approved by:	Release Date: TBD			
	on: A detailed list of Elements to be developed through the design a	e maintained by outside vendors or nd construction phases of the		
Unplanned Maintenand	ce Services	Reference Location: MMP Section x		
	on: A detailed list of possible unplaction 1.24 of the MMP.	anned maintenance services has		
Anticipated Repairs Reference Location: MMP Section y				
the MMP, and these be reviewed and up	on: Detailed repair procedures have can be utilized with repairs are not dated as required. Crew sizes are usted for field conditions and resource.	set to reflect optimal projection,		
Environmental Require	ements	Reference Location: MMP Section z		
and accepts all obli the Project and the and responsibilities accordance with the	on: As described in Section 1.1 of gations to comply with all Environn Work and delegation of the Depart for environmental management are requirements identified in the Proand Environmental Approvals.	tment's obligations, commitments, and environmental compliance in		
Renewal Work Plan		Reference Location: MMP Appendix B		
Process Description of the MMP Append		rk Plan has been provided as part		

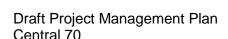
Process for issues of noncompliance and applicable cures

We anticipate instances of noncompliance to be exceptionally rare, due to our proactive approach to training staff for compliance to plans, appropriately staffing for and scheduling deliverables, and identifying and correcting deficiencies. FRMG members will receive training to ensure all members understand and recognize the required levels of performance and will dedicate resources to meet or exceed the performance requirements.

As further described in section 2.1.1.u of the PMP, throughout the Term noncompliance will be reported to the Developer and subsequently the Department through the input into FRMG's electronic Noncompliance Tracking System by the O&M Manager or designate. Following the initial input, notification will be received by the IQCM (for the first two years following Final Acceptance), PQM, Project Manager, and other designates. While part of the Project, the IQCM may also independently identify and initiate Noncompliance Reports on the Subcontractor. The PQM may also conduct these reviews. A Noncompliance Report initiated by the IQCM or PQM will be the responsibility of the Subcontractor to propose corrective action and root-cause

Front Range Mobility Group	Central 70 Project Draft Project Management Plan		
Document Owner:		Revision – 0	
Approved by:		Revision Date:	Review by:
Approved by:		Release Date: TBD	

analysis with the assistance of the IQCM/PQM. The PQM will have the responsibility of reporting the noncompliance to the Department. The PQM will notify the Department in writing of the occurrence of any Noncompliance Event as soon as reasonably practicable, and in any event within 24 hours after FRMG first becomes aware that the Noncompliance Event has occurred. FRMG will meet the time frame requirements for providing applicable cures for noncompliance as identified in Schedule 6 Table 6A.1 and Table 6A.2. These Cure Periods can range up to 14 days in length depending on the Noncompliance Event. FRMG will make all efforts to ensure that regardless of the Cure Period time frame, the Noncompliance Event will be cured as quickly as possible.



Lront Dondo	Central 70 Project		
Mobility Group	Draft F	roject Management Plan	
Document Owner:		Revision – 0	
Approved by:		Revision Date:	Review by:
Approved by:		Release Date: TBD	

1.1.i. Interface between Design and Construction

The FRMG team fully integrates design and construction staff members to optimize the delivery of a Project. This collaboration is already firmly in place, based on our work together during the Proposal preparation process. During this time, FRMG leveraged a series of Weekly Task Forces to optimize our Proposal solution. Table 5 below details the anticipated Task Force schedule that will meet weekly for the design period and as necessary after the RFC documents are issued. The Weekly Task Forces include various FRMG team members, including designers, field constructor personnel, and O&M team members, as well as the Department and third-party stakeholders as needed. As demonstrated through FRMG's collective track record of success on complex Design-Build and P3 projects, the use of these Weekly Task Forces will facilitate effective interface between the design, construction, and O&M organizations. Task force leads will enhance and expedite the design process in accordance with the quality plan, and will allocate the resources needed to meet the Project requirements.

The Weekly Task Forces will serve as the foundation for the design review and integration processes. Benefits of Task Forces include facilitating a collaborative environment, enabling brainstorming to address technical issues, reviewing design schedule status, developing design solutions, developing work means and methods, addressing environmental issues, addressing life cycle costs, addressing constructability and material selection, and facilitating over-the-shoulder reviews.

An important part of the integration is taking a life cycle approach to design. We have applied these approaches to our work through the Proposal and will continue these efforts after award. Life cycle reviews are heavily focused in the pavement design, bridges, walls and the Cover MEP systems to determine the lowest life cycle cost over the entire Term and at the Handback. The approach to analyzing Project constructability includes the ways and means of construction, but it also needs to consider the limited space available in which to work, and how the construction is impacted by the delivery of materials. Material selection is tied to the schedule, and wherever possible will use recyclable materials from the Project.

The following shows the schedule of Task Forces that will be part of the design and construction coordination:

Front Range Mobility Group	Central 70 Project Draft Project Management Plan		
Document Owner:		Revision – 0	
Approved by:		Revision Date:	Review by:
Approved by:		Release Date: TBD	

Table 5. Proposed Weekly Task Forces.

		Monday	Tuesday	Wednesday	Thursday	Friday
	8		\\/-!! TF	Drainage TF	Utilities TF	
ΔA	9		Wall TF			
₹	10		Structures TF			
	11			Environmental TF	Right of Way	
	12					
	1		Roadway TF	Cover and Urban Design	Traffic TF	
Ma	2				MOT TF	
□	3			Fire and Life Safety	ITS/Tolling	
	4					
	5					

While the Weekly Task Force teams are typically organized by disciplines, the Project often will require the participation of multiple disciplines at a particular meeting. Having all the discipline leads collocated in the Project office will ensure collaboration between each discipline. The integration of design and construction does not stop with the completion of the RFC set of plans. The integration and collaboration continues through the construction period, and the designers will work closely with the contractor to answer Request for Information (RFI) and/or resolve construability issues that were not discovered during the design.

A complete discussion of the RFC process is included in Section 1.1.I, including Figure L-1

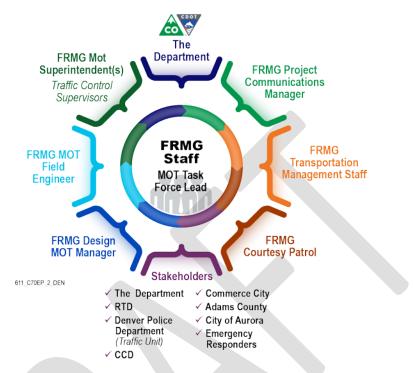
The complexity of the Central 70 Project led FRMG to develop a Project-specific approach to the Task Force Meeting minutes that provides meeting documentation to all disciplines and the Department in a condensed format. A draft of this format is shown in Exhibit L-1below. This document is intended to provide the agenda for the meeting and as well as the template for meeting minutes. The minutes will be distributed to all attendees and the Department via ACONEX within four days following the meetings.

Two of the Task Forces have special requirements.

• The Maintenance of Traffic (MOT) Task Force will include those members listed in Schedule 10 Section 2.2.6.d. and the FRMG proposed members are below in Figure 12 from our Transportation Management Plan. The MOT Task Force Meeting agenda will include items about upcoming special events and the performance of the traffic control plan. Maintaining traffic circulation, particularly the local traffic results in MOT, is the driving force as to where (and in what sequence) the Project can be constructed. This, in turn, is a driver of the design of the Project. The MOT Task Force also will be an integral part of the Construction Period Communications Plan (CPCP) under the direction of the Strategic Communications Task Force.

Front Dongo	Central 70 Project Draft Project Management Plan		
Document Owner:	Revision – 0		
Approved by:	Revision Date:	Review by:	
Approved by:	Release Date: TBD		

Figure 12. Proposed MOT Task Force.



• The second set of special requirements are related to the Environmental Task Force. FRMG's Environmental Manager (EM) will lead the weekly Environmental Task Force Meetings. As part of these meetings, the EM will conduct a review of the project for inclusion into the Environmental Summary Report (ESR). Prior to the submission of the RFC plan sets for the Department's acceptance, the EM, Design Manager, and Project Quality Manager will review and approve the submission. By doing so, they will ensure that environmental commitments been addressed and are clearly shown, design requirements have been met, and quality aspects have been achieved.

Integration of the design and construction staff does not stop at the Task Force meetings and the initial design. As construction progresses, the construction staff and design staff work together to address normal construction processes. These processed include: shop drawing reviews, Requests for Information (RFIs), Nonconformance construction conditions, design changes, and unforeseen conditions. The Construction Area Managers will work with Design Area Managers to develop the appropriate path forward to resolve issues that arise.

Conditions that require additional Release for Construction (RFC) Documents will be brought to the attention of the Department, and the RFC process will start at the Final (100% Level) Plan Package review. The type of conditions that might result in the re-RFC of a design package might include finding undocumented utilities, requiring redesign of a storm sewer, or adjusting a foundation based on actual conditions when driving a bridge pile. In these cases, the changes to the design will follow the RFC process, starting at the Final (100% Level) Plan Package review.

	Front Range Mobility Group	Central 70 Project Draft Project Management Plan		
	Document Owner:		Revision – 0	
	Approved by:		Revision Date:	Review by:
			Release Date: TBD	

Allocation of Design and Construction Staff

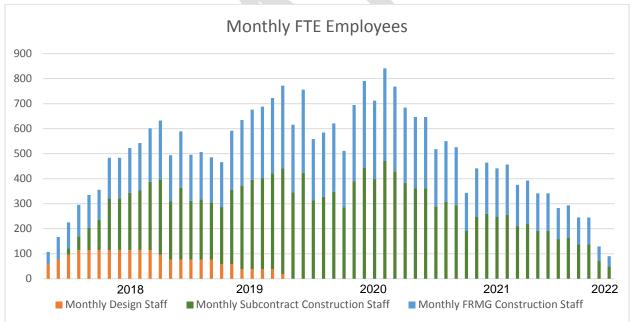
A chart showing Full-Time Equivalent (FTE) employees for design and construction staff only is shown below as Figure 13. FRMG's staffing plan peaks at approximately 125 design employees and 850 FTE construction staff. Due to specialty requirements in the design area, the actual number of design individuals participating in the Project over its life probably will number up to 250. It also demonstrates the number of staff estimated to be employed by Subcontractors to FRMG's Lead Contractor for construction.



CH2M and AECOM both have large resource pools available for this Project, and additional local subconsultants will be used to complete the staffing plan. Peak loads and specialty design staff will be supported by other offices of CH2M and AECOM. Flatiron and AECOM Energy & Construction both have their headquarters in the Denver metro area.

The construction staffing will be provided by local personnel and staff completing other projects and is expected to peak at 400 Lead Contractor employees, plus the local specialty Subcontractors. Key superintendents will be permanently transferred to the Project and located in the Denver area. Craft staff will be hired locally.

Figure 13. Full-Time Equivalent (FTE) Project Design and Construction Employees



Front Range Mobility Group	Central 70 Project Draft Project Management Plan		
Document Owner:		Revision – 0	
Approved by:		Revision Date:	Review by:
Approved by:		Release Date: TBD	

Interface Between Design and Construction

Exhibit L-1 – Template for Task Force Meeting Minutes

Subject: Task Force Meeting Minutes for Week Ending XX/18

Drainage – Task Force Lead

- Work Completed this week
- Next Steps
- Info needed from CJV
- Info needed from Department
- Info needed Other Task Force Groups
- Upcoming Deadlines

Roadway - Task Force Lead

- Work Completed this week
- Next Steps
- Info needed from CJV
- Info needed from Department
- Info needed Other Task Force Groups
- Upcoming Deadlines

Structures - Task Lead

- Work Completed this week
- Next Steps
- Info needed from CJV
- Info needed from Department
- Info needed Other Task Force Groups
- Upcoming Deadlines

Traffic/ITS/Tolling - Task Lead

- Work Completed this week
- Next Steps
- Info needed from CJV
- Info needed from Department
- Info needed Other Task Force Groups
- Upcoming Deadlines

Maintenance of Traffic - Task Lead

- Work Completed this week
- Next Steps
- Info needed from CJV
- Info needed from Department
- Info needed Other Task Force Groups
- Upcoming Deadlines

Front Range Mobility Group	Central 70 Project Draft Project Management Plan		
Document Owner:		Revision – 0	
Approved by:		Revision Date:	Review by:
Approved by:		Release Date: TBD	

Fire and Life Safety - Task Lead

- Work Completed this week
- Next Steps
- Info needed from CJV
- Info needed from Department
- Info needed Other Task Force Groups
- Upcoming Deadlines

Cover and Urban Design - Task Lead

- Work Completed this week
- Next Steps
- Info needed from CJV
- Info needed from Department
- Info needed Other Task Force Groups
- Upcoming Deadlines

Utilities – Task Lead

- Work Completed this week
- Next Steps
- Info needed from CJV
- Info needed from Department
- Info needed Other Task Force Groups
- Upcoming Deadlines

Right-of-Way – Task Lead

- Work Completed this week
- Next Steps
- Info needed from CJV
- Info needed from Department
- Info needed Other Task Force Groups
- Upcoming Deadlines

Environmental - Task Lead

- Work Completed this week
- Next Steps
- Info needed from CJV
- Info needed from Department
- Info needed Other Task Force Groups
- Upcoming Deadlines

Earthwork - Task Lead

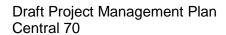
- Work Completed this week
- Next Steps

Front Range Mobility Group	Central 70 Project Draft Project Management Plan		
Document Owner:		Revision – 0	
Approved by:		Revision Date:	Review by:
Approved by:		Release Date: TBD	

- Info needed from CJV
- Info needed from Department
- Info needed Other Task Force Groups
- Upcoming Deadlines

Strategic Communications – Task Lead

- Work Completed this week
- Next Steps
- Info needed from CJV
- Info needed from Department
- Info needed Other Task Force Groups
- Upcoming Deadlines



Front Danda	Central 70 Project Draft Project Management Plan		
Document Owner:		Revision – 0	
Approved by:		Revision Date:	Review by:
Approved by:		Release Date: TBD	

1.1.j. Addressing Constructability, Durability, Maintainability, and Environmental Compliance in the Work

During the Proposal phase, FRMG used durability, maintainability and environmental compliance as key parameters for our design. After Award, FRMG will address these aspects further through early input by the construction and O&M teams in the design development for the Project. To build the Project efficiently and provide value to both FRMG and Department, we will incorporate into the design process the factors impacting the life cycle cost of the Project. As discussed previously, in addition to the designers and constructors, the FRMG Proposal process already has had a significant level of participation by O&M specialists in preparing the design concepts. Throughout the Construction Period, the construction and O&M team's input will continue to be provided through attendance at the various Task Force meetings (discussed in Section 1.1.i of this PMP and shown in Table 5), informal ad hoc discussions on specific maintenance components, and a formal review before each submittal. These efforts will continue throughout the construction activity after RFC to address any necessary field changes.

Each FRMG Task Force includes Design Discipline Leaders, design Task Force leaders, Construction Team leaders, and O&M staff. Each Task Force contains a team of individuals specialized in certain design, construction, and O&M issues that will oversee their specialized aspects of the Project. The Task Force team will work together to address construction means and methods, material and product selection for durability, ease of maintenance, and environmental compliance as examples. This approach provides a detailed look into the design and construction process as it pertains to each Element of Work, and it allows us to ensure that the Project is delivered in accordance with the commitments set forth in this PMP and in conformance with the Project Agreement.

The Task Force also conducts regular quality control reviews and design optimizations through regular meetings with the Department and other stakeholders, and it provides input to both the designers and constructors ensuring all aspects of the Project are considered and technical excellence is achieved.

Collectively, the Task Force teams conduct over-the-shoulder reviews of the designs throughout the design process. This creates a final product with constructability considerations designed into the original product. Using a strategy of early incorporation avoids schedule, cost, functionality or quality impacts that can occur to the Project if they are not identified early. Additionally, this allows FRMG to tailor the construction to suit the schedule and budgetary requirements, and to ensure public safety.

Just a few examples of how we improve constructability, durability, and maintainability that already have been included in our Project approach follow:



Constructability: FRMG has developed an innovative design for the Cover that
optimizes constructability. We will use precast tub girders in which the MEP
system can be installed from above to enhance installation efficiency and improve
worker safety. With thin panels placed between the girders at the bottom, the tunnel

Front Range Mobility Group	Central 70 Project Draft Project Management Plan		
Document Owner:		Revision – 0	
Approved by:		Revision Date:	Review by:
Approved by:		Release Date: TBD	

ceiling will be flat, allowing for easy attachment of fireproofing panels. Additionally, our ATC 65 allows the Cover to be constructed in one phase, greatly simplifying construction.

- <u>Durability:</u> For our bridge structures, FRMG will use concrete structures over steel and
 incorporate fatigue-resistant and corrosion-resistant precast, prestressed members
 where possible to increase durability. Our pavement design has incorporated life cycle
 analysis to identify durable pavements that will perform well over the life of the Project.
- Maintainability: FRMG's ATC 26, which consists of a semi-transverse ventilation system, replaces jet fans directly above the highway in the Cover with an axial fan located in a plant room off the Cover. This eliminates lane closures to maintain the ventilation system, significantly reduces the total amount of equipment and requires less electrical power. Fan equipment can be maintained from a much safer environment outside of the roadway.

The following **Table 6** processes focus on constructability, including durability and maintainability, and environmental compliance in both the design and construction phases:

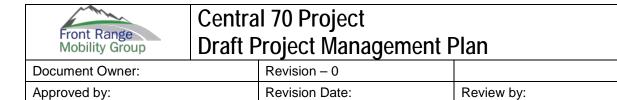
Table 6. Processes with Focus on Constructability, including Durability & Maintainability, and Environmental Compliance in both the Design and Construction Phases

Design Stage Processes				
Environmental Baseline Mapping and Documentation	Reference Location: ECWP Section 2.1.1.e			

Process Description: FRMG will create environmental base mapping information to generate environmental data layers in the design files from information presented in the Final EIS and ROD. The environmental data layers allow for potential issue identification during the interdisciplinary review process. General notes are provided in plan sets that specify environmental requirements from the contract and local, state, or Federal requirements. The environmental resource exhibits provide a tool to demonstrate compliance during the design phase and to communicate with the construction team. The environmental resource exhibits are an integral part of the design plans and will be reviewed in the field prior to and during construction.

Design Development Review Reference Location: ECWP Section 2.1.1.e

Process Description: As the design development continues, our design, construction and O&M staff will integrate early in the design process to ensure we continuously consider constructability, durability and maintainability. This will be focused around discussions and ideas formulated at the Weekly Task Force meetings. Key strategies to accomplish this include: co-locating design, construction and O&M staff to facilitate over-the-shoulder reviews; ad hoc meetings and formal weekly meetings including design Task Forces and interdisciplinary coordination meetings; as well as design work plans. Expected goals and outcomes of the constructability reviews will be construction efficiencies, schedule reductions, clarifications of construction means and methods, product quality, and safety.



Release Date: TBD

With respect to environmental compliance, if FRMG proposes or creates design changes beyond our Proposal, these changes will be tracked, documented and assessed to determine whether they have resulted in a change to an environmental resource to be documented appropriately. The FRMG EM attends Design Lead Coordination meetings and other Task Force meetings on a regular basis. The FRMG EM's focus is interdisciplinary review with an emphasis on environmental implications from potential design changes.

Interdisciplinary Plan Set Design and Specification Review

Reference Location: ECWP Section 2.1.1.e

Process Description: The Design review process is a formal component of the Project's quality procedures. Plan sets will be subject to interdisciplinary and constructability reviews, including durability and maintainability considerations, at the 30%, 90% and 100% design submittals. This process highlights key resources for the particular plan set and identifies potential compliance issues for reviews by discipline specialists.

Construction Stage Processes

Preconstruction Field Reviews and Hold Points

Approved by:

Reference Location: ECWP Section 2.1.1.e, QMP Section 4.5.a

Process Description: Prior to construction activities, the Department's Environmental Representative along with the FRMG EM, Construction Manager, and the construction discipline lead will conduct "Preconstruction Field Reviews" to identify area-specific resources and the required mitigation measures that need to be implemented for each type of work in a specific area. The field reviews are focused on construction means and methods of the proposed work and environmental Best Management Practices (BMPs) or mitigation measures (e.g. wetland fencing, stormwater BMPs) that need to be completed prior to or during the construction activity. During the Preconstruction Field Review, the FRMG EM completes the site-specific preconstruction mitigation plans. Before construction occurs, and after implementation of site specific BMPs and environmental controls or mitigation per the Environmental Requirements, the construction may enter a Quality Hold Point as further discussed in Section 1.1.G of this PMP. After each QHP inspection is complete, the Department's Environmental Management Representative, FRMG EM, and FRMG Construction Manager verify the site-specific preconstruction mitigation plan was completed in accordance with the Environmental Requirements, prior to the start of construction activities. The completed document is included as part of each Environmental Status Report (ESR) update.

Construction Field Reviews

Reference Location: PMP 2.1.1.j, ECWP Section 2.1.1.e

Process Description: FRMG will conduct informal daily visual observations and formal weekly construction field reviews of the areas of the Project where construction has started. The daily visual observations will be performed by trained construction workers.

Front Range Mobility Group	Central 70 Project Draft Project Management Plan		
Document Owner:		Revision – 0	
Approved by:		Revision Date:	Review by:
Approved by:		Release Date: TBD	

From an environmental standpoint, the EM will have a weekly field review that focuses on environmental compliance topics identified by issues and concerns raised during the Preconstruction Field Reviews, relevant topics raised during Environmental Task Force meetings, input and feedback provided by Project team members, and/or as a result of a nonconformance. Field review observations are summarized in a Field Review Site Form as described in the ECWP, including a photographic log documenting environmental compliance activities. A summary of these reviews will be presented in the ESR and the Environmental Task Force minutes.



Front Range Mobility Group	Central 70 Project Draft Project Management Plan		
Document Owner:		Revision – 0	
Approved by:		Revision Date:	Review by:
Approved by:		Release Date: TBD	

1.1.k. Durability Management

In accordance with Schedule 8, FRMG will submit Durability Plan 60 Calendar Days after NTP1 for the Department's Acceptance. The plan will address durability for all Residual Elements with a minimum Residual Life of 40 years or greater, and FRMG will update the PMP to include a description of key processes and the specific reference location within our Durability Plan. The Durability Plan will provide the durability design basis and measures in place to ensure the durability requirements are reflected in the final plan sets.

Our Durability Plan will reflect FRMG's overall project management approach and philosophy as it relates to the design process, as well as the inclusion of maintenance engineering input on material durability and cost-benefit analysis. During the Proposal preparation, our O&M experts have been integral team members (including members of the Lead Operator) in tandem with our Design Team to determine the most efficient material and design selection. This will continue into the design phase as the Lead Operator and Developer members, under the direction of our O&M Manager, work closely with the Design and Construction Teams to optimize the life cycle considerations, including durability.

Following completion of the final plan sets and prior to Substantial Completion, the Durability Plan will be submitted to the Department for Acceptance to confirm it addresses durability in relationship to the final plan sets and that it covers the relevant Residual Elements. Following Substantial Completions, the Durability Plan will be reviewed annually by FRMG to ensure it is consistent with the Maintenance Management Plan and addresses improvements in best industry practice for testing and forecasting Residual Life. This will be an important component as FRMG prepares the annual Renewal Work Plan updates to continuously assess asset performance, ensure preservation of asset condition, mitigate risks of future noncompliance, and ensure adequate remaining Useful Life and relative Residual Lives for Elements during the Term and at Handback.

Below is a **Table 7** outlining the key elements and processes that will be included in FRMG's Durability Plan (DP) submitted following NTP1:

Table 7. Durability Plan Processes

	Durability Plan Processes				
lde	Identification of Residual ElementsReference Location:DP Section 8.4.(a)				
	Process Description: Identify each relevant Residual Element, along with the corresponding environmental exposure conditions. This may include multiple exposures and corresponding corrosion considerations.				
	Identification of Relevant Degradation and Protective Mechanisms Reference Location: DP Section 8.4.(b)				
	Process Description: Identify relevant degradation and protective mechanisms for each structural Element, quantifying the degradation processes and resistances to these processes with respect to time.				

The same of the sa	Central 70 Project				
Front Range Mobility Group	Draft F	Draft Project Management Plan			
Document Owner:		Revision – 0			
Approved by:		Revision Date:	Re	eview by:	
Approved by:		Release Date: TBD			
Description of Measures Taken During Construction				Reference Location: DP Section 8.4.(c)	
Process Description: Provide a description of measures taken during construction to					

ensure the assumed quality of construction is achieved.

Structural Summary

Reference Location:

DP Section 8.4.(d)

Process Description: Summarize information of each Element, in a tabular format, along with an estimate of life-cycle costs for each Project structure. The Elements with Residual Life of 40 years or greater will consist primarily of long design life structural bridge and drainage elements that are constructed of either (1) concrete or (2) steel. Therefore, the lifecycle costs tabulated in the Durability Plan will consist largely and respectively of projections of cost for:

- 1. Surface repairs such as crack injection and spall repair combined with late life rehabilitation interventions such as deck rehabilitations or replacements, parapet replacements, and localized conveyance structure rehabilitation
- Structural steel work repairs will consist primarily of protective coatings maintenance and replacement, connections and hardware repairs or replacements and with possible late life section repairs

List of Manufacturers

Reference Location:

DP Section 8.4.(e)

Process Description: List all manufacturers of proposed durability enhancement measures, including coatings, inhibitors, sealer and membranes.

Inspection Schedule

Reference Location:

DP Section 8.4.(f)

Process Description: Provide a schedule for corrosion inspection of structural Elements including the required parameters to be measured. The currently programmed maintenance activities will be updated to incorporate items that will improve the durability and reduce future repairs and maintenance. Once in place, deterioration will be monitored to assess and/or adjust the maintenance and rehabilitation regime as conditions dictate. FRMG will use the results of the inspections described in its MMP and other relevant information to determine, on an annual basis, or more frequently, the Useful Life and Residual Life of each applicable Element updating the scope of the Renewal Work Plan. Where the inspection method does not provide a continuous record of Residual Life, the number of valid measurements in each measurement section will be sufficient to give a statistically valid result.

Maintenance Schedule

Reference Location:

DP Section 8.4.(g)

Process Description: A schedule for maintenance of corrosion susceptible elements will be prepared addressing the various applicable Elements. The Elements in this category with a Residual Life exceeding 40 years will be limited to (1) structural steel works, (2) steel ancillary elements within drainage structures such as grates and manhole covers,

Front Range Mobility Group	Central 70 Project Draft Project Management Plan			
Document Owner:		Revision – 0		
Approved by:		Revision Date:	Review by:	
Approved by:		Release Date: TBD		

and (3) reinforcing steel within long life reinforced concrete elements. The schedule developed for maintenance of each, respectively, will include:

- Structural steel work repairs will consist primarily of protective coatings maintenance and replacement, connections and hardware repairs or replacements and with possible late life section repairs
- 2. Localized replacements
- Annual bridge washing to remove residual chlorides from concrete surfaces, a robust regime of joint seal replacements and repairs and replacements of waterproof membranes

Sections 1.1.f and 1.1.i of this PMP provide further detail on how design personnel will interface with Developer's Construction, Process Control, IQC, and O&M organizations in accordance with the Quality Management Plan requirements in <u>Schedule 8</u> to ensure, among other things, durability in the design process.

Enhancing Durability through Interfaces

Design personnel will interact with counterparts from the construction and O&M teams at Weekly Task Forces and at ad hoc meetings to address durability, operability, and maintainability. The Department and stakeholders are encouraged to attend these meetings. The design personnel will interface with the quality team daily through the Design Discipline Leads, the Design Process Experts at product reviews, and the Department and IDQM at audits.

The Design Process Control Manager (DPCM) will implement the design PC program and coordinate with the Design Manager to coordinate and implement quality reviews. The DPCM will manage a team of Design Process Experts to conduct design quality reviews, both discipline-specific and interdisciplinary, and to coordinate durability and maintainability reviews at each design submittal. Design quality reviews will verify that the durability design basis and the measures in place to ensure the durability requirements are reflected in the final plan sets.

Following completion of the final plan sets and prior to Substantial Completion the Durability Plan shall be submitted to the Department for Acceptance to confirm it addresses durability in relation to the completed final plan sets and that the Plan covers the relevant Residual Elements.

The state of the s	Central 70 Project		
Front Range Mobility Group	Draft Project Management Plan		
Document Owner:		Revision – 0	
Approved by:		Revision Date:	Review by:
Approved by:		Release Date: TBD	

1.1.I. Control of Release for Construction (RFC)

The key processes for controlling the Release for Construction (RFC) drawings are provided below, along with their reference location within the Quality Management Plan.

The overall RFC process is shown in **Figure 14** below. The design process includes Constructability reviews, design checks, reviews by O&M, over-the-shoulder reviews by the Department, and Weekly Task Force Meetings to bring a design package to the 100% level for presentation to the Department.

Figure 14 Release for Construction Process.



Table 8. Release for Construction Processes.

Release for Construction Processes		
Issuance of RFC Documents	Reference Location: QMP Section 4.2.d.iv&v	

After the Department's review of the 100% level documents, FRMG will conduct a Comment Resolution Meeting with the Department to discuss each comment and agree on a mutually satisfactory resolution.

FRMG will continue the design process to finalize the 100% level plans and advance them into RFC Documents. The RFC Documents will incorporate resolutions to the 100% level review comments, as well as all plans, reports, specifications, and other materials in compliance with design output requirements. As with all deliverables, the RFC Documents will be subject to the design quality control review process.

The RFC submittal package will include the RFC Documents, a completed Review Comment Summary Resolution (RCSR) tracking form, a blank RFC tracking form, and a certification by the Design Process Control Manager that the submittal has been subject to the Approved QMP processes and is compliant with Project Agreement requirements.



Central 70 Project Draft Project Management Plan

	,	
Document Owner:	Revision – 0	
Approved by:	Revision Date:	Review by:
Approved by:	Release Date: TBD	

FRMG's PQM will approve the RFC Documents prior to submittal and provide an appropriate certification form. FRMG will submit one electronic copy of the RFC submittal package to the Department.

After Acceptance by the Department, FRMG's Lead Contractor will initiate construction activities.

After commencement of construction, FRMG's Construction staff, including superintendents and foremen, will use personal computers and tablets to access the RFC plans. Our Quality Management System (QMP) will be developed to include the control of the RFC plans, functions with ACONEX, and ELVIS to ensure all staff have access only to the latest RFC plans. We will work with the Department on this process during the final QMP development.

Notice of Change to RFC Documents

Reference Location: QMP Section 4.2.d.iii



Should the Lead Contractor discover a design error during construction or find the need for a different design than provided in the RFC Documents, a field design change request (Design Change Form: DC Form) will be submitted to the Lead Engineer. The process to be followed is described below.

Lead Contractor's Construction Manager will:

- 1. Prepare a notice of field design change or notice of design change
- 2. Submits Form FDC/NDC to the Lead Engineer for consideration and action

Acceptance of the Notice of Change

Reference Location: QMP Section 4.2.d.iii

After submittal of the FDC/NDC

Lead Contractor's Construction Manager will:

Meet with the Engineer of Record as needed to discuss the issue and agree on a change to the design

Lead Engineer's Engineer of Record will:

- Review the Construction Manager's Form FDC/NDC
- 2. Review the current RFC Documents and supporting information

- Maria	Central 70 Project			
Front Range Mobility Group	Draft Project Management Plan			
Document Owner:		Revision – 0		
Approved by:		Revision Date:	Review by:	
Approved by:		Release Date: TBD		

3. Meet with the Deputy Design Manager for Production (DDMP) and the Construction Manager to review the issue and agree on a path forward

Change to RFC Documents

Reference Location: QMP Section 4.2.d.iii

Upon mutual agreement on the need for the change, the Lead Engineer will prepare a revised set of RFC Documents that will be subject to the standard internal and Department quality review processes prior to Acceptance by the Department. The accepted RFC Documents will then be released to the Lead Contractor to implement the revised design.

Lead Engineer's Engineer of Record will:

- 1. If a design change is needed, plan the required work and obtain DDMP approval to proceed.
- Prepare necessary revisions to the current RFC document to create revised RFC Documents
- 3. Submit the revised RFC Documents for process control review
- 4. Respond to review comments, finalize RFC revisions and submit revised RFC Documents to the DPCM
- 5. Attend a Comment Resolution Meeting
- 6. Make final revisions (if any)

Review by DPCM

Reference Location: QMP Section 4.2.d.iii

After submittal of the revised RFC documents by the Lead Engineer to the DPCM The DPCM will:

- 1. Review the revised RFC Documents and assign appropriate Discipline Process Experts to perform reviews.
- 2. Review the results of the reviews and the final revised RFC Documents
- 3. Provide certification of compliance with Project Agreement requirements
- 4. Submits final revised RFC Documents to the Lead Contractor for document control processing and transmittal by FRMG to the Department for review and Acceptance

Lead Engineer's Engineer of Record will:

- Respond to review comments, finalize RFC revisions and submit revised RFC Documents to the DPCM
- 2. Attend a Comment Resolution Meeting
- 3. Make final revisions (if any)

Review by Department

Reference Location: QMP Section 4.2.d.iii

After submittal of the revised RFC documents by the DPCM to the Department The Department will:

- 1. Review the revised RFC Documents
- 2. Respond with review comments (if any)
- 3. Attend a Comment Resolution Meeting to reach consensus on the change

Front Range Mobility Group	Central 70 Project Draft Project Management Plan		
Document Owner:		Revision – 0	
Approved by:		Revision Date:	Review by:
Approved by:		Release Date: TBD	

4. Issue Acceptance of the change to the RFC Documents

Lead Engineer's Engineer of Record will:

- Respond to review comments, finalize RFC revisions and submit revised RFC Documents to the DPCM
- 2. Attend a Comment Resolution Meeting
- 3. Make final revisions (if any)

Reissue RFC documents

Reference Location: QMP Section 4.2.d.iii

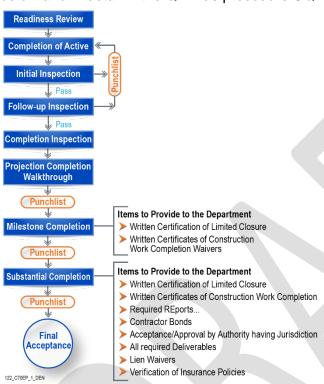
After acceptance of the revised RFC documents by the Department Lead Contractor will:

- 1. Receive and log the revised RFC Documents
- 2. Initiate construction activities
- 3. Accurately record the constructed product in As-Built drawings

Front Range Mobility Group	Central 70 Project Draft Project Management Plan		
Document Owner:		Revision – 0	
Approved by:		Revision Date:	Review by:
Approved by:		Release Date: TBD	

1.1.m. Construction Closeout

To streamline construction closeout, FRMG has developed a process (as part of the Quality Management Plan) to ensure the conditions precedent to satisfying Milestone Completion, Substantial Completion, and Final Acceptance have been met. This process is described in part below and in detail in the QMP as procedure CQP-0230 PC Inspection Process.



Readiness Review: FRMG will participate in readiness review meetings prior to the start of specific critical work activities so all personnel involved have the same understanding of the intent, design criteria, specifications, special details or regulations, and safety of the procedures that need to be followed. These reviews will also provide the opportunity to fine-tune work procedures so work will proceed as smoothly and efficiently as possible.

3-Step Inspection Process:

Step 1. Initial Inspection: Initial inspections will be performed as work begins on a representative item or segment of Construction Work. This inspection confirms that the information agreed to during the readiness review meeting is effective and that the Work conforms to the Project Agreement.

<u>Step 2. Follow-up Inspection</u>: Follow-up inspections are the routine inspections

performed as definable features of Work are constructed.

<u>Step 3. Completion Inspection</u>: The completion inspection is performed at the completion of all work in a designated area or associated with a definable phase of the Work. Further details on the Completion Inspection process are provided below.

Project Completion Walkthrough: This is the final Acceptance walk of the work. It will be used to develop an individual work item punch list for that area of work. There will be no further punch list walks for that area. Additional details on the Project Completion Walkthrough process are provided below.

Punch List: An individual work item Punch List is generated for completed finite elements of work, e.g., bridge, wall, roadway, etc.

Completion Inspections

To keep Milestone Completion and Substantial Completion Punch Lists to a minimum, intermediate Completion Inspections of individual items of Work will be performed as the Work

Front Dange	Central 70 Project Draft Project Management Plan		
Document Owner:		Revision – 0	
Approved by:		Revision Date:	Review by:
Approved by:		Release Date: TBD	

is completed. This is the last step in the three-step inspection process outlined above. Some examples of individual work items eligible for Completion Inspection would be bridges or stages of bridges, specific walls, sections of roadway and all appurtenances (station to station), pump station, or cover structure. These Completion Inspections are used to identify any incomplete work and develop an initial Milestone or Substantial Completion Punch List, specific to the individual Work item being inspected, to ensure Work is being constructed in accordance with all applicable plans and specifications.

FRMG will engage with the Independent Quality Control Firm (IQCF) and the Department in the Completion Inspection process. All outstanding NCRs for the individual Work elements being inspected will be added to these Completion Inspection punch lists. All identified punch list work will be documented on Field Punch List Form CQP-0304-1 and transferred into the Punch List Log in the ELVIS database. Each punch list item will include a proposed date of completion consistent with the requirement outlined in Section 2(a) and 2(b) of Part 7 of Schedule 3.

Completion Steps

As Work further progresses, a Project Completion Walkthrough, as referenced above, will be performed for each Milestone Completion, Substantial Completion, and Final Acceptance Milestone, respectively. Each Project Completion Walkthrough will generate a single final Punch List for each of these events. Punch lists will capture items identified by all parties (FRMG, O&M, PC, IQC, the Department, and applicable Local Jurisdictions). The intent is to have one final agreed upon punch list that all parties can use. The Punch List generated for each Milestone event will be submitted to and Approved by the Department as outlined in Section 3 of Part 4 of Schedule 3. Because of all the individual Completion Inspections and corresponding punch lists preceding the Project Completion Walkthrough, it is anticipated that the final Milestone Completion and Substantial Completion punch lists will be minimal.

Collaborative Process

The Completion Inspections and Project Completion Walkthroughs are intended to be a collaborative process in which the Developer, Lead Contractor, Independent Quality Control Firm, Operations & Maintenance, and the Department are all involved. This will require meeting on a regular basis to ensure that all parties' interests, ideas, and concerns are being met. This collaborative environment keeps information free-flowing and avoids any unwanted surprises. The details of the Punch List process are described in the QMP, including all necessary definitions, responsibilities, procedures, forms, and database technology utilized to track and manage this important part of the closeout process.

Advance Notice

Per Project Agreement, Schedule 3, Part 4-6, FRMG is required to provide a 40 Working Days' advance notice of the expected Milestone Completion, Substantial Completion and Final Acceptance Milestone.



However, based on the size and complexity of the project, FRMG intends to allow for 60 Working Days' notice to ensure adequate time is allotted to go through the entire process of notification, inspections, development of final Punch Lists, notification of completion of all Punch List items, and certification of completion by the Department.

Front Range Mobility Group	Central 70 Project Draft Project Management Plan		
Document Owner:		Revision – 0	
Approved by:		Revision Date:	Review by:
Approved by:		Release Date: TBD	

1.1.n. Safety Management

The purpose of the FRMG Safety Management Plan (SMP) is to address health and safety concerns for FRMG personnel, Subcontractors and the general public related to FRMG-managed activities on the Project. The specific roles, responsibilities, authority, and requirements as they pertain to the safety of employees and the scope of services will be discussed within the plan. The SMP will identify known potential hazards and to facilitate communication and control measures to prevent injury or harm. Additionally, provisions to control environmental impact from these activities will be included where applicable. The SMP will be in place throughout the Term and is supplemented for O&M activities by the Safety Plan attached to the Maintenance Management Plan. FRMG's Safety Manger, Robert Hobson, will be responsible to execute the Safety Plan during Construction and will hand over his responsibilities after a transition phase to the Health &Safety/ Operations Superintendent, who will lead all Safety efforts until the end of the Project Term.

All FRMG and its Subcontractors will be bound by the SMP and will understand the anticipated hazards and respective on-site controls. The commitment will cover the entire SMP subject matter, putting emphasis on critical elements of the SMP. Such elements include emergency response procedures, personal protective equipment, site control strategies, and monitoring requirements. In addition, daily tailgate safety meetings will be held to discuss the anticipated scope of work, required controls, incident reporting, and any lessons learned or concerns from the previous day; identify new hazards and controls; and review the results of inspections. In the instance where a specialty Subcontractor requires additional specialty safety procedures, FRMG will have the Subcontractor prepare a supplement to the SMP that adequately addresses those risk factors.

Construction in an urban environment is always a challenging safety condition. A project adjacent to an elementary school and junior high school only heightens the safety concerns. If Denver Public Schools permits, FRMG's safety training will include regular safety meeting at the schools for the students of Swansea Elementary School and Bruce Randolph Junior High School. Just as for the construction staff, regular training is important to keep safety in the forefront of everyone's minds. FRMG's concept for training the school children is to participate in the schools' regular assemblies, to provide safety training moments. We will enlist our communication staff to help tailor a safety lesson specifically for children.

The SMP will include all the information required in Section 7.0 (Safety Management) of Schedule 8 of the Project Agreement. The SMP will be submitted to the Department for Acceptance as an NTP1 Condition.

Below is a **Table 9** showing all the key processes that will be included in the Construction Period SMP:

Table 9. Key Safety Processes for the Construction Period SMP.

	Key Safety Processes				
٦	The Developer's commitment and policies on safety and Reference Location:				
ŀ	health SMP Section 7.3.1.a.				
	Description: FRMG's Safety Health & Environment (SH&E) Policy Statement confirms				
	our commitment to protect both the health and safety of everyone who may be affected by				

Front Range Mobility Group	Central 70 Project Draft Project Management Plan		
Document Owner:		Revision – 0	
Approved by:		Revision Date:	Review by:
Approved by:		Release Date: TBD	

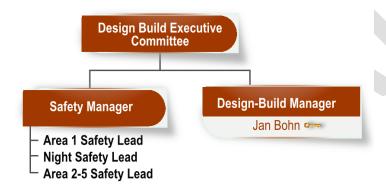
our activities, as well as protecting the environment. The SH&E Policy Statement is published and communicated to employees through orientation and training, along with posting of our SH&E Policy Statement throughout the Project Areas. FRMG Subcontractors and Suppliers are made aware of FRMG's SH&E expectations as they relate to products, services, and operations either provided to, or on behalf of, the Project. The Policy is reviewed annually as part of the SH&E Management Review process to confirm that the policies in place remain appropriate to the activities, products and services of FRMG and continue to meet SH&E objectives.

Organizational Chart

Reference Location:
SMP Section 7.3.1.b

Description: Overall FRMG health and safety personnel, their roles and responsibilities, related authorities, and reporting relationships are defined in the SMP. FRMG is responsible for providing the appropriate number of qualified staff to maintain health and safety requirements for the Project. FRMG will provide any additional staff necessary to meet health and safety requirements and ensure project completion in a safe manner. Resumes of key safety personnel will be provided in the SMP. **Figure 15** below shows the overall Safety management structure during Construction.

Figure 15. Safety Management Structure.



The Safety Manager has the overall responsibility and authority to provide on-site safety support (site inspection, assisting incident investigation) to Project management and provide guidance on any safety requirements to team members at every level of the organization. The Safety Manager will work directly with the construction management, supervisors, and Subcontractors with work plans, training requirements, and any other regulator safety compliance requirements. He also will ensure all employees and Subcontractor employees are fit for duty.

The proposed Safety Manager during Construction, Robert Hobson, meets the minimum requirements of Section 7.2.12 (Personnel Requirements) of Schedule 8. Robert Hobson, CSP, STS, has eight years of safety experience in occupational safety and health, including construction safety. His resume will be provided in the SMP.

The Safety Manager's primary roles and responsibilities are summarized as follows:

Front Range	Central 70 Project Draft Project Management Plan		
Document Owner:		Revision – 0	
Approved by:		Revision Date:	Review by:
Approved by:		Release Date: TBD	

- The Safety Manager will have the authority to implement, monitor and manage the SMP.
- He will have a high degree of program visibility and the authority to perform independent safety evaluations.
- He will ensure that safety issues are acted upon in a timely manner.

The Safety Manager will work with our project management team in planning workplace safety for every operation. He is familiar with all OSHA safety regulations and procedures and participates in OSHA and job site inspections, insurance audits, and direct abatement of any safety violations.

The Safety Manager will ensure that the project-level supervisors and craft workers receive proper training on workplace safety. The Safety Manager reports independently of the project — directly to the FRMG's Design-Build Executive Committee — and has "Stop Work" authority in the unlikely event that an unsafe condition is present.

The Safety Manager will ensure that:

- The SMP and its components are updated regularly as conditions change
- Workers at every level are engaged and buy into FRMG's safety culture
- Craft workers take a more active role by incorporating their observations into the SMP to enhance and refine it
- Crews conduct a hazard analysis to identify specific work hazards unique to their operation
- Subcontractors are provided the proper safety training and that consistent follow-up is enforced to ensure that this training is being applied
- Barrier placement guarantees construction activity remains isolated from the traveling public

Because there will be multiple active work locations during the Project, FRMG will also provide full-time Area Safety Leads and Night Safety Leads at each location deemed as having high potential for health and safety hazards or risks. All on-site personnel will meet the "competent person" requirements for safe project completion.

Educating, Training, and Communication of SMP to All Employees Reference Location: SMP Section 7.3.1.c

Description: All FRMG personnel and Subcontractors will be required to abide by the SMP and to receive training and a documented orientation prior to the commencement of their Work activities. Specific procedures will be in place to track and badge personnel to facilitate tracking of this training as further described below.

All FRMG personnel and Subcontractors will be trained in accordance with FRMG's SH&E Training processes and requirements. All FRMG personnel and Subcontractors accessing any construction Work Site will also receive a Site-specific orientation.

All personnel are required to remain current in all training required of them and to evaluate their need for additional training when there is a change in work. Safety training



Central 70 Project Draft Project Management Plan

	, <u> </u>	
Document Owner:	Revision – 0	
Approved by:	Revision Date:	Review by:
Approved by:	Release Date: TBD	

documentation is to be maintained. In addition to the general SH&E training programs, personnel will be required to complete any supplemental task-specific training developed for the tasks to be performed.

Visitors are required to complete an orientation appropriate to the location or site they are to visit and to subsequently abide by FRMG SH&E policies and procedures when visiting the Project site. Visitors to the Project site shall be escorted by an FRMG employee who shall confirm local security requirements are applied and that the visitor is aware of SH&E management requirements, including those for emergency response and incident reporting. Visitors accessing the site will be restricted from areas deemed as having high potential for health and safety hazards or risks.

Identification of Successful Completion of Safety orientation

Reference Location: SMP Section 7.3.1.d

Description: Successful completion of FRMG's safety orientation and training will be tracked by utilizing a SH&E Training Matrix. Documentation of the completion of safety and training orientation, along with qualifications, will be maintained on-site. The SMP will include an example of the Training Matrix for tracking personnel orientation, education, and training. FRMG will submit the tracking matrix with the SMP for Department Approval. The matrix will be provided to front-line supervisors as one method of ensuring orientation and training completion. Additionally, hard hat stickers or badges will be utilized to provide a visual means of determining orientation and training completion. Employees who have not completed safety orientation training will not be permitted in Work areas.

Frequency of Safety Inspections

Reference Location: SMP Section 7.3.1.e

Description: The FRMG activities at the Project will be monitored through documented workplace inspections. The Safety Manager is responsible for ensuring, at a minimum, workplace inspections will be performed weekly by a cross-section of construction craft and management, as well as design personnel assessing design reviews as they relate to site safety conditions.

Daily work area inspections will be conducted by front-line supervision to ensure safe working conditions. Additionally, inspections of equipment, scaffolding and related materials will be conducted per regulatory requirements and the SMP. Deficiencies will be tracked to closure by utilizing a Corrective Action Tracking System (CATS).

Internal Traffic Control

Reference Location: SMP Section 7.3.1.f

Description: A Traffic Protection Plan, addressing traffic controls and worker protection appropriate for the construction crew's exposures to hazards associated with the traveling public or from internal hazards with mobile equipment and light vehicles, will be prepared. PPE requirements for all types of workers on the Project will be specified. The Traffic Protection Plan will be a standalone document within the SMP. The Traffic Protection Plan will address the following:

- Closure zones within the project boundaries
- Work zone protections: various types of concrete, water, sand, collapsible barriers, crash cushions, and truck-mounted attenuators.

Front Range Mobility Group		ntral 70 Project aft Project Management Plan		
Document Owner:		Revision – 0		
Approved by:		Revision Date:	Review by:	
Approved by:		Release Date: TBD		

- Guide vehicles
- Communication methods and systems
- Night operations work within traffic controls
- PPE
- Sanitation
- Traffic Control Plans and permits
- Training
- Worker and heavy mobile equipment interface
- Light vehicle parking
- Separation of workers on foot
- Light vehicles and mobile equipment

Reporting and Investigating Accident and Incidents

Reference Location: SMP Section 7.3.1.g

Description All employees will be required to immediately notify their respective supervisor that an accident, incident (including a near-miss), or exposure has occurred; the circumstances involved; the nature and extent of the injuries/illness; and whether medical treatment may be required. The Supervisor will report up to his chain of command so a proper investigation and other notifications can occur. A formal investigation process of any accident, incident or exposure (e.g., Why Tree, 5-Why) shall be utilized to determine root causes and contributing factors for all recordable and high-potential incidents. An incident log will be maintained to track and trend lagging issues so that focus can be placed on areas of concern.

Emergency Response

Reference Location: SMP Section 7.3.1.h

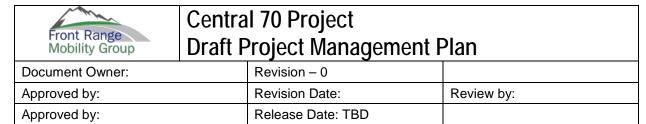
Description: An assessment will be completed by the Safety Manager to determine the potential emergency situations and the adequate number of First Aid/CPR providers, first aid supplies, and medical requirements, including determining the response time and availability of Emergency Medical Services. Local emergency organizations will be informed of work locations and invited to the project to see the layout and types of emergency issues that could arise from the work. As part of the SMP, FRMG will develop and implement a written task-specific emergency response action plan. FRMG will rehearse the plan periodically and train all employees regarding provisions of the plan.

Use of Personal Protective Equipment (PPE)

Reference Location: SMP Section 7.3.1.i

Description: The PPE requirements for each activity will be specified and detailed in the SMP, as well as in our specific task hazards assessments. FRMG will provide and ensure the use of all necessary PPE for the project. FRMG's Safety manager is responsible for training, issuance, maintenance, and inspection of worker PPE used on-site.

The proper use of appropriate PPE, in combination with effective engineering and administrative controls, will be used to provide FRMG employees with protection against potential workplace hazards and can reduce the potential for workplace injury and illness. The SMP will focus on roles and responsibilities, hazard assessments, training, determining the need and type and service, and replacement of PPE.



Construction Safety-Critical Plan

Reference Location: SMP Section 7.3.1.j

Description: The SMP includes a detailed Construction Safety Critical Plan that addresses safe construction of all safety critical elements, including an Erection Plan, Bridge Removal Plan, Removal of Portion of Bridge Plan (as applicable), as well as other requirements specified in the Revision of 107 set out in the Project Special Provisions set out in Appendix A to this Schedule 8. After the safety-critical element conference, the final construction plans will be submitted. Safety-critical work only will be performed when the Safety Critical Engineer is on-site.

Notification to the Department of all Incidents

Reference Location: SMP Section 7.3.1.k

Description: All incident notifications, reports, and investigations will be conducted in accordance with the SMP. FRMG employees will be trained to report all incidents and do so following the chain of command. FRMG will report and investigate all incidents and develop and implement corrective actions to prevent recurrence of the incident. FRMG will provide notification and will complete and provide the Department with incident reports as soon as practicable, but no later than the end of the work shift. Incident investigations will also be completed and provided to the Department. FRMG will provide the Department with documentation of completion of corrective actions, including the root causes of the incident are addressed.

Emergency numbers and radio call signs will be located at all work areas. Our Task Hazard Assessments (THA) also require the inclusion of emergency contact information.

Updates to the SMP

Reference Location: SMP Section 7.3.1.I

Description: The FRMG SMP will be reviewed at least annually to ensure the plan is effective and that work practices adhere to the plan. At any time when processes, procedures, plans, policies, or any changes occur at the Project that affect construction personnel, property, or the public in a manner that indicates the SMP should be modified, it will be updated and submitted to the Department for Acceptance.

Training of the SMP Submittals

Reference Location: SMP Section 7.3.2

Description: All staff will be bound by the provisions of the SMP and will be provided the training necessary to understand anticipated hazards and respective on-site controls. The training will be led by the Safety Manager and will cover the entire SMP subject matter, putting emphasis on critical elements of the plan. These elements include emergency response procedures, PPE, site control strategies, and monitoring requirements. In addition, daily tailgate safety meetings will be held to discuss the anticipated scope of work, required controls, incident reporting, and any lessons learned or concerns from the previous day; to identify new hazards and controls; and to review the results of inspections.

Before Substantial Completion, FRMG will update the SMP to reflect the adjusted requirements of the completed Central 70 Project. This will be combined with the Safety Plan that has been

Front Range Mobility Group	Central 70 Project Draft Project Management Plan			
Document Owner:		Revision – 0		
Approved by:		Revision Date:	Review by:	
Approved by:		Release Date: TBD		

included as an Appendix to the Maintenance Management Plan with a focus on the O&M Work. Safety will remain the top priority for FRMG during the entire term of the Project.



FRMG's ATC 65 greatly improves Safety conditions during construction, by keeping the traffic on I-70 and the Work zone for the lowered section separated. In addition, it reduced the number of traffic shifts. FRMG's ATC 26 allowed a modified Cover MEP System Design, which eliminated the large fans from the tunnel above the highway and moved them into an area which can be accessed for long-term maintenance outside of the traffic.

Front Dondo	Central 70 Project Draft Project Management Plan		
Document Owner:		Revision – 0	
Approved by:		Revision Date:	Review by:
Approved by:		Release Date: TBD	

1.1.o. Traffic Management

The Transportation Management Plan (TMP) identifies the Maintenance of Traffic Program requirements, obligations, and goals for the Construction and Operating Periods of the Project as set out in Schedule 10, Section 2, and describes corresponding means and methods to ensure that the Work activities, deliverables, and final outcomes meet or exceed the goals and requirements defined by the Project Agreement.



FRMG placed high emphasis on traffic management from the outset of the proposal preparation. FRMG's ATC 65 reduces the number of traffic shifts and greatly enhances mobility and safety for the traveling public and community. In addition, FRMG has created a TMP which avoids long-term closures of the Steele St./Vasquez Blvd. Ramps.

FRMG's TMP includes Temporary Traffic Control Plan (TCP) Strategies, Transportation Operation (TO) Strategies and Public Information (PI) Strategies for all proposed Work during the Construction Period and follows the requirements outlined in the CDOT Work Zone Safety and Mobility Rule Procedures Document. FRMG will monitor and update the TMP throughout the Construction Period.

The TMP will be used as a planning and policy guide to develop and execute the Maintenance of Traffic (MOT) program. The TCP will address traffic safety and control throughout the work zone. TO strategies will address sustained operations and management of the work zone impact area. PI strategies will address communication with the public and concerned stakeholders.

Below **Table 10** describing the key process and brief descriptions including how FRMG will interface with the Department and CCD:

Table 10. Traffic Management Processes.

Traffic Management Processes				
TMP Modifications Reference Location: TMP Section 2.2.2				
Description: Modifications to the TMP after the issuance of NTP2 will be submitted to the Department for Approval.				
Departmental Interface: Any modification to the TMP will be submitted to the Department and any affected Third Party, including CCD, for approval.				
Monitoring of TCPs and MHTs Reference Location: TMP Section 2.2.4.b.i-vi				
Description: TCP monitoring will be led and evaluated by FRMG's MOT Lead(s). FRMG will monitor intersection operations and queue lengths and report any increases, including modification to the TCP as necessary, to mitigate impacts to traffic operations if queues and delays exceed the predicted values.				
Proposed new MOT phases and stages will be reviewed in advance with the Project's MOT Task Force, which will be provided with narrative descriptions and drawings that				



Central 70 Project Draft Project Management Plan

Document Owner:	Revision – 0	
Approved by:	Revision Date:	Review by:
Approved by:	Release Date: TBD	

depict the intent of the MOT activity, geographic extents, major features, coordination needs, anticipated traffic operations, anticipated start date, and duration.

FRMG and invited Department representatives will conduct a weekly drive-through with the traffic control team to observe traffic control installations and review the effectiveness of the plans. The Traffic Control Supervisor will immediately refine any situation determined hazardous to the traveling public, whether identified by our own personnel, or from an external source after following the necessary review and Approval steps.

Departmental Interface: Attend weekly the MOT Task Force meeting where refinements to the proposed and Approved TCPs and MHTs to enhance the simplicity or efficiency of the plan. Review submissions and grant Approvals as appropriate. Participate in weekly drive-through of the corridor.

Known or Potential Closures

Reference Location: TMP Section 2.2.3

Description: Closure strategies for roadways, ramps and lanes will include combining Closures where possible to increase construction activity within specific areas, as well as other strategies to limit overall disruption and duration to the traveling public. FRMG will not exceed 10 nighttime Closures of I-70 and four weekend Closures of I-70. All other requirements for Closures on CDOT Roadways will be followed in accordance with the requirements in Schedule 10 Sections 2.11.5 and 2.11.12 including ramps and Local Agency Roadway Closures will be followed. The expected list of Known of Potential Closures has been provided in the TMP.

FRMG will submit a Closure request for Acceptance following all Department requirements for every permitted full Closure.

In addition to the Department's requirements, FRMG will follow City and County of Denver traffic control procedures for Street/Public Occupancy Permits and required approvals for roadway closures.

Departmental Interface: Attend the weekly MOT Task Force meeting, where refinements will be made to the proposed and approved TCPs and MHTs to enhance the simplicity or efficiency of the plan. Make a weekly drive-through of the corridor. Review Closure requests and Accept as appropriate. Review ramp detour requests and Approve as appropriate.

MOT Traffic Variance

Reference Location: TMP Section 2.2.3.c

Description: During the development of the construction schedule and work planning, if innovative ideas arise that would benefit the Project by reducing neighborhood/business impacts, improving safety, or improving quality, an MOT variance will be requested and may be granted to FRMG. Any variance proposal from FRMG will include:

Summary of the MOT Variance request

	Market State of the State of th	Centra	I 70 Project		
	ront Range Mobility Group		Project Management I	Plan	
Docur	ment Owner:		Revision – 0		
Appro	ved by:		Revision Date:	Review by:	
Approved by:		Release Date: TBD			
 Justification for the MOT Variance request, including a list of the criteria that cannot be met and the reasons for not being able to meet the criteria Hour-by-hour schedule of planned work activities during the variance Public notification methods and schedule 			o meet the criteria		
Departmental Interface: FRMG will submit any MOT variance request to the Department and/or Local Agencies 30 calendar days prior to implementation for review and Approval as appropriate.					
			Reference Location: TMP Section 2.2.3.c.ii.B		
	Description: FRA	Description: FRMG will work with the leadership of other potentially concurrent			

Description: FRMG will work with the leadership of other potentially concurrent drainage and roadway projects within the vicinity to coordinate work and share information to verify construction schedules, avoid conflicts, look for situations that could be mutually beneficial, and minimize overall disruption to local communities. The major venue of coordination with local jurisdictions and the Department on these projects will occur within the TMP Task Force meetings. FRMG, the Department, and any relevant jurisdictions will attend these meetings. Relevant jurisdictions may include CCD, Commerce City, Adams County, the City of Aurora, Denver Water, Denver Wastewater, DIA, and others as needed.

Departmental Interface: Participate in Task Force meetings. Review and take appropriate actions, if any, on correspondence from FRMG with concerning adjacent construction projects.

Proposed Detour Routes

Reference Location: TMP Section 2.2.3.d

Description: Detours provided for the temporary Closures of ramps and local roads will be clearly delineated in accordance with the approved TCPs and MHTs to ensure the traveling public can easily navigate them. Local Agency Roadways proposed to be used as detours will be coordinated and approved by the Local Agency, including concurrent full roadway Closure and in relation to MOT Variances required from a Local Agency.

Departmental Interface: Attend the weekly MOT Task Force meeting, where refinements to the proposed and approved TCPs and MHTs to enhance simplicity or efficiency will be discussed. This will include a weekly drive-through of the corridor. Review, comment, and take appropriate actions on submittals from FRMG, including required Approvals for detour routes and design.

Emergency Requirements

Reference Location: TMP Section 2.2.3.f.i-iii

Description: FRMG will ensure that emergency services providers have a clear understanding of the nature of construction and access to the work zone during each phase of construction. The following approaches will be used: identifying designated streets along the Project for emergency services vehicle access to the local community and Work Areas, establishing a direct line of communication between emergency



Central 70 Project Draft Project Management Plan

	, <u> </u>	
Document Owner:	Revision – 0	
Approved by:	Revision Date:	Review by:
Approved by:	Release Date: TBD	

service providers and FRMG Construction Superintendents through a designated oncall number, and meeting with emergency services providers during the Project kickoff meeting.

FRMG will provide courtesy patrol vehicles and dedicated dispatch staff, including colocation with CTMC staff responsible for dispatching of courtesy patrol vehicles when there are incidents, accidents, or other events requiring the services of courtesy patrol vehicles.

Departmental Interface: Attend the weekly MOT Task Force meeting, where refinements to the proposed and approved TCPs and MHTs to enhance the simplicity or efficiency will reviewed. This will include a weekly drive-through of the corridor. Review, comment, and take appropriate actions on submittals from FRMG.

Providing Access (Pedestrian/Bicycle, Business, Property Owner, Project)

Reference Location: TMP Section 2.2.3.h.i-v, 2.2.4.c.i-v

Description: Procedures are in place to ensure access is maintained throughout the Project. Specific bicycle and pedestrian routes are provided and detailed in Section 2.2.5.c, e, and f of the TMP. The procedures will assure that FRMG will provide temporary trail detours; not close trails in the vicinity of the Project without compliant detours; and maintain existing trail systems, temporary trails, sidewalks, and pedestrian routes at all times. FRMG will also maintain pedestrian access and connectivity, as well as ensure alternative bicycle detour routes are provided when the routes are closed. Traffic Access Management processes are further discussed in Section 2.2.5.c and referenced below.

Throughout construction, special care will be taken to prenotify businesses, maintain access, and provide signage to make access points clear. FRMG will communicate and document the relevant business and private access information as further detailed in Section 2.2.4.c.i-v of the TMP.

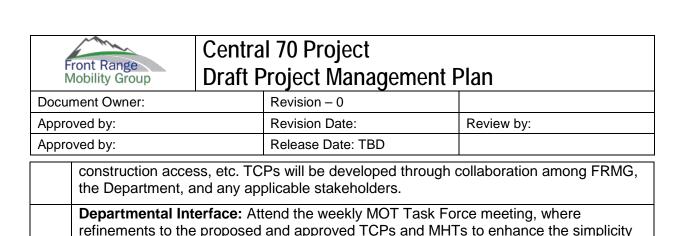
Figure 14 in the TMP shows our intended lay-down, recycling, staging, disposal, and maintenance locations to be used during Construction. The major haul routes for the Project will be designated along state roadways to the extent feasible to avoid local streets.

Departmental Interface: A Department and CCD representative will be copied on all correspondence with affected business and property owners. In addition, they will be invited to attend all outreach program events and the weekly the MOT Task Force meeting, including a weekly drive-through of the corridor.

Development of TCPs

Reference Location: TMP Section 2.2.4.a

Description: The TCP will address traffic safety and control throughout the work zone. FRMG's design will include a reduced number of traffic shifts, limited ramp Closures, the providing of large work zones, opening of Work areas early in the Project to maximize congestion relief, separation of pedestrian and local traffic from work Areas,



Coordination with Colorado Transportation Management Center

Reference Location: TMP Section 2.2.4.d

Description: FRMG MOT Team will interface regularly with the CTMC and CCD's traffic management center. The MOT Lead will lead a weekly meeting with representatives of CDOT, CCD, and other applicable Local Agency and/or stakeholders to discuss relevant items. These may include upcoming lane Closure requests, operational issues observed during prior work activities, maintenance of CDOT ITS assets, and coordination with FRMG temporary ITS and traffic signal timing or ramp meter modifications. FRMG's O&M team will have Traffic Management Center staff collocated with CDOT staff at the CTMC.

or efficiency will be reviewed. This will include a weekly drive-through of the corridor.

Review, comment, and take appropriate actions on submittals from FRMG,

FRMGs primary point of contact for the Department and CCD during any Emergency will be designated and will coordinate the use of FRMG assets in conjunction with public assets in emergency management, in accordance with the Incident Management Plan.

Departmental Interface: FRMG's MOT Lead will lead a weekly meeting with representatives of CDOT, CCD, and other applicable local agency and/or stakeholders to discuss CTMC coordination.

During construction, FRMG will provide a staff person at the CTMC to monitor I-70 traffic operations.

Travel Demand Management (TDM)

Reference Location: TMP Section 2.2.5.a

Description: FRMG will implement Travel Demand Management (TDM) strategies designed to improve traffic operations by reducing reliance on single-occupant vehicles. These strategies will include:

- Education of I-70 travelers about peak travel times and implementation of programs to encourage off-peak travel.
- Internal FRMG employee programs to encourage alternate methods of transportation
- Support of the Department's real-time information resources through Gol70.com, CoTrip, Twitter, other social media, and Project communication tools to the public

Departmental Interface: Participation in developing a TDM that will include CCD, FRMG, and other stakeholders

Front Range	Central 70 Project			
Mobility Group	Draft Project Management Plan			
Document Owner:	Revision – 0			
Approved by:	Revision Date:	Review by:		
Approved by:	Release Date: TBD			
Coordination with RTI		Reference Location: TMP Section 2.2.5.b		
-	O coordination will be a specific age	•		

Description: RTD coordination will be a specific agenda item within FRMG's Weekly Task Force meetings, and RTD will be invited to participate as necessary to specifically address ongoing impacts to these routes. FRMG has already taken RTD stop locations and route operations into consideration in our proposed design.

Departmental Interface: FRMG will copy a Department and CCD representative on all correspondence with RTD. FRMG will attend the weekly MOT Task Force meeting, where RTD coordination will be discussed.

Traffic Access Management (Bicycles, Pedestrians, Potential Impact to Handicapped Mobility)

Reference Location: TMP Section 2.2.5.c

Description: FRMG includes processes to ensure adequate traffic access management for bicycles and pedestrians. This includes addressing bicycle and pedestrian detour routes.

Pedestrian detour routes will be developed for any construction activities that impact existing sidewalks or create an adjacent hazard for pedestrians, and these will include all applicable MUTCD, CDOT, and CCD work zone signing and temporary fencing requirements. Temporary trail detours will meet the requirements for trail detours as outlined in the CCD Construction Detour Standards for Bikeways and Multi-Use Trails.

Bicycle, Pedestrian Handicap, and ADA access will be maintained throughout the Project by using temporary measures where needed and constructing permanent features as early as practical. Construction Work that impacts existing trails and pedestrian facilities, or that will be used for temporary detour routes, will meet the requirements of the Americans with Disabilities Act (ADA).

Departmental Interface: FRMG's MOT Lead will lead a weekly meeting with representatives of the Department, CCD, and other applicable local agencies and/or stakeholders to discuss.

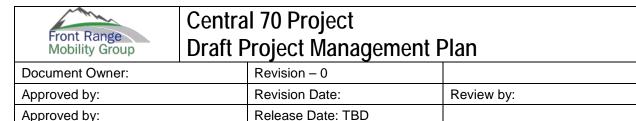
Coordination with Denver International Airport

Reference Location: TMP Section 2.2.5.d

Description: FRMG will meet with Denver International Airport managers to coordinate our construction schedule with known peak travel times. Project information (e.g., upcoming lane closures, detour routes, work schedules, major project delivery time frames) will be made available to DIA representative per FRMGs PIP for dissemination to airport employees.

DIA coordination will be a standing agenda item for FRMGs weekly MOT Task Force meeting and will ensure appropriate representatives are invited and/or copied on applicable project correspondence.

Departmental Interface: FRMG will copy a Department and CCD representative on all correspondence with Denver International Airport.



Traffic Management for All School Routes Adjacent/Near the	Reference Location:
Site	TMP Section 2.2.5.e

Description: A primary focus area for planning is multimodal access to schools in and near the Project. Swansea Elementary School, Bruce Randolph Junior High, and Garden Place Elementary School are near and/or adjacent to the Project.

FRMG's review of the Safe Routes to School: Swansea Elementary Walk Audit Report indicates much of the area either has no sidewalk or sidewalks of less than five feet. FRMG's Safe Route to School program will include a dedicated shared-use path along the south side of existing 46th Avenue from York Street to Fillmore Street to provide direct access to Columbine and Clayton Streets. Crossing guards will be provided at both Clayton and/or Columbine Streets along 46th Avenue as necessary during Phase 1. In Phase 2, the east/west connectivity will be along the newly constructed 46th Avenue north. Crossing guards also will be provided during this Phase.

FRMG will coordinate with Denver Public Schools (DPS), including implementation of DPS Phase 3 School Layout occurring during summer 2018 (and risks associated with any reconfiguration of these improvements), in relation to scheduling of all construction activities on the Cover and will provide access to school personnel per the requirements of the Agreement.

Departmental Interface: The Department and CCD will be involved in with the development of FRMGs Safe Route to School program. FRGM will copy a Department and CCD representative on all correspondence with DPS. DPS interface/approval to reconfigure school layout.

Traffic Management at UPRR York Street Crossing Reference Location: TMP Section 2.2.5.f

Description: FRMG will work with DPS to develop and provide a shuttle service program for students of Swansea Elementary School in coordination with Denver Public Schools. This will specifically address safety and delays caused by the UPRR train movements at the York Street Crossing until 46th Avenue is reopened between Brighton Boulevard and York Street. In addition, FRMG will use flagging services as necessary before and after school to assist in the control of potential unsafe pedestrian crossing at York Street.

Departmental Interface: FRGM will copy a Department and CCD representative on all correspondence with UPRR and DPS.

Incident Management Reference Location: TMP Section 2.2.5.g

Description: A Project-specific Incident Management Plan (IMP) will be developed with the primary goal of establishing a formal, coordinated approach to managing incidents that occur in the Project area. FRMG will submit the IMP for Acceptance by the Department within 30 days after the issuance of NTP1.

	Man and a second	Centra	I 70 Project		
F N	ront Range Nobility Group		Project Manage	ement Pla	an
Docur	ment Owner:		Revision – 0		
Appro	ved by:		Revision Date:	R	eview by:
Appro	ved by:		Release Date: TBD		
The IMP will include specific elements that focus on the detection, response, removal and restoration activities associated with traffic incidents. It also will include procedur related to coordination with the Public Information Plan, incident detection and identification, site management, clearance, and other operational procedures. Detour routes to be used in the event of a catastrophic incident along I-70 Mainline, or ramps that would require a Closure that is not permitted, will be coordinated with any					so will include procedures ent detection and onal procedures. nt along I-70 Mainline, or
	throughout constr	uction.			
	Departmental Int Department.	erface : An	IMP will be submitte	ed for review	and Acceptance by the
Trans	sportation Manage	ement Org	anization		Reference Location: TMP Section 2.2.5.h
	Description: FRMG will work with the Department and CCD in coordinating with a corridor-focused Transportation Management Organization (TMO). During the first three years of the Operating Period, FRMG will support community-based projects that reduce vehicle use and encourage multimodal options within the Project area.				
	Departmental Int corridor-focused T		MG will coordinate and Department.	and work cod	operatively with the
Publi	c Information Stra	ategies			Reference Location: TMP Section 2.2.6
	Description: FRMG's Public Information approaches and tools will be tailored to stakeholder needs to ensure they have accurate information about the Project schedule, progress, and construction impacts as they arise. These stakeholders also will be able to bring any concerns or questions to the team.				
	Departmental Interface : The Department and CCD designated staff will be invited to attend all Public Information Events and will be included in the planning of these events.				
Coor	dination with Affe	cted Agen	cies		Reference Location: TMP Section 2.2.6.a
	Description: FRMG's Traffic Management Team and the Strategic Communication Team will be collocated at the Project Office. These two arms of the FRMG Team will develop two-way communications to deliver the most up-to-date traffic information to the community. We will establish an ongoing weekly meeting with an agenda to identify information sharing protocols and specifically coordinate activities. Information will seamlessly flow from FRMG's Traffic Management team to the community.				
	Departmental Interface: FRGM will copy a Department and CCD representatives on				

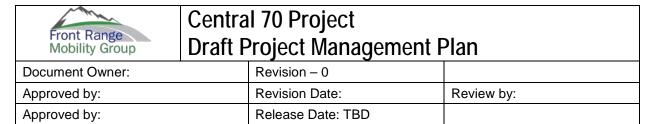
Western Stock Show

all correspondence with any affected agencies.

Traffic Management During Special Events and National

Reference Location:

TMP Section 2.2.6.a.i



Description: FRMG will implement restrictions on construction work in the vicinity of Brighton Boulevard, the Brighton Boulevard interchange, and 47th Avenue west of Williams Street throughout (i.e., prior to, during, and immediately following) the National Western Stock Show, as defined in Schedule 10. Section 2.6.

NWSS coordination will be a standing agenda item for FRMGs weekly MOT Task Force meeting preceeding the yearly event as necessary and will ensure appropriate representatives are invited and/or copied on applicable project correspondence. FRMG will monitor traffic operations during the event and make modifications as applicable, including the providing of a summary report at the end of each year's event for incoporation of recommendation/refinements into the next year's event traffic control strategy.

Departmental Interface: FRMG will coordinate with Department's Communication Manager and Local Agencies to create special event calendar that is a standing agenda at the weekly MOT Task Force. The Department and CCD will attend the weekly MOT Task Force meeting, where impact on Special Events and the National Western Stock Show is discussed. FRGM will copy a Department and CCD representative on all correspondence concerning those events.

Front Range Mobility Group	Central 70 Project Draft Project Management Plan		
Document Owner:		Revision – 0	
Approved by:		Revision Date:	Review by:
Approved by:		Release Date: TBD	

1.1.p. Communications Management

Below presented in **Table 11** are the key Strategic Communications management processes and their reference location within the Strategic Communications Plan (SCP).

Table 11. Communications Management Processes

Communication Management Processes		
	Reference Location: SCP Section 2.1	

Process Description: The FRMG staff will be a key part of implementing the Strategic Communications Plan. The Communications management team will be our Project Communications Manager, Spanish/English bilingual Community Liaison and a Business Liaison. Prior to issuance of NTP1, FRMG will submit to the Department the names and resumes of all members of our Communication Team with assigned roles and responsibilities plus the staff availability during the Construction Period. FRMG and the Department will jointly determine to location and staffing times for FRMG's Communication Team will prior to the Project start date.

Meetings Reference Location: SCP Section 3.1.2

Process Description: Meetings will be one of the critical processes necessary to assure that FRMG is collaboratively working with the Department to provide timely, relevant and context sensitive information on the Project. Our proposed formal meetings include the weekly Strategic Communications Meetings with the Department, monthly Project Stakeholder Meetings, quarterly Strategic Communications Task Force Meetings, monthly MOT Task Force Meetings and public meetings. In addition to these formalized meeting schedules, our team will be available to attend as many regular community and stakeholder meetings/events as feasible.

The Strategic Communication Task Force meetings will be particularly important in addressing a broad range of stakeholders and issues. They will encompass plans and Permits review, Project progress, utility coordination, and construction engineering and inspection. The core team members that will be included are the Department, City and County of Denver and FRMG. Depending on the agenda for the meeting all other relevant stakeholders will be invited, such as other Governmental Authorities, regulatory agencies, Utility Owners, and Railroads. This meeting is designed to provide all stakeholders a partnering forum to have a voice, jointly resolve any issues, and ensure their concerns are heard and understood by FRMG.

Publi	c Involvement Services Contacts	Reference Location: SCP Section 3.1.3
	FRMG will prepare a Public Involvement (PI) Services Contact names and contact information of key stakeholders for the Projection names, addresses, phone numbers, and email addresses for the	ect. This list will include



Central 70 Project Draft Project Management Plan

	<u>, </u>	
Document Owner:	Revision – 0	
Approved by:	Revision Date:	Review by:
Approved by:	Release Date: TBD	

involved. This Contact Sheet will be submitted to the Department prior to the issuance of NTP1 and updated annually throughout the Term or as needed to ensure it remains up-to-date. Key organizations/people will include: the Department, CCD, City of Aurora, City of Commerce City, local State Patrol office, local hospitals, local schools, school districts, businesses, community centers, visitor/tourist destinations, churches, Registered Neighborhood Organizations, Railroads, airports, Utility Owners, commercial vehicle operators and other defined by the Department.

Partnering with the Department

Reference Location: SCP Sections 4.1.1, 4.1.4

Process Description: FRMG will establish a strong partnering relationship with the Department to develop key messages relating to Construction Work and O&M Work activities, and continue the existing relationships with stakeholders already established by the Department. To create a solid foundation for collaboration, we have proposed guiding principles for discussion and refinement with the Department that are designed to guarantee no surprises, build trust and ensure success as a team. We have also presented goals and objectives for the Strategic Communications Plan to confirm with the Department. Section 4.1.4 presents what we understand as the roles and responsibilities between FRMG and the Department, this is also created for review and confirmation.

Community, Government, and Business Stakeholder Approaches and Tools

Reference Location: SCP Section 5 Construction Period Communications Plan

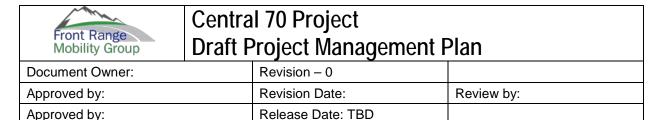
5.1.2.a

We have developed approaches and outlines the primary tools we proposed to use for effective engagement. They range from one-on-one conversations with a wide variety of local stakeholders, to a broad range of community participation and multiple channels of communicating critical information. We have grouped the stakeholders and provided specific approaches and tools for each. These include (1) individual resident, Registered Neighborhood Organizations, property owners, churches, (2) local schools, (3) various transportation companies and organizations, (4) DIA, NWC and RTD, (4) emergency response agencies (5) tourist destinations/organizations, (6) CDOT, (7) Utility Owners and (8) Railroads. We also have applied this strategy for Government and Business Stakeholders, and we have matched the overall goals to the appropriate tools.

Coping Strategies

Reference Location: SCP Section 5.1.2.b.i.A

Process Description: FRMG will work with the Department to continue to develop community and business relations strategies that communicate coping messages to stakeholders for implementation on the Project. We focused our approaches on



understanding the Project will impact the lives of the community and traveling public and we will work with the Department to create key messaging that will be communicated frequently. Messages will focus on providing stakeholders the information they need to make short-term and long-term decisions about how they cope with the Construction and O&M Work with as little disruption as possible.

Environmental Information Reference Location: SCP Section 5.1.2.b.i.B

Description: FRMG will coordinate the environmental mitigation requirements around public information as provided in the Schedule 17 Environmental Requirements. One approach will be to capture all the construction activities and the corresponding schedule discussed in the weekly MOT Task Force, and then relay that information in a timely manner along with the Environmental Compliance Plan updates. This information will be disseminated in the Strategic Communications Task Force Meetings.

Noise		Reference Location:
		SCP Section
		5.1.2.b.i.C

Process Description: FRMG is aware of the impact high-noise events and noise wall construction will have on residents and individual property owners. FRMG will communicate with impacted communities prior to temporary and permanent noise wall construction. When possible, noise wall construction will be sequenced and scheduled during high level noise thresholds.

Access to Local Schools	Reference Location:
	SCP Section
	5.1.2.b.i.D

Process Description: Upon award of the Project, FRMG will begin integration with Denver Public Schools to build trust with all schools within close proximity of the Project, including Swansea Elementary School, Garden Place Academy, and Bruce Randolph School. Relationships and communication also will be established at additional schools that may be impacted including Howell K-8 School and High Tech Elementary School. We will work with each school administrator to develop an activity calendar to meet the individual needs of each school including training, small group meetings and casual gatherings.

We anticipate day-to-day communications between the school coordinators and the FRMG Community Liaison to ensure a clear understanding of the construction process, schedule and impacts. The comfort level and ability for students and parents to attend meetings relies on trust in language translation, location of meetings, time of day, and availability of childcare. The Community Liaison will attend regular departmental and whole staff meetings as needed and attend PTA and school board meetings to provide an opportunity for open dialogue and feedback from school administration and parents.



Central 70 Project Draft Project Management Plan

	<u> </u>	
Document Owner:	Revision – 0	
Approved by:	Revision Date:	Review by:
Approved by:	Release Date: TBD	

Access to Transit and Pedestrian and Bicycle Routes	Reference Location:
·	SCP Section
	5.1.2.b.i.E

Process Description: FRMG is committed to communicating time sensitive information of all significant impacts to stakeholders who utilize mass transit, ride bicycles or walk along with stakeholders who have handicap mobility. As conditions change throughout the project, impacts to multi-modal connectivity will be updated on the Project website and pushed out via email and the Department's social media platforms. Transportation impacts and detours also will be clearly marked and signed for stakeholders who do not have access to electronic communication or may not have been aware of impacts. Project identification billboards will be strategically placed in affected areas to alert stakeholders that they are entering a construction area and may have to use alternative routes.

National Western Center Coordination

Reference Location: SCP Section 5.1.2.b.i.F

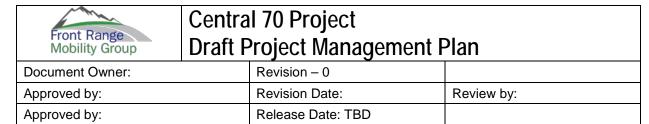
Process Description: FRMG will coordinate with National Western Center (NWC) on ongoing scheduled major events including the National Western Stock Show that will be impacted by construction activities. Our construction coordination efforts hinge on the ability to work together with the NWC developers/contractors. A number of strategies will be used including a joint calendar of construction activities on the Project website. We will have continued coordination with the Department and the appropriate NWCO team to identify any common stakeholders, potential traffic or common stakeholder impacts, and identify opportunities to capitalize on existing communications programs, and we can coordinate various print communications, including cross-promotions in each project's newsletters and flyers along with other notifications.

Cover Coordination and Outreach

Reference Location: SCP Section 5.1.2.b.i.G



Process Description: FRMG already has engaged with the community in the development of the Cover, through the "Ductworks" event hosted by the Project on October 1, 2016. FRMG held a children's Dream Park Competition where participants drew their dream neighborhood park with markers, colored pencils or crayons. We will continue this engagement on the name for the Cover as well as by identifying specific items, such as landscape and aesthetic components, where the public can provide input to the completed Cover design. FRMG will host a



Public Meeting for local residents to reveal these options as well as the top five names for the Cover. Prior to this meeting we will coordinate with the Department and CCD on the options to present to local residents.

Public Information Outreach Tools

Reference Location: SCP Section 5.2

Process Description: FRMG's Communications Team understands we are here to support the Department in their role of providing communication for this Project. The Department has tested and proven tools in place and we will continue to utilize them as directed by the Department. The joint Communications teams will work together on this Project speaking one message with one voice. To coordinate communications, both the communications teams will be co-located at the Project office. The PI Toolbox will be accessible to the internal communications and management teams and will be further divided by stakeholder type. All materials contained in the PI tool box will be provided in English and Spanish. FRMG will continually coordinate with the Department to make sure the tools employed during the Project are effective.

The PI Toolbox includes the communication tools and materials listed below.

- Project Fact Sheets
- Project Brochures
- Work Zone Safety Brochures
- Construction Key Messages
- Document Templates
- The latest Project update presentations
- The latest Project Newsletter

Some other areas detailed in the SCP include phone, email, public and business meetings, social media, required reporting and updates, Project Newsletters, language assistance for LEP, collateral materials and other Project information.

Construction Period Communications Plan Quarterly Reporting

Reference Location: SCP Section 5.3

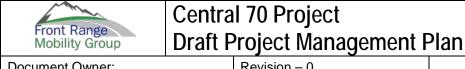
Process Description: FRMG has prepared and will provide a quarterly communications report during the Construction Period. The initial report will be submitted to the Department for Acceptance no later than 10 Working Days after the 90th Calendar Day following the issuance of NTP2.

Maintenance and Operations Communications Plan

Reference Location:

SCP Section 6.
Maintenance and
Operations
Communications Plan

Process Description: FRMG will further develop a Maintenance and Operations Communication Plan (MOCP) from this Draft in coordination with the Department to develop two-way communication of Project information with the public. FRMG will use the MOCP throughout the duration of the Operating Period to manage and implement



	<u> </u>	
Document Owner:	Revision – 0	
Approved by:	Revision Date:	Review by:
Approved by:	Release Date: TBD	

the Public Information process. FRMG will submit the MOCP to the Department for Approval prior to Substantial Completion. All the major topic areas addressed in the Construction Period Communications Plan that are not solely tied to the original Project construction will be included during the Operating Period.

Planned Projects

Reference Location: SCP Section 6.1.1.a

Process Description: FRMG will provide regular and continuous Public Information services throughout the duration of the Operating Period for all planned projects. These Public Information services will adhere to the specifications outlined in the High-Performance Transportation Enterprise (HPTE) Strategic Communications and Transparency Plan.

Safety-Related Complaints

Reference Location: SCP Section 6.1.1.b

Process Description: FRMG will report safety-related complaints to the Department within one Calendar Day of receipt, unless the circumstances constitute an immediate safety hazard in which case FRMG will notify the Department as soon as practical after the receipt of such complaint but not later than 1 hour after receipt.

FRMG will respond to complaints or requests as outlined in the Construction Period. We will establish and maintain a Public Information hotline equipped with a telephone, voicemail, computer and email address. The Public Information telephone line will be a local call line and FRMG will work with the service provider to create an easy to remember number. The voicemail for O&M information will be recorded in English and Spanish; it will provide updated messaging as needed concerning relevant maintenance operations and allow the caller to leave a message. FRMG will check and respond to voicemail messages throughout each day and during times of highly impactful activities or extended night work as identified by the Department; FRMG will provide 24-hour staffing of the Public Information telephone line.

Maintenance and Operations Plan Quarterly Reporting

Reference Location: SCP Section 6.1.1.d

Process Description: FRMG will prepare and submit quarterly maintenance and operations communication reports during the Operating Period. The initial report will be provided to the Department for Acceptance no later than 10 Working Days after the 90th Calendar Day following Substantial Completion. Each quarterly report will be in English and Spanish.

Emergency Maintenance

Reference Location: SCP Section 6.1.2

Process Description: FRMG will provide the following information immediately to the Department and CTMC for Emergency maintenance:

- Description of the activity and why it is necessary
- Start of the activity



Central 70 Project Draft Project Management Plan

	,	
Document Owner:	Revision – 0	
Approved by:	Revision Date:	Review by:
Approved by:	Release Date: TBD	

- End of the activity including any updates to the above
- Impacts to traffic and property (businesses and residences)
- Communications tools to share information (Variable Message Sign boards, GovDelivery alerts, Twitter, photos, etc.)
- Contact number
- Contact once the Emergency maintenance work is completed. FRMG will contact the Department's Communications Manager and the CTMC.

To communicate repair impacts, FRMG will utilize the already established contact database and provide information via email, social media, mobile technology (apps), newsletters, press/traffic releases, lane closure reports and website updates.

Crisis Communication Plan

Reference Location: Section 7. Crisis Communication Plan

Process Description: FRMG has prepared and will maintain a Crisis Communications Plan (CCP) for response to emergencies and incidents at any time during the Term. FRMG's CCP will be submitted to the Department for Approval prior to the issuance of NTP 1 and updated regularly.

FRMG will support the Project's Crisis Communications Team by providing the information needed to respond to the crisis. This plan addresses the roles, lines of responsibility, and resources FRMG will utilize to provide information to the Department during a crisis.

The overarching goal of a Crisis Communications Plan is to ease public concern. FRMG's CCP goals are to reduce the impact of the crisis on those affected and to assist the Department in their efforts to collect, process and disseminate information as quickly and accurately as possible. FRMG will ensure a well-organized flow of accurate and timely communications, supplementing information regularly as circumstances change. The faster we react to the situation, the quicker the Department can respond. FRMG will control the flow of information to the Project's Crisis Communications Team and expedite quick accurate summations of events throughout the crisis.

Crisis Management

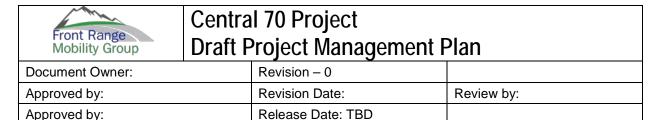
Reference Location: SCP Section 7.1.2

Process Description: FRMG understands that the Department will be the lead agency to handle communication with the media, public, the Department staff and others. In the event of a crisis, FRMG will be available to help coordinate with the Department and provide information necessary to respond to the crisis.

Designated Staff

Reference Location: SCP Section 7.1.3.a

Process Description: In the event of an Emergency, FRMG's PCM will assist the Department in designating staff to respond to the Emergency. In the event of a crisis, it will assist in determining the type of crisis and the level of response required.



During the first Strategic Communications Task Force meetings with the Department, we will present a crisis communications organizational chart for discussion, to ensure the relevant Department and FRMG personnel are included. The communication team roles and responsibilities are detailed in Table 2 of the SCP.

Addressing Potential Emergencies

Reference Location: SCP Section 7.1.3.c

Process Description: The CCP is focused on how we will assist the Department to manage the communications in event of any Emergency impacting the Project. Table 3 in the SCP details a proposed strategy for classifying potential Emergencies/Incidents based on the impact to the traveling public. Along with the appropriate actions that FRMG will take to assist the Department to manage stakeholders and the media.

Internal Coordination and Communication

Reference Location: SCP Section 7.1.4

Process Description: In the event of an Emergency that impacts the Project, once notified, the FRMG PCM will gather as many preliminary facts as possible and make a preliminary contact the Department's Communications Manager. The FRMG PCM will proceed to the site as quickly as possible and confirm the crisis with the appropriate on-site personnel; gather additional facts about the situation, including: what, when, where, impacts (human/traffic/utilities/etc.), injuries/fatalities, who is at the scene and whom from FRMG is on the scene. All available information will be communicated to the Department Communications Manager to determine the type of crisis and level of response required based on established protocols. At that point, the appropriate team will be mobilized to prepare all needed information to the Department for dissemination to stakeholders. This will include items such as official statements, Frequently Asked Questions, and other facts on the Emergency. The Department can then review, and provide it to the media, internal staff, appropriate government agencies, stakeholders, and community phone inquiries.

Emergency Information Dissemination-Communications Tree

Reference Location: SCP Section 7.1.5

Process Description: FRMG has created an Emergency response telephone and email tree. All appropriate personnel are included on this communication tree for immediate response in the event of an Emergency. The telephone/email tree will be divided into areas of expertise ensuring that the proper people are called and/or emailed for specific Emergency situations. The Department's Project Director, FRMG's Project Director, FRMG's Construction Safety Manager, the Department's Project Communications Manager, FRMG's Communications Manager and the Crisis Communications Team members are included on the phone/email tree for notification of any Emergency.

Front Range Mobility Group	Central 70 Project Draft Project Management Plan		
Document Owner:		Revision – 0	
Approved by:		Revision Date:	Review by:
Approved by:		Release Date: TBD	

1.1.q. Environmental Management

The following discussion details FRMG's key environmental management processes, which will be implemented throughout the Construction and Operation Periods of the Project. Implementation of these processes ensures Project compliance with all environmental laws, rules and regulations. The process flowchart presented below (**Figure 16**) generally outlines FRMG's key environmental planning and management processes for controlling site conditions and environmental compliance for the Project.

A summary description of FRMG's key environmental management processes is presented in **Table 13**, which corresponds to the process flowchart in Figure 16.

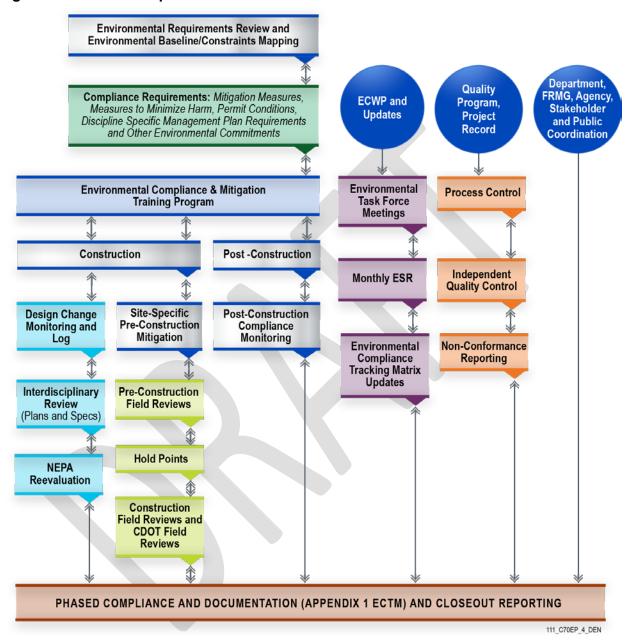
FRMG's Environmental Management will be led until two years after Final Acceptance by the Environmental Manager Dan Lowery. After Final Acceptance, this task will be led by the O&M Manager and the Project Manager.



FRMG's design provides unique advantages in respect to the protection of the environment. By providing additional green space with our ATC 65 and a re-location of the exhaust plenum away from the Swansea Elementary School, FRMG's design offers additional benefits to the community. In addition, by raising the profile of the lowered section with ATC 26, FRMG is able to minimize ground water impacts and reduce soil excavation volumes.

Central 70 Project			
Mobility Group	Draft Project Management Plan		
Document Owner:		Revision – 0	
Approved by:		Revision Date:	Review by:
Approved by:		Release Date: TBD	

Figure 16. Overall Compliance Process Flowchart



Front Range Mobility Group	Central 70 Project Draft Project Management Plan		
Document Owner:		Revision – 0	
Approved by:		Revision Date:	Review by:
Approved by:		Release Date: TBD	

Table 13. FRMG's Key Environmental Compliance Processes Summary

Compliance Requirements (Compilation and Tracking):

- Mitigation Measures (FEIS and ROD)
- Permit Conditions
- Discipline Specific Management Plan Requirements
- Other Environmental Commitments

Reference Location: ECWP Section 2.1.1 d, 2.1.1 e and Attachment 1

Process Description: Compiling and maintaining all the Project's environmental requirements in one location is a fundamental process in tracking environmental compliance. FRMG will address all Environmental Requirements and commitments in a detailed environmental compliance tracking effort (referred to as the Environmental Compliance Tracking Matrix [ECTM]) and provide updates to the Department during all phases of the Project. Environmental requirements and commitments include:

- FEIS mitigation measures
- Measures to Minimize Harm (ROD 1: Phase 1)
- Environmental permit conditions
- Discipline Specific Management Plan requirements
- Other environmental commitments prescribed in the Project Agreement and contract documents

The ECTM prescribes a "who-what-when-where and how" process of environmental compliance to be performed. The ECTM provides the following information, which is considered vital in successfully implementing, tracking, and documenting the progress and completion of all environmental requirements and commitments for the Project:

- FRMG staff member(s) responsible for implementation of compliance activities
- FRMG's means and methods to verify and achieve compliance during the Construction and Operating Periods
- Timeframes and reporting frequencies for each activity and location
- Documentation required to verify and confirm environmental compliance for each activity. The monthly update of the ECTM and submittal to the Department allows FRMG to communicate, collaborate and coordinate to address overall environmental compliance. The ECTM is appended to each monthly Environmental Status Report (ESR).

Environmental Compliance and Mitigation Training Program (ECMTP)

Reference Location: ECWP Section 2.1.1

Process Description: FRMG's ECMTP includes both environmental awareness training and resource-specific training. All FRMG personnel and construction management (e.g., project foremen, superintendents, project engineers), including Subcontractors, are required to complete the FRMG awareness training as part of the onboarding process for the Project and prior to working in the field. In addition, IQC inspectors, supervisory staff, and Independent Quality Control Manager (IQCM) will participate in the ECMTP. The EM will be the training lead for the ECMTP. Personnel performing specific assigned tasks affecting environmental compliance (e.g., air quality monitoring or management of hazardous substances) will be trained in the discipline specific plans, processes, and procedures. FRMG will report training information and attendance records monthly in the ESR to the Department. Attendance logs will be maintained within the Engineering and Laboratory Vital Information System (ELVIS) and Aconex. FRMG will revise the ECMTP



Central 70 Project Draft Project Management Plan

	<u> </u>	
Document Owner:	Revision – 0	
Approved by:	Revision Date:	Review by:
Approved by:	Release Date: TBD	

regularly to reflect the most current policies, rules, and regulations and will provide annual updates to the ECMTP to the Department for Acceptance after the end of each Contract Year.

Design Change Monitoring, Interdisciplinary Review, Environmental Review, and NEPA Reevaluation

Reference Location: ECWP Section 2.1.1 e and 2.1.1 f

Process Description: FRMG's interdisciplinary plan review processes will include environmental compliance reviews for individual plan sets to review original designs and identify design changes that could alter impact findings and/or corresponding mitigation measures or environmental commitments, and will define processes to determine the appropriate level of environmental review.

A summary of interdisciplinary review findings that require further action are included in the monthly ESR to the Department.

Environmental Field Reviews

- Pre-Construction Field Reviews
- Construction Field Reviews/Department Field Reviews
- Hold Points

Reference Location: ECWP Section 2.1.1 e, f and j

Process Description: FRMG will perform pre-construction reviews to ensure that environmental requirements and considerations are understood in the field before construction starts. Weekly field reviews will focus on active environmental compliance tracking, monitoring, and reporting, with the purpose of documenting compliance and/or nonconformance (and in the latter case, getting the Project back into compliance). Hold points will be planned for and implemented as construction progresses to ensure that work is performed with the QMP and the Project Agreement.

Monthly reviews with the Department will be held to verify key issues with Project management and leadership. Monthly field reviews also focus on making sure that the issues raised at Environmental Task Force meetings and during the weekly field reviews are appropriately addressed in the field.

Team Coordination and Communications

- Environmental Task Force Meetings
- Monthly ESR and Mitigation Completion Reports
- ECTM Updates
- ECWP Updates

Reference Location: ECWP Section 2.1.1. g and h, and Appendix 1

Process Description: FRMG's communication processes involve weekly Environmental Task Force meetings; consultation and coordination with the Department, FHWA, other Project stakeholders, and permitting agencies; design phase status reporting; construction Phase environmental field reviews; and Project record keeping. ESRs provides the primary means for communicating compliance status activities and updates, environmental issues, stakeholder and agency communications, and Environmental Task Force meetings. ESRs also will provide lessons learned during environmental field reviews and compliance management to improve monitoring and execution of compliance activities. The ECTM and Mitigation Completion Reports will be appended to the ESRs to provide a comprehensive status of all environmental requirements and commitments.

FRMG will update the ECWP annually or as a result of monitoring and improving the effectiveness of the Plan. For certainty, the Plan will be updated and submitted to the Department for Acceptance when new environmental compliance requirements for the Project are incorporated



Central 70 Project Draft Project Management Plan

	J	
Document Owner:	Revision – 0	
Approved by:	Revision Date:	Review by:
Approved by:	Release Date: TBD	

(e.g., through disciple specific management plans). Improvements to the environmental compliance process will be initiated immediately as needs arise.

Process Control and Independent Quality Control Programs (including nonconformance)

Reference Location: ECWP Section 2.1.1 f and Landscape Requirements

Process Description: FRMG's process control (PC) includes design- and construction-related procedures to assure that all activities related to environmental compliance are accomplished under controlled conditions and that the requirements for inspection and monitoring are followed. Design and construction Work Plans (where design and construction personnel review the requirements and identify the need for PC and Independent Quality Control [IQC] inspection, monitoring, and hold points) comprise a critical component of the PC and IQC activities in ensuring environmental compliance for the Project. FRMG's IQC will verify and document conformance with Environmental Requirements as part of environmental reviews and inspections. As part of the PC and IQC process, potential nonconformances with environmental requirements will be identified, documented, corrected, and prevented from recurring (by way of corrective and preventative action reporting) and will be included in the summary of findings in the ESR. A summary of the PC and IQC findings, including nonconformances, is included in the monthly ESR to the Department and reviewed via the established protocol defined in the Central 70 Project Quality Management Plans.

Compliance Management Means and Methods: Overall, and for Individual Technical Disciplines, during the Construction and Operating Period

Reference Location: ECWP Section 2.1.1.d and Appendix 1

Process Description: FRMG's ECTM includes means and methods for each Environmental Requirement. The ECWP describes detailed means and methods for individual technical disciplines. These methods include a variety of design, pre-construction, construction, and post-construction (operation and maintenance) compliance tracking and reporting techniques. When the Construction Work is considered complete, FRMG will provide a Mitigation Completion Report for Department review and Acceptance. The Mitigation Completion Report documents and certifies the completion of all Environmental Requirements applicable to the Construction and Operation Periods.

FRMG's EM Team will document and report environmental inspection/monitoring activities and results as prescribed in the ECTM to verify and confirm environmental compliance. Inspection and monitoring reports will be uploaded to FRMG's electronic records management system for receiving, storing, transmitting, and tracking documents, transmittals, submittals, and correspondence of quality records for the Project.

Some of the key environmental compliance technical issues that carry forward into the Operating Period include:

- Ongoing management of stormwater facilities, flows, and discharges, including meeting general water quality requirements and water treatment plant requirements
- Restoring disrupted natural areas and controlling erosion after Construction Work is completed
- Managing the potential for encountering Hazardous Substances in soils and groundwater
- Controlling fugitive dust in restoration areas and where new earthwork occurs from Renewal Work
- Proper assessment of potential environmental impacts and developing appropriate mitigation methods for incidents that may cause unanticipated problems (e.g., fuel spills)

Front Range Mobility Group	Central 70 Project Draft Project Management Plan			
Document Owner:		Revision – 0		
Approved by:		Revision Date:	Review by:	
Approved by:		Release Date: TBD		

The monthly update of the ECTM and submittal to the Department allows the Environmental Management Team to communicate, collaborate, and coordinate to address overall compliance. This ECTM is appended to each monthly ESR and Mitigation Completion Report.



Front Range Mobility Group	Central 70 Project Draft Project Management Plan		
Document Owner:		Revision – 0	
Approved by:		Revision Date:	Review by:
Approved by:		Release Date: TBD	

1.1.r Property Management

The following discussion addresses FRMG's property management activities and processes for acquired properties after acquisition and relocation has been completed and possession has been obtained. FRMG's Property Management Plan will provide the framework for the processes and corresponding procedures.

The purpose of the FRMG Property Management Plan (PrMP) is to address how property provided to FRMG will be secured, assessed, and processed so it can be used for construction of the Project. The PrMP will include all the required information in Schedule 18, section 2. The PrMP will be provided to the Department for Acceptance as an NTP1 Condition.

Below is Table 14, showing all the key processes included in the Property Management Plan (PrMP).

Table 14. Key Property Management Processes.

Property Management Plan Processes			
Security			Reference Location: PrMP Section 2.1.1.a

FRMG's initial processes for securing the ROW parcels include:

- Regular inspection and securing of properties to prevent and/or detect damage or unauthorized occupancy
- Installation of security fencing

FRMG will be responsible for reasonable safety measures when the Department provides the ROW parcels. These measures may include:

- Boarding up of windows and/or doors
- Posting No Trespassing signs
- Fencing the property
- Hiring security personnel for periodic inspections of the property
- Requesting additional drive-bys by the local police

Another indirect strategy for maintaining security and controlling site conditions is to quickly "get in and out" of ROW parcel areas.

Hazardous Materials Assessment	Reference Location:
	PrMP Section 2.1.1.c

FRMG's processes for hazardous materials assessment include:

- Reviewing the previously prepared Environmental Site Assessment (ESA)
- Preparing additionally required Structure Survey Assessment Plans and Reports

FRMG has reviewed the ESAs for the ROW parcels listed in Appendix A of Schedule 18 and the Project reference documents. FRMG has also reviewed the subsequently prepared Site Investigations where the ESA indicated potential for encountering contamination to determine the nature and extent of the contamination, if any. As part of



Central 70 Project Draft Project Management Plan

Document Owner:	Revision – 0	
Approved by:	Revision Date:	Review by:
Approved by:	Release Date: TBD	

the final PrMP, the Structure Survey Assessment Plan (SSAP) procedures for completing building and structure surveys for asbestos containing building materials (ACBMs), lead-containing paint (LCP), lead-based paint (LBP), and universal wastes or other RHM will be included. FRMG will implement the SSAP prior to conducting any work that could disturb ACBMs, LBP, LCP, universal waste, and regulated materials. The PMP will also comply with the Materials Management Plan for the Project.

Subsequent to the preparation of the SSAP, and prior to the abatement or demolition activities, FRMG will prepare and submit to the Department for Acceptance a Structure Survey Assessment Report (SSAR) for each of the ROW parcels, including the abatement requirements.

Stormwater Management Improvements

Reference Location: PrMP Section 2.1.1.g&h

All field activities will be conducted in conformance with the Stormwater Management Plan (SWMP) for the Project. The primary objectives of stormwater/erosion controls (SW/EC) to be used for this portion of the Project are:

- Control the spread of contamination during abatement and construction activities
- Maintain stormwater run-on/run-off within the property boundaries
- Provide SW/EC inspection and reporting requirements
- Identify locations and methods of construction of SW/EC improvements and their maintenance

FRMG will establish waste container storage areas, secondary containment areas (where required), maintenance and/or equipment lay-down areas, and stockpile/load-out areas as identified in the SWMP.

FRMG will install/construct all SW/EC improvements in locations identified in the SWMP and associated design drawings. SW/EC measures will be installed around identified areas and/or structures **prior to the start** of any intrusive demolition and/or soil activities in the field. In addition to installing the SW/EC improvements identified in the SWMP or design drawings, we will:

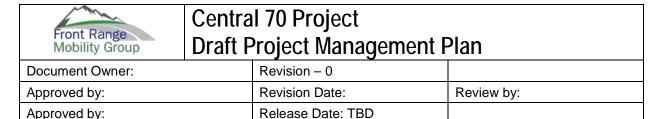
- Evaluate each property prior to field activities and during field operations to determine whether stormwater and erosion control improvements or measures are necessary
- If such improvements or measures are necessary, we will establish these additional run-on/run-off controls within each Work area, maintenance/lay-down areas, and hazardous material storage areas

Demolition

Reference Location: PrMP Section 2.1.1.i

FRMG's processes relative to demolition include:

- Ensuring that all abatement of identified recognized hazardous materials in and on buildings or structures has been completed
- Ensuring that all utilities have been disconnected and all SWMP improvements are in place



- Submitting a Demolition Permit and preparing a Demolition Plan
- Preparing and submitting demolition-related permit applications for approval

FRMG will remove, abate, segregate, and dispose of all waste generated as part of demolition of any buildings or other structures in accordance with Environmental Law.

A Demolition Permit will be obtained from CCD and/or Colorado Department of Public Health and Environment (CDPHE) describing proof of notification of adjoining property owners, disconnection of utilities, written verification of termination of utility service, and proof of approval from CDPHE. If asbestos is discovered, FRMG will conduct abatement in accordance to CDPHE's Colorado Regulation 8.

State and CCD agency approvals for demolition include City and County of Denver's Landmark Preservation, Forestry Department, and Denver's Water and Wastewater Management Divisions.

A Demolition Plan will be prepared in accordance with OSHA demolition regulations prior to demolition of any buildings or other structures.

Debris Removal		Reference Location:
		PrMP Section 2.1.1.i

The processes for debris removal include the means and methods for regulated and nonregulated materials, as well as salvageable material and material that may be subject to reuse, recycling, or salvage. Generally:

- Nonregulated materials can remain in the building during demolition and removed and disposed of as construction debris
- Regulated material will have been removed and disposed of in accordance with the demolition plans and local, state and Federal regulations
- Salvageable and recyclable material will be removed and diverted (in accordance with FRMG's Construction and Demolition Debris Management Plan) for reuse

Acquiring Additional ROW & Temporary Easements	Reference Location:
	PrMP Section 2.2.1.a.i
	& Section 2.1.1.a.ii

Additional right of way and temporary construction easements will be acquired pursuant to the provisions defined in Schedule 18, Subsection 3, of the Project Agreement. FRMG has contracted with a CDOT-certified right of way consulting firm, TRS Corp., to include a CDOT-certified right-of-way manager, Bradley Rodenberg.

Acquisition activities, and relocation assistance if required, will conform to the standards prescribed in the CDOT Right-of-Way Manual for right-of-way plan preparation, appraisals, review appraisals, negotiations, relocation, closings, and condemnation (if required). FRMG will develop a matrix of information flow and approvals between its right-of-way team and the Department's right-of-way staff, identifying milestones and deliverable response times. FRMG will identify the critical path within its construction schedule and devise a parcel specific priority schedule for Additional Right of Way.

Front Range Mobility Group	Central 70 Project Draft Project Management Plan		
Document Owner:		Revision – 0	
Approved by:		Revision Date:	Review by:
Approved by:		Release Date: TBD	

Regarding right-of-way parcels for which negotiations have not been initiated, nor parcel boundaries defined until final design, FRMG will accelerate the depiction of temporary easement exhibits and right-of-way plan updates to incorporate FRMG's temporary construction workspace requirements. Working cooperatively with CDOT's permanent right-of-way acquisition activities (when possible) will compress the schedule to secure construction easements, provide continuity with the affected property owners for the acquisition process, and provide for prompt access to the temporary workspace for construction in concert with CDOT securing the permanent right of way.

Conformance with CDOT ROW Manual

Reference Location: PrMP Section 2.2.1.a.iii

FRMG will conform to the standards to acquire Additional Right of Way prescribed within the Uniform Act, CDOT Right-of-Way Manual, Titles 24 and 38 of the Colorado Revised Statutes, and with the procedural requirements of CDOT and the Transportation Commission to secure Additional Right of Way subsequent to the *Amerco Real Estate* litigation.

Process for Site Clearing

Reference Location: PrMP Section 2.2.4

The processes for site clearing after abatement and demolition of ROW parcels generally include backfilling basements or site depressions and grading the site to drain. As described above, the City's Forestry Department will be consulted as a requirement of the demolition permitting process. If deemed necessary by the Forestry staff, a city-certified arborist is required to consult during the site clearing and reclamation process. Based on the Demolition Plan and final design for the Project, the site would be reclaimed and either capped with pavement or hydroseeded. SW/EC improvements will continue to be maintained during the reclamation/restoration period.

Process for Cleanup of Building Structures and Property Improvements

Reference Location: PrMP Section 2.2.4

All Building Structures and Property Improvements will not be used during any phase of construction and will be demolished. Demolition process has been described above.

Front Range Mobility Group	Central 70 Project Draft Project Management Plan		
Document Owner:	2.4	Revision – 0	14.1
Approved by:		Revision Date:	Review by:
Approved by:		Release Date: TBD	

1.1.s. Disadvantaged Business Enterprise, Emerging Small Business, and Workforce Development Program Management

FRMG's DBE/ESB and Workforce Development efforts will be led by the Civil Rights Program Manager, Reggie Gamlin. Reggie will be supported by Small and Disadvantaged Business Participation (SDBP) Coordinator Tamaka Thornton and FRMG's Workforce Development Coordinator George Hanible.

Table 15 below addresses FRMG's Disadvantaged Business Enterprise (DBE), Emerging Small Business (ESB), and Workforce Development program processes throughout the Construction Period and Operating Period of the Project pursuant to the Project Agreement requirements as appropriate for the respective Period. FRMG's Small and Disadvantaged Business Participation Plan and Workforce Development Plan provides the framework for the process and corresponding procedures.



Already during the Proposal Phase, FRMG has held multiple outreach events. As an example, to maximize the number of potential DBE and ESB Partners, FMRG had a workshop with Vertical Contractors to explore potential opportunities on the Central 70 Project. As a result, and additional outreach, FRMG has already identified 80 interested vertical contractors licensed as ESB/DBE in Colorado

Table 15 Key Processes: DBE, ESB and Workforce Development

Small and Disadvantaged Business Participation Plan					
Small Business Team Members Reference Location: SDBPP Section 1.a					
Description: FRMG's Civil Rights Program Manager (CRPM) and Small and Disadvantaged Business Participation Coordinator will execute and continue to develop a comprehensive and innovative program in support of the DBE/ESB goals. This Manager's tasks include seeking out interested firms, responding to queries, meeting on a regular basis with the Department, and submitting all required reporting.					
Good Faith Effort Process: To expand the pool of DBE/ESB Reference Location: SDBPP Section 2.c					
Description: FRMG will work with all local owner agencies — including the CDOT, CCD, and RTD — to engage with DBE/ESB firms that best fit with the design and construction					

and RTD — to engage with DBE/ESB firms that best fit with the design and construction opportunities on this Project. This will enable opportunities across the DBE/ESB community. In particular, FRMG will utilize CDOT's Small Business Collaborative Forums (Construction and Professional Services) to share information about opportunities to participate on the Project. The process for engaging with local owner agencies includes the CRPM communicating with proper channels and including RTD and CCD's respective DBE/ESB directories, as well as utilizing CDOT's Small Business Collaborative Forums (Construction and Professional Services), to share information about opportunities to participate on the Project.

Central 70		roject		
Front Range Mobility Group	Draft Project	t Managen	ment Plan	
Document Owner: Revision		n – 0		
Approved by:	Revision	n Date:	Review by:	
Approved by: Release		e Date: TBD		
Creating Smaller Scope Packages: To allow for more opportunities for participation.			Location: ctions 2.c and	

Description: FRMG will create scope packages that will be sustainable for DBE/ESB-certified firms and post these packages to iSqFt, a software as a service (SaaS) solution our team will use to connect with prospective Subcontractors. This process describes the steps to be utilized by members of the estimating team to solicit certified firms with invitations to bid. These steps include auditing and identifying areas where DBE/ESB participation can be added, using a list of certified firms from www.coloradodbe.org and www.coloradodbe.org and sending scope packages that include drawings, quantities, special provisions, and a cover letter with scope-related information to interested firms.

Determining Firm Capability: To diligently vet DBE/ESB certified firms.

Reference Location: SDBPP Section 2.c

Description: FRMG will diligently vet DBE/ESB-certified firms for each scope of Work by requesting company information that includes preferred scopes of Work and areas of expertise, North American Industry Classification System code, bonding and financials, work history, and past experience and safety and quality program. FRMG's outreach staff will use a questionnaire to capture this information, sending it out via DBE/ESB databases and our estimating team's own lists. In addition, FRMG's outreach staff will follow up with an in-person, one-on-one interview to ensure we have accurately communicated the scope of Work and requirements for the position, and that the company understands the risks associated with the scope. FRMG will also direct firms to make use of Connect2DOT's Transportation Leading Edge Program and the United States Department of Transportation's Bonding Education Program.

Educating Firms on Eligibility Requirements: To assist firms in certification process

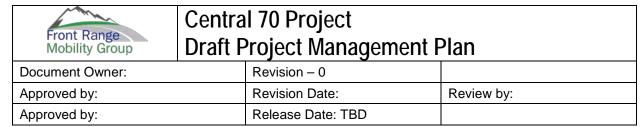
Reference Location: SDBPP Section 2.c

Process: FRMG will promote and assist companies, as needed, that are in the process of obtaining certification, or those companies already certified as a DBE or ESB and can qualify for an additional classification. FRMG will work with the Department and other organizations in providing the resources needed for firms to achieve certification.

Trucking Consortium: To expand pool of DBE/ESB certified firms to perform scope

Reference Location: SDBPP Section 2.c

Description: FRMG will contact certified DBE/ESB trucking firms within a reasonable range of the Project to determine their interest in providing trucking services for the Project. If a firm is interested and can meet the required insurance, the firm will be included in a pool of available trucks, per the type of trucks and/or trailers owned or to which they have access, and the rates they charge for these units. These resources will be entered into a database managed by a central dispatcher who will work side by side with FRMG's field contracting team. Upcoming trucking needs determined by field supervision will be relayed to the dispatcher as they arise. The dispatcher will call the firms to verify truck availability and allocate the work opportunities on a fair basis that



spreads the work among the pool of responsive DBE/ESB trucking companies. We will use a local hire for the recordkeeping functions for the consortium.

Outreach Events: To communicate opportunities with DBE/ESB community

Reference Location: SDBPP Section 2.d

Description: FRMG will hold:

- An initial outreach event to introduce the Project itself
- Additional outreach events for each scope that comes out and for potential additional Work in the near future
- An outreach event that features face-to-face, one-on-one meetings with DBE/ESB firms, based on the highly effective United States Department of Transportation program Prime Connections

We will also work to benefit the community during these outreach events by holding clothing, toy, and school supplies drives, as well as other fundraising opportunities. FRMG also will partner with local organizations to advertise upcoming opportunities to participate on the Project.

Mentor-Protégé Program: To provide comprehensive mentoring and technical assistance to DBE/ESB firms on the Project

Reference Location: SDBPP Section 2.d

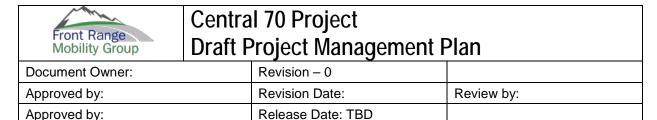
Description: FRMG will select DBE/ESB firms that have the desire to enhance their business through a Mentor-Protégé Program. FRMG will conduct one-on-one interviews to establish a DBE/ESB firm's desire to participate in a Mentor-Protégé Program. In addition, FRMG will conduct educational outreach events to explain and evaluate the needs of the DBE/ESB firms that wish to engage in a Mentor-Protégé relationship. During this process, FRMG will help DBE/ESB firms identify their strengths and weaknesses to customize our approach to the Mentor-Protégé Program to best fit their business growth goals.

Advertisements: To solicit bids from DBE/ESB firms via	Reference Location:
iSqFt	SDBPP Sections 2.c and
	2.d

Description: FRMG will provide DBE and ESB firms with the bidding information, including solicitations, plans, specifications, and requirements of the contract necessary to bid on the particular scope of Work. This information will be distributed via iSqFt, email, fax and/or the United States Postal Service in a timely manner to ensure the DBE/ESB firm has a full understanding of the prospective bid and a maximum opportunity to participate in the solicitation.

Unbundling Work: To establish more opportunities for	Reference Location:
participation	SDBPP Section 2.d

Description: FRMG will select scopes of the Work to be performed by DBE/ESBs to increase the likelihood of maximizing DBE/ESB participation. To promote opportunity and participation, FRMG will, when appropriate, select DBE and ESB companies for Work



packages even when FRMG has the capacity to do the Work itself. DBE/ESB Work packages will be developed based on our understanding of capabilities available in the community and on our need for support. It is critical to identify portions of the Work that can be performed by these firms. Contract packages offering potential application of services available from the DBE/ESB community will be structured to maximize participation.

Monitoring and Tracking: To increase participation toward reaching the DBE/ESB goals

Reference Location: SDBPP Section 2.e

Description: FRMG will incorporate the tools provided by the Department for this Project. These include:

- 1. LCPtracker, a CDOT program we will use based on direction from the Department
- 2. B2Gnow, a tracking tool to coordinate DBE/ESB participation

LCPtracker and B2Gnow let us track DBE/ESB contract awards to design and construction firms, amounts paid and claimed for each DBE/ESB Subcontractor and/or DBE/ESB vendor, progress toward achieving DBE/ESB Subcontractor Goals, and other DBE/ESB good faith efforts as they pertain to the Project. In addition, we will use JD Edwards software to assist us internally in tracking and monitoring DBE/ESB participation.

Personnel Training: To educate field staff on DBE/ESB requirements

Reference Location: SDBPP Section 2.e

Description: FRMG will train our personnel on Commercially Useful Function (CUF) and 49 CFR 26 requirements on the Project so Project team members who may interact with the DBE/ESB program and Subcontractors can identify red flags and navigate problems should they arise. Disciplines that would work with DBE/ESB firms include estimating, engineers, accounting, administrative, and procurement. Our training program for personnel will be designed for specific disciplines. The program entails education about what DBE/ESB firms are, why compliance is important, good faith efforts for the term of the Project, the definition of CUF, and general red flags to watch out for. A sample CUF training presentation can be found in Attachment C.

Prompt Payment: To accurately and promptly allocate Subcontractor payments

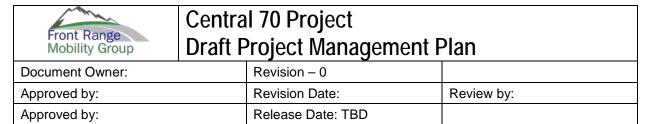
Reference Location: SDBPP, Section 3.a

Description: FRMG will comply with all prompt payment requirements for the Project and will use the electronic prompt payment system B2Gnow.

Bonding and Insurance: To mitigate barriers to DBE/ESB participation and assist firms in participation

Reference Location: SDBPP Section 3.b

Description: Through training, mentor-protégé relationships, and technical assistance, FRMG will help overcome barriers to participation for these firms and build their capacity to succeed, both on this Project and in the future. Our team offers educational seminars and options for bonding capacity to mitigate barriers to DBE/ESB participation.



Connect2DOT: To disseminate invitations to bid and advertise events and participate in the Transportation Leading Edge Course

Reference Location: SDBPP Section 3.c

Description: FRMG will advertise outreach events through Connect2DOT, Hispanic Contractors of Colorado, and Black Construction Group, as well as other local resources, to reach the entire DBE/ESB community. We will also work hand in hand with the staff at Connect2DOT to make sure we are taking advantage of any opportunity to present at other agency functions and Connect2DOT training sessions. FRMG's CRPM and our outreach staff will work closely with Connect2DOT Transportation Leading Edge Course program staff. We will develop, along with the Small Business Development Center, an appropriate curriculum that combines FRMG's team experience, an understanding of the Project, and the needs of participants in the seven-week Connect2DOT program.

FRMG will provide to Connect2DOT a monthly list of upcoming subcontracting opportunities and events. This information will be submitted to Connect2DOT no later than one week prior to the deadline for distribution of the newsletter. These will detail scopes of Work, qualification requirements, agendas for events, and contact information for the CRPM and Small and Disadvantaged Business Participant (SDBP) Coordinators. In addition, we will provide a section entitled "What's New on Central 70," which will detail Project progress, upcoming Work, and other information specific to the Work on Central 70. In this way, the DBE/ESB community can stay well informed about the Project.

Small Business Collaborative Forum: To provide updates and maintain consistent contact with the Office of Civil Rights headquarters

Reference Location: SDBPP Section 3.c

Description: Project updates will be regularly brought to the Department's quarterly Small Business Collaborative Forums. FRMG members who will regularly attend include the CRPM SDBP Coordinators, as well as members of the design and construction teams. We will maintain consistent contact with the Office of Civil Rights headquarters to offer agenda items for each quarterly meeting.

Workforce Development Plan

Workforce Recruiting: To grow the available pool of available journeyman-level craft positions

Reference Location: WDP Section 1.c

Description: At least one month prior to the date for the Acceptance of applications for apprenticeship or other training by any recruitment source, written notification will be sent to the below organizations describing the openings, screening procedures, and tests to be used in the selection process.

FRMG will partner with organizations that have already done an extensive amount of outreach and have ample tools and resources in place to assist in building and recruiting the workforce for this Project. Such organizations include:

Associated General Contractors

Colorado Contractors Association

Front Range Mobility Group	Central 70 Project Draft Project Management Plan		
Document Owner:		Revision – 0	
Approved by:		Revision Date:	Review by:
Approved by:		Release Date: TBD	

Build Colorado (Construction Careers Now!)

Community College of Denver

Colorado Construction Institute

Construction Industry Training Council

FRMG will refer employees as needed to the following resources:

- Denver Housing Authority Community Services
- Aurora Housing Authority
- MiCasa Resource Center
- Career Connect
- Mile High 2-1-1
- e-Colorado
- Arapahoe Douglas Works
- Colorado Department of Labor and Employment
- Denver Human Services
- Community Reentry Project
- Community Reentry Center
- Volunteers of America

Advertising: To highlight upcoming opportunities to participate on the project

Reference Location: WDP Section 1.c

Description: All job openings through FRMG and Subcontractors will be advertised with Department-approved workforce development organizations for seven calendar days before job openings will be advertised through other resources, such as those listed in the tables above. Advertisements will list upcoming scopes of work to which prospective employees can apply and provide contact information for the CRPM for additional information. They also will include FRMG's website URL for additional information and contacts, along with pertinent deadlines for application. Advertisements will be written in both English and Spanish.

Entravision Partnership: To utilize Spanish TV and radio stations

Reference Location: WDP Section 1.c

Description: FRMG will engage with Entravision to feature a series of regular news segments weekly and monthly on Univision Colorado (Channel 50) and on the Despierta Colorado (translation: "Wake Up Colorado") TV program. FRMG, in cooperation with Entravision, will engage the community within the Project footprint through promotions, radio spots, and television spotlights in the neighborhoods. Also, all Project press/traffic releases will be featured on both radio and TV. FRMG will sponsor and promote job fairs for the Workforce Development program, as well as outreach events for DBE/ESB firms, community meetings and other events, in concert with Entravision.

Using Other Communication Approaches: To touch prospective employees through various advertising means

Reference Location: WDP Section 1.c



Central 70 Project Draft Project Management Plan

	<u>, </u>	
Document Owner:	Revision – 0	
Approved by:	Revision Date:	Review by:
Approved by:	Release Date: TBD	

Description: Flyers will be developed by the CRPM and will highlight that FRMG is "An Equal Opportunity Employer." Flyers will list upcoming scopes of work to which prospective employees can apply, provide contact information for the CRPM for additional information, include FRMG's website for additional information and contact, and include pertinent deadlines for application. Flyers will be written in both English and Spanish.

At schools, flyers will be posted on bulletin boards, as well as sent home with children in their backpacks. We will work with Denver Public Schools to approve these flyers to be posted on online bulletin boards, where parents can go online to check announcements.

P3 Developer Internship: To provide a development opportunity to talented Colorado students

Reference Location: Figure 2.1.5-2. of Part 5 in 2.1 Technical Proposal

The Developer will provide an internship program for 3 undergraduates (rising senior) or graduate Construction Management / Engineering students within the Developer's organization during the Construction Period with a 12 weeks length. This provides a foundation for future opportunities on the Project, in Colorado, and across the US to manage P3 projects with a Developer's perspective.

Outreach and Recruitment: To develop partnerships with local resources

Reference Location: WDP Section 1.c

Description: Through a computer at our on-site office, partnerships with community-based organizations, and outreach events, we will recruit interested candidates for employment. Opportunities for job seekers on the Project also will be posted to Connecting Colorado, the Colorado State Department of Labor's job board. Information about upcoming opportunities and outreach events will be provided through each of the Denver City Council members' individual newsletters, and through the City of Aurora's "News Aurora" newsletter.

Utilizing Subcontractors to Achieve Goals: To engage with Subcontractors to achieve Construction Period Goals

Reference Location: WDP Section 1.d

Description: FRMG will engage with Subcontractors to achieve the Construction Period On-the-Job Training (OJT) Goal and Local Hiring Goal through a flow-down process. , first-tier Subcontractors include Kraemer, BTC, IHC and WL, who are currently implementing similar measures on other projects throughout Colorado to reach Construction Period OJT and Local Hiring Goals.

FRMG will work with Subcontractors to develop financial incentives toward assisting our team in achieving the Construction Period OJT Goal and Local Hiring Goals. We will establish a range of percentages for the Subcontractors to meet or exceed and the incentive will be commensurate with their achievement. FRMG will submit these terms to the Enterprises for Acceptance prior to execution of the relevant subcontract.

Utilizing High School Outreach Programs: To increase employees' knowledge and skillset

Reference Location: WDP Section 1.e



Document Owner:	Revision – 0	
Approved by:	Revision Date:	Review by:
Approved by:	Release Date: TBD	

Description: FRMG will engage with both the Denver Public Schools CareerConnect Program and Corporate Work Study Program (CWSP) at Arrupe Jesuit High School. FRMG will participate in the CareerConnect program, particularly the EngineeringConnect track. FRMG will work with the CareerX Industry Exploration Program and the CareerCoach Mentoring Program.

In addition, FRMG has committed to being a Corporate Work-Study Program (CWSP) partner for Arrupe Jesuit High School. FRMG will contract with Arrupe Jesuit's CWSP to fill full-time, entry-level jobs in our Project offices.

Additional high school outreach programs include implementing the successful Build-a-Bridge Program, developing additional opportunities in concert with high school administrators, and structuring a scholarship program.

Skilled Craft Training Program: To increase employees' knowledge and skillset

Reference Location: WDP Section 2.a and 2.b

Description: FRMG's OJT program is based on the successful program established by Colorado Contractor's Association (CCA), and our team will partner with CCA to further develop and expand the program to meet the Construction Period OJT Goal. FRMG will administer this program on-site and insert trainees on to the various work crews on-site. The four Project-specific "Skilled Craft Training Program" areas are:

- 1. Hauling Units/Truck Driving Units
- 2. Heavy Equipment Operators and Mechanic
- 3. Structures Work
- 4. General Laborer/Entry-Level Craft

Training will be focused on teaching the skills required to perform various job functions, as well as other skills to gain employment and retention in the industry not only for this Project but future career opportunities. In addition to prospective or newly hired employees on to the Project, FRMG's Workforce Development Coordinator will screen current employees for potential enrollment in the OJT program.

Employees who complete and graduate from one track of the OJT program can enroll in another aspect of the program. Additionally, should an employee join the Project late in the lifetime of construction, training credits can be transferred to the next project the employee works on.

Monitoring: To track OJT hours accurately Reference Location: WDP Section 2.c

Description: The CRPM's team will monitor and record hours worked and compare these to the hours left on the Project to ensure the team is tracking toward the training goal. FRMG will submit the Federal OJT Monthly Reporting Form to the Department's Office of Civil Rights. The monthly reporting form will comprise information from the tracking report and it will include the total labor hours expended on the Project to date, along with a list of trainees/apprentices including full name, employer, work code, start date, skilled craft program registered (with verification of enrollment), pay rate, total hours worked to date

	Front Range		Il 70 Project Project Management P	llan	
	Mobility Group	Diaitr	, ,	lall	
	cument Owner:		Revision – 0	Devilenchen	
	proved by:		Revision Date:	Review by:	
Ар	proved by:		Release Date: TBD		
	on the Project, and s certifying its accurac	•	s full name. The report will inclu	ide FRMG's representative	
All	eviating Barriers: To	invest in	prospective employees	Reference Location: WDP Section 2.c	
	Description: FRMG has identified several major barriers for prospective employees, and it will provide a resources list to all superintendents and foremen to let them work with individuals they believe need assistance. These field personnel also will be directed to refer employees to the Workforce Development team for assistance.				
	Focusing on Returning Veterans: To assist veterans with resources and job placement Reference Location: WDP Section 2.c				
Description: FRMG's Workforce Development team will connect prospective employees who are veterans with resources that include job search assistance, as well as preemployment and job preparedness. FRMG will put an emphasis on considering veterans for placement on the Project by partnering with the Colorado Department of Labor & Employment's Veterans Employment Program to communicate and engage with job-seeking veterans.					
Graduating Participants: To assist trainees in completing the program Reference Location: WDP Section 2.d					
	and foremen, will be program. Individual t more than three train	tasked to grainees will nees to one	sonnel on FRMG's project team guide, assist, and encourage ea I be paired with an appropriate e mentor, who will check in with per amount of training and oppo	ach trainee to complete the mentor, in a ratio of no them regularly to make	

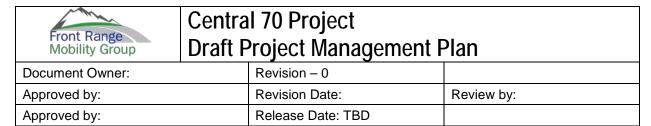
program. Mentors will meet with trainees during toolbox meetings, normally held first thing on Monday mornings, and provide guidance and assistance as needed.

Recovery Methods: To recover in the event the Construction	Reference Location:
Period Goal is not being met	WDP Section 2.f

The CRPM and his team will monitor and record hours worked and will compare these to the hours left on the Project to ensure the team is tracking toward the training goal. Through continuous, diligent, and accurate monitoring, our team can receive early warning and see any trends that require immediate attention. FRMG will host progress meetings, working hand in hand with the Department to keep lines of communication transparent and open. FRMG also has meetings in place, including the Lead Contractor monthly meeting, that will allow Key Personnel and decision-makers to discuss progress toward overall goal attainment.

Meeting the Local Hiring Goal: To target local areas for	Reference Location:
recruitment and offer resources for job placement	WDP Section 3.a

Description: FRMG's targeted Local Hire individuals include current residents who have lived within the geographic areas listed above for at least 60 consecutive calendar days; former residents who lived within the geographic areas listed above for at least 180



consecutive calendar days, provided that their residency ended no more than one year prior to the agreement date; and displaced residents who were subject to right-of-way relocation. FRMG will collect information about the applicant's residency, ethnicity, and household income (asked as a multiple-choice question). FRMG's CRPM will coordinate with the Project Communications Manager to identify opportunities for employees' families to participate in events sponsored and hosted by the Project.

Monitoring and Tracking: To recruit from construction footprint

Reference Location: WDP Section 3.c

Description: FRMG will engage with both the human resources and payroll departments to track the Local Hiring Goal, by using JD Edwards software not only to engage in standard payroll procedures, but also to assist in tracking an employee's hours once they have been accepted on to the Project workforce. Time sheets, check-ins with a supervisor, or hours tracking through an internet portal (depending on the job performed) will go toward monitoring and tracking hours toward the Local Hiring Goal.

Local Hire Compliance Check: To ensure employees comply with residency requirements

Reference Location: WDP Section 3.d

Description: FRMG will periodically check in with our local hires to ensure they are still meeting residency requirements to have their hours counted toward our team's goals. The CRPM and his team will monitor and record local hire hours worked; each month, they will compare these to the progress against target annual hours, as well as hours left on the Project, to ensure the team is tracking toward the Local Hire Goal. Our early warning system will immediately alert us if we are not on track for meeting our goal. In this way, FRMG will identify any trends immediately that need to be rectified and implement proper measures to recover toward our goals. The Department also will assist in ensuring compliance with the residency requirements and participation toward the Local Hiring Goal. The Department will provide Acceptance for proposed local workers whose following submittals are deemed satisfactory.

Updating the Workforce Development Plan: To maintain most up-to-date version of document

Reference Location: WDP Section 4

Description: FRMG will update the WDP and submit to the Department for Approval no later than 30 Calendar Days prior to the commencement of each Contract Year. Monthly reports, semi-annual reviews, and other periodic checks will alert FRMG when the WDP will need to be updated.

After Substantial Completion FRMG will continue its Work Force Development and DBE/ESB efforts under the leadership of the O&M Manager; and transfer the core idea and mentality of above outlined program into the Operating Period to ensure compliance with the Department's long-term DBE/ESB and Workforce Development Goals.

Front Range Mobility Group		Il 70 Project Project Management F	Plan
Document Owner:		Revision – 0	
Approved by:		Revision Date:	Review by:
Approved by:		Release Date: TBD	

1.1.t. Schedule Work Management

The Schedule Work Plan addresses all aspects of scheduling the Work and assigns responsibilities to positions within the Developer's organization. This Schedule Work Plan includes the overall approach of scheduling the Construction Work and is consistent with the FRMG Proposal Schedule. The Schedule Work Plan will be submitted for Acceptance by the Department, prior to the issuance of NTP1.

Development, Review, and Coordination with the Department for Approval of the Project Schedules.

FRMG has developed a comprehensive Project Schedule, covering all technical aspects required by the Project. FRMG has used Primavera P6 scheduling software to develop the Project schedule, with collaboration of different disciplines to create a realistic plan to build and track the Project progress.

The Draft Baseline Schedule was developed in accordance with Section 3, Schedule 8. As part of the Project schedule, we have included the Key Milestones and activities up to WBS Level VI. To create this schedule, the activities shown in **Figure 17** leading to the Project Baseline Schedule have already taken place during the Proposal preparation process.

The draft Baseline Schedule submitted as part of Appendix C of the Technical Proposal meets all the Baseline Schedule requirements, and as further detailed in our Draft Schedule Narrative Report. The Schedule is a CPM Schedule detailing the Developer's Activities for the Project from NTP1 through Final Acceptance. It includes our planned execution of the Work in accordance with the Project Agreement. As part of its schedule development, FRMG has considered seasonal and weather limitations, coordination with Utility Owners, Railroads, environmental concerns, right of way, traffic limitations, Department and Local Agencies, and Subcontractor and Supplier resources.

The FRMG plan for construction was developed with the goal of optimizing the overall Project and minimizing impacts to the traveling public, stakeholders, and the community during construction. Thus, our Baseline Schedule was developed to address the most critical schedule elements of the Project, including coordination and review with the Union Pacific Railroad, Utility Owners, and Local Roadway and CDOT Roadway restrictions.

We have identified all closure restrictions within the Project Agreement and tie these to relevant activities to ensure full compliance with the Project Agreement in our Proposal Schedule. Our Baseline Schedule also integrates constraints related to timing and volume of Reviewable Deliverables, including with respect to the type (discipline) of each. In short, adequate timing and buffer for long lead items that impact our critical path will ensure that unforeseen issues and delays do not impact our ability to maintain our Key Milestones.

After Notice of Award, FRMG will work with the Department in a collaborative and open meeting format to review the Baseline Schedule and further describe the FRMG approach, schedule deliverables, assumptions, key drivers and format. As part of the discussions, FRMG will record Department feedback and develop action items that will be reflected in a revised Baseline Schedule.

Central 70 Project Draft Project Management F		Plan	
Document Owner:		Revision – 0	
11 7		Revision Date:	Review by:
		Release Date: TBD	

As an approach to managing the quality of the schedule, FRMG has utilized Acumen, an advanced analytics software, to analyze the draft schedule and give us insight for improving the health of the Baseline Schedule. We will use this tool, along with discussions with the Department, to finalize the Baseline Schedule.

The Department will have specific Approval for all activities and durations that represent Department actions or commitments and those items will not be modified without further Department approval. Any revisions by the Department to the submitted Baseline Schedule will be incorporated and submitted as the final Baseline Schedule for Approval prior to the issuance of NTP1.

During the Construction Period, the Project Schedule will be used a part of the process of developing the Monthly Progress Schedules submitted for Acceptance, including the 60-day and 90-day look-ahead schedules, physical status of the Work, actual progress compared to planned progress, three-week schedule, the weekly schedule review process, and all other requirements of Schedule 8. The monthly Progress Status Meetings, held in conjunction with the Monthly Progress Report, will be key to maintaining open lines of communication with the Department on schedule progress. The FRMG team believes that working together with the Department will help the Project to identify and mitigate any conflicts, improve coordination, and build good relationships over the life of the Project

Developer's Organizations

The Lead Scheduler is a critical position reporting to the Deputy Design-Build Manager as shown on the organization chart in Section 1.1.a – Figure 1 The Lead Scheduler will be an experienced scheduler in complex P3 projects. This individual will manage the integrated design and construction schedule, which begins with the submittal review process the day after the Preferred Proposer is announced. That person also will refine and implement, along with the schedule team, our quality control processes based on best practices and standards to ensure schedule consistency across the WBS sections. The Lead Scheduler also will engage in coordination for the Project team and will oversee the development of reporting that effectively communicates all critical schedule elements. That information will be shared in the FRMG Weekly Schedule Update Meetings as further described below.

Primary FRMG Positions:

- The Lead Scheduler will certify that all Project Schedules and time impact analyses are "true and accurate based on information currently known" and that they "meet the requirements of the Project Agreement".
- The Schedule Technicians will support the Lead Scheduler on the implementation and data collection of the information pertaining to the Project updates and assuring that the defined processes are followed.
- Progress of the construction work will be provided by the Area Project Engineers or Area Managers to the schedulers weekly.
- The Deputy Design Manager Production will be responsible for gathering and providing updates to the design schedule.

Front Range Mobility Group	Central 70 Project Draft Project Management Plan		
Document Owner:		Revision – 0	
Approved by:		Revision Date:	Review by:
Approved by:		Release Date: TBD	

 From the quality side, the PQM, IDQM, IQCM, and other quality personnel appropriate to a particular point in the Project will attend the Weekly Schedule Update Meeting, where upcoming activities that require their involvement will be addressed.

Figure 17 below shows an example of the update information being provided to the schedule team.

Figure 17. Schedule Update Input



Following the process outlined in the QMP, the Quality Management Hold Points will be identified to ensure that the work product conforms to the specifications outlined in the design and QMP. These Quality Hold Points may be identified either through the Short Interval Schedule or directly through activities in the P6 schedule, depending upon the scope of work and testing requirement.

Short Interval Schedules will provide a vital link between the Project Schedule and the field personnel assigned to execute the work. They will provide an accurate detail of the timing and sequence of events necessary to complete the work, and will be used to tightly schedule and coordinate the work. The Short Interval Schedules will be developed in a timely fashion, well ahead of the work, and they will set realistic, achievable goals for all project participants. Additionally, they will be used to document when the Work is completed.

Updating and Maintaining the Project Schedule

Maintaining the Project Schedule is an ongoing process from the start of the Project through Final Acceptance. FRMG's staff of schedulers assigned to this Project will be located at the Project office.

Figure 18 below details the overall flow of the Project Schedule creation and maintenance.

Front Range Mobility Group	Central 70 Project Draft Project Management Plan		
Document Owner:	2.4	Revision – 0	14.1
Approved by:		Revision Date:	Review by:
Approved by:		Release Date: TBD	

Figure 18. Project Schedule Work Plan



As previously discussed, the scheduling team will update the schedule weekly based upon the Work completed for review at the Weekly Schedule Update Meeting. Part of the update includes start and finish dates to reflect the exact way FRMG has executed the Work.

The schedulers will provide to the Deputy Design Manager Production a weekly schedule report on Monday of each week; this will be updated and returned on Tuesday. The weekly report will include the start date, finish date, and percentage completed of each activity. An important part of the design update is the updated DRTL.

From the design side, when an event occurs on a particular design submittal (such as working starting, a submittal goes to interdisciplinary review or a review meeting occurs) the Design Discipline Lead logs this information for inclusion in the weekly look-ahead schedule. This actual progress will be compared against the planned dates during the Weekly Schedule Update Meeting. In addition to actual progress of these events, the anticipated remaining duration to meet the next submittal event will be discussed. The Design Manager will be responsible for allocating additional resources or requiring additional effort to accelerate submittals that are not tracking against the planned dates.

While the design is being progressed, the scheduling team will coordinate with field personnel to confirm that the scheduled activities reflect the planned means and methods for the Work. For each item of Work, FRMG requires a preplan worksheet from the field personnel that details planned equipment, man-hours, etc., along with the budget for that item of Work. Depending upon the item of Work, these details will come from either one of the Area Project Engineers or Area Managers, or both in collaboration. It is also possible that this information may come from a Subcontractor.

Each activity in the schedule will represent a unique item of Work. The item of Work will be measured by either a physical quantity of material (e.g., cubic yards of excavation), a spatial area (e.g., Surface Treatment of Bridge X) or some other nonphysical work product, such as a submittal or procurement activity.

For those activities measured by quantities of material, the duration will be based upon an expected production rate times the quantity for the activity. For those activities whose scope is defined as a spatial area, the duration will be the result of an expected time to mobilize, prosecute, and demobilize. Spatial area activities are usually defined as such because the

Front Range Mobility Group	Central 70 Project Draft Project Management F		Plan
Document Owner:		Revision – 0	
Approved by:		Revision Date:	Review by:
Approved by:		Release Date: TBD	

quantity of work is sufficiently small that the mobilization and demobilization are frequently longer than the actual prosecution of the work — thus, measurement of work progress because of an expected production rate provides no value nor accurate means of measuring progress

For those activities that are non-physical work products (for example: submittals, procurement durations, or Approvals) the duration will be based upon those dates provided by vendors and Subcontractors for FRMG controlled activities and based upon dates provided by the Department either directly from collaboration meetings or indirectly through contractually derived durations for approvals.

After the Schedule has been updated with construction and design information, the Weekly Schedule Update Meeting will take place with attendance by the schedulers, the Project Manager, the Construction Manager, Design Manager, Design-Build Coordinator and Construction Area Managers. This meeting is based upon a one-week look behind and a three-week look ahead schedule. The focus of the meeting is to assure that the updated schedule is correct, examine if there are any areas in which the schedule is tracking behind the Project Schedule and what steps are necessary to progress the Project to meet the Project Schedule

Monthly Progress Schedule Updates

On or before the 10th day of each month, FRMG will submit the Monthly Progress Schedules. This submittal will contain all the requirements of Schedule 8 of the Project Agreement including:

- Detailed Schedule of activities that clearly identify the Critical Path
- Progress for the current period for all activities
- Actual start and finish dates of activities, physical percentages completed, and Calendar Days remaining for activities in progress
- Updated DRTL for planning by the Department
- The monthly Progress Schedule Update will be filtered to illustrate the following:
- Coordination and accomplishment of Construction Work associated with Utilities and Railroads
- Status of all Key Milestones as compared to the Baseline Schedule or Revised Baseline Schedule planned dates
- Physical status of all Work as of date of the update
- Actual progress relative to planned progress, organized by WBS
- Design document submittals for the upcoming period
- All activities with 14 Calendar Days or less Float
- 60-Calendar-Day look-ahead on all required Department Approvals and other applicable third-party approvals
- 90-Calendar-Day look-ahead sorted by WBS and activity early start dates
- Critical items for Critical Path sorted by activity late start date

The weekly updating and monitoring of the schedule provides a Monthly Progress Schedule update that accurately and fully addresses the exact way FRMG has executed the Construction Work.

Central 70 Project Draft Project Management F		Plan	
Document Owner:		Revision – 0	
11 7		Revision Date:	Review by:
		Release Date: TBD	

The schedulers will provide to the Lead Engineers a weekly report from the schedule which will be updated in the program as part of the monthly update. This process will assure a proper and accurate tracking of the activities in the monthly progress and will be part of weekly metrics production, which will be reviewed by key stakeholders in weekly meetings.

Design Deliverables Management

FRMG's design management team will attend the Weekly Schedule Update Meeting and provide input and updates that would impact the schedule in either a positive or negative manner. The Design Manager will be responsible for assuring that all Area Design Managers are meeting their deliverable deadlines. Included in this process is the tailoring of the actual design packages such that the packages are sized to provide a steady stream of work to the Construction team while complying with the submittal review requirements.

FRMG will develop a Project-wide metric system to proactively challenge the group and their schedule performance. Part of this will be the development of key milestone tables tracking sheets to effectively monitor changes in the Project Schedule and developing look-aheads of upcoming critical activities to support the designers in managing their work

FRMG's design management team will attend the Weekly Schedule Update Meeting and provide input and updates that would impact the schedule in either a positive or negative manner. The Design Manager will be responsible for assuring that all Design Discipline Leads are meeting their deliverable deadlines. Included in this process is the tailoring of the actual design packages such that the packages are sized to provide a steady stream of work to the Construction team while complying with the submittal review requirements.

FRMG will develop a Project-wide metric system to proactively challenge the group and their schedule performance. Part of this will be the development of key milestone tables tracking sheets to effectively monitor changes in the Project Schedule and developing look-aheads of upcoming critical activities to support the designers in managing their work

Construction Deliverables Management

FRMG's construction management team will attend the Weekly Schedule Update Meeting and provide input and updates that would impact the schedule either in a positive or negative manner. These conflicts can be quickly identified and mitigated either by using additional resources or through a resequencing effort.

FRMG will develop specific metrics to measure performance. Using tracking milestones sheet, man-hours earned graphics and look-ahead upcoming critical activities will ensure the Project stays on track and ensure better management of resources.

Updates to the Schedule Work Plan

Any update to the Schedule Work Plan either proposed by FRMG or required by the Department will be submitted to the Department for acceptance. A "tracked changes" version of the SWP, along with a written narrative, will be provided to the Department to aid in its review.

Central 70 Project Draft Project Management F		Plan	
Document Owner:		Revision – 0	
11 7		Revision Date:	Review by:
		Release Date: TBD	

1.1.u. Noncompliance Reporting, Evaluation and Resolution

As provided in Part 6 of Schedule 6, FRMG has the responsibility to notify the Enterprises in writing of any occurrence of any Noncompliance Event. Noncompliance Events reported to the Developer and subsequently the Department will be tracked through the input by the Design Manager, Construction Manager, O&M Manager (or designate) into FRMG's electronic Noncompliance Tracking System. Noncompliance Reports initiated by the Developer will be incorporated into FRMG's electronic tracking database by the Technical Director or designate. Following the initial input, notification will be received by the IQCM, PQM, Project Manager, Technical Director, and other designates. The IDQM, IQCM or PQM may also independently identify and initiate Noncompliance Reports on Subcontractors or a Developer. A Noncompliance Event initiated by the IDQM, IQCM or PQM will be the responsibility of the Developer or the Developer's Subcontractors — they will be required to propose corrective action and root cause analysis with the assistance of the IDQM, IQCM or PQM.

The IDQM will participate in these functions through Final Acceptance. The IQCM will participate through the second anniversary of Final Acceptance. The PQM will participate throughout the entire Term. During the Construction Period the IDQM and IQCM will have primary responsibility for noncompliance activities. After Final Acceptance, the IQCM will have primary responsibility for the next two years.

The PQM will have the responsibility of proactively verifying that FRMG is meeting the requirements and not incurring a Noncompliance Event. The PQM will utilize the Noncompliance Event schedules to assure that quality reviews are occurring for all activities including those such as updates to required plans that fall outside of the standard QMP procedures for design, construction and O&M Work.

If a Noncompliance Event occurs, the PQM has the responsibility of reporting the Noncompliance Event to the Department. The PQM will notify the Department in writing of the occurrence of any Noncompliance Event as soon as reasonably practicable, and in any event within 24 hours after FRMG first becomes aware that the Noncompliance Event has occurred. Notification to the Department will include the following information in the case of a Noncompliance Event:

- Reasonable detail of the circumstances of such Noncompliance Event and its Noncompliance Start Time
- Identification of the number of Noncompliance Points, the Grace Period (if any), and the Cure Period (if any) for such Noncompliance Event, as applicable
- If the Noncompliance Event has been cured by the time notice is given, the notification will identify its Noncompliance Rectification Time (if the Noncompliance Event has a Cure Period) or the date and time that the Noncompliance Event was fully cured (if the Noncompliance Event does not have a Cure Period)

FRMG also will establish and maintain an electronic database (Noncompliance Tracking System) that records and a retains information on every Noncompliance Event. The Enterprises will have unrestricted electronic access at all times. The maintenance of this database will be the responsibility of the PQM. In this database, the following information will be recorded:

Front Dongo	Central 70 Project Draft Project Management Plan		
Document Owner:		Revision – 0	
Approved by:		Revision Date:	Review by:
Approved by:		Release Date: TBD	

- A description of the Noncompliance Event in reasonable detail, including the circumstances giving rise to the Noncompliance Event, its Noncompliance Start Time, any applicable Cure Period or Grace Period, and the number of Noncompliance Points set out for such Noncompliance Event
 - The location of such Noncompliance Event within the Project (if applicable)
 - For any Noncompliance Event that is not yet cured:
 - The calculation of the Noncompliance Points that have accrued in respect of the Noncompliance Event up to that time
 - The steps being taken to cure it
 - For any Noncompliance Event that FRMG considers to be cured:
 - The Noncompliance Rectification Time the such Noncompliance Event (if the Noncompliance Event has a Cure Period) or the date and time that the Noncompliance Event was fully cured (if the Noncompliance Event does not have a Cure Period), and in either case the calculation of the total Noncompliance Points that accrued in respect of the Noncompliance Event
 - The nature of the cure in reasonable detail and measures that have been (and will be) taken to prevent the recurrence of the Noncompliance Event.
- The Noncompliance Tracking System will allow the Enterprises to inspect the entries, flag a request for further information or item of dispute, enter information on the Noncompliance Event, and automatically generate reports.

Noncompliance Events

During the Construction Period Table 6A.1 applies. The Activities cover 59 separate items across the categories of the Developer's Management Process, Deliverables, Department Oversight, required Notifications by Developer, Project Delivery, Nonconforming Work and O&M Defects. During the Operating Period Table 6A-2 applies with similar categories the addition of Inspections, Defects and Standards

Evaluation and Corrective Action

Evaluation of a Noncompliance Event will be completed by the IDQM, IQCM, or PQM (as available according to the phase of the Project.) The initial identification of a potential Noncompliance Event will be entered into the Noncompliance Tracking System. Immediately, the IQCM, IDQM or PQM will review the identified noncompliance and verify whether it is indeed a valid Noncompliance Event. If the information on the potential noncompliance is not properly completed or lacks sufficient detail to allow for a disposition, the required information will be obtained and recorded. If the IQCM, IDQM or PQM concurs that the condition is not a proper subject for a Noncompliance Report, processing of the Noncompliance Event will be discontinued and resolution coordinated with the initiator. Upon completion of the review if the determination is that the condition is a proper subject for a Noncompliance Report, the IQCM, IDQM or PQM will move this forward as a Noncompliance Report and assign a unique number, entering the applicable data into FRMG's electronic Noncompliance Tracking System and forwarding the original for disposition. The CPCM (if not related to PC activities) or PQM also may validate the Noncompliance Report in the absence of the IQCM or IDQM. During the Operating Period, particularly after the second anniversary of Final Acceptance, the PQM will be responsible for many of the IQCM/IDQM activities stated in this noncompliance procedure.

Front Range Mobility Group	Central 70 Project Draft Project Management P			
Document Owner:		Revision – 0		
Approved by:		Revision Date:	Review by:	
Approved by:		Release Date: TBD		

It will also be the responsibility of the IDQM, IQCM or PQM to ensure that Nonconforming Work or other noncompliance items at the Site are controlled to prevent inadvertent use. The IDQM, IQCM or PQM will assist with root cause analysis and proposed corrective actions, but the responsibility for the development of the corrective action and root cause analysis will be (i) the Subcontractor, for noncompliance items initiated by the Subcontractor, or (ii) the Project Manager, for noncompliance items initiated by the Developer. The IDQM or IQCM will verify acceptable completion of the Noncompliance Report per the approved disposition. Prior to the closeout of the Noncompliance Report, the IDQM or IQCM may, at their discretion, request input from the PQM, Project Manager, Technical Director or O&M Manager to assist in the evaluation of the Noncompliance Event.

An integral element of the evaluation of the Noncompliance Event is that FRMG will ensure that any corrective action is used as a tool for improvement. Corrective action includes evaluation of the significance of problems, along with the potential impact on operating costs, costs of noncompliance, service performance, dependability, and safety.

The purpose of the corrective action process is to establish and maintain documented procedures for implementing corrective actions, to ensure that the root cause of the actual noncompliance is identified, and to take appropriate action in preventing recurrence of the problem.

Resolution

Resolution of Noncompliances is the responsibility of the Subcontractors of the Developer for Subcontractor-initiated Noncompliances and it is the responsibility of the Developer for Developer-initiated Noncompliances. For all Noncompliances initiated both by Subcontractors and the Developer, the IDQM, IQCM or PQM will assist in the identification of corrective action and root cause analysis. The IDQM, IQCM or PQM will verify acceptable completion of the Noncompliance Report per the approved disposition and verify acceptable implementation/completion of corrective actions per the Corrective Action plan.

FRMG will not commence with any Nonconforming Work Remedy until Engineer of Record and the Department have approved the proposed disposition. Production will complete the approved disposition in timely manner with the appropriate PC/IQC in place. FRMG will consider whether Appendix A-1 or Appendix A-2 to Schedule 11 Operations and Maintenance Requirements applies to any O&M Defects including the Defect Remedy Period, Measurement Criteria and Target. For all Category 1 O&M Defects, the Cure Period will be equal to the Defect Remedy Period.

It is the responsibility of the PQM to notify the Department of the Nonconforming Work Remedy and corrective action completion. For final resolution, it is the responsibility of the Project Manager to submit the approved disposition to the Department for concurrence.

FRMG will meet the timeframe requirements for providing applicable cures for noncompliance as identified in Schedule 6 Table 6A.1 and Table 6A.2. These Cure Periods can range up to 14 days in length depending on the Noncompliance Event, FRMG will make all efforts to ensure that regardless of the available Cure Period timeframe, any Noncompliance Event will be cured within the shortest timeframe possible.





Area	Schedule, Section	Design Product	Product Number	Deliverable Type	Submittal Requirement	Submittal Package	Submittal Package Number
Corridor Wide	Project	Project Administration Product PA.20: Project Management Plan, Design Requirements, including key personnel, design organization chart, design quality management chart and processes, design interfaces, compliance processes, design document control, design changes during construction.	PA.20.30	Approval	Prior to issuance of NTP 1, updated annually	Incorporated into FRMG's overall Project Management Plan.	PA.20.93
Corridor Wide	Administration	Project Administration Product PA.30: Project Scheduling, Design Schedule, including Design Products, RFC documents, delivery dates, submittal and review periods, narrative report, resource plan.	PA.30.30	Approval	Prior to issuance of NTP 1	Incorporated into FRMGs' overall Baseline Schedule	PA.30.93
Corridor Wide	-	Project Administration Product PA.40: Progress Reporting, Design Progress, including narrative report, task updates, QC actions.	PA.40.30	Approval	Within 10 Working Days following prior month's end	Incorporated into FRMG's overall Progress Reporting Packages	PA.40.93
Corridor Wide	Project Administration (Schedule 8)	Project Administration Product PA.60: Quality Management, Stage 1 QMP, Design including design/QMP interface, design inputs and outputs, design reviews, task force/progress review meetings document issue/approval/revision process, deliverable document handling procedure, computer program control, environmental compliance review.	PA.60.30	Approval	Prior to issuance of NTP 1	Incorporated into FRMG's overall Stage 1 Quality Management Plan	PA.60.93
Corridor Wide	Administration	Project Administration Product PA.61: Quality Management, Stage 2 QMP, Design including design change/approval during construction, shop drawing review, as-built documents.	PA.61.30	Approval	Prior to issuance of NTP 2	Incorporated into FRMG's overall Stage 2 Quality Management Plan	PA.61.93
Corridor Wide	Project Administration (Schedule 8)	Project Administration Product PA.90: Meetings, Design, including task force meetings, design progress meetings, quality meetings, meeting minutes.	PA.90.30	Acceptance	Meetings schedules as required, minutes submitted within 4 working days.	Incorporated into FRMG's overall Meeting Minutes program	PA.90.93
Corridor Wide	Submittals (Schedule 9)	Submittals Product SB.70: Deliverable Requirements Tracking List (DRTL), Design, including reviewable documents, submission date, type of review, submittal sequence	SB.70.30	Acceptance	Prior to the issuance of NTP1, submit, as part of Project Management Plan, the Deliverable Requirements Tracking List ("DRTL").	Incorporated into FRMG's overall Deliverable Requirements Tracking List in the Project Management Plan.	SB.70.93
Corridor Wide	Submittals (Schedule 9)	Submittals Product SB.71: Deliverable Requirements Tracking List (DRTL), Design, Monthly Updates	SB.71.30	Acceptance	Deliver monthly updates to the DRTL	Monthly as part of FRMG's overall DRTL Update	SB.71.93
Area 1	Maintenance of Traffic (Schedule 10, Section 2)	MOT Product M1.11: Area 1, Phase 1 MOT Plan, includes Temporary Traffic Control Plan (TCP), MOT operations and analysis, RTD station/bus stop modifications, sign layouts for special signs, detour routes, 100% Submittal	M1.11.20	Acceptance		MOT Package M1.11: Area 1, Phase 1 Maintenance of Traffic Plan, 100% Design Submittal, including D1.11.20, T1.28.20, T1.30.20, T1.32.20, T1.35.20, TT.28.20, TT.30.20, TT.32.20, TT.35.20	M1.11.92
Area 1	Maintenance of Traffic (Schedule 10, Section 2)	MOT Product M1.11: Area 1, Phase 1 MOT Plan, RFC Submittal	M1.11.30	Acceptance	Prior to RFC Documents	MOT Package M1.11: Area 1, Phase 1, Maintenance of Traffic Plan, RFC Submittal, including D1.11.30, T1.28.30, T1.30.30, T1.32.30, T1.35.30, TT.28.30, TT.30.30, TT.32.30, TT.35.30	M1.11.93
Area 1	Section 2)	MOT Product M1.12: Area 1, Phase 2, MOT Plan, includes Temporary Traffic Control Plan (TCP), MOT operations and analysis, RTD station/bus stop modifications, sign layouts for special signs, detour routes, 100% Submittal	M1.12.20	Acceptance		MOT Package M1.12: Area 1, Phase 2, Maintenance of Traffic Plan, 100% Design Submittal, including D1.21.20	M1.12.92
Area 1	Maintenance of Traffic (Schedule 10, Section 2)	MOT Product M1.12: Area 1, Phase 2, MOT Plan, RFC Submittal	M1.12.30	Acceptance	Prior to RFC Documents	MOT Package M1.12: Area 1, Phase 2, Maintenance of Traffic Plan, RFC Submittal, including D1.21.30	M1.12.93
Area 1	Maintenance of Traffic (Schedule 10, Section 2)	MOT Product M1.41: Area 1, Phase 1, Method of Handling Traffic (MHT), Draft Submittal	M1.41.20	Acceptance	14 Calendar Days prior to implementation	MOT Package M1.41: Area 1, Phase 1, Method of Handling Traffic (MHT), Draft Submittal	M1.41.92
Area 1	Maintenance of Traffic (Schedule 10, Section 2)	MOT Product M1.41: Area 1, Phase 1, Method of Handling Traffic (MHT), Final Submittal	M1.41.30	Acceptance	14 Calendar Days prior to implementation	MOT Package M1.41: Area 1, Phase 1, Method of Handling Traffic (MHT), Final Submittal	M1.41.93
Area 1	Maintenance of Traffic (Schedule 10, Section 2)	MOT Product M1.51: Area 1, Phase 2, Method of Handling Traffic (MHT), Draft Submittal	M1.51.20	Acceptance	14 Calendar Days prior to implementation	MOT Package M1.51: Area 1, Phase 2, Method of Handling Traffic (MHT), Draft Submittal	M1.51.92
Area 1	Maintenance of Traffic (Schedule 10, Section 2)	MOT Product M1.51: Area 1, Phase 2, Method of Handling Traffic (MHT), Final Submittal	M1.51.30	Acceptance	14 Calendar Days prior to implementation	MOT Package M1.51: Area 1, Phase 2, Method of Handling Traffic (MHT), Final Submittal	M1.51.93
Area 1	Maintenance of Traffic (Schedule 10, Section 2)	MOT Product M1.61: Area 1, Phase 3, Method of Handling Traffic (MHT), Draft Submittal	M1.61.20	Acceptance	14 Calendar Days prior to implementation	MOT Package M1.61: Area 1, Phase 3, Method of Handling Traffic (MHT), Draft Submittal	M1.61.92
Area 1	Maintenance of Traffic (Schedule 10, Section 2)	MOT Product M1.61: Area 1, Phase 3, Method of Handling Traffic (MHT), Final Submittal	M1.61.30	Acceptance	14 Calendar Days prior to implementation	MOT Package M1.61: Area 1, Phase 3, Method of Handling Traffic (MHT), Final Submittal	M1.61.93
Area 1	Maintenance of Traffic (Schedule 10, Section 2)	MOT Product M1.71: Area 1, Lane Closures and Construction Work Hours (multiple)	M1.71.30	Information	Thursday 10:30 AM the week in advance of implementation	MOT Package M1.71: Area 1, Lane Closures and Construction Work Hours	M1.71.93
Area 1	Maintenance of Traffic (Schedule 10, Section 2)	MOT Product M1.90: Area 1, MOT As-Built Plans and Documents	M1.90.30	Acceptance	Prior to Final Acceptance	MOT Package M1.90: Area 1, MOT As- Built Plans and Documents	M1.90.93

DRTL

		1070 14074 A				14070 14044 1 2 0	
Area 2	Maintenance of Traffic (Schedule 10, Section 2)	MOT Product M2.11: Area 2, Phase 1, MOT Plan, includes Temporary Traffic Control Plan (TCP), MOT operations and analysis, RTD station/bus stop modifications, detour plans, 100% Submittal	M2.11.20	Acceptance		MOT Package M2.11: Area 2, Phase 1, Maintenance of Traffic Plan, 100% Design Submittal, including D2.11.20, T2.28.20, T2.30.20, T2.32.20, T2.35.20	M2.11.92
Area 2	Maintenance of Traffic (Schedule 10, Section 2)	MOT Product M2.11: Area 2, Phase 1, MOT Plan, RFC Submittal	M2.11.30	Acceptance	Prior to RFC Documents	MOT Package M2.11: Area 2, Phase 1, Maintenance of Traffic Plan, RFC Submittal, including D2.11.30, T2.28.30, T2.30.30, T2.32.30, T2.35.30	M2.11.93
Area 2	Maintenance of Traffic (Schedule 10, Section 2)	MOT Product M2.12: Area 2, Phase2, MOT Plan, includes Temporary Traffic Control Plan (TCP), MOT operations and analysis, RTD station/bus stop modifications, detour plans, 100% Submittal	M2.12.20	Acceptance		MOT Package M2.12: Area 2, Phase 2, Maintenance of Traffic Plan, 100% Design Submittal, including D2.12.20	M2.12.92
Area 2	Maintenance of Traffic (Schedule 10, Section 2)	MOT Product M2.12: Area 2, Phase 2, MOT Plan, RFC Submittal	M2.12.30	Acceptance	Prior to RFC Documents	MOT Package M2.12: Area 2, Phase 2, Maintenance of Traffic Plan, RFC Submittal, including D2.12.30	M2.12.93
Area 2	Maintenance of Traffic (Schedule 10, Section 2)	MOT Product M2.13: Area 2, Phase 3, MOT Plan, includes Temporary Traffic Control Plan (TCP), MOT operations and analysis, RTD station/bus stop modifications, detour plans, 100% Submittal	M2.13.20	Acceptance		MOT Package M2.13: Area 2, Phase 2, Maintenance of Traffic Plan, 100% Design Submittal, including D2.13.20	M2.13.92
Area 2	Maintenance of Traffic (Schedule 10, Section 2)	MOT Product M2.13: Area 2, Phase 3, MOT Plan, RFC Submittal	M2.13.30	Acceptance	Prior to RFC Documents	MOT Package M2.13: Area 2, Phase 1, Maintenance of Traffic Plan, RFC Submittal, including D2.13.30	M2.13.93
Area 2	Maintenance of Traffic (Schedule 10, Section 2)	MOT Product M2.41: Area 2, Phase 1, Method of Handling Traffic (MHT), Draft Submittal	M2.41.20	Acceptance	14 Calendar Days prior to implementation	MOT Package M2.41: Area 2, Phase 1, Method of Handling Traffic (MHT), Draft Submittal	M2.41.92
Area 2	Maintenance of Traffic (Schedule 10, Section 2)	MOT Product M2.41: Area 2, Phase 1, Method of Handling Traffic (MHT), Final Submittal	M2.41.30	Acceptance	14 Calendar Days prior to implementation	MOT Package M2.41: Area 2, Phase 1, Method of Handling Traffic (MHT), Final Submittal	M2.41.93
Area 2	Maintenance of Traffic (Schedule 10, Section 2)	MOT Product M2.51: Area 2, Phase 2, Method of Handling Traffic (MHT), Draft Submittal	M2.51.20	Acceptance	14 Calendar Days prior to implementation	MOT Package M2.51: Area 2, Phase 2, Method of Handling Traffic (MHT), Draft Submittal	M2.51.92
Area 2	Maintenance of Traffic (Schedule 10, Section 2)	MOT Product M2.51: Area 2, Phase 2, Method of Handling Traffic (MHT), Final Submittal	M2.51.30	Acceptance	14 Calendar Days prior to implementation	MOT Package M2.51: Area 2, Phase 2,	M2.51.93
Area 2	Maintenance of Traffic (Schedule 10, Section 2)	MOT Product M2.61: Area 2, Phase 3, Method of Handling Traffic (MHT), Draft Submittal	M2.61.20	Acceptance	14 Calendar Days prior to implementation	MOT Package M2.61: Area 2, Phase 3, Method of Handling Traffic (MHT), Draft Submittal	M2.61.92
Area 2	Maintenance of Traffic (Schedule 10, Section 2)	MOT Product M2.61: Area 2, Phase 3, Method of Handling Traffic (MHT), Final Submittal	M2.61.30	Acceptance	14 Calendar Days prior to implementation	MOT Package M2.61: Area 2, Phase 3,	M2.61.93
Area 2	Maintenance of Traffic (Schedule 10, Section 2)	MOT Product M2.71: Area 2, Lane Closures and Construction Work Hours (multiple)	M2.71.30	Information	Thursday 10:30 AM the week in advance of implementation	MOT Package M2.71: Area 2, Lane Closures and Construction Work Hours	M2.71.93
Area 2	Maintenance of Traffic (Schedule 10, Section 2)	MOT Product M2.90: Area 2, MOT As-Built Plans and Documents	M2.90.30	Acceptance	Prior to Final Acceptance	MOT Package M2.90: Area 2, MOT As- Built Plans and Documents	M2.90.93
Area 345	Maintenance of Traffic (Schedule 10, Section 2)	MOT Product M3.11: Area 345, Phase 1, MOT Plan, includes Temporary Traffic Control Plan (TCP), MOT operations and analysis, RTD station/bus stop modifications, detour plans, 100% Design Submittal	M3.11.20	Acceptance		MOT Package M3.11: Area 345, Phase 1, MOT Plan, 100% Design Submittal, including D3.11.20, T3.28.20, T3.30.20, T3.32.20, T3.35.20	M3.11.92
Area 345	Maintenance of Traffic (Schedule 10, Section 2)	MOT Product M3.11: Area 345, Phase 1, MOT Plan, RFC Submittal	M3.11.30	Acceptance	Prior to RFC Documents	MOT Package M3.11: Area 345, Phase 1, MOT Plan, RFC Design Submittal, including D3.11.30, T3.28.30, T3.30.30, T3.32.30, T3.35.30	M3.11.93
Area 345	Maintenance of Traffic (Schedule 10, Section 2)	MOT Product M3.12: Area 345, Phase 2, MOT Plan, includes Temporary Traffic Control Plan (TCP), MOT operations and analysis, RTD station/bus stop modifications, detour plans, 100% Design Submittal	M3.12.20	Acceptance		MOT Package M3.12: Area 345, Phase 1, MOT Plan, 100% Design Submittal, including D3.12.20	M3.12.92
Area 345	Maintenance of Traffic (Schedule 10, Section 2)	MOT Product M3.12: Area 345, Phase 2, MOT Plan, RFC Submittal	M3.12.30	Acceptance	Prior to RFC Documents	MOT Package M3.12: Area 345, Phase 1, MOT Plan, RFC Design Submittal, including D3.12.30	M3.12.93
Area 345	Maintenance of Traffic (Schedule 10, Section 2)	MOT Product M3.41: Area 345, Phase 1, Method of Handling Traffic (MHT), Draft Submittal	M3.41.20	Acceptance	14 Calendar Days prior to implementation	MOT Package M3.41: Area 345, Phase 1, Method of Handling Traffic (MHT), Draft Submittal	M3.41.92
Area 345	Maintenance of Traffic (Schedule 10, Section 2)	MOT Product M3.41: Area 345, Phase 1, Method of Handling Traffic (MHT), Final Submittal	M3.41.30	Acceptance	14 Calendar Days prior to implementation	MOT Package: Area 345, Phase 1, Method of Handling Traffic (MHT), Final Submittal	M3.41.93
Area 345	Maintenance of Traffic (Schedule 10, Section 2)	MOT Product M3.51: Area 345, Phase 2, Method of Handling Traffic (MHT), Draft Submittal	M3.51.20	Acceptance	14 Calendar Days prior to implementation	MOT Package M3.51: Area 345, Phase 2, Method of Handling Traffic (MHT), Draft Submittal	M3.51.92
Area 345	Maintenance of Traffic (Schedule 10, Section 2)	MOT Product M3.51: Area 345, Phase 2, Method of Handling Traffic (MHT), Final Submittal	M3.51.30	Acceptance	14 Calendar Days prior to implementation	MOT Package M3.51: Area 345, Phase 2, Method of Handling Traffic (MHT), Final Submittal	M3.51.93
Area 345	Maintenance of Traffic (Schedule 10, Section 2)	MOT Product M3.71: Area 345, Lane Closures and Construction Work Hours (multiple)	M3.71.30	Information	Thursday 10:30 AM the week in advance of implementation	MOT Package M3.71: Area 345, Lane Closures and Construction Work Hours	M3.71.93
Area 345	Maintenance of Traffic (Schedule 10, Section 2)	MOT Product M3.90: Area 345, MOT As-Built Plans and Documents	M3.90.30	Acceptance	Prior to Final Acceptance	MOT Package M3.90: Area 2, MOT As- Built Plans and Documents	M3.90.93
Corridor Wide	Maintenance of Traffic (Schedule 10, Section 2)	MOT Product MC.10: Corridor Wide, List of MOT Task Force members	MC.10.30	Acceptance	30 Calendar Days after issuance of NTP 1	MOT Package MC.10: Corridor Wide, List of Task Force Members	MC.10.93
Corridor Wide	Maintenance of Traffic (Schedule 10, Section 2)	MOT Product MC.20: Corridor Wide, Transportation Management Plan (TMP), including temporary traffic control plan strategies, transportation operations strategies, public information strategies, Draft Submittal	MC.20.20	Approval		MOT Package MC.20: Corridor Wide, Transportation Management Plan (TMP), Draft Submittal	MC.20.92

DRTL

Corridor Wide	Maintenance of Traffic (Schedule 10, Section 2)	MOT Product MC.20: Corridor Wide, Transportation Management Plan (TMP), including temporary traffic control plan strategies, transportation operations strategies, public information strategies, Final Submittal	MC.20.30	Approval	Prior to the issuance of NTP2	MOT Package MC.20: Corridor Wide, Transportation Management Plan (TMP), Final Submittal	MC.20.93
Corridor Wide	Maintenance of Traffic (Schedule 10, Section 2)	MOT Product MC.30: Corridor Wide, Incident Management Plan (IMP), Draft Submittal	MC.30.20	Acceptance	30 Calendar Days after issuance of NTP 1	MOT Package MC.30: Corridor Wide, Incident Management Plan (IMP)	MC.30.92
Corridor Wide	Maintenance of Traffic (Schedule 10, Section 2)	MOT Product MC.30: Corridor Wide, Incident Management Plan (IMP), Final Submittal	MC.30.30	Acceptance	30 Calendar Days after issuance of NTP 1	MOT Package MC.30: Corridor Wide, Incident Management Plan (IMP)	MC.30.93
Corridor Wide	Maintenance of Traffic (Schedule 10, Section 2)	MOT Product MC.40: Corridor Wide, Department MOT Variance Request (multiple)	MC.40.30	Approval	30 Calendar Days prior to implementation	MOT Package MC.40: Corridor Wide, Department MOT Variance request	MC.40.93
Corridor Wide	Maintenance of Traffic (Schedule 10, Section 2)	MOT Product MC.41: Corridor Wide, Local Agency MOT Variance Request (multiple)	MC.41.30	Information	Promptly after MOT Variance approved	MOT Package MC.41: Corridor Wide, Local Agency MOT Variance approval	MC.41.93
Corridor Wide	Maintenance of Traffic (Schedule 10, Section 2)	MOT Product MC. 50: Corridor Wide, Requests for Full Closures Permitted by Section 2.11.5 or 2.11.6 (multiple)	MC.50.30	Acceptance	As required	MOT Package MC.50: Corridor Wide, Requests for Permitted Full Closures	MC.50.93
Corridor Wide	Maintenance of Traffic (Schedule 10, Section 2)	MOT Product MC.60: Corridor Wide, Uniformed Traffic Control Certifications (multiple)	MC.60.30	Information	14 Calendar Days prior to implementation	MOT Package MC.60: Corridor Wide, Uniformed Traffic Control Certifications	MC.60.93
Area 1	ITS and Tolling (Schedule 10, Section 3)	ITS Product I1.01: Area 1, ITS Network and Splicing Plans, 100% Design Submittal	11.01.20	Approval	At final (100%) design review	Submit with ITS Package I1.21.92	
Area 1	ITS and Tolling (Schedule 10, Section 3)	ITS Product I1.01: Area 1, ITS Network and Splicing Plans, RFC Submittal	11.01.30	Approval	At RFC	Submit with ITS Package I1.21.93	
Area 1	ITS and Tolling (Schedule 10, Section 3)	ITS Product I1.02: Area 1, Cross Sections for ITS and ETC Structures, 100% Design Submittal	11.02.20	Approval	At final (100%) design review	Submit with ITS Package I1.21.92	
Area 1	ITS and Tolling (Schedule 10, Section 3)	ITS Product I1.02: Area 1, Cross Sections for ITS and ETC Structures, RFC Submittal	11.02.30	Approval	At RFC	Submit with ITS Package I1.21.93	
Area 1	ITS and Tolling (Schedule 10, Section 3)	ITS Product I1.03: Area 1, ITS pole and tower cross sections for CCTV, MVRD, TTL, DSRC poles; RWIS; Environmental Friction System, 100% Design Submittal	11.03.20	Approval	At final (100%) design review	Submit with ITS Package I1.21.92	
Area 1	ITS and Tolling (Schedule 10, Section 3)	ITS Product I1.03: Area 1, ITS pole and tower cross sections for CCTV, MVRD, TTL, DSRC poles; RWIS; Environmental Friction System, RFC Submittal	11.03.30	Approval	At RFC	Submit with ITS Package I1.21.93	
Area 1	ITS and Tolling (Schedule 10, Section 3)	ITS Product I1.04: Area 1, Ramp metering equipment and ground mounted cabinet cross sections, 100% Submittal	11.04.20	Approval	At final (100%) design review	Submit with ITS Package I1.21.92	
Area 1	ITS and Tolling (Schedule 10, Section 3)	ITS Product I1.04: Area 1, Ramp metering equipment and ground mounted cabinet cross sections, RFC Submittal	11.04.30	Approval	At RFC	Submit with ITS Package I1.21.93	
Area 1	ITS and Tolling (Schedule 10, Section 3)	ITS Product I1.05: Area 1, Profile Plans for LUS, SMVMS, DMS and VTMS structures, 100% Design Submittal	11.05.20	Approval	At final (100%) design review	Submit with ITS Package I1.21.92	
Area 1	ITS and Tolling (Schedule 10, Section 3)	ITS Product I1.05: Area 1, Profile Plans for LUS, SMVMS, DMS and VTMS structures, RFC Submittal	11.05.30	Approval	At RFC	Submit with ITS Package I1.21.93	
	ITS and Tolling (Schedule 10, Section 3)	ITS Product I1.06: Area 1, CCTV and DSRC Coverage Plans, 100% Design Submittal	11.06.20	Approval	At final (100%) design review	Submit with ITS Package I1.21.92	
Area 1	ITS and Tolling (Schedule 10, Section 3)	ITS Product I1.06: Area 1, CCTV and DSRC Coverage Plans, RFC Submittal	11.06.30	Approval	At RFC	Submit with ITS Package I1.21.93	
Area 1	ITS and Tolling (Schedule 10, Section	ITS Product I1.07: Area 1, Device Orientation Details, 100% Design Submittal	11.07.20	Approval	At final (100%) design review	Submit with ITS Package I1.21.92	
Area 1	ITS and Tolling (Schedule 10, Section 3)	ITS Product I1.07: Area 1, Device Orientation Details, RFC Submittal	11.07.30	Approval	At RFC	Submit with ITS Package I1.21.93	
Area 1	ITS and Tolling (Schedule 10, Section 3)	ITS Product I1.08: Area 1, Supporting Reports and design calculations, 100% Design Submittal	11.08.20	Approval	At final (100%) design review	Submit with ITS Package I1.21.92	
Area 1	ITS and Tolling (Schedule 10, Section 3)	ITS Product I1.08: Area 1, Supporting Reports and design calculations, RFC Submittal	11.08.30	Approval	At RFC	Submit with ITS Package I1.21.93	
Area 1	ITS and Tolling (Schedule 10, Section 3)	ITS Product I1.09: Area 1, Testing Plan for the Network Design, 100% Design Submittal	11.09.20	Approval	At final (100%) design review	Submit with ITS Package I1.21.92	
Area 1	ITS and Tolling (Schedule 10, Section 3)	ITS Product I1.09: Area 1, Testing Plan for the Network Design, RFC Submittal	11.09.30	Approval	At RFC	Submit with ITS Package I1.21.93	
Area 1	ITS and Tolling (Schedule 10, Section 3)	ITS Product I1.10: Area 1, Maintenance of ITS Plan, 100% Design Submittal	I1.10.20	Acceptance	30 Calendar Days prior to disruption of communications or device outages	ITS Package: Area 1, Maintenance of ITS Plan, 100% Design Submittal	I1.10.92
Area 1	ITS and Tolling (Schedule 10, Section	ITS Product 11.10: Area 1, Maintenance of ITS Plan, RFC Submittal	11.10.30	Approval	At RFC	ITS Package: Area 1, Maintenance of ITS Plan, RFC Submittal	11.10.93

		,		uncincints mac	<i>o</i> ,		
Area 1	ITS and Tolling (Schedule 10, Section 3)	ITS Product I1.20: Area 1, ITS and ETC, Civil Design Plans and Details, including locations of ETC, and ITS structures; ITS pole and tower locations for CCTV, MVRD, TTI, DSRC poles, RWIS, Environmental Friction System, Ramp metering equipment, LUS, SMVMS, DMS, and VTMS struxctures, Duct banks; Electrical power conduits; Supporting reports and design calculations, 100% Design Submittal	I1.20.20	Acceptance	At final (100%) design review	Submit with Roadway Package R1.10.92: Area 1, Mainline Roadway Plans, 100% Design Submittal	
Area 1	ITS and Tolling (Schedule 10, Section 3)	ITS Product I1.20: Area 1, ITS and ETC, Civil Design Plans and Details, including locations of ETC, and ITS structures; ITS pole and tower locations for CCTV, MVRD, TTI, DSRC poles, RWIS, Environmental Friction System, Ramp metering equipment, LUS, SMVMS, DMS, and VTMS struxctures, Duct banks; Electrical power conduits; Supporting reports and design calculations, RFC Submittal	11.20.30	Acceptance	At RFC	Submit with Roadway Package R1.10.93: Area 1, Mainline Roadway Plans, RFC Submittal	
Area 1	ITS and Tolling (Schedule 10, Section 3)	ITS Product I1.21: Area 1, ITS and ETC, System Design Plans and Details, 100% Design Submittal	I1.21.20	Acceptance	At final (100%) design review	ITS Package I1.21: Area 1, ITS and ETC System Design Plans and Details, 100% Design Submittal, including I1.01.20, I1.02.20. I1.03.20, I1.04.20, I1.05.20, I1.06.20, I1.07.20, I1.08.20, I1.09.20	l1.21.92
Area 1	ITS and Tolling (Schedule 10, Section 3)	ITS Product I1.21: Area 1, ITS and ETC, System Design Plans and Details, RFC Submittal	I1.21.30	Approval	At RFC	ITS Package I1.21: Area 1, ITS and ETC System Design Plans and Details, 100% Design Submittal, including I1.01.30, I1.02.30. I1.03.30, I1.04.30, I1.05.30, I1.06.30, I1.07.30, I1.08.30, I1.09.30	11.21.93
Area 1	3)	ITS Product I1.90: Area 1, ITS As-Built Plans and Documents	11.90.30	Acceptance	Prior to Final Acceptance	ITS Package I1.90: Area 1, ITS As-Built Plans and Documents	11.90.93
Area 2	ITS and Tolling (Schedule 10, Section 3)	ITS Product I2.01: Area 2, ITS Network and Splicing Plans, 100% Design Submittal	12.01.20	Approval	At final (100%) design review	Submit with ITS Package I2.21.92	
Area 2	ITS and Tolling (Schedule 10, Section 3)	ITS Product I2.01: Area 2, ITS Network and Splicing Plans, RFC Submittal	12.01.30	Approval	At RFC	Submit with ITS Package I2.21.93	
Area 2	ITS and Tolling (Schedule 10, Section 3)	ITS Product I2.02: Area 2, Cross Sections for ITS and ETC Structures, 100% Design Submittal	12.02.20	Approval	At final (100%) design review	Submit with ITS Package I2.21.92	
Area 2	ITS and Tolling (Schedule 10, Section 3)	ITS Product I2.02: Area 2, Cross Sections for ITS and ETC Structures, RFC Submittal	12.02.30	Approval	At RFC	Submit with ITS Package I2.21.93	
Area 2	ITS and Tolling (Schedule 10, Section 3)	ITS Product I2.03: Area 2, ITS pole and tower cross sections for CCTV, MVRD, TTL, DSRC poles; RWIS; Environmental Friction System, 100% Design Submittal	12.03.20	Approval	At final (100%) design review	Submit with ITS Package I2.21.92	
Area 2	ITS and Tolling (Schedule 10, Section 3)	ITS Product I2.03: Area 2, ITS pole and tower cross sections for CCTV, MVRD, TTL, DSRC poles; RWIS; Environmental Friction System, RFC Submittal	12.03.30	Approval	At RFC	Submit with ITS Package I2.21.93	
Area 2	ITS and Tolling (Schedule 10, Section 3)	ITS Product I2.04: Area 2, Ramp metering equipment and ground mounted cabinet cross sections, 100% Submittal	12.04.20	Approval	At final (100%) design review	Submit with ITS Package I2.21.92	
Area 2	ITS and Tolling (Schedule 10, Section 3)	ITS Product I2.04: Area 2, Ramp metering equipment and ground mounted cabinet cross sections, RFC Submittal	12.04.30	Approval	At RFC	Submit with ITS Package I2.21.93	
Area 2	ITS and Tolling (Schedule 10, Section 3)	ITS Product I2.05: Area 2, Profile Plans for LUS, SMVMS, DMS and VTMS structures, 100% Design Submittal	12.05.20	Approval	At final (100%) design review	Submit with ITS Package I2.21.92	
Area 2	ITS and Tolling (Schedule 10, Section 3)	ITS Product I2.05: Area 2, Profile Plans for LUS, SMVMS, DMS and VTMS structures, RFC Submittal	12.05.30	Approval	At RFC	Submit with ITS Package I2.21.93	
Area 2	ITS and Tolling (Schedule 10, Section 3)	ITS Product I2.06: Area 2, CCTV and DSRC Coverage Plans, 100% Design Submittal	12.06.20	Approval	At final (100%) design review	Submit with ITS Package I2.21.92	
Area 2	ITS and Tolling (Schedule 10, Section 3)	ITS Product I2.06: Area 2, CCTV and DSRC Coverage Plans, RFC Submittal	12.06.30	Approval	At RFC	Submit with ITS Package I2.21.93	
Area 2	ITS and Tolling (Schedule 10, Section 3)	ITS Product I2.07: Area 2, Device Orientation Details, 100% Design Submittal	12.07.20	Approval	At final (100%) design review	Submit with ITS Package I2.21.92	
Area 2	ITS and Tolling (Schedule 10, Section 3)	ITS Product I2.07: Area 2, Device Orientation Details, RFC Submittal	12.07.30	Approval	At RFC	Submit with ITS Package I2.21.93	
Area 2	ITS and Tolling (Schedule 10, Section 3)	ITS Product I2.08: Area 2, Supporting Reports and design calculations, 100% Design Submittal	12.08.20	Approval	At final (100%) design review	Submit with ITS Package I2.21.92	
Area 2	ITS and Tolling (Schedule 10, Section 3)	ITS Product I2.08: Area 2, Supporting Reports and design calculations, RFC Submittal	12.08.30	Approval	At RFC	Submit with ITS Package I2.21.93	
Area 2	ITS and Tolling (Schedule 10, Section 3)	ITS Product I2.09: Area 2, Testing Plan for the Network Design, 100% Design Submittal	12.09.20	Approval	At final (100%) design review	Submit with ITS Package I2.21.92	
Area 2	ITS and Tolling (Schedule 10, Section 3)	ITS Product I2.09: Area 2, Testing Plan for the Network Design, RFC Submittal	12.09.30	Approval	At RFC	Submit with ITS Package I2.21.93	
Area 2	ITS and Tolling (Schedule 10, Section 3)	ITS Product I2.10: Area 2, Maintenance of ITS Plan, 100% Design Submittal	12.10.20	Acceptance	30 Calendar Days prior to disruption of communications or device outages	ITS Package I2.20: Area 1, Maintenance of ITS Plan, 100% Design Submittal	12.10.92
Area 2	ITS and Tolling (Schedule 10, Section 3)	ITS Product 12.10: Area 2, Maintenance of ITS Plan, RFC Submittal	12.10.30	Approval	At RFC	ITS Package I2.20: Area 1, Maintenance of ITS Plan, RFC Submittal	12.10.93
			•		•	•	•

Area 2	ITS and Tolling (Schedule 10, Section 3)	ITS Product I2.20: Area 2, ITS and ETC, Civil Design Plans and Details, including locations of ETC, and ITS structures; ITS pole and tower locations for CCTV, MVRD, TTI, DSRC poles, RWIS, Environmental Friction System, Ramp metering equipment, LUS, SMVMS, DMS, and VTMS structures, Duct banks; Electrical power conduits; Supporting reports and design calculations, 100% Design Submittal	12.20.20	Acceptance	At final (100%) design review	Submit with Roadway Package R2.10.92: Area 1, Mainline Roadway Plans, 100% Design Submittal	
Area 2	ITS and Tolling (Schedule 10, Section 3)	ITS Product I2.20: Area 2, ITS and ETC, Civil Design Plans and Details, including locations of ETC, and ITS structures; ITS pole and tower locations for CCTV, MVRD, TTI, DSRC	12.20.30	Acceptance	At RFC	Submit with Roadway Package R2.10.93: Area 1, Mainline Roadway Plans, RFC Submittal	
Area 2	ITS and Tolling (Schedule 10, Section 3)	ITS Product I2.21: Area 2, ITS and ETC, System Design Plans and Details, 100% Design Submittal	12.21.20	Acceptance	At final (100%) design review	ITS Package I2.21: Area 1, ITS and ETC System Design Plans and Details, 100% Design Submittal, including I2.01.20, I2.02.20. I2.03.20, I2.04.20, I2.05.20, I2.06.20, I2.07.20, I2.08.20, I2.09.20	12.21.92
Area 2	ITS and Tolling (Schedule 10, Section 3)	ITS Product I2.21: Area 2, ITS and ETC, System Design Plans and Details, RFC Submittal	12.21.30	Approval	At RFC	ITS Package 12.21: Area 1, ITS and ETC System Design Plans and Details, 100% Design Submittal, including 12.01.30, 12.02.30. 12.03.30, 12.04.30, 12.05.30, 12.06.30, 12.07.30, 12.08.30, 12.09.30	12.21.93
Area 2	3)	ITS Product I2.90: Area 2, ITS As-Built Plans and Documents	12.90.30	Acceptance	Prior to Final Acceptance	ITS Package I2.90: Area 2, ITS As-Built Plans and Documents	12.90.93
Area 345	ITS and Tolling (Schedule 10, Section 3)	ITS Product I3.01: Area 345, ITS Network and Splicing Plans, 100% Design Submittal	13.01.20	Approval	At final (100%) design review	Submit with ITS Package I3.21.92	
Area 345	ITS and Tolling (Schedule 10, Section 3)	ITS Product I3.01: Area 345, ITS Network and Splicing Plans, RFC Submittal	13.01.30	Approval	At RFC	Submit with ITS Package 13.21.93	
Area 345	ITS and Tolling (Schedule 10, Section 3)	ITS Product I3.02: Area 345, Cross Sections for ITS and ETC Structures, 100% Design Submittal	13.02.20	Approval	At final (100%) design review	Submit with ITS Package I3.21.92	
Area 345	ITS and Tolling (Schedule 10, Section 3)	ITS Product I3.02: Area 345, Cross Sections for ITS and ETC Structures, RFC Submittal	13.02.30	Approval	At RFC	Submit with ITS Package I3.21.93	
Area 345	3)	ITS Product I3.03: Area 345, ITS pole and tower cross sections for CCTV, MVRD, TTL, DSRC poles; RWIS; Environmental Friction System, 100% Design Submittal	13.03.20	Approval	At final (100%) design review	Submit with ITS Package I3.21.92	
Area 345	3)	ITS Product I3.03: Area 345, ITS pole and tower cross sections for CCTV, MVRD, TTL, DSRC poles; RWIS; Environmental Friction System, RFC Submittal	13.03.30	Approval	At RFC	Submit with ITS Package I3.21.93	
Area 345	3)	ITS Product I3.04: Area 345, Ramp metering equipment and ground mounted cabinet cross sections, 100% Submittal	13.04.20	Approval	At final (100%) design review	Submit with ITS Package I3.21.92	
	ITS and Tolling (Schedule 10, Section 3)	ITS Product I3.04: Area 345, Ramp metering equipment and ground mounted cabinet cross sections, RFC Submittal	13.04.30	Approval	At RFC	Submit with ITS Package I3.21.93	
Area 345	(Schedule 10, Section 3)	ITS Product I3.05: Area 345, Profile Plans for LUS, SMVMS, DMS and VTMS structures, 100% Design Submittal	13.05.20	Approval	At final (100%) design review	Submit with ITS Package I3.21.92	
Area 345	ITS and Tolling (Schedule 10, Section 3)	ITS Product I3.05: Area 345, Profile Plans for LUS, SMVMS, DMS and VTMS structures, RFC Submittal	13.05.30	Approval	At RFC	Submit with ITS Package I3.21.93	
Area 345	ITS and Tolling (Schedule 10, Section 3)	ITS Product I3.06: Area 345, CCTV and DSRC Coverage Plans, 100% Design Submittal	13.06.20	Approval	At final (100%) design review	Submit with ITS Package I3.21.92	
Area 345	ITS and Tolling (Schedule 10, Section 3)	ITS Product I3.06: Area 345, CCTV and DSRC Coverage Plans, RFC Submittal	13.06.30	Approval	At RFC	Submit with ITS Package I3.21.93	
Area 345	ITS and Tolling (Schedule 10, Section 3)	ITS Product I3.07: Area 345, Device Orientation Details, 100% Design Submittal	13.07.20	Approval	At final (100%) design review	Submit with ITS Package I3.21.92	
Area 345	ITS and Tolling (Schedule 10, Section 3)	ITS Product I3.07: Area 345, Device Orientation Details, RFC Submittal	13.07.30	Approval	At RFC	Submit with ITS Package I3.21.93	
Area 345	ITS and Tolling (Schedule 10, Section 3)	ITS Product I3.08: Area 345, Supporting Reports and design calculations, 100% Design Submittal	13.08.20	Approval	At final (100%) design review	Submit with ITS Package I3.21.92	
Area 345	ITS and Tolling (Schedule 10, Section 3)	ITS Product I3.08: Area 345, Supporting Reports and design calculations, RFC Submittal	13.08.30	Approval	At RFC	Submit with ITS Package I3.21.93	
	ITS and Tolling (Schedule 10, Section 3)	ITS Product I3.09: Area 345, Testing Plan for the Network Design, 100% Design Submittal	13.09.20	Approval	At final (100%) design review	Submit with ITS Package I3.21.92	
Area 345	ITS and Tolling (Schedule 10, Section 3)	ITS Product I3.09: Area 345, Testing Plan for the Network Design, RFC Submittal	13.09.30	Approval	At RFC	Submit with ITS Package I3.21.93	
	ITS and Tolling (Schedule 10, Section 3)	ITS Product I3.10: Area 345, Maintenance of ITS Plan, 100% Design Submittal	13.10.20	Acceptance	30 Calendar Days prior to disruption of communications or device outages	ITS Package I3.10: Area 1, Maintenance of ITS Plan, 100% Design Submittal	13.10.92
	ITS and Tolling (Schedule 10, Section 3)	ITS Product 13.10: Area 345, Maintenance of ITS Plan, RFC Submittal	13.10.30	Approval	At RFC	ITS Package M3.10: Area 1, Maintenance of ITS Plan, RFC Submittal	13.10.93

		DIVIE (DCIIV		'	<i>o</i> ,		
Area 345	ITS and Tolling (Schedule 10, Section 3)	ITS Product I3.20: Area 345, ITS and ETC, Civil Design Plans and Details, including locations of ETC, and ITS structures; ITS pole and tower locations for CCTV, MVRD, TTI, DSRC poles, RWIS, Environmental Friction System, Ramp metering equipment, LUS, SMVMS, DMS, and VTMS struxctures, Duct banks; Electrical power conduits; Supporting reports and design calculations, 100% Design Submittal	13.20.20	Acceptance	At final (100%) design review	Submit with Roadway Package R3.10.92: Area 345, Mainline Roadway Plans 100% Design Submittal	
Area 345	ITS and Tolling (Schedule 10, Section 3)	ITS Product I3.20: Area 345, ITS and ETC, Civil Design Plans and Details, including locations of ETC, and ITS structures; ITS pole and tower locations for CCTV, MVRD, TTI, DSRC poles, RWIS, Environmental Friction System, Ramp metering equipment, LUS, SMVMS, DMS, and VTMS struxctures, Duct banks; Electrical power conduits; Supporting reports and design calculations, RFC Submittal	13.20.30	Acceptance	At RFC	Submit with Roadway Package R3.10.93: Area 345, Mainline Roadway Plans, RFC Submittal	
Area 345	ITS and Tolling (Schedule 10, Section 3)	ITS Product I3.21: Area 345, ITS and ETC, System Design Plans and Details, 100% Design Submittal	13.21.20	Acceptance	At final (100%) design review	ITS Product 13.21: Area 1, ITS and ETC System Design Plans and Details, 100% Design Submittal, including 13.01.20, 13.02.20. 13.03.20, 13.04.20, 13.05.20, 13.06.20, 13.07.20, 13.08.20, 13.09.20	13.21.92
Area 345	ITS and Tolling (Schedule 10, Section 3)	ITS Product I3.21: Area 345, ITS and ETC, System Design Plans and Details, RFC Submittal	13.21.30	Approval	At RFC	ITS Product I3.21: Area 1, ITS and ETC System Design Plans and Details, 100% Design Submittal, including I3.01.30, I3.02.30. I3.03.30, I3.04.30, I3.05.30, I3.06.30, I3.07.30, I3.08.30, I3.09.30	13.21.93
Area 345	ITS and Tolling (Schedule 10, Section 3)	ITS Product I3.70: Area 345, Node Building at I-70/Airport, Concept Plan Submittal	13.70.01	Acceptance	Concurrent with ITS 30% Design Package	ITS Package I3.70: Area 345, Node Building at I-70/Airport, Concept Plan Submittal, including S3.70.01	13.70.90
Area 345	ITS and Tolling (Schedule 10, Section 3)	ITS Product I3.70: Area 345, Node Building at I-70/Airport, 30% Design Submittal	13.70.10	Acceptance	Concurrent with ITS 30% Design Package	ITS Package I3.70: Area 345, Node Building at I-70/Airport, 30% Design Submittal, including G3.70.10, S3.70.10	13.70.91
Area 345	ITS and Tolling (Schedule 10, Section 3)	ITS Product I3.70: Area 345, Node Building at I-70/Airport, 100% Design Submittal	13.70.20	Acceptance	At ITS final (100%) design review	ITS Package I3.70: Area 345, Node Building at I-70/Airport, 100% Design Submittal, including G3.70.20, S3.70.20	13.70.92
Area 345	ITS and Tolling (Schedule 10, Section 3)	ITS Product I3.70: Area 345, Node Building at I-70/Airport, RFC Submittal	13.70.30	Acceptance	At RFC submittal	ITS Package I3.70: Area 345, Node Building at I-70/Airport, RFC Submittal, including G3.70.30, S3.70.30	13.70.93
Area 345	ITS and Tolling (Schedule 10, Section 3)	ITS Product I3.90: Area 345, ITS As-Built Plans and Documents	13.90.30	Acceptance	Prior to Final Acceptance	ITS Package I3.90: Area 345, ITS As-Built Plans and Documents	13.90.93
Corridor Wide	ITS and Tolling (Schedule 10, Section 3)	ITS Product IC.03: Corridor Wide (including Cover), ITS and ETC Device and Material Specifications Sheets, Draft Submittal	IC.03.20	Acceptance		ITS Package IC.03: Corridor Wide, ITS and ETC Device and Material Specifications Sheets, Draft Submittal	IC.03.92
Corridor Wide	ITS and Tolling (Schedule 10, Section 3)	ITS Product IC.03: Corridor Wide (including Cover), ITS and ETC Device and Material Specification Sheets, Final Submittal	IC.03.30	Acceptance	30 Calendar Days prior to placing order of device or equipment	ITS Package IC.03: Corridor Wide, ITS and ETC Device and Material Specification Sheets, Final Submittal	IC.03.93
Corridor Wide	-	ITS Product IC.04: Corridor Wide, ITS and ETC, Devices and Equipment Test Plan, according to the manufacturer's recommendations, Draft Submittal	IC.04.20	Acceptance		ITS Package IC.04: Corridor Wide, ITS and ETC, Devices and Equipment, Test Plan, Draft Submittal	IC.04.92
Corridor Wide	ITS and Tolling (Schedule 10, Section 3)	ITS Product IC.04: Corridor Wide, ITS and ETC Devices and Equipment Test Plan, according to the manufacturer's recommendations, Final Submittal	IC.04.30	Acceptance	After issuance of NTP 2 and 30 Calendar Days prior to testing and integration of ITS and ETC devices.	ITS Package IC.04: Corridor Wide, ITS and ETC Devices and Equipment, Test Plan, Final Submittal	IC.04.93
Corridor Wide	ITS and Tolling (Schedule 10, Section 3)	ITS Product IC.05: Corridor Wide, ITS and ETC, CDOT Device Installation Checklist, Draft Submittal	IC.05.20	Acceptance		ITS Package IC.05: Corridor Wide, ITS and ETC, CDOT Device Installation Checklist, Draft Submittal	IC.05.92
Corridor Wide	ITS and Tolling (Schedule 10, Section 3)	ITS Product IC.05: Corridor Wide, ITS and ETC, CDOT Device Installation Checklist, Final Submittal	IC.05.30	Acceptance	30 Calendar Days prior to device integration	ITS Package IC.05: Corridor Wide, ITS and ETC, CDOT Device Installation Checklist, Final Submittal	IC.05.93
Corridor Wide	ITS and Tolling (Schedule 10, Section 3)	ITS Product IC.08: Corridor Wide, Fiber Test Results, Draft Submittal	IC.08.20	Acceptance	10 Calendar Days after completion of test	ITS Package IC.08: Corridor Wide, Fiber Test Results, Draft Submittal	IC.08.92
Corridor Wide	ITS and Tolling (Schedule 10, Section 3)	ITS Product IC.08: Corridor Wide, Fiber Test Results, Final Submittal	IC.08.30	Acceptance		ITS Package IC.08: Corridor Wide, Fiber Test Results, Final Submittal	IC.08.93
Corridor Wide	ITS and Tolling (Schedule 10, Section 3)	ITS Product IC.09: Corridor Wide, Documentation Indicating Successful Passing of Each Test, Draft Submittal	IC.09.20	Acceptance	30 Calendar Days after completion of test	ITS Package IC.09: Corridor Wide, Documentation of Test Passage, Draft Submittal	IC.09.92
Corridor Wide	ITS and Tolling (Schedule 10, Section 3)	ITS Product IC.09: Corridor Wide, Documentation Indicating Successful Passing of Each Test, Final Submittal	IC.09.30	Acceptance		ITS Package IC.09: Corridor Wide, Documentation of Test Passage, Final Submittal	IC.09.93
Corridor Wide	ITS and Tolling (Schedule 10, Section 3)	ITS Product IC.11: Corridor Wide, Terms of Warranties Required by Section 3.12. Draft Submittal	IC.11.20	Acceptance		ITS Package IC.11: Corridor Wide, Terms of Warranties, Draft Submittal	IC.11.92
Corridor Wide	ITS and Tolling (Schedule 10, Section 3)	ITS Product IC.11: Corridor Wide, Terms of Warranties Required by Section 3.12. Final Submittal	IC.11.30	Acceptance	30 Calendar Days prior to placing order of device or equipment	ITS Package IC.11: Corridor Wide, Terms of Warranties, Final Submittal	IC.11.93
Corridor Wide	ITS and Tolling (Schedule 10, Section 3)	ITS Product IC.20: Corridor Wide, ITS System Preliminary Design Roll Plot, with locations of ITS and ETC infrastructure, including ramp meters, 30% Submittal	IC.20.10	Approval	Preliminary (30%) plan level	ITS Package IC.20: Corridor Wide, Preliminary Roll Plot, 30% Submittal, including IC.30.10, IC.35.10, IC.40.10	IC.20.91

		•	crubic ricq		<i>o</i> ,		
Corridor Wide	ITS and Tolling (Schedule 10, Section 3)	ITS Product IC.30: Corridor Wide, Cross Sections for ITS and ETC Structures, 30% Submittal	IC.30.10	Approval	Preliminary (30%) plan level	Submit with ITS Package IC.20.91	IC.30.91
Corridor Wide	ITS and Tolling (Schedule 10, Section 3)	ITS Product IC.35: Corridor Wide, ITS Pole and Tower Cross Sections for CCTV, MVRD, TTI, DSRC Poles, RWIS, and Enviromental Friction, 30% Submittal	IC.35.10	Approval	Preliminary (30%) plan level	Submit with ITS Package IC.20.91	IC.35.91
Corridor Wide	ITS and Tolling (Schedule 10, Section 3)	ITS Product IC.40: Corridor Wide, Ramp Metering Equipment and Ground Mounted Cabinet Cross Sections, 30% Submittal	IC.40.10	Approval	Preliminary (30%) plan level	Submit with ITS Package IC.20.91	IC.40.91
Corridor Wide	ITS and Tolling (Schedule 10, Section 3)	ITS Product IC.45: Corridor Wide, Profile Plans for LUS, SMVMS, DMS and VTMS Structures, 30% Submittal	IC.45.10	Approval	Preliminary (30%) plan level	ITS Package IC.45: Corridor Wide, Profile Plans for LUS, SMVMS, DMS and VTMS strcutures, 30% Submittal, including IC.50.10	IC.45.91
Corridor Wide	ITS and Tolling (Schedule 10, Section	ITS Product IC.50: Corridor Wide, CCTV and DSRC Coverage Plans, 30% Submittal	IC.50.10	Approval	Preliminary (30%) plan level	Submit with ITS Package IC.45.91	IC.50.91
Cover Tunnel Area	ITS and Tolling (Schedule 10, Section 3)	ITS Product IT.01: Cover Tunnel Area, ITS Network and Spicing Plans, 100% Design Submittal	IT.01.20	Approval	At final (100%) design review	Submit with ITS Package IT.21.92	
Cover Tunnel Area	ITS and Tolling (Schedule 10, Section 3)	ITS Product IT.01: Cover Tunnel Area, ITS Network and Spicing Plans, RFC Submittal	IT.01.30	Approval	At RFC	Submit with ITS Package IT.21.93	
Cover Tunnel Area	ITS and Tolling (Schedule 10, Section 3)	ITS Product IT.02: Cover Tunnel Area, Cross Sections for ITS and ETC Structures, including ITS pole and tower cross sections for CCTV, MVRD, TTL, DSRC poles; RWIS; Environmental Friction System, 100% Design Submittal	IT.02.20	Approval	At final (100%) design review	Submit with ITS Package IT.21.92	
Cover Tunnel Area	ITS and Tolling (Schedule 10, Section 3)	ITS Product IT.02: Cover Tunnel Area, Cross Sections for ITS and ETC Structures, including ITS pole and tower cross sections for CCTV, MVRD, TTL, DSRC poles; RWIS; Environmental Friction System, RFC Submittal	IT.02.30	Approval	At RFC	Submit with ITS Package IT.21.93	
Cover Tunnel Area	ITS and Tolling (Schedule 10, Section 3)	ITS Product IT.06: Cover Tunnel Area, CCTV and DSRC Coverage Plans, 100% Design Submittal	IT.06.20	Approval	At final (100%) design review	Submit with ITS Package IT.21.92	
Cover Tunnel Area	ITS and Tolling (Schedule 10, Section 3)	ITS Product IT.06: Cover Tunnel Area, CCTV and DSRC Coverage Plans, RFC Submittal	IT.06.30	Approval	At RFC	Submit with ITS Package IT.21.93	
Cover Tunnel Area	ITS and Tolling (Schedule 10, Section 3)	ITS Product IT.07: Cover Tunnel Area, Device Orientation Details, 100% Design Submittal	IT.07.20	Approval	At final (100%) design review	Submit with ITS Package IT.21.92	
Cover Tunnel Area	ITS and Tolling (Schedule 10, Section 3)	ITS Product IT.07: Cover Tunnel Area, Device Orientation Details, RFC Submittal	IT.07.30	Approval	At RFC	Submit with ITS Package IT.21.93	
Cover Tunnel Area	ITS and Tolling (Schedule 10, Section 3)	ITS Product IT.08: Cover Tunnel Area, Supporting Reports and design calculations, 100% Design Submittal	IT.08.20	Approval	At final (100%) design review	Submit with ITS Package IT.21.92	
Cover Tunnel Area	ITS and Tolling (Schedule 10, Section 3)	ITS Product IT.08: Cover Tunnel Area, Supporting Reports and design calculations, RFC Submittal	IT.08.30	Approval	At RFC	Submit with ITS Package IT.21.93	
Cover Tunnel Area	ITS and Tolling (Schedule 10, Section 3)	ITS Product IT.09: Cover Tunnel Area, Testing Plan for the Network Design, 100% Design Submittal	IT.09.20	Approval	At final (100%) design review	Submit with ITS Package IT.21.92	
Cover Tunnel Area	ITS and Tolling (Schedule 10, Section 3)	ITS Product IT.09: Cover Tunnel Area, Testing Plan for the Network Design, RFC Submittal	IT.09.30	Approval	At RFC	Submit with ITS Package IT.21.93	
Cover Tunnel Area	ITS and Tolling (Schedule 10, Section 3)	ITS Product IT.10: Cover Tunnel Area, Maintenance of ITS Plan, 100% Design Submittal	IT.10.20	Acceptance	30 Calendar Days prior to disruption of communications or device outages	ITS Package IT.10: Cover Tunnel Area, Maintenance of ITS Plan, 100% Design Submittal	IT.10.92
Cover Tunnel Area	ITS and Tolling (Schedule 10, Section 3)	ITS Product IT.10: Cover Tunnel Area, Maintenance of ITS Plan, RFC Submittal	IT.10.30	Approval	At RFC	ITS Package IT.10: Cover Tunnel Area, Maintenance of ITS Plan, RFC Submittal	IT.10.93
Cover Tunnel Area	ITS and Tolling (Schedule 10, Section 3)	ITS Product IT.20: Cover Tunnel Area, ITS and ETC, Civil Design Plans and Details, including locations of ETC, and ITS structures; ITS pole and tower locations for CCTV, MVRD, TTI, DSRC poles, RWIS, Environmental Friction System, Ramp metering equipment, LUS, SMVMS, DMS, and VTMS struxctures, Duct banks; Electrical power conduits; Supporting reports and design calculations, 100% Design Submittal	IT.20.20	Acceptance	At final (100%) design review	ITS Package IT.20: Cover Tunnel Area, Its and ETC Civil Design Plans and Details, 100% Design Submittal	IT.20.92
Cover Tunnel Area	ITS and Tolling (Schedule 10, Section 3)	ITS Product IT.20: Cover Tunnel Area, ITS and ETC, Civil Design Plans and Details, including locations of ETC, and ITS structures; ITS pole and tower locations for CCTV, MVRD, TTI, DSRC poles, RWIS, Environmental Friction System, Ramp metering equipment, LUS, SMVMS, DMS, and VTMS struxctures, Duct banks; Electrical power conduits; Supporting reports and design calculations, RFC Submittal	IT.20.30	Acceptance	At RFC	ITS Package IT.20: Cover Tunnel Area, Its and ETC Civel Design Plans and Details, RFC Submittal	ІТ.20.93
Cover Tunnel Area	ITS and Tolling (Schedule 10, Section 3)	ITS Product IT.21: Cover Tunnel Area, ITS and ETC, System Design Plans and Details, 100% Design Submittal	IT.21.20	Acceptance	At final (100%) design review	ITS Package IT.21: Cover Tunnel Area, ITS and ETC System Design Plans and Details, 100% Design Submittal, including IT.01.20, IT.02.20, IT.03.20, IT.04.20, IT.05.20, IT.06.20, IT.07.20, IT.08.20, IT.09.20	IT.21.92

				,			•
Cover Tunnel Area	ITS and Tolling (Schedule 10, Section 3)	ITS Product IT.21: Cover Tunnel Area, ITS and ETC, System Design Plans and Details, RFC Submittal	IT.21.30	Approval	At RFC	ITS Package IT.21: Cover Tunnel Area, ITS and ETC System Design Plans and Details, 100% Design Submittal, including IT.01.30, IT.02.30. IT.03.30, IT.04.30, IT.05.30, IT.06.30, IT.07.30, IT.08.30, IT.09.30	IT.21.93
Cover Tunnel Area	3)	ITS Product IT.30: Cover Tunnel Area, ConOps, System Integration Plan, Interface Control Doc & Data Flow Diagrams. RFC Submittal	IT.30.30			ITS Package IT.30: Cover Tunnel Area, ConOps, System Integration Plan, Interface Control Doc & Data Flow Diagrams. RFC Submittal	IT.30.93
Cover Tunnel Area	ITS and Tolling (Schedule 10, Section 3)	ITS Product IT.35: Cover Tunnel Area, System Test Plan. RFC Submittal	IT.35.30			ITS Package IT.35: Cover Tunnel Area, System Test Plan. RFC Submittal	IT.35.93
Area 1	Utilities (Schedule 10, Section 4)	Utility Product U1.10: Area 1, Utility No-Conflict Closeout (multiple)	U1.10.30	Acceptance	Prior to RFC Documents	Utility Package U1.10: Area 1, Utility No- Conflict Closeout (multiple).	U1.10.93
Area 1	Utilities (Schedule 10, Section 4)	Utility Product U1.20: Area 1, Utility Work Order, Draft Submittal (multiple)	U1.20.20	Acceptance		Utility Package U1.20: Utility Work Order, Draft Submittal (multiple).	U1.20.92
Area 1	Utilities (Schedule 10, Section 4)	Utility Product U1.20: Area 1, Utility Work Order, Final Submittal (multiple)	U1.20.30	Approval	Prior to RFC Documents	Utility Package U1.20: Utility Work Order, Final Submittal (multiple).	U1.20.93
Area 1	Utilities (Schedule 10, Section 4)	Utility Product U1.30: Area 1, DRAL, Draft Submittal (multiple)	U1.30.20	Acceptance		Utility Package U1.30: Area 1, DRAL, Draft Submittal (multiple).	U1.30.92
Area 1	Utilities (Schedule 10, Section 4)	Utility Product U1.30: Area 1, DRAL, Final Submittal (mutiple)	U1.30.30	Acceptance	Prior to RFC Documents	Utility Package U1.30: Area 1, DRAL, Final Submittal (mutiple).	U1.30.93
Area 1	Utilities (Schedule 10, Section 4)	Utility Product U1.35: Area 1, CRAL, Draft Submittal (multiple)	U1.35.20	Acceptance		Utility Package U1.35: Area 1, CRAL, Draft Submittal (multiple)	U1.35.92
Area 1	Utilities (Schedule 10, Section 4)	Utility Product U1.35: Area 1, CRAL, Final Submittal (multiple)	U1.35.30	Acceptance	Per Project Schedule	Utility Package U1.35: Area 1, CRAL, Final Submittal (multiple)	U1.35.93
Area 1	Utilities (Schedule 10, Section 4)	Utility Product U1.40: Area 1, Public Utility Plans, Water, 100% Design Submittal (6 locations)	U1.40.20	Acceptance		Utility Package U1.40: Area 1, Public Utility Plans, Water, 100% Design Submittal (multiple).	U1.40.92
Area 1	Utilities (Schedule 10, Section 4)	Utility Product U1.40: Area 1, Public Utility Plans, Water, RFC Submittal (6 location)	U1.40.30	Acceptance	Prior to RFC Documents	Utility Package U1.40: Area 1, Public Utility Plans, Water, RFC Submittal (multiple).	U1.40.93
Area 1	Utilities (Schedule 10, Section 4)	Utility Product U1.45: Area 1, Public Utility Plans, Sewer, 100% Design Submittal (6 location)	U1.45.20	Acceptance		Utility Package U1.45: Area 1, Public Utility Plans, Sewer, 100% Design Submittal (multiple).	U1.45.92
Area 1	Utilities (Schedule 10, Section 4)	Utility Product U1.45: Area 1, Public Utility Plans, Sewer, RFC Submittal (6 locations)	U1.45.30	Acceptance	Prior to RFC Documents	Utility Package U1.45: Area 1, Public Utility Plans, Sewer, RFC Submittal (multiple).	U1.45.93
Area 1	Utilities (Schedule 10, Section 4)	Utility Product U1.50: Area 1, Updated Wet Utility Drawings (4 times)	U1.50.30	Acceptance		Utility Package U1.50: Area 1, Updated Utility Drawings (4 times)	U1.50.93
Area 1	Utilities (Schedule 10, Section 4)	Utility Product U1.90: Area 1, Wet Utility As-Built Plans and Documents (multiple)	U1.90.30	Acceptance	Prior to Final Acceptance	Utility Package U1.90: Area 1, Utility As- Built Plans and Documents	U1.90.93
Area 2	Utilities (Schedule 10, Section 4)	Utility Product U2.10: Area 2, Utility No-Conflict Closeout (mutiple)	U2.10.30	Acceptance	Prior to RFC Documents	Utility Package U2.10: Area 2, Utility No- Conflict Closeout (mutiple).	U2.10.93
Area 2	Utilities (Schedule 10, Section 4)	Utility Product U2.20: Area 2, Utility Work Order, Draft Submittal	U2.20.20	Acceptance		Utility Package U2.20: Area 2, Utility Work Order, Draft Submittal.	U2.20.92
Area 2	Utilities (Schedule 10, Section 4)	Utility Product U2.20: Area 2, Utility Work Order, Final Submittal	U2.20.30	Approval	Prior to RFC Documents	Utility Package U2.20: Area 2, Utility Work Order, Final Submittal (multiple).	U2.20.93
Area 2	Utilities (Schedule 10, Section 4)	Utility Product U2.30: Area 2, DRAL, Draft Submittal	U2.30.20	Acceptance		Utility Package U2.30: Area 2, DRAL, Draft Submittal.	U2.30.92
Area 2	Utilities (Schedule 10, Section 4)	Utility Product U2.30: Area 2, DRAL, Final Submittal	U2.30.30	Acceptance	Prior to RFC Documents	Utility Package U2.30: Area 2, DRAL, Final Submittal.	U2.30.93
Area 2	Utilities (Schedule 10, Section 4)	Utility Product U2.35: Area 2, CRAL, Draft Submittal	U2.35.20	Acceptance		Utility Package U2.35: Area 2, CRAL, Draft Submittal	U2.35.92
Area 2	Utilities (Schedule 10, Section 4)	Utility Product U2.35: Area 2, CRAL, Final Submittal	U2.35.30	Acceptance	Per Project Schedule	Utility Package U2.35: Area 2, CRAL, Final Submittal	U2.35.93
Area 2	Utilities (Schedule 10, Section 4)	Utility Product U2.40: Area 2, Public Utility Plans, Water, 100% Design Submittal (5 locations)	U2.40.20	Acceptance		Utility Package U2.40: Area 2, Public Utility Plans, Water, 100% Design	U2.40.92
Area 2	Utilities (Schedule 10, Section 4)	Utility Product U2.40: Area 2, Public Utility Plans, Water, RFC Submittal (5 locations)	U2.40.30	Acceptance	Prior to RFC Documents	Submittal (multiple). Utility Package U2.40: Area 2, Public Utility Plans, Water, RFC Submittal	U2.40.93
Area 2	Utilities (Schedule 10, Section 4)	Utility Product U2.45: Area 2, Public Utility Plans, Sewer, 100% Design Submittal (5 locations)	U2.45.20	Acceptance		(multiple). Utility Package U2.45: Area 2, Public Utility Plans, Sewer, 100% Design Submittal (multiple).	U2.45.92
Area 2	Utilities (Schedule 10, Section 4)	Utility Product U2.45: Area 2, Public Utility Plans, Sewer, RFC Submittal (5 locations)	U2.45.30	Acceptance	Prior to RFC Documents	Utility Package U2.45: Area 2, Public Utility Plans, Sewer, RFC Submittal (multiple).	U2.45.93
Area 2	Section 4)	Utility Product U2.50: Area 2, Updated Wet Utility Drawings (4 times)	U2.50.30	Acceptance		Utility Package U2.50: Area 2, Updated Utility Drawings (4 times)	U2.50.93
Area 2	Utilities (Schedule 10, Section 4)	Utility Product U2.90: Area 2, Wet Utility As-Built Plans	U2.90.30	Acceptance	Prior to Final Acceptance	Utility Package U2.90: Area 2, Utility As- Built Plans and Documents	U2.90.93
Area 345	Utilities (Schedule 10, Section 4)	Utility Product U3.10: Area 345, Utility No-Conflict Closeout	U3.10.30	Acceptance	Prior to RFC Documents	Utility Package U3.10: Area 345, Utility No-Conflict Closeout.	U3.10.93

		•		anements mac	-		
Area 345	Utilities (Schedule 10, Section 4)	Utility Product U3.20: Area 345, Utility Work Order, Draft Submittal (multiple)	U3.20.20	Acceptance		Utility Package U3.20: Area 345, Utility Work Order, Draft Submittal.	U3.20.92
Area 345	Utilities (Schedule 10, Section 4)	Utility Product U3.20: Area 345, Utility Work Order, Final Submittal (multiple)	U3.20.30	Approval	Prior to RFC Documents	Utility Package U3.20: Area 345, Utility Work Order, Final Submittal (multiple)	U3.20.93
Area 345	Utilities (Schedule 10, Section 4)	Utility Product U3.30: Area 345, DRAL, Draft Submittal	U3.30.20	Acceptance		Utility Package U3.30: Area 345, DRAL, Draft Submittal.	U3.30.92
Area 345	Utilities (Schedule 10, Section 4)	Utility Product U3.30: Area 345, DRAL, Final Submittal	U3.30.30	Acceptance	Prior to RFC Documents	Utility Package U3.30: Area 345, DRAL, Final Submittal.	U3.30.93
Area 345	Utilities (Schedule 10, Section 4)	Utility Product U3.35: Area 345, CRAL, Draft Submittal	U3.35.20	Acceptance		Utility Package U3.35: Area 345, CRAL, Draft Submittal	U3.35.92
Area 345	Utilities (Schedule 10, Section 4)	Utility Product U3.35: Area 345, CRAL, Final Submittal	U3.35.30	Acceptance	Per Project Schedule	Utility Package U3.35: Area 345, CRAL, Final Submittal	U3.35.93
Area 345	Utilities (Schedule 10, Section 4)	Utility Product U3.40: Area 345, Public Utility Plans, Water, 100% Design Submittal (multiple)	U3.40.20	Acceptance		Utility Package U3.40: Area 345, Public Utility Plans, Water, 100% Design Submittal (multiple).	U3.40.92
Area 345	Utilities (Schedule 10, Section 4)	Utility Product U3.40: Area 345, Public Utility Plans, Water, RFC Submittal (multiple)	U3.40.30	Acceptance	Prior to RFC Documents	Utility Package U3.40: Area 345, Public Utility Plans, Water, RFC Submittal (multiple).	U3.40.93
Area 345	Utilities (Schedule 10, Section 4)	Utility Product U3.45: Area 345, Public Utility Plans, Sewer, 100% Design Submittal (multiple)	U3.45.20	Acceptance		Utility Package U3.45: Area 345, Public Utility Plans, Sewer, 100% Design Submittal (multiple).	U3.45.92
Area 345	Utilities (Schedule 10, Section 4)	Utility Product U3.45: Area 345, Public Utility Plans, Sewer, RFC Submittal (multiple)	U3.45.30	Acceptance	Prior to RFC Documents	Utility Package U3.45: Area 345, Public Utility Plans, Sewer, RFC Submittal (multiple).	U3.45.93
Area 345	Utilities (Schedule 10, Section 4)	Utility Product U3.50: Area 345, Updated Utility Drawings (4 times)	U3.50.30	Acceptance		Utility Package U3.50: Area 345, Updated Utility Drawings (4 times)	U3.50.93
Area 345	Utilities (Schedule 10, Section 4)	Utility Product U3.90: Area 345, Wet Utility As-Built Plans and Documents	U3.90.30	Acceptance	Prior to Final Acceptance	Utility Package U3.90: Area 345, Utility As-Built Plans and Documents	U3.90.93
Corridor Wide	Utilities (Schedule 10, Section 4)	Utility Product UC.10: Corridor Wide, Developer's Utility Matrix (multiple)	UC.10.30	Information	Monthly or at the Department's request	Utility Package UC.10: Corridor Wide, Developer's Utility Matrix	UC.10.93
Corridor Wide		Utility Product UC.20: Corridor Wide, Utility Relocation Cost Estimate, Draft Submittal	UC.20.20	Approval	Department of request	Utility Package UC.20: Corridor Wide, Utility Relocation Cost Estimate, Draft Submittal	UC.20.92
Corridor Wide	Utilities (Schedule 10, Section 4)	Utility Product UC.20: Corridor Wide, Utility Relocation Cost Estimate, Final Submittal	UC.20.30	Approval	Prior to RFC Documents	Utility Package UC.20: Corridor Wide, Utility Relocation Cost Estimate, Final Submittal	UC.20.93
Corridor Wide	Utilities (Schedule 10, Section 4)	Utility Product UC.30: Corridor Wide, Meeting Minutes (multiple)	UC.30.30	Acceptance	Four Working Days after meeting	Utility Package UC.30: Corridor Wide, Meeting Minutes	UC.30.93
Corridor Wide	Utilities (Schedule 10,	Utility Product UC.35: Corridor Wide, Sprint Reimbursement Agreement	UC.35.30	Acceptance	Prior to execution	Utility Package UC.35: Corridor Wide, Sprint Reimbursement Agreement	UC.35.93
Corridor Wide	Utilities (Schedule 10, Section 4)	Utility Product UC.40: Corridor Wide, Copy of Written Notice to Utility Owners (multiple)	UC.40.30	Information	Seven Calendar Days after Utility Owner notification	Utility Package UC.40: Corridor Wide, Copy of Written Notice to Utility Owners	UC.40.93
	Utilities (Schedule 10, Section 4)	Utility Product UC.41: Corridor Wide, Written Notice of Utility Owner Not Meeting Work Order Time Frame (multiple)	UC.41.30	Information	As Required	Utility Package UC.41: Corridor Wide, Written Notice of Utility Owner Not Meeting Work Order Time Frame	UC.41.93
Corridor Wide	Utilities (Schedule 10, Section 4)	Utility Product UC.42: Corridor Wide, Written Notice of Permit Violation (multiple)	UC.42.30	Information	As Required	Utility Package UC.42: Corridor Wide, Written Notice of Permit Violation	UC.42.93
	Utilities (Schedule 10, Section 4)	Utility Product UC.43: Corridor Wide, Written Notice of Failure of Utility Owner to Cooperate or Timely Perform (multiple)	UC.43.30	Information	As Required	Utility Package UC.43: Corridor Wide, Written Notice of Failure of Utility Owner to Cooperate or Timely Perform	UC.43.93
Corridor Wide	Survey (Schedule 10, Section 5)	Survey Product YC.10: Corridor Wide, Supplied Survey Data Verification Letter	YC.10.30	Information	60 Calendar Days after issuance of NTP 1	Survey Package YC.10: Corridor Wide, Supplied Survey Data Verification Letter	YC.10.93
	Survey (Schedule 10, Section 5)	Survey Product YC.20: Corridor Wide, Additional Survey Data	YC.20.30	Information	Within 60 Calendar Days of completed additional survey	Survey Package YC.20: Corridor Wide, Additional Survey Data	YC.20.93
Corridor Wide	Survey (Schedule 10, Section 5)	Survey Product YC.30: Corridor Wide, Documentation for the Preservation or Re-monumentation of Any Survey Monument or Marker	YC.30.30	Information	Submit with As-Built documentation	Survey Package YC.30: Corridor Wide, Documentation for Preservation or Re- monumentation of Survey Monuments or Markers	YC.30.93
Corridor Wide	Survey (Schedule 10, Section 5)	Survey Product YC.40: Corridor Wide, Revised Project Control Diagram	YC.40.30	Information	Prior to Final Acceptance	Survey Package YC.40: Corridor Wide, Revised Project Control Diagram	YC.40.93
Corridor Wide	Survey (Schedule 10, Section 5)	Survey Product YC.50: Corridor Wide, Survey Records Report	YC.50.30	Information	Prior to Final Acceptance	Survey Package YC.50: Corridor Wide, Survey Records Report	YC.50.93
Corridor Wide	Survey (Schedule 10, Section 5)	Survey Product YC.70: Corridor Wide, ROW Monumentation Plan	YC.70.30	Information	Prior to Substantial Completion	Survey Package YC.70: Corridor Wide, ROW Monumentation Plan	YC.70.93
Corridor Wide	Survey (Schedule 10, Section 5)	Survey Product YC.90: Corridor Wide, Survey As-Built Data and Records	YC.90.30	Information	Prior to Final Acceptance	Survey Package YC.60: Corridor Wide, Survey As-Built Data and Records	YC.90.93
Area 1	Roadway Pavements (Schedule 10, Section 6)	Pavement Product P1.01: Area 1, Supplemental geotechnical investigation report – I-70 Mainline	P1.01.30	Information	Submitted with Pavement Design Report	Submit with Area 1, I-70 Mainline and CDOT Roadway Pavement Design Report: P1.20.93.	
Area 1	Roadway Pavements (Schedule 10, Section 6)	Pavement Product P1.02: Area 1, Supplemental geotechnical investigation report – CDOT Roadways	P1.02.30	Information	Concurrent with Preliminary (30%) Level Plan Package	Submit with Area 1, I-70 Mainline and CDOT Roadway Pavement Design Report: P1.20.93.	
Area 1	Roadway Pavements (Schedule 10, Section 6)	Pavement Product P1.03: Area 1, Supplemental geotechnical investigation report – Local Agency Roadways	P1.03.30	Information	Submitted with Pavement Design Report	Submit with Area 1, Local Agency Roadways Pavement Design Report P1.21.93.	

		, -		I I I I I I I I I I I I I I I I I I I	, I	T	
Area 1	Roadway Pavements (Schedule 10, Section 6)	Pavement Product P1.04: Area 1, Supplemental geotechnical investigation report – Swansea Elementary School Outdoor Areas	P1.04.30	Information	Submitted with Pavement Design Report	Submit with Area1, Swansea Elementary School outdoor areas Pavement Design Report: P1.22.93	
Area 1	Roadway Pavements (Schedule 10, Section 6)	Pavement Product P1.20: Area 1, I-70 Mainline and CDOT Roadway Pavement Design Report	P1.20.30	Information	Concurrent with Preliminary (30%) Level Plan Package	Pavement Package P1.20: Area 1, I- 70 Mainline Pavement Design Report, including G1.61.30, G1.63.30, P1.01.30, P1.02.30	P1.20.93
Area 1	Roadway Pavements (Schedule 10, Section 6)	Pavement Product P1.21: Area 1, Local Agency Roadways Pavement Design Report	P1.21.30	Information	Concurrent with Preliminary (30%) Level Plan Package	Pavement Package P1.21: Area 1, Local Agency Roadways Pavement Design Report, including G1.62.30, P1.03.30	P1.21.93
Area 1	Roadway Pavements (Schedule 10, Section 6)	Pavement Product P1.22: Area 1, Swansea Elementary School Pavement Design Report	P1.22.30	Information	Concurrent with Preliminary (30%) Level Plan Package	Pavement Package P1.22: Area 1, Swansea Elementary School Pavement Design Report, including P1.04.30	P1.22.93
Area 1	Roadway Pavements (Schedule 10, Section 6)	Pavement Product P1.30: Area 1, Paving Quality Control Plan	P1.30.30	Information	At the pre-paving conference	Pavement Package P1.30: Area 1, Paving Quality Control Plan	P1.30.93
Area 1	Roadway Pavements (Schedule 10, Section 6)	Pavement Product P1.40: Area 1, SMA & HMA mix designs – I-70 Mainline	P1.40.30	Information	Condition to the initiation of paving Construction Work	Pavement Package P1.40: Area 1, SMA & HMA mix designs – I-70 Mainline	P1.40.93
Area 1	Roadway Pavements (Schedule 10, Section 6)	Pavement Product P1.41: Area 1, SMA & HMA mix designs – CDOT Roadways and Local Agency Roadways, Draft Submittal	P1.41.20	Acceptance	Condition to the initiation of paving Construction Work	Pavement Package P1.41: Area 1, SMA & HMA mix designs – CDOT Roadways and Local Agency Roadways, Draft Submittal	P1.41.92
Area 1	Roadway Pavements (Schedule 10, Section 6)	Pavement Product P1.41: Area 1, SMA & HMA mix designs – CDOT Roadways and Local Agency Roadways, Final Submittal	P1.41.30	Acceptance	Condition to the initiation of paving Construction Work	Pavement Package P1.41: Area 1, SMA & HMA mix designs – CDOT Roadways and Local Agency Roadways, Final Submittal	P1.41.93
Area 1	Roadway Pavements (Schedule 10, Section 6)	Pavement Product P1.50: Area 1, PCCP mix designs – I- 70 Mainline	P1.50.30	Information	Condition to the initiation of paving Construction Work	Pavement Package P1.50: Area 1, PCCP mix designs – I-70 Mainline	P1.50.93
Area 1	Roadway Pavements (Schedule 10, Section 6)	Pavement Product P1.51: Area 1, PCCP mix designs – CDOT Roadways and Local Agency Roadways, Draft Submittal	P1.51.20	Acceptance	Condition to the initiation of paving Construction Work	Pavement Package P1.51: Area 1, PCCP mix designs – CDOT Roadways and Local Agency Roadways, Draft Submittal	P1.51.92
Area 1	Roadway Pavements (Schedule 10, Section 6)	Pavement Product P1.51: Area 1, PCCP mix designs – CDOT Roadways and Local Agency Roadways, Final Submittal	P1.51.30	Acceptance	Condition to the initiation of paving Construction Work	Pavement Package P1.51: Area 1, PCCP mix designs – CDOT Roadways and Local Agency Roadways, Final Submittal	P1.51.93
Area 1	Roadway Pavements (Schedule 10, Section 6)	Pavement Product P1.60: Area 1, Detour pavement mix design	P1.60.30	Information	At the pre-paving conference	Pavement Package P1.60: Area 1, Detour pavement mix design	P1.60.93
Area 1	Roadway Pavements (Schedule 10, Section 6)	Pavement Product P1.70: Area 1, PCCP Jointing Plan – I- 70 Mainline, Draft Submittal	P1.70.20	Acceptance	Condition to the initiation of paving Construction Work	Pavement Package P1.70: Area 1, PCCP Jointing Plan – I-70 Mainline, Draft Submittal	P1.70.92
Area 1	Roadway Pavements (Schedule 10, Section 6)	Pavement Product P1.70: Area 1, PCCP Jointing Plan – I- 70 Mainline, Final Submittal	P1.70.30	Acceptance	Condition to the initiation of paving Construction Work	Pavement Package 70: Area 1, PCCP Jointing Plan – I-70 Mainline, Final Submittal	P1.70.93
Area 1	(Schedule 10, Section	Pavement Product P1.71: Area 1, PCCP Jointing Plan – CDOT Roadways and Local Agency Roadways, Draft Submittal	P1.71.20	Acceptance	Condition to the initiation of paving Construction Work	Pavement Package P1.71: Area 1, PCCP Jointing Plan – CDOT Roadways and Local Agency Roadways, Draft Submittal	P1.71.92
Area 1	•	Pavement Product P1.71: Area 1, PCCP Jointing Plan – CDOT Roadways and Local Agency Roadways, Final Submittal	P1.71.30	Acceptance	Condition to the initiation of paving Construction Work	Pavement Package P1.71: Area 1, PCCP Jointing Plan – CDOT Roadways and Local Agency Roadways, Final Submittal	P1.71.93
Area 1	Roadway Pavements (Schedule 10, Section 6)	Pavement Product P1.90: Area 1, Pavement As-Built Plans and Documents	P1.90.30	Acceptance	Prior to Final Acceptance	Pavement Package P1.90: Area 1, Pavement As-Built Plans and Documents	P1.90.93
Area 2	Roadway Pavements (Schedule 10, Section 6)	Pavement Product P2.01: Area 2, Supplemental geotechnical investigation report – I-70 Mainline	P2.01.30	Information	Submitted with Pavement Design Report	Submit with Area 2: I-70 Mainline Pavement Report: P2.20.93	
Area 2	Roadway Pavements (Schedule 10, Section 6)	Pavement Product P2.02: Area 2, Supplemental geotechnical investigation report – CDOT Roadways	P2.02.30	Information	Concurrent with Preliminary (30%) Level Plan Package	Pavement Package P2.02: Area 2, Supplemental geotechnical investigation report – CDOT Roadways.	P2.02.93
Area 2	Roadway Pavements (Schedule 10, Section 6)	Pavement Product P2.03: Area 2, Supplemental geotechnical investigation report – Local Agency Roadways	P2.03.30	Information	Submitted with Pavement Design Report	Submit with Area 2: Local Agency Roadways Pavement Design Report: P2.21.93	
Area 2	Roadway Pavements (Schedule 10, Section 6)	Pavement Product P2.20: Area 2, I-70 Mainline and CDOT Roadway Pavement Design Report	P2.20.30	Information	Concurrent with Preliminary (30%) Level Plan Package	Pavement Package P2.20: Area 2, I- 70 Mainline and CDOT Roadway Pavement Design Report, including P2.01.30	P2.20.93
Area 2	Roadway Pavements (Schedule 10, Section 6)	Pavement Product P2.21: Area 2, Local Agency Roadways Pavement Design Report	P2.21.30	Information	Concurrent with Preliminary (30%) Level Plan Package	Pavement Package P2.20: Area 2, I- 70 Mainline and CDOT Roadway Pavement Design Report, including P2.03.30	P2.21.93
Area 2	Roadway Pavements (Schedule 10, Section 6)	Pavement Product P2.30: Area 2, Paving Quality Control Plan	P2.30.30	Information	At the pre-paving conference	Pavement Package P2.30: Area 2, Paving Quality Control Plan	P2.30.93

		· ·		uncincints mac	3,		
Area 2	Roadway Pavements (Schedule 10, Section 6)	Pavement Product P2.40: Area 2, SMA & HMA mix designs, I-70 Mainline	P2.40.30	Information	Condition to the initiation of paving Construction Work	Pavement Package P2.40: Area 2, SMA & HMA Mix Designs, I-70 Mainline	P2.40.93
Area 2	Roadway Pavements (Schedule 10, Section 6)	Pavement Product P2.41: Area 2, SMA & HMA mix designs – CDOT Roadways and Local Agency Roadways, Draft Submittal	P2.41.20	Acceptance	Condition to the initiation of paving Construction Work	Pavement Package P2.41: Area 2, SMA & HMA Mix Designs – CDOT Roadways and Local Agency Roadways, Draft Submittal	P2.41.92
Area 2	Roadway Pavements (Schedule 10, Section 6)	Pavement Product P2.41: Area 2, SMA & HMA mix designs – CDOT Roadways and Local Agency Roadways, Final Submittal	P2.41.30	Acceptance	Condition to the initiation of paving Construction Work	Pavement Package: Area 2, SMA & HMA Mix Designs – CDOT Roadways and Local Agency Roadways, Final Submittal	P2.41.93
Area 2	Roadway Pavements (Schedule 10, Section 6)	Pavement Product P2.50: Area 2, PCCP mix designs – I- 70 Mainline	P2.50.30	Information	Condition to the initiation of paving Construction Work	Pavement Package P2.50: Area 2, PCCP Mix Designs – I-70 Mainline	P2.50.93
Area 2	Roadway Pavements (Schedule 10, Section 6)	Pavement Product P2.51: Area 2, PCCP mix designs – CDOT Roadways and Local Agency Roadways, Draft Submittal	P2.51.20	Acceptance	Condition to the initiation of paving Construction Work	Pavement Package P2.51: Area 2, PCCP Mix Designs – CDOT Roadways and Local Agency Roadways, Draft Submittal	P2.51.92
Area 2	Roadway Pavements (Schedule 10, Section 6)	Pavement Product P2.51: Area 2, PCCP mix designs – CDOT Roadways and Local Agency Roadways, Final Submittal	P2.51.30	Acceptance	Condition to the initiation of paving Construction Work	Pavement Package P2.51: Area 2, PCCP Mix Designs – CDOT Roadways and Local Agency Roadways, Final Submittal	P2.51.93
Area 2	Roadway Pavements (Schedule 10, Section 6)	Pavement Product P2.60: Area 2, Detour pavement mix design	P2.60.30	Information	At the pre-paving conference	Pavement Package P2.60: Area 2, Detour Pavement Mix Design	P2.60.93
Area 2	Roadway Pavements (Schedule 10, Section 6)	Pavement Product P2.70: Area 2, PCCP Jointing Plan – I- 70 Mainline, Draft Submittal	P2.70.20	Acceptance	Condition to the initiation of paving Construction Work	Pavement Package P2.70: Area 2, PCCP Jointing Plan – I-70 Mainline, Draft Submittal	P2.70.92
Area 2	Roadway Pavements (Schedule 10, Section 6)	Pavement Product P2.70: Area 2, PCCP Jointing Plan – I- 70 Mainline, Final Submittal	P2.70.30	Acceptance	Condition to the initiation of paving Construction Work	Pavement Package P2.70: Area 2, PCCP Jointing Plan – I-70 Mainline, Final Submittal	P2.70.93
Area 2	-	Pavement Product P2.71: Area 2, PCCP Jointing Plan – CDOT Roadways and Local Agency Roadways, Draft Submittal	P2.71.20	Acceptance	Condition to the initiation of paving Construction Work	Pavement Package P2.71: Area 2, PCCP Jointing Plan – CDOT Roadways and Local Agency Roadways, Draft Submittal	P2.71.92
Area 2	•	Pavement Product P2.71: Area 2, PCCP Jointing Plan – CDOT Roadways and Local Agency Roadways, Final Submittal	P2.71.30	Acceptance	Condition to the initiation of paving Construction Work	Pavement Package P2.71: Area 2, PCCP Jointing Plan – CDOT Roadways and Local Agency Roadways, Final Submittal	P2.71.93
Area 2	Roadway Pavements (Schedule 10, Section 6)	Pavement Product P2.90: Area 2, Pavement As-Built Plans and Documents	P2.90.30	Acceptance	Prior to Final Acceptance	Pavement Package P2.90: Area 2, Pavement As-Built Plans and Documents	P2.90.93
Area 345	Roadway Pavements (Schedule 10, Section 6)	Pavement Product P3.01: Area 345, Supplemental geotechnical investigation report – I-70 Mainline	P3.01.30	Information	Submitted with Pavement Design Report	Submit with Area 3: I-70 Mainline Pavement Report: P3.20.93	
Area 345	Roadway Pavements (Schedule 10, Section 6)	Pavement Product P3.02: Area 345, Supplemental geotechnical investigation report – CDOT Roadways	P3.02.30	Information	Concurrent with Preliminary (30%) Level Plan Package	Pavement Package P3.02: Area 345, Supplemental geotechnical investigation report – CDOT Roadways.	P3.02.93
	Roadway Pavements (Schedule 10, Section 6)	Pavement Product P3.03: Area 345, Supplemental geotechnical investigation report – Local Agency Roadways	P3.03.30	Information	Submitted with Pavement Design Report	Submit with Area 345: Local Agency Roadways Pavement Design Report: P3.21.93	
	Roadway Pavements (Schedule 10, Section 6)	Pavement Product P3.20: Area 345, I-70 Mainline Pavement Design Report	P3.20.30	Information	Concurrent with Preliminary (30%) Level Plan Package	Pavement Pacakge P3.20: Area 345, I-70 Mainline Pavement Design Report, including G3.06.30, G3.07.30, P3.01.30	P3.20.93
Area 345	Roadway Pavements (Schedule 10, Section 6)	Pavement Product P3.21: Area 345, Local Agency Roadways Pavement Design Report	P3.21.30	Information	Concurrent with Preliminary (30%) Level Plan Package	Pavement Package P3.21: Area 345, Local Agency Roadways Pavement Design Report, including G3.08.30, P3.08.30	P3.21.93
	Roadway Pavements (Schedule 10, Section 6)	Pavement Product P3.30: Area 345, Paving Quality Control Plan	P3.30.30	Information	At the pre-paving conference	Pavement Package P3.30: Area 345, Paving Quality Control Plan	P3.30.93
Area 345	Roadway Pavements (Schedule 10, Section 6)	Pavement Product P3.40: Area 345, SMA & HMA mix designs – I-70 Mainline	P3.40.30	Information	Condition to the initiation of paving Construction Work	Pavement Package P3.40: Area 345, SMA & HMA Mix Designs, I-70 Mainline	P3.40.93
Area 345	(Schedule 10, Section	Pavement Product P3.41: Area 345, SMA & HMA mix designs – CDOT Roadways and Local Agency Roadways, Draft Submittal	P3.41.20	Acceptance	Condition to the initiation of paving Construction Work	Pavement Package: Area 345, SMA & HMA Mix Designs, CDOT Roadways and Local Agency Roadways, Draft Submittal	P3.41.92
Area 345	-	Pavement Product P3.41: Area 345, SMA & HMA mix designs – CDOT Roadways and Local Agency Roadways, Final Submittal	P3.41.30	Acceptance	Condition to the initiation of paving Construction Work	Pavement Package P3.41: Area 345, SMA & HMA Mix Designs, CDOT Roadways and Local Agency Roadways, Final Submittal	P3.41.93
Area 345	Roadway Pavements (Schedule 10, Section 6)	Pavement Product P3.50: Area 345, PCCP mix designs – I- 70 Mainline	P3.50.30	Information	Condition to the initiation of paving Construction Work	Pavement Package P3.50: Area 345, PCCP Mix Designs, I- 70 Mainline	P3.50.93
Area 345	-	Pavement Product P3.51: Area 345, PCCP mix designs – CDOT Roadways and Local Agency Roadways, Draft Submittal	P3.51.20	Acceptance	Condition to the initiation of paving Construction Work	Pavement Package P3.51: Area 345, PCCP Mix Designs, CDOT Roadways and Local Agency Roadways, Draft Submittal	P3.51.92

				uncincints mac	3,		
	Roadway Pavements (Schedule 10, Section 6)	Pavement Product P3.51: Area 345, PCCP mix designs – CDOT Roadways and Local Agency Roadways, Final Submittal	P3.51.30	Acceptance	Condition to the initiation of paving Construction Work	Pavement Package P3.51: Area 345, PCCP Mix Designs, CDOT Roadways and Local Agency Roadways, Final Submittal	P3.51.93
	Roadway Pavements (Schedule 10, Section 6)	Pavement Product P3.60: Area 345, Detour pavement mix design	P3.60.30	Information	At the pre-paving conference	Pavement Package P3.60: Area 345, Detour Pavement Mix Design	P3.60.93
Area 345	Roadway Pavements (Schedule 10, Section 6)	Pavement Product P3.70: Area 345, PCCP Jointing Plan – I- 70 Mainline, Draft Submittal	P3.70.20	Acceptance	Condition to the initiation of paving Construction Work	Pavement Package P3.70: Area 345, PCCP Jointing Plan, I-70 Mainline, Draft Submittal	P3.70.92
	Roadway Pavements (Schedule 10, Section 6)	Pavement Product P3.70: Area 345, PCCP Jointing Plan – I- 70 Mainline, Final Submittal	P3.70.30	Acceptance	Condition to the initiation of paving Construction Work	Pavement Package P3.70: Area 345, PCCP Jointing Plan, I-70 Mainline, Final Submittal	P3.70.93
	Roadway Pavements (Schedule 10, Section 6)	Pavement Product P3.72: Area 345, PCCP Jointing Plan – CDOT Roadways and Local Agency Roadways, Draft Submittal	P3.71.20	Acceptance	Condition to the initiation of paving Construction Work	Pavement Package P3.71: Area 345, PCCP Jointing Plan, CDOT Roadways and Local Agency Roadways, Draft Submittal	P3.71.92
	Roadway Pavements (Schedule 10, Section 6)	Pavement Product P3.72: Area 345, PCCP Jointing Plan — CDOT Roadways and Local Agency Roadways, Final Submittal	P3.71.30	Acceptance	Condition to the initiation of paving Construction Work	Pavement Package P3.71: Area 345, PCCP Jointing Plan, CDOT Roadways and Local Agency Roadways, Final Submittal	P3.71.93
Area 345	Roadway Pavements (Schedule 10, Section 6)	Pavement Product P3.90: Area 345, Pavement As-Built Plans and Documents	P3.90.30	Acceptance	Prior to Final Acceptance	Pavement Package P3.90: Area 345, Pavement As-Built Plans and Documents	P3.90.93
Corridor Wide	Roadway Pavements (Schedule 10, Section 6)	Pavement Product PC.05: Corridor Wide, Temporary Detour Pavement Design, Final Submittal	PC.05.30			Pavement Package PC.05: Corridor Wide, Temporary Detour Pavement Design, Final Submittal	PC.05.93
Area 1	Earthwork and Geotechnical (Schedule 10, Section 7)	Geotechnical Product G1.01: Area 1, Bridges S1.01.A, S1.02.A, Foundation Design Memo	G1.01.10	Information	Submitted as part of the Preliminary Design Package and/or In-Process Design Packages	Submit with Bridge Package B1.01.90: Area 1, Bridges S1.01.A, S1.02.A, Concept Plan Submittal	
Area 1	Earthwork and Geotechnical (Schedule 10, Section 7)	Geotechnical Product G1.01: Area 1, Bridges S1.01.A, S1.02.A, Foundation Design Report, Draft Submittal	G1.01.20	Acceptance	Submitted as part of the Preliminary Design Package and/or In-Process Design Packages	Submit with Bridge Package B1.01.91: Area 1, Bridges S1.01.A, S1.02.A, 30% Design Submittal	
Area 1	7)	Geotechnical Product G1.01: Area 1, Bridges S1.01.A, S1.02.A, Foundation Design Report, Final Submittal	G1.01.30	Acceptance	Submitted as part of the Preliminary Design Package and/or In-Process Design Packages	Submit with Bridge Package B1.01.92: Area 1, Bridges S1.01.A, S1.02.A, 100% Design Submittal	
Area 1	Earthwork and Geotechnical (Schedule 10, Section 7)	Geotechnical Product G1.02: Area 1, Bridges S1.05.A, S1.06.A, Foundation Design Memo	G1.02.10	Information	Submitted as part of the Preliminary Design Package and/or In-Process Design Packages	Submit with Bridge Package B1.02.90: Area 1, Bridges S1.05.A, S1.06.A, Concept Plan Submittal	
Area 1	Earthwork and Geotechnical (Schedule 10, Section 7)	Geotechnical Product G1.02: Area 1, Bridges S1.05.A, S1.06.A, Foundation Design Report, Draft Submittal	G1.02.20	Acceptance	Submitted as part of the Preliminary Design Package and/or In-Process Design Packages	Submit with Bridge Package B1.02.91: Area 1, Bridges S1.05.A, S1.06.A, 30% Design Submittal	
Area 1	Earthwork and Geotechnical (Schedule 10, Section 7)	Geotechnical Product G1.02: Area 1, Bridges S1.05.A, S1.06.A, Foundation Design Report, Final Submittal	G1.02.30	Acceptance	Submitted as part of the Preliminary Design Package and/or In-Process Design Packages	Submit with Bridge Package B1.02.93: Area 1, Bridges S1.05.A, S1.06.A, 100% Design Submittal	
Area 1	Earthwork and Geotechnical (Schedule 10, Section 7)	Geotechnical Product G1.03: Area 1, Bridge S1.08.A, Foundation Design Memo	G1.03.10	Information	Submitted as part of the Preliminary Design Package and/or In-Process Design Packages	Submit with Bridge Package B1.03.90: Area 1, Bridge S1.08.A, Concept Plan Submittal	
Area 1	Earthwork and Geotechnical (Schedule 10, Section	Geotechnical Product G1.03: Area 1, Bridge S1.08.A, Foundation Design Report, Draft Submittal	G1.03.20	Acceptance	Submitted as part of the Preliminary Design Package and/or In-Process Design Packages	Submit with Bridge Package B1.03.91: Area 1, Bridge S1.08.A, 30% Design Submittal	
Area 1	Earthwork and Geotechnical (Schedule 10, Section 7)	Geotechnical Product G1.03: Area 1, Bridge S1.08.A, Foundation Design Report, Final Submittal	G1.03.30	Acceptance	Submitted as part of the Preliminary Design Package and/or In-Process Design Packages	Submit with Bridge Package B1.03.92: Area 1, Bridge S1.08.A, 100% Design Submittal	
Area 1	Earthwork and Geotechnical (Schedule 10, Section 7)	Geotechnical Product G1. 04: Area 1, Bridge S1.10.A, Foundation Design Memo	G1.04.10	Information	Submitted as part of the Preliminary Design Package and/or In-Process Design Packages	Submit with Bridge Package B1.04.90: Area 1, Bridge S1.10.A, Concept Plan Submittal	
Area 1	Earthwork and Geotechnical (Schedule 10, Section 7)	Geotechnical Product G1. 04: Area 1, Bridge S1.10.A, Foundation Design Report, Draft Submittal	G1.04.20	Acceptance	Submitted as part of the Preliminary Design Package and/or In-Process Design Packages	Submit with Bridge Package B1.04.91: Area 1, Bridge S1.10.A, 30% Design Submittal	
Area 1	Earthwork and Geotechnical (Schedule 10, Section 7)	Geotechnical Product G1. 04: Area 1, Bridge S1.10.A, Foundation Design Report, Final Submittal	G1.04.30	Acceptance	Submitted as part of the Preliminary Design Package and/or In-Process Design	Submit with Bridge Package B1.04.92: Area 1, Bridge S1.10.A, 100% Design Submittal	
Area 1	Earthwork and Geotechnical (Schedule 10, Section	Geotechnical Product G1. 06: Area 1, Bridge S1.12.A, Foundation Design Memo	G1.06.10	Information	Packages Submitted as part of the Preliminary Design Package and/or In-Process Design Packages	Submit with Bridge Package B1.06.90: Area 1, Bridge S1.12.A, Concept Plan Submittal	
Area 1	Earthwork and Geotechnical (Schedule 10, Section	Geotechnical Product G1. 06: Area 1, Bridge S1.12.A, Foundation Design Report, Draft Submittal	G1.06.20	Acceptance	Packages Submitted as part of the Preliminary Design Package and/or In-Process Design Packages	Submit with Bridge Package B1.06.91: Area 1, Bridge S1.12.A, 30% Design Submittal	
Area 1	Earthwork and Geotechnical (Schedule 10, Section 7)	Geotechnical Product G1. 06: Area 1, Bridge S1.12.A, Foundation Design Report, Final Submittal	G1.06.30	Acceptance	Packages Submitted as part of the Preliminary Design Package and/or In-Process Design Packages	Submit with Bridge Package B1.06.92: Area 1, Bridge S1.12.A, 100% Design Submittal	

				uncincina mac	3,		
Area 1	7)	Geotechnical Product G1.07: Area 1, Bridge S1.13.A, Foundation Design Memo	G1.07.10	Information	Submitted as part of the Preliminary Design Package and/or In-Process Design Packages	Submit with Bridge Package B1.07.90: Area 1, Bridge S1.13.A, Concept Plan Submittal	
Area 1	7)	Geotechnical Product G1.07: Area 1, Bridge S1.13.A, Foundation Design Report, Draft Submittal	G1.07.20	Acceptance	Submitted as part of the Preliminary Design Package and/or In-Process Design Packages	Submit with Bridge Package B1.07.91: Area 1, Bridge S1.13.A, 30% Design Submittal	
Area 1	7)	Geotechnical Product G1.07: Area 1, Bridge S1.13.A, Foundation Design Report, Final Submittal	G1.07.30	Acceptance	Submitted as part of the Preliminary Design Package and/or In-Process Design Packages	Submit with Bridge Package B1.07.92: Area 1, Bridge S1.13.A, 100% Design Submittal	
Area 1	7)	Geotechnical Product G1.08: Area 1, Bridge S1.14.A, Foundation Design Memo	G1.08.10	Information	Submitted as part of the Preliminary Design Package and/or In-Process Design Packages	Submit with Bridge Package B1.08.90: Area 1, Bridge S1.14.A, Concept Plan Submittal	
Area 1	7)	Geotechnical Product G1.08: Area 1, Bridge S1.14.A, Foundation Design Report, Draft Submittal	G1.08.20	Acceptance	Submitted as part of the Preliminary Design Package and/or In-Process Design Packages	Submit with Bridge Package B1.08.91: Area 1, Bridge S1.14.A, 30% Design Submittal	
Area 1	Earthwork and Geotechnical (Schedule 10, Section 7)	Geotechnical Product G1.08: Area 1, Bridge S1.14.A, Foundation Design Report, Final Submittal	G1.08.30	Acceptance	Submitted as part of the Preliminary Design Package and/or In-Process Design Packages	Submit with Bridge Package B1.08.92: Area 1, Bridge S1.14.A, 100% Design Submittal	
Area 1	7)	Geotechnical Product G1.09: Area 1, Bridge S1.15.A, Foundation Design Memo	G1.09.10	Information	Submitted as part of the Preliminary Design Package and/or In-Process Design Packages	Submit with Bridge Package B1.09.90: Area 1, Bridge S1.15.A, Concept Plan Submittal	
Area 1	7)	Geotechnical Product G1.09: Area 1, Bridge S1.15.A, Foundation Design Report, Draft Submittal	G1.09.20	Acceptance	Submitted as part of the Preliminary Design Package and/or In-Process Design Packages	Submit with Bridge Package B1.09.91: Area 1, Bridge S1.15.A, 30% Design Submittal	
Area 1	Earthwork and Geotechnical (Schedule 10, Section 7)	Geotechnical Product G1.09: Area 1, Bridge S1.15.A, Foundation Design Report, Final Submittal	G1.09.30	Acceptance	Submitted as part of the Preliminary Design Package and/or In-Process Design Packages	Submit with Bridge Package B1.09.92: Area 1, Bridge S1.15.A, 100% Design Submittal	
Area 1	Earthwork and Geotechnical (Schedule 10, Section 7)	Geotechnical Product G1.10: Area 1, Bridge S1.16.A, Foundation Design Memo	G1.10.10	Information	Submitted as part of the Preliminary Design Package and/or In-Process Design Packages	Submit with Bridge Package B1.10.90: Area 1, Bridge S1.16.A, Concept Plan Submittal	
Area 1	Earthwork and Geotechnical (Schedule 10, Section 7)	Geotechnical Product G1.10: Area 1, Bridge S1.16.A, Foundation Design Report, Draft Submittal	G1.10.20	Acceptance	Submitted as part of the Preliminary Design Package and/or In-Process Design Packages	Submit with Bridge Package B1.10.91: Area 1, Bridge S1.16.A, 30% Design Submittal	
Area 1	Earthwork and Geotechnical (Schedule 10, Section 7)	Geotechnical Product G1.10: Area 1, Bridge S1.16.A, Foundation Design Report, Final Submittal	G1.10.30	Acceptance	Submitted as part of the Preliminary Design Package and/or In-Process Design Packages	Submit with Bridge Package B1.10.92: Area 1, Bridge S1.16.A, 100% Design Submittal	
Area 1	Earthwork and Geotechnical (Schedule 10, Section 7)	Geotechnical Product G1.11: Area 1, Bridge S1.17.A, Foundation Design Memo	G1.11.10	Information	Submitted as part of the Preliminary Design Package and/or In-Process Design Packages	Submit with Bridge Package B1.11.90: Area 1, Bridge S1.17.A, Concept Plan Submittal	
Area 1	Earthwork and Geotechnical (Schedule 10, Section 7)	Geotechnical Product G1.11: Area 1, Bridge S1.17.A, Foundation Design Report, Draft Submittal	G1.11.20	Acceptance	Submitted as part of the Preliminary Design Package and/or In-Process Design Packages	Submit with Bridge Package B1.11.91: Area 1, Bridge S1.17.A, 30% Design Submittal	
Area 1	7)	Geotechnical Product G1.11: Area 1, Bridge S1.17.A, Foundation Design Report, Final Submittal	G1.11.30	Acceptance	Submitted as part of the Preliminary Design Package and/or In-Process Design Packages	Submit with Bridge Package B1.11.92: Area 1, Bridge S1.17.A, 100% Design Submittal	
Area 1	Earthwork and Geotechnical (Schedule 10, Section 7)	Geotechnical Product G1.12: Area 1, Bridge S1.18.A, S1.19A, Foundation Design Memo	G1.12.10	Information	Submitted as part of the Preliminary Design Package and/or In-Process Design Packages	Submit with Bridge Package B1.12.90: Area 1, Bridges S1.18.A, S1.19.A, Concept Plan Submittal	
Area 1	Earthwork and Geotechnical (Schedule 10, Section 7)	Geotechnical Product G1.12: Area 1, Bridge S1.18.A, S1.19.A, Foundation Design Report, Draft Submittal	G1.12.20	Acceptance	Submitted as part of the Preliminary Design Package and/or In-Process Design Packages	Submit with Bridge Package B1.12.91: Area 1, Bridges S1.18.A, S1.19.A, 30% Design Submittal	
Area 1	Earthwork and Geotechnical (Schedule 10, Section 7)	Geotechnical Product G1.12: Area 1, Bridge S1.18.A, S1.19.A, Foundation Design Report, Final Submittal	G1.12.30	Acceptance	Submitted as part of the Preliminary Design Package and/or In-Process Design Packages	Submit with Bridge Package B1.12.92: Area 1, Bridges S1.18.A, S1.19.A, 100% Design Submittal	
Area 1	Earthwork and Geotechnical (Schedule 10, Section 7)	Geotechnical Product G1.15: Area 1, Alternative subgrade treatments, Draft Submittal	G1.15.20	Acceptance	Before any embankment, aggregate base course, pavement and pavement- related Construction Work	Submit with Roadway Package R1.10.92: Area 1, Mainline Roadway Plans, 100% Design Submittal	
Area 1	Earthwork and Geotechnical (Schedule 10, Section 7)	Geotechnical Product G1.15: Area 1, Alternative subgrade treatments, Final Submittal	G1.15.30	Acceptance	commences Before any embankment, aggregate base course, pavement and pavement- related Construction Work commences	Submitted with Roadway Package R1.10.93: Area 1, Mainline Roadway Plans, RFC Submittal	
Area 1	Earthwork and Geotechnical (Schedule 10, Section 7)	Geotechnical Product G1.21: Area 1, Wall 1.03, Foundation Design Memo	G1.21.10	Information	Submitted as part of the Preliminary Design Package and/or In-Process Design Packages	Submit with Wall Package W1.01.90: Area 1, Wall 1.03, Concept Plan Submittal	
Area 1	7)	Geotechnical Product G1.21: Area 1, Wall 1.03, Foundation Design Report, Draft Submittal	G1.21.20	Acceptance	Submitted as part of the Preliminary Design Package and/or In-Process Design Packages	Submit with Wall Package W1.01.91: Area 1, Wall 1.03, 30% Design Submittal	
Area 1	Earthwork and Geotechnical (Schedule 10, Section 7)	Geotechnical Product G1.21: Area 1, Wall 1.03, Foundation Design Report, Final Submittal	G1.21.30	Acceptance	Submitted as part of the Preliminary Design Package and/or In-Process Design Packages	Submit with Wall Package W1.01.92: Area 1, Wall 1.03, 100% Design Submittal	

		DRTL (Deliv			8 =,		
Area 1	Earthwork and Geotechnical (Schedule 10, Section	Geotechnical Product G1.22: Area 1, Walls W1.06, W1.07, W1.08, W1.09, W1.10, W1.12A, W1.12B, W1.13, Foundation Design Memo	G1.22.10	Information	Submitted as part of the Preliminary Design Package and/or In-Process Design Packages	Submit with Wall Package W1.02.90: Area 1, Walls W1.06, W1.07, W1.08, W1.09, W1.10, W1.12A, W1.12B, W1.13, Concept Plan Submittal	
Area 1	Earthwork and Geotechnical (Schedule 10, Section 7)	Geotechnical Product G1.22: Area 1, Walls W1.06, W1.07, W1.08, W1.09, W1.10, W1.12A, W1.12B, W1.13, Foundation Design Report, Draft Submittal	G1.22.20	Acceptance	Submitted as part of the Preliminary Design Package and/or In-Process Design Packages	Submit with Wall Package W1.02.91: Area 1, Walls W1.06, W1.07, W1.08, W1.09, W1.10, W1.12A, W1.12B, W1.13,	
Area 1	Earthwork and Geotechnical (Schedule 10, Section 7)	Geotechnical Product G1.22: Area 1, Walls W1.06, W1.07, W1.08, W1.09, W1.10, W1.12A, W1.12B, W1.13, Foundation Design Report, Final Submittal	G1.22.30	Acceptance	Submitted as part of the Preliminary Design Package and/or In-Process Design Packages	30% Design Submittal Submit with Wall Package W1.02.92: Area 1, Walls W1.06, W1.07, W1.08, W1.09, W1.10, W1.12A, W1.12B, W1.13, 100% Design Submittal	
Area 1	(Schedule 10, Section 7)	Geotechnical Product G1.23: Area 1, Walls W1.14, W1.16, W1.17, W1.19, Foundation Design Memo	G1.23.10	Information	Submitted as part of the Preliminary Design Package and/or In-Process Design Packages	Submit with Wall Package W1.03.90: Area 1, Walls W1.14, W1.16, W1.17, W1.19, Concept Plan Submittal	
Area 1	(Schedule 10, Section 7)	Geotechnical Product G1.23: Area 1, Walls W1.14, W1.16, W1.17, W1.19, Foundation Design Report, Draft Submittal	G1.23.20	Acceptance	Submitted as part of the Preliminary Design Package and/or In-Process Design Packages	Submit with Wall Package W1.03.91: Area 1, Walls W1.14, W1.16, W1.17, W1.19, 30% Design Submittal	
Area 1	(Schedule 10, Section 7)	Geotechnical Product G1.23: Area 1, Walls W1.14, W1.16, W1.17, W1.19, Foundation Design Report, Final Submittal	G1.23.30	Acceptance	Submitted as part of the Preliminary Design Package and/or In-Process Design Packages	Submit with Wall Package W1.03.92: Area 1, Walls W1.14, W1.16, W1.17, W1.19, 100% Design Submittal	
Area 1	(Schedule 10, Section 7)	Geotechnical Product G1.24: Area 1, Walls W1.20, W1.21, W1.22, W1.23, W1.24, Foundation Design Memo	G1.24.10	Information	Submitted as part of the Preliminary Design Package and/or In-Process Design Packages	Submit with Wall Package W1.04.90: Area 1, W1.20, W1.21, W1.22, W1.23, W1.24, Concept Plan Submittal	
Area 1	Earthwork and Geotechnical (Schedule 10, Section 7)	Geotechnical Product G1.24: Area 1, Walls W1.20, W1.21, W1.22, W1.23, W1.24, Foundation Design Report, Draft Submittal	G1.24.20	Acceptance	Submitted as part of the Preliminary Design Package and/or In-Process Design Packages	Submit with Wall Package W1.04.91: Area 1, W1.20, W1.21, W1.22, W1.23, W1.24, 30% Design Submittal	
Area 1	7)	Geotechnical Product G1.24: Area 1, Walls W1.20, W1.21, W1.22, W1.23, W1.24, Foundation Design Report, Final Submittal	G1.24.30	Acceptance	Submitted as part of the Preliminary Design Package and/or In-Process Design Packages	Submit with Wall Package W1.04.92: Area 1, W1.20, W1.21, W1.22, W1.23, W1.24, 100% Design Submittal	
Area 1	(Schedule 10, Section 7)	Geotechnical Product G1.25: Area 1, Walls W1.25, W1.26, Foundation Design Memo	G1.25.10	Information	Submitted as part of the Preliminary Design Package and/or In-Process Design Packages	Submit with Wall Package W1.05.90: Area 1, Walls W1.25, W1.26, Concept Plan Submittal	
Area 1	(Schedule 10, Section 7)	Geotechnical Product G1.25: Area 1, Walls W1.25, W1.26, Foundation Design Report, Draft Submittal	G1.25.20	Acceptance	Submitted as part of the Preliminary Design Package and/or In-Process Design Packages	Submit with Wall Package W1.05.91: Area 1, Walls W1.25, W1.26, 30% Design Submittal	
Area 1	(Schedule 10, Section 7)	Geotechnical Product G1.25: Area 1, Walls W1.25, W1.26, Foundation Design Report, Final Submittal	G1.25.30	Acceptance	Submitted as part of the Preliminary Design Package and/or In-Process Design Packages	Submit with Wall Package W1.05.92: Area 1, Walls W1.25, W1.26, 100% Design Submittal	
Area 1	Earthwork and Geotechnical (Schedule 10, Section 7)	Geotechnical Product G1.26: Area 1, Walls W1.27, W1.27A, W1.28, W1.29, W1.30, W1.31, W1.32, Foundation Design Memo	G1.26.10	Information	Submitted as part of the Preliminary Design Package and/or In-Process Design Packages	Submit with Wall Package W1.06.90: Area 1, Walls W1.27, W1.27A, W1.28, W1.29, W1.30, W1.31, W1.32, Concept Plan Submittal	
Area 1	Earthwork and Geotechnical (Schedule 10, Section 7)	Geotechnical Product G1.26: Area 1, Walls W1.27, W1.27A, W1.28, W1.29, W1.30, W1.31, W1.32, Foundation Design Report, Draft Submittal	G1.26.20	Acceptance	Submitted as part of the Preliminary Design Package and/or In-Process Design Packages	Submit with Wall Package W1.06.91: Area 1, Walls W1.27, W1.27A, W1.28, W1.29, W1.30, W1.31, W1.32, 30% Design Submittal	
Area 1	7)	Geotechnical Product G1.26: Area 1, Walls W1.27, W1.27A, W1.28, W1.29, W1.30, W1.31, W1.32, Foundation Design Report, Final Submittal		Acceptance	Submitted as part of the Preliminary Design Package and/or In-Process Design Packages	Submit with Wall Package W1.06.92: Area 1, Walls W1.27, W1.27A, W1.28, W1.29, W1.30, W1.31, W1.32, 100% Design Submittal	
Area 1	(Schedule 10, Section 7)	Geotechnical Product G1.27: Area 1, Walls W1.34, W1.35, W1.36, Foundation Design Memo	G1.27.10	Information	Submitted as part of the Preliminary Design Package and/or In-Process Design Packages	Submit with Wall Package W1.07.90: Area 1, Walls W1.34, W1.35, W1.36, Concept Plan Submittal	
Area 1	7)	Geotechnical Product G1.27: Area 1, Walls W1.34, W1.35, W1.36, Foundation Design Report, Draft Submittal	G1.27.20	Acceptance	Packages Submitted as part of the Preliminary Design Package and/or In-Process Design Packages	Submit with Wall Package W1.07.91: Area 1, Walls W1.34, W1.35, W1.36, 30% Design Submittal	
Area 1	7)	Geotechnical Product G1.27: Area 1, Walls W1.34, W1.35, W1.36, Foundation Design Report, Final Submittal	G1.27.30	Acceptance	Submitted as part of the Preliminary Design Package and/or In-Process Design Packages	Submit with Wall Package W1.07.92: Area 1, Walls W1.34, W1.35, W1.36, 100% Design Submittal	
Area 1	7)	Geotechnical Product G1.28: Area 1, Walls W1.37, W1.38, W1.39, W1.40, Foundation Design Memo	G1.28.10	Information	Submitted as part of the Preliminary Design Package and/or In-Process Design Packages	Submit with Wall Package W1.08.90: Area 1, Walls W1.37, W1.38, W1.39, W1.40, Concept Plan Submittal	
Area 1	7)	Geotechnical Product G1.28: Area 1, Walls W1.37, W1.38, W1.39, W1.40, Foundation Design Report, Draft Submittal	G1.28.20	Acceptance	Submitted as part of the Preliminary Design Package and/or In-Process Design Packages	Submit with Wall Package W1.08.91: Area 1, Walls W1.37, W1.38, W1.39, W1.40, 30% Design Submittal	
Area 1	Earthwork and Geotechnical (Schedule 10, Section 7)	Geotechnical Product G1.28: Area 1, Walls W1.37, W1.38, W1.39, W1.40, Foundation Design Report, Final Submittal	G1.28.30	Acceptance	Submitted as part of the Preliminary Design Package and/or In-Process Design Packages	Submit with Wall Package W1.08.92: Area 1, Walls W1.37, W1.38, W1.39, W1.40, 100% Design Submittal	
Area 1	/)	Geotechnical Product G1.29: Area 1, Walls W1.41, W1.42, W1.43, W1.44, W1.44A, W1.45, W1.45A, W1.46, W1.47, Foundation Design Memo	G1.29.10	Information	Submitted as part of the Preliminary Design Package and/or In-Process Design Packages	Submit with Wall Package W1.09.90: Area 1, Walls W1.41, W1.42, W1.43, W1.44, W1.44A, W1.45, W1.45A, W1.46, W1.47, Concept Plan Submittal	
Area 1	Earthwork and Geotechnical (Schedule 10, Section 7)	Geotechnical Product G1.29: Area 1, Walls W1.41, W1.42, W1.43, W1.44, W1.44A, W1.45, W1.45A, W1.46, W1.47, Foundation Design Report, Draft Submittal	G1.29.20	Acceptance	Submitted as part of the Preliminary Design Package and/or In-Process Design Packages	Submit with Wall Package W1.09.91: Area 1, Walls W1.41, W1.42, W1.43, W1.44, W1.44A, W1.45, W1.45A, W1.46, W1.47. 30% Design Submittal	

		DITTE (DEIN			-		
Area 1	(Schedule 10 Section	Geotechnical Product G1.29: Area 1, Walls W1.41, W1.42, W1.43, W1.44, W1.44A, W1.45, W1.45A, W1.46, W1.47, Foundation Design Report, Final Submittal	G1.29.30	Acceptance	Submitted as part of the Preliminary Design Package and/or In-Process Design Packages	Submit with Wall Package W1.09.92: Area 1, Walls W1.41, W1.42, W1.43, W1.44, W1.44A, W1.45, W1.45A, W1.46, W1.47, 100% Design Submittal	
Area 1	Earthwork and Geotechnical (Schedule 10, Section 7)	Geotechnical Product G1.30: Area 1, Walls W1.48, W1.49, W1.50, W1.50A, W1.51, W1.52, W1.52A, W1.53, W1.54, W1.55, Foundation Design Memo	G1.30.10	Information	Submitted as part of the Preliminary Design Package and/or In-Process Design Packages	Submit with Wall Package W1.10.90: Area 1, Walls W1.48, W1.49, W1.50, W1.50A, W1.51, W1.52, W1.52A, W1.53, W1.54, W1.55, Concept Plan Submittal	
Area 1	Earthwork and Geotechnical (Schedule 10, Section 7)	Geotechnical Product G1.30: Area 1, Walls W1.48, W1.49, W1.50, W1.50A, W1.51, W1.52, W1.52A, W1.53, W1.54, W1.55, Foundation Design Report, Draft Submittal	G1.30.20	Acceptance	Submitted as part of the Preliminary Design Package and/or In-Process Design Packages	Submit with Wall Package W1.10.91: Area 1, Walls W1.48, W1.49, W1.50, W1.50A, W1.51, W1.52, W1.52A, W1.53, W1.54, W1.55, 30% Design Submittal	
Area 1	Earthwork and Geotechnical (Schedule 10, Section 7)	Geotechnical Product G1.30: Area 1, Walls W1.48, W1.49, W1.50, W1.50A, W1.51, W1.52, W1.52A, W1.53, W1.54, W1.55, Foundation Design Report, Final Submittal	G1.30.30	Acceptance	Submitted as part of the Preliminary Design Package and/or In-Process Design Packages	Submit with Wall Package W1.10.92: Area 1, Walls W1.48, W1.49, W1.50, W1.50A, W1.51, W1.52, W1.52A, W1.53, W1.54, W1.55, 100% Design Submittal	
Area 1	Earthwork and Geotechnical (Schedule 10, Section 7)	Geotechnical Product G1.32: Area 1 Sound Walls, Foundation Design Report, Draft Submittal	G1.32.20	Acceptance	Submitted as part of the Preliminary Design Package and/or In-Process Design Packages	Submit with Structural Package S1.20.91: Area 1, Sound Walls, 30% Design Submittal	
Area 1	7)	Geotechnical Product G1.32: Area 1 Sound Walls, Foundation Design Report, Final Submittal	G1.32.30	Acceptance	Submitted as part of the Preliminary Design Package and/or In-Process Design Packages	Submit with Structural Package S1.20.92: Area 1, Sound Walls, 100% Design Submittal	
Area 1	7)	Geotechnical Product G1.33: Area 1, Box Culverts, Foundation Design Memo	G1.33.10	Information	Submitted as part of the Preliminary Design Package and/or In-Process Design Packages	Submit with Structural Package S1.30.90: Area 1, Box Culverts, Concept Plan Submittal	
Area 1	7)	Geotechnical Product G1.33: Area 1, Box Culverts, Foundation Design Report, Draft Submittal	G1.33.20	Acceptance	Submitted as part of the Preliminary Design Package and/or In-Process Design Packages	Submit with Structural Package S1.30.91: Area 1, Box Culverts, 30% Design Submittal	
Area 1	(Schedule 10, Section 7)	Geotechnical Product G1.33: Area 1, Box Culverts, Foundation Design Report, Final Submittal	G1.33.30	Acceptance	Submitted as part of the Preliminary Design Package and/or In-Process Design Packages	Submit with Structural Package S1.30.92: Area 1, Box Culverts, 100% Design Submittal	
Area 1	(Schedule 10, Section 7)	Geotechnical Product G1.35 Area 1, Sign and VMS Structures, Foundation Design Report, Draft Submittal	G1.35.20	Acceptance	Submitted as part of the Preliminary Design Package and/or In-Process Design Packages	Submit with Structural Package \$1.25.92 and \$1.26.92	
Area 1	(Schedule 10, Section 7)	Geotechnical Product G1.35: Area 1, Sign and VMS Structures, Foundation Design Report, Final Submittal	G1.35.30	Acceptance	Submitted as part of the Preliminary Design Package and/or In-Process Design Packages	Submit with Structural Package S1.25.93 and S1.26.93:	
Area 1	(Schedule 10, Section 7)	Geotechnical Product G1.40: Area 1, Drainage Weirs and Gates, Foundation Design Report, Draft Submittal	G1.40.20	Acceptance	Submitted as part of the Preliminary Design Package and/or In-Process Design Packages	Submit with Structural Package S1.40.92: Area 1, Drainage Weirs and Gates, 100% Design Submittal	
Area 1	Earthwork and Geotechnical (Schedule 10, Section 7)	Geotechnical Product G1.40: Area 1, Drainage Weirs and Gates and Ponds, Foundation Design Report, Final Submittal	G1.40.30	Acceptance	Submitted as part of the Preliminary Design Package and/or In-Process Design Packages	Submit with Structural Package S1.40.93: Area 1, Drainage Weirs and Gates, RFC Submittal	
Area 1	(Schedule 10, Section 7)	Geotechnical Product G1.50: Area 1, Non-Standard Drainage Structures, Foundation Design Report, Draft Submittal	G1.50.20	Acceptance	Submitted as part of the Preliminary Design Package and/or In-Process Design Packages	Submit with Structural Package S1.50.92: Area 1, Non-Standard Drainage Structures, 100% Design Submittal	
Area 1	Earthwork and Geotechnical (Schedule 10, Section 7)	Geotechnical Product G1.50: Area 1, Non-Standard Drainage Structures, Foundation Design Report, Final Submittal	G1.50.30	Acceptance	Submitted as part of the Preliminary Design Package and/or In-Process Design Packages	Submit with Structural Package S1.50.93: Area 1, Non-Standard Drainage Structures, RFC Submittal	
Area 1	7)	Geotechnical Product G1.60: Area 1, Drainage Pump Station, Foundation Design Memo	G1.60.10	Information	Submitted as part of the Preliminary Design Package and/or In-Process Design Packages	Submit with Drainage Package D1.60.90: Drainage Pump Station, Area 1, Concept Plan Submittal	
Area 1	(Schedule 10, Section 7)	Geotechnical Product G1.60: Area 1, Drainage Pump Station, Foundation Design Report, Draft Submittal	G1.60.20	Acceptance	Submitted as part of the Preliminary Design Package and/or In-Process Design Packages	Submit with Drainage Package D1.60.91: Drainage Pump Station, Area 1, Drainage Pump Station, 30% Design Submittal	
Area 1	(Schedule 10, Section 7)	Geotechnical Product G1.60: Area 1, Drainage Pump Station, Foundation Design Report, Final Submittal	G1.60.30	Acceptance	Submitted as part of the Preliminary Design Package and/or In-Process Design Packages	Submit with Drainage Package D1.60.92: Drainage Pump Station,: Area 1, Drainage Pump Station, 100% Design Submittal	
Area 1	Earthwork and Geotechnical (Schedule 10, Section 7)	Geotechnical Product G1.61: Area 1, Supplemental Geotechnical Report on Locations Requiring Geotextile Installation – CDOT Roadways	G1.61.30	Information	Concurrent with Preliminary (30%) Level Plan Package	Submit with Area 1, I-70 Mainline and CDOT Roadway Pavement Design Report: P1.20.93.	
Area 1	Earthwork and Geotechnical (Schedule 10, Section 7)	Geotechnical Product G1.62: Area 1, Supplemental Geotechnical Report on Locations Requiring Geotextile Installation – Local Agency Roadways	G1.62.30	Information	Submit with Pavement Design Report	Submit with Pavement Package P1.21.93: Area 1, Local Agency Roadways Pavement Design Report	
Area 1	Earthwork and Geotechnical (Schedule 10, Section 7)	Geotechnical Product G1.63: Area 1, Supplemental Geotechnical Report on Locations Requiring Geotextile Installation–I-70 Mainline	G1.63.30	Information	Submit with Pavement Design Report	Submit with Area 1, I-70 Mainline and CDOT Roadway Pavement Design Report: P1.20.93.	
Area 1		Geotechnical Product G1.65: Area 1, Supplemental Geotechnical Exploration and Testing Program	G1.65.30	Information	Submit at NTP 1.	Geotechnical Package G1.65: Area 1, Geotechnical Exploration and Testing Program	G1.65.93

		<u> </u>	rerable neg				
Area 1	Earthwork and Geotechnical (Schedule 10, Section 7)	Geotechnical Product G1.68: Area 1, Supplemental Geotechnical Soil Survey Report, including proposed mitgation measures.	G1.68.30	Information	Before any embankment, aggregate base course, pavement and pavement- related Construction Work commences	Geotechnical Package G1.68: Area 1, Supplemental Geotechnical Soil Suvery Report.	G1.68.93
Area 1	Earthwork and Geotechnical (Schedule 10, Section 7)	Geotechnical Product G1.70: Area 1, Buildings, Foundation Design Memo	G1.70.10	Information	Submitted as part of the Preliminary Design Package and/or In-Process Design Packages	Submit with Structural Package S1.70.90: Area 1, Buildings, Concept Plan Submittal	
Area 1	7)	Geotechnical Product G1.70: Area 1, Buildings, Foundation Design Report, Draft Submittal	G1.70.20	Acceptance	Submitted as part of the Preliminary Design Package and/or In-Process Design Packages	Submit with Structural Package S1.70.91: Area 1, Buildings, 30% Design Submittal	
Area 1	Earthwork and Geotechnical (Schedule 10, Section 7)	Geotechnical Product G1.90: Area 1, Geotechnical As-Built Plans and Documents	G1.90.30	Acceptance	Prior to Final Acceptance	Geotechnical Package G1.90: Area 1, Geotechnical As-Built Plans and Documents	G1.90.93
Area 2	Earthwork and Geotechnical (Schedule 10, Section 7)	Geotechnical Product G2.01: Area 2, Bridges S2.01.A, S202.A, Foundation Design Memo	G2.01.10	Information	Submitted as part of the Preliminary Design Package and/or In-Process Design Packages	Submit with Bridge Package B2.01.90: Area 2, Bridges S2.01.A, S2.02.A, Concept Plan Submittal	
Area 2	Earthwork and Geotechnical (Schedule 10, Section	Geotechnical Product G2.01: Area 2, Bridges S2.01.A, S2.02.A, Foundation Design Report, Draft Submittal	G2.01.20	Acceptance	Submitted as part of the Preliminary Design Package and/or In-Process Design Packages	Submit with Bridge Package B2.01.91: Area 2, Bridges S2.01.A, S2.02.A, 30% Design Submittal	
Area 2	Earthwork and Geotechnical (Schedule 10, Section	Geotechnical Product G2.01: Area 2, Bridges S2.01.A, S2.02.A, Foundation Design Report, Final Submittal	G2.01.30	Acceptance	Submitted as part of the Preliminary Design Package and/or In-Process Design Packages	Submit with Bridge Package B2.01.92: Area 2, Bridges S2.01.A, S2.02.A, 100% Design Submittal	
Area 2	7)	Geotechnical Product G2.02: Area 2, Bridges S2.03.A, S2.04.A, Foundation Design Memo	G2.02.10	Information	Submitted as part of the Preliminary Design Package and/or In-Process Design	Submit with Bridge Package B2.02.90: Area 2, Bridges S2.03.A, S2.04.A, Concept Plan Submittal	
Area 2	Earthwork and Geotechnical (Schedule 10, Section 7)	Geotechnical Product G2.02: Area 2, Bridges S2.03.A, S2.04.A, Foundation Design Report, Draft Submittal	G2.02.20	Acceptance	Packages Submitted as part of the Preliminary Design Package and/or In-Process Design Packages	Submit with Bridge Package B2.02.91: Area 2, Bridges S2.03.A, S2.04.A, 30% Design Submittal	
Area 2	7)	Geotechnical Product G2.02: Area 2, Bridges S2.03.A, S2.04.A, Foundation Design Report, Final Submittal	G2.02.30	Acceptance	Submitted as part of the Preliminary Design Package and/or In-Process Design Packages	Submit with Bridge Package B2.02.92: Area 2, Bridges S2.03.A, S2.04.A, 100% Design Submittal	
Area 2	(Schedule 10, Section 7)	Geotechnical Product G2.03: Area 2, Bridge S2.05.A, Foundation Design Memo	G2.03.10	Information	Submitted as part of the Preliminary Design Package and/or In-Process Design Packages	Submit with Bridge Package B2.03.90: Area 2, Bridge S2.05A, Concept Plan Submittal	
Area 2	7)	Geotechnical Product G2.03: Area 2, Bridge S2.05A, Foundation Design Report, Draft Submittal	G2.03.20	Acceptance	Submitted as part of the Preliminary Design Package and/or In-Process Design Packages	Submit with Bridge Package B2.03.91: Area 2, Bridge S2.05.A, 30% Design Submittal	
Area 2	Earthwork and Geotechnical (Schedule 10, Section 7)	Geotechnical Product G2.03: Area 2, Bridge S2.05A, Foundation Design Report, Final Submittal	G2.03.30	Acceptance	Submitted as part of the Preliminary Design Package and/or In-Process Design Packages	Submit with Bridge Package B2.03.92: Area 2, Bridge S2.05.A, 100% Design Submittal,	
Area 2	Earthwork and Geotechnical (Schedule 10, Section 7)	Geotechnical Product G2.04: Area 2, Bridges S2.06.A, S2.07A, S2.08A, Foundation Design Memo	G2.04.10	Information	Submitted as part of the Preliminary Design Package and/or In-Process Design Packages	Submit with Bridge Package B2.04.90: Area 2, Bridges S2.06.A, S2.07.A, S2.08A, Concept Plan Submittal	
Area 2	Earthwork and Geotechnical (Schedule 10, Section	Geotechnical Product G2.04: Area 2, Bridges S2.06.A, S2.07A, S2.08A, Foundation Design Report, Draft Submittal	G2.04.20	Acceptance	Submitted as part of the Preliminary Design Package and/or In-Process Design	Submit with Bridge Package B2.04.91: Area 2, Bridges S2.06.A, S2.07.A, S2.08A 30% Design Submittal	
Area 2	Earthwork and Geotechnical (Schedule 10, Section 7)	Geotechnical Product G2.04: Area 2, Bridges S2.06.A, S2.07A, S2.08A, Foundation Design Report, Final Submittal Not Needed in Area 2	G2.04.30	Acceptance	Packages Submitted as part of the Preliminary Design Package and/or In-Process Design Packages	Submit with Bridge Package B2.04.92: Area 2, Bridges S2.06.A, S2.07.A, S2.08A, 100% Design Submittal	
Area 2	7)	Geotechnical Product G2.05: Area 2, Bridges S2.09.A, S2.10A, Foundation Design Memo	G2.05.10	Information	Submitted as part of the Preliminary Design Package and/or In-Process Design	Submit with Bridge Package B2.05.90: Area 2,Bridges S2.09.A, S2.10A, Concept Plan Submittal	
Area 2	7)	Geotechnical Product G2.05: Area 2, Bridges S2.09A, S2.10A, Foundation Design Report, Draft Submittal	G2.05.20	Acceptance	Packages Submitted as part of the Preliminary Design Package and/or In-Process Design Packages	Submit with Bridge Package B2.05.91: Area 2, Bridges S2.09.A, S2.10.A, 30% Design Submittal	
Area 2	7)	Geotechnical Product G2.05: Area 2, Bridges, S2.09A, S2.10A, Foundation Design Report, Final Submittal	G2.05.30	Acceptance	Submitted as part of the Preliminary Design Package and/or In-Process Design Packages	Submit with Bridge Package B2.05.92: Area 2, Bridges S2.09.A, S2.10A, 100% Design Submittal,	
Area 2	Earthwork and Geotechnical (Schedule 10, Section 7)	Geotechnical Product G2.06: Area 2, Supplemental Geotechnical Report on Locations Requiring Geotextile Installation – I-70 Mainline	G2.06.30	Information	Submit with Pavement Design Report	Submit with Pavement Package PC.10.92: Area 2, I-70 Mainline Pavement Design Report	
Area 2	Earthwork and Geotechnical (Schedule 10, Section 7)	Geotechnical Product G2.07: Area 2, Supplemental Geotechnical Report on Locations Requiring Geotextile Installation – CDOT Roadways - Not Needed in Area 2	G2.07.30	Information	Concurrent with Preliminary (30%) Level Plan Package	Submit with Pavement Package PC.10.92: Area 2, I-70 Mainline Pavement Design Report	
Area 2	Earthwork and Geotechnical (Schedule 10, Section 7)	Geotechnical Product G2.08: Area 2, Supplemental Geotechnical Report on Locations Requiring Geotextile Installation – Local Agency Roadways - Not Needed in Area 2	G2.08.30	Information	Submit with Pavement Design Report	Submit with Pavement Package PC.11.92: Area 2, Local Agency Roadways Pavement Design Report	
Area 2	Earthwork and Geotechnical (Schedule 10, Section 7)	Geotechnical Product G2.10: Area 2, Walls W2.01, W2.02, W2.03, W2.04, Foundation Design Memo	G2.10.10	Information	Submitted as part of the Preliminary Design Package and/or In-Process Design Packages	Submit with Wall Package W2.10.90: Area 2, Walls W2.01, W2.02, W2.03, W2.04, Concept Plan Submittal	

		(rerable neq		3,		
Area 2	Earthwork and Geotechnical (Schedule 10, Section 7)	Geotechnical Product G2.10: Area 2, Walls W2.01, W2.02, W2.03, W2.04, Foundation Design Report, Draft Submittal	G2.10.20	Acceptance	Submitted as part of the Preliminary Design Package and/or In-Process Design Packages	Submit with Wall Package W2.10.91: Area 2, Walls W2.01, W2.02, W2.03, W2.04, 30% Design Submittal	
Area 2	(Schedule 10, Section 7)	Geotechnical Product G2.10: Area 2, Walls W2.01, W2.02, W2.03. W2.04, Foundation Design Report, Final Submittal	G2.10.30	Acceptance	Submitted as part of the Preliminary Design Package and/or In-Process Design Packages	Submit with Wall Package W2.10.92: Area 2, Walls W2.01, W2.02, W2.03, W2.04, 100% Design Submittal	
Area 2	7)	Geotechnical Product G2.11: Area 2, Walls W2.05, W2.06, W2.07, W2.08, Foundation Design Memo	G2.11.10	Information	Submitted as part of the Preliminary Design Package and/or In-Process Design Packages	Submit with Wall Package W2.11.90: Area 2, Walls W2.05, W2.06, W2.07, W2.08, Concept Plan Submittal	
Area 2	7)	Geotechnical Product G2.11: Area 2, Walls W2.05, W2.06, W2.07, W2.08, Foundation Design Report, Draft Submittal	G2.11.20	Acceptance	Submitted as part of the Preliminary Design Package and/or In-Process Design Packages	Submit with Wall Package W2.11.91: Area 2, Walls W2.05, W2.06, W2.07, W2.08, 30% Design Submittal	
Area 2	7)	Geotechnical Product G2.11: Area 2, Walls W2.05, W2.06, W2.07, W2.08, Foundation Design Report, Final Submittal	G2.11.30	Acceptance	Submitted as part of the Preliminary Design Package and/or In-Process Design Packages	Submit with Wall Package W2.11.92: Area 2, Walls W2.05, W2.06, W2.07, W2.08, 100% Design Submittal	
Area 2	Earthwork and Geotechnical (Schedule 10, Section 7)	Geotechnical Product G2.12: Area 2, Walls W2.09, W2.10, W2.11, W2.12, W2.13, W2.14, W2.15, W2.16, W2.17, W2.18, Foundation Design Memo	G2.12.10	Information	Submitted as part of the Preliminary Design Package and/or In-Process Design Packages	Submit with Wall Package W2.12.90: Area 2, Walls W2.09, W2.10, W2.11, W2.12, W2.13, W2.16, W2.18, Concept Plan Submittal	
Area 2	Earthwork and Geotechnical (Schedule 10, Section 7)	Geotechnical Product G2.12: Area 2, Walls W2.09, W2.10, W2.11, W2.12, W2.13, W2.14, W2.15, W2.16, W2.17, W2.18, Foundation Design Report, Draft Submittal	G2.12.20	Acceptance	Submitted as part of the Preliminary Design Package and/or In-Process Design Packages	Submit with Wall Package W2.12.91: Area 2, Walls W2.09, W2.10, W2.11, W2.12, W2.13, W2.16, W2.18, 30% Design Submittal	
Area 2	Earthwork and Geotechnical (Schedule 10, Section 7)	Geotechnical Product G2.12: Area 2, W2.09, W2.10, W2.11, W2.12, W2.13, W2.14, W2.15, W2.16, W2.17, W2.18, Foundation Design Report, Final Submittal	G2.12.30	Acceptance	Submitted as part of the Preliminary Design Package and/or In-Process Design Packages	Submit Wall Package W2.12.92: Area 2, Submit with Walls W2.09, W2.10, W2.11, W2.12, W2.13, W2.16, W2.18, 100% Design Submittal	
Area 2	Earthwork and Geotechnical (Schedule 10, Section 7)	Geotechnical Product G2.15: Area 2, Alternative subgrade treatments, Draft Submittal	G2.15.20	Acceptance	Before any embankment, aggregate base course, pavement and pavement- related Construction Work commences Before any embankment,	Submit with Roadway Package R2.10.92: Area 2, Mainline Roadway Plans, 100% Design Submittal	
Area 2	7)	Geotechnical Product G2.15: Area 2, Alternative subgrade treatments, Final Submittal	G2.15.30	Acceptance	aggregate base course, pavement and pavement- related Construction Work commences	Submit with R2.10.93 Roadway Package: Area 2, Mainline Roadway Plans, RFC Submittal	
Area 2	7)	Geotechnical Product G2.25: Area 2, Sign and VMS Structures, Foundation Design Report, Draft Submittal	G2.25.20	Information	Submitted as part of the Preliminary Design Package and/or In-Process Design Packages	Submit with Structural Packages S2.25.92 and S2.26.92: Area 2, Sign and VMS Structures, 100% Design Submittal	
Area 2	7)	Geotechnical Product G2.25: Area 2, Sign and VMS Structures, Foundation Design Report, Final Submittal	G2.25.30	Acceptance	Submitted as part of the Preliminary Design Package and/or In-Process Design Packages	Submit with Structural Package S2.25.93 and S2.26.93: Area 2, Sign and VMS Structures, RFC Submittal	
Area 2	7)	Geotechnical Product G2.30: Area 2, Box Culverts, Foundation Design Memo	G2.30.10	Information	Submitted as part of the Preliminary Design Package and/or In-Process Design Packages	Submit with Structural Package S2.30.90: Area 2, Box Culverts, Concept Plan Submittal	
Area 2	Earthwork and Geotechnical (Schedule 10, Section 7)	Geotechnical Product G2.30: Area 2, Box Culverts, Foundation Design Report, Draft Submittal	G2.30.20	Acceptance	Submitted as part of the Preliminary Design Package and/or In-Process Design Packages	Submit with Structural Package S2.30.91: Area 2, Box Culverts, 30% Design Submittal	
Area 2	Earthwork and Geotechnical (Schedule 10, Section 7)	Geotechnical Product G2.30: Area 2, Box Culverts, Foundation Design Report, Final Submittal - NOT NEEDED IN AREA 2	G2.30.30	Acceptance	Submitted as part of the Preliminary Design Package and/or In-Process Design Packages	Submit with Structural Package S2.30.92: Area 2, Box Culverts, 100% Design Submittal	
Area 2	7)	Geotechnical Product G2.40: Area 2, Drainage Weirs and Gates, Foundation Design Report, Draft Submittal	G2.40.20	Acceptance	Submitted as part of the Preliminary Design Package and/or In-Process Design Packages	Submit with Structural Package S2.40.92: Area 2, Drainage Weirs and Gates, 100% Design Submittal	
Area 2	Earthwork and Geotechnical (Schedule 10, Section 7)	Geotechnical Product G2.40: Area 2, Drainage Weirs and Gates, and Ponds, Foundation Design Report, Final Submittal	G2.40.30	Acceptance	Submitted as part of the Preliminary Design Package and/or In-Process Design Packages	Submit with Structural Package S2.40.93: Area 2, Drainage Weirs and Gates, RFC Submittal	
Area 2	Earthwork and Geotechnical (Schedule 10, Section 7)	Geotechnical Product G2.50: Area 2, Non-Standard Drainage Structures, Foundation Design Report, Draft Submittal	G2.50.20	Acceptance	Submitted as part of the Preliminary Design Package and/or In-Process Design Packages	Submit with Structural Package S2.50.92: Area 2, Non-Standard Drainage Structures, 100% Design Submittal	
Area 2	Earthwork and Geotechnical (Schedule 10, Section 7)	Geotechnical Product G2.50: Area 2, Non-Standard Drainage Structures, Foundation Design Report, Final Submittal - NOT NEEDED IN AREA 2	G2.50.30	Acceptance	Submitted as part of the Preliminary Design Package and/or In-Process Design Packages	Submit with Structural Package S2.50.93: Area 2, Non-Standard Drainage Structures, RFC Submittal	
Area 2	Earthwork and Geotechnical (Schedule 10, Section 7)	Geotechnical Product G2.65: Area 2, Supplemental Geotechnical Exploration and Testing Program	G2.65.30	Information	Submit at NTP 1.	Geotechnical Package G2.65: Area 2, Geotechnical Exploration and Testing Program	G2.65.93
Area 2	Earthwork and Geotechnical (Schedule 10, Section 7)	Geotechnical Product G2.68: Area 2, Supplemental Geotechnical Soil Survey Report, including proposed mitgation measures.	G2.68.30	Information	Before any embankment, aggregate base course, pavement and pavement- related Construction Work commences	Geotechnical Package G2.68: Area 2, Supplemental Geotechnical Soil Suvery Report.	G2.68.93
Area 2	7)	Geotechnical Product G2.90: Area 2, Geotechnical As-Built Plans and Documents	G2.90.30	Acceptance	Prior to Final Acceptance	Geotechnical Package G2.90: Area 2, Geotechnical As-Built Plans and Documents	G2.90.93
Area 345	Earthwork and Geotechnical (Schedule 10, Section 7)	Geotechnical Product G3.01: Area 345, Bridge S3.01.A, Foundation Design Memo	G3.01.10	Information	Submitted as part of the Preliminary Design Package and/or In-Process Design Packages	Submit with Bridge Package B3.01.90 Area 345, Bridge S3.01.A, Concept Plan Submittal	

		· ·	crabic ricq		3,		
Area 345	7)	Geotechnical Product G3.01: Area 345, Bridge S3.01.A,, Foundation Design Report, Draft Submittal	G3.01.20	Acceptance	Submitted as part of the Preliminary Design Package and/or In-Process Design Packages	Submit with Bridge Package B3.01.91: Area 345, Bridge S3.01.A, 30% Design Submittal	
Area 345	7)	Geotechnical Product G3.01: Area 345, Bridge S3.01.A, Foundation Design Report, Final Submittal	G3.01.30	Acceptance	Submitted as part of the Preliminary Design Package and/or In-Process Design Packages	Submit with Bridge Package B3.01.92: Area 345, Bridge S3.01.A, 100% Design Submittal	
Area 345	7)	Geotechnical Product G3.02: Area 345, Bridges S5.01.A, S5.02.A, Foundation Design Memo	G3.02.10	Information	Submitted as part of the Preliminary Design Package and/or In-Process Design Packages	Submit with Bridge Package B3.02.90: Area 345, Bridges S5.01.A, S5.02.A, Concept Plan Submittal	
Area 345	7)	Geotechnical Product G3.02: Area 345, Bridges S5.01.A, S5.02.A, Foundation Design Report, Draft Submittal	G3.02.20	Acceptance	Submitted as part of the Preliminary Design Package and/or In-Process Design Packages	Submit with Bridge Package B3.02.91: Area 345, Bridges S5.01.A, S5.02.A, 30% Design Submittal	
Area 345	7)	Geotechnical Product G3.02: Area 345, Bridges S5.01.A, S5.02.A, Foundation Design Report, Final Submittal	G3.02.30	Acceptance	Submitted as part of the Preliminary Design Package and/or In-Process Design Packages	Submit with Bridge Package B3.02.92: Area 345, Bridges S5.01.A, S5.02.A, 100% Design Submittal	
Area 345	Earthwork and Geotechnical (Schedule 10, Section 7)	Geotechnical Product G3.06: Area 345, Supplemental Geotechnical Report on Locations Requiring Geotextile Installation– I-70 Mainline - Not Needed in Area 345	G3.06.30	Information	Submit with Pavement Design Report	Submit with Pavement Package P3.20.93: Area 345, I-70 Mainline Pavement Design Report	
Area 345	Earthwork and Geotechnical (Schedule 10, Section 7)	Geotechnical Product G3.07: Area 345, Supplemental Geotechnical Report on Locations Requiring Geotextile Installation – CDOT Roadways - Not Needed in Area 345	G3.07.30	Information	Concurrent with Preliminary (30%) Level Plan Package	Submit with Pavement Product P3.20.20: Area 345, I-70 Mainline Pavement Design Report	
Area 345	7)	Geotechnical Product G3.08: Area 345, Supplemental Geotechnical Report on Locations Requiring Geotextile Installation – Local Agency Roadways - Not Needed in Area 345	G3.08.30	Information	Submit with Pavement Design Report	Submit with Pavement Package P3.21: Area 345, Local Agency Roadways Pavement Design Report.	
Area 345	7)	Geotechnical Product G3.10: Area 345, Walls W3.01, W3.02, W3.03, W3.04, Foundation Design Memo	G3.10.10	Information	Submitted as part of the Preliminary Design Package and/or In-Process Design Packages	Submit with Wall Package W3.10.90: Area 345, Walls W3.01, W3.02, W3.03, W3.04, Concept Plan Submittal	
Area 345	Earthwork and Geotechnical (Schedule 10, Section 7)	Geotechnical Product G3.10: Area 345, Walls W3.01, W3.02, W3.03, W3.04, Foundation Design Report, Draft Submittal	G3.10.20	Acceptance	Submitted as part of the Preliminary Design Package and/or In-Process Design Packages	Submit with Wall Package W3.10.91: Area 345, Walls W3.01, W3.02, W3.03, W3.04, 30% Design Submittal	
Area 345	Earthwork and Geotechnical (Schedule 10, Section 7)	Geotechnical Product G3.10: Area 345, Walls W3.01, W3.02, W3.03, W3.04, Foundation Design Report, Final Submittal	G3.10.30	Acceptance	Submitted as part of the Preliminary Design Package and/or In-Process Design Packages	Submit with Wall Package W3.10.92: Area 345, Walls W3.01, W3.02, W3.03, W3.04, 100% Design Submittal	
Area 345	7)	Geotechnical Product G3.11: Area 345, Wall W5.01, Foundation Design Memo	G3.11.10	Information	Submitted as part of the Preliminary Design Package and/or In-Process Design Packages	Submit with Wall Package W2.11.90: Area 345, Wall W5.01, Concept Plan Submittal	
Area 345	Earthwork and Geotechnical (Schedule 10, Section 7)	Geotechnical Product G3.11: Area 345, Wall W5.01 Foundation Design Report, Draft Submittal	G3.11.20	Acceptance	Submitted as part of the Preliminary Design Package and/or In-Process Design Packages	Submit with Wall Package W2.11.91: Area 345, Wall W5.01, 30% Design Submittal	
Area 345	Earthwork and Geotechnical (Schedule 10, Section 7)	Geotechnical Product G3.11: Area 345, Wall W5.01, Foundation Design Report, Final Submittal	G3.11.30	Acceptance	Submitted as part of the Preliminary Design Package and/or In-Process Design Packages	Submit with Wall Package W2.11.92: Area 345, Wall W5.01, 100% Design Submittal	
Area 345	(Schedule 10, Section 7)	Geotechnical Product G3.12: Area 345, Wall W5.02, Foundation Design Memo	G3.12.10	Information	Submitted as part of the Preliminary Design Package and/or In-Process Design Packages	Submit with Wall Package W2.12.90: Area 345, Wall W5.02, Concept Plan Submittal	
Area 345	Earthwork and Geotechnical (Schedule 10, Section 7)	Geotechnical Product G3.12: Area 345, Wall W5.02, Foundation Design Report, Draft Submittal	G3.12.20	Acceptance	Submitted as part of the Preliminary Design Package and/or In-Process Design Packages	Submit with Wall Package W2.12.91: Area 345, Wall W5.02, 30% Design Submittal	
Area 345	Earthwork and Geotechnical (Schedule 10, Section 7)	Geotechnical Product G3.12: Area 345, Wall W5.02, Foundation Design Report, Final Submittal	G3.12.30	Acceptance	Submitted as part of the Preliminary Design Package and/or In-Process Design Packages	Submit with Wall Package W2.12.92: Area 345, Wall W5.02, 100% Design Submittal	
Area 345	Earthwork and Geotechnical (Schedule 10, Section 7)	Geotechnical Product G3.15: Area 345, Alternative subgrade treatments, Draft Submittal	G3.15.20	Acceptance	Before any embankment, aggregate base course, pavement and pavement- related Construction Work	Submit with Roadway Package R3.10.92: Area 345, Mainline Roadway Plans, 100% Design Submittal	
Area 345	Earthwork and Geotechnical (Schedule 10, Section 7)	Geotechnical Product G3.15: Area 345, Alternative subgrade treatments, Final Submittal	G3.15.30	Acceptance	commences Before any embankment, aggregate base course, pavement and pavement- related Construction Work commences	Submit with Roadway Package R3.10.93: Area 345, Mainline Roadway Plans, RFC Submittal	
Area 345	Earthwork and Geotechnical (Schedule 10, Section 7)	Geotechnical Product G3.25: Area 345, Sign and VMS Structures, Foundation Design Report, Draft Submittal	G3.25.20	Acceptance	Submitted as part of the Preliminary Design Package and/or In-Process Design Packages	Submit with Structural Packages S3.25.92 and S3.26.92: Area 345, Sign and VMS Structures, 100% Design Submittal	
Area 345	7)	Geotechnical Product G3.25: Area 345, Sign and VMS Structures, Foundation Design Report, Final Submittal	G3.25.30	Acceptance	Submitted as part of the Preliminary Design Package and/or In-Process Design Packages	Submit with Structural Packages S3.25.93 and S3.26.93: Area 345, Sign and VMS Structures, RFC Submittal	
Area 345	7)	Geotechnical Product G3.30: Area 345, Box Culverts, Foundation Design Memo	G3.30.10	Information	Submitted as part of the Preliminary Design Package and/or In-Process Design Packages	Submit with Structural Package S3.30.90: Area 345, Box Culverts, Concept Plan Submittal	
Area 345	Earthwork and Geotechnical (Schedule 10, Section 7)	Geotechnical Product G3.30: Area 345, Box Culverts, Foundation Design Report, Draft Submittal	G3.30.20	Acceptance	Submitted as part of the Preliminary Design Package and/or In-Process Design Packages	Submit with Structural Product S3.30.91: Area 345, Box Culverts, 30% Design Submittal	

		52 (56	crabic ricq	uncincints mac	2.507		
Area 345	7)	Geotechnical Product G3.30: Area 345, Box Culverts, Foundation Design Report, Final Submittal	G3.30.30	Acceptance	Submitted as part of the Preliminary Design Package and/or In-Process Design Packages	Submit with Structural Product S3.30.92: Area 345, Box Culverts, 100% Design Submittal	
Area 345	7)	Geotechnical Product G3.40: Area 345, Drainage Weirs and Gates, Foundation Design Report, Draft Submittal	G3.40.20	Acceptance	Submitted as part of the Preliminary Design Package and/or In-Process Design Packages	Submit with Structural Package S3.40.91: Area 345, Drainage Weirs and Gates, 30% Design Submittal	
Area 345	7)	Geotechnical Product G3.40: Area 345, Drainage Weirs and Gates, Foundation Design Report, Final Submittal	G3.40.30	Acceptance	Submitted as part of the Preliminary Design Package and/or In-Process Design Packages	Submit with Structural Package S3.40.92: Area 345, Drainage Weirs and Gates, 100% Design Submittal	
Area 345	Earthwork and Geotechnical (Schedule 10, Section 7)	Geotechnical Product G3.50: Area 345, Non-Standard Drainage Structures, Foundation Design Report, Draft Submittal	G3.50.20	Acceptance	Submitted as part of the Preliminary Design Package and/or In-Process Design Packages	Submit with Structural Package S3.50.91: Area 345, Non-Standard Drainage Structures, 30% Design Submittal	
Area 345	Earthwork and Geotechnical (Schedule 10, Section 7)	Geotechnical Product G3.50: Area 345, Non-Standard Drainage Structures, Foundation Design Report, Final Submittal	G3.50.30	Acceptance	Submitted as part of the Preliminary Design Package and/or In-Process Design Packages	Submit with Structural Package D3.50.92: Area 345, Non-Standard Drainage Structures, 100% Design Submittal	
Area 345	Earthwork and Geotechnical (Schedule 10, Section 7)	Geotechnical Product G3.65: Area 345, Supplemental Geotechnical Exploration and Testing Program	G3.65.30	Information	Submit at NTP 1.	Geotechnical Package G3.65: Area 345, Geotechnical Exploration and Testing Program	G3.65.93
Area 345	Earthwork and Geotechnical (Schedule 10, Section 7)	Geotechnical Product G3.68: Area 345, Supplemental Geotechnical Soil Survey Report, including proposed mitgation measures.	G3.68.30	Information	Before any embankment, aggregate base course, pavement and pavement- related Construction Work commences	Geotechnical Package G3.68: Area 345, Supplemental Geotechnical Soil Suvery Report.	G3.68.93
Area 345	Earthwork and Geotechnical (Schedule 10, Section 7)	Geotechnical Product G3.70: Area 345, Buildings, ITS Node Building at I-70 and Airport BLVD, Foundation Design Memo	G3.70.10	Information		Submit with ITS Package I3.70: Area 345, Node Building at I-70/Airport, 30% Design Submittal	
Area 345	Earthwork and Geotechnical (Schedule 10, Section 7)	Geotechnical Product G3.70: Area 345, Buildings, ITS Node Building at I-70 and Airport BLVD, Foundation Design Report, Draft Submittal	G3.70.20	Acceptance		Submit with ITS Package I3.70: Area 345, Node Building at I-70/Airport, 100% Design Submittal	
Area 345	Earthwork and Geotechnical (Schedule 10, Section 7)	Geotechnical Product G3.70: Area 345, Buildings, ITS Node Building at I-70 and Airport BLVD, Foundation Design Report, Final Submittal	G3.70.30	Acceptance		Submit with ITS Package I3.70: Area 345, Node Building at I-70/Airport, RFC Submittal	
Area 345	(Schedule 10, Section 7)	Geotechnical Product G3.90: Area 345, Geotechnical As- Built Plans and Documents	G3.90.30	Acceptance	Prior to Final Acceptance	Geotechnical Package G3.90: Area 345, Geotechnical As-Built Plans and Documents	G3.90.93
Cover Tunnel Area	(Schedule 10, Section 7)	Geotechnical Product GT.05: Cover Tunnel, Structure S1.11.A, Foundation Design Memo	GT.05.10	Information		Submit with Structural Package ST.05.90: Cover Tunnel Area, S1.11.A, Concept Plan Submittal	
Cover Tunnel Area	(Schedule 10, Section 7)	Geotechnical Product GT.05: Cover Tunnel Area, Structure S1.11.A, Foundation Design Report, Draft Submittal	GT.05.20	Acceptance	Submitted as part of the Preliminary Design Packages and/or in-Process Design Packages	Submit with Structural Package ST.05.91: Cover Tunnel Area, S1.11.A, 30% Design Submittal,	
Cover Tunnel Area	7)	Geotechnical Product GT.05: Cover Tunnel Area, Structure S1.11.A, Foundation Design Report, Final Submittal	GT.05.30	Acceptance	Submitted as part of the Preliminary Design Packages and/or in-Process Design Packages	Submit with Structural Package ST.05.92: Cover Tunnel Area, S1.11.A, 100% Design Submittal,	
Cover Tunnel Area	(Schedule 10, Section 7)	Geotechnical Product GT.08: Cover Tunnel Area, Bridge S1.20, S1.21, S1.22, S1.23, Foundation Design Report, Foundation Design Memo	GT.08.10				
Cover Tunnel Area	Earthwork and Geotechnical (Schedule 10, Section 7)	Geotechnical Product GT.08: Cover Tunnel Area, Bridge S1.20, S1.21, S1.22, S1.23, Foundation Design Report, Draft Submittal	GT.08.20				
Cover Tunnel Area	Earthwork and Geotechnical (Schedule 10, Section 7)	Geotechnical Product GT.08: Cover Tunnel Area, Bridge S1.20, S1.21, S1.22, S1.23, Foundation Design Report, Final Submittal	GT.08.30				
Cover Tunnel Area	Earthwork and Geotechnical (Schedule 10, Section 7)	Geotechnical Product GT.10: Tunnel Area, Supplemental Geotechnical Investigation Report, including proposed mitigation measures and locations requiring geotextile installation, I-70 Mainline and CDOT Roadways, Final Submittal	GT.10.30	Information		Submit with Pavement Package PT.10.93: Tunnel Area, I- 70 Mainline and Local Street Pavement Design Report	
Cover Tunnel Area	Earthwork and Geotechnical (Schedule 10, Section 7)	Geotechnical Product GT.80: Tunnel Area, Ventilation Building and Plenum, Foundation Design Memo	GT.80.10	Information	Submitted as part of the Preliminary Design Package and/or In-Process Design Packages	Submit with Structural Package ST.80.90: Tunnel Area, Ventilation Building and Plenum, Concept Plan Submittal	
Cover Tunnel Area	Earthwork and Geotechnical (Schedule 10, Section 7)	Geotechnical Product GT.80: Tunnel Area, Ventilation Building and Plenum, Foundation Design Report, Draft Submittal	GT.80.20	Acceptance	Submitted as part of the Preliminary Design Package and/or In-Process Design Packages	Submit with Structural Package ST.80.91: Tunnel Area, Ventilation Building and Plenum, 30% Design Submittal	
Cover Tunnel Area	Earthwork and Geotechnical (Schedule 10, Section 7)	Geotechnical Product GT.80: Tunnel Area, Ventilation Building and Plenum, Foundation Design Report, Final Submittal	GT.80.30	Acceptance	Submitted as part of the Preliminary Design Package and/or In-Process Design Packages	Submit with Structural Package ST.80.92: Tunnel Area, Ventilation Building and Plenum, 100% Submittal	
Area 1	Drainage (Schedule 10, Section 8)	Drainage Product D1.01: Area 1, Interim Drainage Report, 100% Submittal	D1.01.20	Acceptance	Concurrent with Final (100% Level) Plan Package	Drainage Package D1.01: Area 1, Interim Drainage Report, 100% Submittal, including D1.02.20, D1.10.20, D1.20.20	D1.01.92
Area 1	Drainage (Schedule 10, Section 8)	Drainage Product D1.01: Area 1, Interim Drainage Report, RFC Submittal	D1.01.30	Acceptance	Concurrent with RFC Documents	Drainage Package D1.01: Area 1, Interim Drainage Report, RFC Submittal, including D1.02.30, D1.10.30, D1.20.30	D1.01.93

		T		1	1	1	
Area 1	Drainage (Schedule 10, Section 8)	Drainage Product D1.02: Area 1, Interim Water Quality Report, 100% Submittal	D1.02.20	Acceptance	Concurrent with Final (100% Level) Plan Package	Submit with Drainage Package D1.01.92, Area 1, Interim Drainage Report	
Area 1	Drainage (Schedule 10, Section 8)	Drainage Product D1.02: Area 1, Interim Water Quality Report, RFC Submittal	D1.02.30	Acceptance	Concurrent with RFC Documents	Submit with Drainage Package D1.01.93	
Area 1	Drainage (Schedule 10, Section 8)	Drainage Product D1.05: Area 1, Final Drainage Report, Draft Submittal	D1.05.20	Acceptance	Prior to Substantial Completion	Drainage Package D1.05: Area 1, Final Drainage Report, Draft Submittal, including D1.06.20	D1.05.92
Area 1	Drainage (Schedule 10, Section 8)	Drainage Product D1.05: Area 1, Final Drainage Report, Final Submittal	D1.05.30	Acceptance	Prior to Substantial Completion	Drainage Package D1.05: Area 1, Final Drainage Report, Final submittal, including D1.06.30	D1.05.93
Area 1	Drainage (Schedule 10, Section 8)	Drainage Product D1.06: Area 1, Final Water Quality Report, Draft Submittal	D1.06.20	Acceptance	Prior to Substantial Completion	Submit with Area 1, Final Drainage	
Area 1	Drainage (Schedule	Drainage Product D1.06: Area 1, Final Water Quality	D1.06.30	Acceptance	Prior to Substantial	Report Package: D1.05.92 Submit with Area 1, Final Drainage	
Aleai	10, Section 8)	Report, Final Submittal	D1.00.30	Acceptance	Completion	Report Package: D1.05.93 Submit with Drainage Package D1.01.92,	
Area 1	Drainage (Schedule 10, Section 8)	Drainage Product D1.08: Area 1, Drainage Plans, I-70 and CDOT Roadways, 100% Submittal	D1.08.20	Acceptance	Submit all applicable plans with each drainage report.	Area 1, Interim Drainage Report, 100% Design Submittal Submit with Drainage Package D1.01.93,	
Area 1	Drainage (Schedule 10, Section 8)	Drainage Product D1.08: Area 1, Drainage Plans, I-70 and CDOT Roads, RFC Submittal	D1.08.30	Acceptance	Submit all applicable plans with each drainage report.	Area 1, Interim Drainage Report, RFC Submittal	
Area 1	Drainage (Schedule 10, Section 8)	Drainage Product D1.10: Area 1, Drainage Plans, Local Streets, 100% Submittal	D1.10.20	Acceptance	Submit all applicable plans with each drainage report.	Submit with Drainage Package D1.01.92, Area 1, Interim Drainage Report, 100% Design Submittal	
Area 1	Drainage (Schedule 10, Section 8)	Drainage Product D1.10: Area 1, Drainage Plans, Local Streets, RFC Submittal	D1.10.30	Acceptance	Submit all applicable plans with each drainage report.	Submit with Drainage Package D1.01.93, Area 1, Interim Drainage Report, RFC Submittal	
Area 1	Drainage (Schedule 10, Section 8)	Drainage Product D1.11: Area 1, Temporary Drainage Plans, Phase 1, 100% Submittal	D1.11.20	Acceptance	Concurrent with Temporary Traffic Control Plan (TCP)	Submit with MOT Package M1.11.92: Area 1, Phase 1, Maintenance of Traffic Plan, 100% Design Submittal	
Area 1	Drainage (Schedule 10, Section 8)	Drainage Product D1.11: Area 1, Temporary Drainage Plans, Phase 1, RFC Submittal	D1.11.30	Acceptance	Concurrent with Temporary Traffic Control Plan (TCP)	Submit with MOT Package M1.11.93: Area 1, Phase 1, Maintenance of Traffic Plan, RFC Submittal	
Area 1	Drainage (Schedule 10, Section 8)	Drainage Product D1.12: Area 1, Temporary Drainage Plans, Phase 2, 100% Submittal	D1.12.20	Acceptance	Concurrent with Temporary Traffic Control Plan (TCP)	Submit with MOT Package M1.12.92: Area 1, Phase 2, Maintenance of Traffic Plan, 100% Design Submittal	
Area 1	Drainage (Schedule 10, Section 8)	Drainage Product D1.12: Area 1, Temporary Drainage Plans, Phase 2, RFC Submittal	D1.12.30	Acceptance	Concurrent with Temporary Traffic Control Plan (TCP)	Submit with MOT Package M1.12.93: Area 1, Phase 2, Maintenance of Traffic Plan, RFC Submittal	
Area 1	Drainage (Schedule 10, Section 8)	Drainage Product D1.20: Area 1, Groundwater Elevation Plans Submittal	D1.20.30	Information	Concurrent with Preliminary (30% level) Plan Package	Submit with Area 1, Final Drainage Report Package: D1.05.93	
Area 1	Drainage (Schedule 10, Section 8)	Drainage Product D1.30: Area 1, Sampling Schedule for Pipe Selection	D1.30.30	Information	30 Calendar Days after issuance of NTP 1	Drainage Package D1.30: Area 1, Sampling Schedule for Pipe Selection	D1.30.93
Area 1	Drainage (Schedule 10, Section 8)	Drainage Product D1.31: Area 1, Pipe Abandonment Locations, Draft Submittal	D1.31.20	Approval		Drainage Package D1.31: Area 1, Pipe Abandonment Locations, Draft Submittal	D1.31.92
Area 1	Drainage (Schedule 10, Section 8)	Drainage Product D1.31: Area 1, Pipe Abandonment Locations, Final Submittal	D1.31.30	Approval	Prior to Abandonment	Drainage Package D1.31: Area 1, Pipe Abandonment Locations, Final Submittal	D1.31.93
Area 1	Drainage (Schedule 10, Section 8)	Drainage Product D1.33: Area 1, Pipe Connections to Manholes with Material Other than Concrete	D1.33.30	Information	Prior to RFC Documents	Drainage Package D1.33: Area 1, Pipe Connections to Manholes with Material Other than Concrete	D1.33.93
Area 1	Drainage (Schedule 10, Section 8)	Drainage Product D1. 40: Area 1, Conditional Letter of Map Revision (CLOMR), Draft Submittal	D1.40.20	Acceptance		Drainage Package D1.40: Area 1, Conditional Letter of Map Revision (CLOMR), Draft Submittal.	D1.40.92
Area 1	Drainage (Schedule 10, Section 8)	Drainage Product D1. 40: Area 1, Conditional Letter of Map revision (CLOMR), Final Submittal - NOT NEEDED IN AREA 1.	D1.40.30	Acceptance	Prior to RFC Documents	Drainage Package D1.40: Area 1, Conditional Letter of Map Revision (CLOMR), Final Submittal.	D1.40.93
Area 1	Drainage (Schedule 10, Section 8)	Drainage Product D1.41: Area 1, Letter of Map Revision (LOMR), Final Submittal	D1.41.30	Acceptance	Prior to Substantial Completion	Drainage Package: Area 1, Letter of Map Revision (LOMR), Final Submittal	D1.41.93
Area 1	Drainage (Schedule 10, Section 8)	Drainage Product D1.50: Area 1, Storm Water Management Plan (SWMP), Draft Submittal	D1.50.20	Acceptance		Drainage Package D1.50: Area 1, Storm Water Management Plan (SWMP), Draft Submittal.	D1.50.92
Area 1	Drainage (Schedule 10, Section 8)	Drainage Product D1.50: Area 1, Storm Water Management Plan (SWMP), Final Submittal	D1.50.30	Acceptance	Prior to RFC Documents	Drainage Package D1.50: Area 1, Storm Water Management Plan (SWMP), Final Submittal.	D1.50.93
Area 1	Drainage (Schedule 10, Section 8)	Drainage Product D1.51: Area 1, SWMP Site Map Updates	D1.51.30	Acceptance	Monthly during the Construction Period	Drainage Package D1.51: Area 1, SWMP Site Map Monthly Updates	D1.51.93
Area 1	Drainage (Schedule 10, Section 8)	Drainage Product D1.55: Area 1, Pond Certification Letter, Draft Submittal	D1.55.20	Acceptance	Prior to Final Acceptance	Drainage Package D1.55: Area 1, Pond Certification Letter, Draft Submittal	D1.55.92
Area 1	Drainage (Schedule 10, Section 8)	Drainage Product D1.55: Area 1, Pond Certification Letter, Final Submittal	D1.55.30	Acceptance	Prior to Final Acceptance	Drainage Package D1.55: Area 1, Pond Certification Letter, Final Submittal	D1.55.93
Area 1	Drainage (Schedule 10, Section 8)	Drainage Product D1.60: Area 1, Drainage Pump Station, Concept Plan Submittal	D1.60.01	Acceptance	The Developer shall submit all applicable plans with each drainage report.	Drainage Package D1.60: Drainage Pump Station, Area 1, Concept Plan Submittal, including G1.60.10, S1.60.01	D1.60.90
Area 1	Drainage (Schedule 10, Section 8)	Drainage Product D1.60: Area 1, Drainage Pump Station, 30% Submittal	D1.60.10	Acceptance	The Developer shall submit all applicable plans with each drainage report.	Drainage Package D1.60: Drainage Pump Station, Area 1, 30% Design Submittal, including G1.60.20, S1.60.10	D1.60.91
Area 1	Drainage (Schedule 10, Section 8)	Drainage Product D1.60: Area 1, Drainage Pump Station, 100% Submittal, with Design calculations and Design- Check calculations	D1.60.20	Acceptance	The Developer shall submit all applicable plans with each drainage report.	Drainage Package D1.60: Drainage Pump Station, Area 1, 100% Design Submittal, including G1.60.30, S1.60.20	D1.60.92

		DKIL (Deliv	erable nec	juirements Trac	Killg List)		
Area 1	Drainage (Schedule 10, Section 8)	Drainage Product D1.60: Area 1, Drainage Pump Station, RFC Submittal	D1.60.30	Acceptance	The Developer shall submit all applicable plans with each drainage report.	Drainage Package D1.60: Drainage Pump Station, Area 1, RFC Submittal, including S1.60.30	D1.60.93
Area 1	Drainage (Schedule 10, Section 8)	Drainage Product D1.70: Area 1, Information Required for the Statewide Notification Compliance Portal, Draft Submittal	D1.70.20	Acceptance	Prior to Final Acceptance	Drainage Package D1.70: Area 1, Information Required for the Statewide Notification Compliance Portal, Draft Submittal	D1.70.92
Area 1	Drainage (Schedule 10, Section 8)	Drainage Product D1.70: Area 1, Information Required for the Statewide Notification Compliance Portal, Final Submittal	D1.70.30	Acceptance	Prior to Final Acceptance	Drainage Package D1.70: Area 1, Information Required for the Statewide Notification Compliance Portal, Final Submittal	D1.70.93
Area 1	Drainage (Schedule 10, Section 8)	Drainage Product D1.90: Area 1, Drainage As-Built Plans and Documents	D1.90.30	Acceptance	Prior to Final Acceptance	Drainage Package D1.90: Area 1, Drainage As-Built Plans and Documents	D1.90.93
Area 2	Drainage (Schedule 10, Section 8)	Drainage Product D2.01: Area 2, Interim Drainage Report, 100% Submittal	D2.01.20	Acceptance	Concurrent with Final (100% Level) Plan Package	Drainage Package D2.01: Area 3, Interim Drainage Report, 100% Submittal, including D2.02.20, D2.08.20, D2.10.20	D2.01.92
Area 2	Drainage (Schedule 10, Section 8)	Drainage Product D2.01: Area 2, Interim Drainage Report, RFC Submittal	D2.01.30	Acceptance	Concurrent with RFC Documents	Drainage Package D2.01: Area 2, Interim Drainage Report, RFC Submittal, including D2.02.30, D2.08.30, D2.10.30	D2.01.93
Area 2	Drainage (Schedule 10, Section 8)	Drainage Product D2.02: Area 2, Interim Water Quality Report, 100% Submittal	D2.02.20	Acceptance	Concurrent with Final (100% Level) Plan Package	Submit with Drainage Package D2.01.92, Area 2, Interim Drainage Report	
Area 2	Drainage (Schedule 10, Section 8)	Drainage Product D2.02: Area 2, Interim Water Quality Report, RFC Submittal	D2.02.30	Acceptance	Concurrent with RFC Documents	Submit with Drainage Package D2.01.93, Area 2, Interim Drainage Report, RFC Submittal	
Area 2	Drainage (Schedule 10, Section 8)	Drainage Product D2.05: Area 2, Final Drainage Report, Draft Submittal	D2.05.20	Acceptance	Prior to Substantial Completion	Drainage Package D2.05: Area 2, Final Drainage Report, Draft Submittal, including D2.06.20	D2.05.92
Area 2	Drainage (Schedule 10, Section 8)	Drainage Product D2.05: Area 2, Final Drainage Report, Final Submittal	D2.05.30	Acceptance	Prior to Substantial Completion	Drainage Package D2.05: Area 2, Final Drainage Report, Final submittal, including D2.06.30	D2.05.93
Area 2	Drainage (Schedule 10, Section 8)	Drainage Product D2.06: Area 2, Final Water Quality Report, Draft Submittal	D2.06.20	Acceptance	Prior to Substantial Completion	Submit with Area 2, Final Drainage Report Package: D2.05.92	
Area 2	Drainage (Schedule 10, Section 8)	Drainage Product D2.06: Area 2, Final Water Quality Report, Final Submittal	D2.06.30	Acceptance	Prior to Substantial Completion	Submit with Area 2, Final Drainage Report Package: D2.05.93	
Area 2	Drainage (Schedule 10, Section 8)	Drainage Product D2.08: Area 2, Drainage Plans, I-70 and CDOT Roadways, 100% Submittal	D2.08.20	Acceptance	Submit all applicable plans with each drainage report.	Submit with Drainage Package D2.01.92, Area 2, Interim Drainage Report, 100% Design Submittal	
Area 2	Drainage (Schedule 10, Section 8)	Drainage Product D2.08: Area 2, Drainage Plans, I-70 and CDOT Roads, RFC Submittal	D2.08.30	Acceptance	Submit all applicable plans with each drainage report.	Submit with Drainage Package D2.01.93, Area 2, Interim Drainage Report, RFC Submittal	
Area 2	Drainage (Schedule 10, Section 8)	Drainage Product D2.10: Area 2, Drainage Plans, Local Streets, 100% Submittal	D2.10.20	Acceptance	Submit all applicable plans with each drainage report.	Submit with Drainage Package D2.01.92, Area 2, Interim Drainage Report, 100% Design Submittal	
Area 2	Drainage (Schedule 10, Section 8)	Drainage Product D2.10: Area 2, Drainage Plans, Local Streets, RFC Submittal	D2.10.30	Acceptance	Submit all applicable plans with each drainage report.	Submit with Drainage Package D2.01.93, Area 2, Interim Drainage Report, RFC Submittal	
Area 2	Drainage (Schedule 10, Section 8)	Drainage Product D2.11: Area 2, Temporary Drainage Plans, Phase 1, 100% Submittal	D2.11.20	Acceptance	Concurrent with Temporary Traffic Control Plan (TCP)	Submit with MOT Package M2.11.92: Area 2, Phase 1, Maintenance of Traffic Plan, 100% Design Submittal	
Area 2	Drainage (Schedule 10, Section 8)	Drainage Product D2.11: Area 2, Temporary Drainage Plans, Phase 1, RFC Submittal	D2.11.30	Acceptance	Concurrent with Temporary Traffic Control Plan (TCP)	Submit with MOT Package M2.11.93: Area 2, Phase 1, Maintenance of Traffic Plan, RFC Submittal	
Area 2	Drainage (Schedule 10, Section 8)	Drainage Product D2.12: Area 2, Temporary Drainage Plans, Phase 2, 100% Submittal	D2.12.20	Acceptance	Concurrent with Temporary Traffic Control Plan (TCP)	Submit with MOT Package M2.12.92: Area 2, Phase 2, Maintenance of Traffic Plan, 100% Design Submittal	
Area 2	Drainage (Schedule 10, Section 8)	Drainage Product D2.12: Area 2, Temporary Drainage Plans, Phase 2, RFC Submittal	D2.12.30	Acceptance	Concurrent with Temporary Traffic Control Plan (TCP)	Submit with MOT Package M2.12.93: Area 2, Phase 2, Maintenance of Traffic Plan, RFC Submittal	
Area 2	Drainage (Schedule 10, Section 8)	Drainage Product D2.13: Area 2, Temporary Drainage Plans, Phase 3, 100% Submittal	D2.13.20	Acceptance	Concurrent with Temporary Traffic Control Plan (TCP)	Submit with MOT Package M2.13.92: Area 2, Phase 3, Maintenance of Traffic Plan, 100% Design Submittal	
Area 2	Drainage (Schedule 10, Section 8)	Drainage Product D2.13: Area 2, Temporary Drainage Plans, Phase 3, RFC Submittal	D2.13.30	Acceptance	Concurrent with Temporary Traffic Control Plan (TCP)	Submit with MOT Package M2.13.93: Area 2, Phase 3, Maintenance of Traffic Plan, RFC Submittal	
Area 2	Drainage (Schedule 10, Section 8)	Drainage Product D2.20: Area 2, Groundwater Elevation Plans Submittal	D2.20.30	Information	Concurrent with Preliminary (30% level) Plan Package	Submit with Area 2, Final Drainage Report Package: D2.05.93	
Area 2	Drainage (Schedule 10, Section 8)	Drainage Product D2.30: Area 2, Sampling Schedule for Pipe Selection	D2.30.30	Information	30 Calendar Days after issuance of NTP 1	Drainage Package D2.30: Area 2, Sampling Schedule for Pipe Selection	D2.30.93
Area 2	Drainage (Schedule 10, Section 8)	Drainage Product D2.31: Area 2, Pipe Abandonment Locations, Draft Submittal	D2.31.20	Approval		Drainage Package D2.31: Area 2, Pipe Abandonment Locations, Draft Submittal	D2.31.92
Area 2	Drainage (Schedule 10, Section 8)	Drainage Product D2.31: Area 2, Pipe Abandonment Locations, Final Submittal	D2.31.30	Approval	Prior to Abandonment	Drainage Package D2.31: Area 2, Pipe Abandonment Locations, Final Submittal	D2.31.93
Area 2	Drainage (Schedule 10, Section 8)	Drainage Product D2.33: Area 2, Pipe Connections to Manholes with Material Other than Concrete	D2.33.30	Information	Prior to RFC Documents	Drainage Package D2.33: Area 2, Pipe Connections to Manholes with Material Other than Concrete	D2.33.93
Area 2	Drainage (Schedule 10, Section 8)	Drainage Product D2. 40: Area 2, Conditional Letter of Map Revision (CLOMR), Draft Submittal	D2.40.20	Acceptance		Drainage Package D2.40: Area 2, Conditional Letter of Map Revision (CLOMR), Draft Submittal.	D2.40.92
Area 2	Drainage (Schedule 10, Section 8)	Drainage Product D2. 40: Area 2, Conditional Letter of Map revision (CLOMR), Final Submittal	D2.40.30	Acceptance	Prior to RFC Documents	Drainage Package D2.40: Area 2, Conditional Letter of Map Revision (CLOMR), Final Submittal.	D2.40.93
Area 2	Drainage (Schedule 10, Section 8)	Drainage Product D2.41: Area 2, Letter of Map Revision (LOMR), Final Submittal	D2.41.30	Acceptance	Prior to Substantial Completion	Drainage Package: Area 2, Letter of Map Revision (LOMR), Final Submittal	D2.41.93

		Shire (Sellin	rerubie neg	uncincints mac	sking List)		
Area 2	Drainage (Schedule 10, Section 8)	Drainage Product D2.50: Area 2, Storm Water Management Plan (SWMP), Draft Submittal	D2.50.20	Acceptance		Drainage Package D2.50: Area 2, Storm Water Management Plan (SWMP), Draft Submittal.	D2.50.92
Area 2	Drainage (Schedule 10, Section 8)	Drainage Product D2.50: Area 2, Storm Water Management Plan (SWMP), Final Submittal	D2.50.30	Acceptance	Prior to RFC Documents	Drainage Package D2.50: Area 2, Storm Water Management Plan (SWMP), Final Submittal.	D2.50.93
Area 2	Drainage (Schedule 10, Section 8)	Drainage Product D2.51: Area 2, SWMP Site Map Updates	D2.51.30	Acceptance	Monthly during the Construction Period	Drainage Package D2.51: Area 2, SWMP Site Map Monthly Updates	D2.51.93
Area 2	Drainage (Schedule 10, Section 8)	Drainage Product D2.55: Area 2, Pond Certification Letter, Draft Submittal	D2.55.20	Acceptance	Prior to Final Acceptance	Drainage Package D2.55: Area 2, Pond Certification Letter, Draft Submittal	D2.55.92
Area 2	Drainage (Schedule 10, Section 8)	Drainage Product D2.55: Area 2, Pond Certification Letter, Final Submittal	D2.55.30	Acceptance	Prior to Final Acceptance	Drainage Package D2.55: Area 2, Pond Certification Letter, Final Submittal	D2.55.93
Area 2	Drainage (Schedule 10, Section 8)	Drainage Product D2.70: Area 2, Information Required for the Statewide Notification Compliance Portal, Draft Submittal	D2.70.20	Acceptance	Prior to Final Acceptance	Drainage Package D2.70: Area 2, Information Required for the Statewide Notification Compliance Portal, Draft Submittal	D2.70.92
Area 2	Drainage (Schedule 10, Section 8)	Drainage Product D2.70: Area 2, Information Required for the Statewide Notification Compliance Portal, Final Submittal	D2.70.30	Acceptance	Prior to Final Acceptance	Drainage Package D2.70: Area 2, Information Required for the Statewide Notification Compliance Portal, Final Submittal	D2.70.93
Area 2	Drainage (Schedule 10, Section 8)	Drainage Product D2.90: Area 2, Drainage As-Built Plans and Documents	D2.90.30	Acceptance	Prior to Final Acceptance	Drainage Package D2.90: Area 2, Drainage As-Built Plans and Documents	D2.90.93
Area 345	Drainage (Schedule 10, Section 8)	Drainage Product D3.01: Area 345, Interim Drainage Report, 100% Submittal	D3.01.20	Acceptance	Concurrent with Final (100% Level) Plan Package	Drainage Package D3.01: Area 345, Interim Drainage Report, 100% Submittal, including D3.02.20, D3.08.20, D3.10.20	D3.01.92
Area 345	Drainage (Schedule 10, Section 8)	Drainage Product D3.01: Area 345, Interim Drainage Report, RFC Submittal	D3.01.30	Acceptance	Concurrent with RFC Documents	Drainage Package D3.01: Area 345, Interim Drainage Report, RFC Submittal, including D3.02.30, D3.02.30, D3.10.30	D3.01.93
Area 345	Drainage (Schedule 10, Section 8)	Drainage Product D3.02: Area 345, Interim Water Quality Report, 100% Submittal	D3.02.20	Acceptance	Concurrent with Final (100% Level) Plan Package	Submit with Drainage Package D3.01.92, Area 345, Interim Drainage Report	
Area 345	Drainage (Schedule 10, Section 8)	Drainage Product D3.02: Area 345, Interim Water Quality Report, RFC Submittal	D3.02.30	Acceptance	Concurrent with RFC Documents	Submit with Drainage Package D3.01.93, Area 345, Interim Drainage Report, RFC Submittal	
Area 345	Drainage (Schedule 10, Section 8)	Drainage Product D3.05: Area 345, Final Drainage Report, Draft Submittal	D3.05.20	Acceptance	Prior to Substantial Completion	Drainage Package D3.05: Area 345, Final Drainage Report, Draft Submittal, including D3.06.20	D3.05.92
Area 345	Drainage (Schedule 10, Section 8)	Drainage Product D3.05: Area 345, Final Drainage Report, Final Submittal	D3.05.30	Acceptance	Prior to Substantial Completion	Drainage Package D3.05: Area 345, Final Drainage Report, Final submittal, including D3.06.30	D3.05.93
Area 345	Drainage (Schedule 10, Section 8)	Drainage Product D3.06: Area 345, Final Water Quality Report, Draft Submittal	D3.06.20	Acceptance	Prior to Substantial Completion	Submit with Area 345, Final Drainage Report Package: D3.05.92	
Area 345	Drainage (Schedule 10, Section 8)	Drainage Product D3.06: Area 345, Final Water Quality Report, Final Submittal	D3.06.30	Acceptance	Prior to Substantial Completion	Submit with Area 345, Final Drainage Report Package: D3.05.93	
Area 345	Drainage (Schedule 10, Section 8)	Drainage Product D3.08: Area 345, Drainage Plans, I-70 and CDOT Roadways, 100% Submittal	D3.08.20	Acceptance	Submit all applicable plans with each drainage report.	Submit with Drainage Package D3.01.92, Area 345, Interim Drainage Report, 100% Design Submittal	
Area 345	Drainage (Schedule 10, Section 8)	Drainage Product D3.08: Area 345, Drainage Plans, I-70 and CDOT Roads, RFC Submittal	D3.08.30	Acceptance	Submit all applicable plans with each drainage report.	Submit with Drainage Package D3.01.93, Area 345, Interim Drainage Report, RFC Submittal	
Area 345	Drainage (Schedule 10, Section 8)	Drainage Product D3.10: Area 345, Drainage Plans, Local Streets, 100% Submittal	D3.10.20	Acceptance	Submit all applicable plans with each drainage report.	Submit with Drainage Package D3.01.92, Area 345, Interim Drainage Report, 100% Design Submittal	
Area 345	Drainage (Schedule 10, Section 8)	Drainage Product D3.10: Area 345, Drainage Plans, Local Streets, RFC Submittal	D3.10.30	Acceptance	Submit all applicable plans with each drainage report.	Submit with Drainage Package D3.01.93, Area 345, Interim Drainage Report, RFC Submittal	
Area 345	Drainage (Schedule 10, Section 8)	Drainage Product D3.11: Area 345, Temporary Drainage Plans, Phase 1, 100% Submittal	D3.11.20	Acceptance	Concurrent with Temporary Traffic Control Plan (TCP)	Submit with MOT Package M3.11.92: Area 345, Phase 1, Maintenance of Traffic Plan, 100% Design Submittal	
Area 345	Drainage (Schedule 10, Section 8)	Drainage Product D3.11: Area 345, Temporary Drainage Plans, Phase 1, RFC Submittal	D3.11.30	Acceptance	Concurrent with Temporary Traffic Control Plan (TCP)	Submit with MOT Package M3.11.93: Area 345, Phase 1, Maintenance of Traffic Plan, RFC Submittal	
Area 345	Drainage (Schedule 10, Section 8)	Drainage Product D3.12: Area 345, Temporary Drainage Plans, Phase 2, 100% Submittal	D3.12.20	Acceptance	Concurrent with Temporary Traffic Control Plan (TCP)	Submit with MOT Package M3.12.92: Area 345, Phase 2, Maintenance of Traffic Plan, 100% Design Submittal	
Area 345	Drainage (Schedule 10, Section 8)	Drainage Product D3.12: Area 345, Temporary Drainage Plans, Phase 2, RFC Submittal	D3.12.30	Acceptance	Concurrent with Temporary Traffic Control Plan (TCP)	Submit with MOT Package M3.12.93: Area 345, Phase 2, Maintenance of Traffic Plan, RFC Submittal	
Area 345	Drainage (Schedule 10, Section 8)	Drainage Product D3.20: Area 345, Groundwater Elevation Plans Submittal	D3.20.30	Information	Concurrent with Preliminary (30% level) Plan Package	Submit with Area 345, Final Drainage Report Package: D3.05.93	
Area 345	Drainage (Schedule 10, Section 8)	Drainage Product D3.30: Area 345, Sampling Schedule for Pipe Selection	D3.30.30	Information	30 Calendar Days after issuance of NTP 1	Drainage Package D3.30: Area 345, Sampling Schedule for Pipe Selection	D3.30.93
Area 345	Drainage (Schedule 10, Section 8)	Drainage Product D3.31: Area 345, Pipe Abandonment Locations, Draft Submittal	D3.31.20	Approval		Drainage Package D3.31: Area 345, Pipe Abandonment Locations, Draft Submittal	D3.31.92
Area 345	Drainage (Schedule 10, Section 8)	Drainage Product D3.31: Area 345, Pipe Abandonment Locations, Final Submittal	D3.31.30	Approval	Prior to Abandonment	Drainage Package D3.31: Area 345, Pipe Abandonment Locations, Final Submittal	D3.31.93
Area 345	Drainage (Schedule 10, Section 8)	Drainage Product D3.33: Area 345, Pipe Connections to Manholes with Material Other than Concrete	D3.33.30	Information	Prior to RFC Documents	Drainage Package D3.33: Area 345, Pipe Connections to Manholes with Material Other than Concrete	D3.33.93
Area 345	Drainage (Schedule 10, Section 8)	Drainage Product D3. 40: Area 345, Conditional Letter of Map Revision (CLOMR), Draft Submittal	D3.40.20	Acceptance		Drainage Package D3.40: Area 345, Conditional Letter of Map Revision (CLOMR), Draft Submittal.	D3.40.92
						Drainage Package D3.40: Area 345,	

Area 345	Drainage (Schedule 10, Section 8)	Drainage Product D3.41: Area 345, Letter of Map Revision (LOMR), Final Submittal	D3.41.30	Acceptance	Prior to Substantial Completion	Drainage Package: Area 345, Letter of Map Revision (LOMR), Final Submittal	D3.41.93
Area 345	Drainage (Schedule 10, Section 8)	Drainage Product D3.50: Area 345, Storm Water Management Plan (SWMP), Draft Submittal	D3.50.20	Acceptance		Drainage Package D3.50: Area 345, Storm Water Management Plan (SWMP), Draft Submittal.	D3.50.92
Area 345	Drainage (Schedule 10, Section 8)	Drainage Product D3.50: Area 345, Storm Water Management Plan (SWMP), Final Submittal	D3.50.30	Acceptance	Prior to RFC Documents	Drainage Package D3.50: Area 345, Storm Water Management Plan (SWMP), Final Submittal.	D3.50.93
Area 345	Drainage (Schedule 10, Section 8)	Drainage Product D3.51: Area 345, SWMP Site Map Updates	D3.51.30	Acceptance	Monthly during the Construction Period	Drainage Package D3.51: Area 345, SWMP Site Map Monthly Updates	D3.51.93
Area 345	Drainage (Schedule 10, Section 8)	Drainage Product D3.55: Area 345, Pond Certification Letter, Draft Submittal	D3.55.20	Acceptance	Prior to Final Acceptance	Drainage Package D3.55: Area 345, Pond Certification Letter, Draft Submittal	D3.55.92
Area 345	Drainage (Schedule 10, Section 8)	Drainage Product D3.55: Area 345, Pond Certification Letter, Final Submittal	D3.55.30	Acceptance	Prior to Final Acceptance	Drainage Package D3.55: Area 345, Pond Certification Letter, Final Submittal	D3.55.93
Area 345	Drainage (Schedule 10, Section 8)	Drainage Product D3.70: Area 345, Information Required for the Statewide Notification Compliance Portal, Draft Submittal	D3.70.20	Acceptance	Prior to Final Acceptance	Drainage Package D3.70: Area 345, Information Required for the Statewide Notification Compliance Portal, Draft Submittal	D3.70.92
Area 345	Drainage (Schedule 10, Section 8)	Drainage Product D3.70: Area 345, Information Required for the Statewide Notification Compliance Portal, Final Submittal	D3.70.30	Acceptance	Prior to Final Acceptance	Drainage Package D3.70: Area 345, Information Required for the Statewide Notification Compliance Portal, Final Submittal	D3.70.93
Area 345	Drainage (Schedule 10, Section 8)	Drainage Product D3.90: Area 345, Drainage As-Built Plans and Documents	D3.90.30	Acceptance	Prior to Final Acceptance	Drainage Package D3.90: Area 345, Drainage As-Built Plans and Documents	D3.90.93
Corridor Wide	Drainage (Schedule 10, Section 8)	Drainage Product DC.01: Corridor Wide, Request for Use of Stormwater Pump Station	DC.01.30	Approval	Submit within 30 Calendar Days after issuance of NTP 1	Drainage Package DC.01: Corridor Wide, Request for Use of Stormwater Pump Station	DC.01.93
Corridor Wide	Drainage (Schedule 10, Section 8)	Drainage Product DC. 10: Corridor Wide, Master Drainage Report, 30% Submittal	DC.10.10	Acceptance	Concurrent with Preliminary (30% level) Plan Package	Drainage Package DC.10: Corridor Wide Master Drainage Report, 30% Level Submittal, including DC.15.10, DC.20.30.	DC.10.91
Corridor Wide	Drainage (Schedule 10, Section 8)	Drainage Product DC.15: Corridor Wide, Master Water Quality Report, 30% Submittal	DC.15.10	Acceptance	Concurrent with Preliminary (30% level) Plan Package	Submit with Corridor Wide Master Drainage Report Package: DC.10.91	
Corridor Wide	Drainage (Schedule 10, Section 8)	Drainage Product DC.32: Corridor Wide, Micro Tunneling and/or Pipe Jacking Materials, Means and Methods of Installation, Draft Submittal	DC.32.20	Acceptance		Drainage Package DC.32: Corridor Wide, Micro Tunneling, Pipe Jacking Installation, Draft Submittal	DC.32.92
Corridor Wide	Drainage (Schedule 10, Section 8)	Drainage Product DC.32: Corridor Wide, Micro Tunneling and/or Pipe Jacking Materials, Means and Methods of Installation, Final Submittal	DC.32.30	Acceptance	Prior to RFC Documents	Drainage Package DC.32: Corridor Wide, Micro Tunneling, Pipe Jacking Installation, Final submittal	DC.32.93
Cover Tunnel Area	Drainage (Schedule 10, Section 8)	Drainage Product DT.01: Cover Tunnel Area, Interim Drainage Report, Draft Submittal	DT.01.20	Acceptance	Concurrent with Final (100% Level) Plan Package	Drainage Package DT.01: Cover Tunnel Area, Interim Drainage Report, 100% Design Submittal, including DT.02.20, DT.08.20, DT.10.20	DT.01.92
Cover Tunnel Area	Drainage (Schedule 10, Section 8)	Drainage Product DT.01: Cover Tunnel Area, Interim Drainage Report, Final Submittal	DT.01.30	Acceptance	Concurrent with RFC Documents	Drainage Package DT.01: Cover Tunnel Area, Interim Drainage Report, RFC Submittal, including DT.02.30, DT.08.30, DT.10.30	DT.01.93
Cover Tunnel Area	Drainage (Schedule 10, Section 8)	Drainage Product DT.02: Cover Tunnel Area, Interim Water Quality Report, Draft Submittal	DT.02.20	Acceptance	Concurrent with Final (100% Level) Plan Package	Submit with Drainage Package DT.01.92: Cover Tunnel Area, Interim Drainage Report, 100% Design Submittal	
Cover Tunnel Area	Drainage (Schedule 10, Section 8)	Drainage Product DT.02: Cover Tunnel Area, Interim Water Quality Report, Final Submittal	DT.02.30	Acceptance	Concurrent with RFC Documents	Submit with Drainage Product DT.10.93: Cover Tunnel Area, Mainline Drainage Plans, RFC Submittal	
Cover Tunnel Area	Drainage (Schedule 10, Section 8)	Drainage Product DT.08: Cover Tunnel Area, Drainage Plans, including mainline storm drains, underdrains and water quality facilities, 100% Design Submittal	DT.08.20	Acceptance	Submit all applicable plans with each drainage report.	Submit with Drainage Package DT.01.92: Cover Tunnel Area, Interim Drainage Report, 100% Design Submittal	
Cover Tunnel Area	Drainage (Schedule 10, Section 8)	Drainage Product DT.08: Cover Tunnel Area, Drainage Plans, including mainline storm drains, underdrains and water quality facilities, RFC Submittal	DT.08.30	Acceptance	Submit all applicable plans with each drainage report.	Submit with Drainage Product DT.10.93: Cover Tunnel Area, Mainline Drainage Plans, RFC Submittal	
Cover Tunnel Area	Drainage (Schedule 10, Section 8)	Drainage Product DT.33: Cover Tunnel Area, Pipe Connections to Manholes with Material Other than Concrete	DT.33.30			Drainage Package DT.33: Area 345, Pipe Connections to Manholes with Material Other than Concrete	D3.33.93
Area 1	Roadway (Schedule 10, Section 9)	Roadway Product R1.10: Area 1, Roadway Plans, I-70 and CDOT Roads, 100% Submittal	R1.10.20	Acceptance	The Developer shall prepare the final (100% level) plan packages showing how the Developer's design meets the Schedule 10 Design and Construction Requirements obligations and submit to the Department for Acceptance.	Roadway Package R1.10: Area 1, Roadway Plans, I-70 and CDOT Roads, 100% Design Submittal, including D1.01.20, D1.02.20, D1.10.20, D1.20.20, I1.16.20, I1.20.20, I1.21.20, PC.10.30, RC.20.30, T1.10.20, T1.20.20, T1.30.20, T1.40.20, T1.50.20, U1.10.30, U1.20.30, U1.30.20, U1.40.20, X1.44.20	R1.10.92
Area 1	Roadway (Schedule 10, Section 9)	Roadway Product R1.10: Area 1, Roadway Plans, I-70 and CDOT Roads, RFC Submittal	R1.10.30	Acceptance	RFC Documents shall be submitted for Acceptance by the Department.	Roadway Package R1.10: Area 1, Mainline Roadway Plans, RFC Submittal, including D1.01.30, D1.02.30, D1.10.30, D1.20.30, I1.16.30, I1.20.30, I1.21.30, T1.10.30, T1.20.30, T1.30.30, T1.40.30, T1.50.30, U1.30.30, U1.40.30, X1.44.30	R1.10.93

			rerable nec		•		
Area 1	Roadway (Schedule 10, Section 9)	Roadway Product R1.20: Area 1, Roadway Plans, Local Streets, 100% Submittal	R1.20.20	Acceptance	The Developer shall prepare the final (100% level) plan packages showing how the Developer's design meets the Schedule 10 Design and Construction Requirements obligations and submit to the Department for Acceptance.	Roadway Package R1.20: Area 1, Roadway Plans, Local Streets, 100% Design Submittal	R1.20.92
Area 1	Roadway (Schedule 10, Section 9)	Roadway Product R1.20: Area 1, Roadway Plans, Local Streets, RFC Submittal	R1.20.30	Acceptance	RFC Documents shall be submitted for Acceptance by the Department.	Roadway Package R1.20: Area 1, Roadway Plans, Local Streets, RFC Submittal	R1.20.93
Area 1	Roadway (Schedule 10, Section 9)	Roadway Product R1.25: Area 1, Roadway Design Exceptions, Draft Submittal	R1.25.20	Approval	are Department	Roadway Package R1.25: Area 1, Roadway Design Exceptions, Draft Submittal	R1.25.92
Area 1	Roadway (Schedule 10, Section 9)	Roadway Product R1.25: Area 1, Roadway Design Exceptions, Final Submittal	R1.25.30	Approval	Prior to RFC Documents	Roadway Package R1.25: Area 1, Roadway Design Exceptions, Final Submittal	R1.25.93
Area 1	Roadway (Schedule 10, Section 9)	Roadway Product R1.90: Area 1, Roadway As-Built Plans and Documents	R1.90.30	Acceptance	Prior to Final Acceptance	Roadway Package R1.90: Area 1, Roadway As-Built Plans and Documents	R1.90.93
Area 2	Roadway (Schedule 10, Section 9)	Roadway Product R2.10: Area 2, Roadway Plans, I-70 and CDOT Roads, 100% Design Submittal	R2.10.20	Acceptance	The Developer shall prepare the final (100% level) plan packages showing how the Developer's design meets the Schedule 10 Design and Construction Requirements obligations and submit to the Department for Acceptance.	Roadway Package: Area 2, Mainline Roadway Plans, 100% Design Submittal, including I2.20.20, G2.15.20	R2.10.92
Area 2	Roadway (Schedule 10, Section 9)	Roadway Product R2.10: Area 2, Roadway Plans, I-70 and CDOT Roads, RFC Submittal	R2.10.30	Acceptance	RFC Documents shall be submitted for Acceptance by the Department. The RFC Documents shall include an MTIP.	Roadway Package: Area 2, Mainline Roadway Plans, RFC Submittal, including I2.20.30, G2.15.30	R2.10.93
Area 2	Roadway (Schedule 10, Section 9)	Roadway Product R2.20: Area 2, Roadway Plans, Local Streets, 100% Design Submittal	R2.20.20	Acceptance	The Developer shall prepare the final (100% level) plan packages showing how the Developer's design meets the Schedule 10 Design and Construction Requirements obligations and submit to the Department for Acceptance.	Roadway Package: Area 2, Local Street Plans, 100% Design Submittal	R2.20.92
Area 2	Roadway (Schedule 10, Section 9)	Roadway Product R2.20: Area 2, Roadway Plans, Local Streets, RFC Submittal	R2.20.30	Acceptance	RFC Documents shall be submitted for Acceptance by the Department. The RFC Documents shall include an MTIP.	Roadway Package: Area 2, Local Street Plans, RFC Submittal	R2.20.93
Area 2	Roadway (Schedule 10, Section 9)	Roadway Product R2.25: Area 2, Roadway Design Exceptions, Draft Submittal	R2.25.20	Approval		Roadway Package R2.25: Area 2, Roadway Design Exceptions, Draft Submittal	R2.25.92
Area 2	Roadway (Schedule 10, Section 9)	Roadway Product R2.25: Area 2, Roadway Design Exceptions, Final Submittal	R2.25.30	Approval	Prior to RFC Documents	Roadway Package R2.25: Area 2, Roadway Design Exceptions, Final Submittal	R2.25.93
Area 2	Roadway (Schedule 10, Section 9)	Roadway Product R2.90: Area 2, Roadway As-Built Plans and Documents	R2.90.30	Acceptance	Prior to Final Acceptance	Roadway Package R2.90: Area 2, Roadway As-Built Plans and Documents	R2.90.93
Area 345	Roadway (Schedule 10, Section 9)	Roadway Product R3.10: Area 345,Roadway Plans, I-70 and CDOT Roads, 100% Design Submittal	R3.10.20	Acceptance	The Developer shall prepare the final (100% level) plan packages showing how the Developer's design meets the Schedule 10 Design and Construction Requirements obligations and submit to the Department for Acceptance.	Roadway Package: Area 345, Mainline Roadway Plans, 100% Design Submittal, including I3.20.20, I3.21.20, I3.16.20, U3.10.30, U3.20.30, U3.30.20, U3.40.20, D3.01.20, D3.02.20, D3.10.20, D3.20.20, X3.44.20, T3.10.20, T3.20.20, T3.30.20, T3.40.20, T3.50.20, RC.20.30, TC.20.10, TC.21.10, TC.22.10, TC.30.10, TC.31.10, TC.32.10, TC.40.10, TC.41.10	R3.10.92
Area 345	Roadway (Schedule 10, Section 9)	Roadway Product R3.10: Area 345, Roadway Plans, I-70 and CDOT Roads, RFC Submittal	R3.10.30	Acceptance	RFC Documents shall be submitted for Acceptance by the Department. The RFC Documents shall include an MTIP.	Roadway Package: Area 345, Mainline Roadway Plans, RFC Submittal, including I3.20.30, I3.21.30, I3.16.30, U3.30.30, U3.40.30, D3.01.30, D3.02.30, D3.10.30, D3.20.30, X3.44.30, T3.10.30, T3.20.30, T3.30.30, T3.40.30, T3.50.30	R3.10.93
Area 345	Roadway (Schedule 10, Section 9)	Roadway Product R3.20: Area 345, Roadway Plans, Local Streets, 100% Design Submittal	R3.20.20	Acceptance	The Developer shall prepare the final (100% level) plan packages showing how the Developer's design meets the Schedule 10 Design and Construction Requirements obligations and submit to the Department for Acceptance.	Roadway Package: Area 345, Local Street Plans, 100% Design Submittal	R3.20.92
Area 345	Roadway (Schedule 10, Section 9)	Roadway Product R3.20: Area 345, Roadway Plans, Local Street, RFC Submittal	R3.20.30	Acceptance	RFC Documents shall be submitted for Acceptance by the Department. The RFC Documents shall include an MTIP.	Roadway Package: Area 345, Local Street Plans, RFC Submittal	R3.20.93

		(uncincints mac	8 =.01/		
Area 345	Roadway (Schedule 10, Section 9)	Roadway Product R3.25: Area 345, Roadway Design Exceptions, Draft Submittal	R3.25.20	Approval		Roadway Package R3.25: Area 345, Roadway Design Exceptions, Draft Submittal	R3.25.92
Area 345	Roadway (Schedule 10, Section 9)	Roadway Product R3.25: Area 345, Roadway Design Exceptions, Final Submittal	R3.25.30	Approval	Prior to RFC Documents	Roadway Package R3.25: Area 345, Roadway Design Exceptions, Final Submittal	R3.25.93
Area 345	Roadway (Schedule 10, Section 9)	Roadway Product R3.90: Area 345, Roadway As-Built Plans and Documents	R3.90.30	Acceptance	Prior to Final Acceptance	Roadway Package R3.90: Area 345, Roadway As-Built Plans and Documents	R3.90.93
Corridor Wide	Roadway (Schedule 10, Section 9)	Roadway Product RC.10: Corridor Wide, Roadway Plans and Profiles, I-70 Mainline, 30% Design Submittal	RC.10.10	Acceptance	Submit to the Department for Acceptance, preliminary (30% level) plan packages	Roadway Package RC.10: Corridor Wide, Roadway Plans, Profiles, Sections, 30% Design Submittal, including RC.11.10, RC.12.10	RC.10.91
Corridor Wide	Roadway (Schedule 10, Section 9)	Roadway Product RC.11: Corridor Wide, Roadway Plans and Profiles, CDOT Roads, 30% Design Submittal	RC.11.10	Acceptance	Submit to the Department for Acceptance, preliminary (30% level) plan packages	Submit with Corridor Wide, Roadway Package: RC.10.91	RC.11.91
Corridor Wide	Roadway (Schedule 10, Section 9)	Roadway Product RC.12: Corridor Wide, Roadway Plans and Profiles, Local Agency Roads, 30% Design Submittal	RC.12.10	Acceptance	Submit to the Department for Acceptance, preliminary (30% level) plan packages	Submit with Corridor Wide, Roadway Package: RC.10.91	RC.12.91
Corridor Wide	Roadway (Schedule 10, Section 9)	Roadway Product RC.30: Corridor Wide, Roadway Materials Testing and Inspection Plan (MTIP), Draft Submittal	RC.30.20	Approval	The RFC Documents shall include an MTIP.	Roadway Package RC.30: Corridor Wide, Roadway Materials Testing and Inspection Plan (MTIP), Draft Submittal	RC.30.92
Corridor Wide	Roadway (Schedule 10, Section 9)	Roadway Product RC.30: Corridor Wide, Roadway Materials Testing and Inspection Plan (MTIP), Final Submittal	RC.30.30	Approval	The RFC Documents shall include an MTIP.	Roadway Package RC.30: Corridor Wide, Roadway Materials Testing and Inspection Plan (MTIP), Final Submittal	RC.30.93
Area 1	Railroads (Schedule 10, Section 10)	Railroad Product X1.10: Area 1, UPRR I-70 Crossing, Civil Plans, including shoring, grading, trackwork and ballast placement, utility work, 30% Design Submittal	X1.10.10	Acceptance	As required by Section 10	Submit with Bridge Package B1.02.91: Area 1, Bridges S1.05.A, S1.06.A, 30% Design Submittal	
Area 1	Railroads (Schedule 10, Section 10)	Railroad Product X1.10: Area 1, UPRR I-70 Crossing, Civil Plans, including shoring, grading, trackwork and ballast placement, utility work, 60% Design Submittal	X1.10.15	Acceptance	As required by Section 10	Submit with Bridge Package B1.02.95: Area 1, Bridges S1.05.A, S1.06.A, 60% Design Submittal	
Area 1	Railroads (Schedule 10, Section 10)	Railroad Product X1.10: Area 1, UPRR I-70 Crossing, Civil Plans, including shoring, grading, trackwork and ballast placement, utility work, 100% Design Submittal	X1.10.20	Acceptance	As required by Section 10	Submit with Bridge Package B1.02.92: Area 1, Bridges S1.05.A, S1.06.A, 100% Design Submittal	
Area 1	Railroads (Schedule 10, Section 10)	Railroad Product X1.10: Area 1, UPRR I-70 Crossing, Civil Plans, including shoring, grading, trackwork and ballast placement, utility work, RFC Submittal	X1.10.30	Acceptance	As required by Section 10	Submit with Bridge Package B1.02.93: Area 1, Bridges S1.05.A, S1.06.A, RFC Submittal	
Area 1	Railroads (Schedule 10, Section 10)	Railroad Product X1.11: Area 1, UPRR 1-70 Crossing, Copies of Railroad Notices, Submittals, Approvals, and Correspondence.	X1.11.30	Information	Prior to RFC Documents	Railroad Package X1.11: Area 1, UPRR 1- 70 Crossing, Copies of Railroad Notices, Submittals, Approvals, and Correspondences	X1.11.30
Area 1	Railroads (Schedule 10, Section 10)	Railroad Product X1.12: Area 1, UPRR 1-70 Crossing, PUC Application, Draft Submittal	X1.12.10	Approval		Railroad Package X1.12: Area 1, UPRR 1- 70 Crossing, PUC Application, Draft Submittal.	X1.12.91
Area 1	Railroads (Schedule 10, Section 10)	Railroad Product X1.12: Area 1, UPRR 1-70 Crossing, PUC Application, Final Submittal	X1.12.20	Approval	Prior to RFC Documents	Railroad Package X1.12: Area 1, UPRR 1- 70 Crossing, PUC Application, Final Submittal.	X1.12.92
Area 1	Railroads (Schedule 10, Section 10)	Railroad Product X1.12: Area 1, UPRR 1-70 Crossing, PUC Application, PUC Permit Submittal	X1.12.30	Information	Prior to RFC Documents	Railroad Package X1.12: Area 1, UPRR 1- 70 Crossing, PUC Application, PUC Permit Submittal.	X1.12.93
Area 1	Railroads (Schedule 10, Section 10)	Railroad Product X1.13: Area 1, UPRR 1-70 Crossing, Railroad Permits, Draft Application Submittal	X1.13.10	Approval		Railroad Package X1.13: Area 1, UPRR 1- 70 Crossing, Railroad Permits, Draft Application Submittal.	X1.13.91
Area 1	Railroads (Schedule 10, Section 10)	Railroad Product X1.13: Area 1, UPRR 1-70 Crossing, Railroad Permits, Final Application Submittal	X1.13.20	Approval	Prior to RFC Documents	Railroad Package X1.13: UPRR 1-70 Crossing, Railroad Permits, Draft Application Submittal.	X1.13.92
Area 1	Railroads (Schedule 10, Section 10)	Railroad Product X1.13: Area 1, UPRR 1-70 Crossing, Railroad Permits, UPRR Permit Submittal	X1.13.30	Information	Prior to RFC Documents	Railroad Package X1.13: UPRR 1-70 Crossing, Railroad Permits, UPRR Permit Submittal.	X1.13.93
Area 1	Railroads (Schedule 10, Section 10)	Railroad Product X1.20: Area 1, UPRR Pepsi Lead Crossing, 60% Design Submittal	X1.20.15	Acceptance	As required by Section 10	Railroad Package X1.20: UPRR Pepsi Lead Crossing, 60% Design Submittal	X1.20.95
Area 1	Railroads (Schedule 10, Section 10)	Railroad Product X1.20: Area 1, UPRR Pepsi Lead Crossing, 100% Design Submittal	X1.20.20	Acceptance	As required by Section 10	Railroad Package X1.20: UPRR Pepsi Lead Crossing, 100% Design Submittal	X1.20.92
Area 1	Railroads (Schedule 10, Section 10)	Railroad Product X1.20: Area 1, UPRR Pepsi Lead Crossing, RFC Submittal	X1.20.30	Acceptance	As required by Section 10	Railroad Package X1.20: UPRR Pepsi Lead Crossing, RFC Submittal	X1.20.93
Area 1	Railroads (Schedule 10, Section 10)	Railroad Product X1.21: Area 1, UPRR Pepsi Lead, Copies of Railroad Notices, Submittals, Approvals, and Correspondence	X1.21.30	Information	Prior to RFC Documents	Railroad Package X1.21: UPRR pepsi Lead, Copies of Railroad Notices, Submittals, Approvals, and Correspondence	X1.21.93
Area 1	Railroads (Schedule 10, Section 10)	Railroad Product X1.22: Area 1, UPRR Pepsi Lead Crossing, PUC Application, Draft Submittal	X1.22.15	Approval		Correspondence Railroad Package X1.22: UPRR Pepsi Lead Crossing, PUC Application, Draft Submittal,	X1.22.95
Area 1	Railroads (Schedule 10, Section 10)	Railroad Product X1.22: Area 1, UPRR Pepsi Lead Crossing, PUC Application, Final Submittal	X1.22.20	Approval	Prior to RFC Documents	Railroad Package X1.22: UPRR Pepsi Lead Crossing, PUC Application, Final Submittal.	X1.22.92
Area 1	Railroads (Schedule 10, Section 10)	Railroad Product X1.22:Area 1, UPRR Pepsi Lead Crossing, PUC Permit Submittal	X1.22.30	Information	Prior to RFC Documents	Railroad Package X1.22: UPRR Pepsi Lead Crossing, PUC Permit Submittal.	X1.22.93
Area 1	Railroads (Schedule 10, Section 10)	Railroad Product X1.23: Area 1, UPRR Pepsi Lead Crossing, Railroad Permits, Draft Application Submittal	X1.23.15	Approval		Railroad Package X1.23: Area 1, UPRR Pepsi Lead Crossing, Railroad Permits, Draft Application Submittal.	X1.23.95
Area 1	Railroads (Schedule 10, Section 10)	Railroad Product X1.23: Area 1, UPRR Pepsi Lead Crossing, Railroad Permits, Final Application Submittal	X1.23.20	Approval	Prior to RFC Documents	Railroad Package X1.23: Area 1, UPRR Pepsi Lead Crossing, Railroad Permits, Final Application Submittal.	X1.23.92
Area 1	Railroads (Schedule 10, Section 10)	Railroad Product X1.23: Area 1, UPRR Pepsi Lead Crossing, Railroad Permits, UPRR Permit Submittal	X1.23.30	Information	Prior to RFC Documents	Railroad Package X1.23: Area 1, UPRR Pepsi Lead Crossing, Railroad Permits, UPRR Permit Submittal.	X1.23.93

		אווב (סכוויי	crubic ricq	uncincints mac	INTIP EIST/		
Area 1	Railroads (Schedule 10, Section 10)	Railroad Product X1.30: Area 1, UPRR York Street Crossing, 60% Design Submittal	X1.30.15	Acceptance	As required by Section 10	Railroad Package X1.30: Area 1, UPRR York Street Crossing, 60% Submittal	X1.30.95
Area 1	Railroads (Schedule 10, Section 10)	Railroad Product X1.30: Area 1, UPRR York Street Crossing, 100% Design Submittal	X1.30.20	Acceptance	As required by Section 10	Railroad Package X1.30: Area 1, UPRR York Street Crossing, 100% Submittal	X1.30.92
Area 1	Railroads (Schedule 10, Section 10)	Railroad Product X1.30: Area 1, UPRR York Street Crossing, RFC Submittal	X1.30.30	Acceptance	As required by Section 10	Railroad Package X1.30: Area 1, UPRR York Street Crossing, RFC Submittal	X1.30.93
Area 1	Railroads (Schedule 10, Section 10)	Railroad Product X1.31: Area 1, UPRR York Street Crossing, Copies of Railroad Notices, Submittals, Approvals, and Correspondence	X1.31.30	Information	Prior to RFC Documents	Railroad Package X1.31: Area 1, UPRR York Street Crossing, Copies of Railroad Notices, Submittals, Approvals, and Correspondence	X1.31.92
Area 1	Railroads (Schedule 10, Section 10)	Railroad Product X1.32: Area 1, UPRR York Street Crossing, PUC Application, Draft Submittal	X1.32.10	Approval		Draft Submittal.	X1.32.95
Area 1	Railroads (Schedule 10, Section 10)	Railroad Product X1.32: Area 1, UPRR York Street Crossing, PUC Application, Final Submittal	X1.32.20	Approval	Prior to RFC Documents	Final Submittal.	X1.32.92
Area 1	Railroads (Schedule 10, Section 10)	Railroad Product X1.32: Area 1, UPRR York Street Crossing, PUC Application, PUC Permit Submittal	X1.32.30	Information	Prior to RFC Documents	Submittal.	X1.32.93
Area 1	Railroads (Schedule 10, Section 10)	Railroad Product X1.33: Area 1, UPRR York Street Crossing, Railroad Permits, Draft Application Submittal	X1.33.10	Approval		Draft Application Submittal.	X1.33.95
Area 1	Railroads (Schedule 10, Section 10)	Railroad Product X1.33: Area 1, UPRR York Street Crossing, Railroad Permits, Final Application Submittal	X1.33.20	Approval	Prior to RFC Documents	Final Application Submittal.	X1.33.92
Area 1	Railroads (Schedule 10, Section 10)	Railroad Product X1.33: Area 1, UPRR York Street Crossing, Railroad Permits, UPRR Permit Submittal	X1.33.30	Information	Prior to RFC Documents	Railroad Package X1.33: Area 1, UPRR York Street Crossing, Railroad Permits, UPRR Permit Submittal.	X1.33.93
Area 1	Railroads (Schedule 10, Section 10)	Railroad Product X1.40: Area 1, BNSF 1-70 Crossing, Civil Plans, including shoring, grading, trackwork and ballast placement, utility work, 60% Design Submittal	X1.40.15	Acceptance	As required by Section 10	Submit with Bridge Package B1.09.95, Area 1, Bridge S1.15.A, 60% Design Submittal	
Area 1	Railroads (Schedule 10, Section 10)	Railroad Product X1.40: Area 1, BNSF 1-70 Crossing, Civil Plans, including shoring, grading, trackwork and ballast placement, utility work, 100% Design Submittal	X1.40.20	Acceptance	As required by Section 10	Submit with Bridge Package B1.09.92, Area 1, Bridge S1.15.A, 100% Design Submittal	
Area 1	Railroads (Schedule 10, Section 10)	Railroad Product X1.40: Area 1, BNSF 1-70 Crossing, Civil Plans, including shoring, grading, trackwork and ballast placement, utility work, RFC Submittal	X1.40.30	Acceptance	As required by Section 10	Submit with Bridge Package B1.09.93, Area 1, Bridge S1.15.A, RFC Submittal	
Area 1	Railroads (Schedule 10, Section 10)	Railroad Product X1.41: Area 1, BNSF 1-70 Crossing, Copies of Railroad Notices, Submittals, Approvals, and Correspondence	X1.41.30	Information	Prior to RFC Documents	Railroad Package X1.41: Area 1, BNSF 1- 70 Crossing, Copies of Railroad Notices, Submittals, Approvals, and Correspondence	X1.41.93
Area 1	Railroads (Schedule 10, Section 10)	Railroad Product X1.42: Area 1, BNSF 1-70 Crossing, PUC Application, Draft Submittal	X1.42.10	Approval		Railroad Package X1.42: BNSF 1-70	X1.42.91
Area 1	Railroads (Schedule 10, Section 10)	Railroad Product X1.42: Area 1, BNSF 1-70 Crossing, PUC Application, Final Submittal	X1.42.20	Approval	Prior to RFC Documents	Railroad Package X1.42: BNSF 1-70 Crossing, PUC application, Final Submittal.	X1.42.92
Area 1	Railroads (Schedule 10, Section 10)	Railroad Product X1.42: Area 1, BNSF 1-70 Crossing, PUC Application, PUC Permit Submittal	X1.42.30	Information	Prior to RFC Documents	Railroad Package X1.42: BNSF 1-70 Crossing, PUC application, PUC Permit Submittal.	X1.42.93
Area 1	Railroads (Schedule 10, Section 10)	Railroad Product X1.43: Area 1, BNSF 1-70 Crossing, Railroad Permits, Draft Application Submittal	X1.43.10	Approval		Application Submittal.	X1.43.91
Area 1	Railroads (Schedule 10, Section 10)	Railroad Product X1.43: Area 1, BNSF 1-70 Crossing, Railroad Permits, Final Application Submittal	X1.43.20	Approval	Prior to RFC Documents	Application Submittal.	X1.43.92
Area 1	Railroads (Schedule 10, Section 10)	Railroad Product X1.43: Area 1, BNSF 1-70 Crossing, Railroad Permits, BNSF Permit Submittal	X1.43.30	Information	Prior to RFC Documents	Submittal.	X1.43.93
Area 1	Railroads (Schedule 10, Section 10)	Railroad Product X1.44: Area 1, I-70 Restriping over BNSF and RTD near Washington Street, PUC Application, Draft Submittal	X1.44.10	Approval		Washington Street, PUC Application, Draft Submittal	X1.44.91
Area 1	Railroads (Schedule 10, Section 10)	Railroad Product X1.44: Area 1, I-70 Restriping over BNSF and RTD near Washington Street, PUC Application, Final Submittal	X1.44.20	Approval	Prior to RFC Documents	Railroad Package X1.44: Area 1, I-70 Restrining over RNSE and RTD near	X1.44.92
Area 1	Railroads (Schedule 10, Section 10)	Railroad Product X1.44: Area 1, I-70 Restriping over BNSF and RTD near Washington Street, PUC Permit Submittal	X1.44.30	Information	Prior to RFC Documents	Railroad Package X1.44: Area 1, I-70 Restrining over BNSF and RTD near	X1.44.93
Area 1	Railroads (Schedule 10, Section 10)	Railroad Product X1.90: Area 1, Railroad As-Built Plans and Documents	X1.90.30	Acceptance	Prior to Final Acceptance	Railroad Package X1 90: Area 1 Railroad	X1.90.93
Area 2	Railroads (Schedule 10, Section 10)	Railroad Product X1.10: Area 2, DRIR 1-70 Crossing, Civil Plans, including shoring, grading, trackwork and ballast placement, utility work, 100% Submittal	X2.10.20	Acceptance		Submit with Bridge Package B2.03.92, Area 2, Bridge S2.05.A, 100% Design Submittal	
Area 2	Railroads (Schedule 10, Section 10)	Railroad Product X1.10: Area 2, DRIR 1-70 Crossing, Civil Plans, including shoring, grading, trackwork and ballast placement, utility work, RFC Submittal	X2.10.30	Acceptance		Submit with Bridge Package B2.03.93, Area 2, Bridge S2.05.A, RFC Submittal	
Area 2	Railroads (Schedule 10, Section 10)	Railroad Product X2.41: Area 2, DRIR 1-70 Crossing, Copies of Railroad Notices, Submittals, Approvals, and Correspondence	X2.41.30	Information	Prior to RFC Documents	Railroad Package X2.41: Area 2, DRIR 1- 70 Crossing, Copies of Railroad Notices, Submittals, Approvals, and Correspondence	X2.41.93
Area 2	Railroads (Schedule 10, Section 10)	Railroad Product X2.42: Area 2, DRIR 1-70 Crossing, PUC Application, Draft Submittal	X2.42.10	Approval		Railroad Package X2.42: Area 2, DRIR 1- 70 Crossing, PUC Application, Draft Submittal.	X2.42.91
						Railroad Package X2.42: Area 2, DRIR 1-	

Area 2	Railroads (Schedule 10, Section 10)	Railroad Product X2.42: Area 2, DRIR 1-70 Crossing, PUC Permit Submittal	X2.42.30	Information	Prior to RFC Documents	Railroad Package X2.42: Area 2, DRIR 1-70 Crossing, PUC Permit Submittal.	X2.42.93
Area 2	Railroads (Schedule 10, Section 10)	Railroad Product X2.43: Area 2, DRIR 1-70 Crossing, Railroad Permits, Draft Application Submittal	X2.43.10	Approval		Railroad Product X2.43: Area 2, DRIR 1- 70 Crossing, Railroad Permits, Draft Application Submittal.	X2.43.91
Area 2	Railroads (Schedule 10, Section 10)	Railroad Product X2.43: Area 2, DRIR 1-70 Crossing, Railroad Permits, Final Application Submittal	X2.43.20	Approval	Prior to RFC Documents	Railroad Package X2.43: Area 2, DRIR 1- 70 Crossing, Railroad Permits, Final Application Submittal.	X2.43.92
Area 2	Railroads (Schedule 10, Section 10)	Railroad Product X2.43: Area 2, DRIR 1-70 Crossing, DRIR Permit Submittal	X2.43.30	Information		Railroad Pacakge X2.43: Area 2, DRIR 1-70 Crossing, BNSF Permit Submittal.	X2.43.93
Area 2	Railroads (Schedule 10, Section 10)	Railroad Product X2.90: Area 2, Railroad As-Built Plans and Documents	X2.90.30	Acceptance	Prior to Final Acceptance	Railroad Package X2.90: Area 2, Railroad As-Built Plans and Documents	X2.90.93
Area 345	Railroads (Schedule 10, Section 10)	Railroad Product X3.10: Area 3, Regional Transportation District Railroad Permits, RTD Permit Submittal	X3.10.30	Information	Prior to RFC Documents	Railroad Package X3.10: Area 3, Regional Transportation District Railroad Permits, RTD Permit.	X3.10.93
Area 345	Railroads (Schedule 10, Section 10)	Railroad Product X3.44: Area 345, 1-70 Restriping over UPRR Arsenal Lead, PUC Application, Draft Submittal	X3.44.10	Acceptance		Railroad Package X3.44: Area 345, 1-70 Restriping over UPRR Arsenal Lead, PUC Application, Draft Submittal.	X3.44.91
Area 345	Railroads (Schedule 10, Section 10)	Railroad Product X3.44: Area 345, 1-70 Restriping over UPRR Arsenal Lead, PUC application, Final Submittal	X3.44.20	Acceptance	Prior to RFC Documents	Railroad Package X3.44: Area 345, 1-70 Restriping over UPRR Arsenal Lead, PUC Application, Final Submittal.	X3.44.92
Area 345	Railroads (Schedule 10, Section 10)	Railroad Product X3.44: Area 345, 1-70 Restriping over UPRR Arsenal Lead, PUC Permit Submittal	X3.44.30	Information	Prior to RFC Documents	Railroad Package X3.44: Area 345, 1-70 Restriping over UPRR Arsenal Lead, PUC Permit Submittal.	X3.44.93
Area 345	Railroads (Schedule 10, Section 10)	Railroad Product X3.90: Area 345, Railroad As-Built Plans and Documents	X3.90.30	Acceptance	Prior to Final Acceptance	Railroad Package X3.90: Area 345, Railroad As-Built Plans and Documents	X3.90.93
Corridor Wide	Railroads (Schedule 10, Section 10)	Railroad Product XC.10: Corridor Wide, Regional Transportation District Railroad Permits, Draft Application Submittal	XC.10.10	Approval		Railroad Package XC.10: Corridor Wide, Regional Transportation District Railroad Permits, Draft Application. Submit concurrent with Corridor Wide, Roadway Package RC.10.91, 30% Design Submittal	XC.10.91
Corridor Wide	Railroads (Schedule 10, Section 10)	Railroad Product XC.10: Corridor Wide, Regional Transportation District Railroad Permits, Final Application Submittal	XC.10.20	Approval	Prior to RFC Documents	Railroad Package XC.10: Corridor Wide, Regional Transportation District Railroad Permits, Final Application. Submit concurrent with Area 1, Roadway Package R1.10.92, 100% Design Submittal	XC.10.92
Area 1	Signing, Pavement Marking, Signalization and Lighting (Schedule 10. Section 11) Signing, Pavement	Traffic Product T1.10: Area 1, Existing Signing and Striping Inventory	T1.10.30	Information	Prior to issuance of NTP 2	Traffic Package T1.10: Area 1, Existing Signing and Striping Inventory.	T1.10.93
Area 1	Marking, Signalization and Lighting (Schedule 10. Section 11) Signing, Pavement	Traffic Product T1.11: Area 1, Existing Lighting Inventory, Draft Submittal	T1.11.20	Acceptance		Traffic Package T1.11: Area 1, Existing Lighting Inventory, Draft Submittal	T1.11.92
Area 1	Marking, Signalization and Lighting (Schedule 10. Section 11)	Traffic Product T1.11: Area 1, Existing Lighting Inventory, Final Submittal	T1.11.30	Acceptance	Prior to issuance of NTP 2	Traffic Package T1.11: Area 1, Existing Lighting Inventory, Final Submittal	T1.11.93
Area 1	Signing, Pavement Marking, Signalization and Lighting (Schedule 10, Section 11)	Traffic Product T1.20: Area 1, Class III, Overhead Signs, Sign Structure Cross Sections, and Tolled Express Lane Regulatory and Guide Signs, 100% Design Submittal	T1.20.20	Acceptance	As part of the final (100% level) plan package	Traffic Package T1.20: Area 1, Class III, Overhead Signs, Sign Structure Cross Sections, and Tolled Express Lane Regulatory and Guide Signs, 100% Design Submittal, including T1.25.20, T1.29.20, T1.31.20, T1.33.20, T1.39.20, T1.41.20	T1.20.92
Area 1	Signing, Pavement Marking, Signalization and Lighting (Schedule 10, Section 11)	Traffic Product T1.20: Area 1, Class III, Overhead Signs, Sign Structure Cross Sections, and Tolled Express Lane Regulatory and Guide Signs, RFC Submittal	T1.20.30	Acceptance	Prior to RFC documents	Traffic Pcakage 11.20: Area 1, Class III, Overhead Signs, Sign Structure Cross Sections, and Tolled Express Lane Regulatory and Guide Signs, RFC Submittal, including T1.25.30, T1.29.30, T1.31.30, T1.33.30, T1.39.30, T1.40.30,	T1.20.93
Area 1	Signing, Pavement Marking, Signalization and Lighting (Schedule 10. Section 11)	Traffic Product T1.21: Area 1, Layouts for All Special and Guide Signs, Draft Submittal	T1.21.20	Acceptance		Traffic Package T1.21: Area 1, Layouts for All Special and Guide Signs, Draft Submittal	T1.21.92
Area 1	10. Section 11) Signing, Pavement Marking, Signalization and Lighting (Schedule 10. Section 11)	Traffic Product T1.21: Area 1, Layouts for All Special and Guide Signs, Final Submittal	T1.21.30	Acceptance	Prior to RFC Documents	Traffic Package T1.21: Area 1, Layouts for All Special and Guide Signs, Final Submittal	T1.21.93
Area 1	Signing, Pavement Marking, Signalization and Lighting (Schedule 10. Section 11) Signing, Pavement	Traffic Product T1.22: Area 1, LOGOS Signing Location, Draft Submittal	T1.22.20	Approval		Traffic Package T1.22: Area 1, LOGOS Signing Location, Draft Submittal	T1.22.92
Area 1	Signing, Pavement Marking, Signalization and Lighting (Schedule 10. Section 11)	Traffic Product T1.22: Area 1, LOGOS Signing Location, Final Submittal	T1.22.30	Approval	Prior to RFC Documents	Traffic Package T1.22: Area 1, LOGOS Signing Location, Final Submittal	T1.22.93

		· ·		juirements Trac	3,		
Area 1	Signing, Pavement Marking, Signalization and Lighting (Schedule 10. Section 11)	Traffic Product T1.25: Area 1, Pavement Marking Plans, 100% Design Submittal	T1.25.20	Acceptance		Submit with Traffic Package T1.20.92	
Area 1	10. Section 11) Signing, Pavement Marking, Signalization and Lighting (Schedule 10. Section 11)	Traffic Product T1.25: Area 1, Pavement Marking Plans, RFC Submittal	T1.25.30	Acceptance		Submit with Traffic Package T1.20.93	
Area 1	10. Section 11) Signing, Pavement Marking, Signalization and Lighting (Schedule 10. Section 11)	Traffic Product T1.28: Area 1, Temporary Traffic Signalization Plans, 100% Design Submittal	T1.28.20	Acceptance		Submit with MOT Package M1.11: Area 1, Phase 1 Maintenance of Traffic Plan, 100% Design Submittal	
Area 1	10. Section 11) Signing, Pavement Marking, Signalization and Lighting (Schedule 10. Section 11)	Traffic Product T1.28: Area 1, Temporary Traffic Signalization Plans; RFC Submittal	T1.28.30	Acceptance		Submit with MOT Package M1.11: Area 1, Phase 1, Maintenance of Traffic Plan, RFC Submittal	
Area 1	10. Section 11) Signing, Pavement Marking, Signalization and Lighting (Schedule 10. Section 11)	Traffic Product T1.29: Area 1, Permanent Traffic Signalization Plans, 100% Design Submittal	T1.29.20	Acceptance		Submit with Traffic Package T1.20.92	
Area 1	Signing, Pavement Marking, Signalization and Lighting (Schedule 10. Section 11)	Traffic Product T1.29: Area 1, Permanent Traffic Signalization Plans; RFC Submittal	T1.29.30	Acceptance	Prior to RFC documents	Submit with Traffic Package T1.20.93	
Area 1	Signing, Pavement Marking, Signalization and Lighting (Schedule	Traffic Product T1.30: Area 1, Temporary Ramp Meter Plans; 100% Design Submittal	T1.30.20	Acceptance		Submit with MOT Package M1.11: Area 1, Phase 1 Maintenance of Traffic Plan, 100% Design Submittal	
Area 1	10. Section 11) Signing, Pavement Marking, Signalization and Lighting (Schedule 10. Section 11)	Traffic Product T1.30: Area 1, Temporary Ramp Meter Plans; RFC Submittal	T1.30.30	Acceptance		Submit with MOT Package M1.11: Area 1, Phase 1, Maintenance of Traffic Plan, RFC Submittal	
Area 1	10. Section 11) Signing, Pavement Marking, Signalization and Lighting (Schedule 10. Section 11)	Traffic Product T1.31: Area 1, Permanent Ramp Meter Plans; 100% Design Submittal	T1.31.20	Acceptance	As part of the final (100% level) plan package	Submit with Traffic Package T1.20.92	
Area 1	Signing, Pavement Marking, Signalization and Lighting (Schedule 10. Section 11)	Traffic Product T1.31: Area 1, Permanent Ramp Meter Plans; RFC Submittal	T1.31.30	Acceptance	Prior to RFC documents	Submit with Traffic Package T1.20.93	
Area 1	Signing, Pavement Marking, Signalization and Lighting (Schedule	Traffic Product T1.32: Area 1, Temporary Lighting Plans, 100% Design Submittal	T1.32.20	Acceptance		Submit with MOT Package M1.11: Area 1, Phase 1 Maintenance of Traffic Plan, 100% Design Submittal	
Area 1	10. Section 11) Signing, Pavement Marking, Signalization and Lighting (Schedule 10. Section 11) Signing, Pavement	Traffic Product T1.32: Area 1, Temporary Lighting Plans, RFC Submittal	T1.32.30	Acceptance		Submit with MOT Package M1.11: Area 1, Phase 1, Maintenance of Traffic Plan, RFC Submittal	
Area 1	Signing, Pavement Marking, Signalization and Lighting (Schedule 10. Section 11) Signing, Pavement	Traffic Product T1.33: Area 1, Permanent Lighting Plans, 100% Design Submittal	T1.33.20	Acceptance	Prior to RFC documents	Submit with Traffic Package T1.20.92	
Area 1	Marking, Signalization and Lighting (Schedule	Traffic Product T1.33: Area 1, Permanent Lighting Plans, RFC Submittal	T1.33.30	Acceptance	Prior to RFC documents	Submit with Traffic Package T1.20.93	
Area 1	10. Section 11) Signing, Pavement Marking, Signalization and Lighting (Schedule 10. Section 11)	Traffic Product T1.35: Area 1, Temporary Traffic Signal and Ramp Metering Timing Plans, with the associated electronic and software files, Draft Submittal	T1.35.20	Acceptance		Submit with MOT Package M1.11: Area 1, Phase 1 Maintenance of Traffic Plan, 100% Design Submittal	
Area 1	10. Section 11) Signing, Pavement Marking, Signalization and Lighting (Schedule 10. Section 11)	Traffic Product T1.35: Area 1, Temporary Traffic Signal and Ramp Metering Timing Plans, with the associated electronic and software files, Final Submittal	T1.35.30	Acceptance		Submit with MOT Package M1.11: Area 1, Phase 1, Maintenance of Traffic Plan, RFC Submittal	
Area 1	Signing, Pavement Marking, Signalization and Lighting (Schedule	Traffic Product T1.39: Area 1, Permanent Ramp Metering Timing Plans, with the associated electronic and software files, Draft Submittal	T1.39.20	Acceptance		Submit with Traffic Package T1.20.92	
Area 1	10. Section 11) Signing, Pavement Marking, Signalization and Lighting (Schedule 10. Section 11) Signing, Pavement	Traffic Product T1.39: Area 1, Permanent Ramp Metering Timing Plans, with the associated electronic and software files, Final Submittal	T1.39.30	Acceptance	Prior to RFC documents	Submit with Traffic Package T1.20.93	
Area 1	Signing, Pavement Marking, Signalization and Lighting (Schedule 10. Section 11)	Traffic Product T1.40: Area 1, Permanent Traffic Signal Timing Plans, with the associated electronic and software files, Draft Submittal	T1.40.20	Acceptance		Submit with Traffic Package T1.20.92	

		DIVIZ (Deliv	crabic ricq	Juirements Trac	2.507		
Area 1		Traffic Product T1.40: Area 1, Permanent Traffic Signal Timing Plans, with the associated electronic and software files, Final Submittal	T1.40.30	Acceptance	Prior to RFC documents	Submit with Traffic Package T1.20.93	
Area 1	10. Section 11) Signing, Pavement Marking, Signalization and Lighting (Schedule 10. Section 11)	Traffic Product T1.41: Area 1, Lighting Design, Photometric, Lighting Materials and Electrical Design Calculations for Permanent Lighting, Draft Submittal	T1.41.20	Acceptance		Submit with Traffic Package T1.20.92	
Area 1	Signing, Pavement Marking, Signalization and Lighting (Schedule	Traffic Product T1.41: Area 1, Lighting Design, Photometric, Lighting Materials and Electrical Design Calculations for Permanent Lighting, Final Submittal	T1.41.30	Acceptance	Prior to RFC documents	Submit with Traffic Package T1.20.93	
Area 1	10. Section 11) Signing, Pavement Marking, Signalization and Lighting (Schedule 10. Section 11)	Traffic Product T1.50: Area 1, Documentation and Information required for IAR approval, Draft Submittal	T1.50.20	Approval		Traffic Package T1.50: Area 1, Documentation Required for IAR Approval, Draft Submittal	T1.50.92
Area 1	10. Section 11) Signing, Pavement Marking, Signalization and Lighting (Schedule 10. Section 11)	Traffic Product T1.50: Area 1, Documentation and Information required for IAR approval, Final Submittal - NOT NEEDED IN AREA 1	T1.50.30	Approval	Prior to RFC Documents	Traffic Package T1.50: Area 1, Documentation Required for IAR Approval, Final Submittal	T1.50.93
Area 1	Signing, Pavement Marking, Signalization and Lighting (Schedule 10. Section 11)	Traffic Product T1.90: Area 1, Signing, Pavement Marking, Signalization and Lighting As-Built Plans and Documents	T1.90.30	Acceptance	Prior to Final Acceptance	Traffic Package T1.90: Area 1, Signing, Pavement Marking, Signalization and Lighting As-Built Plans and Documents	T1.90.93
Area 2	Signing, Pavement Marking, Signalization, Lighting (Schedule 10, Section	Traffic Product T2.10: Area 2, Existing Signing and Striping Inventory	T2.10.30	Information	Prior to issuance of NTP 2	Traffic Package T2.10: Area 2, Existing Signing and Striping Inventory.	T2.10.93
Area 2	Signing, Pavement Marking, Signalization, Lighting (Schedule 10, Section 11)	Traffic Product T2.11: Area 2, Existing Lighting Inventory, Draft Submittal	T2.11.20	Acceptance		Traffic Package T2.11: Area 2, Existing Lighting Inventory, Draft Submittal	T2.11.92
Area 2	Signing, Pavement Marking, Signalization, Lighting (Schedule 10, Section 11)	Traffic Product T2.11: Area 2, Existing Lighting Inventory, Final Submittal	T2.11.30	Acceptance	Prior to issuance of NTP 2	Traffic Package T2.11: Area 2, Existing Lighting Inventory, Final Submittal	T2.11.93
Area 2		Traffic Product T2.20: Area 2, Class III, Overhead Signs, Sign Structure Cross Sections, and Tolled Express Lane Regulatory and Guide Signs, 100% Design Submittal	T2.20.20	Acceptance	As part of the final (100% level) plan package	Traffic Package T2.20: Area 2, Class III, Overhead Signs, Sign Structure Cross Sections, and Tolled Express Lane Regulatory and Guide Signs, 100% Design Submittal, including T2.25.20, T2.29.20, T2.31.20, T2.33.20, T2.39.20, T2.40.20, T2.41.20	T2.20.92
Area 2	(Schedule 10, Section 11)	Traffic Product T2.20: Area 2, Class III, Overhead Signs, Sign Structure Cross Sections, and Tolled Express Lane Regulatory and Guide Signs, RFC Submittal	T2.20.30	Acceptance	Prior to RFC documents	Traffic Pcakage 12.2U: Area 2, Class III, Overhead Signs, Sign Structure Cross Sections, and Tolled Express Lane Regulatory and Guide Signs, RFC Submittal, including T2.25.30, T2.29.30, T2.31.30, T2.33.30, T2.39.30, T2.40.30,	T2.20.93
Area 2	Signing, Pavement Marking, Signalization, Lighting (Schedule 10, Section 11)	Traffic Product T2.21: Area 2, Layouts for All Special and Guide Signs, Draft Submittal	T2.21.20	Acceptance		Traffic Package T2.21: Area 2, Layouts for All Special and Guide Signs, Draft Submittal	T2.21.92
Area 2	Signing, Pavement Marking, Signalization, Lighting (Schedule 10, Section 11)	Traffic Product T2.21: Area 2, Layouts for All Special and Guide Signs, Final Submittal	T2.21.30	Acceptance	Prior to RFC Documents	Traffic Package T2.21: Area 2, Layouts for All Special and Guide Signs, Final Submittal	T2.21.93
Area 2	Signing, Pavement Marking, Signalization, Lighting (Schedule 10, Section	Traffic Product T2.22: Area 2, LOGOS Signing Location, Draft Submittal	T2.22.20	Approval		Traffic Package T2.22: Area 2, LOGOS Signing Location, Draft Submittal	T2.22.92
Area 2	Signing, Pavement Marking, Signalization, Lighting (Schedule 10, Section 11)	Traffic Product T2.22: Area 2, LOGOS Signing Location, Final Submittal	T2.22.30	Approval	Prior to RFC Documents	Traffic Package T2.22: Area 2, LOGOS Signing Location, Final Submittal	T2.22.93
Area 2	Signing, Pavement Marking, Signalization, Lighting (Schedule 10, Section 11)	Traffic Product T2.25: Area 2, Pavement Marking Plans, 100% Design Submittal	T2.25.20	Acceptance		Submit with Traffic Package T2.20.92	
Area 2	Signing, Pavement Marking, Signalization, Lighting (Schedule 10, Section	Traffic Product T2.25: Area 2, Pavement Marking Plans, RFC Submittal	T2.25.30	Acceptance		Submit with Traffic Package T2.20.93	
Area 2	Signing, Pavement Marking, Signalization, Lighting (Schedule 10, Section 11)	Traffic Product T2.28: Area 2, Temporary Traffic Signalization Plans, 100% Design Submittal	T2.28.20	Acceptance		Submit with MOT Package M2.11: Area 2, Phase 1, Maintenance of Traffic Plan, 100% Design Submittal	

		DRTL (Deliv			<i>o</i> ,		
Area 2	Signing, Pavement Marking, Signalization, Lighting (Schedule 10, Section 11)	Traffic Product T2.28: Area 2, Temporary Traffic Signalization Plans; RFC Submittal	T2.28.30	Acceptance		Submit with MOT Package M2.11: Area 2, Phase 1, Maintenance of Traffic Plan, RFC Submittal	
Area 2	Signing, Pavement Marking, Signalization, Lighting (Schedule 10, Section	Traffic Product T2.29: Area 2, Permanent Traffic Signalization Plans, 100% Design Submittal	T2.29.20	Acceptance		Submit with Traffic Package T2.20.92	
Area 2	Signing, Pavement Marking, Signalization, Lighting (Schedule 10, Section	Traffic Product T2.29: Area 2, Permanent Traffic Signalization Plans; RFC Submittal	T2.29.30	Acceptance	Prior to RFC documents	Submit with Traffic Package T2.20.93	
Area 2	Signing, Pavement Marking, Signalization, Lighting (Schedule 10, Section	Traffic Product T2.30: Area 2, Temporary Ramp Meter Plans; 100% Design Submittal	T2.30.20	Acceptance		Submit with MOT Package M2.11: Area 2, Phase 1, Maintenance of Traffic Plan, 100% Design Submittal	
Area 2	Signing, Pavement Marking, Signalization, Lighting (Schedule 10, Section	Traffic Product T2.30: Area 2, Temporary Ramp Meter Plans; RFC Submittal	T2.30.30	Acceptance		Submit with MOT Package M2.11: Area 2, Phase 1, Maintenance of Traffic Plan, RFC Submittal	
Area 2	Signing, Pavement Marking, Signalization, Lighting (Schedule 10, Section	Traffic Product T2.31: Area 2, Permanent Ramp Meter Plans; 100% Design Submittal	T2.31.20	Acceptance	As part of the final (100% level) plan package	Submit with Traffic Package T2.20.92	
Area 2	Signing, Pavement Marking, Signalization, Lighting (Schedule 10, Section 11)	Traffic Product T2.31: Area 2, Permanent Ramp Meter Plans; RFC Submittal	T2.31.30	Acceptance	Prior to RFC documents	Submit with Traffic Package T2.20.93	
Area 2	Signing, Pavement Marking, Signalization, Lighting (Schedule 10, Section 11)	Traffic Product T2.32: Area 2, Temporary Lighting Plans, 100% Design Submittal	T2.32.20	Acceptance		Submit with MOT Package M2.11: Area 2, Phase 1, Maintenance of Traffic Plan, 100% Design Submittal	
Area 2	Signing, Pavement Marking, Signalization, Lighting (Schedule 10, Section	Traffic Product T2.32: Area 2, Temporary Lighting Plans, RFC Submittal	T2.32.30	Acceptance		Submit with MOT Package M2.11: Area 2, Phase 1, Maintenance of Traffic Plan, RFC Submittal	
Area 2	Signing, Pavement Marking, Signalization, Lighting (Schedule 10, Section	Traffic Product T2.33: Area 2, Permanent Lighting Plans, 100% Design Submittal	T2.33.20	Acceptance	Prior to RFC documents	Submit with Traffic Package T2.20.92	
Area 2	Signing, Pavement Marking, Signalization, Lighting (Schedule 10, Section	Traffic Product T2.33: Area 2, Permanent Lighting Plans, RFC Submittal	T2.33.30	Acceptance	Prior to RFC documents	Submit with Traffic Package T2.20.93	
Area 2		Traffic Product T2.35: Area 2, Temporary Traffic Signal and Ramp Metering Timing Plans, with the associated electronic and software files, Draft Submittal	T2.35.20	Acceptance		Submit with MOT Package M2.11: Area 2, Phase 1, Maintenance of Traffic Plan, 100% Design Submittal	
Area 2	Signing, Pavement Marking, Signalization, Lighting	Traffic Product T2.35: Area 2, Temporary Traffic Signal and Ramp Metering Timing Plans, with the associated electronic and software files, Final Submittal	T2.35.30	Acceptance		Submit with MOT Package M2.11: Area 2, Phase 1, Maintenance of Traffic Plan, RFC Submittal	
Area 2		Traffic Product T2.39: Area 2, Permanent Ramp Metering Timing Plans, with the associated electronic and software files, Draft Submittal	T2.39.20	Acceptance		Submit with Traffic Package T2.20.92	
Area 2	Signing, Pavement Marking, Signalization, Lighting (Schedule 10, Section	Traffic Product T2.39: Area 2, Permanent Ramp Metering Timing Plans, with the associated electronic and software files, Final Submittal	T2.39.30	Acceptance	Prior to RFC documents	Submit with Traffic Package T2.20.93	
Area 2	Signing, Pavement Marking,	Traffic Product T2.40: Area 2, Permanent Traffic Signal Timing Plans, with the associated electronic and software files, Draft Submittal	T2.40.20	Acceptance		Submit with Traffic Package T2.20.92	
Area 2	Signing, Pavement Marking,	Traffic Product T2.40: Area 2, Permanent Traffic Signal Timing Plans, with the associated electronic and software files, Final Submittal	T2.40.30	Acceptance	Prior to RFC documents	Submit with Traffic Package T2.20.93	
Area 2	(Schedule 10, Section	Traffic Product T2.41: Area 2, Lighting Design, Photometric, Lighting Materials and Electrical Design Calculations for Permanent Lighting, Draft Submittal	T2.41.20	Acceptance		Submit with Traffic Package T2.20.92	
Area 2		Traffic Product T2.41: Area 2, Lighting Design, Photometric, Lighting Materials and Electrical Design Calculations for Permanent Lighting, Final Submittal	T2.41.30	Acceptance	Prior to RFC documents	Submit with Traffic Package T2.20.93	

	Signing, Pavement Marking, Signalization, Lighting (Schedule 10, Section 11)	Traffic Product T2.50: Area 2, Documentation and Information required for IAR approval, Draft Submittal	T2.50.20	Approval		Traffic Package T2.50: Area 2, Documentation Required for IAR Approval, Draft Submittal	T2.50.92
Area 2	Signing, Pavement Marking,	Traffic Product T2.50: Area 2, Documentation and Information required for IAR approval, Final Submittal - NOT NEEDED IN AREA 2	T2.50.30	Approval	Prior to RFC Documents	Traffic Package T2.50: Area 2, Documentation Required for IAR Approval, Final Submittal	T2.50.93
	Signing, Pavement Marking, Signalization, Lighting (Schedule 10, Section 11)	Traffic Product T2.90: Area 2, Signing, Pavement Marking, Signalization and Lighting As-Built Plans and Documents	T2.90.30	Acceptance	Prior to Final Acceptance	Traffic Package T2.90: Area 2, Signing, Pavement Marking, Signalization and Lighting As-Built Plans and Documents	T2.90.93
Area 345	Signing, Pavement Marking, Signalization, Lighting (Schedule 10, Section 11)	Traffic Product T3.10: Area 345, Existing Signing and Striping Inventory	T3.10.30	Information	Prior to issuance of NTP 2	Traffic Package T3.10: Area 345, Existing Signing and Striping Inventory.	T3.10.93
	Signing, Pavement Marking, Signalization, Lighting (Schedule 10, Section	Traffic Product T3.11: Area 345, Existing Lighting Inventory, Draft Submittal	T3.11.20	Acceptance		Traffic Package T3.11: Area 345, Existing Lighting Inventory, Draft Submittal	T3.11.92
	Signing, Pavement Marking, Signalization, Lighting (Schedule 10, Section	Traffic Product T3.11: Area 345, Existing Lighting Inventory, Final Submittal	T3.11.30	Acceptance	Prior to issuance of NTP 2	Traffic Package T3.11: Area 345, Existing Lighting Inventory, Final Submittal	T3.11.93
	Signing, Pavement Marking, Signalization, Lighting	Traffic Product T3.20: Area 345, Class III, Overhead Signs, Sign Structure Cross Sections, and Tolled Express Lane Regulatory and Guide Signs, 100% Design Submittal	T3.20.20	Acceptance	As part of the final (100% level) plan package	Traffic Package T3.20: Area 345, Class III, Overhead Signs, Sign Structure Cross Sections, and Tolled Express Lane Regulatory and Guide Signs, 100% Design Submittal, including T3.25.20, T3.29.20, T3.31.20, T3.33.20, T3.39.20, T3.40.20, T3.41.20	T3.20.92
	Signing, Pavement Marking, Signalization, Lighting (Schedule 10, Section 11)	Traffic Product T3.20: Area 345, Class III, Overhead Signs, Sign Structure Cross Sections, and Tolled Express Lane Regulatory and Guide Signs, RFC Submittal	T3.20.30	Acceptance	Prior to RFC documents	Traffic Pcakage T3.20: Area 345, Class III, Overhead Signs, Sign Structure Cross Sections, and Tolled Express Lane Regulatory and Guide Signs, RFC Submittal, including T3.25.30, T3.29.30, T3.31.30, T3.33.30, T3.39.30, T3.40.30, T3.41.30	T3.20.93
	Signing, Pavement Marking, Signalization, Lighting (Schedule 10, Section	Traffic Product T3.21: Area 345, Layouts for All Special and Guide Signs, Draft Submittal	T3.21.20	Acceptance		Traffic Package T3.21: Area 345, Layouts for All Special and Guide Signs, Draft Submittal	T3.21.92
	Signing, Pavement Marking, Signalization, Lighting (Schedule 10, Section	Traffic Product T3.21: Area 345, Layouts for All Special and Guide Signs, Final Submittal	T3.21.30	Acceptance	Prior to RFC Documents	Traffic Package T3.21: Area 345, Layouts for All Special and Guide Signs, Final Submittal	T3.21.93
Area 345	Signing, Pavement Marking, Signalization, Lighting (Schedule 10, Section 11)	Traffic Product T3.22: Area 345, LOGOS Signing Location, Draft Submittal	T3.22.20	Approval		Traffic Package T3.22: Area 345, LOGOS Signing Location, Draft Submittal	T3.22.92
	Signing, Pavement Marking, Signalization, Lighting (Schedule 10, Section	Traffic Product T3.22: Area 345, LOGOS Signing Location, Final Submittal	T3.22.30	Approval	Prior to RFC Documents	Traffic Package T3.22: Area 345, LOGOS Signing Location, Final Submittal	T3.22.93
	Signing, Pavement Marking, Signalization, Lighting (Schedule 10, Section	Traffic Product T3.25: Area 345, Pavement Marking Plans, 100% Design Submittal	T3.25.20	Acceptance		Submit with Traffic Package T3.20.92	
	Signing, Pavement Marking, Signalization, Lighting (Schedule 10, Section	Traffic Product T3.25: Area 345, Pavement Marking Plans, RFC Submittal	T3.25.30	Acceptance		Submit with Traffic Package T3.20.93	
	Signing, Pavement Marking, Signalization, Lighting (Schedule 10, Section	Traffic Product T3.28: Area 345, Temporary Traffic Signalization Plans, 100% Design Submittal	T3.28.20	Acceptance		Submit with MOT Package M3.11: Area 345, Phase 1, MOT Plan, 100% Design Submittal	
	Marking, Signalization, Lighting (Schedule 10, Section	Traffic Product T3.28: Area 345, Temporary Traffic Signalization Plans; RFC Submittal	T3.28.30	Acceptance		Submit with MOT Package M3.11: Area 345, Phase 1, MOT Plan, RFC Design Submittal	
	Signing, Pavement Marking, Signalization, Lighting (Schedule 10, Section	Traffic Product T3.29: Area 345, Permanent Traffic Signalization Plans, 100% Design Submittal	T3.29.20	Acceptance		Submit with Traffic Package T3.20.92	

	DRTL (Deliverable Requirements Tracking List)							
Area 345	Signing, Pavement Marking, Signalization, Lighting (Schedule 10, Section 11)	Traffic Product T3.29: Area 345, Permanent Traffic Signalization Plans; RFC Submittal	T3.29.30	Acceptance	Prior to RFC documents	Submit with Traffic Package T3.20.93		
Area 345	Signing, Pavement Marking, Signalization, Lighting (Schedule 10, Section	Traffic Product T3.30: Area 345, Temporary Ramp Meter Plans; 100% Design Submittal	T3.30.20	Acceptance		Submit with MOT Package M3.11: Area 345, Phase 1, MOT Plan, 100% Design Submittal		
	Signing, Pavement Marking, Signalization, Lighting (Schedule 10, Section 11)	Traffic Product T3.30: Area 345, Temporary Ramp Meter Plans; RFC Submittal	T3.30.30	Acceptance		Submit with MOT Package M3.11: Area 345, Phase 1, MOT Plan, RFC Design Submittal		
	Signing, Pavement Marking, Signalization, Lighting (Schedule 10, Section 11)	Traffic Product T3.31: Area 345, Permanent Ramp Meter Plans; 100% Design Submittal	T3.31.20	Acceptance	As part of the final (100% level) plan package	Submit with Traffic Package T3.20.92		
	Signing, Pavement Marking, Signalization, Lighting (Schedule 10, Section	Traffic Product T3.31: Area 345, Permanent Ramp Meter Plans; RFC Submittal	T3.31.30	Acceptance	Prior to RFC documents	Submit with Traffic Package T3.20.93		
	Signing, Pavement Marking, Signalization, Lighting (Schedule 10, Section 11)	Traffic Product T3.32: Area 345, Temporary Lighting Plans, 100% Design Submittal	T3.32.20	Acceptance		Submit with MOT Package M3.11: Area 345, Phase 1, MOT Plan, 100% Design Submittal		
Area 345	Signing, Pavement Marking, Signalization, Lighting (Schedule 10, Section	Traffic Product T3.32: Area 345, Temporary Lighting Plans, RFC Submittal	T3.32.30	Acceptance		Submit with MOT Package M3.11: Area 345, Phase 1, MOT Plan, RFC Design Submittal		
Area 345	Signing, Pavement Marking, Signalization, Lighting (Schedule 10, Section 11)	Traffic Product T3.33: Area 345, Permanent Lighting Plans, 100% Design Submittal	T3.33.20	Acceptance	Prior to RFC documents	Submit with Traffic Package T3.20.92		
Area 345	Signing, Pavement Marking, Signalization, Lighting (Schedule 10, Section 11)	Traffic Product T3.33: Area 345, Permanent Lighting Plans, RFC Submittal	T3.33.30	Acceptance	Prior to RFC documents	Submit with Traffic Package T3.20.93		
	(Schedule 10, Section 11)	Traffic Product T3.35: Area 345, Temporary Traffic Signal and Ramp Metering Timing Plans, with the associated electronic and software files, Draft Submittal	T3.35.20	Acceptance		Submit with MOT Package M3.11: Area 345, Phase 1, MOT Plan, 100% Design Submittal		
Area 345	, , ,	Traffic Product T3.35: Area 345, Temporary Traffic Signal and Ramp Metering Timing Plans, with the associated electronic and software files, Final Submittal	T3.35.30	Acceptance		Submit with MOT Package M3.11: Area 345, Phase 1, MOT Plan, RFC Design Submittal		
	Signalization, Lighting	Traffic Product T3.39: Area 345, Permanent Ramp Metering Timing Plans, with the associated electronic and software files, Draft Submittal	T3.39.20	Acceptance		Submit with Traffic Package T3.20.92		
Area 345	Signing, Pavement Marking, Signalization, Lighting (Schedule 10, Section 11)	Traffic Product T3.39: Area 345, Permanent Ramp Metering Timing Plans, with the associated electronic and software files, Final Submittal	T3.39.30	Acceptance	Prior to RFC documents	Submit with Traffic Package T3.20.93		
	(Schedule 10, Section	Traffic Product T3.40: Area 345, Permanent Traffic Signal Timing Plans, with the associated electronic and software files, Draft Submittal	T3.40.20	Acceptance		Submit with Traffic Package T3.20.92		
Area 345	Signing, Pavement Marking, Signalization, Lighting (Schedule 10, Section 11)	Traffic Product T3.40: Area 345, Permanent Traffic Signal Timing Plans, with the associated electronic and software files, Final Submittal	T3.40.30	Acceptance	Prior to RFC documents	Submit with Traffic Package T3.20.93		
	Signing, Pavement Marking, Signalization, Lighting (Schedule 10, Section 11)	Traffic Product T3.41: Area 345, Lighting Design, Photometric, Lighting Materials and Electrical Design Calculations for Permanent Lighting, Draft Submittal	T3.41.20	Acceptance		Submit with Traffic Package T3.20.92		
Area 345	(Schedule 10, Section	Traffic Product T3.41: Area 345, Lighting Design, Photometric, Lighting Materials and Electrical Design Calculations for Permanent Lighting, Final Submittal	T3.41.30	Acceptance	Prior to RFC documents	Submit with Traffic Package T3.20.93		
	Signing, Pavement Marking, Signalization, Lighting (Schedule 10, Section 11)	Traffic Product T3.50: Area 345, Documentation and Information required for IAR approval, Draft Submittal	T3.50.20	Approval		Traffic Package T3.50: Area 345, Documentation Required for IAR Approval, Draft Submittal	T3.50.92	
	Signing, Pavement Marking, Signalization, Lighting	Traffic Product T3.50: Area 345, Documentation and Information required for IAR approval, Final Submittal - NOT NEEDED IN AREA 345	T3.50.30	Approval	Prior to RFC Documents	Traffic Package T3.50: Area 345, Documentation Required for IAR Approval, Final Submittal	T3.50.93	

		DIVIE (Deliv			J ,		
Area 345	(Schedule 10, Section	Traffic Product T3.90: Area 345, Signing, Pavement Marking, Signalization and Lighting As-Built Plans and Documents	T3.90.30	Acceptance	Prior to Final Acceptance	Traffic Package T3.90: Area 345, Signing, Pavement Marking, Signalization and Lighting As-Built Plans and Documents	T3.90.93
Corridor Wide	Signing, Pavement Marking, Signalization and Lighting (Schedule 10, Section 11)	Traffic Product TC.20: Corridor Wide, Class III, Overhead Signs, Sign Structure Cross Sections, and Tolled Express Lane Regulatory and Guide Signs Plan, 30% Design Submittal	TC.20.10	Acceptance	As part of the preliminary (30% level) plan package	Traffic Package TC.20: Corridor Wide, Class III, Overhead Signs, Sign Structure Cross Sections, and Tolled Express Lane Regulatory and Guide Signs Plan, 30% Design Submittal, including TC.28.10, TC.29.10, TC.30.10, TC.31.10, TC.32.10, TC.33.10	TC.20.91
Corridor Wide	Signing, Pavement Marking, Signalization and Lighting (Schedule 10. Section 11)	Traffic Product TC.28: Corridor Wide, Temporary Traffic Signalization Plans, 30% Design Submittal	TC.28.10	Acceptance	Prior to RFC Documents	Submit with Traffic Package TC.20.91	TC.28.91
Corridor Wide	10. Section 11) Signing, Pavement Marking, Signalization and Lighting (Schedule 10. Section 11) Signing, Pavement	Traffic Product TC.29: Corridor Wide, Permanent Traffic Signalization Plans, 30% Design Submittal	TC.29.10	Acceptance	Prior to RFC Documents	Submit with Traffic Package TC.20.91	TC.29.91
Corridor Wide	Marking, Pavement Marking, Signalization and Lighting (Schedule 10. Section 11) Signing, Pavement	Traffic Product TC.30: Corridor Wide, Temporary Ramp Meter Plans, 30% Design Submittal	TC.30.10	Acceptance	As part of the preliminary (30% level) plan package	Submit with Traffic Package TC.20.91	TC.30.91
Corridor Wide	Marking, Pavement Marking, Signalization and Lighting (Schedule 10. Section 11) Signing, Pavement	Traffic Product TC.31: Corridor Wide, Permanent Ramp Meter Plans, 30% Design Submittal	TC.31.10	Acceptance	As part of the preliminary (30% level) plan package	Submit with Traffic Package TC.20.91	TC.31.91
Corridor Wide	Marking, Signalization and Lighting (Schedule 10. Section 11)	Traffic Product TC.32: Corridor Wide, Temporary Lighting Plans, 30% Design Submittal	TC.32.10	Acceptance	As part of the preliminary (30% level) plan package	Submit with Traffic Package TC.20.91	TC.32.91
Corridor Wide	Signing, Pavement Marking, Signalization and Lighting (Schedule 10. Section 11)	Traffic Product TC.33: Corridor Wide, Permanent Lighting Plans, 30% Design Submittal	TC.33.10	Acceptance	As part of the preliminary (30% level) plan package	Submit with Traffic Package TC.20.91	TC.33.91
Cover Tunnel Area	·	Cover MEP Product FT.10: Cover Tunnel Area, Cover Design Baseline Report. Draft Submittal	FT.10.20	Acceptance		Cover MEP Package FT.10: Cover Tunnel Area, Cover Design Baseline Report, Draft Submittal, including FT.11.20, FT.12.20	FT.10.92
Cover Tunnel Area	·	Cover MEP Product FT.10: Cover Tunnel Area, Cover Design Baseline Report. Final Submittal	FT.10.30	Acceptance	Prior to RFC Documents	Cover MEP Product FT.10: Tunnel Area, Cover Design Baseline Report, Final Submittal, including FT.11.30, FT.12.30, FT.13.30	FT.10.93
Cover Tunnel Area	Cover MEP (Schedule 10, Section 12)	Cover MEP Product FT.11: Tunnel Area, Fire System Performance Report. Draft Submittal	FT.11.20	Acceptance		Submit with Cover MEP Package FT.10.92: Cover Tunnel Area, Cover Design Baseline Report, Draft Submittal	
Cover Tunnel Area	•	Cover MEP Product FT.11: Cover Tunnel Area, Fire System Performance Report. Final Submittal	FT.11.30	Acceptance	Prior to RFC Documents	Submit with Cover MEP Product FT.10.93: Cover Tunnel Area, Cover Design Baseline Report, Final Submittal	
Cover Tunnel Area	·	Cover MEP Product FT.12: Cover Tunnel Area, Emergency Response Plan. Draft Report	FT.12.20	Acceptance		Submit with Cover MEP Package FT.10.92: Cover Tunnel Area, Cover Design Baseline Report, Draft Submittal	
Cover Tunnel Area	·	Cover MEP Product FT.12: Cover Tunnel Area, Emergency Response Plan. Final Report	FT.12.30	Acceptance	Submitted with the Final Cover Design Baseline Report and update 60 days prior to Cover opening to traffic.	Submit with Cover MEP Product FT.10.93: Cover Tunnel Area, Cover Design Baseline Report, Final Submittal	
Cover Tunnel Area	Cover MEP (Schedule 10, Section 12)	Cover MEP Product FT.13: Cover Tunnel Area, Requirements Traceability Matrix (RTM). Final Submittal	FT.13.30	Information	Submitted with the Final Cover Design Baseline Report	Submit with Cover MEP Product FT.10.93: Cover Tunnel Area, Cover Design Baseline Report, Final Submittal	
Cover Tunnel Area	,	Cover MEP Product FT.20: Cover Tunnel Area, Functional Design Specification (FDS). Draft Submittal	FT.20.20	Acceptance		Submit with Cover MEP Package FT.21.91: Cover Tunnel Area, MEP Design Plans, 30% Design Submittal	
Cover Tunnel Area	·	Cover MEP Product FT.20: Cover Tunnel Area, Functional Design Specification (FDS). Final Submittal	FT.20.30	Acceptance	Prior to RFC Documents	Submit with Cover MEP Package FT.21.92: Cover Tunnel Area, MEP Design Plans, 100% Design Submittal	
Cover Tunnel Area	Cover MEP (Schedule 10, Section 12)	Cover MEP Product FT.21: Cover Tunnel Area, MEP Design Plans including fire and life safety system, lighting, ITS, Signage, cover specific drainage, water and power supplies. 30% Design Submittal	FT.21.10	Acceptance		Cover MEP Package FT21: Cover Tunnel Area, MEP Design Plans, 30% Design Submittal, including FT.20.20	FT.21.91
Cover Tunnel Area	Cover MEP (Schedule 10, Section 12)	Cover MEP Product FT.21: Cover Tunnel Area, MEP Design Plans including fire and life safety system, lighting, ITS, Signage, water and power supplies, 100% Design Submittal	FT.21.20	Acceptance	Prior to RFC Documents	Cover MEP Package FT.21: Cover Tunnel Area, MEP Design Plans, 100% Design Submittal, including FT.20.30	FT.21.92
Cover Tunnel Area	Cover MEP (Schedule 10, Section 12)	Cover MEP Product FT.21: Cover Tunnel Area, MEP Design Plans including fire and life safety system, lighting, ITS, Signage, water and power supplies, RFC Submittal	FT.21.30	Acceptance		Cover Tunnel MEP Package FT.21: Cover Tunnel Area, MEP Design Plans, RFC Submittal	FT.21.93
Cover Tunnel Area	Cover MEP (Schedule 10, Section 12)	Cover MEP Product FT.30: Cover Tunnel Area, Commissioning Test Plan, Draft Submittal	FT.30.20	Acceptance		Cover MEP Package FT.30: Cover Tunnel Area, Commissioning Test Plan, Draft Submittal, including FT.40.20	FT.30.92

Cover Tunnel Area	Cover MEP (Schedule 10, Section 12)	Cover MEP Product FT.30: Cover Tunnel Area, Commissioning Test Plan, Final Submittal	FT.30.30	Acceptance	Prior to undertaking the testing	Cover MEP Package FT.30: Cover Tunnel Area, Commissioning Test Plan, Final Submittal, including FT.40.30	FT.30.93
Cover Tunnel	Cover MEP (Schedule 10, Section 12)	Cover MEP Product FT.31: Cover Tunnel Area, Commissioning of All Systems, Draft Submittal	FT.31.20	Acceptance		Cover MEP Package FT.31: Cover Tunnel Area, Commissioning of All Systems, Draft Submittal	FT.31.92
Area Cover Tunnel Area	Cover MEP (Schedule 10, Section 12)	Cover MEP Product FT.31: Cover Tunnel Area, Commissioning of All Systems, Final Submittal	FT.31.30	Acceptance	Prior to Cover opening to traffic	Draft Submittal Cover MEP Package FT.31: Cover Tunnel Area, Commissioning of All Systems, Final Submittal	FT.31.93
Cover Tunnel Area	Cover MEP (Schedule 10, Section 12)	Cover MEP Product FT.40: Covel Tunnel Area, Full Scale System Test Program, Draft Submittal	FT.40.20	Acceptance		Submit with Cover MEP Package FT.30.92: Cover Tunnel Area, Commissioning Test Plan, Draft Submittal	
Cover Tunnel Area	Cover MEP (Schedule 10, Section 12)	Cover MEP Product FT.40: Cover Tunnel Area, Full Scale System Test Program, Final Submittal	FT.40.30	Acceptance	Prior to undertaking the testing	Submit Cover MEP Package FT.30.93: Cover Tunnel Area, Commissioning Test Plan, Final Submittal	
Cover Tunnel Area	Cover MEP (Schedule 10, Section 12)	Cover MEP Product FT.41: Cover Tunnel Area, Full Scale System Test Report, Draft Submittal	FT.41.20	Acceptance	14 Calendar Days after testing	Cover MEP Package FT.41.92: Cover Tunnel Area, Full Scale System Test Report, Draft Submittal	FT.41.92
Cover Tunnel Area	Cover MEP (Schedule 10, Section 12)	Cover MEP Product FT.41: Cover Tunnel Area, Full Scale System Test Report, Final Submittal	FT.41.30	Acceptance		Cover MEP Package FT.41.93: Cover Tunnel Area, Full Scale System Test Report, Final Submittal	FT.41.93
Cover Tunnel Area	Cover MEP (Schedule 10, Section 12)	Cover MEP Product FT.50: Cover Tunnel Area, Tunnel Operation, Maintenance, Inspection and Evaluation Manual (TOMIE), Draft Submittal	FT.50.20	Acceptance		Cover MEP Package FT.50: Cover Tunnel Area, Tunnel Operation, Maintenance, Inspection and Evaluation Manual, Draft Submittal	FT.50.92
Cover Tunnel Area	Cover MEP (Schedule 10, Section 12)	Cover MEP Product FT.50: Cover Tunnel Area, Tunnel Operation, Maintenance, Inspection and Evaluation Manual (TOMIE), Final Submittal	FT.50.30	Acceptance	Prior to Cover opening to traffic.	Cover MEP Package FT.50: Cover Tunnel Area, Tunnel Operation, Maintenance, Inspection and Evaluation Manual, Final Submittal	FT.50.93
Cover Tunnel Area	Cover MEP (Schedule 10, Section 12)	Cover MEP Product FT.90: Cover Tunnel Area, Cover MEP As-Built Plans and Documents	FT.90.30	Acceptance	Prior to Final Acceptance	Cover MEP Package FT.90: Cover Tunnel	FT.90.93
Area 1	Structures (Schedule 10, Section 13) - Bridges	Bridge Product B1.01: Area 1, Bridges S1.01.A, S1.02.A, Concept Plan Submittal, with Foundation Design Memo	B1.01.01	Acceptance	Prior to proceeding with the design plan packages	Bridge Package B1.01: Area 1, Bridges S1.01.A, S1.02.A, Concept Plan Submittal, including G1.01.10	B1.01.90
Area 1	Structures (Schedule 10, Section 13) - Bridges	Bridge Product B1.01: Area 1, Bridges S1.01.A, S1.02.A, 30% Design Submittal, with Draft Foundation Design Report	B1.01.10	Acceptance	Following Concept Plan Submittal.	Bridge Package B1.01: Area 1, Bridges S1.01.A, S1.02.A, 30% Design Submittal, including G1.01.20	B1.01.91
Area 1	Structures (Schedule 10, Section 13) - Bridges	Bridge Product B1.01: Area 1, Bridges S1.01.A, S1.02.A, 100% Design Submittal, with Design calculations and Design-Check calculations, Proposed locations of access holes, Foundation Design Report, Draft Load Rating	B1.01.20	Acceptance	Following 30% Design Submittal	Bridge Package B1.01: Area 1, Bridges S1.01.A, S1.02.A, 100% Design Submittal, including G1.01.30	B1.01.92
Area 1	Structures (Schedule 10, Section 13) - Bridges	Bridge Product B1.01: Area 1, Bridges S1.01.A, S1.02.A, RFC Submittal, with Load Rating	B1.01.30	Acceptance	Following 100% Design Submittal	Bridge Package B1.01: Area 1, Bridges S1.01.A, S1.02.A, RFC Submittal	B1.01.93
Area 1	Structures (Schedule 10, Section 13) - Bridges	Bridge Product B1.01: Area 1, Bridge S1.01.A, S1.02.A, Bridge Removal Plan, Draft Submittal	B1.01.50	Acceptance		Bridge Product B1.01: Area 1, Bridge S1.01.A, S1.02.A, Bridge Removal Plan, Draft Submittal	B1.01.95
Area 1	Structures (Schedule 10, Section 13) - Bridges	Bridge Product B1.01: Area 1, Bridge S1.01.A, S1.02.A, Bridge Removal Plan, Final Submittal	B1.01.60	Acceptannce	No less than 21 Calendar Days prior to start of demolition	Bridge Product B1.01: Area 1, Bridge S1.01.A, S1.02.A, Bridge Removal Plan, Final Submittal	B1.01.96
Area 1	Structures (Schedule 10, Section 13) - Bridges	Bridge Product B1.02: Area 1, Bridges S1.05.A, S1.06.A, Concept Plan Submittal, with Foundation Design Memo	B1.02.01	Acceptance	Prior to proceeding with the design plan packages	Bridge Package B1.02: Area 1, Bridges S1.05.A, S1.06.A, Concept Plan Submittal, including G1.02.10	B1.02.90
Area 1	Structures (Schedule 10, Section 13) - Bridges	Bridge Product B1.02: Area 1, Bridges B1.05.A, S1.06.A, 30% Design Submittal, with Draft Foundation Design Report	B1.02.10	Acceptance	Following Concept Plan Submittal.	Bridge Package B1.02: Area 1, Bridges S1.05.A, S1.06.A, 30% Design Submittal, including G1.02.20, X1.10.10	B1.02.91
Area 1	Structures (Schedule 10, Section 13) - Bridges	Bridge Product B1.02: Area 1, Bridges S1.05.A, S1.06.A, 60% Design Submittal, with Design calculations and Design- Check calculations	B1.02.15	Acceptance	Following 30% Design Submittal	Bridge Package B1.02: Area 1, Bridges S1.05.A, S1.06.A, 60% Design Submittal, including X1.10.15	B1.02.95
Area 1	Structures (Schedule 10, Section 13) - Bridges	Bridge Product B1.02: Area 1, Bridges S1.05.A, S1.06.A, 100% Design Submittal, with Design calculations and Design-Check calculations, Proposed locations of access holes, Final Foundation Design Report, Draft Load Rating	B1.02.20	Acceptance	Following 60% Design Submittal	Bridge Package B1.02: Area 1, Bridges S1.05.A, S1.06.A, 100% Design Submittal, including G1.02.30	B1.02.92
Area 1	Structures (Schedule 10, Section 13) - Bridges	Bridge Product B1.02: Area 1, Bridges S1.05.A, S1.06.A, RFC Submittal, with Load Rating	B1.02.30	Acceptance	Following 100% Design Submittal	Bridge Package B1.02: Area 1, Bridges S1.05.A, S1.06.A, RFC Submittal, including G1.02.30, X1.10.30	B1.02.93
Area 1	Structures (Schedule 10, Section 13) - Bridges	Bridge Product B1.03: Area 1, Bridge S1.08.A, Concept Plan Submittal, with Foundation Design Memo	B1.03.01	Acceptance	Prior to proceeding with the design plan packages	Bridge Package B1.03: Area 1, Bridge S1.08.A, Concept Plan Submittal, including G1.03.10	B1.03.90
Area 1	Structures (Schedule 10, Section 13) - Bridges	Bridge Product B1.03: Area 1, Bridge S1.08.A, 30% Design Submittal, with Draft Foundation Design Report	B1.03.10	Acceptance	Following Concept Plan Submittal.	Bridge Package B1.03: Area 1, Bridge S1.08.A, 30% Design Submittal, including G1.03.20	B1.03.91
Area 1	Structures (Schedule 10, Section 13) - Bridges	Bridge Product B1.03: Area 1, Bridge S1.08.A, 100% Design Submittal, with Design calculations and Design-Check calculations, Proposed locations of access holes, Final Foundation Design Report, Draft Load Rating	B1.03.20	Acceptance	Following 30% Design Submittal	Bridge Package B1.03: Area 1, Bridge S1.08.A, 100% Design Submittal, including G1.03.30	B1.03.92

		Ditte (Deliv			<i>o</i> ,		
Area 1	Structures (Schedule 10, Section 13) - Bridges	Bridge Product B1.03: Area 1, Bridge S1.08.A, RFC Submittal, with Load Rating	B1.03.30	Acceptance	Following 100% Design Submittal	Bridge Package B1.03: Area 1, Bridge S1.08.A, RFC Submittal	B1.03.93
Area 1	Structures (Schedule 10, Section 13) - Bridges	Bridge Product B1.04: Bridge S1.10.A, Concept Plan Submittal, with Foundation Design Memo	B1.04.01	Acceptance	Prior to proceeding with the design plan packages	Bridge Package B1.04: Area 1, Bridge S1.10.A, Concept Plan Submittal, including G1.04.10	B1.04.90
Area 1	Structures (Schedule 10, Section 13) - Bridges	Bridge Product B1.04: Area 1, Bridge S1.10.A, 30% Design Submittal, with Draft Foundation Design Report	B1.04.10	Acceptance	Following Concept Plan Submittal.	Bridge Package B1.04: Area 1, Bridge S1.10.A, 30% Design Submittal, including G1.04.20	B1.04.91
Area 1	Structures (Schedule 10, Section 13) - Bridges	Bridge Product B1.04: Area 1, Bridge S1.10.A, 100% Design Submittal, with Design calculations and Design-Check calculations, Proposed locations of access holes, Final Foundation Design Report, Draft Load Rating	B1.04.20	Acceptance	Following 30% Design Submittal	Bridge Package B1.04: Area 1, Bridge S1.10.A, 100% Design Submittal, including G1.04.30	B1.04.92
Area 1	Structures (Schedule 10, Section 13) - Bridges	Bridge Product B1.04: Area 1, Bridge S1.10.A, RFC Submittal, with Load Rating	B1.04.30	Acceptance	Following 100% Design Submittal	Bridge Package B1.04: Area 1, Bridge S1.10.A, RFC Submittal	B1.04.93
Area 1	Structures (Schedule 10, Section 13) - Bridges	Bridge Product B1.05: Area 1, Bridges E-17-FX, E-17-Z, Bridge Removal Plans, Draft Submittal	B1.05.20	Acceptance		Bridge Package: Area 1, Bridges E-17-FX, E-17-2, Bridge Removal Plans, Draft Submittal	B1.05.92
Area 1	Structures (Schedule 10, Section 13) - Bridges	Bridge Product B1.05: Area 1, Bridges E-17-FX, E-17-Z, Bridge Removal Plans, Final Submittal	B1.05.30	Acceptance	No less than 21 Calendar Days prior to start of demolition	Bridge Package: Area 1, Bridges E-17-FX, E-17-2, Bridge Removal Plans, Draft Submittal	B1.05.93
Area 1	Structures (Schedule 10, Section 13) - Bridges	Bridge Product B1.06: Area 1, Bridge S1.12.A, Concept Plan Submittal, with Foundation Design Memo	B1.06.01	Acceptance	Prior to proceeding with the design plan packages	Bridge Package B1.06: Area 1, Bridge S1.12.A, Concept Plan Submittal, including G1.06.10	B1.06.90
Area 1	Structures (Schedule 10, Section 13) - Bridges	Bridge Product B1.06: Area 1, Bridge S1.12.A, 30% Design Submittal, with Draft Foundation Design Report	B1.06.10	Acceptance	Following Concept Plan Submittal.	Bridge Package B1.06: Area 1, Bridge S1.12.A, 30% Design Submittal, including G1.06.20	B1.06.91
Area 1	Structures (Schedule 10, Section 13) - Bridges	Bridge Product B1.06: Area 1, Bridge S1.12.A, 100% Design Submittal, with Design calculations and Design-Check calculations, Proposed locations of access holes, Final Foundation Design Report, Draft Load Rating	B1.06.20	Acceptance	Following 30% Design Submittal	Bridge Package B1.06: Area 1, Bridge S1.12.A, 100% Design Submittal, including G1.06.30	B1.06.92
Area 1	Structures (Schedule 10, Section 13) - Bridges	Bridge Product B1.06: Area 1, Bridge S1.12.A, RFC Submittal, with Load Rating	B1.06.30	Acceptance	Following 100% Design Submittal	Bridge Package B1.06: Area 1, Bridge S1.12.A, RFC Submittal	B1.06.93
Area 1	Structures (Schedule 10, Section 13) - Bridges	Bridge Product B1.07: Area 1, Bridge S1.13.A, Concept Plan Submittal, with Foundation Design Memo	B1.07.01	Acceptance	Prior to proceeding with the design plan packages	Bridge Package B1.07: Area 1, Bridge S1.13.A, Concept Plan Submittal, including G1.07.10	B1.07.90
Area 1	Structures (Schedule 10, Section 13) - Bridges	Bridge Product B1.07: Area 1, Bridge S1.13.A, 30% Design Submittal, with Draft Foundation Design Report	B1.07.10	Acceptance	Following Concept Plan Submittal.	Bridge Package B1.07: Area 1, Bridge S1.13.A, 30% Design Submittal, including G1.07.20	B1.07.91
Area 1	Structures (Schedule 10, Section 13) - Bridges	Bridge Product B1.07: Area 1, Bridge S1.13.A, 100% Design Submittal, with Design calculations and Design-Check calculations, Proposed locations of access holes, Final Foundation Design Report, Draft Load Rating	B1.07.20	Acceptance	Following 30% Design Submittal	Bridge Package B1.07: Area 1, Bridge S1.13.A, 100% Design Submittal, including G1.07.30	B1.07.92
Area 1	Structures (Schedule 10, Section 13) - Bridges	Bridge Product B1.07: Area 1, Bridge S1.13.A, RFC Submittal, with Load Rating	B1.07.30	Acceptance	Following 100% Design Submittal	Bridge Package B1.07: Area 1, Bridge S1.13.A.A, RFC Submittal	B1.07.93
Area 1	Structures (Schedule 10, Section 13) - Bridges	Bridge Product B1.08: Area 1, Bridge S1.14.A, Concept Plan Submittal, with Foundation Design Memo	B1.08.01	Acceptance	Prior to proceeding with the design plan packages	Bridge Package B1.08: Area 1, Bridge S1.14.A, Concept Plan Submittal, including G1.08.10	B1.08.90
Area 1	Structures (Schedule 10, Section 13) - Bridges	Bridge Product B1.08: Area 1, Bridge S1.14.A, 30% Design Submittal, with Draft Foundation Design Report	B1.08.10	Acceptance	Following Concept Plan Submittal.	Bridge Package B1.08: Area 1, Bridge S1.14.A, 30% Design Submittal, including G1.08.20	B1.08.91
Area 1	Structures (Schedule 10, Section 13) - Bridges	Bridge Product B1.08: Area 1, Bridge S1.14.A, 100% Design Submittal, with Design calculations and Design-Check calculations, Proposed locations of access holes, Final Foundation Design Report, Draft Load Rating	B1.08.20	Acceptance	Following 30% Design Submittal	Bridge Package B1.08: Area 1, Bridge S1.14.A, 100% Design Submittal, including G1.08.30	B1.08.92
Area 1	Structures (Schedule 10, Section 13) - Bridges	Bridge Product B1.08: Area 1, Bridge S1.14.A, RFC Submittal, with Load Rating	B1.08.30	Acceptance	Following 100% Design Submittal	Bridge Package B1.08: Area 1, Bridge S1.14.A, RFC Submittal	B1.08.93
Area 1	Structures (Schedule 10, Section 13) - Bridges	Bridge Product B1.09: Area 1, Bridge S1.15.A, Concept Plan Submittal, with Foundation Design Memo	B1.09.01	Acceptance	Prior to proceeding with the design plan packages	Bridge Package B1.09: Area 1, Bridge S1.15.A, Concept Plan Submittal, including G1.09.10	B1.09.90
Area 1	Structures (Schedule 10, Section 13) - Bridges	Bridge Product B1.09: Area 1, Bridge S1.15.A, 30% Submittal	B1.09.10	Acceptance		Bridge Package: Area 1, Bridge S1.15.A, 30% Design Submittal, including G1.09.20	B1.09.91
Area 1	Structures (Schedule 10, Section 13) - Bridges	Bridge Product B1.09: Area 1, Bridge S1.15.A, 60% Design Submittal, with Draft Foundation Design Report	B1.09.15	Acceptance	Following Concept Plan Submittal.	Bridge Package B1.09: Area 1, Bridge S1.15.A, 60% Design Submittal, including X1.40.15	B1.09.95

		Ditte (Deliv			•		
Area 1	Structures (Schedule 10, Section 13) - Bridges	Bridge Product B1.09: Area 1, Bridge S1.15.A, 100% Design Submittal, with Design calculations and Design-Check calculations, Proposed locations of access holes, Final Foundation Design Report, Draft Load Rating	B1.09.20	Acceptance	Following 60% Design Submittal	Bridge Package B1.09: Area 1, Bridge S1.15.A, 100% Design Submittal, including G1.09.30, X1.40.20	B1.09.92
Area 1	Structures (Schedule 10, Section 13) - Bridges	Bridge Product B1.09: Area 1, Bridge S1.15.A, RFC Submittal, with Load Rating	B1.09.30	Acceptance	Following 100% Design Submittal	Bridge Package B1.09: Area 1, Bridge S1.15.A, RFC Submittal, including X1.40.30	B1.09.93
Area 1	Structures (Schedule 10, Section 13) - Bridges	Bridge Product B1.10: Area 1, Bridge S1.16.A, Concept Plan Submittal, with Foundation Design Memo	B1.10.01	Acceptance	Prior to proceeding with the design plan packages	Bridge Package B1.10: Area 1, Bridge S1.16.A, Concept Plan Submittal, including G1.10.10	B1.10.90
Area 1	Structures (Schedule 10, Section 13) - Bridges	Bridge Product B1.10: Area 1, Bridge S1.16.A, 30% Design Submittal, with Draft Foundation Design Report	B1.10.10	Acceptance	Following Concept Plan Submittal.	Bridge Package B1.10: Area 1, Bridge S1.16.A, 30% Design Submittal, including G1.10.20	B1.10.91
Area 1	Structures (Schedule 10, Section 13) - Bridges	Bridge Product B1.10: Area 1, Bridge S1.16.A, 100% Design Submittal, with Design calculations and Design-Check calculations, Proposed locations of access holes, Final Foundation Design Report, Draft Load Rating	B1.10.20	Acceptance	Following 30% Design Submittal	Bridge Package B1.10: Area 1, Bridge S1.16.A, 100% Design Submittal, including G1.10.30	B1.10.92
Area 1	Structures (Schedule 10, Section 13) - Bridges	Bridge Product B1.10: Area 1, Bridge S1.16.A, RFC Submittal, with Load Rating	B1.10.30	Acceptance	Following 100% Design Submittal	Bridge Package B1.10: Area 1, Bridge S1.16.A, RFC Submittal	B1.10.93
Area 1	Structures (Schedule 10, Section 13) - Bridges	Bridge Product B1.11: Area 1, Bridge S1.17.A, Concept Plan Submittal, with Foundation Design Memo	B1.11.01	Acceptance	Prior to proceeding with the design plan packages	Bridge Package B1.11: Area 1, Bridge S1.17.A, Concept Plan Submittal, including G1.11.10	B1.11.90
Area 1	Structures (Schedule 10, Section 13) - Bridges	Bridge Product B1.11: Area 1, Bridge S1.17.A, 30% Design Submittal, with Draft Foundation Design Memo	B1.11.10	Acceptance	Following Concept Plan Submittal.	Bridge Package B1.11: Area 1, Bridge S1.17.A, 30% Design Submittal, including G1.11.20	B1.11.91
Area 1	Structures (Schedule 10, Section 13) - Bridges	Bridge Product B1.11: Area 1, Bridge S1.17.A, 100% Design Submittal, with Design calculations and Design-Check calculations, Proposed locations of access holes, Final Foundation Design Report, Draft Load Rating	B1.11.20	Acceptance	Following 30% Design Submittal	Bridge Package B1.11: Area 1, Bridge S1.17.A, 100% Design Submittal, including G1.11.30	B1.11.92
Area 1	Structures (Schedule 10, Section 13) - Bridges	Bridge Product B1.11: Area 1, Bridge S1.17.A, RFC Submittal, with Load Rating	B1.11.30	Acceptance	Following 100% Design Submittal	Bridge Package B1.11: Area 1, Bridge S1.17.A, RFC Submittal	B1.11.93
	Structures (Schedule 10, Section 13) - Bridges	Bridge Product B1.11: Area 1, Bridge S1.17.A, Bridge Removal Plan, Draft Submittal	B1.11.50	Acceptance		Bridge Package B1.11: Area 1, Bridge S1.17.A, Bridge Removal Plan, Draft Submittal	B1.11.95
	Structures (Schedule 10, Section 13) - Bridges	Bridge Product B1.11: Area 1, Bridge S1.17.A, Bridge Removal Plan, Final Submittal	B1.11.60	Acceptannce	No less than 21 Calendar Days prior to start of demolition	Bridge Package B1.11: Area 1, Bridge S1.17.A, Bridge Removal Plan, Final Submittal	B1.11.96
Area 1	Structures (Schedule 10, Section 13) - Bridges	Bridge Product B1.12: Area 1, Bridges S1.18.A, S1.19.A, Concept Plan Submittal, with with Foundation Design Memo	B1.12.01	Acceptance	Prior to proceeding with the design plan packages	Bridge Package B1.12: Area 1, Bridges S1.18.A, S1.19.A, Concept Plan Submittal, including G1.12.10	B1.12.90
Area 1	10, Section 13) -	Bridge Product B1.12: Area 1, Bridges S1.18.A, S1.19.A, 30% Design Submittal, with Draft Foundation Design Report	B1.12.10	Acceptance	Following Concept Plan Submittal.	Bridge Package B1.12: Area 1, Bridges S1.18.A, S1.19.A, 30% Design Submittal, including G1.12.20	B1.12.91
Area 1	Structures (Schedule 10, Section 13) - Bridges	Bridge Product B1.12: Area 1, Bridges S1.18.A, S1.19.A, 100% Design Submittal, with Design calculations and Design-Check calculations, Proposed locations of access holes, Final Foundation Design Report, Draft Load Rating	B1.12.20	Acceptance	Following 30% Design Submittal	Bridge Package B1.12: Area 1, Bridges S1.18.A, S1.19.A, 100% Design Submittal, including G1.12.30	B1.12.92
Area 1	Structures (Schedule 10, Section 13) - Bridges	Bridge Product B1.12: Area 1, Bridges S1.18.A, S1.19.A, RFC Submittal, with Load Rating	B1.12.30	Acceptance	Following 100% Design Submittal	Bridge Package B1.12: Area 1, Bridges S1.18.A, S1.19.A, RFC Submittal	B1.12.93
Area 1	Structures (Schedule 10, Section 13) - Bridges	Bridge Product B1.12: Area 1, Bridge S1.18.A, Bridge Removal Plan, Draft Submittal	B1.12.50	Acceptance		Bridge Package B1.12: Area 1, Bridge S1.18.A, Bridge Removal Plan, Draft Submittal	B1.12.95
Area 1	Structures (Schedule 10, Section 13) - Bridges	Bridge Product B1.12: Area 1, Bridge S1.18.A, Bridge Removal Plan, Final Submittal	B1.12.60	Acceptannce	No less than 21 Calendar Days prior to start of demolition	Bridge Package B1.12: Area 1, Bridge S1.18.A, Bridge Removal Plan, Final Submittal	B1.12.96
Area 2	Structures (Schedule 10, Section 13) - Bridges	Bridge Product B2.01: Area 2, Bridges S2.01.A, S2.02.A, Concept Plan Submittal, with Foundation Design Memo	B2.01.01	Acceptance	Prior to proceeding with the design plan packages	Bridge Package: Area 2, Bridges S2.01.A, S2.02.A, Concept Plan Submittal, , including G2.01.10	B2.01.90
Area 2	Structures (Schedule 10, Section 13) - Bridges	Bridge Product B2.01: Area 2, Bridges S2.01.A, S2.02.A, 30% Design Submittal, with Draft Foundation Design Report	B2.01.10	Acceptance	Following Concept Plan submittal.	Bridge Package: Area 2, Bridges S2.01.A, S2.02.A, 30% Design Submittal, including G2.01.20	B2.01.91
Area 2	Structures (Schedule 10, Section 13) - Bridges	Bridge Product B2.01: Area 2, Bridges S2.01.A, S2.02.A, 100% Design Submittal, with Design calculations and Design-Check calculations, Proposed locations of access holes, Final Foundation Design Report, Draft Load Rating	B2.01.20	Acceptance	Following 30% Design submittal	Bridge Package: Area 2, Bridges S2.01.A, S2.02.A, 100% Design Submittal, including G2.01.30	B2.01.92
Area 2	Structures (Schedule 10, Section 13) - Bridges	Bridge Product B2.01: Area 2,Bridges S2.01.A, S2.02.A, RFC Submittal, with Load Rating	B2.01.30	Acceptance	Following 100% Design Submittal	Bridge Package: Area 2, Bridges S2.01.A, S2.02.A, RFC Submittal	B2.01.93

		DITTE (DEIN					
Area 2	Structures (Schedule 10, Section 13) - Bridges	Bridge Product B2.01: Area 2, Bridges S2.01.A, S2.02.A, Bridge Removal Plan, Draft Submittal	B2.01.50	Acceptance		Bridge Package B2.01: Area 2, Bridges S2.01.A, S2.02.A, Bridge Removal Plan, Draft Submittal	B2.01.95
Area 2	Structures (Schedule 10, Section 13) - Bridges	Bridge Product B2.01: Area 2, Bridges S2.01.A, S2.02.A, Bridge Removal Plan, Final Submittal	B2.01.60	Acceptannce	No less than 21 Calendar Days prior to start of demolition	Bridge Package B2.01: Area 2, Bridges S2.01.A, S2.02.A, Bridge Removal Plan, Final Submittal	B2.01.96
Area 2	Structures (Schedule 10, Section 13) - Bridges	Bridge Product B1.02: Area 2, Bridges S2.03.A, S2.04.A, Concept Plan Submittal, with Foundation Design Memo	B2.02.01	Acceptance	Prior to proceeding with the design plan packages	Bridge Package: Area 2, Bridges S2.03.A, S2.04.A, Concept Plan Submittal, including G2.02.10	B2.02.90
Area 2	Structures (Schedule 10, Section 13) - Bridges	Bridge Product B2.02: Area 2, Bridges S2.03.A, S2.04.A, 30% Design Submittal, with Draft Foundation Design Report	B2.02.10	Acceptance	Following Concept Plan submittal.	Bridge Package: Area 2, Bridges S2.03.A, S2.04.A, 30% Design Submittal, including G2.02.20	B2.02.91
Area 2	Structures (Schedule 10, Section 13) - Bridges	Bridge Product B2.02: Area 2, Bridges S2.03.A, S2.04.A, 100% Design Submittal, with Design calculations and Design-Check calculations, Proposed locations of access holes, Final Foundation Design Report, Draft Load Rating	B2.02.20	Acceptance	Following 30% Design submittal	Bridge Package: Area 2, Bridges S2.03.A, S2.04.A, 100% Design Submittal, including G2.02.30	B2.02.92
Area 2	Structures (Schedule 10, Section 13) - Bridges	Bridge Product B2.02: Area 2, Bridges S2.03.A, S2.04.A, RFC Submittal, with Load Rating	B2.02.30	Acceptance	Following 100% Design Submittal	Bridge Package: Area 2, Bridges S2.03.A, S2.04.A, RFC Submittal	B2.02.93
Area 2	Structures (Schedule 10, Section 13) - Bridges	Bridge Product B2.02: Area 2, Bridges S2.03.A, S2.04.A, Bridge Removal Plan, Draft Submittal	B2.02.50	Acceptance		Bridge Package B2.02: Area 2, Bridges S2.03.A, S2.04.A, Bridge Removal Plan, Draft Submittal	B2.02.95
Area 2	Structures (Schedule 10, Section 13) - Bridges	Bridge Product B2.02: Area 2, Bridges S2.03.A, S2.04.A, Bridge Removal Plan, Final Submittal	B2.02.60	Acceptannce	No less than 21 Calendar Days prior to start of demolition	Bridge Package B2.02: Area 2, Bridges S2.03.A, S1.04.A, Bridge Removal Plan, Final Submittal	B2.02.96
Area 2	Structures (Schedule 10, Section 13) - Bridges	Bridge Product B2.03: Area 2, Bridge S2.05A, Concept Plan Submittal, with Foundation Design Memo	B2.03.01	Acceptance	Prior to proceeding with the design plan packages	Bridge Package: Area 2, Bridge S2.05A, Concept Plan Submittal, including G2.03.10	B2.03.90
Area 2	Structures (Schedule 10, Section 13) - Bridges	Bridge Product B2.03: Area 2, Bridge S2.05.A, 30% Design Submittal, with Draft Foundation Design Report	B2.03.10	Acceptance	Following Concept Plan Submittal.	Bridge Package: Area 2, Bridge S2.05.A, 30% Design Submittal, including G2.03.20	B2.03.91
Area 2	Structures (Schedule 10, Section 13) - Bridges	Bridge Product B2.03: Area 2, Bridge S2.05.A, 100% Design Submittal, with Design calculations and Design-Check calculations, Proposed locations of access holes, Foundation Design Report, Draft Load Rating	B2.03.20	Acceptance	Following 30% Design Submittal	Bridge Package: Area 2, Bridge S2.05.A, 100% Design Submittal, including G2.03.30, X2.10.20	B2.03.92
Area 2	Structures (Schedule 10, Section 13) - Bridges	Bridge Product B2.03: Area 2, Bridge S2.05.A, RFC Submittal, with Load Rating	B2.03.30	Acceptance	Following 100% Design Submittal	Bridge Package: Area 2, Bridge S2.05.A, RFC Submittal, including X2.10.30	B2.03.93
Area 2	Structures (Schedule 10, Section 13) - Bridges	Bridge Product B2.04: Area 2, Bridges S2.06.A, S2.07.A, S2.08A, Concept Plan Submittal, with Foundation Design Memo	B2.04.01	Acceptance	Prior to proceeding with the design plan packages	Bridge Package: Area 2, Bridges S2.06.A, S2.07.A, S2.08A, Concept Plan Submittal, including G2.04.10	B2.04.90
Area 2	Structures (Schedule 10, Section 13) - Bridges	Bridge Product B1.04: Area 2, Bridges S2.06.A, S2.07.A, S2.08A, 30% Design Submittal, with Draft Foundation Design Report	B2.04.10	Acceptance	Following Concept Plan Submittal.	Bridge Package: Area 2, Bridges S2.06.A, S2.07.A, S2.08A 30% Design Submittal, including G2.04.20	B2.04.91
Area 2	Structures (Schedule 10, Section 13) - Bridges	Bridge Product B1.04: Area 2,Bridges S2.06.A, S2.07.A, S2.08A, 100% Design Submittal, with Design calculations and Design-Check calculations, Proposed locations of access holes, Foundation Design Report, Draft Load Rating	B2.04.20	Acceptance	Following 30% Design submittal	Bridge Package: Area 2, Bridges S2.06.A, S2.07.A, S2.08A, 100% Design Submittal, including G2.04.30	B2.04.92
Area 2	Structures (Schedule 10, Section 13) - Bridges	Bridge Product B1.04: Area 2, Bridge S2.06.A, S2.07.A, S2.08A, RFC Submittal, with Load Rating	B2.04.30	Acceptance	Following 100% Design Submittal	Bridge Package: Area 2, Bridge S2.06.A, S2.07.A, S2.08A, RFC Submittal	B2.04.93
Area 2	Structures (Schedule 10, Section 13) - Bridges	Bridge Product B2.04: Area 2, Bridges S2.06.A, S2.07.A, S2.08.A, Bridge Removal Plan, Draft Submittal	B2.04.50	Acceptance		Bridge Package B2.04: Area 2, Bridges S2.06.A, S2.07.A, S2.08.A, Bridge Removal Plan, Draft Submittal	B2.04.95
Area 2	Structures (Schedule 10, Section 13) - Bridges	Bridge Product B2.04: Area 2, Bridges S2.06.A, S2.07.A, S2.08.A, Bridge Removal Plan, Final Submittal	B2.04.60	Acceptannce	No less than 21 Calendar Days prior to start of demolition	Bridge Package B2.04: Area 2, Bridges S2.06.A, S2.07.A, S2.08.A, Bridge Removal Plan, Final Submittal	B2.04.96
Area 2	Structures (Schedule 10, Section 13) - Bridges	Bridge Product B2.05: Area 2,Bridges S2.09.A, S2.10A, Concept Plan Submittal, with Foundation Design Memo	B2.05.01	Acceptance	Prior to proceeding with the design plan packages	Bridge Package: Area 2,Bridges S2.09.A, S2.10A, Concept Plan Submittal, including G2.05.10	B2.05.90
Area 2	Structures (Schedule 10, Section 13) - Bridges	Bridge Product B2.05: Area 2, Bridges S2.09.A, S2.10.A, 30% Design Submittal, with Draft Foundation Design Report	B2.05.10	Acceptance	Following Concept Plan Submittal.	Bridge Package: Area 2, Bridges S2.09.A, S2.10.A, 30% Design Submittal, including G2.05.20	B2.05.91
Area 2	Structures (Schedule 10, Section 13) - Bridges	Bridge Product B2.05: Area 2, Bridges S2.09.A, S2.10A, 100% Design Submittal, with Design calculations and Design-Check calculations, Proposed locations of access holes, Foundation Design Report, Draft Load Rating	B2.05.20	Acceptance	Following 30% Design Submittal	Bridge Package: Area 2, Bridges S2.09.A, S2.10A, 100% Design Submittal, including G2.05.30	B2.05.92
Area 2	Structures (Schedule 10, Section 13) - Bridges	Bridge Product B2.05: Area 2, Bridges S2.09.A, S2.10.A, RFC Submittal, with Load Rating	B2.05.30	Acceptance	Following 100% Design Submittal	Bridge Package: Area 2, Bridges S2.09.A, S2.10.A, RFC Submittal	B2.05.93

		DIVIE (DEIIV		'	<i>o</i> ,		
Area 2	10 Section 13) -	Bridge Product B2.05: Area 2, Bridges S2.09.A, S2.10.A, Bridge Removal Plan, Draft Submittal	B2.05.50	Acceptance		Bridge Package B2.05: Area 2, Bridges S2.09.A, S2.10.A, Bridge Removal Plan, Draft Submittal	B2.05.95
Area 2	10 Section 13) -	Bridge Product B2.05: Area 2, Bridges S2.09.A, S2.10.A, Bridge Removal Plan, Final Submittal	B2.05.60	Acceptannce	No less than 21 Calendar Days prior to start of demolition	Bridge Package B2.05: Area 2, Bridges S2.09.A, S2.10.A, Bridge Removal Plan, Final Submittal	B2.05.96
Area 345	Structures (Schedule 10, Section 13) - Bridges	Bridge Product B3.01: Area 345, Bridge S3.01.A, Concept Plan Submittal, with Foundation Design Memo	B3.01.01	Acceptance	Prior to proceeding with the design plan packages	Bridge Package: Area 345, Bridge S3.01.A, Concept Plan Submittal, including G3.01.10	B3.01.90
Area 345	10 Section 13) -	Bridge Product B3.01: Area 345, Bridge S3.01.A, 30% Submittal, with Draft Foundation Design Report	B3.01.10	Acceptance	Following Concept Plan submittal.	Bridge Package: Area 345, Bridge S3.01.A, 30% Design Submittal, including G3.01.20	B3.01.91
Area 345	Structures (Schedule 10, Section 13) - Bridges	Bridge Product B3.01: Area 345, Bridge S3.01.A, 100% Submittal, with Design calculations and Design-Check calculations, Proposed locations of access holes, Final Foundation Design Report, Draft Load Rating	B3.01.20	Acceptance	Following 30% Design submittal	Bridge Package: Area 345, Bridge S3.01.A, 100% Design Submittal, including G3.01.30	B3.01.92
Area 345	Structures (Schedule 10, Section 13) - Bridges	Bridge Product B3.01: Area 345, Bridge S3.01.A, RFC Submittal, with Load Rating	B3.01.30	Acceptance	Following 100% Design Submittal	Bridge Package: Area 345, Bridge S3.01.A, RFC Submittal	B3.01.93
Area 345	Structures (Schedule 10, Section 13) - Bridges	Bridge Product B3.01: Area 345, Bridge S3.01.A, Bridge Removal Plan, Draft Submittal	B3.01.50	Acceptance		Bridge Package B3.01: Area 345, Bridges S3.01.A, Bridge Removal Plan, Draft Submittal	B3.01.95
Area 345	Structures (Schedule 10, Section 13) - Bridges	Bridge Product B3.01: Area 345, Bridge S3.01.A, Bridge Removal Plan, Final Submittal	B3.01.60	Acceptannce	No less than 21 Calendar Days prior to start of demolition	Bridge Package B3.01: Area 345, Bridges S3.01.A, Bridge Removal Plan, Final Submittal	B3.01.96
Area 345	Structures (Schedule 10, Section 13) - Bridges	Bridge Product B3.02: Area 345, Bridges S5.01.A, S5.02.A, Concept Plan Submittal, with Foundation Design Memo	B3.02.01	Acceptance	Prior to proceeding with the design plan packages	Bridge Package: Area 345, Bridges S5.01.A, S5.02.A, Concept Plan Submittal, including G3.02.10	B3.02.90
Area 345	Structures (Schedule 10, Section 13) - Bridges	Bridge Product B3.02: Area 345, Bridges S5.01.A, S5.02.A, 30% Submittal, with Draft Foundation Design Report	B3.02.10	Acceptance	Following Concept Plan submittal.	Bridge Package: Area 345, Bridges S5.01.A, S5.02.A, 30% Design Submittal, including G3.02.20	B3.02.91
Area 345	Structures (Schedule 10, Section 13) - Bridges	Bridge Product B3.02: Area 345, Bridges S5.01.A, S5.02.A, 100% Submittal, with Design calculations and Design- Check calculations, Proposed locations of access holes, Final Foundation Design Report, Draft Load Rating	B3.02.20	Acceptance	Following 30% Design submittal	Bridge Package: Area 345, Bridges S5.01.A, S5.02.A, 100% Design Submittal, including G3.02.30	B3.02.92
Area 345	Structures (Schedule 10, Section 13) - Bridges	Bridge Product B3.02: Area 345, Bridges S5.01.A, S5.02.A, RFC Submittal, with Load Rating	B3.02.30	Acceptance	Following 100% Design Submittal	Bridge Package: Area 345, Bridges S5.01.A, S5.02.A, RFC Submittal	B3.02.93
Area 345	10 Section 131 -	Bridge Product B3.02: Area 345, Bridges S52.01.A, S5.02.A, Bridge Removal Plan, Draft Submittal	B3.02.50	Acceptance		Bridge Package B3.02: Area 345, Bridges S5.01.A, S5.02.A, Bridge Removal Plan, Draft Submittal	B3.02.95
Area 345		Bridge Product B3.02: Area 345, Bridges S5.01.A, S5.02.A, Bridge Removal Plan, Final Submittal	B3.02.60	Acceptannce	No less than 21 Calendar Days prior to start of demolition	Bridge Package B2.05: Area 345, Bridges S5.01.A, S5.02.A, Bridge Removal Plan, Final Submittal	B3.02.96
Area 1	Structures (Schedule 10, Section 13)	Structure Product S1.14: Area 1, Alternative Non- Destructive Methods for Testing Non-Redundant Drilled Caissons, Draft Submittal	S1.14.20	Acceptance		Structure Package S1.14: Area 1, Alternative Non-Destructive Methods for Testing Non-Redundant Drilled Caissons, Draft Submittal	\$1.14.92
Area 1	Structures (Schedule 10, Section 13)	Structure Product S1.14: Area 1, Alternative Non- Destructive Methods for Testing Non-Redundant Drilled Caissons, Final Submittal	S1.14.30	Acceptance	As required	Structure Package S1.14: Area 1, Alternative Non-Destructive Methods for Testing Non-Redundant Drilled Caissons, Final Submittal	\$1.14.93
Area 1	·	Structural Product S1.20: Area 1, Sound Walls, 100% Design Submittal, with Design calculations and Design- Check calculations. Foundation Design Report	S1.20.20	Acceptance		Structural Package S1.20: Area 1, Sound Walls, 100% Design Submittal, including G1.32.30	\$1.20.92
Area 1	Structures (Schedule 10, Section 13) - Sound Walls	Structural Product S1.20: Area 1, Sound Walls, RFC Submittal	\$1.20.30	Acceptance	Following 100% Design Submittal	Structural Package S1.20: Area 1, Sound Walls, RFC Submittal, including G1.32.30	\$1.20.93
Area 1		Structural Packages S1.25: Area 1, Structural Design, Sign Structures, 100% Design Submittal, with Draft Foundation Design Report	\$1.25.20	Acceptance		Structural Package S1.25: Area 1, Structural Design, Sign Structures, 100% Design Submittal, including G1.35.20	\$1.25.92
Area 1	Structures (Schedule 10, Section 13) - Sign Structures	Structural Product S1.25: Area 1, Structural Design, Sign Structures, RFC Submittal, with Foundation Design Report	\$1.25.30	Acceptance	Following 100% Design Submittal	Structural Package S1.25: Area 1, Structural Design, Sign Structures, RFC Submittal, including G1.35.30	\$1.25.93
Area 1	Structures (Schedule 10, Section 13) - Sign Structures	Structural Product S1.26: Area 1, VMS Structural Design, 100% Design Submittal, with Draft Foundation Design Reprt	S1.26.20	Acceptance		Structural Package S1.26: Area 1, VMS Structural Design, 100% Design Submittal, including G1.35.20	\$1.26.92
Area 1	Structures (Schedule 10, Section 13) - Sign Structures	Structural Product S1.26: Area 1, VMS structural Design, RFC Submittal, with Foundation Design Report	\$1.26.30	Acceptance	Following 100% Design Submittal	Structural Package S1.26: Area 1, VMS Structural Design, RFC Submittal, including G1.35.30	\$1.26.93
Area 1	Structures (Schedule 10, Section 13) - Box Culverts	Structural Product S1.30: Area 1, Box Culverts, Concept Plan Submittal, with Foundation Design Memo	S1.30.01	Acceptance	Prior to proceeding with the design plan packages	Structural Package S1.30: Area 1, Box Culverts, Concept Plan Submittal, including G1.33.10	\$1.30.90

		Ditte (Deliv					
	Structures (Schedule 10, Section 13) - Box Culverts	Structural Product S1.30: Area 1, Box Culverts, 30% Design Submittal, with Draft Foundation Design Report	\$1.30.10	Acceptance	Following Concept Plan Submittal.	Structural Package S1.30: Area 1, Box Culverts, 30% Design Submittal, including G1.33.20	\$1.30.91
	Structures (Schedule 10, Section 13) - Box Culverts	Structural Product \$1.30: Area 1, Box Culverts, 100% Design Submittal, with Design calculations and Design- Check calculations, Foundation Design Report, Draft Load Rating	\$1.30.20	Acceptance	Following 30% Design Submittal	Structural Package S1.30: Area 1, Box Culverts, 100% Design Submittal, including G1.33.30	\$1.30.92
Area 1	Structures (Schedule 10, Section 13) - Box Culverts	Structural Product S1.30: Area 1 Box Culverts, RFC Submittal, with Final Load Rating	\$1.30.30	Acceptance	Following 100% Design Submittal	Structural Product S1.30: Area 1 Box Culverts, RFC Submittal	\$1.30.93
Area 1	Structures (Schedule 10, Section 13) - Drainage Weirs and Gates	Structural Product S1.40: Area 1, Drainage Weirs and Gates, 100% Design Submittal, with Design calculations and Design-Check calculations, Foundation Design Report	S1.40.20	Acceptance	Following 30% Design Submittal	Structural Package S1.40: Area 1, Drainage Weirs and Gates, 100% Design Submittal, including G1.40.20	\$1.40.92
Area 1	Structures (Schedule 10, Section 13) - Drainage Weirs and Gates	Structural Product S1.40: Area 1, Drainage Weirs and Gates, RFC Submittal	\$1.40.30	Acceptance	Following 100% Design Submittal	Structural Package S1.40: Area 1, Drainage Weirs and Gates, RFC Submittal, including G1.40.30	\$1.40.93
Area 1	Structures (Schedule 10, Section 13) - Non- Standard Drainage Structures	Structural Product S1.50: Area 1, Non-Standard Drainage Structures, 100% Design Submittal, with Design calculations and Design-Check calculations, Foundation Design Report.	\$1.50.20	Acceptance	Following 30% Design Submittal	Structural Package S1.50: Area 1, Non- Standard Drainage Structures, 100% Design Submittal, including G1.50.20	\$1.50.92
Area 1	Structures (Schedule 10, Section 13) - Non- Standard Drainage Structures	Structural Product S1.50: Area 1, Non-Standard Drainage Structures, RFC Submittal, with Final Foundation Design Report	\$1.50.30	Acceptance	Following 100% Design Submittal	Structural Package S1.50: Area 1, Non- Standard Drainage Structures, RFC Submittal, including G1.50.30	\$1.50.93
Δrea 1	Structures (Schedule 10, Section 13) - Drainage Pump Station	Structural Product S1.60: Area 1, Drainage Pump Station, Concept Plan Submittal, with Foundation Design Memo	\$1.60.01	Acceptance	Prior to proceeding with the design plan packages	Submit with Drainage Package D1.60: Drainage Pump Station, Area 1, Concept Plan Submittal	
Area 1	Structures (Schedule 10, Section 13) - Drainage Pump Station	Structural Product S1.60: Area 1, Drainage Pump Station, 30% Design Submittal, with Draft Foundation Design Report	\$1.60.10	Acceptance	Following Concept Plan Submittal.	Submit with Drainage Package D1.60: Drainage Pump Station, Area 1, 30% Design Submittal	
Area 1	Structures (Schedule 10, Section 13) - Drainage Pump Station	Structural Product S1.60: Area 1, Drainage Pump Station, 100% Design Submittal, with Design calculations and Design-Check calculations, Foundation Design Report	\$1.60.20	Acceptance	Following 30% Design Submittal	Submit with Drainage Package D1.60: Drainage Pump Station, Area 1, 100% Design Submittal	
Area 1	Structures (Schedule 10, Section 13) - Drainage Pump Station	Structural Product S1.60: Area 1, Drainage Pump Station, RFC Submittal	\$1.60.30	Acceptance	Following 100% Design Submittal	Submit with Drainage Package D1.60: Drainage Pump Station, Area 1, RFC Submittal	
Aros 1	Structures (Schedule 10, Section 13)	Structure Product S1.80: Area 1, Proposed Bridge, Foundation, or Wall Types Not Historically Used by CDOT, Draft Submittal- NOT NEEDED IN AREA 1	S1.80.20	Approval		Structure Package S1.80: Area 1, Proposed Bridge, Foundation, or Wall Types Not Historically Used by CDOT, Draft Submittal Structure Package S1.80: Area 1,	S1.80.92
Area 1	Structures (Schedule 10, Section 13)	Structure Product S1.80: Area 1, Proposed Bridge, Foundation, or Wall Types Not Historically Used by CDOT, Final Submittal - NOT NEEDED IN AREA 1	\$1.80.30	Approval	Prior to proceeding with the design plan packages	Proposed Bridge, Foundation, or Wall Types Not Historically Used by CDOT, Final Submittal	\$1.80.93
Area 1	Structures (Schedule 10, Section 13)	Structure Product S1.81: Area 1, Proposed Locations of Access Holes, Draft Submittal	S1.81.20	Acceptance		Structure Package S1.81: Area 1, Proposed Locations of Access Holes, Draft Submittal	\$1.81.92
Area 1	Structures (Schedule 10, Section 13)	Structure Product S1.81: Area 1, Proposed Locations of Access Holes, Final Submittal	\$1.81.30	Acceptance	Prior to RFC Documents	Structure Product S1.81: Area 1, Proposed Locations of Access Holes, Final Submittal	S1.81.93
Area 1	Structures (Schedule 10, Section 13)	Structure Product S1.82: Area 1, PDA Testing Criteria, Including Number, Type, Layout and Location, Draft Submittal	S1.82.20	Acceptance		Structure Package S1.82: Area 1, PDA Testing Criteria, Including Number, Type, Layout and Location, Draft Submittal	\$1.82.92
Area 1	Structures (Schedule 10, Section 13)	Structure Product S1.82: Area 1, PDA Testing Criteria, Including Number, Type, Layout and Location, Final Submittal	\$1.82.30	Acceptance	Prior to RFC Documents	Structure Package S1.82: Area 1, PDA Testing Criteria, Including Number, Type, Layout and Location, Final Submittal	\$1.82.93
Area 1	Structures (Schedule 10, Section 13)	Structure Product S1.83: Area 1, Modified Approach Slab Details, Draft Submittal	S1.83.20	Acceptance		Structure Package S1.83: Area 1, Modified Approach Slab Details, Draft Submittal	S1.83.92
Area 1	Structures (Schedule 10, Section 13)	Structure Product S1.83: Area 1, Modified Approach Slab Details, Final Submittal	\$1.83.30	Acceptance	Prior to RFC Documents	Structure Package S1.83: Area 1, Modified Approach Slab Details, Final Submittal	\$1.83.93
Area 1	Structures (Schedule 10, Section 13)	Structures Product S1.90: Area 1, Structures As-Built Plans and Documents	\$1.90.30	Acceptance	Prior to Final Acceptance	Structure Package S1.90: Area 1, Structural As-Built Plans and Documents	\$1.90.93
Ares 7	Structures (Schedule 10, Section 13)	Structure Product S2.14: Area 2, Alternative Non- Destructive Methods for Testing Non-Redundant Drilled Caissons, Draft Submittal	S2.14.20	Acceptance		Structure Package S2.14: Area 2, Alternative Non-Destructive Methods for Testing Non-Redundant Drilled Caissons, Draft Submittal	\$2.14.92
Δrea 2	Structures (Schedule 10, Section 13)	Structure Product S2.14: Area 2, Alternative Non- Destructive Methods for Testing Non-Redundant Drilled Caissons, Final Submittal	S2.14.30	Acceptance	As required	Structure Package S2.14: Area 2, Alternative Non-Destructive Methods for Testing Non-Redundant Drilled Caissons, Final Submittal	S2.14.93
Area 2	Structures (Schedule 10, Section 13) - Sign Structures	Structural Product S2.25: Area 2, Structural Design, Sign Structures, 100% Design Submittal, with Draft Foundation Design Report	\$2.25.20	Acceptance		Structural Package: Area 2, Structural Design, Sign Structures, 100% Design Submittal, including G2.25.20	S2.25.92

			crabic ricq	uncincints irac	g z.sc/		
Area 2	Structures (Schedule 10, Section 13) - Sign Structures	Structural Product S2.25: Area 2, Structural Design, Sign Structures, RFC Submittal, with Foundation Design Report	S2.25.30	Acceptance	Following 100% Design Submittal	Structural Package: Area 2, Structural Design, Sign Structures, RFC Submittal, including G2.25.30	S2.25.93
Area 2	Structures (Schedule 10, Section 13) - Sign Structures	Structural Product S2.26: Area 2, VMS Structural Design, 100% Design Submittal, with Draft Foundation Design Report	S2.26.20	Acceptance		Structural Package: Area 2, VMS Structural Design, 100% Design Submittal, including G2.25.20	S2.26.92
Area 2	Structures (Schedule 10, Section 13) - Sign Structures	Structural Product S2.26: Area 2, VMS Structural Design, RFC Submittal, with Foundation Design Report	\$2.26.30	Acceptance	Following 100% Design Submittal	Structural Package: Area 2, VMS Structural Design, RFC Submittal, including G2.25.30	S2.26.93
Area 2	Structures (Schedule 10, Section 13) - Box Culverts	Structural Product S2.30: Area 2, Box Culverts, Concept Plan Submittal, with Foundation Design Memo	S2.30.01	Acceptance	Prior to proceeding with the design plan packages	Structural Package: Area 2, Box Culverts, Concept Plan Submittal, including G2.30.10	\$2.30.90
Area 2	Structures (Schedule 10, Section 13) - Box Culverts	Structural Product S2.30: Area 2, Box Culverts, 30% Design Submittal, with Draft Foundation Design Report	S2.30.10	Acceptance	Following Concept Plan Submittal.	Structural Package: Area 2, Box Culverts, 30% Design Submittal, including G2.30.20	\$2.30.91
Area 2	Structures (Schedule 10, Section 13) - Box Culverts	Structural Product S2.30: Area 2, Box Culverts, 100% Design Submittal, with Design calculations and Design- Check calculations, Foundation Design Report, Draft Load Rating	S2.30.20	Acceptance	Following 30% Design Submittal	Structural Package: Area 2, Box Culverts, 100% Design Submittal, including G2.30.30	S2.30.92
Area 2	Structures (Schedule 10, Section 13) - Box Culverts	Structural Product S2.30: Area 2 Box Culverts, RFC Submittal, with Final Load Rating	S2.30.30	Acceptance	Following 100% Design Submittal	Structural Product: Area 2 Box Culverts, RFC Submittal	S2.30.93
Area 2	Structures (Schedule 10, Section 13) - Drainage Weirs and Gates	Structural Product S2.40: Area 2, Drainage Weirs and Gates, 100% Design Submittal, with Design calculations and Design-Check calculations, Foundation Design Report	S2.40.20	Acceptance	Following 30% Design Submittal	Structural Package: Area 2, Drainage Weirs and Gates, 100% Design Submittal, including G2.40.20	S2.40.92
Area 2	Structures (Schedule 10, Section 13) - Drainage Weirs and Gates	Structural Product S2.40: Area 2, Drainage Weirs and Gates, RFC Submittal	S2.40.30	Acceptance	Following 100% Design Submittal	Structural Package: Area 2, Drainage Weirs and Gates, RFC Submittal, including G2.40.30	\$2.40.93
Area 2		Structural Product D2.50: Area 2, Non-Standard Drainage Structures, 100% Design Submittal, with Design calculations and Design-Check calculations, Foundation Design Report.	S2.50.20	Acceptance	Following 30% Design Submittal	Structural Package: Area 2, Non- Standard Drainage Structures, 100% Design Submittal, including G2.50.20	\$2.50.92
Area 2		Structural Product S2.50: Area 2, Non-Standard Drainage Structures, RFC Submittal	\$2.50.30	Acceptance	Following 100% Design Submittal	Structural Package: Area 2, Non- Standard Drainage Structures, RFC Submittal, including G2.50.30	\$2.50.93
Area 2	Structures (Schedule 10, Section 13)	Structure Product S2.80: Area 2, Proposed Bridge, Foundation, or Wall Types Not Historically Used by CDOT, Draft Submittal	S2.80.20	Approval		Structure Package S2.80: Area 2, Proposed Bridge, Foundation, or Wall Types Not Historically Used by CDOT, Draft Submittal	S2.80.92
Area 2	Structures (Schedule 10, Section 13)	Structure Product S2.80: Area 2, Proposed Bridge, Foundation, or Wall Types Not Historically Used by CDOT, Final Submittal - NOT NEEDED IN AREA 2	S2.80.30	Approval	Prior to proceeding with the design plan packages	Structure Package S2.80: Area 2, Proposed Bridge, Foundation, or Wall Types Not Historically Used by CDOT, Final Submittal	S2.80.93
Area 2		Structure Product S2.81: Area 2, Proposed Locations of Access Holes, Draft Submittal	S2.81.20	Acceptance		Structure Package S2.81: Area 2, Proposed Locations of Access Holes, Draft Submittal	S2.81.92
Area 2	Structures (Schedule 10, Section 13)	Structure Product S2.81: Area 2, Proposed Locations of Access Holes, Final Submittal	S2.81.30	Acceptance	Prior to RFC Documents	Structure Product S2.81: Area 2, Proposed Locations of Access Holes, Final Submittal	\$2.81.93
Area 2	Structures (Schedule 10, Section 13)	Structure Product S2.82: Area 2, PDA Testing Criteria, Including Number, Type, Layout and Location, Draft Submittal	S2.82.20	Acceptance		Structure Package S2.82: Area 2, PDA Testing Criteria, Including Number, Type, Layout and Location, Draft Submittal	S2.82.92
Area 2	Structures (Schedule 10, Section 13)	Structure Product S2.82: Area 2, PDA Testing Criteria, Including Number, Type, Layout and Location, Final Submittal	S2.82.30	Acceptance	Prior to RFC Documents	Structure Package S2.82: Area 2, PDA Testing Criteria, Including Number, Type, Layout and Location, Final Submittal	S2.82.93
Area 2	Structures (Schedule 10, Section 13)	Structure Product S2.83: Area 2, Modified Approach Slab Details, Draft Submittal	S2.83.20	Acceptance		Structure Package S2.83: Area 2, Modified Approach Slab Details, Draft Submittal	\$2.83.92
Area 2	Structures (Schedule 10, Section 13)	Structure Product S2.83: Area 2, Modified Approach Slab Details, Final Submittal	S2.83.30	Acceptance	Prior to RFC Documents	Structure Package S2.83: Area 2, Modified Approach Slab Details, Final Submittal	S2.83.93
Area 2	Structures (Schedule 10, Section 13)	Structures Product S2.90: Area 2, Structures As-Built Plans and Documents	S2.90.30	Acceptance	Prior to Final Acceptance	Structure Package S2.90: Area 2, Structural As-Built Plans and Documents	S2.90.93
Area 345	Structures (Schedule 10, Section 13)	Structure Product S3.14: Area 345, Alternative Non- Destructive Methods for Testing Non-Redundant Drilled Caissons, Draft Submittal	S3.14.20	Acceptance		Structure Package S3.14: Area 345, Alternative Non-Destructive Methods for Testing Non-Redundant Drilled Caissons, Draft Submittal	S3.14.92
Area 345	Structures (Schedule 10, Section 13)	Structure Product S3.14: Area 345, Alternative Non- Destructive Methods for Testing Non-Redundant Drilled Caissons, Final Submittal	S3.14.30	Acceptance	As required	Structure Package S3.14: Area 345, Alternative Non-Destructive Methods for Testing Non-Redundant Drilled Caissons, Final Submittal	S3.14.93
Area 345	Structures (Schedule 10, Section 13) - Sign Structures	Structural Product S3.25: Area 345, Structural Design, Sign Structures, 100% Design Submittal, with Draft Foundation Design Report	S3.25.20	Acceptance		Structural Package: Area 345, Sign Structures, 100% Design Submittal, including G3.25.20	S3.25.92
Area 345	Structures (Schedule 10, Section 13) - Sign Structures	Structural Product S3.25: Area 345, Structural Design, Sign Structures, RFC Submittal, with Foundation Design Report	S3.25.30	Acceptance	Following 100% Design Submittal	Structural Package: Area 345, Sign Structures, RFC Submittal, incuding G3.30.30	\$3.25.93

		DIVIE (DEIIV	crabic ricq		8 =,		
Area 345	Structures (Schedule 10, Section 13) - Sign Structures	Structural Product S3.26: Area 345, VMS Structural Design, 100% Design Submittal, with Draft Foundation Design Report	\$3.26.20	Acceptance		Structural Package: Area 345, VMS Structural Design, 100% Design Submittal	S3.26.92
Area 345	Structures (Schedule 10, Section 13) - Sign Structures	Structural Product S3.26: Area 345, VMS Structural Design, RFC Submittal, with Foundation Design Report	\$3.26.30	Acceptance	Following 100% Design Submittal	Structural Package: Area 345, VMS Structural Design, RFC Submittal	S3.26.93
Area 345	Structures (Schedule 10, Section 13) - Box Culverts	Structural Product S3.30: Area 345, Box Culverts, Concept Plan Submittal, with Foundation Design Memo	\$3.30.01	Acceptance	Prior to proceeding with the design plan packages	Structural Package: Area 345, Box Culverts, Concept Plan Submittal, including G3.30.10	\$3.30.90
Area 345	Structures (Schedule 10, Section 13) - Box Culverts	Structural Product S3.30: Area 345, Box Culverts, 30% Design Submittal, with Draft Foundation Design Report	\$3.30.10	Acceptance	Following Concept Plan submittal.	Structural Product: Area 345, Box Culverts, 30% Design Submittal, including G3.30.20	\$3.30.91
Area 345	Structures (Schedule 10, Section 13) - Box Culverts	Structural Product 53.30: Area 345, Box Culverts, 100% Design Submittal, with Design calculations and Design- Check calculations, Foundation Design Report, Draft Load Rating	\$3.30.20	Acceptance	Following 30% Design submittal	Structural Product: Area 345, Box Culverts, 100% Design Submittal, including G3.30.30	\$3.30.92
Area 345	Structures (Schedule 10, Section 13) - Box Culverts	Structural Product S3.30: Area 345 Box Culverts, RFC Submittal, with Final Load Rating	\$3.30.30	Acceptance	Following 100% Design Submittal	Structural Product: Area 345 Box Culverts, RFC Submittal	\$3.30.93
Area 345	Structures (Schedule 10, Section 13) - Drainage Weirs and Gates	Structural Product S3.40: Area 345, Drainage Weirs and Gates, 100% Design Submittal, with Design calculations and Design-Check calculations, Foundation Design Report	S3.40.20	Acceptance	Following 30% Design submittal	Structural Package: Area 345, Drainage Weirs and Gates, 100% Design Submittal, including G3.40.20	S3.40.92
Area 345		Structural Product S3.40: Area 345, Drainage Weirs and Gates, RFC Submittal	S3.40.30	Acceptance	Following 100% Design Submittal	Structural Package: Area 345, Drainage Weirs and Gates, RFC Submittal, including G3.40.30	S3.40.93
Area 345	10, Section 13) - Non- Standard Drainage	Structural Product D3.50: Area 345, Non-Standard Drainage Structures, 100% Design Submittal, with Design calculations and Design-Check calculations, Foundation Design Report.	S3.50.20	Acceptance	Following 30% Design submittal	Structural Package: Area 345, Non- Standard Drainage Structures, 100% Design Submittal, including G3.40.30	S3.50.92
Area 345		Structural Product S3.50: Area 345, Non-Standard Drainage Structures, RFC Submittal	\$3.50.30	Acceptance	Following 100% Design Submittal	Structural Package: Area 345, Non- Standard Drainage Structures, RFC Submittal	S3.50.93
		Structural Product S3.70: Area 345, Buildings, ITS Node Building at I-70 and Airport BLVD, Concept Plan Submittal, with Foundation Design Memo	\$3.70.01	Acceptance	Prior to proceeding with the design plan packages	Submit with ITS Package I3.70: Area 345, Node Building at I-70/Airport, 30% Design Submittal	
Area 345		Structural Product S3.70: Area 345, Buildings, ITS Node Building at I-70 and Airport BLVD, 30% Design Submittal, with Draft Foundation Design Report	\$3.70.10	Acceptance	Following Concept Plan submittal.	Submit with ITS Package I3.70: Area 345, Node Building at I-70/Airport, 100% Design Submittal	
Area 345	Structures (Schedule 10, Section 13) - Buildings	Structural Product S3.70: Area 345, Buildings, ITS Node Building at I-70 and Airport BLVD, 100% Design Submittal, with Design calculations and Design-Check calculations, Foundation Design Report	S3.70.20	Acceptance	Following 30% Design submittal	Submit with ITS Package I3.70: Area 345, Node Building at I-70/Airport, RFC Submittal	
Area 345	Structures (Schedule 10, Section 13) - Buildings	Structural Product S3.70: Area 345, Buildings, ITS Node Building at I-70 and Airport BLVD, RFC Submittal	\$3.70.30	Acceptance	Following 100% Design Submittal	Structural Package: Area 345, Buildings, RFC Submittal	
Area 345	Structures (Schedule 10, Section 13)	Structure Product S3.80: Area 345, Proposed Bridge, Foundation, or Wall Types Not Historically Used by CDOT, Draft Submittal	\$3.80.20	Approval		Structure Package S3.80: Area 345, Proposed Bridge, Foundation, or Wall Types Not Historically Used by CDOT, Draft Submittal Structure Package S3.80: Area 345,	\$3.80.92
Area 345	Structures (Schedule 10, Section 13)	Structure Product S3.80: Area 345, Proposed Bridge, Foundation, or Wall Types Not Historically Used by CDOT, Final Submittal - NOT NEEDED IN AREA 345	\$3.80.30	Approval	Prior to proceeding with the design plan packages	Proposed Bridge, Foundation, or Wall Types Not Historically Used by CDOT, Final Submittal	S3.80.93
Area 345	Structures (Schedule 10, Section 13)	Structure Product S3.81: Area 345, Proposed Locations of Access Holes, Draft Submittal	S3.81.20	Acceptance		Structure Package S3.81: Area 345, Proposed Locations of Access Holes, Draft Submittal	\$3.81.92
Area 345	Structures (Schedule 10, Section 13)	Structure Product S3.81: Area 345, Proposed Locations of Access Holes, Final Submittal	S3.81.30	Acceptance	Prior to RFC Documents	Structure Product S3.81: Area 345, Proposed Locations of Access Holes, Final Submittal	S3.81.93
Area 345	Structures (Schedule 10, Section 13)	Structure Product S3.82: Area 345, PDA Testing Criteria, Including Number, Type, Layout and Location, Draft Submittal	S3.82.20	Acceptance		Structure Package S3.82: Area 345, PDA Testing Criteria, Including Number, Type, Layout and Location, Draft Submittal	S3.82.92
Area 345	Structures (Schedule 10, Section 13)	Structure Product S3.82: Area 345, PDA Testing Criteria, Including Number, Type, Layout and Location, Final Submittal	\$3.82.30	Acceptance	Prior to RFC Documents	Structure Package S3.82: Area 345, PDA Testing Criteria, Including Number, Type, Layout and Location, Final Submittal	\$3.82.93
Area 345	Structures (Schedule 10, Section 13)	Structure Product S3.83: Area 345, Modified Approach Slab Details, Draft Submittal	\$3.83.20	Acceptance		Structure Package S3.83: Area 345, Modified Approach Slab Details, Draft Submittal	\$3.83.92
Area 345		Structure Product S3.83: Area 345, Modified Approach Slab Details, Final Submittal	\$3.83.30	Acceptance	Prior to RFC Documents	Structure Package S3.83: Area 345, Modified Approach Slab Details, Final Submittal	\$3.83.93
Area 345	Structures (Schedule 10, Section 13)	Structures Product S3.90: Area 345, Structures As-Built Plans and Documents	\$3.90.30	Acceptance	Prior to Final Acceptance	Structure Package S3.90: Area 345, Structural As-Built Plans and Documents	\$3.90.93
Corridor Wide	Structures (Schedule 10, Section 13)	Structure Product SC.11: Corridor Wide, Maintenance Plan for Each Bridge Type and Box Culvert Structure Type Used, Draft Submittal	SC.11.20	Acceptance		Structure Package SC.11: Corridor Wide: Maintenance Plan for Each Bridge Type and Box Culvert Structure Type Used, Draft Submittal	SC.11.92

		DIVIE (DCIIV			<i>o</i> ,		
Corridor Wide	Structures (Schedule 10, Section 13)	Structure Product SC.11: Corridor Wide, Maintenance Plan for Each Bridge Type and Box Culvert Structure Type Used, Final Submittal	SC.11.30	Acceptance	Prior to RFC Documents	Structure Package SC.11: Corridor Wide: Maintenance Plan for Each Bridge Type and Box Culvert Structure Type Used, Final Submittal	SC.11.93
Corridor Wide	Structures (Schedule 10, Section 13)	Structure Product SC.16: Corridor Wide, Full-Size Mockups of Surface Treatments Showing Texture, Color and Quality, Draft Submittal	SC.16.20	Approval	Submitted as part of the Preliminary Design Package and/or In-Process Design Packages	Structure Package SC 16: Corridor Wide, Full-Size Mockups of Surface Treatments , Draft Submittal	SC.16.92
Corridor Wide	Structures (Schedule 10, Section 13)	Structure Product SC.16: Corridor Wide, Full-Size Mockups of Surface Treatments Showing Texture, Color and Quality, Final Submittal	SC.16.30	Approval	Submitted as part of the Preliminary Design Package and/or In-Process Design Packages	Structure Package SC 16: Corridor Wide, Full-Size Mockups of Surface Treatments , Final Submittal	SC.16.92
Cover Tunnel Area	Structures (Schedule 10, Section 13)	Structural Product ST.05: Cover Tunnel Area, S1.11.A, with Foundation Design Memo, Concept Plan Submittal	ST.05.01	Acceptance	Prior to proceeding with the design plan packages	Structural Package ST.05: Cover Tunnel Area, S1.11.A, Concept Plan Submittal, including GT.05.10	ST.05.90
Cover Tunnel Area	Structures (Schedule 10, Section 13)	Structural Product ST.05: Cover Tunnel Area, S1.11.A, Plans with Draft Foundation Design Report, 30% Design Submittal,	ST.05.10	Acceptance	Following Concept Plan Submittal.	Structural Package St.05: Cover Tunnel Area, S1.11.A, 30% Design Submittal, including GT.05.20	ST.05.91
Cover Tunnel Area	Structures (Schedule 10, Section 13)	Structural Product ST.05: Cover Tunnel Area, S1.11.A, Plans with Design calculations and Design-Check calculations, Final Foundation Report, Draft Load Rating, 100% Design Submittal	ST.05.20	Acceptance	Following 30% Design Submittal	Structural Package ST.05: Cover Tunnel Area, S1.11.A, 100% Design Submittal, including GT.05.30	ST.05.92
Cover Tunnel Area	Structures (Schedule 10, Section 13)	Structural Product ST.05: Cover Tunnel Area, S1.11.A, Plans with Load Rating, RFC Submittal	ST.05.30	Acceptance	Following 100% Design Submittal	Structural Package ST.05: Cover Tunnel Area, S1.11.A, RFC Submittal	ST.05.93
Cover Tunnel Area	Structures (Schedule 10, Section 13)	Structural Product ST.06: Cover Tunnel Area, S1.11.B Clayton St, Concept Plan Submittal	ST.06.01	Acceptance		Structural Package ST.06: Cover Tunnel Area, S1.11.B Clayton St, Concept Plan Submittal	ST.06.90
Cover Tunnel Area	Structures (Schedule 10, Section 13)	Structural Product ST.06: Cover Tunnel Area, S1.11.B Clayton St, 30% Design Submittal	ST.06.10	Acceptance		Structural Package ST.06: Cover Tunnel Area, S1.11.B Clayton St, 30% Design Submittal	ST.06.91
Cover Tunnel Area	Structures (Schedule 10, Section 13)	Structural Product ST.06: Cover Tunnel Area, S1.11.B Clayton St, Plans with Design calculations and Design- Check calculations, Draft Load Rating, 100% Design Submittal	ST.06.20	Acceptance		Structural Package ST.06: Cover Tunnel Area, S1.11.B Clayton St, 100% Design Submittal	ST.06.92
Cover Tunnel Area	Structures (Schedule 10, Section 13)	Structural Product ST.06: Cover Tunnel Area, S1.11.B Clayton St, Plans with Load Rating, RFC Submittal	ST.06.30	Acceptance		Structural Package ST.06: Cover Tunnel Area, S1.11.B Clayton St, RFC Submittal	ST.06.93
Cover Tunnel Area	Structures (Schedule 10, Section 13)	Structural Product ST.07: Cover Tunnel Area, S1.11.C Columbine St, Concept Plan Submittal	ST.07.01	Acceptance		Structural Package ST.07: Cover Tunnel Area, S1.11.C Columbine St, Concept Plan Submittal	ST.07.90
Cover Tunnel Area	Structures (Schedule 10, Section 13)	Structural Product ST.07: Cover Tunnel Area, S1.11.C Columbine St, 30% Design Submittal	ST.07.10	Acceptance		Structural Package ST.07: Cover Tunnel Area, S1.11.C Columbine St, 30% Design Submittal	ST.07.91
Cover Tunnel Area	Structures (Schedule 10, Section 13)	Structural Product ST.07: Cover Tunnel Area, S1.11.C Columbine St, Plans with Design calculations and Design- Check calculations, Draft Load Rating, 100% Design Submittal	ST.07.20	Acceptance		Structural Package ST.07: Cover Tunnel Area, S1.11.C Columbine St, 100% Design Submittal	ST.07.92
Cover Tunnel Area	Structures (Schedule 10, Section 13)	Structural Product ST.07: Cover Tunnel Area, S1.11.C Columbine St, Plans with Load Rating, RFC Submittal	ST.07.30	Acceptance		Structural Product ST.07: Cover Tunnel Area, S1.11.C Columbine St, RFC Submittal	ST.07.93
Cover Tunnel Area	Structures (Schedule 10, Section 13)	Structural Product ST.08: Cover Tunnel Area, S1.20 (46th WB - Unit 1), Plans with Load Rating, 30% Design Submittal	ST.08.10			Structural Package ST.08: Cover Tunnel Area, S1.20 (46th WB - Unit 1), 30% Design Submittal	ST.08.91
Cover Tunnel Area	Structures (Schedule 10, Section 13)	Structural Product ST.08: Cover Tunnel Area, S1.20 (46th WB - Unit 1), Plans with Load Rating, 100% Design Submittal	ST.08.20			Structural Package ST.08: Cover Tunnel Area, S1.20 (46th WB - Unit 1), 100% Design Submittal	ST.08.92
Cover Tunnel Area	Structures (Schedule 10, Section 13)	Structural Product ST.08: Cover Tunnel Area, S1.20 (46th WB - Unit 1), Plans with Load Rating, RFC Submittal	ST.08.30			Structural Package ST.08: Cover Tunnel Area, S1.20 (46th WB - Unit 1), RFC Submittal	ST.08.93
Cover Tunnel Area	Structures (Schedule 10, Section 13)	Structural Product ST.09: Cover Tunnel Area, S1.21 (46th WB - Unit 2), Plans with Load Rating, 30% Design Submittal	ST.09.10			Structural Package ST.09: Cover Tunnel Area, S1.21 (46th WB - Unit 2), 30% Design Submittal	ST.09.91
Cover Tunnel Area	Structures (Schedule 10, Section 13)	Structural Product ST.09: Cover Tunnel Area, S1.21 (46th WB - Unit 2), Plans with Load Rating, 100% Design Submittal	ST.09.20			Structural Package ST.09: Cover Tunnel Area, S1.21 (46th WB - Unit 2), 100% Design Submittal	ST.09.92
Cover Tunnel Area	Structures (Schedule 10, Section 13)	Structural Product ST.09: Cover Tunnel Area, S1.21 (46th WB - Unit 2), Plans with Load Rating, RFC Submittal	ST.09.30			Structural Package ST.09: Cover Tunnel Area, S1.21 (46th WB - Unit 2), RFC Submittal	ST.09.93
Cover Tunnel Area	Structures (Schedule 10, Section 13)	Structural Product ST.10: Cover Tunnel Area, S1.22 (46th WB - Unit 3), Plans with Load Rating, 30% Design Submittal	ST.10.10			Structural Package ST.10: Cover Tunnel Area, S1.22 (46th WB - Unit 3), 30% Design Submittal	ST.10.91
Cover Tunnel Area	Structures (Schedule 10, Section 13)	Structural Product ST.10: Cover Tunnel Area, S1.22 (46th WB - Unit 3), Plans with Load Rating, 100% Design Submittal	ST.10.20			Structural Package ST.10: Cover Tunnel Area, S1.22 (46th WB - Unit 3), 100% Design Submittal	ST.10.92
Cover Tunnel Area	Structures (Schedule 10, Section 13)	Structural Product ST.10: Cover Tunnel Area, S1.22 (46th WB - Unit 3), Plans with Load Rating, RFC Submittal	ST.10.30			Structural Package ST.10: Cover Tunnel Area, S1.22 (46th WB - Unit 3), RFC Submittal	ST.10.93
Cover Tunnel Area	Structures (Schedule 10, Section 13)	Structural Product ST.11: Cover Tunnel Area, S1.23 (46th WB - Unit 4), Plans with Load Rating, 30% Design Submittal	ST.11.10			Structural Package ST.11: Cover Tunnel Area, S1.23 (46th WB - Unit 4), 30% Design Submittal	ST.11.91
Cover Tunnel Area	Structures (Schedule 10, Section 13)	Structural Product ST.11: Cover Tunnel Area, S1.23 (46th WB - Unit 4), Plans with Load Rating, 100% Design Submittal	ST.11.20			Structural Package ST.11: Cover Tunnel Area, S1.23 (46th WB - Unit 4), 100% Design Submittal	ST.11.92
Cover Tunnel Area	Structures (Schedule 10, Section 13)	Structural Product ST.11: Cover Tunnel Area, S1.23 (46th WB - Unit 4), Plans with Load Rating, RFC Submittal	ST.11.30			Structural Package ST.11: Cover Tunnel Area, S1.23 (46th WB - Unit 4), RFC Submittal	ST.11.93
Cover Tunnel Area	Structures (Schedule 10, Section 13)	Structural Product ST.20: Tunnel Area, Aesthetic Elements, 100% Design Submittal	ST.20.20			Structural Package: Tunnel Area, Aesthetic Elements, 100% Design Submittal	ST.20.92
Cover Tunnel Area	Structures (Schedule 10, Section 13)	Structural Product ST.20: Tunnel Area, Aesthetic Elements, RFC Submittal	ST.20.30			Structural Package: Tunnel Area, Aesthetic Elements, RFC Design Submittal	ST.20.93

		DIVIZ (Belliv	crubic neg	direfficits frac	2.507		
Cover Tunnel Area	Structures (Schedule 10, Section 13) - Buildings	Structural Product ST.70: Tunnel Area, Cover Plant Buildings, Concept Plan Submittal, with Foundation Design Memo	ST.70.01	Acceptance	Prior to proceeding with the design plan packages	Structural Package: Tunnel Area, Cover Plant Buildings, Concept Plan Submittal	ST.70.90
Cover Tunnel Area	Structures (Schedule 10, Section 13) - Buildings	Structural Product ST.70: Tunnel Area, Cover Plant Buildings, 30% Submittal, with Draft Foundation Design Report	ST.70.10	Acceptance	Following Concept Plan Submittal.	Structural Package: Tunnel Area, Cover Plant Buildings, 30% Design Submittal	ST.70.91
Cover Tunnel Area	Structures (Schedule 10, Section 13) - Buildings	Structural Product ST.70: Tunnel Area, Cover Plant Buildings, 100% Submittal, with Design calculations and Design-Check calculations, Final Foundation Design Report	ST.70.20	Acceptance	Following 30% Design Submittal	Structural Package: Tunnel Area, Cover Plant Buildings, 100% Submittal	ST.70.92
Cover Tunnel Area	Structures (Schedule 10, Section 13) - Buildings	Structural Product ST.70: Tunnel Area, Cover Plant Buildings, RFC Submittal	ST.70.30	Acceptance	Following 100% Design Submittal	Structural Package: Tunnel Area, Cover Plant Buildings, RFC Submittal	ST.70.93
Cover Tunnel Area	Structures (Schedule 10, Section 13) - Buildings	Structural Product ST.80: Tunnel Area, Ventilation Building and Plenum, Concept Plan Submittal, with Foundation Design Memo	ST.80.01	Acceptance	Prior to proceeding with the design plan packages	Structural Package: Tunnel Area, Ventilation Building and Plenum, Concept Plan Submittal, including GT.80.10	ST.80.90
Cover Tunnel Area	Structures (Schedule 10, Section 13) - Buildings	Structural Product ST.80: Tunnel Area, Ventilation Building and Plenum, 30% Submittal, with Draft Foundation Design Report	ST.80.10	Acceptance	Following Concept Plan Submittal.	Structural Package: Tunnel Area, Ventilation Building and Plenum, 30% Design Submittal, including GT.80.20	ST.80.91
Cover Tunnel Area	Structures (Schedule 10, Section 13) - Buildings	Structural Product ST.80: Tunnel Area, Ventilation Building and Plenum, 100% Submittal, with Design calculations and Design-Check calculations, Final Foundation Design Report	ST.80.20	Acceptance	Following 30% Design Submittal	Structural Package: Tunnel Area, Ventilation Building and Plenum, 100% Submittal, including GT.80.30	ST.80.92
Cover Tunnel Area	Structures (Schedule 10, Section 13) - Buildings	Structural Product ST.80: Tunnel Area, Ventilation Building and Plenum, RFC Submittal	ST.80.30	Acceptance	Following 100% Design Submittal	Structural Package: Tunnel Area, Ventilation Building and Plenum, RFC Submittal	ST.80.93
Area 1	Structures (Schedule 10, Section 13) - Retaining Walls	Wall Product W1.01: Area 1, Wall 1.03, Concept Plan Submittal, with Foundation Design Memo	W1.01.01	Acceptance	Prior to proceeding with the design plan packages	Wall Package W1.01: Area 1, Wall 1.03, Concept Plan Submittal, including G1.21.10	W1.01.90
Area 1	Structures (Schedule 10, Section 13) - Retaining Walls	Wall Product W1.01: Area 1, Wall 1.03, 30% Design Submittal, with Draft Foundation Design Report	W1.01.10	Acceptance	Following Concept Plan Submittal.	Wall Package W1.01: Area 1, Wall 1.03, 30% Design Submittal, including G1.21.20	W1.01.91
Area 1	Structures (Schedule 10, Section 13) - Retaining Walls	Wall Product W1.01: Area 1, Wall 1.03, 100% Design Submittal, with Design calculations and Design-Check calculations, Foundation Design Report	W1.01.20	Acceptance	Following 30% Design Submittal	Wall Package W1.01: Area 1, Wall 1.03, 100% Design Submittal, including G1.21.30	W1.01.92
Area 1	Structures (Schedule 10, Section 13) - Retaining Walls	Wall Product W1.01: Area 1, Wall 1.03, RFC Submittal	W1.01.30	Acceptance	Following 100% Design Submittal	Wall Package W1.01: Area 1, Wall 1.03, RFC Submittal	W1.01.93
Area 1	10, Section 13) -	Wall Product W1.02: Area 1, Walls W1.06, W1.07, W1.08, W1.09, W1.10, W1.12A, W1.12B, W1.13, Concept Plan Submittal, with Foundation Design Memo	W1.02.01	Acceptance	Prior to proceeding with the design plan packages	Wall Package W1.02: Area 1, Walls W1.06, W1.07, W1.08, W1.09, W1.10, W1.12A, W1.12B, W1.13, Concept Plan Submittal, including G1.22.10	W1.02.90
Area 1	-	Wall Product W1.02: Area 1, Walls W1.06, W1.07, W1.08, W1.09, W1.10, W1.12A, W1.12B, W1.13, 30% Design Submittal, with Draft Foundation Design Report	W1.02.10	Acceptance	Following Concept Plan Submittal.	Wall Package W1.02: Area 1, Walls W1.06, W1.07, W1.08, W1.09, W1.10, W1.12A, W1.12B, W1.13, 30% Design Submittal, including G1.22.20	W1.02.91
Area 1	Structures (Schedule 10, Section 13) - Retaining Walls	Wall Product W1.02: Area 1, Walls W1.06, W1.07, W1.08, W1.09, W1.10, W1.12A, W1.12B, W1.13, 100% Design Submittal, with Design calculations and Design-Check calculations, Foundation Design Report	W1.02.20	Acceptance	Following 30% Design Submittal	Wall Package W1.02: Area 1, Walls W1.06, W1.07, W1.08, W1.09, W1.10, W1.12A, W1.12B, W1.13, 100% Design Submittal, including G1.22.30	W1.02.92
Area 1	Structures (Schedule 10, Section 13) - Retaining Walls	Wall Product W1.02: Area 1, Walls W1.06, W1.07, W1.08, W1.09, W1.10, W1.12A, W1.12B, W1.13, RFC Submittal	W1.02.30	Acceptance	Following 100% Design Submittal	Wall Package W1.02: Area 1, Walls W1.06, W1.07, W1.08, W1.09, W1.10, W1.12A, W1.12B, W1.13, RFC Submittal	W1.02.93
Area 1	Structures (Schedule 10, Section 13) - Retaining Walls	Wall Product W1.03: Area 1, Walls W1.14, W1.16, W1.17, W1.19, Concept Plan Submittal, with Foundation Design Memo	W1.03.01	Acceptance	Prior to proceeding with the design plan packages	Wall Package W1.03: Area 1, Walls W1.14, W1.16, W1.17, W1.19, Concept Plan Submittal, including G1.23.10	W1.03.90
Area 1	Structures (Schedule 10, Section 13) - Retaining Walls	Wall Product W1.03: Area 1, Walls W1.14, W1.16, W1.17, W1.19, 30% Design Submittal, with Draft Foundation Design Report	W1.03.10	Acceptance	Following Concept Plan Submittal.	Wall Package W1.03: Area 1, Walls W1.14, W1.16, W1.17, W1.19, 30% Design Submittal, including G1.23.20	W1.03.91
Area 1	Structures (Schedule 10, Section 13) - Retaining Walls	Wall Product W1.03: Area 1, Walls W1.14, W1.16, W1.17, W1.19, 100% Design Submittal, with Design calculations and Design-Check calculations, Foundation Design Report	W1.03.20	Acceptance	Following 30% Design Submittal	Wall Package W1.03: Area 1, Walls W1.14, W1.16, W1.17, W1.19, 100% Design Submittal, including G1.23.30	W1.03.92
Area 1	Structures (Schedule 10, Section 13) - Retaining Walls	Wall Product W1.03: Area 1, Walls W1.14, W1.16, W1.17, W1.19, RFC Submittal	W1.03.30	Acceptance	Following 100% Design Submittal	Wall Package W1.03: Area 1, Walls W1.14, W1.16, W1.17, W1.19, RFC Submittal	W1.03.93
Area 1	Structures (Schedule 10, Section 13) - Retaining Walls	Wall Product W1.04: Area 1, Walls W1.20, W1.21, W1.22, W1.23, W1.24, Concept Plan Submittal, with Foundation Design Memo	W1.04.01	Acceptance	Prior to proceeding with the design plan packages	Wall Package W1.04: Area 1, W1.20, W1.21, W1.22, W1.23, W1.24, Concept Plan Submittal, including G1.24.10	W1.04.90
Area 1	Structures (Schedule 10, Section 13) - Retaining Walls	Wall Product W1.04: Area 1, Walls W1.20, W1.21, W1.22, W1.23, W1.24, 30% Design Submittal, with Draft Foundation Design Report	W1.04.10	Acceptance	Following Concept Plan Submittal.	Wall Package W1.04: Area 1, W1.20, W1.21, W1.22, W1.23, W1.24, 30% Design Submittal, including G1.24.20	W1.04.91

Area 1	Structures (Schedule 10, Section 13) - Retaining Walls	Wall Product W1.04: Area 1, Walls W1.20, W1.21, W1.22, W1.23, W1.24, 100% Design Submittal, with Design calculations and Design-Check calculations, Foundation Design Report	W1.04.20	Acceptance	Following 30% Design Submittal	Wall Package W1.04: Area 1, W1.20, W1.21, W1.22, W1.23, W1.24, 100% Design Submittal, including G1.24.30	W1.04.92
Area 1	Structures (Schedule 10, Section 13) - Retaining Walls	Wall Product W1.04: Area 1, Walls W1.20, W1.21, W1.22, W1.23, W1.24, RFC Submittal	W1.04.30	Acceptance	Following 100% Design Submittal	Wall Package W1.04: Area 1, W1.20, W1.21, W1.22, W1.23, W1.24, RFC Submittal	W1.04.93
Area 1	Structures (Schedule 10, Section 13) - Retaining Walls	Wall Product W1.05: Area 1, Walls W1.25, W1.26, Concept Plan Submittal, with Foundation Design Memo	W1.05.01	Acceptance	Prior to proceeding with the design plan packages	Wall Package W1.05: Area 1, Walls W1.25, W1.26, Concept Plan Submittal, including G1.25.10	W1.05.90
Area 1	Structures (Schedule 10, Section 13) - Retaining Walls	Wall Product W1.05: Area 1, Walls W1.25, W1.26, 30% Design Submittal, with Draft Foundation Design Report	W1.05.10	Acceptance	Following Concept Plan Submittal.	Wall Package W1.05: Area 1, Walls W1.25, W1.26, 30% Design Submittal, including G1.25.20	W1.05.91
Area 1	Structures (Schedule 10, Section 13) - Retaining Walls	Wall Product W1.05: Area 1, Walls W1.25, W1.26, 100% Design Submittal, with Design calculations and Design- Check calculations, Foundation Design Report	W1.05.20	Acceptance	Following 30% Design Submittal	Wall Package W1.05: Area 1, Walls W1.25, W1.26, 100% Design Submittal, including G1.25.30	W1.05.92
Area 1	Structures (Schedule 10, Section 13) - Retaining Walls	Wall Product W1.05: Area 1, Walls W1.25, W1.26, RFC Submittal	W1.05.30	Acceptance	Following 100% Design Submittal	Wall Package W1.05: Area 1, Walls W1.25, W1.26, RFC Submittal	W1.05.93
Area 1	Structures (Schedule 10, Section 13) - Retaining Walls	Wall Product W1.06: Area 1, Walls W1.27, W1.27A, W1.28, W1.29, W1.30, W1.31, W1.32, Concept Plan Submittal, with Foundation Design Memo	W1.06.01	Acceptance	Prior to proceeding with the design plan packages	Wall Package W1.06: Area 1, Walls W1.27, W1.27A, W1.28, W1.29, W1.30, W1.31, W1.32, Concept Plan Submittal, including G1.26.10	W1.06.90
Area 1	Structures (Schedule 10, Section 13) - Retaining Walls	Wall Product W1.06: Area 1, Walls W1.27, W1.27A, W1.28, W1.29, W1.30, W1.31, W1.32:, 30% Design Submittal, with Draft Foundation Design Report		Acceptance	Following Concept Plan Submittal.	Wall Package W1.06: Area 1, Walls W1.27, W1.27A, W1.28, W1.29, W1.30, W1.31, W1.32, 30% Design Submittal, including G1.26.20	W1.06.91
Area 1	Structures (Schedule 10, Section 13) - Retaining Walls	Wall Product W1.06: Area 1, Walls W1.27, W1.27A, W1.28, W1.29, W1.30, W1.31, W1.32: 100% Design Submittal, with Design calculations and Design-Check calculations, Foundation Design Report	W1.06.20	Acceptance	Following 30% Design Submittal	Wall Package W1.06: Area 1, Walls W1.27, W1.27A, W1.28, W1.29, W1.30, W1.31, W1.32, 100% Design Submittal, including G1.26.30	W1.06.92
Area 1	Structures (Schedule 10, Section 13) - Retaining Walls	Wall Product W1.06: Area 1, Walls W1.27, W1.27A, W1.28, W1.29, W1.30, W1.31, W1.32, RFC Submittal	W1.06.30	Acceptance	Following 100% Design Submittal	Wall Package W1.06: Area 1, Walls W1.27, W1.27A, W1.28, W1.29, W1.30, W1.31, W1.32, RFC Submittal	W1.06.93
Area 1	Structures (Schedule 10, Section 13) - Retaining Walls	Wall Product W1.07: Area 1, Walls W1.34, W1.35, W1.36, Concept Plan Submittal, with Foundation Design Memo	W1.07.01	Acceptance	Prior to proceeding with the design plan packages	Wall Package W1.07: Area 1, Walls W1.34, W1.35, W1.36, Concept Plan Submittal, including G1.27.10	W1.07.90
Area 1	Structures (Schedule 10, Section 13) - Retaining Walls	Wall Product W1.07: Area 1, Walls W1.34, W1.35, W1.36, 30% Design Submittal, with Draft Foundation Design Report	W1.07.10	Acceptance	Following Concept Plan Submittal.	Wall Package W1.07: Area 1, Walls W1.34, W1.35, W1.36, 30% Design Submittal, including G1.27.20	W1.07.91
Area 1	Structures (Schedule 10, Section 13) - Retaining Walls	Wall Product W1.07: Area 1, Walls W1.34, W1.35, W1.36, 100% Design Submittal, with Design calculations and Design-Check calculations, Foundation Design Report	W1.07.20	Acceptance	Following 30% Design Submittal	Wall Package W1.07: Area 1, Walls W1.34, W1.35, W1.36, 100% Design Submittal, including G1.27.30	W1.07.92
Area 1	Structures (Schedule 10, Section 13) - Retaining Walls	Wall Product W1.07: Area 1, Walls W1.34, W1.35, W1.36, RFC Submittal	W1.07.30	Acceptance	Following 100% Design Submittal	Wall Package W1.07: Area 1, Walls W1.34, W1.35, W1.36, RFC Submittal	W1.07.93
Area 1	Structures (Schedule 10, Section 13) - Retaining Walls	Wall Product W1.08: Area 1, Walls W1.37, W1.38, W1.39, W1.40, Concept Plan Submittal, with Foundation Design Memo	W1.08.01	Acceptance	Prior to proceeding with the design plan packages	Wall Package W1.08: Area 1, Walls W1.37, W1.38, W1.39, W1.40, Concept Plan Submittal, including G1.28.10	W1.08.90
Area 1	Structures (Schedule 10, Section 13) - Retaining Walls	Wall Product W1.08: Area 1, Walls W1.37, W1.38, W1.39, W1.40, 30% Design Submittal, with Draft Foundation Design Report	W1.08.10	Acceptance	Following Concept Plan Submittal.	Wall Package W1.08: Area 1, Walls W1.37, W1.38, W1.39, W1.40, 30% Design Submittal, including G1.28.20	W1.08.91
Area 1	Structures (Schedule 10, Section 13) - Retaining Walls	Wall Product W1.08: Area 1, Walls W1.37, W1.38, W1.39, W1.40, 100% Design Submittal, with Design calculations and Design-Check calculations, Foundation Design Report	W1.08.20	Acceptance	Following 30% Design Submittal	Wall Package W1.08: Area 1, Walls W1.37, W1.38, W1.39, W1.40, 100% Design Submittal, including G1.28.30	W1.08.92
Area 1	Structures (Schedule 10, Section 13) - Retaining Walls	Wall Product W1.08: Area 1, Walls W1.37, W1.38, W1.39, W1.40, RFC Submittal	W1.08.30	Acceptance	Following 100% Design Submittal	Wall Package W1.08: Area 1, Walls W1.37, W1.38, W1.39, W1.40, RFC Submittal	W1.08.93
Area 1	Structures (Schedule 10, Section 13) - Retaining Walls	Wall Product W1.09: Area 1, Walls W1.41, W1.42, W1.43, W1.44, W1.44A, W1.45, W1.45A, W1.46, W1.47, Concept Plan Submittal, with Foundation Design Memo	W1.09.01	Acceptance	Prior to proceeding with the design plan packages	Wall Package W1.09: Area 1, Walls W1.41, W1.42, W1.43, W1.44, W1.44A, W1.45, W1.45A, W1.46, W1.47, Concept Plan Submittal, including G1.29.10	W1.09.90
Area 1	Structures (Schedule 10, Section 13) - Retaining Walls	Wall Product W1.09: Area 1, Walls W1.41, W1.42, W1.43, W1.44, W1.44A, W1.45, W1.45A, W1.46, W1.47, 30% Design Submittal, with Draft Foundation Design Report	W1.09.10	Acceptance	Following Concept Plan Submittal.	Wall Package W1.09: Area 1, Walls W1.41, W1.42, W1.43, W1.44, W1.44A, W1.45, W1.45A, W1.46, W1.47, 30% Design Submittal, including G1.29.20	W1.09.91
Area 1	Structures (Schedule 10, Section 13) - Retaining Walls	Wall Product W1.09: Area 1, Walls W1.41, W1.42, W1.43, W1.44, W1.44A, W1.45, W1.45A, W1.46, W1.47, 100% Design Submittal, with Design calculations and Design-Check calculations, Foundation Design Report	W1.09.20	Acceptance	Following 30% Design Submittal	Wall Package W1.09: Area 1, Walls W1.41, W1.42, W1.43, W1.44, W1.44A, W1.45, W1.45A, W1.46, W1.47, 100% Design Submittal, including G1.29.30	W1.09.92
Area 1	Structures (Schedule 10, Section 13) - Retaining Walls	Wall Product W1.09: Area 1, Walls W1.41, W1.42, W1.43, W1.44, W1.44A, W1.45, W1.45A, W1.46, W1.47, RFC Submittal	W1.09.30	Acceptance	Following 100% Design Submittal	Wall Package W1.09: Area 1, Walls W1.41, W1.42, W1.43, W1.44, W1.44A, W1.45, W1.45A, W1.46, W1.47, RFC Submittal	W1.09.93

			rerable neq		•		
Area 1	Structures (Schedule 10, Section 13) - Retaining Walls	Wall Product W1.10: Area 1, Walls W1.48, W1.49, W1.50, W1.50A, W1.51, W1.52, W1.52A, W1.53, W1.54, W1.55, Concept Plan Submittal, with Foundation Design Memo	W1.10.01	Acceptance	Prior to proceeding with the design plan packages	Wall Package W1.10: Area 1, Walls W1.48, W1.49, W1.50, W1.50A, W1.51, W1.52, W1.52A, W1.53, W1.54, W1.55, Concept Plan Submittal, including G1.30.10	W1.10.90
Area 1	Structures (Schedule 10, Section 13) - Retaining Walls	Wall Product W1.10: Area 1, Walls W1.48, W1.49, W1.50, W1.50A, W1.51, W1.52, W1.52A, W1.53, W1.54, W1.55, 30% Design Submittal, with Draft Foundation Design Report	W1.10.10	Acceptance	Following Concept Plan Submittal.	Wall Package W1.10: Area 1, Walls W1.48, W1.49, W1.50, W1.50A, W1.51, W1.52, W1.52A, W1.53, W1.54, W1.55, 30% Design Submittal, including G1.30.20	W1.10.91
Area 1	Structures (Schedule 10, Section 13) - Retaining Walls	Wall Product W1.10: Area 1, Walls W1.48, W1.49, W1.50, W1.50A, W1.51, W1.52, W1.52A, W1.53, W1.54, W1.55, 100% Design Submittal, with Design calculations and Design-Check calculations, Foundation Design Report	W1.10.20	Acceptance	Following 30% Design Submittal	Wall Package W1.10: Area 1, Walls W1.48, W1.49, W1.50, W1.50A, W1.51, W1.52, W1.52A, W1.53, W1.54, W1.55, 100% Design Submittal, including G1.30.30	W1.10.92
Area 1	Structures (Schedule 10, Section 13) - Retaining Walls	Wall Product W1.10: Area 1, Walls W1.48, W1.49, W1.50, W1.50A, W1.51, W1.52, W1.52A, W1.53, W1.54, W1.55, RFC Submittal	W1.10.30	Acceptance	Following 100% Design Submittal	Wall Package W1.10: Area 1, Walls W1.48, W1.49, W1.50, W1.50A, W1.51, W1.52, W1.52A, W1.53, W1.54, W1.55, RFC Submittal	W1.10.93
Area 2	Structures (Schedule 10, Section 13) - Retaining Walls	Wall Product W2.10: Area 2, Walls W2.01, W2.02, W2.03, W2.04, Concept Plan Submittal, with Foundation Design Memo	W2.10.01	Acceptance	Prior to proceeding with the design plan packages	Wall Package: Area 2, Walls W2.01, W2.02, W2.03, W2.04, Concept Plan Submittal, including G2.10.10	W2.10.90
Area 2	Structures (Schedule 10, Section 13) - Retaining Walls	Wall Product W2.10: Area 2, Walls W2.01, W2.02, W2.03, W2.04, 30% Design Submittal, with Draft Foundation Design Report	W2.10.10	Acceptance	Following Concept Plan Submittal.	Wall Package: Area 2, Walls W2.01, W2.02, W2.03, W2.04, 30% Design Submittal, including G2.10.20	W2.10.91
Area 2	Structures (Schedule 10, Section 13) - Retaining Walls	Wall Product W2.10: Area 2, Walls W2.01, W2.02, W2.03, W2.04, 100% Design Submittal, with Design calculations and Design-Check calculations, with Foundation Design Report	W2.10.20	Acceptance	Following 30% Design Submittal	Wall Package: Area 2, Walls W2.01, W2.02, W2.03, W2.04, 100% Design Submittal, including G2.10.30	W2.10.92
Area 2	Structures (Schedule 10, Section 13) - Retaining Walls	Wall Product W2.10: Area 2, Walls W2.01, W2.02, W2.03, W2.04, RFC Submittal	W2.10.30	Acceptance	Following 100% Design Submittal	Wall Package: Area 2, Walls W2.01, W2.02, W2.03, W2.04, RFC Submittal	W2.10.93
Area 2	Structures (Schedule 10, Section 13) - Retaining Walls	Wall Product W2.11: Area 2, Walls W2.05, W2.06, W2.07, W2.08, Concept Plan Submittal, with Foundation Design Memo	W2.11.01	Acceptance	Prior to proceeding with the design plan packages	Wall Package: Area 2, Walls W2.05, W2.06, W2.07, W2.08, Concept Plan Submittal, including G2.11.10	W2.11.90
Area 2	Structures (Schedule 10, Section 13) - Retaining Walls	Wall Product W2.11: Area 2, Walls W2.05, W2.06, W2.07, W2.08, 30% Design Submittal, with Draft Foundation Design Report	W2.11.10	Acceptance	Following Concept Plan Submittal.	Wall Package: Area 2, Walls W2.05, W2.06, W2.07, W2.08, 30% Design Submittal, including G2.11.20	W2.11.91
Area 2	Structures (Schedule 10, Section 13) - Retaining Walls	Wall Product W2.11: Area 2, Walls W2.05, W2.06, W2.07, W2.08, 100% Design Submittal, with Design calculations and Design-Check calculations, with Foundation Design Report	W2.11.20	Acceptance	Following 30% Design Submittal	Wall Package: Area 2, Walls W2.05, W2.06, W2.07, W2.08, 100% Design Submittal, including G2.11.30	W2.11.92
Area 2	Structures (Schedule 10, Section 13) - Retaining Walls	Wall Product W2.11: Area 2, Walls W2.05, W2.06, W2.07, W2.08, RFC Submittal	W2.11.30	Acceptance	Following 100% Design Submittal	Wall Package: Area 2, Walls W2.05, W2.06, W2.07, W2.08, RFC Submittal	W2.11.93
Area 2	Structures (Schedule 10, Section 13) - Retaining Walls	Wall Product W2.12: Area 2, Walls W2.09, W2.10, W2.11, W2.12, W2.13, W2.16, W2.18, Concept Plan Submittal, with Foundation Design Memo	W2.12.01	Acceptance	Prior to proceeding with the design plan packages	Wall Package: Area 2, Walls W2.09, W2.10, W2.11, W2.12, W2.13, W2.16, W2.18, Concept Plan Submittal, including G2.12.10	W2.12.90
Area 2	Structures (Schedule 10, Section 13) - Retaining Walls	Wall Product W2.12: Area 2, Walls W2.09, W2.10, W2.11, W2.12, W2.13, W2.16, W2.18, 30% Design Submittal, with Draft Foundation Design Report	W2.12.10	Acceptance	Following Concept Plan Submittal.	Wall Package: Area 2, Walls W2.09, W2.10, W2.11, W2.12, W2.13, W2.16, W2.18, 30% Design Submittal, including G2.12.20	W2.12.91
Area 2	Structures (Schedule 10, Section 13) - Retaining Walls	Wall Product W2.12: Area 2, Walls W2.09, W2.10, W2.11, W2.12, W2.13, W2.16, W2.18, 100% Design Submittal, with Design calculations and Design-Check calculations, with Foundation Design Report	W2.12.20	Acceptance	Following 30% Design Submittal	Wall Package: Area 2, Walls W2.09, W2.10, W2.11, W2.12, W2.13, W2.16, W2.18, 100% Design Submittal, including G2.12.30	W2.12.92
Area 2	Structures (Schedule 10, Section 13) - Retaining Walls	Wall Product W2.12: Area 2, Walls W2.09, W2.10, W2.11, W2.12, W2.13, W2.16, W2.18, RFC Submittal,	W2.12.30	Acceptance	Following 100% Design Submittal	Wall Package: Area 2, Walls W2.09, W2.10, W2.11, W2.12, W2.13, W2.16, W2.18, RFC Submittal	W2.12.93
Area 345	Structures (Schedule 10, Section 13) - Retaining Walls	Wall Product W3.10: Area 345, Walls W3.01, W3.02, W3.03, W3.04, Concept Plan Submittal, with Foundation Design Memo	W3.10.01	Acceptance	Prior to proceeding with the design plan packages	Wall Package: Area 345, Walls W3.01, W3.02, W3.03, W3.04, Concept Plan Submittal, including G3.10.10	W3.10.90
Area 345	Structures (Schedule 10, Section 13) - Retaining Walls	Wall Product W3.10: Area 345, Walls W3.01, W3.02, W3.03, W3.04, 30% Design Submittal, with Draft Foundation Design Report	W3.10.10	Acceptance	Following Concept Plan submittal.	Wall Package: Area 345, Walls W3.01, W3.02, W3.03, W3.04, 30% Design Submittal, including G3.10.20	W3.10.91
Area 345	Structures (Schedule 10, Section 13) - Retaining Walls	Wall Product W3.10: Area 345, Walls W3.01, W3.02, W3.03, W3.04, 100% Design Submittal, with Design calculations and Design-Check calculations, with Foundation Design Report	W3.10.20	Acceptance	Following 30% Design submittal	Wall Package: Area 345, Walls W3.01, W3.02, W3.03, W3.04, 100% Design Submittal, including G3.10.30	W3.10.92
Area 345	Structures (Schedule 10, Section 13) - Retaining Walls	Wall Product W3.10: Area 345, Walls W3.01, W3.02, W3.03, W3.04, RFC Submittal	W3.10.30	Acceptance	Following 100% Design Submittal	Wall Package: Area 345, Walls W3.01, W3.02, W3.03, W3.04, RFC Submittal	W3.10.93
Area 345	Structures (Schedule 10, Section 13) - Retaining Walls	Wall Product W2.11: Area 345, Wall W5.01, Concept Plan Submittal, with Foundation Design Memo	W3.11.01	Acceptance	Prior to proceeding with the design plan packages	Wall Package: Area 345, Wall W5.01, Concept Plan Submittal, including G3.11.10	W2.11.90
Area 345	Structures (Schedule 10, Section 13) - Retaining Walls	Wall Product W2.11: Area 345, Wall W5.01, 30% Design Submittal, with Draft Foundation Design Report	W3.11.10	Acceptance	Following Concept Plan submittal.	Wall Package: Area 345, Wall W5.01, 30% Design Submittal, including G3.11.20	W2.11.91
Area 345	Structures (Schedule 10, Section 13) - Retaining Walls	Wall Product W2.11: Area 345, Wall W5.01, 100% Design Submittal, with Design calculations and Design-Check calculations, with Foundation Design Report	W3.11.20	Acceptance	Following 30% Design submittal	Wall Package: Area 345, Wall W5.01, 100% Design Submittal, including G3.11.30	W2.11.92

			crabic ricq	uncincints irac	8 =.01/		
Area 345	Structures (Schedule 10, Section 13) - Retaining Walls	Wall Product W3.11: Area 345, Wall W5.01, RFC Submittal	W3.11.30	Acceptance	Following 100% Design Submittal	Wall Package: Area 345, Wall W5.01, RFC Submittal	W2.11.93
Area 345	Structures (Schedule 10, Section 13) - Retaining Walls	Wall Product W2.12: Area 345, Wall W5.02, Concept Plan Submittal, with Foundation Design Memo	W3.12.01	Acceptance	Prior to proceeding with the design plan packages	Wall Package: Area 345, Wall W5.02, Concept Plan Submittal, including G3.12.10	W2.12.90
Area 345	Structures (Schedule 10, Section 13) - Retaining Walls	Wall Product W2.12: Area 345, Wall W5.02, 30% Design Submittal, with Draft Foundation Design Report	W3.12.10	Acceptance	Following Concept Plan submittal.	Wall Package: Area 345, Wall W5.02, 30% Design Submittal, including G3.12.20	W2.12.91
Area 345	Structures (Schedule 10, Section 13) - Retaining Walls	Wall Product W2.12: Area 345, Wall W5.02, 100% Design Submittal, with Design calculations and Design-Check calculations, with Foundation Design Report	W3.12.20	Acceptance	Following 30% Design submittal	Wall Package: Area 345, Wall W5.02, 100% Design Submittal, including G3.12.30	W2.12.92
Area 345	Structures (Schedule 10, Section 13) - Retaining Walls	Wall Product W3.12: Area 345, Wall W5.02, RFC Submittal	W3.12.30	Acceptance	Following 100% Design Submittal	Wall Package: Area 345, Wall W5.02, RFC Submittal,	W2.12.93
Area 1	Landscaping and Aesthetics (Schedule 10, Section 14)	Landscape Product L1.10: Area 1, Existing Landscape Site Inventory, Draft Submittal	L1.10.20	Acceptance		Landscape Package L1.10: Area 1, Existing Landscape Site Inventory, Draft Submittal	L1.10.92
Area 1	Landscaping and Aesthetics (Schedule 10, Section 14)	Landscape Product L1.10: Area 1, Existing Landscape Site Inventory, Final Submittal	L1.10.30	Acceptance	Prior to issuance of NTP 2	Landscape Package L1.10: Area 1, Existing Landscape Site Inventory, Final Submittal	L1.10.93
Area 1	Landscaping and Aesthetics (Schedule 10, Section 14)	Landscape Product L1.20: Area 1, Preliminary Landscape Plans, except Cover Area, 100% Design Submittal	L1.20.20	Acceptance		Landscape Package L1.20: Area 1, Preliminary Landscape Plans, except Cover Area, 100% Design Submittal	L1.20.92
Area 1	Landscaping and Aesthetics (Schedule 10, Section 14)	Landscape Product L1.20: Area 1, Final Landscape Plans, except Cover Area, RFC Submittal	L1.20.30	Acceptance	Prior to RFC Documents	Landscape Package L1.20: Area 1, Final Landscape Plans, except Cover Area, RFC Submittal	L1.20.93
Area 1	Landscaping and Aesthetics (Schedule 10, Section 14)	Landscape Product L1.90: Area 1, Landscape and Aesthetic As-Built Plans and Documents	L1.90.30	Acceptance	Prior to Final Acceptance	Landscape Package L1.90: Area 1, Landscape and Aesthetic As-Built Plans	L1.90.93
Area 2	Landscaping and Aesthetics (Schedule 10, Section 14)	Landscape Product L2.10: Area 2, Existing Landscape Site Inventory, Draft Submittal	L2.10.20	Acceptance		Landscape Package L2.10: Area 2, Existing Landscape Site Inventory, Draft Submittal	L2.10.92
Area 2	Landscaping and Aesthetics (Schedule 10, Section 14)	Landscape Product L2.10: Area 2, Existing Landscape Site Inventory, Final Submittal	L2.10.30	Acceptance	Prior to issuance of NTP 2	Landscape Package L2.10: Area 2, Existing Landscape Site Inventory, Final Submittal	L2.10.93
Area 2	Landscaping and Aesthetics (Schedule 10, Section 14)	Landscape Product L2.20: Area 2, Final Landscape Plans, 100% Design Submittal	L2.20.20	Acceptance		Landscape Package L2.20: Area 2, Preliminary Landscape Plans, 100% Design Submittal	L2.20.92
Area 2	Landscaping and Aesthetics (Schedule 10, Section 14)	Landscape Product L2.20: Area 2, Final Landscape Plans, RFC Submittal	L2.20.30	Acceptance	Prior to RFC Documents	Landscape Package L2.20: Area 2, Final Landscape Plans, RFC Submittal	L2.20.93
Area 2	Landscaping and Aesthetics (Schedule 10, Section 14)	Landscape Product L2.90: Area 2, Landscape and Aesthetic As-Built Plans and Documents	L2.90.30	Acceptance	Prior to Final Acceptance	Landscape Package L2.90: Area 2, Landscape and Aesthetic As-Built Plans	L2.90.93
Area 345	Landscaping and Aesthetics (Schedule 10, Section 14)	Landscape Product L3.10: Area 345, Existing Landscape Site Inventory, Draft Submittal	L3.10.20	Acceptance		Landscape Package L3.10: Area 345, Existing Landscape Site Inventory, Draft Submittal	L3.10.92
Area 345	Landscaping and Aesthetics (Schedule 10, Section 14)	Landscape Product L3.10: Area 345, Existing Landscape Site Inventory, Final Submittal	L3.10.30	Acceptance	Prior to issuance of NTP 2	Landscape Package L3.10: Area 345, Existing Landscape Site Inventory, Final Submittal	L3.10.93
Area 345	Landscaping and Aesthetics (Schedule 10, Section 14)	Landscape Product L3.20: Area 345, Preliminary Landscape Plans, 100% Design Submittal	L3.20.20	Acceptance		Landscape Package L3.20 : Area 345, Preliminary Landscape Plans, 100% Design Submittal	L3.20.92
Area 345	Landscaping and Aesthetics (Schedule 10, Section 14)	Landscape Product L3.20: Area 345, Final Landscape Plans, RFC Submittal	L3.20.30	Acceptance	Prior to RFC Documents	Landscape Package L3.20: Area 345, Final Landscape Plans, RFC Submittal	L3.20.93
Area 345	Landscaping and Aesthetics (Schedule 10, Section 14)	Landscape Product L3.90: Area 345, Landscape and Aesthetic As-Built Plans and Documents	L3.90.30	Acceptance	Prior to Final Acceptance	Landscape Package L3.90: Area 345, Landscape and Aesthetic As-Built Plans	L3.90.93
Corridor Wide	Landscaping and Aesthetics (Schedule 10, Section 14)	Landscape Product LC.20: Corridor Wide, Preliminary Landscape Plans, 30% Design Submittal	LC.20.10	Acceptance	Prior to Final Landscape Plan Submittal	Landscape Package LC.20: Corridor Wide, Preliminary Landscape Plans, 30% Design Submittal	LC.20.91
Corridor Wide	Landscaping and Aesthetics (Schedule 10, Section 14)	Landscape Product LC.30: Corridor Wide, Landscape Maintenance Plan, Final Submittal	LC.30.30	Information	Prior to Final Acceptance	Landscape Package: Corridor Wide, Landscape Maintenance Plan	LC.30.93
Corridor Wide	Landscaping and Aesthetics (Schedule 10, Section 14)	Landscape Product LC.40: Corridor Wide, Certificate of Compliance for Imported Topsoil	LC.40.30	Information	Prior to hauling topsoil to the Project.	Landscape Package: Corridor Wide, Certificate of Compliance for Imported Topsoil	LC.40.93

		(uncincints irac	3 - 4,		
Cover Tunnel Area	Landscaping and Aesthetics (Schedule 10, Section 14)	Landscape Product LT.10: Cover Tunnel Area, Cover and Swansea Elementary School Outdoor Planning Areas 1 and 2, Preliminary Landscape and Aesthetic Plans, 30% Design Submittal	LT.10.10	Acceptance		Landscape Package: Cover Tunnel Area, Preliminary Landscape and Aesthetic Plans, 30% Design Submittal	LT.10.91
Cover Tunnel Area	Landscaping and Aesthetics (Schedule 10, Section 14)	Landscape Product LT.10: Cover Tunnel Area, Cover and Swansea Elementary School Outdoor Planning Areas 1 and 2, Final Landscape and Aesthetic Plans, 100% Design Submittal	LT.10.20	Acceptance	Prior to RFC Documents	Landscape Package: Cover Tunnel Area, Landscape and Aesthetic Plans, 100% Design Submittal	LT.10.92
Cover Tunnel Area	Landscaping and Aesthetics (Schedule 10, Section 14)	Landscape Product LT.10: Cover Tunnel Area, Cover and Swansea Elementary School Outdoor Planning Areas 1 and 2, Landscape and Aesthetic Plans, RFC Submittal	LT.10.30	Acceptance		Landscape Package: CoverTunnel Area, Landscape and Aesthetic Plans, RFC Submittal	LT.10.93
Cover Tunnel Area	Landscaping and Aesthetics (Schedule 10, Section 14)	Landscape Product LT.20: Cover Tunnel Area, Cover and Swansea Elementary School, Preliminary Concessions/Restroom and Maintenance Building Plans, 30% Design Submittal	LT.20.10	Acceptance		Landscape Package: Cover Tunnel Area, Cover and Swansea Elementary School, Preliminary Building Plans, 30% Design Submittal	LT.20.91
Cover Tunnel Area	Landscaping and Aesthetics (Schedule 10, Section 14)	Landscape Product LT.20: Cover Tunnel Area, Cover and Swansea Elementary School, Final Concessions/Restroom and Maintenance Building Plans, 100% Design Submittal	LT.20.20	Acceptance	Prior to RFC Documents	Landscape Package: Cover Tunnel Area, Cover and Swansea Elementary School, Building Plans, 100% Design Submittal	LT.20.92
Cover Tunnel Area	Landscaping and Aesthetics (Schedule 10, Section 14)	Landscape Product LT.20: Cover Tunnel Area, Cover and Swansea Elementary School, Concessions/Restroom and Maintenance Building Plans, RFC Submittal	LT.20.30	Acceptance		Landscape Package: Cover Tunnel Area, Cover and Swansea Elementary School, Final Building Plans, RFC Submittal	LT.20.93
Corridor Wide	(Schedule 17) Environmental	Environmental Product EC.01: Environmental Compliance Work Plan ("ECWP"), Draft Submittal	EC.01.20	Approval (or Acceptance, but only with respect to any discipline specific management plan incorporated therein that requires Acceptance and not Approval in accordance with this Table Approval (or	Prior to issuance of NTP2 and annually thereafter in accordance with <u>Section 2.1.3</u> of this <u>Schedule 17</u>	Environmental Package EC.01: Environmental Compliance Work Plan ("ECWP")	EC.01.92
Corridor Wide	(Schedule 17) Environmental	Environmental Product EC.01: Environmental Compliance Work Plan ("ECWP"), Final Submittal	EC.01.30	Acceptance, but only with respect to any discipline specific management plan incorporated	Prior to issuance of NTP2 and annually thereafter in accordance with <u>Section 2.1.3</u> of this <u>Schedule 17</u>	Environmental Package EC.01: Environmental Compliance Work Plan ("ECWP")	EC.01.93
Corridor Wide	(Schedule 17) Environmental	Environmental Product EC.02: Environmental Status Report ("ESR")	EC.02.30	Acceptance	10 Working Days following the end of the reporting period (Monthly during the Construction Periods; quarterly during the Operating Period)		EC.02.93
Corridor Wide	(Schedule 17) Environmental	Environmental Product EC.03: Mitigation Completion Report, Draft Submittal	EC.03.20	Acceptance	Prior to Final Acceptance	Environmental Package EC.03: Mitigation Completion Report	EC.03.92
Corridor Wide	(Schedule 17) Environmental	Environmental Product EC.03: Mitigation Completion Report, Final Submittal	EC.03.30	Acceptance	Prior to Final Acceptance	Environmental Package EC.03: Mitigation Completion Report	EC.03.93
Corridor Wide	(Schedule 17) Environmental	Environmental Product EC.04: Environmental Compliance and Mitigation Training Program, Draft Submittal	EC.04.20	Acceptance	60 Calendar Days following issuance of NTP1	Environmental Package EC.04: Environmental Compliance and Mitigation Training Program	EC.04.92
Corridor Wide	(Schedule 17) Environmental	Environmental Product EC.04: Environmental Compliance and Mitigation Training Program, Final Submittal	EC.04.30	Acceptance	60 Calendar Days following issuance of NTP1 Prior to issuance of NTP2;	Environmental Package EC.04: Environmental Compliance and Mitigation Training Program Environmental Package EC.05:	EC.04.93
Corridor Wide	(Schedule 17) Environmental	Environmental Product EC.05: Environmental Compliance and Mitigation Training Program Annual Update and Report, Draft Submittal	EC.05.20	Acceptance	annually, 30 Calendar Days after the end of the reporting period	Environmental Compliance and Mitigation Training Program Annual Update and Report	EC.05.92
Corridor Wide	(Schedule 17) Environmental	Environmental Product EC.05: Environmental Compliance and Mitigation Training Program Annual Update and Report, Final Submittal	EC.05.30	Acceptance	Prior to issuance of NTP2; annually, 30 Calendar Days after the end of the reporting period	Environmental Package EC.05: Environmental Compliance and Mitigation Training Program Annual Update and Report	EC.05.93
Corridor Wide	(Schedule 17) Environmental	Environmental Product EC.06: Air Quality Monitoring, Maintenance, and Mitigation Plan ("AQ3MP"), Draft Submittal	EC.06.20	Acceptance	Prior to issuance of NTP2, updated annually	Environmental Package EC.06: Air Quality Monitoring, Maintenance, and Mitigation Plan ("AQ3MP")	EC.06.92
Corridor Wide	(Schedule 17) Environmental	Environmental Product EC.06: Air Quality Monitoring, Maintenance, and Mitigation Plan ("AQ3MP"), Final Submittal	EC.06.30	Acceptance	Prior to issuance of NTP2, updated annually	Environmental Package EC.06: Air Quality Monitoring, Maintenance, and Mitigation Plan ("AQ3MP")	EC.06.93
Corridor Wide	(Schedule 17) Environmental	Environmental Product EC.07: Proposed Locations of PM- 10 Monitors	EC.07.30	Acceptance	Two weeks prior to operating the monitor	Environmental Package EC.07: Proposed Locations of PM-10 Monitors	EC.07.93
Corridor Wide	(Schedule 17) Environmental	Environmental Product EC.08: Environmental Approvals (all)	EC.08.30	Information	Per the requirements of Environmental Law and this Agreement	Environmental Package EC.08: Environmental Approvals (all)	EC.08.93

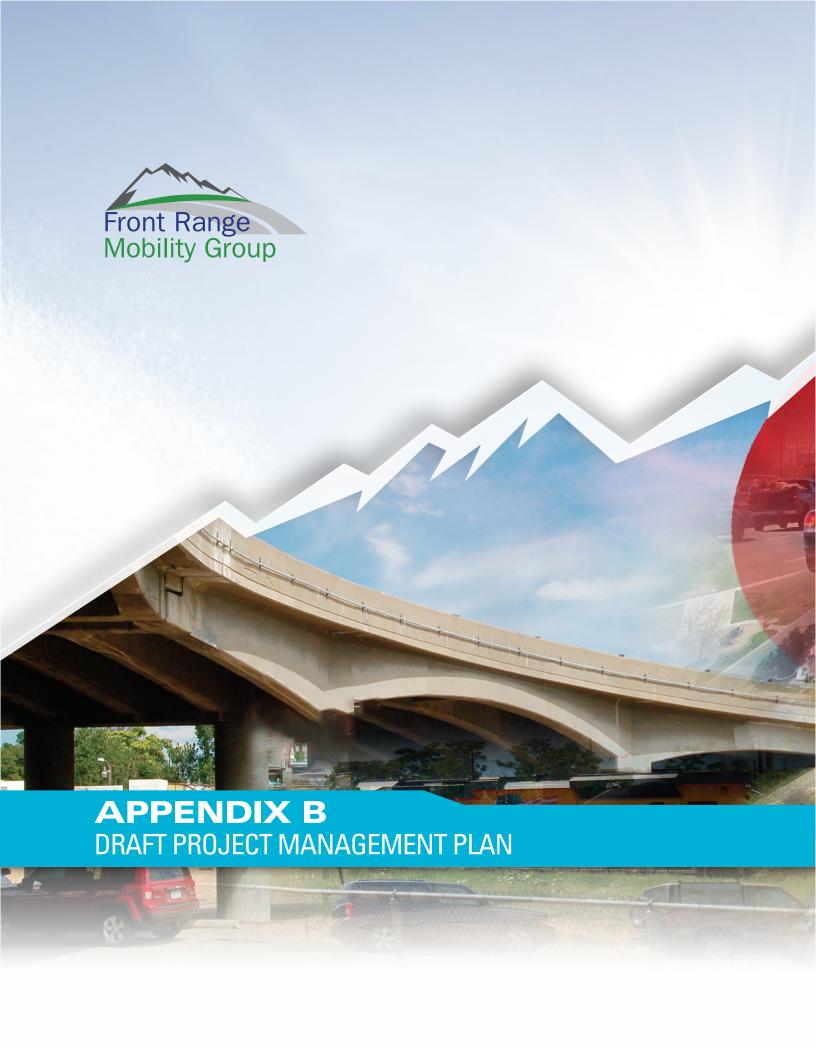
Corridor Wide	(Schedule 17) Environmental	Environmental Product EC.09: Migratory Bird Nest Survey	EC.09.30	Information	Prior to impacting existing structures or vegetation that may contain active bird nests and prior to specific activities (e.g., clearing), consistent with CDOT and CPW guidance and policy	Environmental Package EC.09: Migratory Bird Nest Survey	EC.09.93
Corridor Wide	(Schedule 17) Environmental	Environmental Product EC.10: Preliminary Noise Technical Reports	EC.10.30	Acceptance	Prior to conducting Benefited Receptor Preference Survey	Environmental Package EC.10: Preliminary Technical Noise Report	EC.10.93
Corridor Wide	(Schedule 17) Environmental	Environmental Product EC.11: Benefited Receptor Preference Survey supporting material	EC.11.30	Approval		Environmental Package EC.11: Benefited Receptor Preference Survey supporting	EC.11.93
Corridor Wide	(Schedule 17) Environmental	Environmental Product EC.12: Final Noise Technical Reports	EC.12.30	Acceptance	Preference Survey Prior to issuance of RFC Documents and at the time of any update required pursuant to Section 11.3.5 of this Schedule 17	material Environmental Package EC.12: Final Noise Technical Report	EC.12.93
Corridor Wide	(Schedule 17) Environmental	Environmental Product EC.13: Construction Noise Mitigation and Monitoring Plan ("CNMMP"), Draft Submittal	EC.13.20	Acceptance	Prior to issuance of NTP2, updated annually	Environmental Package EC.13: Construction Noise Mitigation and Monitoring Plan ("CNMMP")	EC.13.92
Corridor Wide	(Schedule 17) Environmental	Environmental Product EC.13: Construction Noise Mitigation and Monitoring Plan ("CNMMP"), Final Submittal	EC.13.30	Acceptance	Prior to issuance of NTP2, updated annually	Environmental Package EC.13: Construction Noise Mitigation and Monitoring Plan ("CNMMP")	EC.13.93
Corridor Wide	(Schedule 17) Environmental	Environmental Product EC.14: Paleontological Annual Reports, Draft Submittal	EC.14.20	Acceptance	Annually, 60 Calendar Days after the end of the reporting period	Environmental Package EC.14: Paleontological Annual Reports	EC.14.92
Corridor Wide	(Schedule 17) Environmental	Environmental Product EC.14: Paleontological Annual Reports, Final Submittal	EC.14.30	Acceptance	Annually, 60 Calendar Days after the end of the reporting period	Environmental Package EC.14: Paleontological Annual Reports	EC.14.93
Corridor Wide	(Schedule 17) Environmental	Environmental Product EC.15: Paleontological Summary Report, Draft Submittal	EC.15.20	Acceptance	60 Calendar Days after earthwork is completed	Environmental Package EC.15: Paleontological Summary Report	EC.15.92
Corridor Wide	(Schedule 17) Environmental	Environmental Product EC.15: Paleontological Summary Report, Final Submittal	EC.15.30	Acceptance	60 Calendar Days after earthwork is completed	Environmental Package EC.15: Paleontological Summary Report	EC.15.93
Corridor Wide	(Schedule 17) Environmental	Environmental Product EC.16: SB 40 Certification Application Product, Draft Submittal	EC.16.20	Approval	Prior to construction work in SB 40 area	Environmental Package EC.16: SB 40 Certification Application Product	EC.16.92
Corridor Wide	(Schedule 17) Environmental	Environmental Product EC.16: SB 40 Certification Application Product, Final Submittal	EC.16.30	Approval	Prior to construction work in SB 40 area	Environmental Package EC.16: SB 40 Certification Application Product	EC.16.93
Corridor Wide	(Schedule 17) Environmental	Environmental Product EC.17: Integrated Noxious Weed Management Plan ("INWMP"), Draft Submittal	EC.17.20	Acceptance	Prior to issuance of NTP2, updated annually	Environmental Package EC.17: Integrated Noxious Weed Management Plan	EC.17.92
Corridor Wide	(Schedule 17) Environmental	Environmental Product EC.17: Integrated Noxious Weed Management Plan ("INWMP"), Final Submittal	EC.17.30	Acceptance	Prior to issuance of NTP2, updated annually	("INWMP") Environmental Package EC.17: Integrated Noxious Weed Management Plan	EC.17.93
Corridor	(Schedule 17)	Environmental Product EC.18: Wetland Finding Report (if	EC.18.20	Approval	Prior to impacting wetlands	("INWMP") Environmental Package EC.18: Wetland	EC.18.92
Wide Corridor	Environmental (Schedule 17)	required), Draft Submittal Environmental Product EC.18: Wetland Finding Report (if	EC.18.30	Approval	Prior to impacting wetlands	Finding Report (if required) Environmental Package EC.18: Wetland	EC.18.93
Wide Corridor	Environmental (Schedule 17)	required), Final Submittal Environmental Product EC.19: BTPD Management Plan,	EC.19.20	Acceptance	Prior to impacting BTPD	Finding Report (if required) Environmental Package EC.19: BTPD	EC.19.92
Wide Corridor Wide	Environmental (Schedule 17) Environmental	Draft Submittal Environmental Product EC.19: BTPD Management Plan, Final Submittal	EC.19.30	Acceptance	Prior to impacting BTPD	Management Plan Environmental Package EC.19: BTPD Management Plan	EC.19.93
Corridor Wide	(Schedule 17) Environmental	Environmental Product EC.21: Materials Management Plan	EC.21.20	Approval	Prior to issuance of NTP2, updated annually	Management vian Environmental Package EC.21: Materials Management Plan ("MMP"), including any changes relative to the Preliminary Draft Beneficial Reuse and Materials Management Plan	EC.21.92
Corridor Wide	(Schedule 17) Environmental	Environmental Product EC.21: Materials Management Plan ("MMP"), including any changes relative to the Beneficial Reuse and Materials Management Plan, Draft Submittal	EC.21.30	Approval	Prior to issuance of NTP2, updated annually	Environmental Package EC.21: Materials Management Plan ("MMP"), including any changes relative to the Preliminary Draft Beneficial Reuse and Materials Management Plan	EC.21.93
Corridor Wide	(Schedule 17) Environmental	Environmental Product EC.22: Long-Term Clean Up Plan(s), Draft Submittal	EC.22.20	Acceptance	As and when required pursuant to <u>Section 23.9</u> of this <u>Schedule 17</u>	Environmental Package EC.22: Long- Term Clean Up Plan(s)	EC.22.92
Corridor Wide	(Schedule 17) Environmental	Environmental Product EC.22: Long-Term Clean Up Plan(s), Final Submittal	EC.22.30	Acceptance	As and when required pursuant to <u>Section 23.9</u> of this <u>Schedule 17</u>	Environmental Package EC.22: Long- Term Clean Up Plan(s)	EC.22.93
Corridor Wide	(Schedule 17) Environmental	Environmental Product EC.23: Sampling and Analysis Plan ("SAP"), Draft Submittal	EC.23.20	Approval	Prior to issuance of NTP2, updated annually	Environmental Package EC.23: Sampling and Analysis Plan ("SAP")	EC.23.92
Corridor Wide	(Schedule 17) Environmental	Environmental Product EC.23: Sampling and Analysis Plan ("SAP"), Final Submittal	EC.23.30	Approval	Prior to issuance of NTP2, updated annually	Environmental Package EC.23: Sampling and Analysis Plan ("SAP")	EC.23.93
Corridor	(Schedule 17)	Environmental Product EC.24: Residential Soils Sampling	EC.24.20	Acceptance	Prior to issuance of NTP2,	Environmental Package EC.24:	EC.24.92
Wide Corridor	Environmental (Schedule 17)	Plan, Draft Submittal Environmental Product EC.24: Residential Soils Sampling	EC.24.30	Acceptance	updated annually Prior to issuance of NTP2,	Residential Soils Sampling Plan Environmental Package EC.24:	EC.24.93
Wide Corridor	Environmental (Schedule 17)	Plan, Final Submittal Environmental Product EC.25: Health and Safety Plan	EC.25.20	Acceptance	updated annually Prior to issuance of NTP2,	Residential Soils Sampling Plan Environmental Package EC.25: Health	EC.25.92
Wide Corridor	Environmental (Schedule 17)	("HASP"), Draft Submittal Environmental Product EC.25: Health and Safety Plan			updated annually Prior to issuance of NTP2,	and Safety Plan ("HASP") Environmental Package EC.25: Health	
Wide	Environmental	("HASP"), Final Submittal	EC.25.30	Acceptance	updated annually	and Safety Plan ("HASP") Environmental Package EC.26: Spill	EC.25.93
Corridor Wide	(Schedule 17) Environmental	Environmental Product EC.26: Spill Prevention Control and Countermeasures Plan ("SPCC Plan"), Draft Submittal	EC.26.20	Acceptance	Prior to issuance of NTP2, updated annually	Prevention Control and Countermeasures Plan ("SPCC Plan") Environmental Package EC.26: Spill	EC.26.92
Corridor Wide	(Schedule 17) Environmental	Environmental Product EC.26: Spill Prevention Control and Countermeasures Plan ("SPCC Plan"), Final Submittal	EC.26.30	Acceptance	Prior to issuance of NTP2, updated annually	Prevention Control and Countermeasures Plan ("SPCC Plan")	EC.26.93
Corridor Wide	(Schedule 17) Environmental	Environmental Product EC.27: Structure Survey Assessment Plan ("SSAP") (Project-wide document), Draft Submittal	EC.27.20	Acceptance	Prior to the demolition of any structure or other relevant components of the Project	Environmental Package EC.27: Structure Survey Assessment Plan ("SSAP") (Project-wide document)	EC.27.92

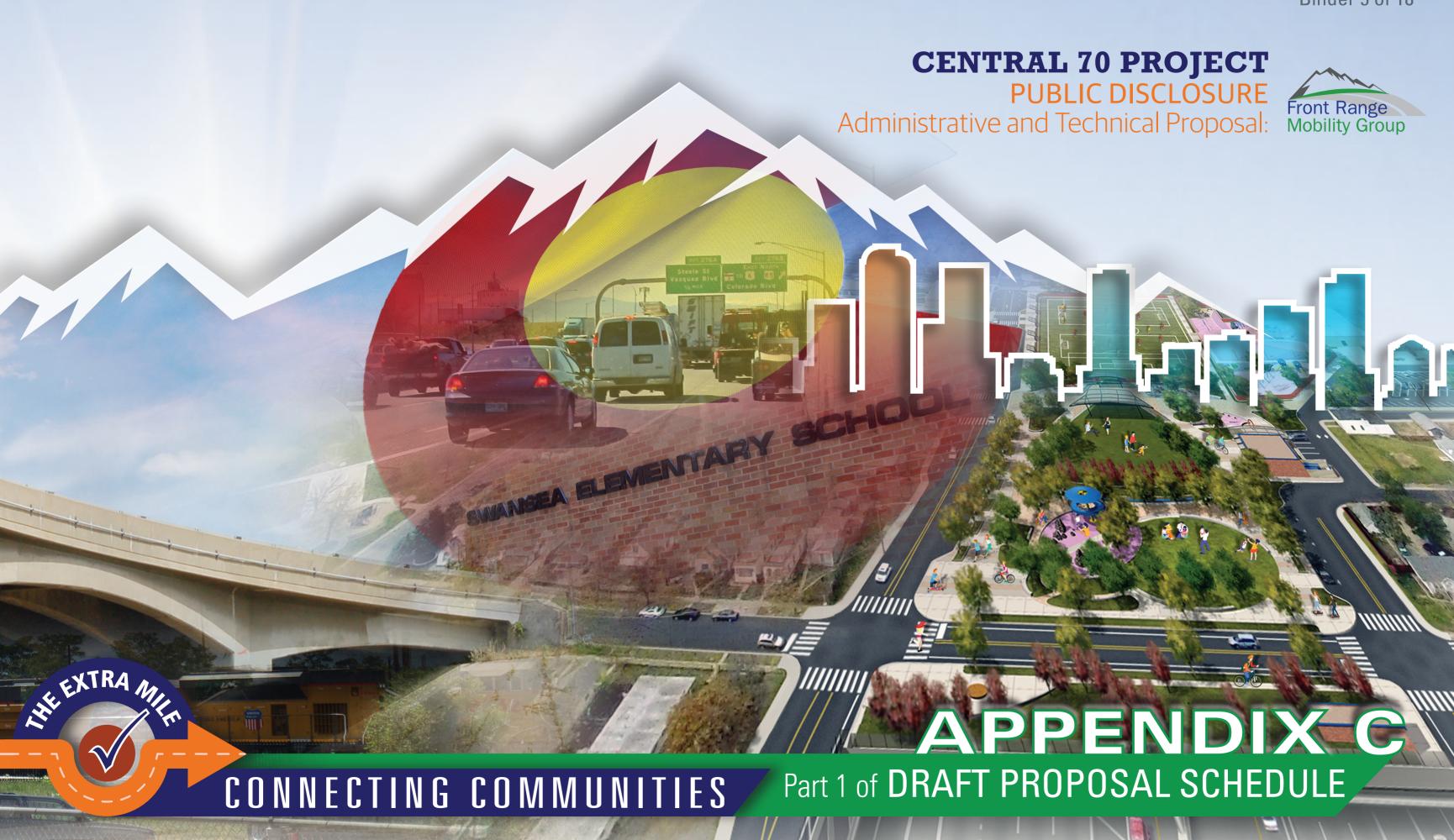
Corridor Wide	(Schedule 17) Environmental	Environmental Product EC.27: Structure Survey Assessment Plan ("SSAP") (Project-wide document), Final Submittal	EC.27.30	Acceptance	Prior to the demolition of any structure or other relevant components of the Project	Environmental Package EC.27: Structure Survey Assessment Plan ("SSAP") (Project-wide document)	EC.27.93
Corridor Wide	(Schedule 17) Environmental	Environmental Product EC.28: Structure Survey Assessment Report ("SSAR") (per parcel or structure), Draft Submittal	EC.28.20	Acceptance	Prior to the demolition of any structure	Environmental Package EC.28: Structure Survey Assessment Report ("SSAR") (per parcel or structure)	EC.28.92
Corridor Wide	(Schedule 17) Environmental	Environmental Product EC.28: Structure Survey Assessment Report ("SSAR") (per parcel or structure), Final Submittal	EC.28.30	Acceptance	Prior to the demolition of any structure	Environmental Package EC.28: Structure Survey Assessment Report ("SSAR") (per parcel or structure)	EC.28.93
Corridor Wide	(Schedule 17) Environmental	Environmental Product EC.29: Structure Survey Completion Report ("SSCR") (per parcel or structure), Draft Submittal	EC.29.20	Acceptance	Within 30 Calendar Days after completion of abatement activities.	Environmental Package EC.29: Structure Survey Completion Report ("SSCR") (per parcel or structure)	EC.29.92
Corridor Wide	(Schedule 17) Environmental	Environmental Product EC.29: Structure Survey Completion Report ("SSCR") (per parcel or structure), Final Submittal	EC.29.30	Acceptance	Within 30 Calendar Days after completion of abatement activities.	Environmental Package EC.29: Structure Survey Completion Report ("SSCR") (per parcel or structure)	EC.29.93
Corridor Wide	(Schedule 17) Environmental	Environmental Product EC.30: Import Materials Documentation, Draft Submittal	EC.30.20	Acceptance	Prior to bringing the materials onto the Site	Environmental Package EC.30: Import Materials Documentation	EC.30.92
Corridor	(Schedule 17)	Environmental Product EC.30: Import Materials	EC.30.30	Acceptance	Prior to bringing the materials	Environmental Package EC.30: Import	EC.30.93
Wide Corridor Wide	Environmental (Schedule 17) Environmental	Documentation, Final Submittal Environmental Product EC.31: Remedial Plan, Draft Submittal	EC.31.20	Acceptance	onto the Site As part of <u>Schedule 21</u> (Form of Supervening Event	Materials Documentation Environmental Package EC.31: Remedial Plan	EC.31.92
Corridor Wide	(Schedule 17) Environmental	Environmental Product EC.31: Remedial Plan, Final Submittal	EC.31.30	Acceptance	Submission) As part of Schedule 21 (Form of Supervening Event	Environmental Package EC.31: Remedial Plan	EC.31.93
Corridor Wide	(Schedule 17) Environmental	Environmental Product EC.32: Environmental Approval, Draft Submittal	EC.32.20	Approval	Submission) Prior to conducting Work where an Environmental Approval is required, including any Work that has not been approved in the ROD	Environmental Package EC.32: Environmental Approval	EC.32.92
Corridor Wide	(Schedule 17) Environmental	Environmental Product EC.32: Environmental Approval, Final Submittal	EC.32.30	Approval	Prior to conducting Work where an Environmental Approval is required, including any Work that has not been approved in the ROD	Environmental Package EC.32: Environmental Approval	EC.32.93
Corridor Wide	(Schedule 17) Environmental	Environmental Product EC.33: Monthly Statement of Recognized Hazardous Materials Management, Draft Submittal	EC.33.20	Acceptance	10 Working Days after the end of each month as per Section Error! Reference source not found. of this Schedule 17 10 Working Days after the end	Environmental Package EC.33: Monthly Statement of Recognized Hazardous Materials Management	EC.33.92
Corridor Wide	(Schedule 17) Environmental	Environmental Product EC.33: Monthly Statement of Recognized Hazardous Materials Management, Final Submittal	EC.33.30	Acceptance	of each month as per Section 23.15 of this Schedule 17, followed by submittal to CDPHF	Environmental Package EC.33: Monthly Statement of Recognized Hazardous Materials Management	EC.33.93
Corridor Wide	(Schedule 17) Environmental	Environmental Product EC.34: Recognized Hazardous Materials Management Completion Report, Draft Submittal	EC.34.20	Acceptance	60 Calendar Days after Substantial Completion	Environmental Package EC.34: Recognized Hazardous Materials Management Completion Report	EC.34.92
Corridor Wide	(Schedule 17) Environmental	Environmental Product EC.34: Recognized Hazardous Materials Management Completion Report, Final Submittal	EC.34.30	Acceptance	60 Calendar Days after Substantial Completion	Environmental Package EC.34: Recognized Hazardous Materials Management Completion Report	EC.34.93
Corridor Wide	(Schedule 17) Environmental	Environmental Product EC.35: Schedule of Planned Noxious Weed Management Activities	EC.35.30	Information	Monthly, five Calendar Days prior to the beginning of each month (March through October)	Environmental Package EC.35: Schedule of Planned Noxious Weed Management Activities	EC.35.93
Corridor Wide	(Schedule 17) Environmental	Environmental Product EC.36: Noxious Weed Survey and Summary of Treatment Activities Report, Draft Submittal	EC.36.20	Acceptance	Monthly, within 10 Working Days of the end of each month (March through October) during the Construction Period. Three times per year during the Operating Period.	Environmental Package EC.36: Noxious Weed Survey and Summary of Treatment Activities Report	EC.36.92
Corridor Wide	(Schedule 17) Environmental	Environmental Product EC.36: Noxious Weed Survey and Summary of Treatment Activities Report, Final Submittal	EC.36.30	Acceptance	Monthly, within 10 Working Days of the end of each month (March through October) during the Construction Period. Three times per year during the Operating Period.	Environmental Package EC.36: Noxious Weed Survey and Summary of Treatment Activities Report	EC.36.93
Corridor Wide	(Schedule 17) Environmental	Environmental Product EC.37: Protected Environmental Resources shown in all Plan Sets, Draft Submittals	EC.37.20	Acceptance	To be included with each 100% plan set submittal	Environmental Package EC.37: Protected Environmental Resources shown in all Plan Sets	EC.37.92
Corridor Wide	(Schedule 17) Environmental	Environmental Product EC.37: Protected Environmental Resources shown in all Plan Sets, Final Submittals	EC.37.30	Acceptance	To be included with each RFC submittal	Environmental Package EC.37: Protected Environmental Resources shown in all Plan Sets	EC.37.93
Corridor Wide	(Schedule 17) Environmental	Environmental Product EC.38: Asbestos, Lead-Based Paint and Regulated Materials Survey Report, Draft Submittal	EC.38.20	Acceptance	15 Working Days prior to demolition	Environmental Package EC.38: Asbestos, Lead-Based Paint and Regulated Materials Survey Report	EC.38.92
Corridor Wide	(Schedule 17) Environmental	Environmental Product EC.38: Asbestos, Lead-Based Paint and Regulated Materials Survey Report, Final Submittal	EC.38.30	Acceptance	15 Working Days prior to demolition	Environmental Package EC.38: Asbestos, Lead-Based Paint and Regulated Materials Survey Report	EC.38.93
Corridor Wide	(Schedule 17) Environmental	Environmental Product EC.39: Dewatering or Remediation Plan, Draft Submittal	EC.39.20	Acceptance	Prior to discharge as required by the permit	Environmental Package EC.39: Dewatering or Remediation Plan	EC.39.92
Corridor Wide	(Schedule 17) Environmental	Environmental Product EC.39: Dewatering or Remediation Plan, Final Submittal	EC.39.30	Acceptance	Prior to discharge as required by the permit	Environmental Package EC.39: Dewatering or Remediation Plan	EC.39.93
Corridor Wide	(Schedule 17) Environmental	Environmental Product EC.40: Summary Report of IQC Water Quality Documentation Audit	EC.40.30	Information	Monthly, within 7 Calendar Days of the end of the month.	Report of IQC Water Quality Documentation Audit	EC.40.93
Corridor	(Schedule 17)	Environmental Product EC.41: Diesel Non-road	EC.41.30	Information	Quarterly, within 10 Working Days of the end of the	Environmental Package EC.41: Diesel Non-road Construction Equipment	EC.41.93

DRTL (Deliverable Requirements Tracking List)

Corridor Wide	(Schedule 17) Environmental	Environmental Product EC.42: BTPD Management Plan, Draft Submittal	EC.42.20		Prior to conducting activities that could potentially impact BTPD, updated annually.	Environmental Package EC.42: BTPD Management Plan	EC.42.92
Corridor Wide	(Schedule 17) Environmental	Environmental Product EC.42: BTPD Management Plan, Final Submittal	EC.42.30	Acceptance	Prior to conducting activities that could potentially impact BTPD, updated annually.	Environmental Package EC.42: BTPD Management Plan	EC.42.93
Corridor Wide	(Schedule 17) Environmental	Environmental Product EC.43: Level II Historic Archival Photographs and Measured Drawings (One submission per resource), Draft Submittal	EC.43.20	Acceptance	10 Working Days prior to demolition or construction activities on affected parcels.	Environmental Package EC.43: Level II Historic Archival Photographs and Measured Drawings (One submission per resource)	EC.43.92
Corridor Wide	(Schedule 17) Environmental	Environmental Product EC.43: Level II Historic Archival Photographs and Measured Drawings (One submission per resource), Final Submittal	EC.43.30	Acceptance	lactivities on affected parcels.	Environmental Package EC.43: Level II Historic Archival Photographs and Measured Drawings (One submission per resource)	EC.43.93
Corridor Wide	(Schedule 17) Environmental	Environmental Product EC.44: Level II Historic Documentation for Submittal to SHPO (One submission per resource), Draft Submittal	EC.44.20	Acceptance	of the resource	Environmental Package EC.44: Level II Historic Documentation for Submittal to SHPO (One submission per resource)	EC.44.92
Corridor Wide	(Schedule 17) Environmental	Environmental Product EC.44: Level II Historic Documentation for Submittal to SHPO (One submission per resource), Final Submittal	EC.44.30	Acceptance	of the resource	Environmental Package EC.44: Level II Historic Documentation for Submittal to SHPO (One submission per resource)	EC.44.93
Corridor Wide	(Schedule 17) Environmental	Environmental Product EC.50: ATC 65 Environmental Re- Evaluation, Final Submittal	EC.50.30			Environmental Package EC.50: ATC 65 Environmental Re-Evaluation, Final Submittal	EC.50.93

Page 50 of 50 DRTL







Schedule Narrative Report

For Central 70 Project

Prepared By: Front Range Mobility Group



Central 70 Project Schedule Narrative Report

Document Owner:	Revision – 0	
Approved by:	Revision Date:	Review by:
Approved by:	Release Date: TBD	

Table of Contents

1. Introduction	1
2. Plan and Schedule to Achieve the Project Agreement and Objective of the Work	2
3. Method of Operation	4
4. Resources to be Employed	6
5. Time Frames	8
6. Design	9
7. Construction	10
8. Accomplishment of Specified Milestones	11
9. Resource Plan and Quantity of Resources	12
10 Conclusion	14

Front Range Mobility Group	Central 70 Project Schedule Narrative Report		
Document Owner:		Revision – 0	
Approved by:		Revision Date:	Review by:
Approved by:		Release Date: TBD	

List of Attachments

ATTACHMENT A: WBS as per Table 1 of Section 3.3, Schedule 8
ATTACHMENT B: Reviewable Deliverables Summary Schedule

ATTACHMENT C: Resource Plan

Front Range Mobility Group	Central 70 Project Schedule Narrative Report		
Document Owner:		Revision – 0	
Approved by:		Revision Date:	Review by:
Approved by:		Release Date: TBD	

Acronyms and Abbreviations

CDOT Colorado Department of Transportation

EB Eastbound

EIS Environmental Impact Statement
FHWA Federal Highway Administration
FRMG Front Range Mobility Group

ITS Intelligent Transportation System
O&M Operations and Maintenance
RFC Released for Construction

RRA Railroad Agreement
ROD Record of Decision
UPRR Union Pacific Railroad

WB Westbound

WBS Work Breakdown Structure

Front Range Mobility Group	Central 70 Project Schedule Narrative Report		
Document Owner:		Revision – 0	
Approved by:		Revision Date:	Review by:
Approved by:		Release Date: TBD	

1. Introduction

In 2003, the Federal Highway Administration (FHWA) and the Colorado Department of Transportation (CDOT) began preparation of an Environmental Impact Statement (EIS) for the I-70 Corridor from I-25 to Tower Road. As stated in the EIS: "The purpose of the project is to implement a transportation solution that improves safety, access, and mobility and address congestion on I-70 in the project area." Central 70 ("the Project"), which was defined as Phase 1 of the I-70 East project, was allowed to advance as a stand-alone project because the segment has logical termini and operates with independent utility. The Record of Decision (ROD), allowing the project to proceed to implementation, was signed on January 19, 2017.

Front Range Mobility Group's (FRMG's) Draft Schedule Narrative Report identifies plan and schedule for achieving the Project Agreement requirements and objectives for the Work, including methods of operation, resources, and time frames of the Central 70 Project (the Project). As set out in Schedule 8 of the Project Agreement, this report describes the corresponding means and methods used in development of the Project Schedule to ensure that the work activities, deliverables and final outcomes meet or exceed the goals and requirements defined.

FRMG developed a comprehensive Project Schedule covering all technical aspects required by the Project, using Primavera P6 scheduling software, and with collaboration of different disciplines created a realistic plan to build and track the Project progress. We have a proven history of safely delivering large, challenging projects on time and on budget, and has the expertise to manage and complete the required Project within the contract constraints.

The Draft Baseline Schedule was developed in accordance with the Instructions to Proposers and Section 3 of Schedule 8. As part of our draft Baseline Schedule, we have included:

- 1. FRMG Executive Level Summary
- 2. WBS Level IV roll up
- 3. WBS Level VI activities
- 4. electronic P6.xer copy

As part of its schedule development, FRMG considered seasonal and weather limitations, coordination with Utility Owners, Railroads, environmental concerns, right-of-way restrictions, traffic limitations, the Department and Local Agencies, and Subcontractor and Supplier resources.

FRMG will begin administration of the Project immediately after announcement of the Preferred Proposer (at-risk) as detailed in the schedule. NTP1, which allows design and testing and right-of-way investigation work authorized by the Department to begin, is scheduled for 11/3/17. NTP2, allowing for commencement of the construction and operations and maintenance (O&M) work, is scheduled for 2/2/18. Substantial Completion is 4/29/22, and Final Acceptance is 120 days later or 8/27/22.

A Schedule work plan will be submitted for Acceptance by the Department prior to issuance of NTP1 that will address all aspects of scheduling the Work, including assignment of responsibilities to positions within FRMG's organization.

Front Range Mobility Group	Central 70 Project Schedule Narrative Report		
Document Owner:		Revision – 0	
Approved by:		Revision Date:	Review by:
Approved by:		Release Date: TBD	

2. Plan and Schedule to Achieve the Project Agreement and Objective of the Work

FRMG's plan for construction is the result of design refinements, innovative technical concepts, construction methods and years of P3, design-build, and local construction experience. We developed our construction plan with the goal of optimizing the overall Project and minimizing impacts to the traveling public, the stakeholders and the community during construction. FRMG's plan will allow maintaining both directions of traffic on the existing viaduct for three years during construction, having all westbound (WB) lanes of the Lowered Section completely ready for WB traffic within approximately 36 months after NTP2 and having the entire I-70 mainline available for WB and eastbound (EB) traffic approximately 43 months after NTP2. Substantial completion will occur approximately 51 months after NTP2.

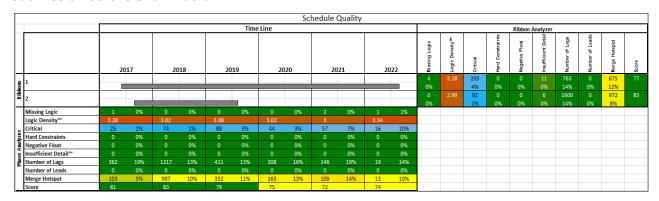
Our Draft Baseline Schedule was developed to address the most critical schedule elements of the Project, including coordination and review with the Union Pacific Railroad (UPRR), Utility Owners, and Local Roadway and CDOT Roadway restrictions. We begin Railroad construction only upon 100% bridge plan approval by UPRR per the Railroad Agreement (RRA), which is a critical activity in achieving Milestone 3 and our Baseline Substantial Completion Date. In addition, we have taken special consideration regarding the process and timing for Utility Relocations, including from execution of task orders to the start and end of all Utility Relocation Work.

We have identified all Closure restrictions within the Project Agreement and tied these to relevant activities to ensure full compliance with the Project Agreement in our draft Baseline Schedule. Our Schedule also integrates constraints related to timing and volume of Reviewable Deliverables, including with respect to the type (discipline) of each. In short, adequate timing and buffer for long lead items that impact our critical path will ensure that unforeseen issues and delay do not impact our ability to maintain our Key Milestones.

As discussed, the schedule was developed to contain all of the applicable details as specified in Section 3.3.7 of Schedule 8, including but not limited to float, division of the Work, logic ties, right-of-way, utilities, railroads, durations, milestones, permitting and governmental approvals, and maintenance of traffic. Additionally, FRMG includes a limited number of activities exceeding 30 Calendar Days, not including for long lead time material procurements, to best manage the Work (e.g., long runs of secant piles that must be constructed from end to end). Prior to finalizing the Baseline Schedule, including any guidance from the Department in a collaborative and open meeting format to review our approach, and as requested by the Department per Section 3.3.7.b (allowing for at least three workshop sessions), FRMG anticipates further detailing these activities as required and to best manage the overall quality of the schedule. FRMG will record Department feedback and develop action items that will be reflected in the final Baseline Schedule.

Front Range Mobility Group	l 70 Project ule Narrative Report	
Document Owner:	Revision – 0	
Approved by:	Revision Date:	Review by:
Approved by:	Release Date: TBD	

As an approach to managing the quality of the schedule, FRMG has utilized Acumen, an advanced analytics software, to analyze the draft schedule and give us insight for improving the quality of the Baseline Schedule. We will use this tool along with discussions with the Department to finalize the Baseline Schedule. A dashboard report of the analytic run as of the submission date is shown below.



This report analyzes the schedule for factors that include but are not limited to the following:

- Number of Lags. FRMG has minimized the use of lags, utilizing them only in the
 activities that are required as part of the logical sequence of work (e.g., excavation work
 laging the temporary shoring to allow for a continuous shoring operation). Lags were not
 used to suppress float.
- Logic Density, or Logic Redundancy. This metric calculates the average number of logic links per activity. An average of less than 2 indicates that there is logic missing within the schedule. An average greater than 4 indicates overly complex logic, with a high likelihood of redundant links. Therefore, Logic Density should be between 2 and 4. Currently, our proposed schedule is between these limits. However, FRMG is continuing to look for ways to improve the logic ties between predecessors and successors for activities and keep the realistic sequence of work in the schedule, thereby improving the quality of the schedule.
- **Float.** FRMG has applied the schedule requirement regarding float from the Project Agreement, Section 3.3.4.c, and has not used any schedule method to suppress it.

Front Range Mobility Group	Central 70 Project Schedule Narrative Report		
Document Owner:		Revision – 0	
Approved by:		Revision Date:	Review by:
Approved by:		Release Date: TBD	

3. Method of Operation

Within this section, FRMG has included the schedule structure summary. The onsite summary of construction work operations is described in Section 7 below.

Work Breakdown Structure (WBS)

As a basis for organizing all the Construction Work under the Project Agreement, FRMG has developed a WBS that conforms with Table 1 of Section 3.3, Schedule 8. Level I represents the I-70 East Program for the Department's use only. Level II is FRMG's highest level includes all design, construction, and O&M during construction fall below this level. Level III includes the breakdown of major components of the construction work. In addition, we have included the design component, to facilitate the evaluation of work progress. Level IV breaks down the major components of the construction work into 5 different Areas as defined in our Transportation Management Plan (TMP). Level V breaks down each Area into Phases and Level VI further breaks down each Phase into the Stages. Finally additional Levels break down the Stages into minor subcomponents and elements of work. See **Attachment A** for the detailed WBS as per Table 1 of Section 3.3, Schedule 8.

<u>Activities</u>

Activity IDs have been set up using logic to easily filter and sort specific types of work.

Durations

Duration and logic used for the schedule was developed utilizing quantities, historic production rates along with working sessions involving FRMG construction, subcontractors, material suppliers, estimating and design personnel. The results of these workshops were integrated into the approach for design packages, permitting approvals, government and third party agreements, procurement of material, and the construction activities.

Calendars

FRMG developed specific calendars to reflect realistic Work and accounted for standard holidays and expected adverse weather. The majority of the Work has been scheduled using 5 days per week (allowing makeup time on the weekends). FRMG will manage extended work hour durations to those activities which will advance the schedule and result in an overall benefit to the Project. The following describes each of the calendars used as part of the draft Baseline Schedule:

- C-70 5d Paving. Calendar used for asphalt paving activities in the schedule. FRMG
 has analyzed the weather conditions and paving placement specification and has
 developed a calendar to address this work. The calendar is block from December 1 to
 March 15 of each year.
- **C-70 5d w/Holidays.** Used for administrative activities in the Project. It accounts for 5 days per week (other than on a Holiday).
- C-70 5d Construction w/ Holidays & Weather Days. Used for common activities. It
 accounts for 5 days per week (other than on a Holiday) and block-outs for regional
 historically averaged weather events.

Front Range Mobility Group	Central 70 Project Schedule Narrative Report		
Document Owner:		Revision – 0	
Approved by:		Revision Date:	Review by:
Approved by:		Release Date: TBD	

- C-70 6d Construction w/ Holidays & Weather Days. Use for activities located in Clayton and Columbine structures. It account for 6 days per week (other than on a Holiday) and block-outs for regional historically averaged weather events.
- C-70 7d CDs. Used on cure activities and lead procurement items. It accounts for 7 days per week without holidays.
- **C-70 5 Day Calendar w/ Holidays.** Used in the design activities. Calendar is 5 days per week (other than on a Holiday).
- CSP 7 Day Calendar. Use in beginning of Review Milestones. Calendar is 7 days per week.

Activity Codes

In addition to Activity ID logic, we have added activity codes as part of our schedule development to help manage the schedule by being able to filter and present the information in an easier and more effective way (e.g. design review specialists, excavation, utilities, bridges, drainage etc.).

Front Range Mobility Group	Central 70 Project Schedule Narrative Report		
Document Owner:		Revision – 0	
Approved by:		Revision Date:	Review by:
Approved by:		Release Date: TBD	

4. Resources to be Employed

The draft Baseline Schedule has been resource loaded at the crew level, in which activities have been assigned a crew resource or design resource and allocated based upon historical production rates. We will manage the Baseline Schedule with respect to resources and activities, including its Subcontractors and Suppliers. Through the use of regular update meetings, we will identify potential schedule conflicts (for example, with Subcontractors, Utility Relocation Work, and design Work) and quickly mitigate them through the use of additional resources, work shifts, or resequencing of the Work.

FRMG requires all Subcontractors to develop, review, and agree to the resource loading in the Baseline schedule to ensure that the entire construction effort can be managed from an overall resourcing perspective.

FRMG will update the schedule with any approved scope changes during delivery and redistribute the appropriate resources along with a detailed breakdown of the Work. Resource histograms will be generated and shared with team members to track progress against the plan.

Schedule resourcing, defined and coded by type of work whether construction or design packages, is as follows:

RS-01 C70 Resource	ce Crews
Labor Resources C	Crews
SECANT	Secant/Tangent - Crew
PRJENG	Project Engineer
EARTH	Excavation/Embankment Crew
WALL	Precast Wall Panel Crew
LAND	Landscaping Crew/Sub
ELEC	Electrical Crew/Sub
STRP	Signing & Striping Sub
SEED	Seeding/Mulching Crew/Sub
COPE	Precast Wall Coping Crew
CIP	Cast-n-Place Concrete Sub/Crew
CSL	CSL Testing Sub/Crew
CPAVE	Concrete Paving Crew
APAVE	Asphalt Paving Crew
PIPE	Underground Utility Crew/Sub
DEMO	Demo Sub/Crew
FNCE	Chain-link Fence Sub/Crew
BRAIL	Slip Bridge Rail/Barrier Sub/Crew
MSE	MSE Wall Crew

Front Range Mobility Group	Central 70 Project Schedule Narrative Report		
Document Owner:		Revision – 0	
Approved by:		Revision Date:	Review by:
Approved by:		Release Date: TBD	

STRCT	Structures Crew
FLAT	Concrete Flatwork Sub/Crew
CRANE	Bridge Girder Crew
DRILL	Drilled Caisson/Shaft Sub/Crew
SUTLY	Shallow Utilities Sub/Crew
PILE	Drive Pile Sub/Crew
SOIL	Soil Nail Crew
TANGNT	Tangent Wall Sub/Crew
SILT	Install Temp Silt Fence / Erosion Control Measures - Sub/Crew
SHORE	Temp Shoring Crew
MOT	Maintenance of Traffic Crew/Sub
BASE	Aggregate Base Course Crew
REBAR	Rebar Tie Sub
PNT	Paint Crew/Sub
MECH	Mechanical/Ventilation Crew/Sub
SURV	Survey Crew/Sub

Central 70 Design S	quads
Resource ID	Resource Name
В	Bridge Structures
D	Drainage
F	Cover MEP
G	Geotechnical
	ITS & Tolling
L	Urban Design & Landscaping
M	Maintenance of Traffic
P-1	Roadway Pavements
R-1	Roadway
S	Other Structures
Т	Traffic
W	Retaining Wall Structures
X	Railroads

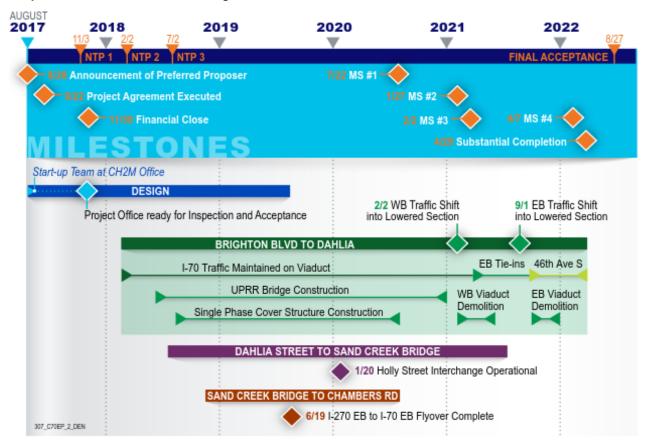
Front Range Mobility Group	Central 70 Project Schedule Narrative Report		
Document Owner:		Revision – 0	
Approved by:		Revision Date:	Review by:
Approved by:		Release Date: TBD	

5. Time Frames

Project Administration

As shown in the project summary graphic below, Project administration is anticipated to occur from the announcement of the Preferred Proposer to Final Acceptance. FRMG's Lead Scheduler will manage the integrated design and construction schedule, which will begin the day after the Preferred Proposer is announced.

Our team will continue planning and managing the project co-located temporarily in the pursuit office (CH2M) until the final Project office is ready within 30 days of NTP1. Administration of the Project Schedule will occur throughout the Construction Period.



Front Range Mobility Group	Central 70 Project Schedule Narrative Report		
Document Owner:		Revision – 0	
Approved by:		Revision Date:	Review by:
Approved by:		Release Date: TBD	

6. Design

Design Sequencing

Design is anticipated to occur over the first 24-month period of the Project and design packages for submittal have been integrated into our construction schedule. Design packages will be prioritized per critical schedule activities to facilitate early-work construction. Packages have been scheduled to avoid the concurrent review of five or more Reviewable Deliverables that require review by the same specialty expert. A Reviewable Deliverables Summary Schedule can be found in **Attachment B**.

The design team is organized in alignment with the construction program for Project areas and construction phases. The design schedule is built around discipline-specific tasks and times, and includes required submittal packages, QC process and review cycles. Design outputs are aligned with construction plans, with Released for Construction (RFC) deliveries to match start of work in the field.

Design activities within the schedule will be in close coordination with the construction team. Colocation, task force meetings, review comments will all help to keep the schedule activities in alignment.

If the design schedule is updated with input from the design teams regarding the status of their work tasks and it shows that a particular design submittal will be pushed beyond the planned due date, then design resources will be shifted to that submittal package to advance the work and keep the submittal date intact. We will focus on the critical path throughout the overall design process.

Front Range Mobility Group	Central 70 Project Schedule Narrative Report		
Document Owner:		Revision – 0	
Approved by:		Revision Date:	Review by:
Approved by:		Release Date: TBD	

7. Construction

Construction will last from NTP2 to Substantial Completion, and FRMG has broken the Project into five Areas for managing the Work:

- Area 1 (Brighton Blvd. to Dahlia St.): Feb. 2018 April 2022
- Area 2 (Dahlia St. to Sand Creek Bridge): July 2018 June 2021
- Areas 3-5 (Sand Creek Bridge to Chambers Rd.): Dec. 2018 July 2020

In Area 1, ATC 65 played a significant role in our construction planning, as it eliminated one entire phase of construction in the Lowered Section, optimizing the phasing of the Steele St./Vazquez Blvd. interchange. This also allows us to construct most cross-street bridges in the Area in a single phase and reduces the construction time in the vicinity of Swansea Elementary School. The first phase in Area 1 consists of constructing as much of the Lowered Section as possible while I-70 traffic remains on the existing viaduct. The Cover superstructure will be completed in this phase, along with the new UPRR bridge.

Once the WB I-70 lanes are complete, WB traffic will be shifted from the viaduct into the Lowered Section into its permanent location. In Area 1, Phase 2, the WB viaduct will be removed and the portion of the Lowered Section not completed in Phase 1 will be completed up to the limits of the EB viaduct. At this point, the EB lanes and temporary ramps will be constructed and traffic will be shifted from the EB viaduct into the EB lanes.

During the final stages of Phase 2, the EB viaduct will be removed and the remaining EB ramps and Lowered Section walls will be completed. 46th Avenue South will also be constructed at the end of this phase. Temporary ramps for WB and EB entrance to I-70 at Colorado Blvd. will be constructed to facilitate early bridge construction at this intersection. Construction of the new Holly St. diamond interchange will be required to complete tie-ins at Colorado Blvd., thus scheduled early in the overall construction timeframe.

Areas 2-5 can be completed independently from Area 1. Construction will be phased to facilitate construction of the I-70 bridges over local, CDOT, and railroad facilities. As these structures are completed, traffic will be switched on to the new structures allowing subsequent phases to occur. Roadway widening work in these areas is sequenced to support the bridge construction.

FRMG has identified key long lead items and delivery dates for each material provider and will include these delivery timeframes as contract commitments. Specifically, Cover girders, UPRR steel girders, certain Intelligent Transportation System (ITS) equipment, and mechanical equipment (e.g., generators, exhaust fans) for the Cover area and Tunnel will include confirmed delivery dates in our purchase orders. This mitigates the potential for delay by providing suppliers a delivery date which allows them to guarantee delivery with greater certainty. Vendors and Subcontractors whose work is approaching will be required to attend regular schedule meetings to coordinate delivery and sequence of the various components of their scope.

Front Range Mobility Group	Central 70 Project Schedule Narrative Report		
Document Owner:		Revision – 0	
Approved by:		Revision Date:	Review by:
Approved by:		Release Date: TBD	

8. Accomplishment of Specified Milestones

FRMG has sequenced the work to allow the critical path to flow through self-perform work items, allowing our team to have more control over resources and scheduling of the work. As a team of local contractors, we can obtain resources from nearby projects as required during critical activities (e.g., deck pours) to ensure Key Milestone dates are maintained.

In addition to the Key Milestones set out by the Department, FRMG has identified internal milestones to assist us in achieving target deadlines for the overarching schedule. Accomplishing our internal milestones ensures interim progress for specific areas or types of work and provides a more informative tool for planning, identifying any additional resource requirements and tracking progress. FRMG will have weekly schedule meetings internally to review and manage schedule status. FRMG will meet with the Department at least once per month and as otherwise requested.

Key Milestones include:

- NTP1 Nov. 3, 2017
- NTP2 Feb. 2, 2018
- Milestone 1 (Sand Creek Bridge to Chambers Rd) July 22, 2020
- Milestone 2 (Dahlia St. to Sand Creek Bridge) Jan. 27, 2021
- Milestone 3 (WB I-70 Brighton Blvd. to Dahlia St.) Feb. 2, 2021
- Milestone 4 (EB I-70 Brighton Blvd. to Dahlia St.) April 7, 2022
- Substantial Completion (Final Payment Milestone) April 29, 2022
- Final Acceptance of Completion Aug. 27, 2022

FRMG's Internal Specified Milestones include:

- Completion of Identified Areas, Phases, and Stages which, in summary, include:
 - Areas 3-5 July 22, 2020
 - Area 2 June 10, 2021
 - Area 1 April 7, 2022
 - Other milestones as developed in workshop sessions with the Department prior to finalizing of the Baseline Schedule

Front Range Mobility Group	Central 70 Project Schedule Narrative Report		
Document Owner:		Revision – 0	
Approved by:		Revision Date:	Review by:
Approved by:		Release Date: TBD	

9. Resource Plan and Quantity of Resources

As discussed in Section 4 above, FRMG has resource loaded, at the crew level, the draft Baseline Schedule and leveled accordingly based on FRMG and subcontractor work elements. Resource plan and quantities needed to prosecute all aspects of the work are included in Attachment C. Budgeted Units within the plan represent the scheduled crew hours necessary to complete the work. The table below provides a summary of the crew types and total hours per crew type. Any further refinements to this plan are anticipated during workshop sessions per Section 3.3.7.b to occur prior to finalization of the Baseline Schedule upon working with the Department in a collaborative and open meeting format to review FRMG's approach. FRMG will record Department feedback and develop action items which will be reflected in the final Baseline Schedule.

RS-01 C70 R	esource Crews	
Labor Resources Crews		Total Crew Hours
SECANT	Secant/Tangent - Crew	
		6304
EARTH	Excavation/Emankment Crew	
		3832
WALL	Precast Wall Panel Crew	
		2720
LAND	Landscaping Crew/Sub	5000
FI F0	Flactical Occurrence Nation	5336
ELEC	Electrical Crew/Sub Misc	400
CODE	Procest Wall Coning Crow	488
COPE	Precast Wall Coping Crew	5232
CIP	Cast-n-Place Concrete Sub/Crew	3232
CIF	Cast-II-Flace Colletete Sub/Clew	8328
CSL	CSL Testing Sub/Crew	0320
COL	COL Testing Sub/Crew	6400
CPAVE	Concrete Paving Crew	0.00
0.702	constate t arming of our	4440
APAVE	Asphalt Paving Crew	-
	3	6232
PIPE	Underground Utility Crew/Sub	
	,	16080
DEMO	Demo Sub/Crew	
		13736
FNCE	Chainlink Fence Sub/Crew	
		944
BRAIL	Slip Bridge Rail/Barrier Sub/Crew	
		1048
STRCT	Structures Crew - Misc	
		432

Front Range	Central 70 Project Schedule Narrative Repo		
Document Owner:		Revision – 0	
Approved by:		Revision Date:	Review by:
Approved by:		Release Date: TBD	

FLAT	Concrete Flatwork Sub/Crew	
1 = 211		5768
CRANE	Bridge Girder Crew	
	U	2144
DRILL	Drilled Caisson/Shaft Sub/Crew	
		4296
SUTLY	Shallow Utilities Sub/Crew	
		2352
PILE	Drive Pile Sub/Crew	
		1152
SOIL	Soil Nail Crew - Misc	
		240
TANGNT	Tangent Wall Sub/Crew - Misc	
		128
SILT	Install Temp Silt Fence / Erosion Control	
	Measures - Sub/Crew	5304
SHORE	Temp Shoring Crew	
		3624
MOT	Maintenance of Traffic Crew/Sub	
		1824
BASE	Aggregate Base Course Crew	
		11432
REBAR	Rebar Tie Sub	
		1200
PNT	Paint Crew/Sub	0.500
		2520
MECH	Mechanical/Ventilation Crew/Sub	2001
		8864

Front Range Mobility Group	Central 70 Project Schedule Narrative Report		
Document Owner:		Revision – 0	
Approved by:		Revision Date:	Review by:
Approved by:		Release Date: TBD	

10. Conclusion

This draft Schedule Narrative Report demonstrates FRMG's comprehensive plan to progress and manage the Work covering all technical aspects of the Project and in accordance with the Project Agreement. The final Baseline Schedule will include an updated narrative describing any changes made to the schedule, and why those changes were necessary.

Front Range Mobility Group	Central 70 Project Schedule Narrative Report		
Document Owner:		Revision – 0	
Approved by:		Revision Date:	Review by:
Approved by:		Release Date: TBD	

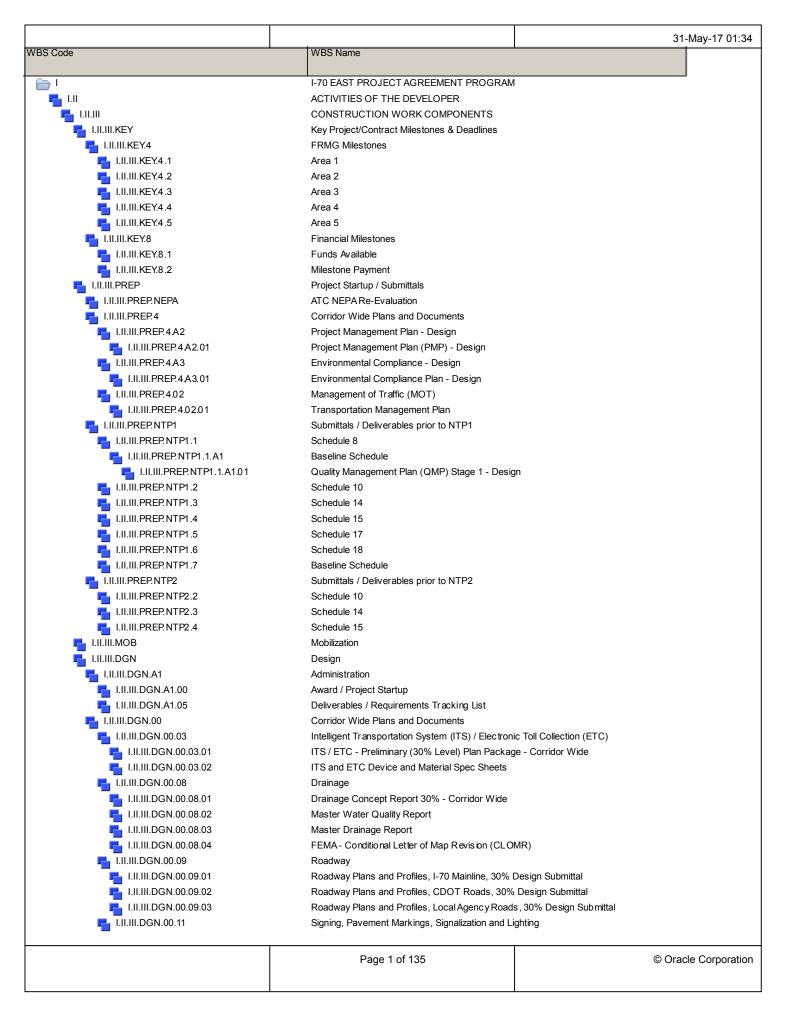
FLAT	Concrete Flatwork Sub/Crew	
		5768
CRANE	Bridge Girder Crew	
	•	2144
DRILL	Drilled Caisson/Shaft Sub/Crew	
		4296
SUTLY	Shallow Utilities Sub/Crew	
00.2.		2352
PILE	Drive Pile Sub/Crew	2002
FILL	Drive File Sub/Crew	1152
0011	Onli Nali Onno Mina	1132
SOIL	Soil Nail Crew - Misc	0.40
		240
TANGNT	Tangent Wall Sub/Crew - Misc	
		128
SILT	Install Temp Silt Fence / Erosion Control	
	Measures - Sub/Crew	5304
SHORE	Temp Shoring Crew	
		3624
МОТ	Maintenance of Traffic Crew/Sub	
IVICT	Maintenance of Trainte Grew/Sub	1824
DAGE	A	1024
BASE	Aggregate Base Course Crew	44400
		11432
REBAR	Rebar Tie Sub	
		1200
PNT	Paint Crew/Sub	
		2520
MECH	Mechanical/Ventilation Crew/Sub	
		8864
		330 .

Front Range		l 70 Project ule Narrative Report	
Document Owner:		Revision – 0	
Approved by:		Revision Date:	Review by:
Approved by:		Release Date: TBD	

10. Conclusion

This draft Schedule Narrative Report demonstrates FRMG's comprehensive plan to progress and manage the Work covering all technical aspects of the Project and in accordance with the Project Agreement. The final Baseline Schedule will include an updated narrative describing any changes made to the schedule, and why those changes were necessary.





		31-May-17 01:34
WBS Code	WBS Name	
I.II.III.DGN.00.11.01	Traffic - Preliminary (30% Level) Plan Package	Corridor Wide
I.II.III.DGN.00.14	Urban Design / Aesthetics and Lands cape	
I.II.III.DGN.00.14.1	Corridor Wide Landscape & Irrigation	
I.II.III.DGN.00.14.1.01	Landscape Plans, 30% Design Submittal	
I.II.III.DGN.00.14.01	Existing Corridor Site Inventory (Must be Approve	ed by CDOT prior to NTP 2 notification)
I.II.III.DGN.00.14.07	Landscape Maintenance Plan	, , , , , , , , , , , , , , , , , , ,
I.II.III.DGN.00.14.03	Construction Administration and Field Support for	Park, Landscape and irrigation
I.II.III.DGN.00.14.04	Public Involvement	3
I.II.III.DGN.00.14.05	Meetings	
I.II.III.DGN.00.14.06	Public Art Selection Process	
I.II.III.DGN.01	Area 1	
I.II.III.DGN.01.02	Maintenance of Traffic (MOT)	
I.II.III.DGN.01.02.01	Area 1 - Phase 1 MOT 100% Plan Package	
I.II.III.DGN.01.02.02	Area 1 - Phase 1 MOT Release for Construction	(RFC)
I.II.III.DGN.01.02.03	Area 1 - Phase 2 MOT 100% Plan Package	(/
I.II.III.DGN.01.02.04	Area 1 - Phase 2 MOT Release for Construction	(RFC)
I.II.III.DGN.01.03	Intelligent Transportation System (ITS) / Electronic	
I.II.III.DGN.01.03.01	ITS / ETC Civil	0 1011 00110011011 (2 1 0)
I.II.III.DGN.01.03.01.02	A1 ITS/ETC Civil - Final (100% Level) Plan Pack	age
I.II.III.DGN.01.03.01.03	A1 ITS/ETC Civil - Release for Construction (RF	
I.II.III.DGN.01.03.02	A1 ITS / ETC System Design Plans and Details	0)
I.II.III.DGN.01.03.02.02	A1 ITS / ETC System Design Plans - Final (100%	Level) Plan Package
I.II.III.DGN.01.03.02.03	A1 ITS / ETC System Design Plans - Release for	· · · · · · · · · · · · · · · · · · ·
I.II.III.DGN.01.04	Utilities Value of States and Sta	Constitution (NY O)
I.II.III.DGN.01.05	Survey	
I.II.III.DGN.01.06	Area 1 Roadway Pavements	
I.II.III.DGN.01.06.01	Area 1, I-70 Mainline and CDOT Roadway Pavement Design Report	
I.II.III.DGN.01.06.02	Area 1, Local Agency Roadways Pavement Design Report	
I.II.III.DGN.01.06.03	Area 1, Swansea Elementary School Pavement Design Report	
I.II.III.DGN.01.06.04	Area 1, Supplemental Geotechnical Investigation Report - I-70 Mainline	
I.II.III.DGN.01.06.05	Area 1, Supplemental Geotechnical Investigation	•
I.II.III.DGN.01.06.06	Area 1, Supplemental Geotechnical Investigation	·
I.II.III.DGN.01.06.07	Area 1, Supplemental Geotechnical Investigation	
I.II.III.DGN.01.06.08	Area 1, PCCP Jointing Plan, I-70 Mainline	. topost on another control
I.II.III.DGN.01.06.09	Area 1, PCCP Jointing Plan, CDOT and Local Agency Roadways	
I.II.III.DGN.01.07	Earthwork / Geotechnical Investigation	
I.II.III.DGN.01.07.03	Pavement	
I.II.III.DGN.01.07.04	Cover Section	
I.II.III.DGN.01.07.S1	Bridges	
I.II.III.DGN.01.07.S1.01A	S1.01.A- E-17-AEU I70 WB over Brighton Blvd	
I.II.III.DGN.01.07.S1.02A	S1.02.A- E-17-AEV I70 EB over Brighton Blvd	
I.II.III.DGN.01.07.S1.05A	S1.05.A- E-17-AEW UPRR over I70	
I.II.III.DGN.01.07.S1.06A	S1.06.A - E-17-AEX I70 UPRR Service Road ove	er 170
I.II.III.DGN.01.07.S1.08A	S1.08.A - E-17-AEY York Street over I70	
I.II.III.DGN.01.07.S1.10A	S1.10.A- E-17-AEZ Josephine Street over I70	
I.II.III.DGN.01.07.S1.12A	S1.12.A- E-17-AEN Fillmore Street over I70	
I.II.III.DGN.01.07.S1.13A	S1.13.A - E-17-AEO Steele Street over I70	
I.II.III.DGN.01.07.S1.14A	S1.14.A- E-17-AEY Cook Street over I70	
I.II.III.DGN.01.07.S1.15A	S1.14.A- E-17-AEY Cook Street over I70 S1.15.A- E-17-AFA BNSF Market Lead over I70	
I.II.III.DGN.01.07.S1.16A	S1.16.A- E-17-AF C Monroe Street over I70	
I.II.III.DGN.01.07.S1.17A	S1.17.A- E-17-AFD Colorado Blvd over I70	
I.II.III.DGN.01.07.RW	Walls	
I.II.III.DGN.01.07.RW.17	RW1.17 - UPRR Southeast Side Wing Wall	
I.II.III.DGN.01.07.RW.20	RW1.17 - UPRR Southeast Side Wing Wall RW1.20 - York Street Southeast Quadrant Wall	
I.II.III.DGN.01.07.RW.21	RW1.20 - York Street Southeast Quadrant Wall RW1.21 - Drainage Bridge to Josephine South	
	D-112 0 1105	
	Page 2 of 135	© Oracle Corporation

		31-May-17 01:34
WBS Code	WBS Name	
	DIMA 22 Verk Street to Jecophine North	
I.II.III.DGN.01.07.RW.22	RW1.22 - York Street to Josephine North RW1.23 - Josephine to Cover South	
I.II.III.DGN.01.07.RW.24	RW1.24 - Josephine to Cover South	
I.II.III.DGN.01.07.RW.25	RW1.25 - Clayton Street to Fillmore South	
I.II.III.DGN.01.07.RW.26	RW1.26 - Clayton Street to Fillmore North	
I.II.III.DGN.01.07.RW.27	RW1.27 - West of Milwaukee South	
I.II.III.DGN.01.07.RW.27A	RW1.27A - East of Milwaukee South	
I.II.III.DGN.01.07.RW.28	RW1.28 - East of Milwaukee South - Drainage	
I.II.III.DGN.01.07.RW.29	RW1.29 - Eastbound off-ramp to Steel	
I.II.III.DGN.01.07.RW.30	RW1.30 - Eastbound I-70 to Steele	
I.II.III.DGN.01.07.RW.31	RW1.31 - Westbound I-70 West of Steel at Vaso	quez
I.II.III.DGN.01.07.RW.32	RW1.32 - Westbound on-ramp from Vasquez	
I.II.III.DGN.01.07.RW.12A	RW1.12A - 46th Av enue North (North Wall)	
I.II.III.DGN.01.07.RW.14	RW1.14 - 46th Avenue North (South Wall)	
I.II.III.DGN.01.07.RW.16	RW1.16 - UPRR Northeast Side Wing Wall	
I.II.III.DGN.01.07.RW.19	RW1.19 - 46th Avenue South (North Wall)	
I.II.III.DGN.01.07.RW.34	RW1.34 - West of Cook Street South - Drainage	
I.II.III.DGN.01.07.RW.35	RW1.35 - Eastbound I-70 to Cook	
I.II.III.DGN.01.07.RW.36	RW1.36 - Westbound I-70 of Cook	
I.II.III.DGN.01.07.RW.41	RW1.41 - Colorado (SW Quadrant)	
I.II.III.DGN.01.07.RW.42	RW1.42 - 46th Avenue South (South Wall)	
I.II.III.DGN.01.07.RW.43	RW1.43 - 46th Avenue South (North Wall)	
I.II.III.DGN.01.07.RW.44	RW1.44 - Eastbound I-70 to Colorado	
I.II.III.DGN.01.07.RW.44A	RW1.44A - Eastbound I-70 to Colorado	
I.II.III.DGN.01.07.RW.45	RW1.45 - Westbound I-70 West of Cobrado	
I.II.III.DGN.01.07.RW.45A	RW1.45A - Westbound I-70 West of Colorado	
I.II.III.DGN.01.07.RW.46	RW1.46 - 46th Avenue North (South Wall)	
I.II.III.DGN.01.07.RW.47	RW1.47 - Colorado (NW Quadrant)	
I.II.III.DGN.01.07.RW.03	RW1.03 - I70 WB West of Brighton Bridge	
I.II.III.DGN.01.07.RW.48	RW1.48 - Colorado (SE Quadrant)	
I.II.III.DGN.01.07.RW.49	RW1.49 - I-70 EB from Colorado Bridge	
I.II.III.DGN.01.07.RW.50	RW1.50 - South of Stapleton Drive South	
I.II.III.DGN.01.07.RW.50A	RW1.50A - South of Stapleton Drive South RW1.51 - Eastbound on-ramp from Colorado	
I.II.III.DGN.01.07.RW.51	RW1.52 - I-70 Westbound to Colorado Bridge	
I.II.III.DGN.01.07.RW.52A	RW1.52A - I-70 Westbound to Colorado Bridge	
I.II.III.DGN.01.07.RW.53	RW1.53 - North of Stapleton Drive North	
I.II.III.DGN.01.07.RW.54	RW1.54 - Westbound I-70 from Dahlia	
I.II.III.DGN.01.07.RW.55	RW1.55 - Northeast Pond by Colorado Bridge	
I.II.III.DGN.01.07.RW.13	RW1.13 - Local Road West of UPRR	
I.II.III.DGN.01.07.RW.06	RW1.06 - I-70 WB East of Brighton Bridge	
I.II.III.DGN.01.07.RW.07	RW1.07 - I70 EB East of Brighton Bridge	
I.II.III.DGN.01.07.RW.08	RW1.08 - Southeast Drainage Area	
I.II.III.DGN.01.07.RW.09	RW1.09 - Along Maintenance Access Roads	
I.II.III.DGN.01.07.RW.10	RW1.10 - 46th Avenue South (South Wall)	
I.II.III.DGN.01.07.RW.12B	RW1.12B - 47th Avenue North (North Wall)	
I.II.III.DGN.01.07.RW.37	RW1.37 - Eastbound I-70 to BNSF Market Lead	
I.II.III.DGN.01.07.RW.38	RW1.38 - Westbound I-70 West of BNSF Market	et Lead
I.II.III.DGN.01.07.RW.39	RW1.39 - Eastbound I-70 to Monroe	
I.II.III.DGN.01.07.RW.40	RW1.40 - Westbound I-70 West of Monroe	
I.II.III.DGN.01.07.RW.T1	WT1.CV - Cover - North and Center Walls	
I.II.III.DGN.01.07.BC	Box Culverts	
I.II.III.DGN.01.07.DP	Drainage Pump Station	
I.II.III.DGN.01.07.SW	Sound Walls	
I.II.III.DGN.01.07.08	Sign and VMS Structures	
		T
	Page 3 of 135	© Oracle Corporation

		31-May-17 01:34
WBS Code	WBS Name	
I.II.III.DGN.01.07.DW	Drainage Weirs and Gates	
I.II.III.DGN.01.07.ND	Non-Standard Drainage Structures	
I.II.III.DGN.01.07.09	Geotextile Locations - CDOT Roadways Geotextile Locations - Local Agency Roadways	
I.II.III.DGN.01.07.10	Geotextile Locations - Local Agency Roadways Geotextile Locations - I-70 Mainline	
I.II.III.DGN.01.08	Drainage	
I.II.III.DGN.01.08.01	Area 1 - Drainage - Pump Station	
I.II.III.DGN.01.08.01.01.01	Area 1 - Drainage - Pump Station Concept Plan	Package
I.II.III.DGN.01.08.01.01.02	Area 1 - Drainage - Pump Station Preliminary (30	· ·
I.II.III.DGN.01.08.01.01.03	Area 1 - Drainage - Pump Station Final (100% Le	· · · · · · · · · · · · · · · · · · ·
I.II.III.DGN.01.08.01.01.04	Area 1 - Drainage - Pump Station Release for Co	
I.II.III.DGN.01.08.02	Area 1 - I-70 and CDOT Roadways	(
I.II.III.DGN.01.08.02.02.03	Area 1 - I-70 and CDOT Roadways Drainage Fir	nal (100% Level) Plan Package
I.II.III.DGN.01.08.02.02.04	Area 1 - I-70 and CDOT Roadways Drainage Re	
I.II.III.DGN.01.08.03	Area 1 - Local Streets Drainage	,
I.II.III.DGN.01.08.03.02.03	Area 1 - Local Streets Drainage Final (100% Lev	vel) Plan Package
I.II.III.DGN.01.08.03.02.04	Area 1 - Local Streets Drainage Release for Cor	nstruction (RFC)
I.II.III.DGN.01.08.04	Area 1 - Interim Drainage Report	
I.II.III.DGN.01.08.04.01	Area 1 - Interim Drainage Report - 100% Submit	tal
I.II.III.DGN.01.08.04.02	Area 1 - Interim Drainage Report - RFC Submitta	al
I.II.III.DGN.01.08.05	Area 1 - Interim Water Quality Report	
I.II.III.DGN.01.08.05.01	Area 1 - Interim Water Quality Report - 100% Su	ıbmittal
I.II.III.DGN.01.08.05.02	Area 1 - Interim Water Quality Report - RFC Sub	omittal
I.II.III.DGN.01.08.06	Area 1 - Temporary Drainage Plans - Phase 1	
I.II.III.DGN.01.08.06.01	Area 1 - Temporary Drainage Plans - Phase 1 -	100% Submittal
I.II.III.DGN.01.08.06.02	Area 1 - Temporary Drainage Plans - Phase 1 - I	RFC Submittal
I.II.III.DGN.01.08.07	Area 1 - Temporary Drainage Plans - Phase 2	
I.II.III.DGN.01.08.07.01	Area 1 - Temporary Drainage Plans - Phase 2 -	100% Submittal
I.II.III.DGN.01.08.07.02	Area 1 - Temporary Drainage Plans - Phase 2 - RFC Submittal	
- I.II.III.DGN.01.09	Roadway	
I.II.III.DGN.01.09.01	R1.10: Area 1, Roadway Plans, I-70 and CDOT Roads	
I.II.III.DGN.01.09.01.20	R1.10: Area 1, I-70 and CDOT Roads - Final (10	0% Level) Plan
I.II.III.DGN.01.09.01.30	R1.10: Area 1, I-70 and CDOT Roads - Release	for Construction (RFC)
I.II.III.DGN.01.09.02	R1.20: Area 1, Roadway Plans, Local Streets	
I.II.III.DGN.01.09.02.03	R1.20: Area 1, Local Streets - Final (100% Level	
I.II.III.DGN.01.09.02.04	R1.20: Area 1, Local Streets - Release for Const	, ,
I.II.III.DGN.01.09.03	R1.30: Area1, Roadway Plans, 46th Avenue Nor	•
I.II.III.DGN.01.09.03.02	R1.30: Area 1, 46th Ave North - Preliminary (30%	·
I.II.III.DGN.01.09.03.03	R1.30: Area 1, 46th Ave North - Final (100% Lev	
I.II.III.DGN.01.09.03.04	R1.30: Area 1, 46th Ave North - Release for Con	struction (RFC)
I.II.III.DGN.01.10	Railroads	
I.II.III.DGN.01.10.01	UPRR York Street Crossing	
I.II.III.DGN.01.10.01.A1	UPRR York Street Crossing - Permitting / Applica	
I.II.III.DGN.01.10.01.A1.01	UPRR York Street Crossing - Drainage Modifications	
I.II.III.DGN.01.10.01.A1.02	UPRR York Street Crossing - Utility Modifications	
I.II.III.DGN.01.10.01.A1.03	UPRR York Street Crossing - Public Utilities Con	
☐ I.II.III.DGN.01.10.01.02 ☐ I.II.III.DGN.01.10.01.1	UPRR York Street Crossing - (60% Level) Plan I UPRR York Street Crossing - Final (100% Level)	-
I.II.III.DGN.01.10.01.04		·
I.II.III.DGN.01.10.02	UPRR York Street Crossing - Release for Construction (RFC)	
I.II.III.DGN.01.10.02.A1	UPRR Pepsi Lead Crossing UPRR Pepsi Lead Crossing - Permitting / App lic ations	
I.II.III.DGN.01.10.02.A1.01		
I.II.III.DGN.01.10.02.A1.02	UPRR Pepsi Lead Crossing - Drainage Modifications Permit UPRR Pepsi Lead Crossing - Utility Modifications Permit	
I.II.III.DGN.01.10.02.A1.03	UPRR Pepsi Lead Crossing - Public Utilities Con	
I.II.III.DGN.01.10.02.02	UPRR Pepsi Lead Crossing - (60% Level) Plan	
_		-
	Page 4 of 135	© Oracle Corporation
	1 age + 01 100	Solacie Corporation

			-May-17 01:34
WBS Code		WBS Name	
	I.II.III.DGN.01.10.02.1	UPRR Pepsi Lead Crossing - Final (100% Level) Plan Package	1
	I.II.III.DGN.01.10.02.04	UPRR Pepsi Lead Crossing - Release for Construction (RFC)	
	I.II.III.DGN.01.11	Area 1 - Pavement Markings, Signalization and Lighting	
	I.II.III.DGN.01.11.01	Area 1 - Pavement Markings, Signalization and Lighting - Final (100% Level) Plan Packa	
	I.II.III.DGN.01.11.03	Area 1 - Pavement Markings, Signalization and Lighting - Release for Construction (RFC	
	I.II.III.DGN.01.13	Structures	
	I.II.III.DGN.01.13.S1	Area 1 Bridges	
	I.II.III.DGN.01.13.S1.05A	S1.05.A - E-17-AEW UPRR over I70	
	📘 I.II.III.DGN.01.13.S1.05A.A1	S1.05.A - UPRR over I70 - Permitting / Applications	
	l.II.III.DGN.01.13.S1.05A.A	1.03 S1.05.A - UPRR over I70 - Public Utilities Commission (PUC) Applications	
	I.II.III.DGN.01.13.S1.05A.A	-	
	I.II.III.DGN.01.13.S1.05A.A		
	I.II.III.DGN.01.13.S1.05A.01	S1.05.A - UPRR over 170 - Structural Concept Reports / Plans	
	I.II.III.DGN.01.13.S1.05A.02	S1.05.A - UPRR over I70 - Preliminary (30% Level) Plan Package	
	I.II.III.DGN.01.13.S1.05A.03	S1.05.A- UPRR over I70 - (60% Level) Plan Package S1.05.A- UPRR over I70 - Final (100% Level) Plan Package	
	I.II.III.DGN.01.13.S1.05A.04	S1.05.A- UPRR over I70 - Release for Construction (RFC)	
	I.II.III.DGN.01.13.S1.13A	S1.13.A - E-17-AE0 Steele Street over I70	
	I.II.III.DGN.01.13.S1.13A.01	S1.13.A - Steele Street over I70 - Structural Concept Reports / Plans	
	I.II.III.DGN.01.13.S1.13A.02	S1.13.A - Steele Street over I70 - Preliminary (30% Level) Plan Package	
	I.II.III.DGN.01.13.S1.13A.03	S1.13.A - Steele Street over I70 - Final (100% Level) Plan Package	
	I.II.III.DGN.01.13.S1.13A.04	S1.13.A - Steele Street over I70 - Release for Construction (RFC)	
		S1.14.A - E-17-AEY Cook Street over I70	
	I.II.III.DGN.01.13.S1.14A.01	S1.14.A - Cook Street over I70 - Structural Concept Reports / Plans	
	📘 I.II.III.DGN.01.13.S1.14A.02	S1.14.A - Cook Street ov er I70 - Preliminary (30% Level) Plan Package	
	l.II.III.DGN.01.13.S1.14A.03	S1.14.A - Cook Street ov er I70 - Final (100% Level) Plan Package	
	I.II.III.DGN.01.13.S1.14A.04	S1.14.A - Cook Street over I70 - Release for Construction (RFC)	
	I.II.III.DGN.01.13.S1.16A	S1.16.A- E-17-AF C Monroe Street over I70	
	I.II.III.DGN.01.13.S1.16A.01	S1.16.A- Monroe Street over I70 - Structural Concept Reports / Plans	
	I.II.III.DGN.01.13.S1.16A.02	S1.16.A - Monroe Street over I70 - Preliminary (30% Level) Plan Package	
	I.II.III.DGN.01.13.S1.16A.03	S1.16.A- Monroe Street over I70 - Final (100% Level) Plan Package S1.16.A- Monroe Street over I70 - Release for Construction (RFC)	
	I.II.III.DGN.01.13.S1.15A	S1.15.A - E-17-AFA BNSF Market Lead over I70	
	I.II.III.DGN.01.13.S1.15A.A1	S1.15.A - BNSF Market Lead over I70 - Permitting / Applications	
	I.II.III.DGN.01.13.S1.15A.A	- · · · · · · · · · · · · · · · · · · ·	
	I.II.III.DGN.01.13.S1.15A.A	•	
	🔁 I.II.III.DGN.01.13.S1.15A.A	1.03 S1.15.A - BNSF Market Lead over I70 - Public Utilities Commission (PUC) Applications	
	I.II.III.DGN.01.13.S1.15A.02	S1.15.A - BNSF Market Lead over I70 - (60% Level) Plan Package	
	占 I.II.III.DGN.01.13.S1.15A.03	S1.15.A - BNSF Market Lead over I70 - Final (100% Level) Plan Package	
	📘 I.II.III.DGN.01.13.S1.15A.04	S1.15.A - BNSF Market Lead over I70 - Release for Construction (RFC)	
	🖶 I.II.III.DGN.01.13.S1.12A	S1.12.A - E-17-AEN Fillmore Street over I70	
	I.II.III.DGN.01.13.S1.12A.01	S1.12.A- Fillmore Street over I70 - Structural Concept Reports / Plans	
	I.II.III.DGN.01.13.S1.12A.02	S1.12.A- Fillmore Street over I70 - Preliminary (30% Level) Plan Package	
	I.II.III.DGN.01.13.S1.12A.03	S1.12.A- Fillmore Street over I70 - Final (100% Level) Plan Package	
	I.II.III.DGN.01.13.S1.12A.04	S1.12.A - Filmore Street over I70 - Release for Construction (RFC)	
	I.II.III.DGN.01.13.S1.08A	S1.08.A- E-17-AEY York Street over I70 S1.08.A- York Street over I70 - Structural Concept Reports / Plans	
	I.II.III.DGN.01.13.S1.08A.02	S1.08.A - York Street over I70 - Preliminary (30% Level) Plan Package	
	I.II.III.DGN.01.13.S1.08A.03	S1.08.A - York Street over I70 - Final (100% Level) Plan Package	
	I.II.III.DGN.01.13.S1.08A.04	S1.08.A - York Street over I70 - Release for Construction (RFC)	
	I.II.III.DGN.01.13.S1.10A	S1.10.A- E-17-AEZ Josephine Street over I70	
	I.II.III.DGN.01.13.S1.10A.01	S1.10.A- Josephine Street over I70 - Structural Concept Reports / Plans	
	I.II.III.DGN.01.13.S1.10A.02	S1.10.A - Josephine Street over I70 - Preliminary (30% Level) Plan Package	
	I.II.III.DGN.01.13.S1.10A.03	S1.10.A - Josephine Street over I70 - Final (100% Level) Plan Package	
	I.II.III.DGN.01.13.S1.10A.04	S1.10.A - Josephine Street over I70 - Release for Construction (RFC)	
		D 5 (105	
		Page 5 of 135 © Orac	cle Corporation

		31-May-17 01:34
WBS Code	WBS Name	
- LIIIII DON 04 40 04 474	04 47 A F 47 AFD O doords Plant and 170	
I.II.III.DGN.01.13.S1.17A	S1.17.A - Calarada Blad avan 170 - Christiana Can	and Departs / Dhan
I.II.III.DGN.01.13.S1.17A.01		
I.II.III.DGN.01.13.S1.17A.02		· · · · · · · · · · · · · · · · · · ·
I.II.III.DGN.01.13.S1.17A.03		· · ·
.I.II.III.DGN.01.13.S1.17A.04 I.IIIII.DGN.01.13.S1.01A	S1.01.A - E-17-AEU 170 WB over Brighton Blvd	distructor (N. C)
I.II.III.DGN.01.13.S1.01A.01	-	Concept Reports / Plans
I.II.III.DGN.01.13.S1.01A.02		
I.II.III.DGN.01.13.S1.01A.03	-	
I.II.III.DGN.01.13.S1.01A.04		· · · · · · · · · · · · · · · · · · ·
I.II.III.DGN.01.13.S1.02A	S1.02.A - E-17-AEV I70 EB over Brighton Blvd	. ,
I.II.III.DGN.01.13.S1.02A.01		Concept Reports / Plans
I.II.III.DGN.01.13.S1.02A.02		(30% Level) Plan Package
I.II.III.DGN.01.13.S1.02A.03	S1.02.A - I70 EB over Brighton Blvd - Final (100%	Level) Plan Package
I.II.III.DGN.01.13.S1.02A.04	S1.02.A - I70 EB over Brighton Blvd - Release for	Construction (RFC)
	S1.06.A - E-17-AEX I70 UPRR Service Road over	erI70
I.II.III.DGN.01.13.S1.06A.01	S1.06.A - I70 UPRR Service Road over I70 - Stru	ictural Concept Reports / Plans
I.II.III.DGN.01.13.S1.06A.02	S1.06.A - I70 UPRR Service Road over I70 - Pre	iminary (30 % Level) Plan Package
I.II.III.DGN.01.13.S1.06A.03	S1.06.A - I70 UPRR Service Road over I70 - Fina	al (100% Level) Plan Package
I.II.III.DGN.01.13.S1.06A.04	S1.06.A - I70 UPRR Service Road over I70 - Rele	ease for Construction (RFC)
I.II.III.DGN.01.13.RW	Area 1 Retaining Walls	
I.II.III.DGN.01.13.RW.03	RW1.03 - I70 WB West of Brighton Bridge	
I.II.III.DGN.01.13.RW.03.01	RW1.03 - I70 WB West of Brighton Bridge - Struc	
I.II.III.DGN.01.13.RW.03.02	RW1.03 - I70 WB West of Brighton Bridge - Preli	· · · · · · · · · · · · · · · · · · ·
I.II.III.DGN.01.13.RW.03.03	RW1.03 - I70 WB West of Brighton Bridge - Final	
I.II.III.DGN.01.13.RW.03.04	RW1.03 - I70 WB West of Brighton Bridge - Rele	ase for Construction (RFC)
I.II.III.DGN.01.13.RW.06	RW1.06 - I70 WB East of Brighton Bridge	tural Canaant Danarta / Dlana
I.II.III.DGN.01.13.RW.06.01	RW1.06 - I70 WB East of Brighton Bridge - Struc	
I.II.III.DGN.01.13.RW.06.02	RW1.06 - I70 WB East of Brighton Bridge - Prelin	- · · · · · · · · · · · · · · · · · · ·
I.II.III.DGN.01.13.RW.06.03 I.II.III.DGN.01.13.RW.06.04		
I.II.III.DGN.01.13.RW.07	RW1.07 - I70 EB East of Brighton Bridge	ase for construction (Rt o)
I.II.III.DGN.01.13.RW.07.01	RW1.07 - I70 EB East of Brighton Bridge - Struct	ural Concept Reports / Plans
I.II.III.DGN.01.13.RW.07.02	RW1.07 - I70 EB East of Brighton Bridge - Prelim	
I.II.III.DGN.01.13.RW.07.03	RW1.07 - I70 EB East of Brighton Bridge - Final (, ,
I.II.III.DGN.01.13.RW.07.04	RW1.07 - I70 EB East of Brighton Bridge - Releas	
I.II.III.DGN.01.13.RW.08	RW1.08 - Southeast Drainage Area	, ,
I.II.III.DGN.01.13.RW.08.01	RW1.08 - Southeast Drainage Area - Structural C	Concept Reports / Plans
I.II.III.DGN.01.13.RW.08.02	RW1.08 - Southeast Drainage Area - Preliminary	(30% Level) Plan Package
I.II.III.DGN.01.13.RW.08.03	RW1.08 - Southeast Drainage Area - Final (100%)	Level) Plan Package
I.II.III.DGN.01.13.RW.08.04	RW1.08 - Southeast Drainage Area - Release for	Construction (RFC)
	RW1.09 - Along Maintenance Access Roads	
I.II.III.DGN.01.13.RW.09.01	RW1.09 - Along Maintenance Access Roads - St	ructural Concept Reports / Plans
I.II.III.DGN.01.13.RW.09.02	RW1.09 - Along Maintenance Access Roads - Pr	reliminary (30% Level) Plan Package
I.II.III.DGN.01.13.RW.09.03	RW1.09 - Along Maintenance Access Roads - Fi	nal (100% Level) Plan Package
I.II.III.DGN.01.13.RW.09.04	RW1.09 - Along Maintenance Access Roads - Re	elease for Construction (RFC)
l.II.III.DGN.01.13.RW.10	RW1.10 - 46th Avenue South (South Wall)	
I.II.III.DGN.01.13.RW.10.01	RW1.10 - 46th Avenue South (South Wall) - Struc	
I.II.III.DGN.01.13.RW.10.02	RW1.10 - 46th Avenue South (South Wall) - Preli	· · · · · · · · · · · · · · · · · · ·
I.II.III.DGN.01.13.RW.10.03	RW1.10 - 46th Avenue South (South Wall) - Final	
I.II.III.DGN.01.13.RW.10.04	RW1.10 - 46th Avenue South (South Wall) - Rele	ase for Construction (RFC)
I.II.III.DGN.01.13.RW.11	RW1.12A - 46th Avenue North (North Wall)	intural Concent Bonorts / Diago
I.II.III.DGN.01.13.RW.11.01	RW1.12A - 46th Avenue North (North Wall) - Stru	
I.II.III.DGN.01.13.RW.11.02 I.II.III.DGN.01.13.RW.11.03	RW1.12A - 46th Avenue North (North Wall) - Prel RW1.12A - 46th Avenue North (North Wall) - Fina	- · · · · · · · · · · · · · · · · · · ·
1.11.111.DGIN.01.10.IXVV.11.03	1007 1. 127 - 4001 AV GINGE NOI UI (NOIUI VVAII) - FIIIC	A. (10070 Ectol) I will donage
	Dama 0 - 5405	@ O
	Page 6 of 135	© Oracle Corporation

		31-May-17 01:34
WBS Code	WBS Name	01 May 17 01.04
I.II.III.DGN.01.13.RW.11.04	RW1.12A - 46th Avenue North (North Wall) - Rel	ease for Construction (RFC)
I.II.III.DGN.01.13.RW.12	RW1.12B - 47th Avenue North (North Wall)	satural Occasion Beauty / Plans
I.II.III.DGN.01.13.RW.12.01	RW1.12B - 47th Avenue North (North Wall) - Str	·
☐ I.II.III.DGN.01.13.RW.12.02 ☐ I.II.III.DGN.01.13.RW.12.03	RW1.12B - 47th Avenue North (North Wall) - Pre	· · · · · · · · · · · · · · · · · · ·
I.II.III.DGN.01.13.RW.12.04	RW1.12B - 47th Avenue North (North Wall) - Fin RW1.12B - 47th Avenue North (North Wall) - Rel	-
I.II.III.DGN.01.13.RW.13	RW1.13 - Local Road West of UPRR	ease for Solisti detion (TV S)
I.II.III.DGN.01.13.RW.13.01	RW1.13 - Local Road West of UPRR - Structura	Concept Reports / Plans
I.II.III.DGN.01.13.RW.13.02	RW1.13 - Local Road West of UPRR - Prelimina	, ,
I.II.III.DGN.01.13.RW.13.03	RW1.13 - Local Road West of UPRR - Final (100	· · · · · · · · · · · · · · · · · · ·
I.II.III.DGN.01.13.RW.13.04	RW1.13 - Local Road West of UPRR - Release	for Construction (RFC)
I.II.III.DGN.01.13.RW.14	RW1.14 - 46th Avenue North (South Wall)	
I.II.III.DGN.01.13.RW.14.01	RW1.14 - 46th Avenue North (South Wall) - Struc	ctural Concept Reports / Plans
I.II.III.DGN.01.13.RW.14.02	RW1.14 - 46th Avenue North (South Wall) - Preli	minary (30% Level) Plan Package
I.II.III.DGN.01.13.RW.14.03	RW1.14 - 46th Avenue North (South Wall) - Fina	(100% Level) Plan Package
I.II.III.DGN.01.13.RW.14.04	RW1.14 - 46th Avenue North (South Wall) - Rele	ase for Construction (RFC)
- I.II.III.DGN.01.13.RW.16	RW1.16 - UPRR Northeast Side Wing Wall	
I.II.III.DGN.01.13.RW.16.01	RW1.16 - UPRR Northeast Side Wing Wall - Stru	ictural Concept Reports / Plans
I.II.III.DGN.01.13.RW.16.02	RW1.16 - UPRR Northeast Side Wing Wall - Pre	, ,
I.II.III.DGN.01.13.RW.16.03	RW1.16 - UPRR Northeast Side Wing Wall - Fina	
I.II.III.DGN.01.13.RW.16.04	RW1.16 - UPRR Northeast Side Wing Wall - Rel	ease for Construction (RFC)
I.II.III.DGN.01.13.RW.17	RW1.17 - UPRR Southeast Side Wing Wall	vatural Composit Deposits / Diago
I.II.III.DGN.01.13.RW.17.01	RW1.17 - UPRR Southeast Side Wing Wall - Stru	
I.II.III.DGN.01.13.RW.17.02	RW1.17 - UPRR Southeast Side Wing Wall - Pre	· ·
I.II.III.DGN.01.13.RW.17.03 III.III.DGN.01.13.RW.17.04	RW1.17 - UPRR Southeast Side Wing Wall - Fin RW1.17 - UPRR Southeast Side Wing Wall - Rel	· · · · · · · · · · · · · · · · · · ·
I.II.III.DGN.01.13.RW.19	RW1.19 - 46th Avenue South (North Wall)	case for obligation (ratio)
I.II.III.DGN.01.13.RW.19.01	RW1.19 - 46th Avenue South (North Wall) - Structural Concept Reports / Plans	
I.II.III.DGN.01.13.RW.19.02	RW1.19 - 46th Avenue South (North Wall) - Preli	
I.II.III.DGN.01.13.RW.19.03	RW1.19 - 46th Avenue South (North Wall) - Final (100% Level) Plan Package	
I.II.III.DGN.01.13.RW.19.04	RW1.19 - 46th Avenue South (North Wall) - Release for Construction (RFC)	
I.II.III.DGN.01.13.RW.20	RW1.20 - York Street Southeast Quadrant Wall	
I.II.III.DGN.01.13.RW.20.01	RW1.20 - York Street Southeast Quadrant Wall -	Structural Concept Reports / Plans
I.II.III.DGN.01.13.RW.20.02	RW1.20 - York Street Southeast Quadrant Wall -	Preliminary (30% Level) Plan Package
I.II.III.DGN.01.13.RW.20.03	RW1.20 - York Street Southeast Quadrant Wall -	Final (100% Level) Plan Package
I.II.III.DGN.01.13.RW.20.04	RW1.20 - York Street Southeast Quadrant Wall -	Release for Construction (RFC)
I.II.III.DGN.01.13.RW.21	RW1.21 - Drainage Bridge to Josephine South	
I.II.III.DGN.01.13.RW.21.01	RW1.21 - Drainage Bridge to Josephine South -	
I.II.III.DGN.01.13.RW.21.02	RW1.21 - Drainage Bridge to Josephine South -	· · · · · · · · · · · · · · · · · · ·
I.II.III.DGN.01.13.RW.21.03	RW1.21 - Drainage Bridge to Josephine South -	· · · · · · · · · · · · · · · · · · ·
I.II.III.DGN.01.13.RW.21.04	RW1.21 - Drainage Bridge to Josephine South -	Release for Construction (RFC)
I.II.III.DGN.01.13.RW.22 I.II.III.DGN.01.13.RW.22.01	RW1.22 - York Street to Josephine North RW1.22 - York Street to Josephine North - Struc	tural Concent Reports / Plans
I.II.III.DGN.01.13.RW.22.02	RW1.22 - York Street to Josephine North - Prelin	
I.II.III.DGN.01.13.RW.22.03	RW1.22 - York Street to Josephine North - Final	· ·
I.II.III.DGN.01.13.RW.22.04	RW1.22 - York Street to Josephine North - Relea	·
I.II.III.DGN.01.13.RW.23	RW1.23 - Josephine to Cover South	` ,
I.II.III.DGN.01.13.RW.23.01	RW1.23 - Josephine to Cover South - Structural	Concept Reports / Plans
I.II.III.DGN.01.13.RW.23.02	RW1.23 - Josephine to Cover South - Preliminar	y (30% Level) Plan Package
I.II.III.DGN.01.13.RW.23.03	RW1.23 - Josephine to Cover South - Final (100	% Level) Plan Package
I.II.III.DGN.01.13.RW.23.04	RW1.23 - Josephine to Cover South - Release for	or Construction (RFC)
	RW1.24 - Josephine to Cover North	
I.II.III.DGN.01.13.RW.24.01	RW1.24 - Josephine to Cover North - Structural	Concept Reports / Plans
I.II.III.DGN.01.13.RW.24.02	RW1.24 - Josephine to Cover North - Preliminary	· · · · · · · · · · · · · · · · · · ·
I.II.III.DGN.01.13.RW.24.03	RW1.24 - Josephine to Cover North - Final (100)	% Level) Plan Package
	Page 7 of 135	© Oracle Corporation
ļ		

		31-May-17 01:34
WBS Code	WBS Name	31-May-17 01.34
_		
I.II.III.DGN.01.13.RW.24.04	RW1.24 - Josephine to Cover North - Release fo	or Construction (RFC)
I.II.III.DGN.01.13.RW.25	RW1.25 - Clayton Street to Fillmore South	
I.II.III.DGN.01.13.RW.25.01	RW1.25 - Clayton Street to Fillmore South - Struc	
I.II.III.DGN.01.13.RW.25.02	RW1.25 - Clayton Street to Fillmore South - Prelin	· · · · · · · · · · · · · · · · · · ·
I.II.III.DGN.01.13.RW.25.03 Ⅰ I.II.III.DGN.01.13.RW.25.04	RW1.25 - Clayton Street to Fillmore South - Final	· · · · · · · · · · · · · · · · · · ·
I.II.III.DGN.01.13.RW.26	RW1.25 - Clayton Street to Fillmore South - Release RW1.26 - Clayton Street to Fillmore North	ase for construction (KLO)
I.II.III.DGN.01.13.RW.26.01	RW1.26 - Clayton Street to Fillmore North - Struc	tural Concent Reports / Plans
I.II.III.DGN.01.13.RW.26.02	RW1.26 - Clayton Street to Fillmore North - Prelir	·
I.II.III.DGN.01.13.RW.26.03	RW1.26 - Clayton Street to Fillmore North - Final	
I.II.III.DGN.01.13.RW.26.04	RW1.26 - Clayton Street to Fillmore North - Relea	·
I.II.III.DGN.01.13.RW.27	RW1.27 - West of Milwaukee South	, ,
I.II.III.DGN.01.13.RW.27.01	RW1.27 - West of Milwaukee South - Structural 0	Concept Reports / Plans
I.II.III.DGN.01.13.RW.27.02	RW1.27 - West of Milwaukee South - Preliminary	(30% Level) Plan Package
I.II.III.DGN.01.13.RW.27.03	RW1.27 - West of Milwaukee South - Final (100%)	6 Level) Plan Package
I.II.III.DGN.01.13.RW.27.04	RW1.27 - West of Milwaukee South - for Constru	uction (RFC)
I.II.III.DGN.01.13.RW.27A	RW1.27A - East of Milwaukee South	
I.II.III.DGN.01.13.RW.27A.01	RW1.27A - East of Milwaukee South - Structural	Concept Reports / Plans
I.II.III.DGN.01.13.RW.27A.02	2 RW1.27A - East of Milwaukee South - Preliminary	y (30% Level) Plan Package
I.II.III.DGN.01.13.RW.27A.03	RW1.27A - East of Milwaukee South - Final (1009)	% Level) Plan Package
I.II.III.DGN.01.13.RW.27A.04		r Construction (RFC)
I.II.III.DGN.01.13.RW.28	RW1.28 - East of Milwaukee South - Drainage	
I.II.III.DGN.01.13.RW.28.01	RW1.28 - East of Milwaukee South - Drainage - S	
I.II.III.DGN.01.13.RW.28.02	RW1.28 - East of Milwaukee South - Drainage - F	
I.II.III.DGN.01.13.RW.28.03		
I.II.III.DGN.01.13.RW.28.04 I.II.III.DGN.01.13.RW.29 I.II.III.DGN.01.13.RW.29	RW1.28 - East of Milwaukee South - Drainage - F	Release for Construction (RFC)
I.II.III.DGN.01.13.RW.29.01	RW1.29 - Eastbound off-ramp to Steel RW1.29 - Eastbound off-ramp to Steel - Structural Concept Reports / Plans	
I.II.III.DGN.01.13.RW.29.02		
I.II.III.DGN.01.13.RW.29.03	RW1.29 - Eastbound off-ramp to Steel - Final (100% Level) Plan Package	
I.II.III.DGN.01.13.RW.29.04		
I.II.III.DGN.01.13.RW.30	RW1.30 - Eastbound I-70 to Steele	
I.II.III.DGN.01.13.RW.30.01	RW1.30 - Eastbound I-70 to Steele - Structural Concept Reports / Plans	
I.II.III.DGN.01.13.RW.30.02	RW1.30 - Eastbound I-70 to Steele - Preliminary	(30% Level) Plan Package
I.II.III.DGN.01.13.RW.30.03	RW1.30 - Eastbound I-70 to Steele - Final (100%	Level) Plan Package
I.II.III.DGN.01.13.RW.30.04	RW1.30 - Eastbound I-70 to Steele - Release for	Construction (RFC)
l.II.III.DGN.01.13.RW.31	RW1.31 - WB I-70 West of Steel at Vasquez	
I.II.III.DGN.01.13.RW.31.01	RW1.31 - WB I-70 West of Steel at Vasquez - Str	ructural Concept Reports / Plans
I.II.III.DGN.01.13.RW.31.02	RW1.31 - WB I-70 West of Steel at Vasquez - Pro	eliminary (30% Level) Plan Package
I.II.III.DGN.01.13.RW.31.03	RW1.31 - WB I-70 West of Steel at Vasquez - Fir	· ·
I.II.III.DGN.01.13.RW.31.04	RW1.31 - WB I-70 West of Steel at Vasquez - Re	elease for Construction (RFC)
I.II.III.DGN.01.13.RW.32	RW1.32 - Westbound on-ramp from Vasquez	to a to a to a Constant Deposits / Plans
I.II.III.DGN.01.13.RW.32.01	RW1.32 - Westbound on-ramp from Vasquez - S	
I.II.III.DGN.01.13.RW.32.02 I.II.III.DGN.01.13.RW.32.03	RW1.32 - Westbound on-ramp from Vasquez - P RW1.32 - Westbound on-ramp from Vasquez - F	
I.II.III.DGN.01.13.RW.32.04	RW1.32 - Westbound on-ramp from Vasquez - R	, ,
I.II.III.DGN.01.13.RW.34	RW1.34 - West of Cook Street South - Drainage	icitate for constitution (14 c)
I.II.III.DGN.01.13.RW.34.01	RW1.34 - West of Cook Street South - Drainage	- Structural Concept Reports / Plans
I.II.III.DGN.01.13.RW.34.02	RW1.34 - West of Cook Street South - Drainage	
I.II.III.DGN.01.13.RW.34.03	RW1.34 - West of Cook Street South - Drainage	
I.II.III.DGN.01.13.RW.34.04	RW1.34 - West of Cook Street South - Drainage	- Release for Construction (RFC)
I.II.III.DGN.01.13.RW.35	RW1.35 - Eastbound I-70 to Cook	
I.II.III.DGN.01.13.RW.35.01	RW1.35 - Eastbound I-70 to Cook - Structural Co	oncept Reports / Plans
I.II.III.DGN.01.13.RW.35.02	RW1.35 - Eastbound I-70 to Cook - Preliminary (30% Level) Plan Package
I.II.III.DGN.01.13.RW.35.03	RW1.35 - Eastbound I-70 to Cook - Final (100%	Level) Plan Package
	Page 8 of 135	© Oracle Corporation

		31-May-17 01:34
WBS Code	WBS Name	31-way-17 01.34
I.II.III.DGN.01.13.RW.35.04	RW1.35 - Eastbound I-70 to Cook - Release for 0	Construction (RFC)
I.II.III.DGN.01.13.RW.36	RW1.36 - Westbound I-70 of Cook	
I.II.III.DGN.01.13.RW.36.01	RW1.36 - Westbound I-70 of Cook - Structural C	
I.II.III.DGN.01.13.RW.36.02	RW1.36 - Westbound I-70 of Cook - Preliminary	·
I.II.III.DGN.01.13.RW.36.03	RW1.36 - Westbound I-70 of Cook - Final (100%	· •
I.II.III.DGN.01.13.RW.36.04	RW1.36 - Westbound I-70 of Cook - Release for RW1.37 - Eastbound I-70 to BNSF Market Lead	Constituction (RFC)
I.II.III.DGN.01.13.RW.37.01	RW1.37 - Eastbound I-70 to BNSF Market Lead	- Structural Concent Reports / Plans
I.II.III.DGN.01.13.RW.37.01	RW1.37 - Eastbound I-70 to BNSF Market Lead	· ·
I.II.III.DGN.01.13.RW.37.03	RW1.37 - Eastbound I-70 to BNSF Market Lead	· · · · · · · · · · · · · · · · · · ·
I.II.III.DGN.01.13.RW.37.04	RW1.37 - Eastbound I-70 to BNSF Market Lead	· · · · · · · · · · · · · · · · · · ·
I.II.III.DGN.01.13.RW.38	RW1.38 - Westbound I-70 West of BNSF Market	, ,
I.II.III.DGN.01.13.RW.38.01	RW1.38 - Westbound I-70 West of BNSF Market	
I.II.III.DGN.01.13.RW.38.02	RW1.38 - Westbound I-70 West of BNSF Market	· ·
I.II.III.DGN.01.13.RW.38.03	RW1.38 - Westbound I-70 West of BNSF Market	
I.II.III.DGN.01.13.RW.38.04	RW1.38 - Westbound I-70 West of BNSF Market	
I.II.III.DGN.01.13.RW.39	RW1.39 - Eastbound I-70 to Monroe	,
I.II.III.DGN.01.13.RW.39.01	RW1.39 - Eastbound I-70 to Monroe - Structural	Concept Reports / Plans
I.II.III.DGN.01.13.RW.39.02	RW1.39 - Eastbound I-70 to Monroe - Preliminary	y (30% Level) Plan Package
I.II.III.DGN.01.13.RW.39.03	RW1.39 - Eastbound I-70 to Monroe - Final (1009)	% Level) Plan Package
I.II.III.DGN.01.13.RW.39.04	RW1.39 - Eastbound I-70 to Monroe - Release for	or Construction (RFC)
	RW1.40 - Westbound I-70 West of Monroe	
I.II.III.DGN.01.13.RW.40.01	RW1.40 - Westbound I-70 West of Monroe - Stru	ictural Concept Reports / Plans
I.II.III.DGN.01.13.RW.40.02	RW1.40 - Westbound I-70 West of Monroe - Pre	iminary (30 % Level) Plan Package
l.II.III.DGN.01.13.RW.40.03	RW1.40 - Westbound I-70 West of Monroe - Fina	al (100% Level) Plan Package
- I.II.III.DGN.01.13.RW.40.04	RW1.40 - Westbound I-70 West of Monroe - Rele	ease for Construction (RFC)
📘 I.II.III.DGN.01.13.RW.41	RW1.41 - Colorado (SW Quadrant)	
l.II.III.DGN.01.13.RW.41.01	RW1.41 - Colorado (SW Quadrant) - Structural Concept Reports / Plans	
I.II.III.DGN.01.13.RW.41.02	RW1.41 - Colorado (SW Quadrant) - Preliminary	
I.II.III.DGN.01.13.RW.41.03	RW1.41 - Colorado (SW Quadrant) - Final (100%)	,
I.II.III.DGN.01.13.RW.41.04	RW1.41 - Colorado (SW Quadrant) - Release for Construction (RFC)	
I.II.III.DGN.01.13.RW.42	RW1.42 - 46th Avenue South (South Wall)	
I.II.III.DGN.01.13.RW.42.01	RW1.42 - 46th Avenue South (South Wall) - Struc	
I.II.III.DGN.01.13.RW.42.02	RW1.42 - 46th Avenue South (South Wall) - Prelin	· · · · · · · · · · · · · · · · · · ·
I.II.III.DGN.01.13.RW.42.03	RW1.42 - 46th Avenue South (South Wall) - Final	-
I.II.III.DGN.01.13.RW.42.04 I.II.III.DGN.01.13.RW.43	RW1.42 - 46th Avenue South (South Wall) - Rele	ase for Construction (RFC)
I.II.III.DGN.01.13.RW.43.01	RW1.43 - 46th Avenue South (North Wall) RW1.43 - 46th Avenue South (North Wall) - Struc	stural Concept Paparts / Plans
I.II.III.DGN.01.13.RW.43.01	RW1.43 - 46th Avenue South (North Wall) - Prelir	·
I.II.III.DGN.01.13.RW.43.03	RW1.43 - 46th Avenue South (North Wall) - Final	
I.II.III.DGN.01.13.RW.43.04	RW1.43 - 46th Avenue South (North Wall) - Relea	
I.II.III.DGN.01.13.RW.44	RW1.44 - Eastbound I-70 to Colorado	
I.II.III.DGN.01.13.RW.44.01	RW1.44 - Eastbound I-70 to Colorado - Structura	al Concept Reports / Plans
I.II.III.DGN.01.13.RW.44.02	RW1.44 - Eastbound I-70 to Colorado - Prelimina	·
I.II.III.DGN.01.13.RW.44.03	RW1.44 - Eastbound I-70 to Colorado - Final (100	T T
I.II.III.DGN.01.13.RW.44.04	RW1.44 - Eastbound I-70 to Colorado - Release	· •
I.II.III.DGN.01.13.RW.44A	RW1.44A - Eastbound I-70 to Colorado	, ,
I.II.III.DGN.01.13.RW.44A.01	RW1.44A - Eastbound I-70 to Colorado - Structur	ral Concept Reports / Plans
I.II.III.DGN.01.13.RW.44A.02		ary (30% Level) Plan Package
I.II.III.DGN.01.13.RW.44A.03	RW1.44A - Eastbound I-70 to Colorado - Final (10	00% Level) Plan Package
I.II.III.DGN.01.13.RW.44A.04	RW1.44A - Eastbound I-70 to Colorado - Release	e for Construction (RFC)
I.II.III.DGN.01.13.RW.45	RW1.45 - Westbound I-70 West of Cobrado (So	i Nail)
I.II.III.DGN.01.13.RW.45.01	RW1.45 - WB I-70 West of Colorado (Soil Nail) -	Structural Concept Reports / Plans
I.II.III.DGN.01.13.RW.45.02	RW1.45 - WB I-70 West of Colorado (Soil Nail) -	Preliminary (30% Level) Plan Package
I.II.III.DGN.01.13.RW.45.03	RW1.45 - WB I-70 West of Colorado (Soil Nail) -	Final (100% Level) Plan Package
_		
	Page 9 of 135	© Oracle Corporation

			31-May-17 01:34
WBS Code		WBS Name	
	I.II.III.DGN.01.13.RW.45.04	RW1.45 - WB I-70 West of Colorado (Soil Nail) -	Release for Construction (RFC)
	I.II.III.DGN.01.13.RW.45A	RW1.45A - Westbound I-70 West of Colorado (N	,
	I.II.III.DGN.01.13.RW.45A.01	·	
	I.II.III.DGN.01.13.RW.45A.02	·	, ,
	I.II.III.DGN.01.13.RW.45A.03	·	
	I.II.III.DGN.01.13.RW.45A.04	•	MSE) - Release for Construction (RFC)
	I.II.III.DGN.01.13.RW.46	RW1.46 - 46th Avenue North (South Wall)	
	I.II.III.DGN.01.13.RW.46.01	RW1.46 - 46th Avenue North (South Wall) - Stru	ctural Concept Reports / Plans
	I.II.III.DGN.01.13.RW.46.02	RW1.46 - 46th Avenue North (South Wall) - Preli	minary (30% Level) Plan Package
	I.II.III.DGN.01.13.RW.46.03	RW1.46 - 46th Avenue North (South Wall) - Fina	l (100% Level) Plan Package
	I.II.III.DGN.01.13.RW.46.04	RW1.46 - 46th Avenue North (South Wall) - Rele	ease for Construction (RFC)
	🖶 I.II.III.DGN.01.13.RW.47	RW1.47 - Colorado (NW Quadrant)	
	🖶 I.II.III.DGN.01.13.RW.47.01	RW1.47 - Colorado (NW Quadrant) - Structural	Concept Reports / Plans
	🖶 I.II.III.DGN.01.13.RW.47.02	RW1.47 - Colorado (NW Quadrant) - Preliminary	/ (30% Level) Plan Package
	I.II.III.DGN.01.13.RW.47.03	RW1.47 - Colorado (NW Quadrant) - Final (1009)	% Level) Plan Package
	I.II.III.DGN.01.13.RW.47.04	RW1.47 - Colorado (NW Quadrant) - Release fo	r Construction (RFC)
	I.II.III.DGN.01.13.RW.48	RW1.48 - Colorado (SE Quadrant)	
	I.II.III.DGN.01.13.RW.48.01	RW1.48 - Colorado (SE Quadrant) - Structural C	
	I.II.III.DGN.01.13.RW.48.02	RW1.48 - Colorado (SE Quadrant) - Preliminary	·
	I.II.III.DGN.01.13.RW.48.03	RW1.48 - Colorado (SE Quadrant) - Final (100%	,
	I.II.III.DGN.01.13.RW.48.04	RW1.48 - Colorado (SE Quadrant) - Release for	Construction (RFC)
	I.II.III.DGN.01.13.RW.49	RW1.49 - I-70 EB from Colorado Bridge	
	I.II.III.DGN.01.13.RW.49.01	RW1.49 - I-70 EB from Colorado Bridge - Structu	
	I.II.III.DGN.01.13.RW.49.02	RW1.49 - I-70 EB from Colorado Bridge - Prelimi	•
	I.II.III.DGN.01.13.RW.49.03	RW1.49 - I-70 EB from Colorado Bridge - Final (· · · · · · · · · · · · · · · · · · ·
	I.II.III.DGN.01.13.RW.49.04	RW1.49 - I-70 EB from Colorado Bridge - Releas	ge for Construction (RFC)
	I.II.III.DGN.01.13.RW.50	RW1.50 - South of Stapleton Drive South	tural Concept Peparts / Plans
	I.II.III.DGN.01.13.RW.50.01	RW1.50 - South of Stapleton Drive South - Struc	
	I.II.III.DGN.01.13.RW.50.02	RW1.50 - South of Stapleton Drive South - Prelin RW1.50 - South of Stapleton Drive South - Final	· ·
	I.II.III.DGN.01.13.RW.50.04	RW1.50 - South of Stapleton Drive South - Relea	-
	I.II.III.DGN.01.13.RW.50A	RW1.504 - South of Stapleton Drive South	ise for construction (ra c)
	I.II.III.DGN.01.13.RW.50A.01	·	ctural Concept Reports / Plans
	I.II.III.DGN.01.13.RW.50A.02		
	I.II.III.DGN.01.13.RW.50A.03	•	· · · · · · · · · · · · · · · · · · ·
	I.II.III.DGN.01.13.RW.50A.04		
	I.II.III.DGN.01.13.RW.53	RW1.53 - North of Stapleton Drive North	()
	I.II.III.DGN.01.13.RW.53.01	RW1.53 - North of Stapleton Drive North - Struct	tural Concept Reports / Plans
	I.II.III.DGN.01.13.RW.53.02	RW1.53 - North of Stapleton Drive North - Prelim	, ,
	I.II.III.DGN.01.13.RW.53.03	RW1.53 - North of Stapleton Drive North - Final (•
	I.II.III.DGN.01.13.RW.53.04	RW1.53 - North of Stapleton Drive North - Relea	se for Construction (RFC)
	I.II.III.DGN.01.13.RW.51	RW1.51 - Eastbound on-ramp from Colorado	
	I.II.III.DGN.01.13.RW.51.01	RW1.51 - Eastbound on-ramp from Colorado - S	tructural Concept Reports / Plans
	I.II.III.DGN.01.13.RW.51.02	RW1.51 - Eastbound on-ramp from Colorado - P	reliminary (30% Level) Plan Package
	I.II.III.DGN.01.13.RW.51.03	RW1.51 - Eastbound on-ramp from Colorado - F	inal (100% Level) Plan Package
	I.II.III.DGN.01.13.RW.51.04	RW1.51 - Eastbound on-ramp from Colorado - R	Release for Construction (RFC)
	I.II.III.DGN.01.13.RW.52	RW1.52 - I-70 Westbound to Colorado Bridge (S	oil Nail)
	I.II.III.DGN.01.13.RW.52.01	RW1.52 - I-70 Westbound to Colorado Bridge (S	oil Nail) - Structural Concept Reports /
	📘 I.II.III.DGN.01.13.RW.52.02	RW1.52 - I-70 Westbound to Colorado Bridge (S	oil Nail) - Preliminary (30% Level) Plan
	I.II.III.DGN.01.13.RW.52.03	RW1.52 - I-70 Westbound to Colorado Bridge (S	oil Nail) - Final (100% Level) Plan Pack
	I.II.III.DGN.01.13.RW.52.04	RW1.52 - I-70 Westbound to Colorado Bridge (S	oil Nail) - Release for Construction (RF
	🖶 I.II.III.DGN.01.13.RW.52A	RW1.52A - I-70 Westbound to Colorado Bridge (MSE)
	l.II.III.DGN.01.13.RW.52A.01	RW1.52A - I-70 Westbound to Colorado Bridge (MSE) - Structural Concept Reports / Pl
	I.II.III.DGN.01.13.RW.52A.02		
	I.II.III.DGN.01.13.RW.52A.03	RW1.52A - I-70 Westbound to Colorado Bridge (MSE) - Final (100% Level) Plan Packaç
	Т		
		Page 10 of 135	© Oracle Corporation

W

		31-May-17 01:34
WBS Code	WBS Name	,
I.II.III.DGN.01.13.RW.52A.04		MSE) - Release for Construction (RFC)
I.II.III.DGN.01.13.RW.54	RW1.54 - Westbound I-70 from Dahlia	10 10 10
I.II.III.DGN.01.13.RW.54.01	RW1.54 - Westbound I-70 from Dahlia - Structur	
I.II.III.DGN.01.13.RW.54.02	RW1.54 - Westbound I-70 from Dahlia - Prelimin	
I.II.III.DGN.01.13.RW.54.03	RW1.54 - Westbound I-70 from Dahlia - Final (1)	· · · · · · · · · · · · · · · · · · ·
I.II.III.DGN.01.13.RW.54.04	RW1.54 - Westbound I-70 from Dahlia - Release	; for Construction (RFC)
I.II.III.DGN.01.13.RW.55	RW1.55 - Northeast Pond by Colorado Bridge RW1.55 - Northeast Pond by Colorado Bridge - S	Structural Concept Deports / Dians
I.II.III.DGN.01.13.RW.55.01	•	, ,
☐ I.II.III.DGN.01.13.RW.55.02 ☐ I.II.III.DGN.01.13.RW.55.03	RW1.55 - Northeast Pond by Colorado Bridge - I RW1.55 - Northeast Pond by Colorado Bridge - I	
I.II.III.DGN.01.13.RW.55.04	RW1.55 - Northeast Pond by Colorado Bridge - I	
I.II.III.DGN.01.13.01	Area 1 Box Culverts	release for construction (rt. c)
I.II.III.DGN.01.13.01.01	Area 1 Box Culverts - Structural Concept Report	ts / Plans
I.II.III.DGN.01.13.01.02	Area 1 Box Culverts - Preliminary (30% Level) Pl	
I.II.III.DGN.01.13.01.03	Area 1 Box Culverts - Final (100% Level) Plan Pa	
I.II.III.DGN.01.13.01.04	Area 1 Box Culverts - Release for Construction (
I.II.III.DGN.01.13.DP	Area 1 Drainage - Pump Station	/
I.II.III.DGN.01.13.DP.01.01	Drainage - Pump Station Concept Plan Package	
I.II.III.DGN.01.13.DP.01.02	Drainage - Pump Station Preliminary (30% Level	
I.II.III.DGN.01.13.DP.01.03	Drainage - Pump Station Final (100% Level) Plar	·
I.II.III.DGN.01.13.DP.01.04	Drainage - Pump Station Release for Construction	-
I.II.III.DGN.01.13.SW	Area 1 Sound Walls	,
I.II.III.DGN.01.13.SW.03	Area 1 Sound Walls - Final (100% Level) Plan Pa	ackage
I.II.III.DGN.01.13.SW.04	Area 1 Sound Walls - Release for Construction (RFC)
I.II.III.DGN.01.13.DW	Area 1 Drainage Weirs and Gates	
I.II.III.DGN.01.13.DW.03	Area 1 Drainage Weirs and Gates - Final (100%	Level) Plan Package
I.II.III.DGN.01.13.DW.04	Area 1 Drainage Weirs and Gates - Release for	Construction (RFC)
I.II.III.DGN.01.13.ND	Area 1 Non-Standard Drainage Structures	
I.II.III.DGN.01.13.ND.03	Area 1 Non-Standard Drainage Structures - Fina	ıl (100% Level) Plan Package
I.II.III.DGN.01.13.ND.04	Area 1 Non-Standard Drainage Structures - Rele	ease for Construction (RFC)
I.II.III.DGN.01.13.SS	Area 1 Sign Structures	
I.II.III.DGN.01.13.SS.03	Sign Structures - Final (100% Level) Plan Packa	ge
I.II.III.DGN.01.13.SS.04	Sign Structures - Release for Construction (RFC	
I.II.III.DGN.01.13.VS	Area 1 VMS Structures	
I.II.III.DGN.01.13.VS.03	VMS Structures - Final (100% Level) Plan Packa	age
I.II.III.DGN.01.13.VS.04	VMS Structures - Release for Construction (RFC	C)
I.II.III.DGN.01.14	Area 1 Urban Design / Landscaping / Aesthetics	
I.II.III.DGN.01.14.1	A1 Urban Design / Landscaping / Aesthetics - Fi	nal (100% Level) Plan Package
I.II.III.DGN.01.14.2	A1 Urban Design / Landscaping / Aesthetics - Re	elease for Construction (RFC)
I.II.III.DGN.02	Area 2	
I.II.III.DGN.02.02	Maintenance of Traffic (MOT)	
I.II.III.DGN.02.02.01	Area 2 - Phase 1 MOT 100% Plan Package	(770)
I.II.III.DGN.02.02.02	Area 2 - Phase 1 MOT Release for Construction	(RFC)
I.II.III.DGN.02.02.03	Area 2 - Phase 2 MOT 100% Plan Package	(770)
I.II.III.DGN.02.02.04	Area 2 - Phase 2 MOT Release for Construction	(RFC)
I.II.III.DGN.02.02.05	Area 2 - Phase 3 MOT 100% Plan Package	(PFO)
I.II.III.DGN.02.02.06	Area 2 - Phase 3 MOT Release for Construction	
I.II.III.DGN.02.03	Intelligent Transportation System (ITS) / Electron	ic foil Collection (ETC)
I.II.III.DGN.02.03.01	Area 2 ITS / ETC Civil Final (100% Level) Plan	Dookaga
I.II.III.DGN.02.03.01.02	Area 2 ITS / ETC Civil - Final (100% Level) Plan	-
I.II.III.DGN.02.03.01.03	Area 2 ITS / ETC Civil - Release for Construction	
I.II.III.DGN.02.03.02	Area 2 ITS / ETC System Design Plans and Deta Area 2 ITS / ETC System Design - Final (100% I	
☐ I.II.III.DGN.02.03.02.02 ☐ I.II.III.DGN.02.03.02.03	Area 2 ITS / ETC System Design - Piliar (100% L	•
I.II.III.DGN.02.06	Area 2 Roadway Pavements	onou doubli (141 O)
- Milling Ott. 02.00	7 TOU E MOUNTAIN AVOIDANTE	
	D 44 - 6405	20.10
	Page 11 of 135	© Oracle Corporation
1 ·		I .

		31-May-17 01:34
WBS Code	WBS Name	
■ 111111 DON 02 06 04	Area 2. L.70 Mainline and CDOT Boodway Payers	ont Dogian Bonort
I.II.III.DGN.02.06.01	Area 2, I-70 Mainline and CDOT Roadway Pavement Design	
I.II.III.DGN.02.06.04	Area 2, Supplemental Geotechnical Investigation F	·
I.II.III.DGN.02.06.05	Area 2, Supplemental Geotechnical Investigation F	
I.II.III.DGN.02.06.06	Area 2, Supplemental Geotechnical Investigation F	
I.II.III.DGN.02.06.08	Area 2, PCCP Jointing Plan, I-70 Mainline	gana, saaana,
I.II.III.DGN.02.06.09	Area 2, PCCP Jointing Plan, CDOT and Local Age	ncy Roadways
I.II.III.DGN.02.07	Earthwork / Geotechnical Investigation	,
I.II.III.DGN.02.07.PV	Pavement	
I.II.III.DGN.02.07.S2	Bridges	
I.II.III.DGN.02.07.S2.12A	S2.08.A - E-17-ADU Quebec EB Exit Rampover I	Denver Rock Island RR
I.II.III.DGN.02.07.S2.19A	S1.19.A - E-17-AFG 170 EB over Dahlia Street	
I.II.III.DGN.02.07.S2.18A	S1.18.A - E-17-AFF I70WB over Dahla Street	
I.II.III.DGN.02.07.S2.11A	S2.07.A - E-17-AFO I70 EB over Denver Rock Is	and RR
I.II.III.DGN.02.07.S2.15A	S2.10.A - E-17-AFR 170 ⊞ over Quebec Street	
I.II.III.DGN.02.07.S2.14A	S2.09.A - E-17-AFQ I70 WB over Quebec Street	
I.II.III.DGN.02.07.S2.01A	S2.01.A - E-17-AFH I70 WB over Holly Street	
I.II.III.DGN.02.07.S2.05A	S2.03.A - E-17-AFJ 170 WB over Monaco Street	
I.II.III.DGN.02.07.S2.06A	S2.04.A - E-17-AFK I70 EB over Monaco Street	
I.II.III.DGN.02.07.S2.08A	S2.05.A - E-17-ADT North Stapleton over Denver	
I.II.III.DGN.02.07.S2.10A	S2.06.A - E-17-AFN 170 WB over Denver Rock Is	sland RR
I.II.III.DGN.02.07.S2.02A	S2.02.A - E-17-AFI I70 EB over Holly Street	
I.II.III.DGN.02.07.W2	Walls	
I.II.III.DGN.02.07.W2.01	W2.01 - Eastbound I-70 to Holly off-ramp	
I.II.III.DGN.02.07.W2.02	W2.02 - Eastbound I-70 to Holly Bridge	
I.II.III.DGN.02.07.W2.03 I.II.III.DGN.02.07.W2.04	W2.03 - Westbound I-70 from Holly on-ramp W2.04 - Westbound I-70 West of Holly Bridge	
I.II.III.DGN.02.07.W2.05	W2.05- Eastbound I-70 from Holly Bridge	
I.II.III.DGN.02.07.W2.06	W2.06 - Eastbound I-70 Holly Street on-ramp	
I.II.III.DGN.02.07.W2.07	W2.07 - Westbound I-70 to Holly Bridge	
I.II.III.DGN.02.07.W2.08	W2.08 - Westbound I-70 Holly off-ramp	
I.II.III.DGN.02.07.W2.10	W2.10 - Eastbound I-70 Quebec off-ramp	
I.II.III.DGN.02.07.W2.11	W2.11 - Westbound I-70 to Monaco	
I.II.III.DGN.02.07.W2.12	W2.12 - Quebec Westbound on-ramp (West of DRIR)	
I.II.III.DGN.02.07.W2.13	W2.13 - Quebec Westbound on-ramp (East of DF	RIR)
I.II.III.DGN.02.07.W2.16	W2.16 - Quebec Eastbound off-ramp (SE of DRIR	3)
I.II.III.DGN.02.07.W2.18	W2.18 - Quebec (NW Quadrant)	
I.II.III.DGN.02.07.W2.09	W2.09 - Eastbound I-70 from Monaco Bridge	
I.II.III.DGN.02.07.BC	Area 2 Box Culverts	
- I.II.III.DGN.02.07.DW	Drainage Weirs and Gates	
I.II.III.DGN.02.07.ND	Non-Standard Drainage Structures	
I.II.III.DGN.02.07.08	Sign and VMS Structures	
I.II.III.DGN.02.08	Drainage	
I.II.III.DGN.02.08.02	Area 2 - I-70 and CDOT Roadways Drainage	1/4000/ 1 1/1000
I.II.III.DGN.02.08.02.02.03	Area 2 - I-70 and CDOT Roadways Drainage Fina	
I.II.III.DGN.02.08.02.02.04	Area 2 - I-70 and CDOT Roadways Drainage Rele	ease for Construction (RFC)
I.II.III.DGN.02.08.03	Area 2 - Local Streets Drainage	I) Plan Package
I.II.III.DGN.02.08.03.02.03	Area 2 - Local Streets Drainage Final (100% Leve	· · · · · · · · · · · · · · · · · · ·
I.II.III.DGN.02.08.03.02.04	Area 2 - Local Streets Drainage Release for Construction (RFC)	
I.II.III.DGN.02.08.04.01	Area 2 - Interim Drainage Report Area 2 - Interim Drainage Report - 100% Submitta	1
I.II.III.DGN.02.08.04.02	Area 2 - Interim Drainage Report - 100% Submittal Area 2 - Interim Drainage Report - RFC Submittal	
I.II.III.DGN.02.08.05	Area 2 - Interim Water Quality Report	
I.II.III.DGN.02.08.05.01	Area 2 - Interim Water Quality Report - 100% Submittal	
I.II.III.DGN.02.08.05.02	Area 2 - Interim Water Quality Report - RFC Subm	
	·	
	Page 12 of 135	© Oracle Corporation

		31-May-17 01:34
WBS Code	WBS Name	or may in one.
I.II.III.DGN.02.08.06	Area 2 - Temporary Drainage Plans - Phase 1	
I.II.III.DGN.02.08.06.01	Area 2 - Temporary Drainage Plans - Phase 1 - 1	
I.II.III.DGN.02.08.06.02	Area 2 - Temporary Drainage Plans - Phase 1 - F	RFC Submittal
I.II.III.DGN.02.08.07	Area 2 - Temporary Drainage Plans - Phase 2	0.00/ O. J. W. J. J. J. W. J. J. J. W. O. J. W. J. J. J. W. O. J. W. J. J. J. W. O. J. W. J. J. J. W. W. J. W. W. J. W. W. J. W. W. J. W. W. J. W. W. J. W. W. J. W. W. J. W. W. J. W. W. W. J. W. W. W. J. W.
I.II.III.DGN.02.08.07.01	Area 2 - Temporary Drainage Plans - Phase 2 - 1	
I.II.III.DGN.02.08.07.02	Area 2 - Temporary Drainage Plans - Phase 2 - F Area 2 Roadway	C Submittal
I.II.III.DGN.02.09 	Stapleton Ave North & South - Colorado to DRIR	
I.II.III.DGN.02.09.03.02	Stapleton Ave North & South - Colorado to DRIR	- Preliminary (30% Level) Plan Packag
I.II.III.DGN.02.09.03.03	Stapleton Ave North & South - Colorado to DRIR	
I.II.III.DGN.02.09.03.04	Stapleton Ave North & South - Colorado to DRIR	· · · · · · · · · · · · · · · · · · ·
I.II.III.DGN.02.09.01	Area 2 Mainline Roadway Package	,
I.II.III.DGN.02.09.01.03	Area 2 Mainline Roadway Package - Final (100%	Level) Plan Package
I.II.III.DGN.02.09.01.04	Area 2 Mainline Roadway Package - Release for	Construction (RFC)
I.II.III.DGN.02.09.02	Area 2 Local Roadway Package	
I.II.III.DGN.02.09.02.03	Area 2 Local Roadway Package - Final (100% Le	evel) Plan Package
I.II.III.DGN.02.09.02.04	Area 2 Local Roadway Package - Release for Co	onstruction (RFC)
I.II.III.DGN.02.11	Area 2 - Pavement Markings, Signalization and Li	ighting
I.II.III.DGN.02.11.01	Area 2 - Pavement Markings, Signalization and Li	ighting - Final (100% Level) Plan Packa
_ !.II.III.DGN.02.11.03	Area 2 - Pavement Markings, Signalization and Li	ighting - Release for Construction (RFC
I.II.III.DGN.02.13	Area 2 Structures	
I.II.III.DGN.02.13.S2	Area 2 Bridges	Decree Deck blood DD
I.II.III.DGN.02.13.S2.08A	S2.08.A - Cushes EB Fitt Barra aver Barras Pa	
I.II.III.DGN.02.13.S2.08A.01	S2.08.A - Quebec EB Exit Ramp over Denver Ro	
I.II.III.DGN.02.13.S2.08A.02	S2.08.A - Quebec EB Exit Ramp over Denver Ro S2.08.A - Quebec EB Exit Ramp over Denver Ro	
I.II.III.DGN.02.13.S2.08A.04	S2.08.A - Quebec EB Exit Ramp over Denver Ro	
I.II.III.DGN.02.13.S2.07A	S2.07.A - E-17-AFO I70 EB over Denver Rock Is	
I.II.III.DGN.02.13.S2.07A.01	S2.07.A - I70 EB over Denver Rock Island RR - S	Structural Concept Reports / Plans
I.II.III.DGN.02.13.S2.07A.02	S2.07.A - I70 EB over Denver Rock Island RR - I	
I.II.III.DGN.02.13.S2.07A.03	S2.07.A - I70 EB over Denver Rock Island RR - I	Final (100% Level) Plan Package
I.II.III.DGN.02.13.S2.07A.04	S2.07.A - I70 EB over Denver Rock Island RR - I	Release for Construction (RFC)
I.II.III.DGN.02.13.S2.18A1	S1.18.A - E-17-AFF I70 WB over Dahlia Street	
I.II.III.DGN.02.13.S2.18A1.0		Concept Reports / Plans
I.II.III.DGN.02.13.S2.18A1.02	S1.18.A - I70 WB over Dahlia Street - Preliminary	(30% Level) Plan Package
I.II.III.DGN.02.13.S2.18A1.03	S1.18.A - I70 WB over Dahlia Street - Final (100%)	% Level) Plan Package
I.II.III.DGN.02.13.S2.18A1.04		r Construction (RFC)
I.II.III.DGN.02.13.S2.19A1	S1.19.A - E-17-AFG I70 EB over Dahlia Street	
I.II.III.DGN.02.13.S2.19A1.0		' '
I.II.III.DGN.02.13.S2.19A1.02	•	· · · · · · · · · · · · · · · · · · ·
I.II.III.DGN.02.13.S2.19A1.03 I.II.III.DGN.02.13.S2.19A1.04 III.III.DGN.02.13.S2.19A1.04	·	· · · · · · · · · · · · · · · · · · ·
I.II.III.DGN.02.13.52.10A	S2.10.A - E-17-AFR 170 B over Quebec Street	
I.II.III.DGN.02.13.S2.10A.01	S2.10.A - E-17-AFR I70 B over Quebec Street	
I.II.III.DGN.02.13.S2.10A.02	S2.10.A - E-17-AFR I70 B over Quebec Street	• •
I.II.III.DGN.02.13.S2.10A.03	S2.10.A - E-17-AFR 170 EB over Quebec Street	, , ,
I.II.III.DGN.02.13.S2.10A.04	S2.10.A - E-17-AFR 170 EB over Quebec Street	
I.II.III.DGN.02.13.S2.09A	S2.09.A - E-17-AFQ I70 WB over Quebec Stree	t
I.II.III.DGN.02.13.S2.09A.01	S2.09.A - E-17-AFQ I70 WB over Quebec Stree	t - Structural Concept Reports / Plans
I.II.III.DGN.02.13.S2.09A.02	S2.09.A - E-17-AFQ I70 WB over Quebec Stree	t - Preliminary (30% Level) Plan Packa
I.II.III.DGN.02.13.S2.09A.03	S2.09.A - E-17-AFQ I70 WB over Quebec Stree	t-Final (100% Level) Plan Package
I.II.III.DGN.02.13.S2.09A.04	S2.09.A - E-17-AFQ I70 WB over Quebec Stree	t - Release for Construction (RFC)
I.II.III.DGN.02.13.S2.05A	S2.05.A - E-17-ADT North Stapleton over Denve	
I.II.III.DGN.02.13.S2.05A.01	S2.05.A - North Stapleton over Denver Rock Isla	
I.II.III.DGN.02.13.S2.05A.02	S2.05.A - North Stapleton over Denver Rock Isla	na kk - Preiminary (30% Level) Plan F
	Page 13 of 135	© Oracle Corporation

		31-May-17 01:34	
WBS Code	WBS Name	01 May 17 01.04	
I.II.III.DGN.02.13.S2.05A.03	S2.05.A - North Stapleton over Denver Rock Isla	nd RR - Final (100% Level) Plan Packa	
I.II.III.DGN.02.13.S2.05A.04	S2.05.A - North Stapleton over Denver Rock Isla	· · ·	
I.II.III.DGN.02.13.S2.06A	S2.06.A - E-17-AFN 170 WB over Denver Rock		
I.II.III.DGN.02.13.S2.06A.01	S2.06.A- I70 WB over Denver Rock Island RR -		
I.II.III.DGN.02.13.S2.06A.02		· · · · · · · · · · · · · · · · · · ·	
I.II.III.DGN.02.13.S2.06A.03	S2.06.A - I70 WB over Denver Rock Island RR -	· · · · · · · · · · · · · · · · · · ·	
I.II.III.DGN.02.13.S2.06A.04	S2.06.A - I70 WB over Deriver Rock Island RR -		
I.II.III.DGN.02.13.S2.04A	S2.04.A - E-17-AFK I70 EB over Monaco Street		
I.II.III.DGN.02.13.S2.04A.01	S2.04.A - E-17-AFK I70 EB over Monaco Street S2.04.A - E-17-AFK I70 EB over Monaco Street		
I.II.III.DGN.02.13.S2.04A.03	S2.04.A - E-17-AF K I70 EB over Monaco Street		
I.II.III.DGN.02.13.S2.04A.04	S2.04.A - E-17-AF K I70 EB over Monaco Street		
I.II.III.DGN.02.13.S2.02A	S2.02.A - E-17-AFI I70 B over Holly Street		
I.II.III.DGN.02.13.S2.02A.01	S2.02.A - E-17-AF1 170 ⊞ over Holly Street - Str	ructural Concept Reports / Plans	
I.II.III.DGN.02.13.S2.02A.02	·	· ·	
I.II.III.DGN.02.13.S2.02A.03	S2.02.A - E-17-AFI I70 B over Holly Street - Fir	nal (100% Level) Plan Package	
I.II.III.DGN.02.13.S2.02A.04	S2.02.A - E-17-AFI I70 ⊞ over Holly Street - Re	elease for Construction (RFC)	
I.II.III.DGN.02.13.S2.01A	S2.01.A - E-17-AFH 170 WB over Holly Street		
I.II.III.DGN.02.13.S2.01A.01	S2.01.A - E-17-AFH 170 WB over Holly Street - S	Structural Concept Reports / Plans	
I.II.III.DGN.02.13.S2.01A.02	S2.01.A - E-17-AFH 170 WB over Holy Street - F	Preliminary (30% Level) Plan Package	
I.II.III.DGN.02.13.S2.01A.03	S2.01.A - E-17-AFH 170 WB over Holly Street - F	Final (100% Level) Plan Package	
I.II.III.DGN.02.13.S2.01A.04	S2.01.A - E-17-AFH 170 WB over Holly Street - F	Release for Construction (RFC)	
I.II.III.DGN.02.13.S2.03A	S2.03.A - E-17-AFJ I70 WB over Monaco Street	i e e e e e e e e e e e e e e e e e e e	
I.II.III.DGN.02.13.S2.03A.01	S2.03.A - E-17-AFJ I70 WB over Monaco Street		
I.II.III.DGN.02.13.S2.03A.02		· · · · · · · · · · · · · · · · · · ·	
I.II.III.DGN.02.13.S2.03A.03			
I.II.III.DGN.02.13.S2.03A.04	S2.03.A - E-17-AFJ I70 WB over Monaco Street	t - Release for Construction (RFC)	
I.II.III.DGN.02.13.RW	Area 2 Walls		
I.II.III.DGN.02.13.RW.01	W2.01 - Eastbound I-70 to Holly off-ramp W2.01 - Eastbound I-70 to Holly off-ramp - Struc	tural Concent Reports / Plans	
I.II.III.DGN.02.13.RW.01.02	W2.01 - Eastbound I-70 to Holly off-ramp - Prelin		
I.II.III.DGN.02.13.RW.01.03	W2.01 - Eastbound I-70 to Holly off-ramp - Final (100% Level) Plan Package		
I.II.III.DGN.02.13.RW.01.04	W2.01 - Eastbound I-70 to Holly off-ramp - Release for Construction (RFC)		
I.II.III.DGN.02.13.RW.02	W2.02 - Eastbound I-70 to Holly Bridge		
I.II.III.DGN.02.13.RW.02.01	W2.02 - Eastbound I-70 to Holly Bridge - Structur	ral Concept Reports / Plans	
I.II.III.DGN.02.13.RW.02.02	W2.02 - Eastbound I-70 to Holly Bridge - Prelimin	nary (30% Level) Plan Package	
I.II.III.DGN.02.13.RW.02.03	W2.02 - Eastbound I-70 to Holly Bridge - Final (1	00% Level) Plan Package	
I.II.III.DGN.02.13.RW.02.04	W2.02 - Eastbound I-70 to Holly Bridge - Release	e for Construction (RFC)	
I.II.III.DGN.02.13.RW.03	W2.03 - Westbound I-70 from Holly on-ramp		
I.II.III.DGN.02.13.RW.03.01	W2.03 - Westbound I-70 from Holly on-ramp - St		
I.II.III.DGN.02.13.RW.03.02	W2.03 - Westbound I-70 from Holly on-ramp - Preliminary (30% Level) Plan Package		
I.II.III.DGN.02.13.RW.03.03	W2.03 - Westbound I-70 from Holly on-ramp - Final (100% Level) Plan Package		
I.II.III.DGN.02.13.RW.03.04	W2.03 - Westbound I-70 from Holly on-ramp - Release for Construction (RFC)		
I.II.III.DGN.02.13.RW.04	W2.04 - Westbound I-70 West of Holly Bridge		
I.II.III.DGN.02.13.RW.04.01	W2.04 - Westbound I-70 West of Holly Bridge - Structural Concept Reports / Plans W2.04 - Westbound I-70 West of Holly Bridge - Proliminary (30% Level) Plan Backage		
I.II.III.DGN.02.13.RW.04.03	W2.04 - Westbound I-70 West of Holly Bridge - Preliminary (30% Level) Plan Package W2.04 - Westbound I-70 West of Holly Bridge - Final (100% Level) Plan Package		
I.II.III.DGN.02.13.RW.04.04			
I.II.III.DGN.02.13.RW.05	W2.05- Eastbound I-70 West of Holly Bridge W2.05- Eastbound I-70 from Holly Bridge		
I.II.III.DGN.02.13.RW.05.01	W2.05- Eastbound I-70 from Holly Bridge - Structural Concept Reports / Plans		
I.II.III.DGN.02.13.RW.05.02	W2.05- Eastbound I-70 from Holly Bridge - Preliminary (30% Level) Plan Package		
I.II.III.DGN.02.13.RW.05.03	W2.05- Eastbound I-70 from Holly Bridge - Final (100% Level) Plan Package		
I.II.III.DGN.02.13.RW.05.04	W2.05- Eastbound I-70 from Holly Bridge - Release for Construction (RFC)		
I.II.III.DGN.02.13.RW.06	W2.06 - Eastbound I-70 Holly Street on-ramp		
I.II.III.DGN.02.13.RW.06.01	W2.06 - Eastbound I-70 Holly Street on-ramp - S	structural Concept Reports / Plans	
	Page 14 of 135	© Oracle Corporation	

		31-May-17 01:34
WBS Code	WBS Name	
I.II.III.DGN.02.13.RW.06.02	W2.06 - Eastbound I-70 Holly Street on-ramp - P	• • • • • • • • • • • • • • • • • • • •
I.II.III.DGN.02.13.RW.06.03	W2.06 - Eastbound I-70 Holly Street on-ramp - F	
I.II.III.DGN.02.13.RW.06.04	W2.06 - Eastbound I-70 Holly Street on-ramp - R	Release for Construction (RFC)
I.II.III.DGN.02.13.RW.07	W2.07 - Westbound I-70 to Holly Bridge	and Occasion Branch (Plans
I.II.III.DGN.02.13.RW.07.01	W2.07 - Westbound I-70 to Holly Bridge - Structu	
I.II.III.DGN.02.13.RW.07.02	W2.07 - Westbound I-70 to Holly Bridge - Prelimi	- · ·
☐ I.II.III.DGN.02.13.RW.07.03 ☐ I.II.III.DGN.02.13.RW.07.04	W2.07 - Westbound I-70 to Holly Bridge - Final (* W2.07 - Westbound I-70 to Holly Bridge - Releas	
I.II.III.DGN.02.13.RW.07.04	W2.08 - Westbound I-70 to Holly off-ramp	e for Construction (RFC)
I.II.III.DGN.02.13.RW.08.01	W2.08 - Westbound I-70 Holly off-ramp - Structu	iral Concent Reports / Plans
I.II.III.DGN.02.13.RW.08.02	W2.08 - Westbound I-70 Holly off-ramp - Prelimin	
I.II.III.DGN.02.13.RW.08.03	W2.08 - Westbound I-70 Holly off-ramp - Final (1	- · ·
I.II.III.DGN.02.13.RW.08.04	W2.08 - Westbound I-70 Holly off-ramp - Releas	· · · · · · · · · · · · · · · · · · ·
I.II.III.DGN.02.13.RW.09	W2.09 - Eastbound I-70 from Monaco Bridge	
I.II.III.DGN.02.13.RW.09.01	W2.09 - Eastbound I-70 from Monaco Bridge - S	tructural Concept Reports / Plans
I.II.III.DGN.02.13.RW.09.02	W2.09 - Eastbound I-70 from Monaco Bridge - P	reliminary (30% Level) Plan Package
I.II.III.DGN.02.13.RW.09.03	W2.09 - Eastbound I-70 from Monaco Bridge - F	inal (100% Level) Plan Package
I.II.III.DGN.02.13.RW.09.04	W2.09 - Eastbound I-70 from Monaco Bridge - R	elease for Construction (RFC)
I.II.III.DGN.02.13.RW.10	W2.10 - Eastbound I-70 Quebec off-ramp	
I.II.III.DGN.02.13.RW.10.01	W2.10 - Eastbound I-70 Quebec off-ramp - Struc	ctural Concept Reports / Plans
I.II.III.DGN.02.13.RW.10.02	W2.10 - Eastbound I-70 Quebec off-ramp - Preli	minary (30% Level) Plan Package
I.II.III.DGN.02.13.RW.10.03	W2.10 - Eastbound I-70 Quebec off-ramp - Final	l (100% Level) Plan Package
I.II.III.DGN.02.13.RW.10.04	W2.10 - Eastbound I-70 Quebec off-ramp - Rele	ase for Construction (RFC)
I.II.III.DGN.02.13.RW.11	W2.11 - Westbound I-70 to Monaco	
I.II.III.DGN.02.13.RW.11.01	W2.11 - Westbound I-70 to Monaco - Structural	Concept Reports / Plans
I.II.III.DGN.02.13.RW.11.02	W2.11 - Westbound I-70 to Monaco - Preliminary	· · · · · · · · · · · · · · · · · · ·
I.II.III.DGN.02.13.RW.11.03	W2.11 - Westbound I-70 to Monaco - Final (1009	· · · · · · · · · · · · · · · · · · ·
I.II.III.DGN.02.13.RW.11.04	W2.11 - Westbound I-70 to Monaco - Release fo	
I.II.III.DGN.02.13.RW.12	W2.12 - Quebec Westbound on-ramp (West of I	
I.II.III.DGN.02.13.RW.12.01	W2.12 - Quebec Westbound on-ramp (West of I	
I.II.III.DGN.02.13.RW.12.02	W2.12 - Quebec Westbound on-ramp (West of DRIR) - Preliminary (30% Level) Plan P	
☐ I.II.III.DGN.02.13.RW.12.03 ☐ I.II.III.DGN.02.13.RW.12.04	W2.12 - Quebec Westbound on-ramp (West of DRIR) - Final (100% Level) Plan Packa W2.12 - Quebec Westbound on-ramp (West of DRIR) - ase for Construction (RFC)	
I.I.III.DGN.02.13.RW.13	W2.13 - Quebec Westbound on-ramp (West of D	· · · · · · · · · · · · · · · · · · ·
I.II.III.DGN.02.13.RW.13.01	W2.13 - Quebec Westbound on-ramp (East of D	
I.II.III.DGN.02.13.RW.13.02	W2.13 - Quebec Westbound on-ramp (East of D	
I.II.III.DGN.02.13.RW.13.03	W2.13 - Quebec Westbound on-ramp (East of D	
I.II.III.DGN.02.13.RW.13.04	W2.13 - Quebec Westbound on-ramp (East of D	
I.II.III.DGN.02.13.RW.16	W2.16 - Quebec Eastbound off-ramp (SE of DRI	
I.II.III.DGN.02.13.RW.16.01	W2.16 - Quebec Eastbound off-ramp (SE of DRI	R) - Structural Concept Reports / Plans
I.II.III.DGN.02.13.RW.16.02	W2.16 - Quebec Eastbound off-ramp (SE of DRI	R) - Preliminary (30% Level) Plan Pack
I.II.III.DGN.02.13.RW.16.03	W2.16 - Quebec Eastbound off-ramp (SE of DRI	R) - Final (100% Level) Plan Package
I.II.III.DGN.02.13.RW.16.04	W2.16 - Quebec Eastbound off-ramp (SE of DRI	R) - Release for Construction (RFC)
I.II.III.DGN.02.13.RW.18	W2.18 - Quebec (NW Quadrant)	
I.II.III.DGN.02.13.RW.18.01	W2.18 - Quebec (NW Quadrant) - Structural Concept Reports / Plans	
I.II.III.DGN.02.13.RW.18.02	W2.18 - Quebec (NW Quadrant) - Preliminary (30% Level) Plan Package	
I.II.III.DGN.02.13.RW.18.03	W2.18 - Quebec (NW Quadrant) - Final (100% Level) Plan Package	
I.II.III.DGN.02.13.RW.18.04		
I.II.III.DGN.02.13.BC	Area 2 Box Culverts	
I.II.III.DGN.02.13.BC.01	Area 2 Box Culverts - Structural Concept Reports / Plans	
I.II.III.DGN.02.13.BC.02	Area 2 Box Culverts - Preliminary (30% Level) Plan Package	
I.II.III.DGN.02.13.BC.03	Area 2 Box Culverts - Final (100% Level) Plan Package	
I.II.III.DGN.02.13.BC.04	Area 2 Box Culverts - Release for Construction (RFC)	
☐ I.II.III.DGN.02.13.DW ☐ I.II.III.DGN.02.13.DW.03	Area 2 Drainage Weirs and Gates Area 2 Drainage Weirs and Gates - Final (100%	Level\ Plan Package
1.II.III.DON.02.13.DVV.03	, a ca 2 Dramage Well 3 and Gates - 1 mai (100%	2010), Fidit Fidonago
	D 45 -5405	20 10 "
	Page 15 of 135	© Oracle Corporation
1		1

		31-May-17 01:34	
WBS Code	WBS Name	,	
LILIII DON 00 40 DW 04	Assa 2 Desirence Weire and Cotton Delegan for	Construction (DEC)	
I.II.III.DGN.02.13.DW.04	Area 2 Drainage Weirs and Gates - Release for Area 2 Non-Standard Drainage Structures	Construction (RFC)	
I.II.III.DGN.02.13.ND.03	Area 2 Non-Standard Drainage Structures - Fina	L(100% Level) Plan Package	
I.II.III.DGN.02.13.ND.04	Area 2 Non-Standard Drainage Structures - Rele	· · · · · · · · · · · · · · · · · · ·	
I.II.III.DGN.02.13.SS	Area 2 Sign Structures	(. 1. 5)	
I.II.III.DGN.02.13.SS.03	Area 2 Sign Structures - Final (100% Level) Plan	Package	
I.II.III.DGN.02.13.SS.04	Area 2 Sign Structures - Release for Constructio	-	
I.II.III.DGN.02.13.VS	Area 2 VMS Structures		
I.II.III.DGN.02.13.VS.03	Area 2 VMS Structures - Final (100% Level) Plar	n Package	
I.II.III.DGN.02.13.VS.04	Area 2 VMS Structures - Release for Construction	on (RFC)	
- I.II.III.DGN.02.14	Area 2 Urban Design / Landscaping / Aesthetics		
I.II.III.DGN.02.14.1	Area 2 Urban Design / Landscaping / Aesthetics	- Final (100% Level) Plan Package	
I.II.III.DGN.02.14.2	Area 2 Urban Design / Landscaping / Aes the tics	- Release for Construction (RFC)	
I.II.III.DGN.03	Area 3, 4, 5		
I.II.III.DGN.03.02	Maintenance of Traffic (MOT)		
I.II.III.DGN.03.02.01	Area 3 - Phase 1 MOT 100% Plan Package		
I.II.III.DGN.03.02.02	Area 3 - Phase 1 MOT Release for Construction	(RFC)	
I.II.III.DGN.03.02.03	Area 3 - Phase 2 MOT 100% Plan Package	(DEO)	
I.II.III.DGN.03.02.04	Area 3 - Phase 2 MOT Release for Construction		
I.II.III.DGN.03.03	Intelligent Transportation System (ITS) / Electron	ic Toil Collection (ETC)	
I.II.III.DGN.03.03.01	Area 345 ITS / ETC Civil Final / 100% Level) Pla	Package	
I.II.III.DGN.03.03.01.02	Area 345 ITS / ETC Civil - Final (100% Level) Pla Area 345 ITS / ETC Civil - Release for Construct	-	
I.II.III.DGN.03.03.02	Area 345 ITS / ETC System Design Plans and De		
I.II.III.DGN.03.03.02.02	Area 345 ITS / ETC System Design - Final (100%		
I.II.III.DGN.03.03.02.03	Area 345 ITS / ETC System Design - Release for	•	
I.II.III.DGN.03.03.03	Area 345 - Node Building at I-70/Airport	(1,	
I.II.III.DGN.03.03.03.01.01	Area 345 - Node Building at I-70/Airport Concept	Plan Package	
I.II.III.DGN.03.03.03.01.02	Area 345 - Node Building at I-70/Airport Prelimina		
I.II.III.DGN.03.03.03.01.03	Area 345 - Node Building at I-70/Airport Final (10	Area 345 - Node Building at I-70/Airport Final (100% Level) Plan Package	
I.II.III.DGN.03.03.03.01.04	Area 345 - Node Building at I-70/Airport Release for Construction (RFC)		
I.II.III.DGN.03.06	Area 345 Roadway Pavements		
I.II.III.DGN.03.06.01	Area 345, I-70 Mainline and CDOT Roadway Pavement Design Report		
I.II.III.DGN.03.06.02	Area 345, Local Agency Roadways Pavement De	Area 345, Local Agency Roadways Pavement Design Report	
I.II.III.DGN.03.06.04	Area 345, Supplemental Geotechnical Investigati	Area 345, Supplemental Geotechnical Investigation Report - I-70 Mainline	
I.II.III.DGN.03.06.05	-	Area 345, Supplemental Geotechnical Investigation Report - CDOT Roadways	
I.II.III.DGN.03.06.06		Area 345, Supplemental Geotechnical Investigation Report - Local Agency Roadways	
I.II.III.DGN.03.06.08	-	Area 345, PCCP Jointing Plan, I-70 Mainline	
I.II.III.DGN.03.06.09		Area 345, PCCP Jointing Plan, CDOT and Local Agency Roadways	
I.II.III.DGN.03.07	Area 345 Geotechnical Investigation Pavement		
I.II.III.DGN.03.07.PV III.III.DGN.03.07.S3			
I.II.III.DGN.03.07.S3.01A	Area 345 Bridges S3 01 A - E-17-AFS 1270 over 170		
I.II.III.DGN.03.07.S3.501A	S5.01.A - E-17-AFT I70 WB over Peoria Street	S3.01.A - E-17-AFS 1270 over 170 S5.01.A - E-17-AFT 170 WB over Peoria Street	
I.II.III.DGN.03.07.S3.502A	S5.02.A - E-17-AFU 170 EB over Peoria Street		
I.II.III.DGN.03.07.W3	Area 345 Walls		
I.II.III.DGN.03.07.W3.01	W3.01 - Northwest of I-270 Flyover Bridge		
I.II.III.DGN.03.07.W3.02	W3.02 - Southeast of I-270 Flyover Bridge		
I.II.III.DGN.03.07.W3.03	W3.03 - Southwest of I-270 Flyover Bridge		
I.II.III.DGN.03.07.W3.04	W3.04 - Northeast of I-270 Flyover Bridge		
I.II.III.DGN.03.07.W3.05	W5.01 - Southeast Corner of Havana Street		
I.II.III.DGN.03.07.W3.06	W5.02 - Eastbound on-ramp from Peoria Street		
I.II.III.DGN.03.07.08	Area 345 Sign and VMS Structures		
I.II.III.DGN.03.07.ND	Area 345 Non-Standard Drainage Structures		
I.II.III.DGN.03.07.DW	Area 345 Drainage Weirs and Gates		
	Page 16 of 135	© Oracle Corporation	

		31-May-17 01:34
WBS Code	WBS Name	31-way-17 01.54
_		
I.II.III.DGN.03.07.NB	Area 345 Node Building at I-70/Airport	
I.II.III.DGN.03.08	Area 345 Drainage	
I.II.III.DGN.03.08.02	Area 345 - I-70 and CDOT Roadways	First (4000/ Level) Plea Parkers
I.II.III.DGN.03.08.02.02.03	Area 345 - I-70 and CDOT Roadways Drainage	· · · · · · · · · · · · · · · · · · ·
I.II.III.DGN.03.08.02.02.04	Area 345 - I-70 and CDOT Roadways Drainage	Release for Construction (RFC)
I.II.III.DGN.03.08.03	Area 345 - Local Streets Drainage	aval) Plan Paakaga
I.II.III.DGN.03.08.03.02.03 I.II.III.DGN.03.08.03.02.04	Area 345 - Local Streets Drainage Final (100% L Area 345 - Local Streets Drainage Release for C	· · · · · · · · · · · · · · · · · · ·
I.II.III.DGN.03.08.04	Area 345 - Interim Drainage Report	onstruction (N. O)
I.II.III.DGN.03.08.04.01	Area 345 - Interim Drainage Report - 100% Subi	mittal
I.II.III.DGN.03.08.04.02	Area 345 - Interim Drainage Report - RFC Subm	
I.II.III.DGN.03.08.05	Area 345 - Interim Water Quality Report	
I.II.III.DGN.03.08.05.01	Area 345 - Interim Water Quality Report - 100%	Submittal
I.II.III.DGN.03.08.05.02	Area 345 - Interim Water Quality Report - RFC S	
I.II.III.DGN.03.08.06	Area 345 - Temporary Drainage Plans - Phase 1	
I.II.III.DGN.03.08.06.01	Area 345 - Temporary Drainage Plans - Phase 1	- 100% Submittal
I.II.III.DGN.03.08.06.02	Area 345 - Temporary Drainage Plans - Phase 1	- RFC Submittal
I.II.III.DGN.03.08.07	Area 345 - Temporary Drain age Plans - Phase 2	
I.II.III.DGN.03.08.07.01	Area 345 - Temporary Drainage Plans - Phase 2	- 100% Submittal
- I.II.III.DGN.03.08.07.02	Area 345 - Temporary Drainage Plans - Phase 2	- RFC Submittal
I.II.III.DGN.03.09	Area 345 Roadway	
I.II.III.DGN.03.09.01	Area 3,4,5 Mainline Roadway Package	
I.II.III.DGN.03.09.01.03	Area 3,4,5 Mainline Roadway - Final (100% Leve	·
I.II.III.DGN.03.09.01.04	Area 3,4,5 Mainline Roadway - Release for Cons	truction (RFC)
I.II.III.DGN.03.09.02	Area 3,4,5 Local Roadway Package	
I.II.III.DGN.03.09.02.03	Area 3,4,5 Local Roadway - Final (100% Level) F	-
I.II.III.DGN.03.09.02.04	Area 345 Dovement Markings, Signalization and I	
I.II.III.DGN.03.11	Area 345 Pavement Markings, Signalization and I	
I.II.III.DGN.03.11.01	Area 345 - Pavement Markings, Signalization and Lighting - Final (100% Level) Plan Pac	
- I.II.III.DGN.03.11.03 - I.II.III.DGN.03.13	Area 345 - Pavement Markings, Signalization and Lighting - Release for Construction (R Area 3,4,5 Structures	
I.II.III.DGN.03.13.S3	Area 3,4,5 Bridges	
I.II.III.DGN.03.13.S3.01A	S3.01.A - E-17-AFS I270 over I70	
I.II.III.DGN.03.13.S3.01A.01	S3.01.A - E-17-AFS I270 over I70 - Structural Co	on cept Reports / Plans
I.II.III.DGN.03.13.S3.01A.02	S3.01.A - E-17-AFS I270 over I70 - Preliminary (·
I.II.III.DGN.03.13.S3.01A.03	S3.01.A - E-17-AFS I270 over I70 - Final (100%	· · · · · · · · · · · · · · · · · · ·
I.II.III.DGN.03.13.S3.01A.04	S3.01.A - E-17-AFS I270 over I70 - Release for	Construction (RFC)
I.II.III.DGN.03.13.S3.501A	S5.01.A - E-17-AFT I70 WB over Peoria Street	
I.II.III.DGN.03.13.S3.501A.01	S5.01.A - E-17-AFT I70 WB over Peoria Street -	Structural Concept Reports / Plans
I.II.III.DGN.03.13.S3.501A.02	S5.01.A - E-17-AFT I70 WB over Peoria Street -	Preliminary (30% Level) Plan Package
I.II.III.DGN.03.13.S3.501A.03	S5.01.A - E-17-AFT I70 WB over Peoria Street -	Final (100% Level) Plan Package
I.II.III.DGN.03.13.S3.501A.04	S5.01.A - E-17-AFT I70 WB over Peoria Street -	Release for Construction (RFC)
- I.II.III.DGN.03.13.S3.502A	S5.02.A - E-17-AFU 170 EB over Peoria Street	
I.II.III.DGN.03.13.S3.502A.01	S5.02.A - E-17-AFU 170 B over Peoria Street -	Structural Concept Reports / Plans
I.II.III.DGN.03.13.S3.502A.02	S5.02.A - E-17-AFU 170 B over Peoria Street -	Preliminary (30% Level) Plan Package
I.II.III.DGN.03.13.S3.502A.03		•
I.II.III.DGN.03.13.S3.502A.04		Release for Construction (RFC)
I.II.III.DGN.03.13.W3	Area 3,4,5 Walls	
I.II.III.DGN.03.13.W3.01	W3.01 - Northwest of I-270 Flyover Bridge	ational Compant Departs / Dispa
I.II.III.DGN.03.13.W3.01.01	W3.01 - Northwest of I-270 Flyover Bridge - Structural Concept Reports / Plans W3.01 - Northwest of I-270 Flyover Bridge - Preliminary (30% Level) Plan Package	
I.II.III.DGN.03.13.W3.01.02	•	· · · · · · · · · · · · · · · · · · ·
I.II.III.DGN.03.13.W3.01.03	W3.01 - Northwest of I-270 Flyover Bridge - Fina W3.01 - Northwest of I-270 Flyover Bridge - Rele	· · · · · · · · · · · · · · · · · · ·
I.II.III.DGN.03.13.W3.02	W3.02 - Southeast of I-270 Flyover Bridge W3.02 - Southeast of I-270 Flyover Bridge	add for definition (14)
I.II.III.DGN.03.13.W3.02.01	W3.02 - Southeast of I-270 Flyover Bridge - Stru	ctural Concept Reports / Plans
	Page 17 of 135	© Oracle Corporation

		31-May-17 01:34	
WBS Code	WBS Name		
I.II.III.DGN.03.13.W3.02.02	W3.02 - Southeast of I-270 Flyover Bridge - Prel	iminary (30% Level) Plan Package	
I.II.III.DGN.03.13.W3.02.03	W3.02 - Southeast of I-270 Flyover Bridge - Fina	al (100% Level) Plan Package	
I.II.III.DGN.03.13.W3.02.04	W3.02 - Southeast of I-270 Flyover Bridge - Rele	ease for Construction (RFC)	
I.II.III.DGN.03.13.W3.03	W3.03 - Southwest of I-270 Flyover Bridge		
I.II.III.DGN.03.13.W3.03.01	W3.03 - Southwest of I-270 Flyover Bridge - Stru		
I.II.III.DGN.03.13.W3.03.02	W3.03 - Southwest of I-270 Flyover Bridge - Pre		
I.II.III.DGN.03.13.W3.03.03	W3.03 - Southwest of I-270 Flyover Bridge - Fina	·	
I.II.III.DGN.03.13.W3.03.04	W3.03 - Southwest of I-270 Flyover Bridge - Rele	ease for Construction (RFC)	
I.II.III.DGN.03.13.W3.04	W3.04 - Northeast of I-270 Flyover Bridge	at and Occasion Boundary / Plans	
I.II.III.DGN.03.13.W3.04.01	W3.04 - Northeast of I-270 Flyover Bridge - Stru		
I.II.III.DGN.03.13.W3.04.02	W3.04 - Northeast of I-270 Flyover Bridge - Preli		
I.II.III.DGN.03.13.W3.04.03	W3.04 - Northeast of I-270 Flyover Bridge - Fina	· · · · · · · · · · · · · · · · · · ·	
I.II.III.DGN.03.13.W3.04.04	W3.04 - Northeast of I-270 Flyover Bridge - Rele W5.01 - Southeast Corner of Havana Street	ease for Construction (Ki C)	
I.II.III.DGN.03.13.W3.05.01	W5.01 - Southeast Corner of Havana Street - St	ructural Concent Reports / Plans	
I.II.III.DGN.03.13.W3.05.02	W5.01 - Southeast Corner of Havana Street - Pr	, ,	
I.II.III.DGN.03.13.W3.05.03	W5.01 - Southeast Corner of Havana Street - Fi	• • • • • • • • • • • • • • • • • • • •	
I.II.III.DGN.03.13.W3.05.04	W5.01 - Southeast Corner of Havana Street - Re	· · · · · · · · · · · · · · · · · · ·	
I.II.III.DGN.03.13.W3.06	W5.02 - Eastbound on-ramp from Peoria Street		
I.II.III.DGN.03.13.W3.06.01	W5.02 - Eastbound on-ramp from Peoria Street	- Structural Concept Reports / Plans	
I.II.III.DGN.03.13.W3.06.02	W5.02 - Eastbound on-ramp from Peoria Street		
I.II.III.DGN.03.13.W3.06.03	W5.02 - Eastbound on-ramp from Peoria Street	• •	
I.II.III.DGN.03.13.W3.06.04	W5.02 - Eastbound on-ramp from Peoria Street	· · · · · · · · · · · · · · · · · · ·	
I.II.III.DGN.03.13.DW	Area 345 Drainage Weirs and Gates	,	
I.II.III.DGN.03.13.DW	Area 345 Drainage Weirs and Gates - Final (100	0% Level) Plan Package	
I.II.III.DGN.03.13.DW.04	Area 345 Drainage Weirs and Gates - Release f	Area 345 Drainage Weirs and Gates - Release for Construction (RFC)	
I.II.III.DGN.03.13.ND	Area 345 Non-Standard Drainage Structures		
I.II.III.DGN.03.13.ND.03	Area 345 Non-Standard Drainage Structures - F	Area 345 Non-Standard Drainage Structures - Final (100% Level) Plan Package	
I.II.III.DGN.03.13.ND.04	Area 345 Non-Standard Drainage Structures - R	Area 345 Non-Standard Drainage Structures - Release for Construction (RFC)	
I.II.III.DGN.03.13.SS	Area 345 Sign Structures		
I.II.III.DGN.03.13.SS.03	Area 345 Sign Structures - Final (100% Level) P	Area 345 Sign Structures - Final (100% Level) Plan Package	
I.II.III.DGN.03.13.SS.04	Area 345 Sign Structures - Release for Construc	Area 345 Sign Structures - Release for Construction (RFC)	
I.II.III.DGN.03.13.VS	Area 345 VMS Structures	Area 345 VMS Structures	
I.II.III.DGN.03.13.VS.03	Area 345 VMS Structures - Final (100% Level) P	Area 345 VMS Structures - Final (100% Level) Plan Package	
I.II.III.DGN.03.13.VS.04		Area 345 VMS Structures - Release for Construction (RFC)	
I.II.III.DGN.03.13.01	Area 5, Node Building	Area 5, Node Building	
I.II.III.DGN.03.13.01.01	Area 5, Node Building - Structural Concept Repo	Area 5, Node Building - Structural Concept Reports / Plans	
I.II.III.DGN.03.13.01.02	Area 5, Node Building - Preliminary (30% Level) I	Area 5, Node Building - Preliminary (30% Level) Plan Package	
I.II.III.DGN.03.13.01.03	- · · · · · · · · · · · · · · · · · · ·	Area 5, Node Building - Final (100% Level) Plan Package	
I.II.III.DGN.03.13.01.04	· ·	Area 5, Node Building - Release for Construction (RFC)	
I.II.III.DGN.03.14		Area 345 Urban Design / Landscaping / Aesthetics	
I.II.III.DGN.03.14.1		Area 345 Urban Design / Landscaping / Aesthetics - Final (100% Level) Plan Package	
I.II.III.DGN.03.14.2		Area 345 Urban Design / Landscaping / Aesthetics - Release for Construction (RFC)	
I.II.III.DGN.06		Tunnel / Cover Area	
I.II.III.DGN.06.03		Intelligent Transportation System (ITS) / Electronic Toll Collection (ETC)	
I.II.III.DGN.06.03.ere		Tunnel / Cover ITS / ETC Civil	
I.II.III.DGN.06.03.ere.02	·	Tunnel / Cover ITS / ETC Civil - Final (100% Level) Plan Package	
I.II.III.DGN.06.03.ere.03		Tunnel / Cover ITS / ETC Civil - Release for Construction (RFC)	
I.II.III.DGN.06.03.02	-	Tunnel / Cover ITS / ETC System Design Plans and Details Tunnel / Cover ITS / ETC System Design Final (100% Level) Plan Poekage	
I.II.III.DGN.06.03.02.02	-	Tunnel / Cover ITS / ETC System Design - Final (100% Level) Plan Package Tunnel / Cover ITS / ETC System Design - Release for Construction (RFC)	
I.II.III.DGN.06.03		ase to: Constituction (NLC)	
I.II.III.DGN.06.07	S1.11.B - Clayton Street over I70	Tunnel / Cover Area Geotechnical Investigation	
I.II.III.DGN.06.07.03	S1.11.C - Columbine Street over I70		
I.II.III.DGN.06.07.04	Tunnel Cover Area - Geotextile Locations		
	. a.m.s. co. a a.d. Cootoxiiio Edutionid		
	Dama 40 - £405	8 2	
	Page 18 of 135	© Oracle Corporation	

		31-May-17 01:34
WBS Code	WBS Name	
I.II.III.DGN.06.07.01	S1.11.A - Cover Tunnel, Structure	
I.II.III.DGN.06.07.OH1	ST.08 - N46th Ave Overhang -York St. to Joseph	
I.II.III.DGN.06.07.0H2	ST.09 - N46th Ave Overhang - Josephine St. to 0	
I.II.III.DGN.06.07.0H3	ST.10 - N46th Ave Overhang - Clayton St. to Fill	
I.II.III.DGN.06.07.0H4	ST.11 - N46th Ave Overhang - Fillmore St. to Milk	waukee St.
I.II.III.DGN.06.07.05	GT.70: Tunnel Area, Ventilation Buildings	Lim
☐ I.II.III.DGN.06.07.06 ☐ I.II.III.DGN.06.12	GT.80: Tunnel Area, Ventilation Building and Plen Cover MEP Systems	um
I.II.III.DGN.06.12.02	Tunnel / Cover Mechanical / Electrical / Plumbing	(MED)
I.II.III.DGN.06.12.02.02	Tunnel / Cover Mechanical / Electrical / Plumbing	
I.II.III.DGN.06.12.02.03	Tunnel / Cover Mechanical / Electrical / Plumbing	
I.II.III.DGN.06.12.02.04	Tunnel / Cover Mechanical / Electrical / Plumbing	
I.II.III.DGN.06.12.03	Tunnel / Cover Area, Cover MEP Design Baselin	
I.II.III.DGN.06.12.04	Tunnel / Cover Area, MEP Commissioning Test I	•
I.II.III.DGN.06.12.05	Tunnel / Cover Area, Functional Design Specific	
I.II.III.DGN.06.12.06	Tunnel / Cover Area, Requirements Traceability	·
I.II.III.DGN.06.13	Tunnel / Cover Structures	
I.II.III.DGN.06.13.11B	S1.11B - Clayton Street over I70	
I.II.III.DGN.06.13.11B.01	S1.11B - Clayton Street over I70 - Structural Con	cept Reports / Plans
I.II.III.DGN.06.13.11B.02	S1.11B - Clayton Street over I70 - Preliminary (3	0% Level) Plan Package
I.II.III.DGN.06.13.11B.03	S1.11B - Clayton Street over I70 - Final (100% L	evel) Plan Package
I.II.III.DGN.06.13.11B.04	S1.11B - Clayton Street over I70 - Release for C	onstruction (RFC)
I.II.III.DGN.06.13.T1	WT1.CV - Cover - North and Center Walls	
I.II.III.DGN.06.13.T1.01	WT1.CV - Cover - North and Center Walls - Stru	ictural Concept Reports / Plans
I.II.III.DGN.06.13.T1.02	WT1.CV - Cover - North and Center Walls - Pre	liminary (30% Level) Plan Package
I.II.III.DGN.06.13.T1.03	WT1.CV - Cover - North and Center Walls - Fina	al (100% Level) Plan Package
I.II.III.DGN.06.13.T1.04	WT1.CV - Cover - North and Center Walls - Rele	ease for Construction (RFC)
I.II.III.DGN.06.13.OH4	S1.23 - N46th Ave Overhang - Fillmore St. to Mil	waukee St.
I.II.III.DGN.06.13.OH4.01	S1.XX.X - N46th Overhang - Fillmore to Milwauk	ee - Structural Concept Reports / Plans
I.II.III.DGN.06.13.OH4.02	S1.XX.X - N46th Overhang - Fillmore to Milwaukee - Preliminary (30% Level) Plan Pack	
I.II.III.DGN.06.13.OH4.03	S1.XX.X - N46th Overhang - Fillmore to Milwaukee - Final (100% Level) Plan Package	
I.II.III.DGN.06.13.OH4.04	S1.XX.X - N46th Overhang - Fillmore to Milwaukee - Release for Construction (RFC)	
I.II.III.DGN.06.13.OH3	S1.22 - N46th Ave Overhang - Clayton St. to Fillmore St.	
I.II.III.DGN.06.13.OH3.01	S1.XX.X - N46th Overhang - Clayton to Fillmore - Structural Concept Reports / Plans	
I.II.III.DGN.06.13.OH3.02	S1.XX.X - N46th Overhang - Clayton to Fillmore - Preliminary (30% Level) Plan Package	
I.II.III.DGN.06.13.OH3.03	S1.XX.X - N46th Overhang - Clayton to Fillmore	· · · · · · · · · · · · · · · · · · ·
I.II.III.DGN.06.13.0H3.04	S1.XX.X - N46th Overhang - Clayton to Fillmore - Release for Construction (RFC)	
I.II.III.DGN.06.13.OH2	S1.21- N46th Ave Overhang - Josephine St. to C	
I.II.III.DGN.06.13.0H2.01	S1.XX.X - N46th Overhang - Josephine to Colum	, ,
I.II.III.DGN.06.13.0H2.02	S1.XX.X - N46th Overhang - Josephine to Colum	
I.II.III.DGN.06.13.0H2.03	S1.XX.X - N46th Overhang - Josephine to Columbine - Final (100% Level) Plan Package	
I.II.III.DGN.06.13.0H2.04	S1.XX.X - N46th Overhang - Josephine to Columbine - Release for Construction (RFC)	
I.II.III.DGN.06.13.OH1	S1.20 - N46th Overhang - York St. to Josephine St.	
I.II.III.DGN.06.13.0H1.01	S1.XX.X - N46th Overhang - York to Josephine - Structural Concept Reports / Plans	
I.II.III.DGN.06.13.OH1.02	S1.XX.X - N46th Overhang - York to Josephine - Preliminary (30% Level) Plan Package	
I.II.III.DGN.06.13.OH1.04	S1.XX.X - N46th Overhang - York to Josephine- Final (100% Level) Plan Package S1.XX.X - N46th Overhang - York to Josephine - Release for Construction (RFC)	
I.II.III.DGN.06.13.11C	S1.11C - Columbine Street over I70	Tracease for construction (I'd C)
I.II.III.DGN.06.13.11C.01	S1.11C - Columbine Street over I70 - Structural (Concent Reports / Plans
I.II.III.DGN.06.13.11C.02	S1.11C - Columbine Street over I70 - Preliminary	
I.II.III.DGN.06.13.11C.03	S1.11C - Columbine Street over I70 - Final (100%	· · · · · · · · · · · · · · · · · · ·
I.II.III.DGN.06.13.11C.04	S1.11C - Columbine Street over I70 - Release fo	· · · · · · · · · · · · · · · · · · ·
I.II.III.DGN.06.13.11A	S1.11.A - E-17-AEL I70 Cover Structure	
I.II.III.DGN.06.13.11A.01	S1.11.A - E-17-AEL I70 Cover Structure - Struct	ural Concept Reports / Plans
I.II.III.DGN.06.13.11A.02	S1.11.A - E-17-AEL I70 Cover Structure - Prelin	
_		
	Page 19 of 135	© Oracle Corporation

		31-May-17 01:34
WBS Code	WBS Name	
I.II.III.DGN.06.13.11A.03	S1.11.A - E-17-AEL I70 Cover Structure - Final	
I.II.III.DGN.06.13.11A.04	S1.11.A - E-17-AEL I70 Cover Structure - Relea	ase for Construction (RFC)
I.II.III.DGN.06.13.06	Tunnel Area, Cover Plant Buildings	
I.II.III.DGN.06.13.06.01	Cover Plant Buildings - Structural Concept Repo	
I.II.III.DGN.06.13.06.02	Cover Plant Buildings - Preliminary (30% Level) F	-
I.II.III.DGN.06.13.06.03	Cover Plant Buildings - Final (100% Level) Plan F	•
I.II.III.DGN.06.13.06.04	Cover Plant Buildings - Release for Construction	(RFC)
I.II.III.DGN.06.13.05	Tunnel Area, Ventilation Building and Plenum	ant Departs / Plans
I.II.III.DGN.06.13.05.01	Ventilation Building and Plenum - Structural Conc	• •
I.II.III.DGN.06.13.05.02	Ventilation Building and Plenum - Prefiminary (309	· ·
I.II.III.DGN.06.13.05.03	Ventilation Building and Plenum - Final (100% Lev	-
I.II.III.DGN.06.13.05.04	Ventilation Building and Plenum - Release for Cor	
I.II.III.DGN.06.14	Tunnel / Cover Urban Design / Landscaping / Ac	
I.II.III.DGN.06.14.01	Tunnel / Cover Urban Design / Landscaping / Ac	
I.II.III.DGN.06.14.1	Tunnel / Cover Urban Design / Landscaping / Ae	·
I.II.III.DGN.06.14.02	Swansea Elementary School and Cover Park - L	
I.II.III.DGN.06.14.02.01	Swansea Elementary School and Cover Park - L	- · ·
I.II.III.DGN.06.14.02.02	Swansea Elementary School and Cover Park - L	
I.II.III.DGN.06.14.02.03	Swansea Elementary School and Cover Park - L	orban Design - Release for Construction
I.II.III.MAN	Construction Work Management	
I.II.III.MAN.PER	Permits	
I.II.III.MAN.PRO	Procurement Procure Tunnel Girders	
I.II.III.MAN.PRO.PRO1 I.II.III.MAN.PRO.PRO12	Procure ITS Equipment	
I.II.III.MAN.PRO.PRO11	Procure Tunnel Girders Bottom Precast Slab	
I.II.III.MAN.PRO.PRO111	Procure Tunnel Girders Top Precast Slab	
I.II.III.MAN.PRO.1	UPRR Procurement	
I.II.III.MAN.PRO.1.PRO	Procurement - Stage 1	
I.II.III.MAN.PRO.1.PRO.ar0312	Turnouts	
I.II.III.MAN.PRO.1.PRO.ar031	Reinforcing Steel	
I.II.III.MAN.PRO.1.PRO.ar0311	Steel Bridge Girders & Diaphragms	
I.II.III.MAN.PRO.1.PRO1	Procurement - Stage 2	
I.II.III.MAN.PRO.1.PRO1.ar031	Reinforcing Steel	
I.II.III.MAN.PRO.1.PRO1.ar0311	Bridge Girders	
I.II.III.MAN.PRO.1.PRO2	Procurement - Service Road	
I.II.III.MAN.PRO.1.PRO2.ar031	Reinforcing Steel	
I.II.III.MAN.PRO.1.PRO2.ar0311	BT-72 Bridge Girders	
I.II.III.MAN.PRO.2	Area 1	
I.II.III.MAN.PRO.2.PRO13	Girders - York Street	
I.II.III.MAN.PRO.2.PRO12	Girders - Monroe Street	
I.II.III.MAN.PRO.2.PRO1	Girders - Clayton Street	
I.II.III.MAN.PRO.2.PRO11	Girders - Columbine Street	
I.II.III.MAN.PRO.2.ar031	Procure Reinforcing Steel - Clayton Street	
I.II.III.MAN.PRO.2.ar031.1	(New WBS)	
I.II.III.MAN.PRO.2.ar03111	Columbine Street Bridge - Reinforcing Steel	
I.II.III.MAN.PRO.2.ar0312	York Street Bridge	
I.II.III.MAN.PRO.2.1	Tunnel Slab - Reinforcing Steel	
I.II.III.MAN.PRO.2.ar0311	Clayton Street Bridge - Reinforcing Steel	
I.II.III.MAN.PRO.PRO	Area 2	
I.II.III.MAN.PRO.PRO.PRO	Procurement - I-70 Bridge Over Dahlia	
I.II.III.MAN.PRO.PRO.PRO.ar03	2 MSE Walls	
I.II.III.MAN.PRO.PRO.PRO.ar03	Drainage Pipe/Materials	
I.II.III.MAN.PRO.PRO.PRO.ar03	Bridge Girders	
I.II.III.MAN.PRO.PRO.PRO1	Procurement - I-70 Bridge Over Holly	
I.II.III.MAN.PRO.PRO.PRO1.ar0	32 MSE Walls	
I		T
	Page 20 of 135	© Oracle Corporation

🛂 I.II.III.MAN.PRO.PRO.PRO2 Procurement - I-70 Bridge Over Monaco

I.II.III.MAN.PRO.PRO.PRO2.ar032

🖶 I.II.III.MAN.PRO.PRO.PRO2.ar031 Drainage Pipe/Materials 🖶 I.II.III.MAN.PRO.PRO.PRO2.ar0311 Bridge Girders

I.II.III.MAN.PRO.PRO.PRO4 Procurement - EB I-70 Off-Ramp to Quebec St over Rock Island RR

I.II.III.MAN.PRO.PRO.PRO4.ar032 MSE Walls

🖶 I.II.III.MAN.PRO.PRO.PRO4.ar031 Drainage Pipe/Materials 🖶 I.II.III.MAN.PRO.PRO.PRO4.ar0311 Bridge Girders

I.II.III.MAN.PRO.PRO.PRO3 Procurement - I-70 Bridge Over Quebec Street

I.II.III.MAN.PRO.PRO.PRO3.ar032 MSE Walls

I.II.III.MAN.PRO.PRO.PRO3.ar031 Drainage Pipe/Materials

🖶 I.II.III.MAN.PRO.PRO.PRO3.ar0311 Bridge Girders

I.II.III.MAN.PRO.PRO3

I.II.III.MAN.PRO.PRO3.PRO Procurement - EB I-270 Bridge Over I-70

I.II.III.MAN.PRO.PRO3.PRO.ar032 MSE Walls 🖶 I.II.III.MAN.PRO.PRO3.PRO.ar0311 Bridge Girders I.II.III.MAN.PRO.PRO5

I.II.III.MAN.PRO.PRO5.PRO Procurement - I-70 Bridge Widening Over Peoria Street

I.II.III.MAN.PRO.PRO5.PRO.ar032 MSE Walls 🖶 I.II.III.MAN.PRO.PRO5.PRO.ar0311 Bridge Girders

I.II.III.MAN.A1 Area 1 - Brighton Blvd to Dahlia St.- Sta 2000+00 to 2085+00 (1.61 miles)

I.II.III.MAN.A1.Ph1 Phase 1 I.II.III.MAN.A1.Ph1.1 Stage 1

I.II.III.MAN.A1.Ph1.1.1 Segment 1 - Brighton Blvd to York St. - (Sta 2000+00 to Sta 2025+50)

I.II.III.MAN.A1.Ph1.1.1.2 Construct NB Brighton Blvd. Detour

📥 I.II.III.MAN.A1.Ph1.1.2 Segment 2 - E. of York St. to Fillmore St - (Sta 2025+50 to Sta 2042+00)

🖶 I.II.III.MAN.A1.Ph1.1.2.2 46th Ave S. Utilities - York St. to Columbine St. Sanitary Sewer I.II.III.MAN.A1.Ph1.1.2.5 46th Ave S. Utilities - Columbine St. to Clayton St. - Sanitary Sewer

I.II.III.MAN.A1.Ph1.1.2.10 Clayton St. Bridge over I-70 (Double Shifted)

🖶 I.II.III.MAN.A1.Ph1.1.2.10.1 Substructure I.II.III.MAN.A1.Ph1.1.2.10.1.A3 Abutment 3 I.II.III.MAN.A1.Ph1.1.2.10.1.2 I.II.III.MAN.A1.Ph1.1.2.10.1.A1 Abutment 1 I.II.III.MAN.A1.Ph1.1.2.10.2 Superstructure

I.II.III.MAN.A1.Ph1.1.2.3 Utilities @ Clayton St. Bridge

I.II.III.MAN.A1.Ph1.1.3 Segment 3 - Fillmore St. to Dahlia St. - (Sta 2042+00 to Sta 2085+00)

🖶 I.II.III.MAN.A1.Ph1.1.3.555 Construct Steele St./Vasquez Blvd. Detour

🖶 I.II.III.MAN.A1.Ph1.1.3.1 Construct WB I-70 Detour On-Ramp from Steele St./Vasquez Blvd.

I.II.III.MAN.A1.Ph1.1.3.10 46th North - Jackson St. to Colorado Blvd. I.II.III.MAN.A1.Ph1.1.3.9 46th North - Steele/ Vasquez to Jackson St.

I.II.III.MAN.A1.Ph1.2 Stage 2

I.II.III.MAN.A1.Ph1.2.1 Segment 1 - Brighton Blvd to York St. - (Sta 2000+00 to Sta 2025+50)

I.II.III.MAN.A1.Ph1.2.1.BBLVD NB Brighton Blvd. Reconstruction

I.II.III.MAN.A1.Ph1.2.2 Segment 2 - E. of York St. to Fillmore St - (Sta 2025+50 to Sta 2042+00)

🖶 I.II.III.MAN.A1.Ph1.2.2.3 Construct York St. Detour

🖶 I.II.III.MAN.A1.Ph1.2.2.1 46th Ave S. Utilities - York St. to Columbine St.

🖶 I.II.III.MAN.A1.Ph1.2.2.1.1

LII.III.MAN.A1.Ph1.2.2.5 46th Ave S. Utilities - Columbine St. to Clayton St.

🖶 I.II.III.MAN.A1.Ph1.2.2.5.1 Storm Drain

📇 I.II.III.MAN.A1.Ph1.2.2.10 Columbine St. Bridge over I-70 (Double Shifted)

🖶 I.II.III.MAN.A1.Ph1.2.2.10.1 Substructure I.II.III.MAN.A1.Ph1.2.2.10.1.A1 Abutment 3 I.II.III.MAN.A1.Ph1.2.2.10.1.2 Pier 2

WBS Code | WBS Name | 31-May-17 01:34

I.II.III.MAN.A1.Ph1.2.2.10.1.A3 Abutment 1 LII.III.MAN.A1.Ph1.2.2.10.2 Superstructure Spans 1 & 2 🖶 I.II.III.MAN.A1.Ph1.2.2.4 Utilities @ Columbine St. Bridge LII.III.MAN.A1.Ph1.2.3 Segment 3 - Fillmore St. to Dahlia St. - (Sta 2042+00 to Sta 2085+00) I.II.III.MAN.A1.Ph1.2.3.4 Steele/Vasquez St. (Roadway Only) 📇 I.II.III.MAN.A1.Ph1.2.3.3 Steele/Vasquez St. Bridge over I-70 I.II.III.MAN.A1.Ph1.2.3.3.1 Substructure I.II.III.MAN.A1.Ph1.2.3.3.1.A1 Abutment 3 I.II.III.MAN.A1.Ph1.2.3.3.1.P2 LII.III.MAN.A1.Ph1.2.3.3.1.A3 Abutment 1 I.II.III.MAN.A1.Ph1.2.3.3.2 Superstructure 📥 I.II.III.MAN.A1.Ph1.2.3.2 Cook St. over I-70 (All N. Span & 1/2 S. Span) I.II.III.MAN.A1.Ph1.2.3.2.1 Substructure I.II.III.MAN.A1.Ph1.2.3.2.1.A1 Abutment 3 LII.III.MAN.A1.Ph1.2.3.2.1.2 Pier 2 I.II.III.MAN.A1.Ph1.2.3.2.1.A3 Abutment 1 I.II.III.MAN.A1.Ph1.2.3.2.2 Superstructure LII.III.MAN.A1.Ph1.2.3.10 BNSF Railroad over I-70 I.II.III.MAN.A1.Ph1.2.3.10.1 Substructure I.II.III.MAN.A1.Ph1.2.3.10.1.A3 Abutment 3 I.II.III.MAN.A1.Ph1.2.3.10.1.2 I.II.III.MAN.A1.Ph1.2.3.10.1.A1 Abutment 1 I.II.III.MAN.A1.Ph1.2.3.10.2 Superstructure Spans 1 & 2 🖶 I.II.III.MAN.A1.Ph1.2.3.1 Monroe Street over I-70 (All N. Span & 1/2 S. Span) LII.III.MAN.A1.Ph1.2.3.1.3 Substructure LII.III.MAN.A1.Ph1.2.3.1.3.A1 Abutment 3 LII.III.MAN.A1.Ph1.2.3.1.3.P2 Pier 2 I.II.III.MAN.A1.Ph1.2.3.1.3.A3 Abutment 1 I.II.III.MAN.A1.Ph1.2.3.1.4 Superstructure Spans 1 & 2 I.II.III.MAN.A1.Ph1.ST3 Stage 3 I.II.III.MAN.A1.Ph1.ST3.S1 Segment 1 - Brighton Blvd to York St. - (Sta 2000+00 to Sta 2025+50) I.II.III.MAN.A1.Ph1.ST3.S1.BBLVD SB Brighton Blvd. Reconstruction I.II.III.MAN.A1.Ph1.ST3.S2 Segment 2 - E. of York St. to Fillmore St - (Sta 2025+50 to Sta 2042+00) I.II.III.MAN.A1.Ph1.ST3.S2.4 Segment 2 - E. of York St. to Fillmore St - (Sta 2025+50 to Sta 2042+00) I.II.III.MAN.A1.Ph1.ST3.S2.4.1 Station 2025+50 to Station 2027+50 I.II.III.MAN.A1.Ph1.ST3.S2.1 Station 2026+00 to Station 2029+00 I.II.III.MAN.A1.Ph1.ST3.S2.2 York St. Bridge over I-70 (All of Span 2 and 1/2 of Span 1) - East Half LII.III.MAN.A1.Ph1.ST3.S2.2.1 Substructure I.II.III.MAN.A1.Ph1.ST3.S2.2.1 Abutment 3 I.II.III.MAN.A1.Ph1.ST3.S2.2.1 Pier 2 I.II.III.MAN.A1.Ph1.ST3.S2.2.1 Abutment 1 I.II.III.MAN.A1.Ph1.ST3.S2.2.2 Superstructure - Spans 1 & 2 I.II.III.MAN.A1.Ph1.ST3.S2.9 46th Avenue N. Overhang - York St. to Josephine St. I.II.III.MAN.A1.Ph1.ST3.S2.9.W3 Straddle Bent W3 I.II.III.MAN.A1.Ph1.ST3.S2.9.W2 Straddle Bent W2 I.II.III.MAN.A1.Ph1.ST3.S2.9.W1 Straddle Bent W1 LII.III.MAN.A1.Ph1.ST3.S2.9.2 Superstructure Spans 1 & 2 I.II.III.MAN.A1.Ph1.ST3.S2.3 Josephine St. I.II.III.MAN.A1.Ph1.ST3.S2.10 Josephine St. Bridge over I-70 I.II.III.MAN.A1.Ph1.ST3.S2.10.1 Substructure I.II.III.MAN.A1.Ph1.ST3.S2.10. Abutment 3 I.II.III.MAN.A1.Ph1.ST3.S2.10. I.II.III.MAN.A1.Ph1.ST3.S2.10. Abutment 1 I.II.III.MAN.A1.Ph1.ST3.S2.10.2 Superstructure Spans 1 & 2 I.II.III.MAN.A1.Ph1.ST3.S3 Segment 3 - Fillmore St. to Dahlia St. - (Sta 2042+00 to Sta 2085+00)

31-May-17 01:34
/BS Code | WBS Name |

WBS Code I.II.III.MAN.A1.Ph1.ST3.S3.9 46th Avenue N. Overhang - Clayton St. to Fillmore St. LII.III.MAN.A1.Ph1.ST3.S3.9.E3 Straddle Bent E3 I.II.III.MAN.A1.Ph1.ST3.S3.9.E2 Straddle Bent E2 🖶 I.II.III.MAN.A1.Ph1.ST3.S3.9.E1 Straddle Bent E1 LII.III.MAN.A1.Ph1.ST3.S3.9.2 Superstructure Spans 1 & 2 I.II.III.MAN.A1.Ph1.ST3.S3.1 46th Avenue N. Overhang - Fillmore St. to Milwaukee St. I.II.III.MAN.A1.Ph1.ST3.S3.1.E6 Straddle Bent E6 I.II.III.MAN.A1.Ph1.ST3.S3.1.E5 Straddle Bent E5 I.II.III.MAN.A1.Ph1.ST3.S3.1.E4 Straddle Bent E4 LII.III.MAN.A1.Ph1.ST3.S3.1.2 Superstructure Spans 1 & 2 LII.III.MAN.A1.Ph1.ST3.S3.2 Construct Temp 46th Ave S. Detour - Clayton St. to Milwaukee St. LII.III.MAN.A1.Ph1.ST3.S3.4 Modify WB I-70 Detour On-Ramp from Steele St./Vasquez Blvd. I.II.III.MAN.A1.Ph1.ST3.S3.13 Station 2042+00 to Station 2044+50 I.II.III.MAN.A1.Ph1.ST3.S3.12 Fillmore St. Bridge over I-70 - Station 2044+50 to Station 2045+00 LII.III.MAN.A1.Ph1.ST3.S3.12.1 Substructure I.II.III.MAN.A1.Ph1.ST3.S3.12 Abutment 3 I.II.III.MAN.A1.Ph1.ST3.S3.12. Pier 2 LII.III.MAN.A1.Ph1.ST3.S3.12. Abutment 1 I.II.III.MAN.A1.Ph1.ST3.S3.12.2 Superstructure Spans 1 & 2 I.II.III.MAN.A1.Ph1.ST3.S3.3 Station 2045+00 to Station 2051+50 I.II.III.MAN.A1.Ph1.ST3.S3.6 Construct NB Colorado Blvd. to WB I-70 Temp On-Ramp I.II.III.MAN.A1.Ph1.ST3.S3.5 Construct SB Colorado Blvd. to EB I-70 Temp On-Ramp I.II.III.MAN.A1.Ph1.4 Segment 3 - Fillmore St. to Dahlia St. - (Sta 2042+00 to Sta 2085+00) I.II.III.MAN.A1.Ph1.4.3 LII.III.MAN.A1.Ph1.4.3.46s 46th Avenue North Reconstruction - Monroe St. to Colorado Blvd. LII.III.MAN.A1.Ph1.4.3.1 🖶 I.II.III.MAN.A1.Ph1.4.3.3 Garfield St. / Cul-de-sac LII.III.MAN.A1.Ph1.4.3.17 Colorado Blvd (West Half) - Station 2077+50 to Station 2078+50 🖶 I.II.III.MAN.A1.Ph1.4.3.17.1 Drainage Ponds 📥 I.II.III.MAN.A1.Ph1.4.3.2 Colorado Blvd. Bridge - (West Half) I.II.III.MAN.A1.Ph1.4.3.2.1 Substructure I.II.III.MAN.A1.Ph1.4.3.2.1.A3 Abutment 3 LII.III.MAN.A1.Ph1.4.3.2.1.2 I.II.III.MAN.A1.Ph1.4.3.2.1.A1 Abutment 1 I.II.III.MAN.A1.Ph1.4.3.2.2 Superstructure - Spans 1 & 2 📥 I.II.III.MAN.A1.Ph1.4.3.7 Station 2080+00 to Station 2085+00 LII.III.MAN.A1.Ph1.4.3.7.3 North Span I.II.III.MAN.A1.Ph1.4.3.46s1 WB I-70/Stapleton Drive North Exit Ramp to Colorado Blvd. I.II.III.MAN.A1.Ph1.5 I.II.III.MAN.A1.Ph1.5.2 Segment 1 - Brighton Blvd to York St. - (Sta 2000+00 to Sta 2025+50) 🖶 I.II.III.MAN.A1.Ph1.5.2.9 46th Avenue North - High St. to Gaylord St. 🖶 I.II.III.MAN.A1.Ph1.5.2.2 Station 2006+00 to Station 2016+00 🖶 I.II.III.MAN.A1.Ph1.5.2.4 Station 2018+00 to Station 2020+00 🖶 I.II.III.MAN.A1.Ph1.5.2.5 Station 2016+00 to Station 2018+00 I.II.III.MAN.A1.Ph1.5.2.3 Station 2020+00 to Station 2022+50 📇 I.II.III.MAN.A1.Ph1.5.2.6 Station 2022+50 to Station 2025+50 🖶 I.II.III.MAN.A1.Ph1.5.2.1 Construct - I-70 WB Bridge Over Brighton Blvd. Street (North 1/3rd) 🖶 I.II.III.MAN.A1.Ph1.5.2.1.1 Substructure I.II.III.MAN.A1.Ph1.5.2.1.1.A1 West Abutment I.II.III.MAN.A1.Ph1.5.2.1.1.2 Pier 2 LII.III.MAN.A1.Ph1.5.2.1.1.A3 East Abutment I.II.III.MAN.A1.Ph1.5.2.1.2 Superstructure 📥 I.II.III.MAN.A1.Ph1.5.1 Segment 2 - E. of York St. to Fillmore St - (Sta 2025+50 to Sta 2042+00) I.II.III.MAN.A1.Ph1.5.1.2 Construct York St. Bridge (West Half) - Station 2025+50 to Station 2026+00 I.II.III.MAN.A1.Ph1.5.1.2.1 Substructure

WBS Code | WBS Name | 31-May-17 01:34

🖶 I.II.III.MAN.A1.Ph1.5.1.2.1.A1 Abutment 3 I.II.III.MAN.A1.Ph1.5.1.2.1.P2 I.II.III.MAN.A1.Ph1.5.1.2.1.A3 Abutment 1 L.II.III.MAN.A1.Ph1.5.1.2.2 Superstructure - Spans 1 & 2 🖶 I.II.III.MAN.A1.Ph1.5.1.3 46th Avenue North - York St. to Gaylord St. 📥 I.II.III.MAN.A1.Ph1.5.1.1 Station 2030+00 to Station 2032+00 I.II.III.MAN.A1.Ph1.5.1.1.1 North Span LII.III.MAN.A1.Ph1.5.1.1.2 South Span 📇 I.II.III.MAN.A1.Ph1.5.1.9 46th Avenue N. Overhang - Josephine St. to Columbine St. I.II.III.MAN.A1.Ph1.5.1.9.W4 Straddle Bent W4 I.II.III.MAN.A1.Ph1.5.1.9.W5 Straddle Bent W5 I.II.III.MAN.A1.Ph1.5.1.9.W6 Straddle Bent W6 🖶 I.II.III.MAN.A1.Ph1.5.1.9.2 Superstructure Spans 1 & 2 🖶 I.II.III.MAN.A1.Ph1.5.1.8 Station 2036+26 to Station 2040+66 (Cover Section) - 11b 🖶 I.II.III.MAN.A1.Ph1.5.1.8.1 North Span L.II.III.MAN.A1.Ph1.5.1.8.2 South Span 🖶 I.II.III.MAN.A1.Ph1.5.1.8.4 Cover/Deck 🖶 I.II.III.MAN.A1.Ph1.5.1.4 Station 2033+00 to Station 2036+26 (Cover Section) - 11a I.II.III.MAN.A1.Ph1.5.1.4.6 North Span I.II.III.MAN.A1.Ph1.5.1.4.6.3 North Span 🖶 I.II.III.MAN.A1.Ph1.5.1.4.7 South Span I.II.III.MAN.A1.Ph1.5.1.4.7.1 South Span 🖶 I.II.III.MAN.A1.Ph1.5.1.4.4 Cover/Deck I.II.III.MAN.A1.Ph1.5.1.10 46th North - Over Cover - Station 2033+00 to Station 2040+50 I.II.III.MAN.A1.Ph1.5.1.13 Station 2041+50 to Station 2042+00 🖶 I.II.III.MAN.A1.Ph1.5.1.13.NSPAN North Span LII.III.MAN.A1.Ph1.5.1.6 Century Link Relocation LII.III.MAN.A1.Ph1.5.1.5 Plenum & Ventilation Plant Room 🖶 I.II.III.MAN.A1.Ph1.5.1.5.1 1st 120' Cast-in-Place I.II.III.MAN.A1.Ph1.5.1.5.2 2nd 100' Cast-in-Place LII.III.MAN.A1.Ph1.5.1.5.3 3rd 100' Cast-in-Place I.II.III.MAN.A1.Ph1.5.1.5.4 4th 100' Cast-in-Place I.II.III.MAN.A1.Ph1.5.1.5.5 5th 100' Cast-in-Place 🖶 I.II.III.MAN.A1.Ph1.5.1.5.7 6th 100' Cast-in-Place LII.III.MAN.A1.Ph1.5.1.5.6 7th 100' Cast-in-Place LII.III.MAN.A1.Ph1.5.1.5.8 8th 100' Cast-in-Place LII.III.MAN.A1.Ph1.5.1.5.9 9th 100' Cast-in-Place 🖶 I.II.III.MAN.A1.Ph1.5.1.5.10 Last 100' Cast-in-Place I.II.III.MAN.A1.Ph1.5.1.5.11 Plant / Ventilation Room LII.III.MAN.A1.Ph1.5.3 Segment 3 - Fillmore St. to Dahlia St. - (Sta 2042+00 to Sta 2085+00) I.II.III.MAN.A1.Ph1.5.3.15 WB I-70 On-Ramp from Steele St/Vasquez Blvd. 🖶 I.II.III.MAN.A1.Ph1.5.3.1 Station 2045+00 to Station 2051+50 🖶 I.II.III.MAN.A1.Ph1.5.3.13 Station 2051+50 to Station 2054+00 👆 I.II.III.MAN.A1.Ph1.5.3.2 Station 2054+00 to Station 2060+00 I.II.III.MAN.A1.Ph1.5.3.2.3 North Span 📇 I.II.III.MAN.A1.Ph1.5.3.4 Station 2060+00 to Station 2064+50 🖶 I.II.III.MAN.A1.Ph1.5.3.4.3 North Span 🖶 I.II.III.MAN.A1.Ph1.5.3.10 Station 2064+50 to Station 2066+00 🖶 I.II.III.MAN.A1.Ph1.5.3.5 Station 2066+00 to Station 2072+00 I.II.III.MAN.A1.Ph1.5.3.6 Station 2072+00 to Station 2077+50 I.II.III.MAN.A1.Ph1.5.3.46s4 Complete WB I-70 On-ramp From Colorado Blvd. I.II.III.MAN.A1.Ph1.5.3.3 Colorado Blvd (East Half) - Station 2078+50 to Station 2080+00 📇 I.II.III.MAN.A1.Ph1.5.3.8 Colorado Blvd. Bridge - (East Half) 🖶 I.II.III.MAN.A1.Ph1.5.3.8.1 Substructure I.II.III.MAN.A1.Ph1.5.3.8.1.A1 Abutment 3

31-May-17 01:34 WBS Code **WBS Name** 🖶 I.II.III.MAN.A1.Ph1.5.3.8.1.2 Pier 2 LII.III.MAN.A1.Ph1.5.3.8.1.A3 Abutment 1 I.II.III.MAN.A1.Ph1.5.3.8.2 Superstructure - Spans 1 & 2 I.II.III.MAN.A1.Ph2 LII.III.MAN.A1.Ph2.1 Stage 1 🖶 I.II.III.MAN.A1.Ph2.1.2 Segment 1 - Brighton Blvd to York St. - (Sta 2000+00 to Sta 2025+50) LII.III.MAN.A1.Ph2.1.2.1 Construct - I-70 WB Bridge Over Brighton Blvd. Street (Complete WB Half)

I.II.III.MAN.A1.Ph2.1.2.1.1 Substructure
I.II.III.MAN.A1.Ph2.1.2.1.1.A1 West Abutment
I.II.III.MAN.A1.Ph2.1.2.1.1.2 Pier 2

I.II.III.MAN.A1.Ph2.1.2.1.1.A3 East Abutment lil.III.III.MAN.A1.Ph2.1.2.1.2 Superstructure

 I.II.III.MAN.A1.Ph2.1.2.2
 Station 2006+00 to Station 2016+00

 I.II.III.MAN.A1.Ph2.1.2.4
 Station 2016+00 to Station 2018+00

I.II.III.MAN.A1.Ph2.1.2.4.3 South Span

I.II.III.MAN.A1.Ph2.1.2.5 Station 2018+00 to Station 2020+00

 I.II.III.MAN.A1.Ph2.1.2.5.1
 North Span

 I.II.III.MAN.A1.Ph2.1.2.5.3
 South Span

I.II.III.MAN.A1.Ph2.1.2.3 Station 2020+00 to Station 2022+50

I.II.III.MAN.A1.Ph2.1.2.3.2 South Span

I.II.III.MAN.A1.Ph2.1.2.6 Station 2022+50 to Station 2025+50

L.II.III.MAN.A1.Ph2.1.1 Segment 2 - E. of York St. to Fillmore St - (Sta 2025+50 to Sta 2042+00)

I.II.III.MAN.A1.Ph2.1.1.2 York St. (Complete East Span

I.II.III.MAN.A1.Ph2.1.1.2.8 East Half
I.II.III.MAN.A1.Ph2.1.1.2.8.1 Substructure
I.II.III.MAN.A1.Ph2.1.1.2.8.1 Abutment 3
I.II.III.MAN.A1.Ph2.1.1.2.8.2 Pier 2
I.II.III.MAN.A1.Ph2.1.1.2.8.3 Abutment 1

 I.II.III.MAN.A1.Ph2.1.1.2.8.2
 Superstructure - Spans 1 & 2

 I.II.III.MAN.A1.Ph2.1.1.1
 Station 2026+00 to Station 2029+00

 I.II.III.MAN.A1.Ph2.1.1.13
 Station 2041+50 to Station 2042+00

🖶 I.II.III.MAN.A1.Ph2.1.1.13.SSPAN South Span

📇 I.II.III.MAN.A1.Ph2.1.4 Segment 3 - Fillmore St. to Dahlia St. - (Sta 2042+00 to Sta 2085+00)

I.II.III.MAN.A1.Ph2.1.4.13	Station 2042+00 to Station 2044+00
I.II.III.MAN.A1.Ph2.1.4.8	Station 2051+50 to Station 2052+50
I.II.III.MAN.A1.Ph2.1.4.2	Station 2054+00 to Station 2059+00
I.II.III.MAN.A1.Ph2.1.4.4	Station 2060+00 to Station 2064+50
I.II.III.MAN.A1.Ph2.1.4.9	Station 2064+50 to Station 2066+00
I.II.III.MAN.A1.Ph2.1.4.3	Many 2005 to Station 2066+00
I.II.III.MAN.A1.Ph2.1.4.3	Many 2005 to Station 2066+00
I.II.III.MAN.A1.Ph2.1.4.3	Many 2005 to Station 2066+00
I.II.III.MAN.A1.Ph2.1.4.3	Many 2005 to Station 2066+00
I.II.III.MAN.A1.Ph2.1.4.3	Many 2005 to Station 2066+00
I.II.III.MAN.A1.Ph2.1.4.3	Many 2005 to Station 2064+50 to Station 2066+00
I.II.III.MAN.A1.Ph2.1.4.9	Station 2064+50 to Station 2066+00
I.II.III.MAN.A1.Ph2.1.4.9	Station 2064+50 to Station 2066+00
I.II.III.MAN.A1.Ph2.1.4.9	Station 2064+50 to Station 2066+00
I.II.III.MAN.A1.Ph2.1.4.9	Station 2064+50 to Station 2066+00
I.II.III.MAN.A1.Ph2.1.4.9	Station 2064+50 to Station 2066+00
I.II.III.MAN.A1.Ph2.1.4.9	Station 2064+50 to Station 2066+00
I.II.III.MAN.A1.Ph2.1.4.9	Station 2064+50 to Station 2066+00
I.II.III.MAN.A1.Ph2.1.4.9	Station 2064+50 to Station 2066+00
I.II.III.MAN.A1.Ph2.1.4.9	Station 2064+50 to Station 2066+00
I.II.III.MAN.A1.Ph2.1.4.9	Station 2064+50 to Station 2066+00
I.II.III.MAN.A1.Ph2.1.4.9	Station 2064+50 to Station 2066+00
I.II.III.MAN.A1.Ph2.1.4.9	Station 2064+50 to Station 2066+00
I.II.III.MAN.A1.Ph2.1.4.9	Station 2064+50 to Station 2066+00
I.II.III.MAN.A1.Ph2.1.4.9	Station 2064+50 to Station 2066+00
I.II.III.MAN.A1.Ph2.1.4.9	Station 2064+50 to Station 2066+00
I.II.III.MAN.A1.Ph2.1.4.9	Station 2064+50 to Station 2066+00
I.II.III.MAN.A1.Ph2.1.4.9	Station 2064+50 to Station 2064+50 to Station 2064+50 to Station 2064+50
I.II.III.MAN.A1.Ph2.1.4.9	Station 2064+50 to Stat

I.II.III.MAN.A1.Ph2.1.4.3 Monroe St. Bridge over I-70 (Finish 1/2 S. Span)

I.II.III.MAN.A1.Ph2.1.4.3.1 Substructure
I.II.III.MAN.A1.Ph2.1.4.3.1.A1 Abutment 3
I.II.III.MAN.A1.Ph2.1.4.3.2 Superstructure

I.II.III.MAN.A1.Ph2.1.4.1 Cook St. Bridge over I-70 (Finish 1/2 S. Span)

I.II.III.MAN.A1.Ph2.1.4.1.1 Substructure
I.II.III.MAN.A1.Ph2.1.4.1.1.A1 Abutment 3
I.II.III.MAN.A1.Ph2.1.4.1.2 Superstructure

 I.II.III.MAN.A1.Ph2.1.4.5
 Station 2066+00 to Station 2072+00

 I.II.III.MAN.A1.Ph2.1.4.6
 Station 2072+00 to Station 2077+50

 I.III.III.MAN.A1.Ph2.1.4.7
 Station 2080+00 to Station 2088+00

 ♣ I.II.III.MAN.A1.Ph2.1.4.7.2
 South Span

 ♣ I.II.III.MAN.A1.Ph2.2
 Stage 2

I.II.III.MAN.A1.Ph2.2.1 Segment 3 - Fillmore St. to Dahlia St. - (Sta 2042+00 to Sta 2085+00)

I.II.III.MAN.A1.Ph2.2.1.46s Begin EB I-70 Off-ramp to Colorado Blvd.

I.II.III.MAN.A1.Ph2.3 Stage 3

I.II.III.MAN.A1.Ph2.3.2 Segment 1 - Brighton Blvd to York St. - (Sta 2000+00 to Sta 2025+50)

31-May-17 01:34

WBS Code **WBS Name** I.II.III.MAN.A2.Ph1.Stg3.DAH.4 Substructure I.II.III.MAN.A2.Ph1.Stg3.DAH.4.1 West Abutment I.II.III.MAN.A2.Ph1.Stg3.DAH.4.3 East Abutment I.II.III.MAN.A2.Ph1.Stg3.DAH.5 Superstructure I.II.III.MAN.A2.Ph1.Stg3.EB Eastbound I-70 Outside Widening (2085+00 to 2168+00) I.II.III.MAN.A2.Ph1.Stg3.EB.1 Sta 2090+00 to 2110+00 East Bound I.II.III.MAN.A2.Ph1.Stg3.HLY Construct - I-70 WB Bridge Over Holly Street (North Half) I.II.III.MAN.A2.Ph1.Stg3.HLY.4 Substructure I.II.III.MAN.A2.Ph1.Stg3.HLY.4.1 West Abutment I.II.III.MAN.A2.Ph1.Stg3.HLY.4.3 East Abutment I.II.III.MAN.A2.Ph1.Stg3.HLY.2 Superstructure I.II.III.MAN.A2.Ph1.Stg3.MNC Construct - I-70 EB & WB Bridges Over Monaco Street (Outside) I.II.III.MAN.A2.Ph1.Stg3.MNC.4 Substructure I.II.III.MAN.A2.Ph1.Stg3.MNC.4.1 West Abutment I.II.III.MAN.A2.Ph1.Stg3.MNC.4.3 East Abutment I.II.III.MAN.A2.Ph1.Stg3.MNC.2 Superstructure I.II.III.MAN.A2.Ph1.Stg3.RIRR Construct - WB I-70 / Stapleton Drive N. over RIRR I.II.III.MAN.A2.Ph1.Stg3.RIRR.4 Substructure 🖶 I.II.III.MAN.A2.Ph1.Stg3.RIRR.4.1 West Abutment I.II.III.MAN.A2.Ph1.Stg3.RIRR.4.3 East Abutment I.II.III.MAN.A2.Ph1.Stg3.RIRR.2 Superstructure I.II.III.MAN.A2.Ph1.Stg3.17 WB I-70 Off-Ramp to Quebec St. 🖶 I.II.III.MAN.A2.1 Phase 2 LII.III.MAN.A2.1.Stg4 Stage 1 🖶 I.II.III.MAN.A2.1.Stg4.WB Westbound I-70 (2085+00 to 2114+00) I.II.III.MAN.A2.1.Stg4.EB Eastbound I-70 (2117+00 to 2136) I.II.III.MAN.A2.1.Stg4.EB.5 Sta 2166+00 to 2196+00 East Bound I.II.III.MAN.A2.1.Stg4.DAH Construct - I-70 WB Bridge Over Dahlia Street (Complete North Portion) I.II.III.MAN.A2.1.Stg4.DAH.4 Substructure 占 I.II.III.MAN.A2.1.Stg4.DAH.4.1 West Abutment I.II.III.MAN.A2.1.Stg4.DAH.4.3 East Abutment I.II.III.MAN.A2.1.Stg4.DAH.2 Superstructure 📇 I.II.III.MAN.A2.1.Stg4.HLY Construct - I-70 EB Bridge Over Holly Street (South Half) 👆 I.II.III.MAN.A2.1.Stg4.HLY.4 Substructure 🖶 I.II.III.MAN.A2.1.Stg4.HLY.4.1 West Abutment I.II.III.MAN.A2.1.Stg4.HLY.4.3 East Abutment I.II.III.MAN.A2.1.Stg4.HLY.2 Superstructure I.II.III.MAN.A2.1.Stg4.MNC Construct - I-70 EB & WB Bridge Over Monaco Street (Inside) I.II.III.MAN.A2.1.Stg4.MNC.MNC Construct - I-70 EB Bridge Over Monaco Street I.II.III.MAN.A2.1.Stg4.MNC.4 Substructure I.II.III.MAN.A2.1.Stg4.MNC.4.1 West Abutment I.II.III.MAN.A2.1.Stg4.MNC.4.3 East Abutment I.II.III.MAN.A2.1.Stg4.MNC.2 Superstructure I.II.III.MAN.A2.1.Stg4.CON2 Construct - EB I-70 Off-Ramp to Quebec St over RIRR I.II.III.MAN.A2.1.Stg4.CON2.4 Substructure I.II.III.MAN.A2.1.Stg4.CON2.4.1 West Abutment I.II.III.MAN.A2.1.Stg4.CON2.4.3 East Abutment I.II.III.MAN.A2.1.Stg4.CON2.5 Superstructure I.II.III.MAN.A2.1.Stg4.QBC Construct - I-70 WB Bridge Over Quebec Street (Outside) I.II.III.MAN.A2.1.Stg4.QBC.4 Substructure I.II.III.MAN.A2.1.Stg4.QBC.4.1 West Abutment I.II.III.MAN.A2.1.Stg4.QBC.4.2 🖶 I.II.III.MAN.A2.1.Stg4.QBC.4.3 East Abutment I.II.III.MAN.A2.1.Stg4.QBC.5 Superstructure I.II.III.MAN.A2.1.Stg4.QBC1 Construct - I-70 EB Bridge Over Quebec Street (Outside)

31-May-17 01:34 WBS Code **WBS Name** I.II.III.MAN.A2.1.Stg4.QBC1.4 Substructure I.II.III.MAN.A2.1.Stg4.QBC1.4.1 West Abutment I.II.III.MAN.A2.1.Stg4.QBC1.4.2 I.II.III.MAN.A2.1.Stg4.QBC1.4.3 East Abutment I.II.III.MAN.A2.1.Stg4.QBC1.5 Superstructure I.II.III.MAN.A2.2 Phase 3 - I.II.III.MAN.A2.2.1 Stage 1 📥 I.II.III.MAN.A2.2.1.WB1 Westbound 📥 I.II.III.MAN.A2.2.1.2 Construct Quebec St. (Outside lanes) 🖶 I.II.III.MAN.A2.2.1.EB Eastbound I-70 🖶 I.II.III.MAN.A2.2.1.EB1 Eastbound 📥 I.II.III.MAN.A2.2.1.WB Westbound I-70 🖶 I.II.III.MAN.A2.2.1.DAH Construct - I-70 EB Center Bridge Over Dahlia Street I.II.III.MAN.A2.2.1.DAH.4 Substructure 🖶 I.II.III.MAN.A2.2.1.DAH.4.1 West Abutment LII.III.MAN.A2.2.1.DAH.4.3 East Abutment I.II.III.MAN.A2.2.1.DAH.2 Superstructure I.II.III.MAN.A2.2.1.HLY Construct - I-70 WB Center Bridge Over Holly Street 1.II.III.MAN.A2.2.1.HLY.4 Substructure 🖶 I.II.III.MAN.A2.2.1.HLY.4.1 West Abutment 1.II.III.MAN.A2.2.1.HLY.4.3 East Abutment I.II.III.MAN.A2.2.1.HLY.2 Superstructure I.II.III.MAN.A2.2.1.QBC Construct - I-70 EB & WB Bridge Over Quebec Street (Center Section) I.II.III.MAN.A2.2.1.QBC.4 Substructure 📇 I.II.III.MAN.A2.2.1.QBC.4.1 West Abutment 🖶 I.II.III.MAN.A2.2.1.QBC.4.2 Pier 2 I.II.III.MAN.A2.2.1.QBC.4.3 East Abutment I.II.III.MAN.A2.2.1.QBC.2 Superstructure I.II.III.MAN.A2.2.1.MNC1 Construct - I-70 EB & WB Bridge Over RIRR (Center Section) I.II.III.MAN.A2.2.1.MNC1.4 Substructure 1.II.III.MAN.A2.2.1.MNC1.4.1 West Abutment East Abutment I.II.III.MAN.A2.2.1.MNC1.2 Superstructure 📥 I.II.III.MAN.A2.2.2 Stage 2 I.II.III.MAN.A2.2.2.17 Construct Quebec St. (Inside lanes) LII.III.MAN.A3 Area 3 - Sand Creek Bridge to West of Havana St. - (Sta 2196+00 to Sta 2270+89.00) 📇 I.II.III.MAN.A3.KPM Key Area Milestones 🖶 I.II.III.MAN.A3.UTL Utilities LII.III.MAN.A3.UTL.ar01 Area 3 Sta 2196+00 to Sta 2270+89.00 🖶 I.II.III.MAN.A3.UTL.ar01.1 I.II.III.MAN.A3.UTL.ar01.2 Elect Power I.II.III.MAN.A3.UTL.ar01.4 Water Lines - U/G 🖶 I.II.III.MAN.A3.UTL.ar01.5 OIL & GAS Lines - U/G I.II.III.MAN.A3.ROW Right of Way - Area 3 Sta 2196+00 TO Sta 2270+89.00 (0.00 miles) 📇 I.II.III.MAN.A3.ROW.PR 🗗 **ROW Site Preparation** 🖶 I.II.III.MAN.A3.PRO Procurement I.II.III.MAN.A3.PRO.AR3 Area 3 - Sta 2196+00 to Sta 2270+89.00 🖶 I.II.III.MAN.A3.Ph1 Phase 1 I.II.III.MAN.A3.Ph1.Stg1 I.II.III.MAN.A3.Ph1.Stg1.WB Westbound I-70 Outside I.II.III.MAN.A3.Ph1.Stg1.EB Eastbound I-70 Outside I.II.III.MAN.A3.Ph1.Stg2 Stage 2 I.II.III.MAN.A3.Ph1.Stg2.WB Westbound I-70 Outside

Eastbound I-70 Outside

Retaining Walls

I.II.III.MAN.A3.Ph1.Stg2.EB

I.II.III.MAN.A3.Ph1.Stg2.RW

		31-May-17 01:34
WBS Code	WBS Name	
I.II.III.MAN.A5.ROW	Right of Way - Area 5 Sta 2307+00 TO Sta 2448+	43.00 (0.00 miles)
I.II.III.MAN.A5.ROW.PREP	ROW Site Preparation	
I.II.III.MAN.A5.PRO	Procurement	
I.II.III.MAN.A5.PRO.AR5	Area 5 - Sta 2307+00 to Sta 2448+43.00	
I.II.III.MAN.A5.Ph1	Phase 1	
I.II.III.MAN.A5.Ph1.Stg1	Stage 1	
I.II.III.MAN.A5.Ph1.Stg1.WB	Westbound I-70 Outside	
I.II.III.MAN.A5.Ph1.Stg1.EB	Eastbound I-70 Outside	
I.II.III.MAN.A5.Ph1.Stg2	Stage 2	
I.II.III.MAN.A5.Ph1.Stg2.WB	Westbound I-70 Outside	
I.II.III.MAN.A5.Ph1.Stg2.EB	Eastbound I-70 Outside	
I.II.III.MAN.A5.Ph1.Stg2.RW	Retaining Walls	
I.II.III.MAN.A5.Ph1.BR1	I-70 WB Bridge Widening over Peoria Street	
I.II.III.MAN.A5.Ph1.BR1.1	Substructure	
I.II.III.MAN.A5.Ph1.BR1.1.2	Pier 2	
I.II.III.MAN.A5.Ph1.BR1.1.3	Abutment 3	
I.II.III.MAN.A5.Ph1.BR1.1.1	Abutment 1	
I.II.III.MAN.A5.Ph1.BR1.2	Superstructure	
I.II.III.MAN.A5.Ph1.BR1.2.1	Span 1	
I.II.III.MAN.A5.Ph1.BR1.2.2	Span 2	
I.II.III.MAN.A5.Ph1.BR1.2.3	Deck Finishes	
I.II.III.MAN.A5.Ph1.BR2	I-70 EB Bridge Widening over Peoria Street	
I.II.III.MAN.A5.Ph1.BR2.1	Substructure	
I.II.III.MAN.A5.Ph1.BR2.1.3	Abutment 3	
I.II.III.MAN.A5.Ph1.BR2.1.1	Abutment 1	
I.II.III.MAN.A5.Ph1.BR2.1.2	Pier 2	
I.II.III.MAN.A5.Ph1.BR2.2	Superstructure	
I.II.III.MAN.A5.Ph1.BR2.2.1	Span 1	
I.II.III.MAN.A5.Ph1.BR2.2.2	Span 2	
I.II.III.MAN.A5.Ph1.BR2.2.3 I.II.III.MAN.A5.Ph1.Stg3	Deck Finishes	
I.II.III.MAN.A5.FH1.Stg3	Stage 3 Westbound I-70 Outside	
I.II.III.MAN.A5.Ph1.Stg3.EB	Eastbound I-70 Outside	
I.II.III.MAN.A5.Ph1.Stg3.SB	I-225 Southbound Widening	
I.II.III.MAN.A5.Ph2	Phase 2	
I.II.III.MAN.A5.Ph2.Stg1	Stage 1	
I.II.III.MAN.A5.Ph2.Stg1.WB	Westbound I-70 Inside	
I.II.III.MAN.A5.Ph2.Stg1.EB	Eastbound I-70 Inside	
I.II.III.MAN.A5.Ph2.Stg1.PS	Peoria Street Widening	
I.II.III.MAN.A5.Ph2.Stg1.3	I-70 Center Lane Bridge over Peoria Street	
I.II.III.MAN.A5.Ph2.Stg1.3.1	Substructure	
I.II.III.MAN.A5.Ph2.Stg1.3		
I.II.III.MAN.A5.Ph2.Stg1.3		
I.II.III.MAN.A5.Ph2.Stg1.3		
I.II.III.MAN.A5.Ph2.Stg1.3.2	Superstructure	
I.II.III.MAN.A5.Ph2.Stg1.3		
I.II.III.MAN.A5.Ph2.Stg1.3		
I.II.III.MAN.A5.Ph2.Stg1.3		
I.II.III.QMP	Quality Management Plan	
I.II.III.QMP.A1	Quality Management - Design	
I.II.III.QMP.A1.01	Quality Management Plan (QMP) Stage 1 - Desig	n
I.II.III.QMP.A1.02	Quality Management Plan (QMP) Stage 2 - Desig	n
I.II.III.CO	Changes/Construction Modification Orders	
I.II.III.CO.A1	Area 1 - Brighton Blvd to Dahlia St Sta 2000+00	to 2085+00 (1.61 miles)
I.II.III.CO.A1.Ph1	Phase 1	
		
	Page 30 of 135	© Oracle Corporation

31-May-17 01:34 WBS Code **WBS Name** I.II.III.CO.A1.Ph1.1 Stage 1 📥 I.II.III.CO.A1.Ph1.1.1 Segment 1 - Brighton Blvd to York St. - (Sta 2000+00 to Sta 2025+50) Construct NB Brighton Blvd. Detour LII.III.CO.A1.Ph1.1.1.2 📥 I.II.III.CO.A1.Ph1.1.2 Segment 2 - E. of York St. to Fillmore St - (Sta 2025+50 to Sta 2042+00) I.II.III.CO.A1.Ph1.1.2.2 46th Ave S. Utilities - York St. to Columbine St. Sanitary Sewer LII.III.CO.A1.Ph1.1.2.5 46th Ave S. Utilities - Columbine St. to Clayton St. - Sanitary Sewer I.II.III.CO.A1.Ph1.1.2.10 Clayton St. Bridge over I-70 (Double Shifted) I.II.III.CO.A1.Ph1.1.2.10.1 Substructure I.II.III.CO.A1.Ph1.1.2.10.1.A3 Abutment 3 I.II.III.CO.A1.Ph1.1.2.10.1.2 Pier 2 LII.III.CO.A1.Ph1.1.2.10.1.A1 Abutment 1 I.II.III.CO.A1.Ph1.1.2.10.2 Superstructure LII.III.CO.A1.Ph1.1.2.3 Utilities @ Clayton St. Bridge I.II.III.CO.A1.Ph1.1.3 Segment 3 - Fillmore St. to Dahlia St. - (Sta 2042+00 to Sta 2085+00) I.II.III.CO.A1.Ph1.1.3.555 Construct Steele St./Vasquez Blvd. Detour LII.III.CO.A1.Ph1.1.3.1 Construct WB I-70 Detour On-Ramp from Steele St./Vasquez Blvd. I.II.III.CO.A1.Ph1.1.3.10 46th North - Jackson St. to Colorado Blvd. LII.III.CO.A1.Ph1.1.3.9 46th North - Steele/ Vasquez to Jackson St. I.II.III.CO.A1.Ph1.2 🖶 I.II.III.CO.A1.Ph1.2.1 Segment 1 - Brighton Blvd to York St. - (Sta 2000+00 to Sta 2025+50) I.II.III.CO.A1.Ph1.2.1.BBLVD NB Brighton Blvd. Reconstruction I.II.III.CO.A1.Ph1.2.2 Segment 2 - E. of York St. to Fillmore St - (Sta 2025+50 to Sta 2042+00) LII.III.CO.A1.Ph1.2.2.3 Construct York St. Detour 🖶 I.II.III.CO.A1.Ph1.2.2.1 46th Ave S. Utilities - York St. to Columbine St. LII.III.CO.A1.Ph1.2.2.1.1 Storm Drain I.II.III.CO.A1.Ph1.2.2.5 46th Ave S. Utilities - Columbine St. to Clayton St. LII.III.CO.A1.Ph1.2.2.5.1 Storm Drain I.II.III.CO.A1.Ph1.2.2.10 Columbine St. Bridge over I-70 (Double Shifted) I.II.III.CO.A1.Ph1.2.2.10.1 Substructure I.II.III.CO.A1.Ph1.2.2.10.1.A1 Abutment 3 I.II.III.CO.A1.Ph1.2.2.10.1.2 I.II.III.CO.A1.Ph1.2.2.10.1.A3 Abutment 1 I.II.III.CO.A1.Ph1.2.2.10.2 Superstructure Spans 1 & 2 I.II.III.CO.A1.Ph1.2.2.4 Utilities @ Columbine St. Bridge LII.III.CO.A1.Ph1.2.3 Segment 3 - Fillmore St. to Dahlia St. - (Sta 2042+00 to Sta 2085+00) I.II.III.CO.A1.Ph1.2.3.4 Steele/Vasquez St. (Roadway Only) I.II.III.CO.A1.Ph1.2.3.3 Steele/Vasquez St. Bridge over I-70 📥 I.II.III.CO.A1.Ph1.2.3.3.1 Substructure LII.III.CO.A1.Ph1.2.3.3.1.A1 Abutment 3 I.II.III.CO.A1.Ph1.2.3.3.1.P2 I.II.III.CO.A1.Ph1.2.3.3.1.A3 Abutment 1 I.II.III.CO.A1.Ph1.2.3.3.2 Superstructure 🖶 I.II.III.CO.A1.Ph1.2.3.2 Cook St. over I-70 (All N. Span & 1/2 S. Span) I.II.III.CO.A1.Ph1.2.3.2.1 Substructure I.II.III.CO.A1.Ph1.2.3.2.1.A1 Abutment 3 I.II.III.CO.A1.Ph1.2.3.2.1.2 Pier 2 LII.III.CO.A1.Ph1.2.3.2.1.A3 Abutment 1 I.II.III.CO.A1.Ph1.2.3.2.2 Superstructure I.II.III.CO.A1.Ph1.2.3.10 BNSF Railroad over I-70 I.II.III.CO.A1.Ph1.2.3.10.1 Substructure I.II.III.CO.A1.Ph1.2.3.10.1.A3 Abutment 3 I.II.III.CO.A1.Ph1.2.3.10.1.2 Pier 2

Monroe Street over I-70 (All N. Span & 1/2 S. Span)

Superstructure Spans 1 & 2

Abutment 1

I.II.III.CO.A1.Ph1.2.3.10.1.A1

📇 I.II.III.CO.A1.Ph1.2.3.10.2

I.II.III.CO.A1.Ph1.2.3.1

31-May-17 01:34 WBS Code **WBS Name** I.II.III.CO.A1.Ph1.2.3.1.3 Substructure I.II.III.CO.A1.Ph1.2.3.1.3.A1 Abutment 3 I.II.III.CO.A1.Ph1.2.3.1.3.P2 Pier 2 LII.III.CO.A1.Ph1.2.3.1.3.A3 Abutment 1 🖶 I.II.III.CO.A1.Ph1.2.3.1.4 Superstructure Spans 1 & 2 I.II.III.CO.A1.Ph1.ST3 Stage 3 I.II.III.CO.A1.Ph1.ST3.S1 Segment 1 - Brighton Blvd to York St. - (Sta 2000+00 to Sta 2025+50) SB Brighton Blvd. Reconstruction I.II.III.CO.A1.Ph1.ST3.S1.BBLVD I.II.III.CO.A1.Ph1.ST3.S2 Segment 2 - E. of York St. to Fillmore St - (Sta 2025+50 to Sta 2042+00) Segment 2 - E. of York St. to Fillmore St - (Sta 2025+50 to Sta 2042+00) I.II.III.CO.A1.Ph1.ST3.S2.4 I.II.III.CO.A1.Ph1.ST3.S2.4.1 Station 2025+50 to Station 2027+50 🖶 I.II.III.CO.A1.Ph1.ST3.S2.1 Station 2026+00 to Station 2029+00 I.II.III.CO.A1.Ph1.ST3.S2.2 York St. Bridge over I-70 (All of Span 2 and 1/2 of Span 1) - East Half I.II.III.CO.A1.Ph1.ST3.S2.2.1 Substructure I.II.III.CO.A1.Ph1.ST3.S2.2.1./ Abutment 3 I.II.III.CO.A1.Ph1.ST3.S2.2.1.I Pier 2 I.II.III.CO.A1.Ph1.ST3.S2.2.1./ Abutment 1 LII.III.CO.A1.Ph1.ST3.S2.2.2 Superstructure - Spans 1 & 2 I.II.III.CO.A1.Ph1.ST3.S2.9 46th Avenue N. Overhang - York St. to Josephine St. I.II.III.CO.A1.Ph1.ST3.S2.9.W3 Straddle Bent W3 I.II.III.CO.A1.Ph1.ST3.S2.9.W2 Straddle Bent W2 I.II.III.CO.A1.Ph1.ST3.S2.9.W1 Straddle Bent W1 I.II.III.CO.A1.Ph1.ST3.S2.9.2 Superstructure Spans 1 & 2 I.II.III.CO.A1.Ph1.ST3.S2.3 Josephine St. I.II.III.CO.A1.Ph1.ST3.S2.10 Josephine St. Bridge over I-70 I.II.III.CO.A1.Ph1.ST3.S2.10.1 Substructure I.II.III.CO.A1.Ph1.ST3.S2.10.1 Abutment 3 I.II.III.CO.A1.Ph1.ST3.S2.10.1.2 Pier 2 I.II.III.CO.A1.Ph1.ST3.S2.10.1 Abutment 1 I.II.III.CO.A1.Ph1.ST3.S2.10.2 Superstructure Spans 1 & 2 I.II.III.CO.A1.Ph1.ST3.S3 Segment 3 - Fillmore St. to Dahlia St. - (Sta 2042+00 to Sta 2085+00)

LII.III.CO.A1.Ph1.ST3.S3.9
46th Avenue N. Overhang - Clayton St. to Fillmore St.
LII.III.CO.A1.Ph1.ST3.S3.9.E3
Straddle Bent E3
Straddle Bent E2

I.II.III.CO.A1.Ph1.ST3.S3.9.E1 Straddle Bent E1
I.II.III.CO.A1.Ph1.ST3.S3.9.2 Superstructure Spans 1 & 2
I.II.III.CO.A1.Ph1.ST3.S3.1 46th Avenue N. Overhang - Fillmore St. to Milwaukee St.

I.II.III.CO.A1.Ph1.ST3.S3.1.E6 Straddle Bent E6

I.I.III.CO.A1.Ph1.ST3.S3.1.E4 Straddle Bent E4
III.III.CO.A1.Ph1.ST3.S3.1.2 Straddle Bent E4
Superstructure Spans 1 & 2

I.II.III.CO.A1.Ph1.ST3.S3.2
 I.II.III.CO.A1.Ph1.ST3.S3.4
 I.II.III.CO.A1.Ph1.ST3.S3.4
 I.II.III.CO.A1.Ph1.ST3.S3.4
 I.II.III.CO.A1.Ph1.ST3.S3.13

Station 2042+00 to Station 2044+50

I.II.III.CO.A1.Ph1.ST3.S3.12 Fillmore St. Bridge over I-70 - Station 2044+50 to Station 2045+00 Substructure

I.II.III.CO.A1.Ph1.ST3.S3.12.1 Abutment 3
I.II.III.CO.A1.Ph1.ST3.S3.12.1.2 Pier 2
I.II.III.CO.A1.Ph1.ST3.S3.12.1 Abutment 1

I.II.III.CO.A1.Ph1.ST3.S3.12.2 Superstructure Spans 1 & 2 I.III.III.CO.A1.Ph1.ST3.S3.3 Station 2045+00 to Station 2051+50

I.II.III.CO.A1.Ph1.ST3.S3.6Construct NB Colorado Blvd. to WB I-70 Temp On-RampI.II.III.CO.A1.Ph1.ST3.S3.5Construct SB Colorado Blvd. to EB I-70 Temp On-Ramp

I.II.III.CO.A1.Ph1.4 Stage 4

LII.III.CO.A1.Ph1.4.3 Segment 3 - Fillmore St. to Dahlia St. - (Sta 2042+00 to Sta 2085+00)

31-May-17 01:34 WBS Code **WBS Name** I.II.III.CO.A1.Ph1.5.1.13 Station 2041+50 to Station 2042+00 I.II.III.CO.A1.Ph1.5.1.13.NSPAN North Span LII.III.CO.A1.Ph1.5.1.6 Century Link Relocation LII.III.CO.A1.Ph1.5.1.5 Plenum & Ventilation Plant Room I.II.III.CO.A1.Ph1.5.1.5.1 1st 120' Cast-in-Place LII.III.CO.A1.Ph1.5.1.5.2 2nd 100' Cast-in-Place I.II.III.CO.A1.Ph1.5.1.5.3 3rd 100' Cast-in-Place LII.III.CO.A1.Ph1.5.1.5.4 4th 100' Cast-in-Place LII.III.CO.A1.Ph1.5.1.5.5 5th 100' Cast-in-Place 📇 I.II.III.CO.A1.Ph1.5.1.5.7 6th 100' Cast-in-Place I.II.III.CO.A1.Ph1.5.1.5.6 7th 100' Cast-in-Place LII.III.CO.A1.Ph1.5.1.5.8 8th 100' Cast-in-Place I.II.III.CO.A1.Ph1.5.1.5.9 9th 100' Cast-in-Place I.II.III.CO.A1.Ph1.5.1.5.10 Last 100' Cast-in-Place LII.III.CO.A1.Ph1.5.1.5.11 Plant / Ventilation Room I.II.III.CO.A1.Ph1.5.3 Segment 3 - Fillmore St. to Dahlia St. - (Sta 2042+00 to Sta 2085+00) LII.III.CO.A1.Ph1.5.3.15 WB I-70 On-Ramp from Steele St/Vasquez Blvd. LII.III.CO.A1.Ph1.5.3.1 Station 2045+00 to Station 2051+50 📇 I.II.III.CO.A1.Ph1.5.3.13 Station 2051+50 to Station 2054+00 LII.III.CO.A1.Ph1.5.3.2 Station 2054+00 to Station 2060+00 🖶 I.II.III.CO.A1.Ph1.5.3.2.3 North Span 🖶 I.II.III.CO.A1.Ph1.5.3.4 Station 2060+00 to Station 2064+50 🖶 I.II.III.CO.A1.Ph1.5.3.4.3 I.II.III.CO.A1.Ph1.5.3.10 Station 2064+50 to Station 2066+00 LII.III.CO.A1.Ph1.5.3.5 Station 2066+00 to Station 2072+00 LII.III.CO.A1.Ph1.5.3.6 Station 2072+00 to Station 2077+50 I.II.III.CO.A1.Ph1.5.3.46s4 Complete WB I-70 On-ramp From Colorado Blvd. LII.III.CO.A1.Ph1.5.3.3 Colorado Blvd (East Half) - Station 2078+50 to Station 2080+00 🖶 I.II.III.CO.A1.Ph1.5.3.8 Colorado Blvd. Bridge - (East Half) LII.III.CO.A1.Ph1.5.3.8.1 Substructure I.II.III.CO.A1.Ph1.5.3.8.1.A1 Abutment 3 I.II.III.CO.A1.Ph1.5.3.8.1.2 Pier 2 I.II.III.CO.A1.Ph1.5.3.8.1.A3 Abutment 1 I.II.III.CO.A1.Ph1.5.3.8.2 Superstructure - Spans 1 & 2 I.II.III.CO.A1.Ph2 Phase 2 I.II.III.CO.A1.Ph2.1 Stage 1 I.II.III.CO.A1.Ph2.1.2 Segment 1 - Brighton Blvd to York St. - (Sta 2000+00 to Sta 2025+50) L.II.III.CO.A1.Ph2.1.2.1 Construct - I-70 WB Bridge Over Brighton Blvd. Street (Complete WB Half) 🖶 I.II.III.CO.A1.Ph2.1.2.1.1 Substructure I.II.III.CO.A1.Ph2.1.2.1.1.A1 West Abutment I.II.III.CO.A1.Ph2.1.2.1.1.2 Pier 2 LII.III.CO.A1.Ph2.1.2.1.1.A3 East Abutment I.II.III.CO.A1.Ph2.1.2.1.2 Superstructure I.II.III.CO.A1.Ph2.1.2.2 Station 2006+00 to Station 2016+00 LII.III.CO.A1.Ph2.1.2.4 Station 2016+00 to Station 2018+00 🖶 I.II.III.CO.A1.Ph2.1.2.4.3 South Span I.II.III.CO.A1.Ph2.1.2.5 Station 2018+00 to Station 2020+00 1.II.III.CO.A1.Ph2.1.2.5.1 North Span I.II.III.CO.A1.Ph2.1.2.5.3 South Span LII.III.CO.A1.Ph2.1.2.3 Station 2020+00 to Station 2022+50 🖶 I.II.III.CO.A1.Ph2.1.2.3.2 South Span LII.III.CO.A1.Ph2.1.2.6 Station 2022+50 to Station 2025+50 🖶 I.II.III.CO.A1.Ph2.1.1 Segment 2 - E. of York St. to Fillmore St - (Sta 2025+50 to Sta 2042+00) LII.III.CO.A1.Ph2.1.1.2 York St. (Complete East Span I.II.III.CO.A1.Ph2.1.1.2.8 East Half Page 34 of 135 © Oracle Corporation WBS Code | WBS Name | 31-May-17 01:34

🖶 I.II.III.CO.A1.Ph2.1.1.2.8.1 Substructure I.II.III.CO.A1.Ph2.1.1.2.8.1. Abutment 3 I.II.III.CO.A1.Ph2.1.1.2.8.1. Pier 2 I.II.III.CO.A1.Ph2.1.1.2.8.1. Abutment 1 I.II.III.CO.A1.Ph2.1.1.2.8.2 Superstructure - Spans 1 & 2 LII.III.CO.A1.Ph2.1.1.1 Station 2026+00 to Station 2029+00 I.II.III.CO.A1.Ph2.1.1.13 Station 2041+50 to Station 2042+00 LII.III.CO.A1.Ph2.1.1.13.SSPAN South Span I.II.III.CO.A1.Ph2.1.4 Segment 3 - Fillmore St. to Dahlia St. - (Sta 2042+00 to Sta 2085+00) I.II.III.CO.A1.Ph2.1.4.13 Station 2042+00 to Station 2044+00 LII.III.CO.A1.Ph2.1.4.8 Station 2051+50 to Station 2052+50 LII.III.CO.A1.Ph2.1.4.2 Station 2054+00 to Station 2059+00 📥 I.II.III.CO.A1.Ph2.1.4.4 Station 2060+00 to Station 2064+50 I.II.III.CO.A1.Ph2.1.4.9 Station 2064+50 to Station 2066+00 I.II.III.CO.A1.Ph2.1.4.3 Monroe St. Bridge over I-70 (Finish 1/2 S. Span) I.II.III.CO.A1.Ph2.1.4.3.1 Substructure I.II.III.CO.A1.Ph2.1.4.3.1.A1 Abutment 3 I.II.III.CO.A1.Ph2.1.4.3.2 Superstructure I.II.III.CO.A1.Ph2.1.4.1 Cook St. Bridge over I-70 (Finish 1/2 S. Span) 🖶 I.II.III.CO.A1.Ph2.1.4.1.1 Substructure I.II.III.CO.A1.Ph2.1.4.1.1.A1 Abutment 3 I.II.III.CO.A1.Ph2.1.4.1.2 Superstructure LII.III.CO.A1.Ph2.1.4.5 Station 2066+00 to Station 2072+00 I.II.III.CO.A1.Ph2.1.4.6 Station 2072+00 to Station 2077+50 I.II.III.CO.A1.Ph2.1.4.7 Station 2080+00 to Station 2088+00 LII.III.CO.A1.Ph2.1.4.7.2 South Span I.II.III.CO.A1.Ph2.2 Stage 2 I.II.III.CO.A1.Ph2.2.1 Segment 3 - Fillmore St. to Dahlia St. - (Sta 2042+00 to Sta 2085+00) I.II.III.CO.A1.Ph2.2.1.46s Begin EB I-70 Off-ramp to Colorado Blvd. I.II.III.CO.A1.Ph2.3 Stage 3 I.II.III.CO.A1.Ph2.3.2 Segment 1 - Brighton Blvd to York St. - (Sta 2000+00 to Sta 2025+50) I.II.III.CO.A1.Ph2.3.2.2 Station 2006+00 to Station 2016+00 I.II.III.CO.A1.Ph2.3.2.1 Construct - I-70 EB On-ramp from Brighton Blvd. LII.III.CO.A1.Ph2.3.2.1.1 Drainage Ponds LII.III.CO.A1.Ph2.3.2.3 Construct - I-70 EB Bridge Over Brighton Blvd. (Complete) I.II.III.CO.A1.Ph2.3.2.3.1 Substructure LII.III.CO.A1.Ph2.3.2.3.1.A1 West Abutment I.II.III.CO.A1.Ph2.3.2.3.1.2 Pier 2 I.II.III.CO.A1.Ph2.3.2.3.1.A3 East Abutment I.II.III.CO.A1.Ph2.3.2.3.2 Superstructure I.II.III.CO.A1.Ph2.3.2.46s1 46th Avenue South Reconstruction - Brighton St. to York St. 🖶 I.II.III.CO.A1.Ph2.3.1 Segment 2 - E. of York St. to Fillmore St - (Sta 2025+50 to Sta 2042+00) York St. - 46th Avenue South to 45th 🖶 I.II.III.CO.A1.Ph2.3.1.1 LII.III.CO.A1.Ph2.3.1.1.1 Drainage York St. to UPRR LII.III.CO.A1.Ph2.3.1.1.1.1 1st 120' Cast-in-Place I.II.III.CO.A1.Ph2.3.1.46s1 46th Avenue South Reconstruction - York St. to Fillmore St. 🖶 I.II.III.CO.A1.Ph2.3.1.46s1.1 Columbine St LII.III.CO.A1.Ph2.3.1.46s1.2 Clayton St. LII.III.CO.A1.Ph2.3.4 Segment 3 - Fillmore St. to Dahlia St. - (Sta 2042+00 to Sta 2085+00) LII.III.CO.A1.Ph2.3.4.2 Station 2072+00 to Station 2077+50 LII.III.CO.A1.Ph2.3.4.46s2 46th Avenue South Reconstruction - Fillmore St. to Steele St. Fillmore St. 🖶 I.II.III.CO.A1.Ph2.3.4.46s2.1 I.II.III.CO.A1.Ph2.3.4.46s2.4 Cook St. LII.III.CO.A1.Ph2.3.4.46s2.3 Milwaukee St. LII.III.CO.A1.Ph2.3.4.46s2.2 Jackson St.

		31-May-17 01:34	
WBS Code	WBS Name		
- LIIIII 00 400 4 0 00 4	O Foot Abetract		
I.II.III.CO.A2.2.1.QBC.4.			
I.II.III.CO.A2.2.1.QBC.2	Superstructure Construct - I-70 EB & WB Bridge Over RIRR	(Center Section)	
I.II.III.CO.A2.2.1.MNC1.4	Substructure	Center Section)	
I.II.III.CO.A2.2.1.MNC1.4			
I.II.III.CO.A2.2.1.MNC1.4			
I.II.III.CO.A2.2.1.MNC1.2	Superstructure		
I.II.III.CO.A2.2.2	Stage 2		
I.II.III.CO.A2.2.2.17	Construct Quebec St. (Inside lanes)		
I.II.III.CO.A3	Area 3 - Sand Creek Bridge to West of Havar	a St (Sta 2196+00 to Sta 2270+89.00)	
I.II.III.CO.A3.KPM	Key Area Milestones		
I.II.III.CO.A3.UTL	Utilities		
I.II.III.CO.A3.UTL.ar01	Area 3 Sta 2196+00 to Sta 2270+89.00		
I.II.III.CO.A3.UTL.ar01.1	Telecom		
I.II.III.CO.A3.UTL.ar01.2	Elect Power		
I.II.III.CO.A3.UTL.ar01.4	Water Lines - U/G		
I.II.III.CO.A3.UTL.ar01.5	OIL & GAS Lines - U/G		
I.II.III.CO.A3.ROW	Right of Way - Area 3 Sta 2196+00 TO Sta 22	70+89.00 (0.00 miles)	
I.II.III.CO.A3.ROW.PREP	ROW Site Preparation		
I.II.III.CO.A3.PRO	Procurement		
I.II.III.CO.A3.PRO.AR3	Area 3 - Sta 2196+00 to Sta 2270+89.00		
I.II.III.CO.A3.Ph1	Phase 1		
I.II.III.CO.A3.Ph1.Stg1 I.II.III.CO.A3.Ph1.Stg1.WB	Westbound I-70 Outside	Stage 1	
I.II.III.CO.A3.Ph1.Stg1.EB	Eastbound I-70 Outside		
I.II.III.CO.A3.Ph1.Stg2	Stage 2		
I.II.III.CO.A3.Ph1.Stg2.WB	Westbound I-70 Outside		
I.II.III.CO.A3.Ph1.Stg2.EB	Eastbound I-70 Outside		
I.II.III.CO.A3.Ph1.Stg2.RW	Retaining Walls		
I.II.III.CO.A3.Ph1.BR	Area 3 - EB I-270 Bridge Over I-70		
I.II.III.CO.A3.Ph1.BR.1	EB I-270 over I-70		
I.II.III.CO.A3.Ph1.BR.1.1	Substructure	Substructure	
I.II.III.CO.A3.Ph1.BR.1.1	.1 Abutment 1	Abutment 1	
I.II.III.CO.A3.Ph1.BR.1.1	.2 Pier 2		
I.II.III.CO.A3.Ph1.BR.1.1	.3 Pier 3		
I.II.III.CO.A3.Ph1.BR.1.1			
I.II.III.CO.A3.Ph1.BR.1.1			
I.II.III.CO.A3.Ph1.BR.1.2	Superstructure		
I.II.III.CO.A3.Ph1.BR.1.2		Deck Finishes	
I.II.III.CO.A3.Ph1.Stg3.WB	Westbound I-70 Outside	Stage 3 Westhound L70 Outside	
I.II.III.CO.A3.Ph1.Stg3.EB	Eastbound I-70 Outside		
I.II.III.CO.A3.Ph2	Phase 2		
I.II.III.CO.A3.Ph2.1	Stage 1		
I.II.III.CO.A3.Ph2.1.WB	Westbound I-70 Inside		
I.II.III.CO.A3.Ph2.1.EB	Eastbound I-70 Inside		
I.II.III.CO.A4	Area 4 - West of Havana St. to East of Havar	Area 4 - West of Havana St. to East of Havana St (Sta 2272+00 to Sta 2307+00)	
I.II.III.CO.A4.KPM	Key Area Milestones		
I.II.III.CO.A4.UTL	Utilities		
I.II.III.CO.A4.UTL.ar01	Area 4 Sta 2272+00 to 2307+00		
I.II.III.CO.A4.UTL.ar01.1	Telecom		
	1		
	Page 38 of 135	© Oracle Corporation	

		31-May-17 01:34	
WBS Code	WBS Name		
I.II.III.CO.A4.UTL.ar01.2	Elect Power		
I.II.III.CO.A4.UTL.ar01.4	Water Lines - U/G		
I.II.III.CO.A4.UTL.ar01.5	OIL & GAS Lines - U/G	.00 (0.00	
I.II.III.CO.A4.ROW	Right of Way - Area 4 Sta 2272+00 TO Sta 2307	+00 (0.00 miles)	
I.II.III.CO.A4.ROW.PREP	ROW Site Preparation		
I.II.III.CO.A4.PRO	Procurement		
I.II.III.CO.A4.PRO.AR4	Area 4 - Sta 2272+00 to Sta 2307+00 Phase 1		
I.II.III.CO.A4.Ph1			
I.II.III.CO.A4.Ph1.Stg1	Stage 1 Westbound I-70 Outside		
I.II.III.CO.A4.Ph1.Stg1.EB	Eastbound I-70 Outside		
I.II.III.CO.A4.Ph1.Stg1	Stage 2		
I.II.III.CO.A4.Ph1.Stg2.WB	Westbound I-70 Outside		
I.II.III.CO.A4.Ph1.Stg2.EB	Eastbound I-70 Outside		
I.II.III.CO.A4.Ph1.Stg3	Stage 3		
I.II.III.CO.A4.Ph1.Stg3.WB	Westbound I-70 Outside		
I.II.III.CO.A4.Ph1.Stg3.EB	Eastbound I-70 Outside		
I.II.III.CO.A4.Ph2	Phase 2		
I.II.III.CO.A4.Ph2.Stg1	Stage 1		
I.II.III.CO.A4.Ph2.Stg1.WB	Westbound I-70 Inside		
I.II.III.CO.A4.Ph2.Stg1.EB	Eastbound I-70 Inside		
I.II.III.CO.A5	Area 5 - East of Peoria St. to Chambers Road - (Sta 2307+00 to Sta 2448+43.00)		
I.II.III.CO.A5.KPM	Key Area Milestones		
I.II.III.CO.A5.UTL	Utilities		
I.II.III.CO.A5.UTL.ar01	Area 5 Sta 2307+00 to Sta 2448+43.00		
I.II.III.CO.A5.UTL.ar01.1	Telecom		
I.II.III.CO.A5.UTL.ar01.2	Elect Power		
I.II.III.CO.A5.UTL.ar01.4	Water Lines - U/G		
I.II.III.CO.A5.UTL.ar01.5	OIL & GAS Lines - U/G		
I.II.III.CO.A5.ROW	Right of Way - Area 5 Sta 2307+00 TO Sta 2448+43.00 (0.00 miles)		
I.II.III.CO.A5.ROW.PREP	ROW Site Preparation		
I.II.III.CO.A5.PRO	Procurement		
I.II.III.CO.A5.PRO.AR5	Area 5 - Sta 2307+00 to Sta 2448+43.00		
I.II.III.CO.A5.Ph1	Phase 1		
I.II.III.CO.A5.Ph1.Stg1	Stage 1		
I.II.III.CO.A5.Ph1.Stg1.WB	Westbound I-70 Outside		
I.II.III.CO.A5.Ph1.Stg1.EB	Eastbound I-70 Outside		
I.II.III.CO.A5.Ph1.Stg2	Stage 2		
I.II.III.CO.A5.Ph1.Stg2.WB		Westbound I-70 Outside	
I.II.III.CO.A5.Ph1.Stg2.EB	Eastbound I-70 Outside		
I.II.III.CO.A5.Ph1.Stg2.RW	Retaining Walls		
I.II.III.CO.A5.Ph1.BR1	I-70 WB Bridge Widening over Peoria Street		
I.II.III.CO.A5.Ph1.BR1.1	Substructure		
☐ I.II.III.CO.A5.Ph1.BR1.1.2 ☐ I.II.III.CO.A5.Ph1.BR1.1.3	Pier 2		
I.II.III.CO.A5.Ph1.BR1.1.3	Abutment 1		
I.II.III.CO.A5.Ph1.BR1.2	Abutment 1		
I.II.III.CO.A5.Ph1.BR1.2.1	Superstructure Span 1		
I.II.III.CO.A5.Ph1.BR1.2.2	Span 2		
I.II.III.CO.A5.Ph1.BR1.2.3	Deck Finishes		
I.II.III.CO.A5.Ph1.BR2	I-70 EB Bridge Widening over Peoria Street		
I.II.III.CO.A5.Ph1.BR2.1	Substructure		
I.II.III.CO.A5.Ph1.BR2.1.3	Abutment 3		
I.II.III.CO.A5.Ph1.BR2.1.1	Abutment 1		
I.II.III.CO.A5.Ph1.BR2.1.2	Pier 2		
	Page 39 of 135	© Oracle Corporation	

31-May-17 01:34 WBS Code **WBS Name** 📇 I.II.III.CO.A5.Ph1.BR2.2 Superstructure 🖶 I.II.III.CO.A5.Ph1.BR2.2.1 Span 1 I.II.III.CO.A5.Ph1.BR2.2.2 Span 2 I.II.III.CO.A5.Ph1.BR2.2.3 Deck Finishes I.II.III.CO.A5.Ph1.Stg3 Stage 3 I.II.III.CO.A5.Ph1.Stg3.WB Westbound I-70 Outside I.II.III.CO.A5.Ph1.Stg3.EB Eastbound I-70 Outside 🛂 I.II.III.CO.A5.Ph1.Stg3.SB I-225 Southbound Widening I.II.III.CO.A5.Ph2 Phase 2 I.II.III.CO.A5.Ph2.Stg1 Stage 1 🖶 I.II.III.CO.A5.Ph2.Stg1.WB Westbound I-70 Inside I.II.III.CO.A5.Ph2.Stg1.EB Eastbound I-70 Inside I.II.III.CO.A5.Ph2.Stg1.PS Peoria Street Widening I.II.III.CO.A5.Ph2.Stg1.3 I-70 Center Lane Bridge over Peoria Street I.II.III.CO.A5.Ph2.Stg1.3.1 Substructure I.II.III.CO.A5.Ph2.Stg1.3.1.3 Abutment 3 I.II.III.CO.A5.Ph2.Stg1.3.1.1 Abutment 1 I.II.III.CO.A5.Ph2.Stg1.3.1.2 Pier 2 I.II.III.CO.A5.Ph2.Stg1.3.2 Superstructure I.II.III.CO.A5.Ph2.Stg1.3.2.1 Span 1 I.II.III.CO.A5.Ph2.Stg1.3.2.2 Span 2 I.II.III.CO.A5.Ph2.Stg1.3.2.3 Deck Finishes 🖶 I.II.III.DBE Disadvantage Business Enterprise/emerging Small Business Plan 🖶 I.II.III.WDP Workforce Development Plan 📇 I.II.III.SC Strategic Communications 🖶 I.II.III.ENV **Environmental Management** 🖶 I.II.III.ENV.2 Environmental Permits (for overall project) 📇 I.II.III.DRN I.II.III.DRN.A1 Area 1 - Brighton Blvd to Dahlia St.- Sta 2000+00 to 2085+00 (1.61 miles) 🖶 I.II.III.DRN.A1.Ph1 Phase 1 I.II.III.DRN.A1.Ph1.1 Stage 1 🖶 I.II.III.DRN.A1.Ph1.1.1 Segment 1 - Brighton Blvd to York St. - (Sta 2000+00 to Sta 2025+50) 🖶 I.II.III.DRN.A1.Ph1.1.1.2 Construct NB Brighton Blvd. Detour I.II.III.DRN.A1.Ph1.1.2 Segment 2 - E. of York St. to Fillmore St - (Sta 2025+50 to Sta 2042+00) LII.III.DRN.A1.Ph1.1.3 Segment 3 - Fillmore St. to Dahlia St. - (Sta 2042+00 to Sta 2085+00) I.II.III.DRN.A1.Ph1.1.3.555 Construct Steele St./Vasquez Blvd. Detour 🖶 I.II.III.DRN.A1.Ph1.1.3.1 Construct WB I-70 Detour On-Ramp from Steele St./Vasquez Blvd. 🖶 I.II.III.DRN.A1.Ph1.1.3.10 46th North - Jackson St. to Colorado Blvd. 🖶 I.II.III.DRN.A1.Ph1.1.3.9 46th North - Steele/ Vasquez to Jackson St. 🖶 I.II.III.DRN.A1.Ph1.2 Stage 2 L.II.III.DRN.A1.Ph1.2.1 Segment 1 - Brighton Blvd to York St. - (Sta 2000+00 to Sta 2025+50) I.II.III.DRN.A1.Ph1.2.1.BBLVD NB Brighton Blvd. Reconstruction I.II.III.DRN.A1.Ph1.2.2 Segment 2 - E. of York St. to Fillmore St - (Sta 2025+50 to Sta 2042+00) I.II.III.DRN.A1.Ph1.2.2.3 Construct York St. Detour 🖶 I.II.III.DRN.A1.Ph1.2.2.1 46th Ave S. Utilities - York St. to Columbine St. 🖶 I.II.III.DRN.A1.Ph1.2.2.1.1 Storm Drain I.II.III.DRN.A1.Ph1.2.2.5 46th Ave S. Utilities - Columbine St. to Clayton St. 🖶 I.II.III.DRN.A1.Ph1.2.2.5.1 LII.III.DRN.A1.Ph1.2.3 Segment 3 - Fillmore St. to Dahlia St. - (Sta 2042+00 to Sta 2085+00) 🖶 I.II.III.DRN.A1.Ph1.2.3.4 Steele/Vasquez St. (Roadway Only) I.II.III.DRN.A1.Ph1.ST3 📥 I.II.III.DRN.A1.Ph1.ST3.S1 Segment 1 - Brighton Blvd to York St. - (Sta 2000+00 to Sta 2025+50) I.II.III.DRN.A1.Ph1.ST3.S1.BBLVD SB Brighton Blvd. Reconstruction 🖶 I.II.III.DRN.A1.Ph1.ST3.S2 Segment 2 - E. of York St. to Fillmore St - (Sta 2025+50 to Sta 2042+00) I.II.III.DRN.A1.Ph1.ST3.S2.4 Segment 2 - E. of York St. to Fillmore St - (Sta 2025+50 to Sta 2042+00)

31-May-17 01:34

WBS Code **WBS Name** 🖶 I.II.III.DRN.A1.Ph1.ST3.S2.4.1 Station 2025+50 to Station 2027+50 I.II.III.DRN.A1.Ph1.ST3.S2.1 Station 2026+00 to Station 2029+00 I.II.III.DRN.A1.Ph1.ST3.S2.2 York St. Bridge over I-70 (All of Span 2 and 1/2 of Span 1) - East Half LII.III.DRN.A1.Ph1.ST3.S2.2.1 I.II.III.DRN.A1.Ph1.ST3.S2.2.1 Abutment 3 I.II.III.DRN.A1.Ph1.ST3.S2.2.1 Pier 2 I.II.III.DRN.A1.Ph1.ST3.S2.2.1 Abutment 1 I.II.III.DRN.A1.Ph1.ST3.S2.2.2 Superstructure - Spans 1 & 2 I.II.III.DRN.A1.Ph1.ST3.S2.9 46th Avenue N. Overhang - York St. to Josephine St. I.II.III.DRN.A1.Ph1.ST3.S2.9.W3 Straddle Bent W3 I.II.III.DRN.A1.Ph1.ST3.S2.9.W2 Straddle Bent W2 I.II.III.DRN.A1.Ph1.ST3.S2.9.W1 Straddle Bent W1 I.II.III.DRN.A1.Ph1.ST3.S2.9.2 Superstructure Spans 1 & 2 I.II.III.DRN.A1.Ph1.ST3.S2.3 Josephine St. I.II.III.DRN.A1.Ph1.ST3.S2.10 Josephine St. Bridge over I-70 LII.III.DRN.A1.Ph1.ST3.S2.10.1 Substructure I.II.III.DRN.A1.Ph1.ST3.S2.10. Abutment 3 LII.III.DRN.A1.Ph1.ST3.S2.10. I.II.III.DRN.A1.Ph1.ST3.S2.10. Abutment 1 I.II.III.DRN.A1.Ph1.ST3.S2.10.2 Superstructure Spans 1 & 2 I.II.III.DRN.A1.Ph1.ST3.S3 Segment 3 - Fillmore St. to Dahlia St. - (Sta 2042+00 to Sta 2085+00) I.II.III.DRN.A1.Ph1.ST3.S3.9 46th Avenue N. Overhang - Clayton St. to Fillmore St. LII.III.DRN.A1.Ph1.ST3.S3.9.E3 Straddle Bent E3 I.II.III.DRN.A1.Ph1.ST3.S3.9.E2 Straddle Bent E2 🖶 I.II.III.DRN.A1.Ph1.ST3.S3.9.E1 Straddle Bent E1 I.II.III.DRN.A1.Ph1.ST3.S3.9.2 Superstructure Spans 1 & 2 I.II.III.DRN.A1.Ph1.ST3.S3.1 46th Avenue N. Overhang - Fillmore St. to Milwaukee St. I.II.III.DRN.A1.Ph1.ST3.S3.1.E6 Straddle Bent E6 I.II.III.DRN.A1.Ph1.ST3.S3.1.E5 Straddle Bent E5 I.II.III.DRN.A1.Ph1.ST3.S3.1.E4 Straddle Bent E4 LII.III.DRN.A1.Ph1.ST3.S3.1.2 Superstructure Spans 1 & 2 I.II.III.DRN.A1.Ph1.ST3.S3.2 Construct Temp 46th Ave S. Detour - Clayton St. to Milwaukee St. LII.III.DRN.A1.Ph1.ST3.S3.4 Modify WB I-70 Detour On-Ramp from Steele St./Vasquez Blvd. I.II.III.DRN.A1.Ph1.ST3.S3.13 Station 2042+00 to Station 2044+50 I.II.III.DRN.A1.Ph1.ST3.S3.12 Fillmore St. Bridge over I-70 - Station 2044+50 to Station 2045+00 I.II.III.DRN.A1.Ph1.ST3.S3.12.1 Substructure I.II.III.DRN.A1.Ph1.ST3.S3.12. Abutment 3 I.II.III.DRN.A1.Ph1.ST3.S3.12. Pier 2 I.II.III.DRN.A1.Ph1.ST3.S3.12 Abutment 1 I.II.III.DRN.A1.Ph1.ST3.S3.12.2 Superstructure Spans 1 & 2 I.II.III.DRN.A1.Ph1.ST3.S3.3 Station 2045+00 to Station 2051+50 LII.III.DRN.A1.Ph1.ST3.S3.6 Construct NB Colorado Blvd. to WB I-70 Temp On-Ramp I.II.III.DRN.A1.Ph1.ST3.S3.5 Construct SB Colorado Blvd. to EB I-70 Temp On-Ramp I.II.III.DRN.A1.Ph1.4 I.II.III.DRN.A1.Ph1.4.3 Segment 3 - Fillmore St. to Dahlia St. - (Sta 2042+00 to Sta 2085+00) I.II.III.DRN.A1.Ph1.4.3.46s 46th Avenue North Reconstruction - Monroe St. to Colorado Blvd. 🖶 I.II.III.DRN.A1.Ph1.4.3.1 Monroe Street 🖶 I.II.III.DRN.A1.Ph1.4.3.3 Garfield St. / Cul-de-sac 🖶 I.II.III.DRN.A1.Ph1.4.3.17 Colorado Blvd (West Half) - Station 2077+50 to Station 2078+50 Drainage Ponds 🖶 I.II.III.DRN.A1.Ph1.4.3.17.1 LII.III.DRN.A1.Ph1.4.3.2 Colorado Blvd. Bridge - (West Half) I.II.III.DRN.A1.Ph1.4.3.2.1 Substructure I.II.III.DRN.A1.Ph1.4.3.2.1.A3 Abutment 3 LII.III.DRN.A1.Ph1.4.3.2.1.2 I.II.III.DRN.A1.Ph1.4.3.2.1.A1 Abutment 1

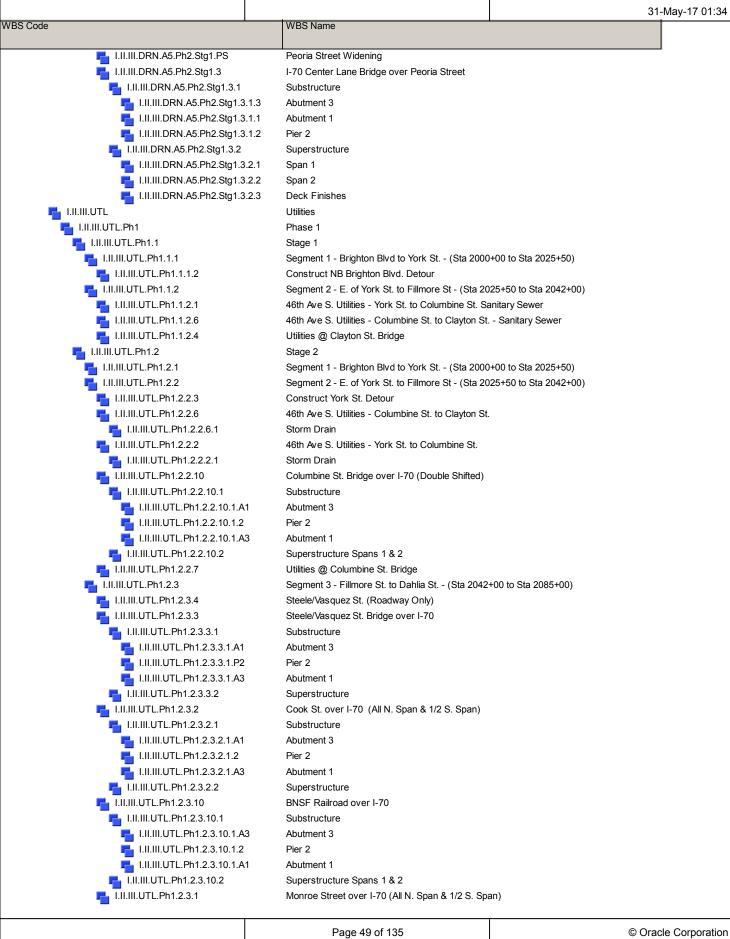
31-May-17 01:34 WBS Code **WBS Name** 🖶 I.II.III.DRN.A1.Ph1.4.3.2.2 Superstructure - Spans 1 & 2 I.II.III.DRN.A1.Ph1.4.3.7 Station 2080+00 to Station 2085+00 🖶 I.II.III.DRN.A1.Ph1.4.3.7.3 North Span I.II.III.DRN.A1.Ph1.4.3.46s1 WB I-70/Stapleton Drive North Exit Ramp to Colorado Blvd. I.II.III.DRN.A1.Ph1.5 I.II.III.DRN.A1.Ph1.5.2 Segment 1 - Brighton Blvd to York St. - (Sta 2000+00 to Sta 2025+50) I.II.III.DRN.A1.Ph1.5.2.9 46th Avenue North - High St. to Gaylord St. 🖶 I.II.III.DRN.A1.Ph1.5.2.2 Station 2006+00 to Station 2016+00 📇 I.II.III.DRN.A1.Ph1.5.2.4 Station 2018+00 to Station 2020+00 🖶 I.II.III.DRN.A1.Ph1.5.2.5 Station 2016+00 to Station 2018+00 🖶 I.II.III.DRN.A1.Ph1.5.2.3 Station 2020+00 to Station 2022+50 🖶 I.II.III.DRN.A1.Ph1.5.2.6 Station 2022+50 to Station 2025+50 🖶 I.II.III.DRN.A1.Ph1.5.2.1 Construct - I-70 WB Bridge Over Brighton Blvd. Street (North 1/3rd) 🖶 I.II.III.DRN.A1.Ph1.5.2.1.1 Substructure I.II.III.DRN.A1.Ph1.5.2.1.1.A1 West Abutment LII.III.DRN.A1.Ph1.5.2.1.1.2 Pier 2 I.II.III.DRN.A1.Ph1.5.2.1.1.A3 East Abutment LII.III.DRN.A1.Ph1.5.2.1.2 Superstructure 📇 I.II.III.DRN.A1.Ph1.5.1 Segment 2 - E. of York St. to Fillmore St - (Sta 2025+50 to Sta 2042+00) I.II.III.DRN.A1.Ph1.5.1.2 Construct York St. Bridge (West Half) - Station 2025+50 to Station 2026+00 I.II.III.DRN.A1.Ph1.5.1.2.1 Substructure I.II.III.DRN.A1.Ph1.5.1.2.1.A1 Abutment 3 I.II.III.DRN.A1.Ph1.5.1.2.1.P2 Pier 2 I.II.III.DRN.A1.Ph1.5.1.2.1.A3 Abutment 1 LII.III.DRN.A1.Ph1.5.1.2.2 Superstructure - Spans 1 & 2 LII.III.DRN.A1.Ph1.5.1.3 46th Avenue North - York St. to Gaylord St. 🖶 I.II.III.DRN.A1.Ph1.5.1.1 Station 2030+00 to Station 2032+00 North Span 🖶 I.II.III.DRN.A1.Ph1.5.1.1.1 🖶 I.II.III.DRN.A1.Ph1.5.1.1.2 South Span 📥 I.II.III.DRN.A1.Ph1.5.1.9 46th Avenue N. Overhang - Josephine St. to Columbine St. 🖶 I.II.III.DRN.A1.Ph1.5.1.9.W4 Straddle Bent W4 I.II.III.DRN.A1.Ph1.5.1.9.W5 Straddle Bent W5 I.II.III.DRN.A1.Ph1.5.1.9.W6 Straddle Bent W6 📇 I.II.III.DRN.A1.Ph1.5.1.9.2 Superstructure Spans 1 & 2 LII.III.DRN.A1.Ph1.5.1.8 Station 2036+26 to Station 2040+66 (Cover Section) - 11b L.II.III.DRN.A1.Ph1.5.1.8.1 North Span LII.III.DRN.A1.Ph1.5.1.8.2 South Span 🖶 I.II.III.DRN.A1.Ph1.5.1.8.4 Cover/Deck 🖶 I.II.III.DRN.A1.Ph1.5.1.4 Station 2033+00 to Station 2036+26 (Cover Section) - 11a 🖶 I.II.III.DRN.A1.Ph1.5.1.4.6 North Span 🖶 I.II.III.DRN.A1.Ph1.5.1.4.7 South Span 🖶 I.II.III.DRN.A1.Ph1.5.1.4.4 Cover/Deck LII.III.DRN.A1.Ph1.5.1.10 46th North - Over Cover - Station 2033+00 to Station 2040+50 LII.III.DRN.A1.Ph1.5.1.13 Station 2041+50 to Station 2042+00 🛂 I.II.III.DRN.A1.Ph1.5.1.13.NSPAN North Span 📇 I.II.III.DRN.A1.Ph1.5.1.6 Century Link Relocation 🖶 I.II.III.DRN.A1.Ph1.5.1.5 Plenum & Ventilation Plant Room 🖶 I.II.III.DRN.A1.Ph1.5.1.5.1 1st 120' Cast-in-Place LII.III.DRN.A1.Ph1.5.1.5.2 2nd 100' Cast-in-Place LII.III.DRN.A1.Ph1.5.1.5.3 3rd 100' Cast-in-Place LII.III.DRN.A1.Ph1.5.1.5.4 4th 100' Cast-in-Place I.II.III.DRN.A1.Ph1.5.1.5.5 5th 100' Cast-in-Place 🖶 I.II.III.DRN.A1.Ph1.5.1.5.7 6th 100' Cast-in-Place LII.III.DRN.A1.Ph1.5.1.5.6 7th 100' Cast-in-Place I.II.III.DRN.A1.Ph1.5.1.5.8 8th 100' Cast-in-Place

31-May-17 01:34 **WBS Name** WBS Code 📇 I.II.III.DRN.A2.Ph1.Stg2.1 Stapleton Drive North I.II.III.DRN.A2.Ph1.Stg2.1.N1 N. Stapleton Road (Sta 2085+00 to Sta 2104+00) I.II.III.DRN.A2.Ph1.Stg2.1.N N. Stapleton Road (Sta 2104+00 to Sta 2131+00) 🖶 I.II.III.DRN.A2.Ph1.Stg2.1.N2 N. Stapleton Road (Sta 2131+00 to Sta 2157+50) I.II.III.DRN.A2.Ph1.Stg2.1.N3 N. Stapleton Road (Sta 2157+50 to Sta 2184+00) I.II.III.DRN.A2.Ph1.Stg2.2 Stapleton Drive South I.II.III.DRN.A2.Ph1.Stg2.2.S1 S. Stapleton Road (Sta 2085+00 to Sta 2104+00) I.II.III.DRN.A2.Ph1.Stg2.2.S S. Stapleton Road (Sta 2104+00 to Sta 2131+00) I.II.III.DRN.A2.Ph1.Stg2.2.S2 S. Stapleton Road (Sta 2131+00 to Sta 2157+50) I.II.III.DRN.A2.Ph1.Stg2.2.S3 S. Stapleton Road (Sta 2157+50 to Sta 2184+00) I.II.III.DRN.A2.Ph1.Stg2.DAH Dahlia St. Reconstruction I.II.III.DRN.A2.Ph1.Stg2.HLY Holly St. Reconstruction I.II.III.DRN.A2.Ph1.Stg2.MNC Monaco St. Reconstruction I.II.III.DRN.A2.Ph1.Stg2.QBC Quebec St. Reconstruction I.II.III.DRN.A2.Ph1.Stg3 I.II.III.DRN.A2.Ph1.Stg3.WB Westbound I-70 Outside Widening (2105+00 to 2170+00) I.II.III.DRN.A2.Ph1.Stg3.DAH Construct - I-70 EB Bridge Over Dahlia Street (South Half) I.II.III.DRN.A2.Ph1.Stg3.DAH.4 Substructure I.II.III.DRN.A2.Ph1.Stg3.DAH.4.1 West Abutment I.II.III.DRN.A2.Ph1.Stg3.DAH.4.3 East Abutment I.II.III.DRN.A2.Ph1.Stg3.DAH.5 Superstructure I.II.III.DRN.A2.Ph1.Stg3.EB Eastbound I-70 Outside Widening (2085+00 to 2168+00) I.II.III.DRN.A2.Ph1.Stg3.EB.1 Sta 2090+00 to 2110+00 East Bound I.II.III.DRN.A2.Ph1.Stg3.HLY Construct - I-70 WB Bridge Over Holly Street (North Half) I.II.III.DRN.A2.Ph1.Stg3.HLY.4 Substructure I.II.III.DRN.A2.Ph1.Stg3.HLY.4.1 West Abutment I.II.III.DRN.A2.Ph1.Stg3.HLY.4.3 East Abutment I.II.III.DRN.A2.Ph1.Stg3.HLY.2 Superstructure I.II.III.DRN.A2.Ph1.Stg3.MNC Construct - I-70 EB & WB Bridges Over Monaco Street (Outside) I.II.III.DRN.A2.Ph1.Stg3.MNC.4 Substructure I.II.III.DRN.A2.Ph1.Stg3.MNC.4.1 West Abutment I.II.III.DRN.A2.Ph1.Stg3.MNC.4.3 East Abutment I.II.III.DRN.A2.Ph1.Stg3.MNC.2 Superstructure I.II.III.DRN.A2.Ph1.Stg3.RIRR Construct - WB I-70 / Stapleton Drive N. over RIRR I.II.III.DRN.A2.Ph1.Stg3.RIRR.4 I.II.III.DRN.A2.Ph1.Stg3.RIRR.4.1 West Abutment I.II.III.DRN.A2.Ph1.Stg3.RIRR.4.3 East Abutment I.II.III.DRN.A2.Ph1.Stg3.RIRR.2 Superstructure I.II.III.DRN.A2.Ph1.Stg3.17 WB I-70 Off-Ramp to Quebec St. 🖶 I.II.III.DRN.A2.1 Phase 2 🖶 I.II.III.DRN.A2.1.Stg4 Stage 1 📇 I.II.III.DRN.A2.1.Stg4.WB Westbound I-70 (2085+00 to 2114+00) I.II.III.DRN.A2.1.Stg4.EB Eastbound I-70 (2117+00 to 2136) I.II.III.DRN.A2.1.Stg4.EB.5 Sta 2166+00 to 2196+00 East Bound I.II.III.DRN.A2.1.Stg4.DAH Construct - I-70 WB Bridge Over Dahlia Street (Complete North Portion) I.II.III.DRN.A2.1.Stg4.DAH.4 Substructure 🖶 I.II.III.DRN.A2.1.Stg4.DAH.4.1 West Abutment 🖶 I.II.III.DRN.A2.1.Stg4.DAH.4.3 East Abutment I.II.III.DRN.A2.1.Stg4.DAH.2 Superstructure I.II.III.DRN.A2.1.Stg4.HLY Construct - I-70 EB Bridge Over Holly Street (South Half) I.II.III.DRN.A2.1.Stg4.HLY.4 Substructure 🖶 I.II.III.DRN.A2.1.Stg4.HLY.4.1 West Abutment I.II.III.DRN.A2.1.Stg4.HLY.4.3 East Abutment I.II.III.DRN.A2.1.Stg4.HLY.2 Superstructure I.II.III.DRN.A2.1.Stg4.MNC Construct - I-70 EB & WB Bridge Over Monaco Street (Inside)

31-May-17 01:34 WBS Code **WBS Name** I.II.III.DRN.A2.1.Stg4.MNC.MNC Construct - I-70 EB Bridge Over Monaco Street I.II.III.DRN.A2.1.Stg4.MNC.4 Substructure I.II.III.DRN.A2.1.Stg4.MNC.4.1 West Abutment I.II.III.DRN.A2.1.Stg4.MNC.4.3 East Abutment I.II.III.DRN.A2.1.Stg4.MNC.2 Superstructure I.II.III.DRN.A2.1.Stg4.CON2 Construct - EB I-70 Off-Ramp to Quebec St over RIRR I.II.III.DRN.A2.1.Stg4.CON2.4 Substructure I.II.III.DRN.A2.1.Stg4.CON2.4.1 West Abutment I.II.III.DRN.A2.1.Stg4.CON2.4.3 East Abutment I.II.III.DRN.A2.1.Stg4.CON2.5 Superstructure I.II.III.DRN.A2.1.Stg4.QBC Construct - I-70 WB Bridge Over Quebec Street (Outside) I.II.III.DRN.A2.1.Stg4.QBC.4 Substructure 🖶 I.II.III.DRN.A2.1.Stg4.QBC.4.1 West Abutment 🖶 I.II.III.DRN.A2.1.Stg4.QBC.4.2 Pier 2 I.II.III.DRN.A2.1.Stg4.QBC.4.3 East Abutment I.II.III.DRN.A2.1.Stg4.QBC.5 Superstructure I.II.III.DRN.A2.1.Stg4.QBC1 Construct - I-70 EB Bridge Over Quebec Street (Outside) I.II.III.DRN.A2.1.Stg4.QBC1.4 Substructure I.II.III.DRN.A2.1.Stg4.QBC1.4.1 West Abutment I.II.III.DRN.A2.1.Stg4.QBC1.4.2 I.II.III.DRN.A2.1.Stg4.QBC1.4.3 East Abutment I.II.III.DRN.A2.1.Stg4.QBC1.5 Superstructure 🖶 I.II.III.DRN.A2.2 Phase 3 I.II.III.DRN.A2.2.1 Stage 1 🖶 I.II.III.DRN.A2.2.1.WB1 Westbound 📥 I.II.III.DRN.A2.2.1.2 Construct Quebec St. (Outside lanes) 📥 I.II.III.DRN.A2.2.1.EB Eastbound I-70 🖶 I.II.III.DRN.A2.2.1.EB1 Eastbound 🖶 I.II.III.DRN.A2.2.1.WB Westbound I-70 🖶 I.II.III.DRN.A2.2.1.DAH Construct - I-70 EB Center Bridge Over Dahlia Street I.II.III.DRN.A2.2.1.DAH.4 Substructure 🖶 I.II.III.DRN.A2.2.1.DAH.4.1 West Abutment 🖶 I.II.III.DRN.A2.2.1.DAH.4.3 East Abutment I.II.III.DRN.A2.2.1.DAH.2 Superstructure I.II.III.DRN.A2.2.1.HLY Construct - I-70 WB Center Bridge Over Holly Street I.II.III.DRN.A2.2.1.HLY.4 Substructure 🖶 I.II.III.DRN.A2.2.1.HLY.4.1 West Abutment 🖶 I.II.III.DRN.A2.2.1.HLY.4.3 East Abutment I.II.III.DRN.A2.2.1.HLY.2 Superstructure I.II.III.DRN.A2.2.1.QBC Construct - I-70 EB & WB Bridge Over Quebec Street (Center Section) I.II.III.DRN.A2.2.1.QBC.4 Substructure 🖶 I.II.III.DRN.A2.2.1.QBC.4.1 West Abutment 📥 I.II.III.DRN.A2.2.1.QBC.4.2 Pier 2 🖶 I.II.III.DRN.A2.2.1.QBC.4.3 East Abutment I.II.III.DRN.A2.2.1.QBC.2 Superstructure I.II.III.DRN.A2.2.1.MNC1 Construct - I-70 EB & WB Bridge Over RIRR (Center Section) I.II.III.DRN.A2.2.1.MNC1.4 Substructure 🖶 I.II.III.DRN.A2.2.1.MNC1.4.1 West Abutment 🖶 I.II.III.DRN.A2.2.1.MNC1.4.3 East Abutment 📇 I.II.III.DRN.A2.2.1.MNC1.2 Superstructure 📥 I.II.III.DRN.A2.2.2 Stage 2 🖶 I.II.III.DRN.A2.2.2.17 Construct Quebec St. (Inside lanes) I.II.III.DRN.A3 Area 3 - Sand Creek Bridge to West of Havana St. - (Sta 2196+00 to Sta 2270+89.00) 🖶 I.II.III.DRN.A3.KPM Key Area Milestones

Utilities

🖶 I.II.III.DRN.A3.UTL



		31-May-17 01:34	
WBS Code	WBS Name	, , , , ,	
I.II.III.UTL.Ph1.4.3.46s	46th Avenue North Reconstruction - Monroe St.	to Colorado Blvd.	
■ I.II.III.UTL.Ph1.4.3.1 ■ I.II.III.UTL.Ph1.4.3.3	Monroe Street Garfield St. / Cul-de-sac		
I.II.III.UTL.Ph1.4.3.17	Colorado Blvd (West Half) - Station 2077+50 to	Station 2078+50	
I.II.III.UTL.Ph1.4.3.17.1	Drainage Ponds	Station 2070-30	
I.II.III.UTL.Ph1.4.3.2	Colorado Blvd. Bridge - (West Half)		
I.II.III.UTL.Ph1.4.3.2.1	Substructure		
I.II.III.UTL.Ph1.4.3.2.1.A3	Abutment 3		
I.II.III.UTL.Ph1.4.3.2.1.2	Pier 2		
I.II.III.UTL.Ph1.4.3.2.1.A1	Abutment 1		
I.II.III.UTL.Ph1.4.3.2.2	Superstructure - Spans 1 & 2		
	Station 2080+00 to Station 2085+00		
	North Span		
I.II.III.UTL.Ph1.4.3.46s1	WB I-70/Stapleton Drive North Exit Ramp to Col	orado Blvd.	
I.II.III.UTL.Ph1.5	Stage 5		
I.II.III.UTL.Ph1.5.2	Segment 1 - Brighton Blvd to York St (Sta 200)	0+00 to Sta 2025+50)	
I.II.III.UTL.Ph1.5.2.9	46th Avenue North - High St. to Gaylord St.		
I.II.III.UTL.Ph1.5.2.2	Station 2006+00 to Station 2016+00		
I.II.III.UTL.Ph1.5.2.4	Station 2018+00 to Station 2020+00		
I.II.III.UTL.Ph1.5.2.5	Station 2016+00 to Station 2018+00		
I.II.III.UTL.Ph1.5.2.3	Station 2020+00 to Station 2022+50		
I.II.III.UTL.Ph1.5.2.6	Station 2022+50 to Station 2025+50	Stroot (North 1/2rd)	
■ I.II.III.UTL.Ph1.5.2.1 ■ I.II.III.UTL.Ph1.5.2.1.1	Construct - I-70 WB Bridge Over Brighton Blvd. Substructure	Street (North 1731d)	
I.II.III.UTL.Ph1.5.2.1.1.A1			
I.II.III.UTL.Ph1.5.2.1.1.2	Pier 2		
I.II.III.UTL.Ph1.5.2.1.1.A3			
I.II.III.UTL.Ph1.5.2.1.2	Superstructure		
I.III.UTL.Ph1.5.1	Segment 2 - E. of York St. to Fillmore St - (Sta 2025+50 to Sta 2042+00)		
I.II.III.UTL.Ph1.5.1.2	Construct York St. Bridge (West Half) - Station 2025+50 to Station 2026+00		
I.II.III.UTL.Ph1.5.1.2.1	Substructure		
I.II.III.UTL.Ph1.5.1.2.1.A1	Abutment 3		
I.II.III.UTL.Ph1.5.1.2.1.P2	Pier 2		
I.II.III.UTL.Ph1.5.1.2.1.A3	Abutment 1	Abutment 1	
占 I.II.III.UTL.Ph1.5.1.2.2	Superstructure - Spans 1 & 2		
I.II.III.UTL.Ph1.5.1.3	46th Avenue North - York St. to Gaylord St.	46th Avenue North - York St. to Gaylord St.	
I.II.III.UTL.Ph1.5.1.1	Station 2030+00 to Station 2032+00		
I.II.III.UTL.Ph1.5.1.1.1	North Span		
I.II.III.UTL.Ph1.5.1.1.2	South Span		
I.II.III.UTL.Ph1.5.1.9		46th Avenue N. Overhang - Josephine St. to Columbine St.	
I.II.III.UTL.Ph1.5.1.9.W4	Straddle Bent W4		
F I.II.III.UTL.Ph1.5.1.9.W5 I.II.III.UTL.Ph1.5.1.9.W6	Straddle Bent W6		
I.II.III.UTL.Ph1.5.1.9.2	Straddle Bent W6		
I.II.III.UTL.Ph1.5.1.8	Superstructure Spans 1 & 2 Station 2036+26 to Station 2040+66 (Cover Section) - 11b		
I.II.III.UTL.Ph1.5.1.8.1	North Span		
I.II.III.UTL.Ph1.5.1.8.2	South Span		
I.II.III.UTL.Ph1.5.1.8.4	Cover/Deck		
I.II.III.UTL.Ph1.5.1.4	Station 2033+00 to Station 2036+26 (Cover Section) - 11a		
I.II.III.UTL.Ph1.5.1.4.6	North Span		
I.II.III.UTL.Ph1.5.1.4.6.3	North Span		
I.II.III.UTL.Ph1.5.1.4.7	South Span		
I.II.III.UTL.Ph1.5.1.4.7.1	South Span		
- I.II.III.UTL.Ph1.5.1.4.4	Cover/Deck		
- I.II.III.UTL.Ph1.5.1.10	46th North - Over Cover - Station 2033+00 to St	ation 2040+50	
		T	
	Page 51 of 135	© Oracle Corporation	

		31-May-17 01:34	
WBS Code	WBS Name		
I II III II II Dha ca ao	Chatian 2044 50 to Otation 2040 00		
I.II.III.UTL.Ph1.5.1.13	Station 2041+50 to Station 2042+00 North Span		
I.II.III.UTL.Ph1.5.1.13.NSPAI	Century Link Relocation		
I.II.III.UTL.Ph1.5.1.5	Plenum & Ventilation Plant Room		
I.II.III.UTL.Ph1.5.1.5.1	1st 120' Cast-in-Place		
I.II.III.UTL.Ph1.5.1.5.2	2nd 100' Cast-in-Place		
I.II.III.UTL.Ph1.5.1.5.3	3rd 100' Cast-in-Place		
I.II.III.UTL.Ph1.5.1.5.4	4th 100' Cast-in-Place		
I.II.III.UTL.Ph1.5.1.5.5	5th 100' Cast-in-Place		
I.II.III.UTL.Ph1.5.1.5.7	6th 100' Cast-in-Place		
I.II.III.UTL.Ph1.5.1.5.6	7th 100' Cast-in-Place		
I.II.III.UTL.Ph1.5.1.5.8	8th 100' Cast-in-Place		
I.II.III.UTL.Ph1.5.1.5.9	9th 100' Cast-in-Place		
I.II.III.UTL.Ph1.5.1.5.10	Last 100' Cast-in-Place		
I.II.III.UTL.Ph1.5.1.5.11	Plant / Ventilation Room		
I.II.III.UTL.Ph1.5.3	Segment 3 - Fillmore St. to Dahlia St (Sta 204)	2+00 to Sta 2085+00)	
I.II.III.UTL.Ph1.5.3.15	WB I-70 On-Ramp from Steele St/Vasquez Blvd	•	
I.II.III.UTL.Ph1.5.3.1	Station 2045+00 to Station 2051+50		
I.II.III.UTL.Ph1.5.3.13	Station 2051+50 to Station 2054+00		
I.II.III.UTL.Ph1.5.3.2	Station 2054+00 to Station 2060+00		
I.II.III.UTL.Ph1.5.3.2.3	North Span		
I.II.III.UTL.Ph1.5.3.4	Station 2060+00 to Station 2064+50		
I.II.III.UTL.Ph1.5.3.4.3	North Span		
I.II.III.UTL.Ph1.5.3.10		Station 2064+50 to Station 2066+00	
I.II.III.UTL.Ph1.5.3.5		Station 2066+00 to Station 2072+00	
➡ I.II.III.UTL.Ph1.5.3.6 ➡ I.II.III.UTL.Ph1.5.3.46s4	Station 2072+00 to Station 2077+50		
I.II.III.UTL.Ph1.5.3.3		Complete WB I-70 On-ramp From Colorado Blvd.	
I.II.III.UTL.Ph1.5.3.8	Colorado Blvd (East Half) - Station 2078+50 to Station 2080+00 Colorado Blvd. Bridge - (East Half)		
I.II.III.UTL.Ph1.5.3.8.1	Substructure		
I.II.III.UTL.Ph1.5.3.8.1.A1	Abutment 3		
I.II.III.UTL.Ph1.5.3.8.1.2	Pier 2		
I.II.III.UTL.Ph1.5.3.8.1.A3	Abutment 1		
I.II.III.UTL.Ph1.5.3.8.2	Superstructure - Spans 1 & 2		
I.II.III.UTL.Ph2	Phase 2		
I.II.III.UTL.Ph2.1	Stage 1		
I.II.III.UTL.Ph2.1.2	Segment 1 - Brighton Blvd to York St (Sta 2000+00 to Sta 2025+50)		
I.II.III.UTL.Ph2.1.2.1	Construct - I-70 WB Bridge Over Brighton Blvd.	Construct - I-70 WB Bridge Over Brighton Blvd. Street (Complete WB Half)	
I.II.III.UTL.Ph2.1.2.1.1	Substructure	Substructure	
I.II.III.UTL.Ph2.1.2.1.1.A1	West Abutment	West Abutment	
I.II.III.UTL.Ph2.1.2.1.1.2	Pier 2		
I.II.III.UTL.Ph2.1.2.1.1.A3	East Abutment		
I.II.III.UTL.Ph2.1.2.1.2	Superstructure		
I.II.III.UTL.Ph2.1.2.2	Station 2006+00 to Station 2016+00		
I.II.III.UTL.Ph2.1.2.4	Station 2016+00 to Station 2018+00		
I.II.III.UTL.Ph2.1.2.4.3	South Span Station 2018±00 to Station 2020±00		
I.II.III.UTL.Ph2.1.2.5.1	Station 2018+00 to Station 2020+00 North Span		
I.II.III.UTL.Ph2.1.2.5.3	North Span South Span		
I.II.III.UTL.Ph2.1.2.3	Station 2020+00 to Station 2022+50		
I.II.III.UTL.Ph2.1.2.3.2	South Span		
I.II.III.UTL.Ph2.1.2.6	Station 2022+50 to Station 2025+50		
I.II.III.UTL.Ph2.1.1	Segment 2 - E. of York St. to Fillmore St - (Sta 2	025+50 to Sta 2042+00)	
I.II.III.UTL.Ph2.1.1.2	York St. (Complete East Span		
I.II.III.UTL.Ph2.1.1.2.8	East Half		
_			
	Page 52 of 135	© Oracle Corporation	
	•		

31-May-17 01:34 WBS Code **WBS Name** 🖶 I.II.III.UTL.Ph2.1.1.2.8.1 Substructure I.II.III.UTL.Ph2.1.1.2.8.1.A1 Abutment 3 🖶 I.II.III.UTL.Ph2.1.1.2.8.1.P2 Pier 2 I.II.III.UTL.Ph2.1.1.2.8.1.A3 Abutment 1 🖶 I.II.III.UTL.Ph2.1.1.2.8.2 Superstructure - Spans 1 & 2 I.II.III.UTL.Ph2.1.1.1 Station 2026+00 to Station 2029+00 🖶 I.II.III.UTL.Ph2.1.1.13 Station 2041+50 to Station 2042+00 🖶 I.II.III.UTL.Ph2.1.1.13.SSPAN South Span I.II.III.UTL.Ph2.1.4 Segment 3 - Fillmore St. to Dahlia St. - (Sta 2042+00 to Sta 2085+00) LII.III.UTL.Ph2.1.4.13 Station 2042+00 to Station 2044+00 📥 I.II.III.UTL.Ph2.1.4.8 Station 2051+50 to Station 2052+50 🖶 I.II.III.UTL.Ph2.1.4.2 Station 2054+00 to Station 2059+00 I.II.III.UTL.Ph2.1.4.4 Station 2060+00 to Station 2064+50 🖶 I.II.III.UTL.Ph2.1.4.9 Station 2064+50 to Station 2066+00 🖶 I.II.III.UTL.Ph2.1.4.3 Monroe St. Bridge over I-70 (Finish 1/2 S. Span) LII.III.UTL.Ph2.1.4.3.1 Substructure 🖶 I.II.III.UTL.Ph2.1.4.3.1.A1 Abutment 3 I.II.III.UTL.Ph2.1.4.3.2 Superstructure I.II.III.UTL.Ph2.1.4.1 Cook St. Bridge over I-70 (Finish 1/2 S. Span) LII.III.UTL.Ph2.1.4.1.1 I.II.III.UTL.Ph2.1.4.1.1.A1 Abutment 3 LII.III.UTL.Ph2.1.4.1.2 Superstructure I.II.III.UTL.Ph2.1.4.5 Station 2066+00 to Station 2072+00 🖶 I.II.III.UTL.Ph2.1.4.6 Station 2072+00 to Station 2077+50 LII.III.UTL.Ph2.1.4.7 Station 2080+00 to Station 2088+00 I.II.III.UTL.Ph2.1.4.7.2 South Span I.II.III.UTL.Ph2.2 Stage 2 I.II.III.UTL.Ph2.2.1 Segment 3 - Fillmore St. to Dahlia St. - (Sta 2042+00 to Sta 2085+00) 🖶 I.II.III.UTL.Ph2.2.1.46s Begin EB I-70 Off-ramp to Colorado Blvd. I.II.III.UTL.Ph2.3 Stage 3 I.II.III.UTL.Ph2.3.2 Segment 1 - Brighton Blvd to York St. - (Sta 2000+00 to Sta 2025+50) 🖶 I.II.III.UTL.Ph2.3.2.2 Station 2006+00 to Station 2016+00 🖶 I.II.III.UTL.Ph2.3.2.1 Construct - I-70 EB On-ramp from Brighton Blvd. I.II.III.UTL.Ph2.3.2.1.1 Drainage Ponds I.II.III.UTL.Ph2.3.2.3 Construct - I-70 EB Bridge Over Brighton Blvd. (Complete) LII.III.UTL.Ph2.3.2.3.1 Substructure 🖶 I.II.III.UTL.Ph2.3.2.3.1.A1 West Abutment LII.III.UTL.Ph2.3.2.3.1.2 Pier 2 📘 I.II.III.UTL.Ph2.3.2.3.1.A3 East Abutment I.II.III.UTL.Ph2.3.2.3.2 Superstructure I.II.III.UTL.Ph2.3.2.46s1 46th Avenue South Reconstruction - Brighton St. to York St. I.II.III.UTL.Ph2.3.1 Segment 2 - E. of York St. to Fillmore St - (Sta 2025+50 to Sta 2042+00) York St. - 46th Avenue South to 45th 📥 I.II.III.UTL.Ph2.3.1.1 LII.III.UTL.Ph2.3.1.1.1 Drainage York St. to UPRR L.II.III.UTL.Ph2.3.1.1.1.1 1st 120' Cast-in-Place I.II.III.UTL.Ph2.3.1.46s1 46th Avenue South Reconstruction - York St. to Fillmore St. I.II.III.UTL.Ph2.3.1.46s1.1 Columbine St

I.II.III.UTL.Ph2.3.1.46s1.2 Clayton St. I.II.III.UTL.Ph2.3.4 Segment 3 - Fillmore St. to Dahlia St. - (Sta 2042+00 to Sta 2085+00) I.II.III.UTL.Ph2.3.4.2 Station 2072+00 to Station 2077+50 LII.III.UTL.Ph2.3.4.46s2 46th Avenue South Reconstruction - Fillmore St. to Steele St. LII.III.UTL.Ph2.3.4.46s2.1 Fillmore St. I.II.III.UTL.Ph2.3.4.46s2.4 Cook St. I.II.III.UTL.Ph2.3.4.46s2.3 Milwaukee St. I.II.III.UTL.Ph2.3.4.46s2.2 Jackson St.

		31-May-17 01:34	
WBS Code	WBS Name		
I.II.III.UTL.Ph2.3.4.1		Station 2077+50 to Station 2088+00	
I.II.III.UTL.Ph2.3.4.46s1		46th Avenue South Reconstruction - Steele St. to Monroe St.	
I.II.III.UTL.Ph2.3.4.46s3	Complete EB I-70 Off-ramp to Steele St.		
I.II.III.UTL.Ph2.3.4.46s4	Complete EB I-70 Off-ramp to Colorado Blvd.	to Colorado Plud	
I.II.III.UTL.Ph2.3.4.46s	46th Avenue South Reconstruction - Monroe St.		
I.II.III.UTL.A1 III.III.UTL.A1.7	Area 1 - Brighton Blvd to Dahlia St Sta 2000+00 Utility Agreement - Fiber	(1.01 miles)	
I.II.III.UTL.A1.7.11	Fiber		
I.II.III.UTL.A1.1	Utility Agreement - Cable		
I.II.III.UTL.A1.1.6	Cable		
I.II.III.UTL.A1.2	Utility Agreement - Sanitary Sewer		
I.II.III.UTL.A1.2.9	Sanitary Sewer Relocation DWWMD		
I.II.III.UTL.A1.8	Utility Agreement - Gas		
I.II.III.UTL.A1.8.4	Gas		
I.II.III.UTL.A1.10	Utility Agreement - Electric		
I.II.III.UTL.A1.10.5	Electric		
I.II.III.UTL.A1.3	Utility Agreement - Water		
I.II.III.UTL.A1.3.12	Water		
I.II.III.UTL.A3	Area 3 - Sand Creek Bridge to West of Havana	St (Sta 2196+00 to Sta 2270+89.00)	
I.II.III.UTL.A3.2	Utility Agreement - Electric		
I.II.III.UTL.A3.2.5	Electric Relocation Xcel Energy		
I.II.III.UTL.A2	Area 2 - Dahlia St to Sand Creek Bridge - Sta 20	Area 2 - Dahlia St to Sand Creek Bridge - Sta 2085+00 to 2192+37.89 (2.01 miles)	
	Utility Agreement - Fiber	Utility Agreement - Fiber	
	Fiber	Fiber	
I.II.III.UTL.A2.9	Utility Agreement - Sanitary Sewer	Utility Agreement - Sanitary Sewer	
- I.II.III.UTL.A2.9.2	Sanitary Sewer	Sanitary Sewer	
I.II.III.UTL.A2.8	Utility Agreement - Gas		
I.II.III.UTL.A2.8.3	Gas	Gas	
I.II.III.UTL.A2.10	Utility Agreement - Electric	Utility Agreement - Electric	
- I.II.III.UTL.A2.10.5	Electric		
I.II.III.UTL.A2.11	Utility Agreement - Water		
占 I.II.III.UTL.A2.11.4	Water		
I.II.III.UTL.A4	Area 4 - West of Havana St. to East of Havana St (Sta 2272+00 to Sta 2307+00)		
I.II.III.UTL.A4.KPM	Key Area Milestones		
I.II.III.UTL.A4.UTL	Utilities		
I.II.III.UTL.A4.UTL.ar01	Area 4 Sta 2272+00 to 2307+00		
I.II.III.UTL.A4.UTL.ar01.1		Telecom	
I.II.III.UTL.A4.UTL.ar01.2		Elect Power	
I.II.III.UTL.A4.UTL.ar01.4		Water Lines - U/G	
I.II.III.UTL.A4.UTL.ar01.5		OIL & GAS Lines - U/G	
I.II.III.UTL.A4.ROW	Right of Way - Area 4 Sta 2272+00 TO Sta 2307+00 (0.00 miles)		
I.II.III.UTL.A4.ROW.PREP	ROW Site Preparation		
I.II.III.UTL.A4.PRO	Procurement Area 4 Sta 2272+00 to Sta 2307+00		
I.II.III.UTL.A4.PRO.AR4	Area 4 - Sta 2272+00 to Sta 2307+00		
- I.II.III.UTL.A4.Ph1 - I.II.III.UTL.A4.Ph1.Stg1	Phase 1		
I.II.III.UTL.A4.Ph1.Stg1.WB	Stage 1 Westhound L70 Outside		
I.II.III.UTL.A4.Ph1.Stg1.EB	Westbound I-70 Outside Eastbound I-70 Outside		
I.II.III.UTL.A4.Ph1.Stg2	Eastbound I-70 Outside Stage 2		
I.II.III.UTL.A4.Ph1.Stg2.WB	Westbound I-70 Outside		
I.II.III.UTL.A4.Ph1.Stg2.EB	Eastbound I-70 Outside		
I.II.III.UTL.A4.Ph1.Stg3	Stage 3		
I.II.III.UTL.A4.Ph1.Stg3.WB	Westbound I-70 Outside		
I.II.III.UTL.A4.Ph1.Stg3.EB	Eastbound I-70 Outside		
I.II.III.UTL.A4.Ph2	Phase 2		
	Page 54 of 135	© Oracle Corporation	
	. ago o- or 100	S Static Superation	

31-May-17 01:34 WBS Code **WBS Name** I.II.III.UTL.A5.Ph2.Stg1.3.2 Superstructure I.II.III.UTL.A5.Ph2.Stg1.3.2.1 Span 1 L.II.III.UTL.A5.Ph2.Stg1.3.2.2 Span 2 🖶 I.II.III.UTL.A5.Ph2.Stg1.3.2.3 Deck Finishes 🖶 I.II.III.STR Structures LII.III.STR.A1 Area 1 - Brighton Blvd to Dahlia St.- Sta 2000+00 to 2085+00 (1.61 miles) I.II.III.STR.A1.Ph1 Phase 1 I.II.III.STR.A1.Ph1.1 Stage 1 LII.III.STR.A1.Ph1.1.1 Segment 1 - Brighton Blvd to York St. - (Sta 2000+00 to Sta 2025+50) 📇 I.II.III.STR.A1.Ph1.1.1.2 Construct NB Brighton Blvd. Detour I.II.III.STR.A1.Ph1.1.2 Segment 2 - E. of York St. to Fillmore St - (Sta 2025+50 to Sta 2042+00) 🖶 I.II.III.STR.A1.Ph1.1.2.2 46th Ave S. Utilities - York St. to Columbine St. Sanitary Sewer I.II.III.STR.A1.Ph1.1.2.5 46th Ave S. Utilities - Columbine St. to Clayton St. - Sanitary Sewer 🖶 I.II.III.STR.A1.Ph1.1.2.3 Utilities @ Clayton St. Bridge 🖶 I.II.III.STR.A1.Ph1.1.2.1 Clayton St. Bridge over I-70 (Double Shifted)-1 I.II.III.STR.A1.Ph1.1.2.1.1 Substructure I.II.III.STR.A1.Ph1.1.2.1.1.A3 Abutment 3 LII.III.STR.A1.Ph1.1.2.1.1.2 Pier 2 I.II.III.STR.A1.Ph1.1.2.1.1.A1 Abutment 1 LII.III.STR.A1.Ph1.1.2.1.2 Superstructure I.II.III.STR.A1.Ph1.1.3 Segment 3 - Fillmore St. to Dahlia St. - (Sta 2042+00 to Sta 2085+00) I.II.III.STR.A1.Ph1.1.3.555 Construct Steele St./Vasquez Blvd. Detour 🖶 I.II.III.STR.A1.Ph1.1.3.1 Construct WB I-70 Detour On-Ramp from Steele St./Vasquez Blvd. 🖶 I.II.III.STR.A1.Ph1.1.3.10 46th North - Jackson St. to Colorado Blvd. I.II.III.STR.A1.Ph1.1.3.9 46th North - Steele/ Vasquez to Jackson St. I.II.III.STR.A1.Ph1.2 🖶 I.II.III.STR.A1.Ph1.2.1 Segment 1 - Brighton Blvd to York St. - (Sta 2000+00 to Sta 2025+50) 📇 I.II.III.STR.A1.Ph1.2.1.BBLVD NB Brighton Blvd. Reconstruction I.II.III.STR.A1.Ph1.2.2 Segment 2 - E. of York St. to Fillmore St - (Sta 2025+50 to Sta 2042+00) I.II.III.STR.A1.Ph1.2.2.3 Construct York St. Detour 🖶 I.II.III.STR.A1.Ph1.2.2.1 46th Ave S. Utilities - York St. to Columbine St. I.II.III.STR.A1.Ph1.2.2.1.1 Storm Drain LII.III.STR.A1.Ph1.2.2.5 46th Ave S. Utilities - Columbine St. to Clayton St. LII.III.STR.A1.Ph1.2.2.5.1 Storm Drain LII.III.STR.A1.Ph1.2.2.2 Columbine St. Bridge over I-70 (Double Shifted) I.II.III.STR.A1.Ph1.2.2.2.1 Substructure I.II.III.STR.A1.Ph1.2.2.2.1.A1 Abutment 3 I.II.III.STR.A1.Ph1.2.2.2.1.2 Pier 2 I.II.III.STR.A1.Ph1.2.2.2.1.A3 Abutment 1 LII.III.STR.A1.Ph1.2.2.2.2 Superstructure Spans 1 & 2 🖶 I.II.III.STR.A1.Ph1.2.2.4 Utilities @ Columbine St. Bridge 🖶 I.II.III.STR.A1.Ph1.2.3 Segment 3 - Fillmore St. to Dahlia St. - (Sta 2042+00 to Sta 2085+00) LII.III.STR.A1.Ph1.2.3.5 Steele/Vasquez St. Bridge over I-70 LII.III.STR.A1.Ph1.2.3.5.1 Substructure I.II.III.STR.A1.Ph1.2.3.5.1.A1 Abutment 3 I.II.III.STR.A1.Ph1.2.3.5.1.P2 Pier 2 LII.III.STR.A1.Ph1.2.3.5.1.A3 Abutment 1 🖶 I.II.III.STR.A1.Ph1.2.3.5.2 Superstructure 🖶 I.II.III.STR.A1.Ph1.2.3.6 Cook St. over I-70 (All N. Span & 1/2 S. Span) I.II.III.STR.A1.Ph1.2.3.6.1 Substructure LII.III.STR.A1.Ph1.2.3.6.1.A1 Abutment 3

31-May-17 01:34
BS Code | WBS Name |

WBS Code LII.III.STR.A1.Ph1.2.3.7.1 Substructure I.II.III.STR.A1.Ph1.2.3.7.1.A3 Abutment 3 I.II.III.STR.A1.Ph1.2.3.7.1.2 Pier 2 I.II.III.STR.A1.Ph1.2.3.7.1.A1 Abutment 1 I.II.III.STR.A1.Ph1.2.3.7.2 Superstructure Spans 1 & 2 I.II.III.STR.A1.Ph1.2.3.8 Monroe Street over I-70 (All N. Span & 1/2 S. Span) I.II.III.STR.A1.Ph1.2.3.8.3 Substructure I.II.III.STR.A1.Ph1.2.3.8.3.A1 Abutment 3 I.II.III.STR.A1.Ph1.2.3.8.3.P2 LII.III.STR.A1.Ph1.2.3.8.3.A3 Abutment 1 LII.III.STR.A1.Ph1.2.3.8.4 Superstructure Spans 1 & 2 I.II.III.STR.A1.Ph1.ST3 Stage 3 I.II.III.STR.A1.Ph1.ST3.S1 Segment 1 - Brighton Blvd to York St. - (Sta 2000+00 to Sta 2025+50) I.II.III.STR.A1.Ph1.ST3.S1.BBLVD SB Brighton Blvd. Reconstruction I.II.III.STR.A1.Ph1.ST3.S2 Segment 2 - E. of York St. to Fillmore St - (Sta 2025+50 to Sta 2042+00) I.II.III.STR.A1.Ph1.ST3.S2.1 Station 2026+00 to Station 2029+00 I.II.III.STR.A1.Ph1.ST3.S2.5 York St. Bridge over I-70 (All of Span 2 and 1/2 of Span 1) - East Half LII.III.STR.A1.Ph1.ST3.S2.5.1 Substructure I.II.III.STR.A1.Ph1.ST3.S2.5.1 Abutment 3 I.II.III.STR.A1.Ph1.ST3.S2.5.1 Pier 2 I.II.III.STR.A1.Ph1.ST3.S2.5.1 Abutment 1 I.II.III.STR.A1.Ph1.ST3.S2.5.2 Superstructure - Spans 1 & 2 I.II.III.STR.A1.Ph1.ST3.S2.6 46th Avenue N. Overhang - York St. to Josephine St. I.II.III.STR.A1.Ph1.ST3.S2.6.W3 Straddle Bent W3 I.II.III.STR.A1.Ph1.ST3.S2.6.W2 Straddle Bent W2 I.II.III.STR.A1.Ph1.ST3.S2.6.W1 Straddle Bent W1 I.II.III.STR.A1.Ph1.ST3.S2.6.2 Superstructure Spans 1 & 2 I.II.III.STR.A1.Ph1.ST3.S2.7 Josephine St. Bridge over I-70 LII.III.STR.A1.Ph1.ST3.S2.7.1 Substructure I.II.III.STR.A1.Ph1.ST3.S2.7.1 Abutment 3 I.II.III.STR.A1.Ph1.ST3.S2.7.1.2 Pier 2 I.II.III.STR.A1.Ph1.ST3.S2.7.1 Abutment 1 I.II.III.STR.A1.Ph1.ST3.S2.7.2 Superstructure Spans 1 & 2 I.II.III.STR.A1.Ph1.ST3.S3 Segment 3 - Fillmore St. to Dahlia St. - (Sta 2042+00 to Sta 2085+00) I.II.III.STR.A1.Ph1.ST3.S3.8 46th Avenue N. Overhang - Fillmore St. to Milwaukee St. I.II.III.STR.A1.Ph1.ST3.S3.8.E6 Straddle Bent E6 I.II.III.STR.A1.Ph1.ST3.S3.8.E5 Straddle Bent E5 I.II.III.STR.A1.Ph1.ST3.S3.8.E4 Straddle Bent E4 I.II.III.STR.A1.Ph1.ST3.S3.8.2 Superstructure Spans 1 & 2 I.II.III.STR.A1.Ph1.ST3.S3.7 46th Avenue N. Overhang - Clayton St. to Fillmore St. I.II.III.STR.A1.Ph1.ST3.S3.7.E3 Straddle Bent E3 I.II.III.STR.A1.Ph1.ST3.S3.7.E2 Straddle Bent E2 I.II.III.STR.A1.Ph1.ST3.S3.7.E1 Straddle Bent E1 LII.III.STR.A1.Ph1.ST3.S3.7.2 Superstructure Spans 1 & 2 I.II.III.STR.A1.Ph1.ST3.S3.1 Fillmore St. Bridge over I-70 - Station 2044+50 to Station 2045+00 I.II.III.STR.A1.Ph1.ST3.S3.1.1 Substructure I.II.III.STR.A1.Ph1.ST3.S3.1.1 Abutment 3 LII.III.STR.A1.Ph1.ST3.S3.1.1.2 Pier 2 I.II.III.STR.A1.Ph1.ST3.S3.1.1 Abutment 1 Superstructure Spans 1 & 2 I.II.III.STR.A1.Ph1.ST3.S3.1.2 I.II.III.STR.A1.Ph1.4 📥 I.II.III.STR.A1.Ph1.4.3 Segment 3 - Fillmore St. to Dahlia St. - (Sta 2042+00 to Sta 2085+00) LII.III.STR.A1.Ph1.4.3.4 Colorado Blvd. Bridge - (West Half) LII.III.STR.A1.Ph1.4.3.4.1 Substructure I.II.III.STR.A1.Ph1.4.3.4.1.A3 Abutment 3

31-May-17 01:34 WBS Code **WBS Name** 🖶 I.II.III.STR.A1.Ph1.4.3.4.1.2 Pier 2 🖶 I.II.III.STR.A1.Ph1.4.3.4.1.A1 Abutment 1 I.II.III.STR.A1.Ph1.4.3.4.2 Superstructure - Spans 1 & 2 I.II.III.STR.A1.Ph1.4.3.46s1 WB I-70/Stapleton Drive North Exit Ramp to Colorado Blvd. I.II.III.STR.A1.Ph1.5 I.II.III.STR.A1.Ph1.5.2 Segment 1 - Brighton Blvd to York St. - (Sta 2000+00 to Sta 2025+50) 📇 I.II.III.STR.A1.Ph1.5.2.7 Construct - I-70 WB Bridge Over Brighton Blvd. Street (North 1/3rd) I.II.III.STR.A1.Ph1.5.2.7.1 Substructure I.II.III.STR.A1.Ph1.5.2.7.1.A1 West Abutment LII.III.STR.A1.Ph1.5.2.7.1.2 Pier 2 LII.III.STR.A1.Ph1.5.2.7.1.A3 East Abutment LII.III.STR.A1.Ph1.5.2.7.2 Superstructure I.II.III.STR.A1.Ph1.5.1 Segment 2 - E. of York St. to Fillmore St - (Sta 2025+50 to Sta 2042+00) 📇 I.II.III.STR.A1.Ph1.5.1.7 Construct York St. Bridge (West Half) - Station 2025+50 to Station 2026+00 I.II.III.STR.A1.Ph1.5.1.7.1 Substructure I.II.III.STR.A1.Ph1.5.1.7.1.A1 Abutment 3 LII.III.STR.A1.Ph1.5.1.7.1.P2 Pier 2 LII.III.STR.A1.Ph1.5.1.7.1.A3 Abutment 1 Superstructure - Spans 1 & 2 LII.III.STR.A1.Ph1.5.1.7.2 🖶 I.II.III.STR.A1.Ph1.5.1.3 46th Avenue North - York St. to Gaylord St. LII.III.STR.A1.Ph1.5.1.1 Station 2030+00 to Station 2032+00 I.II.III.STR.A1.Ph1.5.1.1.1 North Span LII.III.STR.A1.Ph1.5.1.1.2 South Span 🖶 I.II.III.STR.A1.Ph1.5.1.2 46th Avenue N. Overhang - Josephine St. to Columbine St. I.II.III.STR.A1.Ph1.5.1.2.W4 Straddle Bent W4 I.II.III.STR.A1.Ph1.5.1.2.W5 Straddle Bent W5 I.II.III.STR.A1.Ph1.5.1.2.W6 Straddle Bent W6 LII.III.STR.A1.Ph1.5.1.2.2 Superstructure Spans 1 & 2 🖶 I.II.III.STR.A1.Ph1.5.1.8 Station 2036+26 to Station 2040+66 (Cover Section) - 11b I.II.III.STR.A1.Ph1.5.1.8.1 North Span I.II.III.STR.A1.Ph1.5.1.8.2 South Span LII.III.STR.A1.Ph1.5.1.8.4 Cover/Deck 📇 I.II.III.STR.A1.Ph1.5.1.4 Station 2033+00 to Station 2036+26 (Cover Section) - 11a I.II.III.STR.A1.Ph1.5.1.4.6 North Span LII.III.STR.A1.Ph1.5.1.4.6.3 North Span LII.III.STR.A1.Ph1.5.1.4.7 South Span LII.III.STR.A1.Ph1.5.1.4.7.1 South Span LII.III.STR.A1.Ph1.5.1.4.4 Cover/Deck 🖶 I.II.III.STR.A1.Ph1.5.1.10 46th North - Over Cover - Station 2033+00 to Station 2040+50 I.II.III.STR.A1.Ph1.5.1.13 Station 2041+50 to Station 2042+00 I.II.III.STR.A1.Ph1.5.1.13.NSPAN North Span LII.III.STR.A1.Ph1.5.1.5 Plenum & Ventilation Plant Room LII.III.STR.A1.Ph1.5.1.5.1 1st 120' Cast-in-Place LII.III.STR.A1.Ph1.5.1.5.2 2nd 100' Cast-in-Place LII.III.STR.A1.Ph1.5.1.5.3 3rd 100' Cast-in-Place LII.III.STR.A1.Ph1.5.1.5.4 4th 100' Cast-in-Place LII.III.STR.A1.Ph1.5.1.5.5 5th 100' Cast-in-Place 🖶 I.II.III.STR.A1.Ph1.5.1.5.7 6th 100' Cast-in-Place 🖶 I.II.III.STR.A1.Ph1.5.1.5.6 7th 100' Cast-in-Place LII.III.STR.A1.Ph1.5.1.5.8 8th 100' Cast-in-Place LII.III.STR.A1.Ph1.5.1.5.9 9th 100' Cast-in-Place LII.III.STR.A1.Ph1.5.1.5.10 Last 100' Cast-in-Place 🖶 I.II.III.STR.A1.Ph1.5.1.5.11 Plant / Ventilation Room

WB I-70 On-Ramp from Steele St/Vasquez Blvd.

Segment 3 - Fillmore St. to Dahlia St. - (Sta 2042+00 to Sta 2085+00)

LII.III.STR.A1.Ph1.5.3

I.II.III.STR.A1.Ph1.5.3.15

		31-May-17 01:34
WBS Code	WBS Name	
LILIII CTD AA DIO A A A A	Chatian 2040 LOO to Chatian 2044 LOO	
I.II.III.STR.A1.Ph2.1.4.13	Station 2042+00 to Station 2044+00	
I.II.III.STR.A1.Ph2.1.4.8 I.II.III.STR.A1.Ph2.1.4.2	Station 2051+50 to Station 2052+50 Station 2054+00 to Station 2059+00	
I.II.III.STR.A1.Ph2.1.4.4	Station 2060+00 to Station 2064+50	
I.II.III.STR.A1.Ph2.1.4.9	Station 2064+50 to Station 2066+00	
I.II.III.STR.A1.Ph2.1.4.5	Station 2066+00 to Station 2072+00	
I.II.III.STR.A1.Ph2.1.4.6	Station 2072+00 to Station 2077+50	
I.II.III.STR.A1.Ph2.1.4.7	Station 2080+00 to Station 2088+00	
I.II.III.STR.A1.Ph2.1.4.7.2	South Span	
I.II.III.STR.A1.Ph2.2	Stage 2	
I.II.III.STR.A1.Ph2.2.1	Segment 3 - Fillmore St. to Dahlia St (Sta 2042	2+00 to Sta 2085+00)
I.II.III.STR.A1.Ph2.2.1.46s	Begin EB I-70 Off-ramp to Colorado Blvd.	
I.II.III.STR.A1.Ph2.3	Stage 3	
I.II.III.STR.A1.Ph2.3.2	Segment 1 - Brighton Blvd to York St (Sta 2000	0+00 to Sta 2025+50)
I.II.III.STR.A1.Ph2.3.2.2	Station 2006+00 to Station 2016+00	
I.II.III.STR.A1.Ph2.3.2.1	Construct - I-70 EB On-ramp from Brighton Blvd	l.
I.II.III.STR.A1.Ph2.3.2.1.1	Drainage Ponds	-
I.II.III.STR.A1.Ph2.3.2.4	Construct - I-70 EB Bridge Over Brighton Blvd. (Complete)
I.II.III.STR.A1.Ph2.3.2.4.1	Substructure	
I.II.III.STR.A1.Ph2.3.2.4.1.J		
I.II.III.STR.A1.Ph2.3.2.4.1.		
I.II.III.STR.A1.Ph2.3.2.4.1. III.III.STR.A1.Ph2.3.2.4.2	A3 East Abutment Superstructure	
I.II.III.STR.A1.Ph2.3.2.46s1	46th Avenue South Reconstruction - Brighton St.	to York St
I.II.III.STR.A1.Ph2.3.1	Segment 2 - E. of York St. to Fillmore St - (Sta 20	
I.II.III.STR.A1.Ph2.3.1.1	York St 46th Avenue South to 45th	325 33 13 312 23 12 337
I.II.III.STR.A1.Ph2.3.1.1.1	Drainage York St. to UPRR	
I.II.III.STR.A1.Ph2.3.1.1.1.		
I.II.III.STR.A1.Ph2.3.1.46s1	46th Avenue South Reconstruction - York St. to I	Fillmore St.
I.II.III.STR.A1.Ph2.3.1.46s1.1	Columbine St.	
I.II.III.STR.A1.Ph2.3.1.46s1.2	Clayton St.	
I.II.III.STR.A1.Ph2.3.4	Segment 3 - Fillmore St. to Dahlia St (Sta 2042	2+00 to Sta 2085+00)
I.II.III.STR.A1.Ph2.3.4.2	Station 2072+00 to Station 2077+50	
I.II.III.STR.A1.Ph2.3.4.46s2	46th Avenue South Reconstruction - Fillmore St.	to Steele St.
I.II.III.STR.A1.Ph2.3.4.46s2.1	Fillmore St.	
I.II.III.STR.A1.Ph2.3.4.46s2.4		
I.II.III.STR.A1.Ph2.3.4.46s2.3		
I.II.III.STR.A1.Ph2.3.4.46s2.2		
I.II.III.STR.A1.Ph2.3.4.4	Station 2077+50 to Station 2088+00	- Manage Ct
I.II.III.STR.A1.Ph2.3.4.46s1	46th Avenue South Reconstruction - Steele St. to	o Monroe St.
I.II.III.STR.A1.Ph2.3.4.46s3	Complete EB I-70 Off-ramp to Steele St. Complete EB I-70 Off-ramp to Colorado Blvd.	
I.II.III.STR.A1.Ph2.3.4.46s	46th Avenue South Reconstruction - Monroe St.	to Colorado Blvd
I.II.III.STR.A2	Area 2 - Dahlia St to Sand Creek Bridge - Sta 20	
I.II.III.STR.A2.Ph1	Phase 1	(=
I.II.III.STR.A2.Ph1.Stg1	Stage 1	
I.II.III.STR.A2.Ph1.Stg1.N	Temp MOT work on N. Stapleton Road	
I.II.III.STR.A2.Ph1.Stg1.S	Temp MOT work on S. Stapleton Road	
I.II.III.STR.A2.Ph1.Stg1.MED	Temp MOT work in I-70 Center Median	
I.II.III.STR.A2.Ph1.Stg2	Stage 2	
I.II.III.STR.A2.Ph1.Stg2.1	Stapleton Drive North	
I.II.III.STR.A2.Ph1.Stg2.1.N1	N. Stapleton Road (Sta 2085+00 to Sta 2104+00))
I.II.III.STR.A2.Ph1.Stg2.1.N	N. Stapleton Road (Sta 2104+00 to Sta 2131+00)	
I.II.III.STR.A2.Ph1.Stg2.1.N2	N. Stapleton Road (Sta 2131+00 to Sta 2157+50)	
I.II.III.STR.A2.Ph1.Stg2.1.N3	N. Stapleton Road (Sta 2157+50 to Sta 2184+00))
		_
	Page 60 of 135	© Oracle Corporation

31-May-17 01:34 WBS Code **WBS Name** 📇 I.II.III.STR.A2.Ph1.Stg2.2 Stapleton Drive South I.II.III.STR.A2.Ph1.Stg2.2.S1 S. Stapleton Road (Sta 2085+00 to Sta 2104+00) I.II.III.STR.A2.Ph1.Stg2.2.S S. Stapleton Road (Sta 2104+00 to Sta 2131+00) I.II.III.STR.A2.Ph1.Stg2.2.S2 S. Stapleton Road (Sta 2131+00 to Sta 2157+50) I.II.III.STR.A2.Ph1.Stg2.2.S3 S. Stapleton Road (Sta 2157+50 to Sta 2184+00) I.II.III.STR.A2.Ph1.Stg2.DAH Dahlia St. Reconstruction I.II.III.STR.A2.Ph1.Stg2.HLY Holly St. Reconstruction I.II.III.STR.A2.Ph1.Stg2.MNC Monaco St. Reconstruction I.II.III.STR.A2.Ph1.Stg2.QBC Quebec St. Reconstruction I.II.III.STR.A2.Ph1.Stg3 I.II.III.STR.A2.Ph1.Stg3.DAH1 Construct - I-70 EB Bridge Over Dahlia Street (South Half)-1 I.II.III.STR.A2.Ph1.Stg3.DAH1.4 Substructure I.II.III.STR.A2.Ph1.Stg3.DAH1.4.1 West Abutment I.II.III.STR.A2.Ph1.Stg3.DAH1.4.3 East Abutment I.II.III.STR.A2.Ph1.Stg3.DAH1.5 Superstructure I.II.III.STR.A2.Ph1.Stg3.HLY1 Construct - I-70 WB Bridge Over Holly Street (North Half)-1 I.II.III.STR.A2.Ph1.Stg3.HLY1.4 Substructure 🛂 I.II.III.STR.A2.Ph1.Stg3.HLY1.4.1 West Abutment I.II.III.STR.A2.Ph1.Stg3.HLY1.4.3 East Abutment I.II.III.STR.A2.Ph1.Stg3.HLY1.2 Superstructure I.II.III.STR.A2.Ph1.Stg3.WB Westbound I-70 Outside Widening (2105+00 to 2170+00) I.II.III.STR.A2.Ph1.Stg3.MNC1 Construct - I-70 EB & WB Bridges Over Monaco Street (Outside)-1 I.II.III.STR.A2.Ph1.Stg3.MNC1.4 Substructure I.II.III.STR.A2.Ph1.Stg3.MNC1.4.1 West Abutment I.II.III.STR.A2.Ph1.Stg3.MNC1.4.3 East Abutment I.II.III.STR.A2.Ph1.Stg3.MNC1.2 Superstructure I.II.III.STR.A2.Ph1.Stg3.RIRR1 Construct - WB I-70 / Stapleton Drive N. over RIRR-1 I.II.III.STR.A2.Ph1.Stg3.RIRR1.4 🖶 I.II.III.STR.A2.Ph1.Stg3.RIRR1.4.1 West Abutment I.II.III.STR.A2.Ph1.Stg3.RIRR1.4.3 East Abutment I.II.III.STR.A2.Ph1.Stg3.RIRR1.2 Superstructure I.II.III.STR.A2.Ph1.Stg3.EB Eastbound I-70 Outside Widening (2085+00 to 2168+00) I.II.III.STR.A2.Ph1.Stg3.EB.1 Sta 2090+00 to 2110+00 East Bound 🖶 I.II.III.STR.A2.Ph1.Stg3.17 WB I-70 Off-Ramp to Quebec St. 🖶 I.II.III.STR.A2.1 I.II.III.STR.A2.1.Stg4 Stage 1 I.II.III.STR.A2.1.Stg4.DAH1 Construct - I-70 WB Bridge Over Dahlia Street (Complete North Portion) I.II.III.STR.A2.1.Stg4.DAH1.4 Substructure LII.III.STR.A2.1.Stg4.DAH1.4.1 West Abutment I.II.III.STR.A2.1.Stg4.DAH1.4.3 East Abutment I.II.III.STR.A2.1.Stg4.DAH1.2 Superstructure 📇 I.II.III.STR.A2.1.Stg4.HLY1 Construct - I-70 EB Bridge Over Holly Street (South Half) I.II.III.STR.A2.1.Stg4.HLY1.4 Substructure I.II.III.STR.A2.1.Stg4.HLY1.4.1 West Abutment I.II.III.STR.A2.1.Stg4.HLY1.4.3 East Abutment I.II.III.STR.A2.1.Stg4.HLY1.2 Superstructure I.II.III.STR.A2.1.Stg4.EB Eastbound I-70 (2117+00 to 2136) I.II.III.STR.A2.1.Stg4.EB.5 Sta 2166+00 to 2196+00 East Bound I.II.III.STR.A2.1.Stg4.MNC1 Construct - I-70 EB & WB Bridge Over Monaco Street (Inside) I.II.III.STR.A2.1.Stg4.MNC1.MNC Construct - I-70 EB Bridge Over Monaco Street I.II.III.STR.A2.1.Stg4.MNC1.4 Substructure 🖶 I.II.III.STR.A2.1.Stg4.MNC1.4.1 West Abutment

I.II.III.STR.A2.1.Stg4.MNC1.4.3 East Abutment I.II.III.STR.A2.1.Stg4.MNC1.2 Superstructure

I.II.III.STR.A2.1.Stg4.CON21 Construct - EB I-70 Off-Ramp to Quebec St over RIRR WBS Code | WBS Name | 31-May-17 01:34

I.II.III.STR.A2.1.Stg4.CON21.4 Substructure I.II.III.STR.A2.1.Stg4.CON21.4.1 West Abutment I.II.III.STR.A2.1.Stg4.CON21.4.3 East Abutment I.II.III.STR.A2.1.Stg4.CON21.5 Superstructure I.II.III.STR.A2.1.Stg4.QBC2 Construct - I-70 WB Bridge Over Quebec Street (Outside) I.II.III.STR.A2.1.Stg4.QBC2.4 Substructure I.II.III.STR.A2.1.Stg4.QBC2.4.1 West Abutment I.II.III.STR.A2.1.Stg4.QBC2.4.2 Pier 2 I.II.III.STR.A2.1.Stg4.QBC2.4.3 East Abutment I.II.III.STR.A2.1.Stg4.QBC2.5 Superstructure I.II.III.STR.A2.1.Stg4.QBC11 Construct - I-70 EB Bridge Over Quebec Street (Outside) I.II.III.STR.A2.1.Stg4.QBC11.4 Substructure I.II.III.STR.A2.1.Stg4.QBC11.4.1 West Abutment I.II.III.STR.A2.1.Stg4.QBC11.4.2 I.II.III.STR.A2.1.Stg4.QBC11.4.3 East Abutment I.II.III.STR.A2.1.Stg4.QBC11.5 Superstructure I.II.III.STR.A2.1.Stg4.WB Westbound I-70 (2085+00 to 2114+00) 🖶 I.II.III.STR.A2.2 Phase 3 Stage 1 I.II.III.STR.A2.2.1 1.II.III.STR.A2.2.1.WB1 Westbound I.II.III.STR.A2.2.1.WB1.DAH Construct - I-70 EB Center Bridge Over Dahlia Street LII.III.STR.A2.2.1.WB1.DAH.4 Substructure I.II.III.STR.A2.2.1.WB1.DAH.4.1 West Abutment I.II.III.STR.A2.2.1.WB1.DAH.4.3 East Abutment I.II.III.STR.A2.2.1.WB1.DAH.2 Superstructure I.II.III.STR.A2.2.1.WB1.HLY Construct - I-70 WB Center Bridge Over Holly Street I.II.III.STR.A2.2.1.WB1.HLY.4 Substructure I.II.III.STR.A2.2.1.WB1.HLY.4.1 West Abutment 🛂 I.II.III.STR.A2.2.1.WB1.HLY.4.3 East Abutment I.II.III.STR.A2.2.1.WB1.HLY.2 Superstructure I.II.III.STR.A2.2.1.WB1.QBC Construct - I-70 EB & WB Bridge Over Quebec Street (Center Section) I.II.III.STR.A2.2.1.WB1.QBC.4 Substructure I.II.III.STR.A2.2.1.WB1.QBC.4 West Abutment I.II.III.STR.A2.2.1.WB1.QBC.4 Pier 2 I.II.III.STR.A2.2.1.WB1.QBC.4 East Abutment I.II.III.STR.A2.2.1.WB1.QBC.2 Superstructure I.II.III.STR.A2.2.1.WB1.MNC1 Construct - I-70 EB & WB Bridge Over RIRR (Center Section) I.II.III.STR.A2.2.1.WB1.MNC1.4 Substructure I.II.III.STR.A2.2.1.WB1.MNC1 West Abutment I.II.III.STR.A2.2.1.WB1.MNC1 East Abutment I.II.III.STR.A2.2.1.WB1.MNC1.2 Superstructure I.II.III.STR.A2.2.1.2 Construct Quebec St. (Outside lanes) 🖶 I.II.III.STR.A2.2.1.EB Eastbound I-70 🖶 I.II.III.STR.A2.2.1.EB1 Eastbound I.II.III.STR.A2.2.1.WB Westbound I-70 🖶 I.II.III.STR.A2.2.1.DAH Construct - I-70 EB Center Bridge Over Dahlia Street I.II.III.STR.A2.2.1.DAH.4 Substructure 🖶 I.II.III.STR.A2.2.1.DAH.4.1 West Abutment 🖶 I.II.III.STR.A2.2.1.DAH.4.3 East Abutment 📇 I.II.III.STR.A2.2.1.DAH.2 Superstructure 📇 I.II.III.STR.A2.2.1.HLY Construct - I-70 WB Center Bridge Over Holly Street I.II.III.STR.A2.2.1.HLY.4 Substructure West Abutment 1.II.III.STR.A2.2.1.HLY.4.1 1.II.III.STR.A2.2.1.HLY.4.3 East Abutment I.II.III.STR.A2.2.1.HLY.2 Superstructure

		31-May-17 01:34
WBS Code	WBS Name	
LIJIII CTD AA Db2 Ctc4	Stone 1	
I.II.III.STR.A4.Ph2.Stg1	Stage 1 Westbound I-70 Inside	
🛂 I.II.III.STR.A4.Ph2.Stg1.WB 🛂 I.II.III.STR.A4.Ph2.Stg1.EB	Eastbound I-70 Inside	
I.II.III.STR.A5	Area 5 - East of Peoria St. to Chambers Road - (\$	Sta 2307+00 to Sta 2448+43 00)
I.II.III.STR.A5.Ph1	Phase 1	Sta 2007 - 00 to Gta 2440 - 40.007
I.II.III.STR.A5.Ph1.Stg1	Stage 1	
I.II.III.STR.A5.Ph1.Stg1.WB	Westbound I-70 Outside	
I.II.III.STR.A5.Ph1.Stg1.EB	Eastbound I-70 Outside	
I.II.III.STR.A5.Ph1.Stg2	Stage 2	
I.II.III.STR.A5.Ph1.Stg2.WB	Westbound I-70 Outside	
I.II.III.STR.A5.Ph1.Stg2.EB	Eastbound I-70 Outside	
I.II.III.STR.A5.Ph1.Stg2.RW	Retaining Walls	
I.II.III.STR.A5.Ph1.BR11	I-70 WB Bridge Widening over Peoria Street-1	
I.II.III.STR.A5.Ph1.BR11.1	Substructure	
I.II.III.STR.A5.Ph1.BR11.1.2	Pier 2	
I.II.III.STR.A5.Ph1.BR11.1.3	Abutment 3	
I.II.III.STR.A5.Ph1.BR11.1.1	Abutment 1	
I.II.III.STR.A5.Ph1.BR11.2	Superstructure	
I.II.III.STR.A5.Ph1.BR11.2.1	Span 1	
📘 I.II.III.STR.A5.Ph1.BR11.2.2	Span 2	
I.II.III.STR.A5.Ph1.BR11.2.3	Deck Finishes	
I.II.III.STR.A5.Ph1.BR21	I-70 EB Bridge Widening over Peoria Street-1	
I.II.III.STR.A5.Ph1.BR21.1	Substructure	
I.II.III.STR.A5.Ph1.BR21.1.3	Abutment 3	
I.II.III.STR.A5.Ph1.BR21.1.1	Abutment 1	
I.II.III.STR.A5.Ph1.BR21.1.2	Pier 2	
I.II.III.STR.A5.Ph1.BR21.2	Superstructure	
l.II.III.STR.A5.Ph1.BR21.2.1	Span 1	
l.II.III.STR.A5.Ph1.BR21.2.2	Span 2	
I.II.III.STR.A5.Ph1.BR21.2.3	Deck Finishes	
I.II.III.STR.A5.Ph1.Stg3	Stage 3	
I.II.III.STR.A5.Ph1.Stg3.WB	Westbound I-70 Outside	
I.II.III.STR.A5.Ph1.Stg3.EB	Eastbound I-70 Outside	
I.II.III.STR.A5.Ph1.Stg3.SB	I-225 Southbound Widening	
I.II.III.STR.A5.Ph2	Phase 2	
I.II.III.STR.A5.Ph2.Stg1	Stage 1	
I.II.III.STR.A5.Ph2.Stg1.WB	Westbound I-70 Inside	
I.II.III.STR.A5.Ph2.Stg1.EB	Eastbound I-70 Inside	
I.II.III.STR.A5.Ph2.Stg1.PS	Peoria Street Widening	
I.II.III.STR.A5.Ph2.Stg1.3	I-70 Center Lane Bridge over Peoria Street	
I.II.III.STR.A5.Ph2.Stg1.3.1	Substructure	
I.II.III.STR.A5.Ph2.Stg1.3.1.		
I.II.III.STR.A5.Ph2.Stg1.3.1.		
I.II.III.STR.A5.Ph2.Stg1.3.1.		
I.II.III.STR.A5.Ph2.Stg1.3.2 I.II.III.STR.A5.Ph2.Stg1.3.2.	Superstructure	
_	•	
LILIII.RR	Railroads	
I.II.III.RR.A1	Area 1 - Brighton Blvd to Dahlia St Sta 2000+00	to 2085+00 (1.61 miles)
I.II.III.RR.A1.UPRR	Union Pacific Railroad Replacement (UPRR) - MF	
I.II.III.RR.A1.UPRR.1	UPRR Phase 1	
I.II.III.RR.A1.UPRR.1.1	Phase 1a	
I.II.III.RR.A1.UPRR.1.1.3	Mainline Track 1	
I.II.III.RR.A1.UPRR.1.1.2	Siding 427	
-		
	Page 64 of 135	© Oracle Corporation

WBS Code WBS Name

| I.II.III.RR.A1.Ph1.2.3.3.1.A3 | Abutment 1

I.II.III.RR.A1.Ph1.2.3.3.2 Superstructure
I.II.III.RR.A1.Ph1.2.3.2 Cook St. over I-70 (All N. Span & 1/2 S. Span)
I.II.III.RR.A1.Ph1.2.3.2.1 Substructure

| I.II.III.RR.A1.Ph1.2.3.2.1.A1 | Abutment 3 | I.II.III.RR.A1.Ph1.2.3.2.1.2 | Pier 2 | I.II.III.RR.A1.Ph1.2.3.2.1.A3 | Abutment 1 | Superstructure | I.II.III.RR.A1.Ph1.2.3.2.2 | BNSF Railroad over I-70 | BNSF Railroad over I-7

I.II.III.RR.A1.Ph1.2.3.10.1 Substructure
I.II.III.RR.A1.Ph1.2.3.10.1.A3 Abutment 3
I.II.III.RR.A1.Ph1.2.3.10.1.2 Pier 2
I.II.III.RR.A1.Ph1.2.3.10.1.A1 Abutment 1

I.II.III.RR.A1.Ph1.2.3.10.2 Superstructure Spans 1 & 2

I.II.III.RR.A1.Ph1.2.3.1 Monroe Street over I-70 (All N. Span & 1/2 S. Span)

I.II.III.RR.A1.Ph1.2.3.1.3

I.II.III.RR.A1.Ph1.2.3.1.3.A1

Abutment 3

I.II.III.RR.A1.Ph1.2.3.1.3.P2

I.II.III.RR.A1.Ph1.2.3.1.3.A3

Abutment 1

I.II.III.RR.A1.Ph1.2.3.1.4 Superstructure Spans 1 & 2 LII.IIII.RR.A1.Ph1.ST3 Stage 3

LII.III.RR.A1.Ph1.ST3.S1 Segment 1 - Brighton Blvd to York St. - (Sta 2000+00 to Sta 2025+50)

I.II.III.RR.A1.Ph1.ST3.S1.BBLVD SB Brighton Blvd. Reconstruction

I.II.III.RR.A1.Ph1.ST3.S2 Segment 2 - E. of York St. to Fillmore St - (Sta 2025+50 to Sta 2042+00)

I.II.III.RR.A1.Ph1.ST3.S2.4 Segment 2 - E. of York St. to Fillmore St - (Sta 2025+50 to Sta 2042+00)

 I.II.III.RR.A1.Ph1.ST3.S2.4.1
 Station 2025+50 to Station 2027+50

 Station 2026+00 to Station 2029+00

I.II.III.RR.A1.Ph1.ST3.S2.2 York St. Bridge over I-70 (All of Span 2 and 1/2 of Span 1) - East Half

I.II.III.RR.A1.Ph1.ST3.S2.2.1.

Substructure
I.II.III.RR.A1.Ph1.ST3.S2.2.1.

LII.III.RR.A1.Ph1.ST3.S2.2.1.

Pier 2
I.II.III.RR.A1.Ph1.ST3.S2.2.1.
Abutment 1

I.II.III.RR.A1.Ph1.ST3.S2.2.2 Superstructure - Spans 1 & 2

46th Avenue N. Overhang - York St. to Josephine St.

I.II.III.RR.A1.Ph1.ST3.S2.9.W3Straddle Bent W3I.II.III.RR.A1.Ph1.ST3.S2.9.W2Straddle Bent W2I.II.III.RR.A1.Ph1.ST3.S2.9.W1Straddle Bent W1

I.II.III.RR.A1.Ph1.ST3.S2.9.2 Superstructure Spans 1 & 2

I.II.III.RR.A1.Ph1.ST3.S2.3 Josephine St.

I.II.III.RR.A1.Ph1.ST3.S2.10 Josephine St. Bridge over I-70

I.II.III.RR.A1.Ph1.ST3.S2.10.1 Substructure
I.II.III.RR.A1.Ph1.ST3.S2.10.1 Abutment 3
I.II.III.RR.A1.Ph1.ST3.S2.10.1.2 Pier 2
I.II.III.RR.A1.Ph1.ST3.S2.10.1 Abutment 1

I.II.III.RR.A1.Ph1.ST3.S2.10.2 Superstructure Spans 1 & 2

LII.III.RR.A1.Ph1.ST3.S3 Segment 3 - Fillmore St. to Dahlia St. - (Sta 2042+00 to Sta 2085+00)

I.II.III.RR.A1.Ph1.ST3.S3.9
 I.II.III.RR.A1.Ph1.ST3.S3.9.E3
 Straddle Bent E3

I.II.III.RR.A1.Ph1.ST3.S3.9.E2 Straddle Bent E2
I.II.III.RR.A1.Ph1.ST3.S3.9.E1 Straddle Bent E1
I.II.III.RR.A1.Ph1.ST3.S3.9.2 Superstructure S

I.II.III.RR.A1.Ph1.ST3.S3.9.2
 I.II.III.RR.A1.Ph1.ST3.S3.1
 Superstructure Spans 1 & 2
 46th Avenue N. Overhang - Fillmore St. to Milwaukee St.

I.II.III.RR.A1.Ph1.ST3.S3.1.E6 Straddle Bent E6
I.II.III.RR.A1.Ph1.ST3.S3.1.E5 Straddle Bent E5
I.II.III.RR.A1.Ph1.ST3.S3.1.E4 Straddle Bent E4

31-May-17 01:34 WBS Code **WBS Name** 🖶 I.II.III.RR.A1.Ph2.1.2.1.1.2 Pier 2 I.II.III.RR.A1.Ph2.1.2.1.1.A3 East Abutment LII.III.RR.A1.Ph2.1.2.1.2 Superstructure 🖶 I.II.III.RR.A1.Ph2.1.2.2 Station 2006+00 to Station 2016+00 I.II.III.RR.A1.Ph2.1.2.4 Station 2016+00 to Station 2018+00 LII.III.RR.A1.Ph2.1.2.4.3 South Span I.II.III.RR.A1.Ph2.1.2.5 Station 2018+00 to Station 2020+00 LII.III.RR.A1.Ph2.1.2.5.1 North Span LII.III.RR.A1.Ph2.1.2.5.3 South Span Station 2020+00 to Station 2022+50 I.II.III.RR.A1.Ph2.1.2.3 LII.III.RR.A1.Ph2.1.2.3.2 South Span I.II.III.RR.A1.Ph2.1.2.6 Station 2022+50 to Station 2025+50 🖶 I.II.III.RR.A1.Ph2.1.1 Segment 2 - E. of York St. to Fillmore St - (Sta 2025+50 to Sta 2042+00) I.II.III.RR.A1.Ph2.1.1.2 York St. (Complete East Span 🖶 I.II.III.RR.A1.Ph2.1.1.2.8 East Half I.II.III.RR.A1.Ph2.1.1.2.8.1 Substructure I.II.III.RR.A1.Ph2.1.1.2.8.1. Abutment 3 I.II.III.RR.A1.Ph2.1.1.2.8.1. Pier 2 I.II.III.RR.A1.Ph2.1.1.2.8.1. Abutment 1 LII.III.RR.A1.Ph2.1.1.2.8.2 Superstructure - Spans 1 & 2 LII.III.RR.A1.Ph2.1.1.1 Station 2026+00 to Station 2029+00 🖶 I.II.III.RR.A1.Ph2.1.1.13 Station 2041+50 to Station 2042+00 I.II.III.RR.A1.Ph2.1.1.13.SSPAN Segment 3 - Fillmore St. to Dahlia St. - (Sta 2042+00 to Sta 2085+00) 🖶 I.II.III.RR.A1.Ph2.1.4 LII.III.RR.A1.Ph2.1.4.13 Station 2042+00 to Station 2044+00 I.II.III.RR.A1.Ph2.1.4.8 Station 2051+50 to Station 2052+50 📥 I.II.III.RR.A1.Ph2.1.4.2 Station 2054+00 to Station 2059+00 LII.III.RR.A1.Ph2.1.4.4 Station 2060+00 to Station 2064+50 🖶 I.II.III.RR.A1.Ph2.1.4.9 Station 2064+50 to Station 2066+00 I.II.III.RR.A1.Ph2.1.4.3 Monroe St. Bridge over I-70 (Finish 1/2 S. Span) I.II.III.RR.A1.Ph2.1.4.3.1 Substructure LII.III.RR.A1.Ph2.1.4.3.1.A1 Abutment 3 🖶 I.II.III.RR.A1.Ph2.1.4.3.2 Superstructure Cook St. Bridge over I-70 (Finish 1/2 S. Span) I.II.III.RR.A1.Ph2.1.4.1 LII.III.RR.A1.Ph2.1.4.1.1 Substructure LII.III.RR.A1.Ph2.1.4.1.1.A1 Abutment 3 LII.III.RR.A1.Ph2.1.4.1.2 Superstructure I.II.III.RR.A1.Ph2.1.4.5 Station 2066+00 to Station 2072+00 🖶 I.II.III.RR.A1.Ph2.1.4.6 Station 2072+00 to Station 2077+50 🖶 I.II.III.RR.A1.Ph2.1.4.7 Station 2080+00 to Station 2088+00 🖶 I.II.III.RR.A1.Ph2.1.4.7.2 South Span I.II.III.RR.A1.Ph2.2 📥 I.II.III.RR.A1.Ph2.2.1 Segment 3 - Fillmore St. to Dahlia St. - (Sta 2042+00 to Sta 2085+00) I.II.III.RR.A1.Ph2.2.1.46s Begin EB I-70 Off-ramp to Colorado Blvd. I.II.III.RR.A1.Ph2.3 Stage 3 🖶 I.II.III.RR.A1.Ph2.3.2 Segment 1 - Brighton Blvd to York St. - (Sta 2000+00 to Sta 2025+50) 🖶 I.II.III.RR.A1.Ph2.3.2.2 Station 2006+00 to Station 2016+00 🖶 I.II.III.RR.A1.Ph2.3.2.1 Construct - I-70 EB On-ramp from Brighton Blvd. 🖶 I.II.III.RR.A1.Ph2.3.2.1.1 Drainage Ponds LII.III.RR.A1.Ph2.3.2.3 Construct - I-70 EB Bridge Over Brighton Blvd. (Complete) LII.III.RR.A1.Ph2.3.2.3.1 Substructure 🖶 I.II.III.RR.A1.Ph2.3.2.3.1.A1 West Abutment

Pier 2

East Abutment

Superstructure

LII.III.RR.A1.Ph2.3.2.3.1.2

I.II.III.RR.A1.Ph2.3.2.3.2

LII.III.RR.A1.Ph2.3.2.3.1.A3

Superstructure

I.II.III.RR.A2.Ph1.Stg3.HLY.2

31-May-17 01:34

WBS Code **WBS Name** 🖶 I.II.III.RR.A2.Ph1.Stg3.MNC Construct - I-70 EB & WB Bridges Over Monaco Street (Outside) I.II.III.RR.A2.Ph1.Stg3.MNC.4 Substructure I.II.III.RR.A2.Ph1.Stg3.MNC.4.1 West Abutment I.II.III.RR.A2.Ph1.Stg3.MNC.4.3 East Abutment I.II.III.RR.A2.Ph1.Stg3.MNC.2 Superstructure I.II.III.RR.A2.Ph1.Stg3.RIRR Construct - WB I-70 / Stapleton Drive N. over RIRR I.II.III.RR.A2.Ph1.Stg3.RIRR.4 Substructure I.II.III.RR.A2.Ph1.Stg3.RIRR.4.1 West Abutment I.II.III.RR.A2.Ph1.Stg3.RIRR.4.3 East Abutment I.II.III.RR.A2.Ph1.Stg3.RIRR.2 Superstructure I.II.III.RR.A2.Ph1.Stg3.17 WB I-70 Off-Ramp to Quebec St. I.II.III.RR.A2.1 Phase 2 I.II.III.RR.A2.1.Stg4 Stage 1 I.II.III.RR.A2.1.Stg4.WB Westbound I-70 (2085+00 to 2114+00) I.II.III.RR.A2.1.Stg4.EB Eastbound I-70 (2117+00 to 2136) I.II.III.RR.A2.1.Stg4.EB.5 Sta 2166+00 to 2196+00 East Bound I.II.III.RR.A2.1.Stg4.DAH Construct - I-70 WB Bridge Over Dahlia Street (Complete North Portion) I.II.III.RR.A2.1.Stg4.DAH.4 Substructure 🖶 I.II.III.RR.A2.1.Stg4.DAH.4.1 West Abutment I.II.III.RR.A2.1.Stg4.DAH.4.3 East Abutment I.II.III.RR.A2.1.Stg4.DAH.2 Superstructure I.II.III.RR.A2.1.Stg4.HLY Construct - I-70 EB Bridge Over Holly Street (South Half) I.II.III.RR.A2.1.Stg4.HLY.4 Substructure 🖶 I.II.III.RR.A2.1.Stg4.HLY.4.1 West Abutment I.II.III.RR.A2.1.Stg4.HLY.4.3 East Abutment I.II.III.RR.A2.1.Stg4.HLY.2 Superstructure I.II.III.RR.A2.1.Stg4.MNC Construct - I-70 EB & WB Bridge Over Monaco Street (Inside) I.II.III.RR.A2.1.Stg4.MNC.MNC Construct - I-70 EB Bridge Over Monaco Street I.II.III.RR.A2.1.Stg4.MNC.4 Substructure 🖶 I.II.III.RR.A2.1.Stg4.MNC.4.1 West Abutment I.II.III.RR.A2.1.Stg4.MNC.4.3 East Abutment I.II.III.RR.A2.1.Stg4.MNC.2 Superstructure I.II.III.RR.A2.1.Stg4.CON2 Construct - EB I-70 Off-Ramp to Quebec St over RIRR I.II.III.RR.A2.1.Stg4.CON2.4 Substructure LII.III.RR.A2.1.Stg4.CON2.4.1 West Abutment I.II.III.RR.A2.1.Stg4.CON2.4.3 East Abutment I.II.III.RR.A2.1.Stg4.CON2.5 Superstructure I.II.III.RR.A2.1.Stg4.QBC Construct - I-70 WB Bridge Over Quebec Street (Outside) I.II.III.RR.A2.1.Stg4.QBC.4 Substructure 🖶 I.II.III.RR.A2.1.Stg4.QBC.4.1 West Abutment I.II.III.RR.A2.1.Stg4.QBC.4.2 Pier 2 I.II.III.RR.A2.1.Stg4.QBC.4.3 East Abutment I.II.III.RR.A2.1.Stg4.QBC.5 Superstructure I.II.III.RR.A2.1.Stg4.QBC1 Construct - I-70 EB Bridge Over Quebec Street (Outside) I.II.III.RR.A2.1.Stg4.QBC1.4 Substructure I.II.III.RR.A2.1.Stg4.QBC1.4.1 West Abutment I.II.III.RR.A2.1.Stg4.QBC1.4.2 Pier 2 🖶 I.II.III.RR.A2.1.Stg4.QBC1.4.3 East Abutment I.II.III.RR.A2.1.Stg4.QBC1.5 Superstructure I.II.III.RR.A2.2 Phase 3 🖶 I.II.III.RR.A2.2.1 Stage 1 LII.III.RR.A2.2.1.WB1 Westbound Construct Quebec St. (Outside lanes) 🖶 I.II.III.RR.A2.2.1.2 I.II.III.RR.A2.2.1.EB Eastbound I-70 🖶 I.II.III.RR.A2.2.1.EB1 Eastbound

			31	1-May-17 01:34
WBS Code	WBS Name			1
LILIU DD A5 Db4 Stc2 DW	Detaining Wells			1
I.II.III.RR.A5.Ph1.Stg2.RW	Retaining Walls I-70 WB Bridge Widening	over Peoria Street		
I.II.III.RR.A5.Ph1.BR1.1	Substructure	over i cona otrect		
I.II.III.RR.A5.Ph1.BR1.1.2	Pier 2			
I.II.III.RR.A5.Ph1.BR1.1.3	Abutment 3			
I.II.III.RR.A5.Ph1.BR1.1.1	Abutment 1			
I.II.III.RR.A5.Ph1.BR1.2	Superstructure			
I.II.III.RR.A5.Ph1.BR1.2.1	Span 1			
I.II.III.RR.A5.Ph1.BR1.2.2	Span 2			
I.II.III.RR.A5.Ph1.BR1.2.3	Deck Finishes			
I.II.III.RR.A5.Ph1.BR2	I-70 EB Bridge Widening	over Peoria Street		
I.II.III.RR.A5.Ph1.BR2.1	Substructure			
I.II.III.RR.A5.Ph1.BR2.1.3	Abutment 3			
I.II.III.RR.A5.Ph1.BR2.1.1	Abutment 1			
I.II.III.RR.A5.Ph1.BR2.1.2	Pier 2			
I.II.III.RR.A5.Ph1.BR2.2	Superstructure			
I.II.III.RR.A5.Ph1.BR2.2.1	Span 1			
I.II.III.RR.A5.Ph1.BR2.2.2	Span 2			
I.II.III.RR.A5.Ph1.BR2.2.3	Deck Finishes			
I.II.III.RR.A5.Ph1.Stg3	Stage 3			
I.II.III.RR.A5.Ph1.Stg3.WB	Westbound I-70 Outside			
I.II.III.RR.A5.Ph1.Stg3.EB	Eastbound I-70 Outside			
I.II.III.RR.A5.Ph1.Stg3.SB	I-225 Southbound Wideni	ng		
I.II.III.RR.A5.Ph2	Phase 2			
I.II.III.RR.A5.Ph2.Stg1	Stage 1			
I.II.III.RR.A5.Ph2.Stg1.WB	Westbound I-70 Inside			
I.II.III.RR.A5.Ph2.Stg1.EB	Eastbound I-70 Inside			
I.II.III.RR.A5.Ph2.Stg1.PS	Peoria Street Widening	Descio Otres t		
I.II.III.RR.A5.Ph2.Stg1.3	I-70 Center Lane Bridge of	iver Peoria Street		
I.II.III.RR.A5.Ph2.Stg1.3.1	Substructure			
I.II.III.RR.A5.Ph2.Stg1.3.				
I.II.III.RR.A5.Ph2.Stg1.3. II.IIII.RR.A5.Ph2.Stg1.3. III.III.RR.A5.Ph2.Stg1.3.				
I.II.III.RR.A5.Ph2.Stg1.3.2	Superstructure			
I.II.III.RR.A5.Ph2.Stg1.3.3	•			
I.II.III.RR.A5.Ph2.Stg1.3.	•			
I.II.III.RR.A5.Ph2.Stg1.3.				
I.II.III.ROW	Right-of-Way			
I.II.III.ROW.3	Area 1 - Brighton Blvd to	Dahlia St Sta 2000+00	to 2085+00 (1.61 miles)	
I.II.III.ROW.3.ROW	Right of Way - Segment 1			
I.II.III.ROW.3.ROW.1	ROW Acquisition			
I.II.III.ROW.3.ROW.1.3	CDOT Acquire Properties	(by 8/31/2018)		
I.II.III.ROW.3.ROW.1.1	CDOT Acquire Properties	(by NTP2)		
I.II.III.ROW.3.ROW.1.2	CDOT Acquire Properties	(by 2/28/2018)		
I.II.III.ROW.3.ROW.1.4	CDOT Acquire Properties	(by 14 months after W	ritten Notice from Developer to CDOT)	
I.II.III.ROW.3.ROW1	Right of Way - Segment 2	Sta 2025+00 to Sta 204	44+00	
L.II.III.ROW.3.ROW1.1	ROW Acquisition			
	CDOT Acquire Properties	(by NTP2)		
I.II.III.ROW.3.ROW1.1.2	CDOT Acquire Properties	(by 6/28/2018)		
I.II.III.ROW.3.ROW1.1.3	CDOT Acquire Properties	(by 7/31/2018)		
I.II.III.ROW.3.ROW1.1.4	CDOT Acquire Properties	(by 8/31/2018)		
I.II.III.ROW.3.ROW2	Right of Way - Segment 3	Sta 2139+00 to 2164+0	00	
I.II.III.ROW.3.ROW2.1	ROW Acquisition			
I.II.III.ROW.3.ROW2.1.1	CDOT Acquire Properties	(by NTP2)		
I.II.III.ROW.3.ROW2.1.2	CDOT Acquire Properties	(by 2/28/2018)		
	Page 75 of 1	35	© Ora	cle Corporation
	ŭ			

		31-May-17 01:34	
WBS Code	WBS Name		
I.II.III.ROW.3 ROW2.1.3	CDOT Acquire Properties (by 8/31/2018)		
I.II.III.ROW.3.ROW2.1.4	CDOT Acquire Properties (by 14 months after W	ritten Notice from Developer to CDOT)	
I.II.III.ROW.3.ROW2.1.5	CDOT Acquire Properties (by 1/31/2020)	005 (00 to 2400 (27 00 (0 04 miles))	
I.II.III.ROW.ROW3	Area 2 - Dahlia St to Sand Creek Bridge - Sta 20	85+00 to 2192+37.89 (2.01 miles)	
I.II.III.ROW.ROW3.1	ROW Acquire Properties (by NTP2)		
I.II.III.ROW.ROW3.1.1	CDOT Acquire Properties (by NTP2) CDOT Acquire Properties (by 2/28/2018)		
I.II.III.ROW.ROW3.1.4	CDOT Acquire Properties (by 14 months after W	/ritten Notice from Developer to CDOT)	
I.II.III.AES	Aesthetics	That is the second of the seco	
I.II.III.AES.A1	Area 1 - Brighton Blvd to Dahlia St Sta 2000+00) to 2085+00 (1.61 miles)	
I.II.III.AES.A1.Ph1	Phase 1		
I.II.III.AES.A1.Ph1.1	Stage 1		
I.II.III.AES.A1.Ph1.1.1	Segment 1 - Brighton Blvd to York St (Sta 2000	0+00 to Sta 2025+50)	
I.II.III.AES.A1.Ph1.1.1.2	Construct NB Brighton Blvd. Detour		
I.II.III.AES.A1.Ph1.1.2	Segment 2 - E. of York St. to Fillmore St - (Sta 20	025+50 to Sta 2042+00)	
I.II.III.AES.A1.Ph1.1.2.2	46th Ave S. Utilities - York St. to Columbine St. S	anitary Sewer	
I.II.III.AES.A1.Ph1.1.2.5	46th Ave S. Utilities - Columbine St. to Clayton St	Sanitary Sewer	
I.II.III.AES.A1.Ph1.1.2.10	Clayton St. Bridge over I-70 (Double Shifted)		
I.II.III.AES.A1.Ph1.1.2.10.1	Substructure		
- I.II.III.AES.A1.Ph1.1.2.1	0.1.A3 Abutment 3		
- I.II.III.AES.A1.Ph1.1.2.1	0.1.2 Pier 2		
- I.II.III.AES.A1.Ph1.1.2.10	0.1.A1 Abutment 1		
I.II.III.AES.A1.Ph1.1.2.10.2			
I.II.III.AES.A1.Ph1.1.2.3	Utilities @ Clayton St. Bridge		
I.II.III.AES.A1.Ph1.1.3	Segment 3 - Fillmore St. to Dahlia St (Sta 2042	2+00 to Sta 2085+00)	
I.II.III.AES.A1.Ph1.1.3.555	Construct Steele St./Vasquez Blvd. Detour	1 0 4 4 B	
I.II.III.AES.A1.Ph1.1.3.1	Construct WB I-70 Detour On-Ramp from Steel	e St./Vasquez Blvd.	
I.II.III.AES.A1.Ph1.1.3.10	46th North - Jackson St. to Colorado Blvd.		
I.II.III.AES.A1.Ph1.1.3.9	46th North - Steele/ Vasquez to Jackson St.		
I.II.III.AES.A1.Ph1.2	Stage 2	2+00 to Sto 2025+50)	
I.II.III.AES.A1.Ph1.2.1	Segment 1 - Brighton Blvd to York St (Sta 2000 NB Brighton Blvd. Reconstruction	0+00 to Sta 2020+50)	
I.II.III.AES.A1.Ph1.2.2	Segment 2 - E. of York St. to Fillmore St - (Sta 20	025+50 to Sta 2042+00)	
I.II.III.AES.A1.Ph1.2.2.3	Construct York St. Detour	520 00 10 010 20 12 000)	
I.II.III.AES.A1.Ph1.2.2.1	46th Ave S. Utilities - York St. to Columbine St.		
I.II.III.AES.A1.Ph1.2.2.1.1	Storm Drain		
I.II.III.AES.A1.Ph1.2.2.5	46th Ave S. Utilities - Columbine St. to Clayton St		
I.II.III.AES.A1.Ph1.2.2.5.1	Storm Drain		
I.II.III.AES.A1.Ph1.2.2.10	Columbine St. Bridge over I-70 (Double Shifted)		
I.II.III.AES.A1.Ph1.2.2.10.1	Substructure		
- I.II.III.AES.A1.Ph1.2.2.10	0.1.A1 Abutment 3	.1 Abutment 3	
- I.II.III.AES.A1.Ph1.2.2.10	0.1.2 Pier 2		
- I.II.III.AES.A1.Ph1.2.2.1	0.1.A3 Abutment 1	3 Abutment 1	
I.II.III.AES.A1.Ph1.2.2.10.2	Superstructure Spans 1 & 2		
I.II.III.AES.A1.Ph1.2.2.4	Utilities @ Columbine St. Bridge		
I.II.III.AES.A1.Ph1.2.3	Segment 3 - Fillmore St. to Dahlia St (Sta 2042+00 to Sta 2085+00)		
I.II.III.AES.A1.Ph1.2.3.4	Steele/Vasquez St. (Roadway Only)		
I.II.III.AES.A1.Ph1.2.3.3	Steele/Vasquez St. Bridge over I-70		
I.II.III.AES.A1.Ph1.2.3.3.1	Substructure		
I.II.III.AES.A1.Ph1.2.3.3.			
I.II.III.AES.A1.Ph1.2.3.3.			
I.II.III.AES.A1.Ph1.2.3.3.			
I.II.III.AES.A1.Ph1.2.3.3.2	Superstructure Cook St. over I-70 (All N. Span & 1/2 S. Span)		
I.II.III.AES.A1.PH1.2.3.2	Substructure		
	Page 76 of 135	© Oracle Corporation	

31-May-17 01:34

WBS Code **WBS Name** 📇 I.II.III.AES.A1.Ph1.2.3.2.1.A1 Abutment 3 I.II.III.AES.A1.Ph1.2.3.2.1.2 Pier 2 I.II.III.AES.A1.Ph1.2.3.2.1.A3 Abutment 1 🖶 I.II.III.AES.A1.Ph1.2.3.2.2 Superstructure 🖶 I.II.III.AES.A1.Ph1.2.3.10 BNSF Railroad over I-70 I.II.III.AES.A1.Ph1.2.3.10.1 Substructure I.II.III.AES.A1.Ph1.2.3.10.1.A3 Abutment 3 I.II.III.AES.A1.Ph1.2.3.10.1.2 Pier 2 I.II.III.AES.A1.Ph1.2.3.10.1.A1 Abutment 1 I.II.III.AES.A1.Ph1.2.3.10.2 Superstructure Spans 1 & 2 🖶 I.II.III.AES.A1.Ph1.2.3.1 Monroe Street over I-70 (All N. Span & 1/2 S. Span) I.II.III.AES.A1.Ph1.2.3.1.3 Substructure I.II.III.AES.A1.Ph1.2.3.1.3.A1 Abutment 3 I.II.III.AES.A1.Ph1.2.3.1.3.P2 Pier 2 I.II.III.AES.A1.Ph1.2.3.1.3.A3 Abutment 1 I.II.III.AES.A1.Ph1.2.3.1.4 Superstructure Spans 1 & 2 I.II.III.AES.A1.Ph1.ST3 Stage 3 I.II.III.AES.A1.Ph1.ST3.S1 Segment 1 - Brighton Blvd to York St. - (Sta 2000+00 to Sta 2025+50) I.II.III.AES.A1.Ph1.ST3.S1.BBLVD SB Brighton Blvd. Reconstruction I.II.III.AES.A1.Ph1.ST3.S2 Segment 2 - E. of York St. to Fillmore St - (Sta 2025+50 to Sta 2042+00) I.II.III.AES.A1.Ph1.ST3.S2.4 Segment 2 - E. of York St. to Fillmore St - (Sta 2025+50 to Sta 2042+00) LII.III.AES.A1.Ph1.ST3.S2.4.1 Station 2025+50 to Station 2027+50 I.II.III.AES.A1.Ph1.ST3.S2.1 Station 2026+00 to Station 2029+00 🖶 I.II.III.AES.A1.Ph1.ST3.S2.2 York St. Bridge over I-70 (All of Span 2 and 1/2 of Span 1) - East Half I.II.III.AES.A1.Ph1.ST3.S2.2.1 Substructure I.II.III.AES.A1.Ph1.ST3.S2.2.1. Abutment 3 LII.III.AES.A1.Ph1.ST3.S2.2.1. I.II.III.AES.A1.Ph1.ST3.S2.2.1. I.II.III.AES.A1.Ph1.ST3.S2.2.2 Superstructure - Spans 1 & 2 I.II.III.AES.A1.Ph1.ST3.S2.9 46th Avenue N. Overhang - York St. to Josephine St. I.II.III.AES.A1.Ph1.ST3.S2.9.W3 Straddle Bent W3 I.II.III.AES.A1.Ph1.ST3.S2.9.W2 Straddle Bent W2 I.II.III.AES.A1.Ph1.ST3.S2.9.W1 Straddle Bent W1 I.II.III.AES.A1.Ph1.ST3.S2.9.2 Superstructure Spans 1 & 2 I.II.III.AES.A1.Ph1.ST3.S2.3 Josephine St. I.II.III.AES.A1.Ph1.ST3.S2.10 Josephine St. Bridge over I-70 I.II.III.AES.A1.Ph1.ST3.S2.10.1 Substructure I.II.III.AES.A1.Ph1.ST3.S2.10. Abutment 3 I.II.III.AES.A1.Ph1.ST3.S2.10. I.II.III.AES.A1.Ph1.ST3.S2.10. Abutment 1 I.II.III.AES.A1.Ph1.ST3.S2.10.2 Superstructure Spans 1 & 2 I.II.III.AES.A1.Ph1.ST3.S3 Segment 3 - Fillmore St. to Dahlia St. - (Sta 2042+00 to Sta 2085+00) I.II.III.AES.A1.Ph1.ST3.S3.9 46th Avenue N. Overhang - Clayton St. to Fillmore St. I.II.III.AES.A1.Ph1.ST3.S3.9.E3 Straddle Bent E3 I.II.III.AES.A1.Ph1.ST3.S3.9.E2 Straddle Bent E2 I.II.III.AES.A1.Ph1.ST3.S3.9.E1 Straddle Bent E1 I.II.III.AES.A1.Ph1.ST3.S3.9.2 Superstructure Spans 1 & 2 I.II.III.AES.A1.Ph1.ST3.S3.1 46th Avenue N. Overhang - Fillmore St. to Milwaukee St. LII.III.AES.A1.Ph1.ST3.S3.1.E6 Straddle Bent E6 I.II.III.AES.A1.Ph1.ST3.S3.1.E5 Straddle Bent E5 I.II.III.AES.A1.Ph1.ST3.S3.1.E4 Straddle Bent E4 I.II.III.AES.A1.Ph1.ST3.S3.1.2 Superstructure Spans 1 & 2

Page 77 of 135

Construct Temp 46th Ave S. Detour - Clayton St. to Milwaukee St.

Modify WB I-70 Detour On-Ramp from Steele St./Vasquez Blvd.

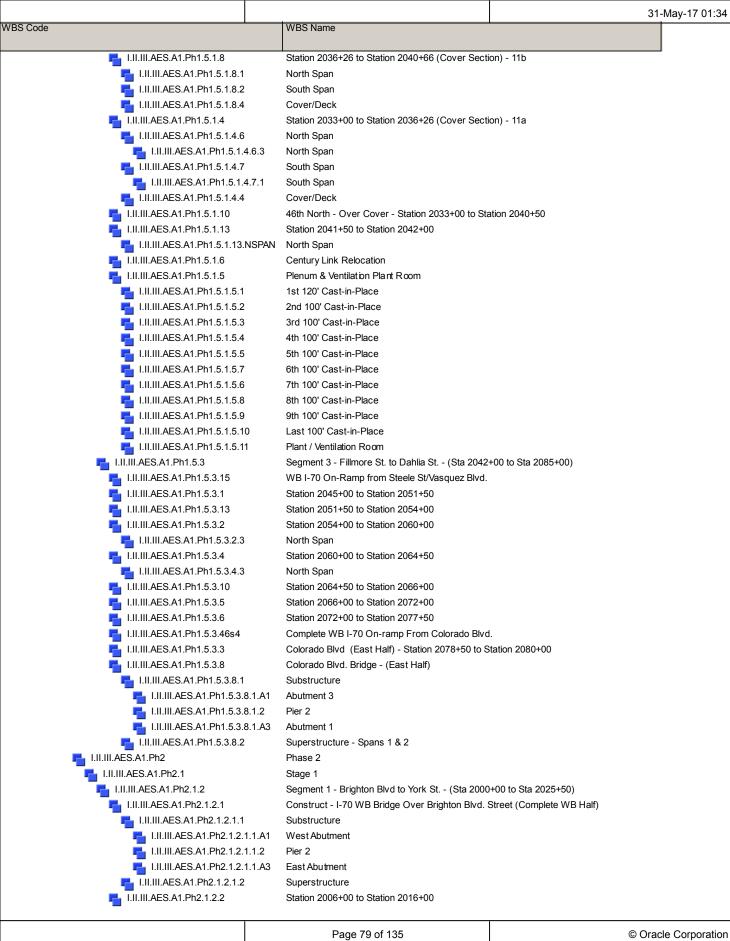
Station 2042+00 to Station 2044+50

I.II.III.AES.A1.Ph1.ST3.S3.2

I.II.III.AES.A1.Ph1.ST3.S3.4

I.II.III.AES.A1.Ph1.ST3.S3.13

I.II.III.AES.A1.Ph1.ST3.S3.12 Fillmore St. Bridge over I-70 - Station 2044+50 to Station 2045+00 I.II.III.AES.A1.Ph1.ST3.S3.12.1 Substructure I.II.III.AES.A1.Ph1.ST3.S3.12. Abutment 3 I.II.III.AES.A1.Ph1.ST3.S3.12. I.II.III.AES.A1.Ph1.ST3.S3.12. Abutment 1 I.II.III.AES.A1.Ph1.ST3.S3.12.2 Superstructure Spans 1 & 2 I.II.III.AES.A1.Ph1.ST3.S3.3 Station 2045+00 to Station 2051+50 I.II.III.AES.A1.Ph1.ST3.S3.6 Construct NB Colorado Blvd. to WB I-70 Temp On-Ramp I.II.III.AES.A1.Ph1.ST3.S3.5 Construct SB Colorado Blvd. to EB I-70 Temp On-Ramp I.II.III.AES.A1.Ph1.4 I.II.III.AES.A1.Ph1.4.3 Segment 3 - Fillmore St. to Dahlia St. - (Sta 2042+00 to Sta 2085+00) I.II.III.AES.A1.Ph1.4.3.46s 46th Avenue North Reconstruction - Monroe St. to Colorado Blvd. 🖶 I.II.III.AES.A1.Ph1.4.3.1 Monroe Street I.II.III.AES.A1.Ph1.4.3.3 Garfield St. / Cul-de-sac 🖶 I.II.III.AES.A1.Ph1.4.3.17 Colorado Blvd (West Half) - Station 2077+50 to Station 2078+50 I.II.III.AES.A1.Ph1.4.3.17.1 Drainage Ponds I.II.III.AES.A1.Ph1.4.3.2 Colorado Blvd. Bridge - (West Half) I.II.III.AES.A1.Ph1.4.3.2.1 Substructure I.II.III.AES.A1.Ph1.4.3.2.1.A3 Abutment 3 I.II.III.AES.A1.Ph1.4.3.2.1.2 Pier 2 I.II.III.AES.A1.Ph1.4.3.2.1.A1 Abutment 1 I.II.III.AES.A1.Ph1.4.3.2.2 Superstructure - Spans 1 & 2 🖶 I.II.III.AES.A1.Ph1.4.3.7 Station 2080+00 to Station 2085+00 I.II.III.AES.A1.Ph1.4.3.7.3 North Span I.II.III.AES.A1.Ph1.4.3.46s1 WB I-70/Stapleton Drive North Exit Ramp to Colorado Blvd. I.II.III.AES.A1.Ph1.5 Stage 5 🖶 I.II.III.AES.A1.Ph1.5.2 Segment 1 - Brighton Blvd to York St. - (Sta 2000+00 to Sta 2025+50) I.II.III.AES.A1.Ph1.5.2.9 46th Avenue North - High St. to Gaylord St. 🖶 I.II.III.AES.A1.Ph1.5.2.2 Station 2006+00 to Station 2016+00 I.II.III.AES.A1.Ph1.5.2.4 Station 2018+00 to Station 2020+00 🖶 I.II.III.AES.A1.Ph1.5.2.5 Station 2016+00 to Station 2018+00 I.II.III.AES.A1.Ph1.5.2.3 Station 2020+00 to Station 2022+50 I.II.III.AES.A1.Ph1.5.2.6 Station 2022+50 to Station 2025+50 I.II.III.AES.A1.Ph1.5.2.1 Construct - I-70 WB Bridge Over Brighton Blvd. Street (North 1/3rd) I.II.III.AES.A1.Ph1.5.2.1.1 I.II.III.AES.A1.Ph1.5.2.1.1.A1 West Abutment I.II.III.AES.A1.Ph1.5.2.1.1.2 Pier 2 I.II.III.AES.A1.Ph1.5.2.1.1.A3 East Abutment I.II.III.AES.A1.Ph1.5.2.1.2 Superstructure LII.III.AES.A1.Ph1.5.1 Segment 2 - E. of York St. to Fillmore St - (Sta 2025+50 to Sta 2042+00) LII.III.AES.A1.Ph1.5.1.2 Construct York St. Bridge (West Half) - Station 2025+50 to Station 2026+00 I.II.III.AES.A1.Ph1.5.1.2.1 Substructure I.II.III.AES.A1.Ph1.5.1.2.1.A1 Abutment 3 LII.III.AES.A1.Ph1.5.1.2.1.P2 Pier 2 LII.III.AES.A1.Ph1.5.1.2.1.A3 Abutment 1 I.II.III.AES.A1.Ph1.5.1.2.2 Superstructure - Spans 1 & 2 🖶 I.II.III.AES.A1.Ph1.5.1.3 46th Avenue North - York St. to Gaylord St. LII.III.AES.A1.Ph1.5.1.1 Station 2030+00 to Station 2032+00 I.II.III.AES.A1.Ph1.5.1.1.1 North Span I.II.III.AES.A1.Ph1.5.1.1.2 South Span LII.III.AES.A1.Ph1.5.1.9 46th Avenue N. Overhang - Josephine St. to Columbine St. I.II.III.AES.A1.Ph1.5.1.9.W4 Straddle Bent W4 LII.III.AES.A1.Ph1.5.1.9.W5 Straddle Bent W5 I.II.III.AES.A1.Ph1.5.1.9.W6 Straddle Bent W6 I.II.III.AES.A1.Ph1.5.1.9.2 Superstructure Spans 1 & 2



31-May-17 01:34

WBS Code **WBS Name** I.II.III.AES.A1.Ph2.3.1.1.1.1 1st 120' Cast-in-Place I.II.III.AES.A1.Ph2.3.1.46s1 46th Avenue South Reconstruction - York St. to Fillmore St. I.II.III.AES.A1.Ph2.3.1.46s1.1 Columbine St. I.II.III.AES.A1.Ph2.3.1.46s1.2 Clayton St. 🖶 I.II.III.AES.A1.Ph2.3.4 Segment 3 - Fillmore St. to Dahlia St. - (Sta 2042+00 to Sta 2085+00) LII.III.AES.A1.Ph2.3.4.2 Station 2072+00 to Station 2077+50 I.II.III.AES.A1.Ph2.3.4.46s2 46th Avenue South Reconstruction - Fillmore St. to Steele St. I.II.III.AES.A1.Ph2.3.4.46s2.1 Fillmore St. I.II.III.AES.A1.Ph2.3.4.46s2.4 Cook St. I.II.III.AES.A1.Ph2.3.4.46s2.3 Milwaukee St. I.II.III.AES.A1.Ph2.3.4.46s2.2 Jackson St. I.II.III.AES.A1.Ph2.3.4.1 Station 2077+50 to Station 2088+00 LII.III.AES.A1.Ph2.3.4.46s1 46th Avenue South Reconstruction - Steele St. to Monroe St. I.II.III.AES.A1.Ph2.3.4.46s3 Complete EB I-70 Off-ramp to Steele St. 🖶 I.II.III.AES.A1.Ph2.3.4.46s4 Complete EB I-70 Off-ramp to Colorado Blvd. I.II.III.AES.A1.Ph2.3.4.46s 46th Avenue South Reconstruction - Monroe St. to Colorado Blvd. I.II.III.AES.A2 Area 2 - Dahlia St to Sand Creek Bridge - Sta 2085+00 to 2192+37.89 (2.01 miles) I.II.III.AES.A2.Ph1 Phase 1 I.II.III.AES.A2.Ph1.Stg1 Stage 1 🖶 I.II.III.AES.A2.Ph1.Stg1.N Temp MOT work on N. Stapleton Road I.II.III.AES.A2.Ph1.Stg1.S Temp MOT work on S. Stapleton Road I.II.III.AES.A2.Ph1.Stg1.MED Temp MOT work in I-70 Center Median I.II.III.AES.A2.Ph1.Stg2 Stage 2 I.II.III.AES.A2.Ph1.Stg2.1 Stapleton Drive North I.II.III.AES.A2.Ph1.Stg2.1.N1 N. Stapleton Road (Sta 2085+00 to Sta 2104+00) I.II.III.AES.A2.Ph1.Stg2.1.N N. Stapleton Road (Sta 2104+00 to Sta 2131+00) I.II.III.AES.A2.Ph1.Stg2.1.N2 N. Stapleton Road (Sta 2131+00 to Sta 2157+50) I.II.III.AES.A2.Ph1.Stg2.1.N3 N. Stapleton Road (Sta 2157+50 to Sta 2184+00) I.II.III.AES.A2.Ph1.Stg2.2 Stapleton Drive South I.II.III.AES.A2.Ph1.Stg2.2.S1 S. Stapleton Road (Sta 2085+00 to Sta 2104+00) I.II.III.AES.A2.Ph1.Stg2.2.S S. Stapleton Road (Sta 2104+00 to Sta 2131+00) I.II.III.AES.A2.Ph1.Stg2.2.S2 S. Stapleton Road (Sta 2131+00 to Sta 2157+50) I.II.III.AES.A2.Ph1.Stg2.2.S3 S. Stapleton Road (Sta 2157+50 to Sta 2184+00) I.II.III.AES.A2.Ph1.Stg2.DAH Dahlia St. Reconstruction I.II.III.AES.A2.Ph1.Stg2.HLY Holly St. Reconstruction I.II.III.AES.A2.Ph1.Stg2.MNC Monaco St. Reconstruction I.II.III.AES.A2.Ph1.Stg2.QBC Quebec St. Reconstruction I.II.III.AES.A2.Ph1.Stg3 Stage 3 I.II.III.AES.A2.Ph1.Stg3.WB Westbound I-70 Outside Widening (2105+00 to 2170+00) I.II.III.AES.A2.Ph1.Stg3.DAH Construct - I-70 EB Bridge Over Dahlia Street (South Half) I.II.III.AES.A2.Ph1.Stg3.DAH.4 Substructure I.II.III.AES.A2.Ph1.Stg3.DAH.4.1 West Abutment I.II.III.AES.A2.Ph1.Stg3.DAH.4.3 East Abutment I.II.III.AES.A2.Ph1.Stg3.DAH.5 Superstructure I.II.III.AES.A2.Ph1.Stg3.EB Eastbound I-70 Outside Widening (2085+00 to 2168+00) I.II.III.AES.A2.Ph1.Stg3.EB.1 Sta 2090+00 to 2110+00 East Bound 🖶 I.II.III.AES.A2.Ph1.Stg3.HLY Construct - I-70 WB Bridge Over Holly Street (North Half) I.II.III.AES.A2.Ph1.Stg3.HLY.4 Substructure I.II.III.AES.A2.Ph1.Stg3.HLY.4.1 West Abutment I.II.III.AES.A2.Ph1.Stg3.HLY.4.3 East Abutment I.II.III.AES.A2.Ph1.Stg3.HLY.2 Superstructure I.II.III.AES.A2.Ph1.Stg3.MNC Construct - I-70 EB & WB Bridges Over Monaco Street (Outside) I.II.III.AES.A2.Ph1.Stg3.MNC.4 Substructure I.II.III.AES.A2.Ph1.Stg3.MNC.4.1 West Abutment I.II.III.AES.A2.Ph1.Stg3.MNC.4.3 East Abutment

31-May-17 01:34 WBS Code **WBS Name** I.II.III.AES.A2.Ph1.Stg3.MNC.2 Superstructure I.II.III.AES.A2.Ph1.Stg3.RIRR Construct - WB I-70 / Stapleton Drive N. over RIRR I.II.III.AES.A2.Ph1.Stg3.RIRR.4 Substructure I.II.III.AES.A2.Ph1.Stg3.RIRR.4.1 West Abutment I.II.III.AES.A2.Ph1.Stg3.RIRR.4.3 East Abutment I.II.III.AES.A2.Ph1.Stg3.RIRR.2 Superstructure I.II.III.AES.A2.Ph1.Stg3.17 WB I-70 Off-Ramp to Quebec St. I.II.III.AES.A2.1 Phase 2 I.II.III.AES.A2.1.Stg4 Stage 1 I.II.III.AES.A2.1.Stg4.WB Westbound I-70 (2085+00 to 2114+00) I.II.III.AES.A2.1.Stg4.EB Eastbound I-70 (2117+00 to 2136) I.II.III.AES.A2.1.Stg4.EB.5 Sta 2166+00 to 2196+00 East Bound I.II.III.AES.A2.1.Stg4.DAH Construct - I-70 WB Bridge Over Dahlia Street (Complete North Portion) I.II.III.AES.A2.1.Stg4.DAH.4 Substructure LII.III.AES.A2.1.Stg4.DAH.4.1 West Abutment I.II.III.AES.A2.1.Stg4.DAH.4.3 East Abutment I.II.III.AES.A2.1.Stg4.DAH.2 Superstructure I.II.III.AES.A2.1.Stg4.HLY Construct - I-70 EB Bridge Over Holly Street (South Half) I.II.III.AES.A2.1.Stg4.HLY.4 Substructure I.II.III.AES.A2.1.Stg4.HLY.4.1 West Abutment 🖶 I.II.III.AES.A2.1.Stg4.HLY.4.3 East Abutment I.II.III.AES.A2.1.Stg4.HLY.2 Superstructure I.II.III.AES.A2.1.Stg4.MNC Construct - I-70 EB & WB Bridge Over Monaco Street (Inside) I.II.III.AES.A2.1.Stg4.MNC.MNC Construct - I-70 EB Bridge Over Monaco Street I.II.III.AES.A2.1.Stg4.MNC.4 Substructure I.II.III.AES.A2.1.Stg4.MNC.4.1 West Abutment I.II.III.AES.A2.1.Stg4.MNC.4.3 East Abutment I.II.III.AES.A2.1.Stg4.MNC.2 Superstructure I.II.III.AES.A2.1.Stg4.CON2 Construct - EB I-70 Off-Ramp to Quebec St over RIRR I.II.III.AES.A2.1.Stg4.CON2.4 Substructure LII.III.AES.A2.1.Stg4.CON2.4.1 West Abutment I.II.III.AES.A2.1.Stg4.CON2.4.3 East Abutment Superstructure

I.II.III.AES.A2.1.Stg4.CON2.5

I.II.III.AES.A2.1.Stg4.QBC Construct - I-70 WB Bridge Over Quebec Street (Outside)

I.II.III.AES.A2.1.Stg4.QBC.4 Substructure West Abutment I.II.III.AES.A2.1.Stg4.QBC.4.1 I.II.III.AES.A2.1.Stg4.QBC.4.2 Pier 2 I.II.III.AES.A2.1.Stg4.QBC.4.3 East Abutment I.II.III.AES.A2.1.Stg4.QBC.5 Superstructure

I.II.III.AES.A2.1.Stg4.QBC1 Construct - I-70 EB Bridge Over Quebec Street (Outside)

I.II.III.AES.A2.1.Stg4.QBC1.4 Substructure I.II.III.AES.A2.1.Stg4.QBC1.4.1 West Abutment I.II.III.AES.A2.1.Stg4.QBC1.4.2 Pier 2 I.II.III.AES.A2.1.Stg4.QBC1.4.3 East Abutment I.II.III.AES.A2.1.Stg4.QBC1.5 Superstructure Phase 3

I.II.III.AES.A2.2 I.II.III.AES.A2.2.1 Stage 1 🖶 I.II.III.AES.A2.2.1.WB1 Westbound

1.II.III.AES.A2.2.1.2 Construct Quebec St. (Outside lanes)

I.II.III.AES.A2.2.1.EB Eastbound I-70 🖶 I.II.III.AES.A2.2.1.EB1 Eastbound I.II.III.AES.A2.2.1.WB Westbound I-70

Construct - I-70 EB Center Bridge Over Dahlia Street 🖶 I.II.III.AES.A2.2.1.DAH

I.II.III.AES.A2.2.1.DAH.4 Substructure 🖶 I.II.III.AES.A2.2.1.DAH.4.1 West Abutment

31-May-17 01:34 WBS Code **WBS Name** I.II.III.AES.A2.2.1.DAH.4.3 East Abutment I.II.III.AES.A2.2.1.DAH.2 Superstructure 🖶 I.II.III.AES.A2.2.1.HLY Construct - I-70 WB Center Bridge Over Holly Street I.II.III.AES.A2.2.1.HLY.4 🖶 I.II.III.AES.A2.2.1.HLY.4.1 West Abutment I.II.III.AES.A2.2.1.HLY.4.3 East Abutment I.II.III.AES.A2.2.1.HLY.2 Superstructure I.II.III.AES.A2.2.1.QBC Construct - I-70 EB & WB Bridge Over Quebec Street (Center Section) I.II.III.AES.A2.2.1.QBC.4 Substructure 📇 I.II.III.AES.A2.2.1.QBC.4.1 West Abutment 🖶 I.II.III.AES.A2.2.1.QBC.4.2 I.II.III.AES.A2.2.1.QBC.4.3 East Abutment I.II.III.AES.A2.2.1.QBC.2 Superstructure I.II.III.AES.A2.2.1.MNC1 Construct - I-70 EB & WB Bridge Over RIRR (Center Section) 🖶 I.II.III.AES.A2.2.1.MNC1.4 Substructure I.II.III.AES.A2.2.1.MNC1.4.1 West Abutment I.II.III.AES.A2.2.1.MNC1.4.3 East Abutment I.II.III.AES.A2.2.1.MNC1.2 Superstructure 📥 I.II.III.AES.A2.2.2 Stage 2 I.II.III.AES.A2.2.2.17 Construct Quebec St. (Inside lanes) I.II.III.AES.A3 Area 3 - Sand Creek Bridge to West of Havana St. - (Sta 2196+00 to Sta 2270+89.00) I.II.III.AES.A3.KPM Key Area Milestones 🖶 I.II.III.AES.A3.UTL Area 3 Sta 2196+00 to Sta 2270+89.00 I.II.III.AES.A3.UTL.ar01 📇 I.II.III.AES.A3.UTL.ar01.1 Telecom I.II.III.AES.A3.UTL.ar01.2 **Elect Power** I.II.III.AES.A3.UTL.ar01.4 Water Lines - U/G I.II.III.AES.A3.UTL.ar01.5 OIL & GAS Lines - U/G Right of Way - Area 3 Sta 2196+00 TO Sta 2270+89.00 (0.00 miles) I.II.III.AES.A3.ROW I.II.III.AES.A3.ROW.PREP **ROW Site Preparation** I.II.III.AES.A3.PRO Procurement I.II.III.AES.A3.PRO.AR3 Area 3 - Sta 2196+00 to Sta 2270+89.00 I.II.III.AES.A3.Ph1 Phase 1 I.II.III.AES.A3.Ph1.Stg1 Stage 1 I.II.III.AES.A3.Ph1.Stg1.WB Westbound I-70 Outside I.II.III.AES.A3.Ph1.Stg1.EB Eastbound I-70 Outside I.II.III.AES.A3.Ph1.Stg2 I.II.III.AES.A3.Ph1.Stg2.WB Westbound I-70 Outside I.II.III.AES.A3.Ph1.Stg2.EB Eastbound I-70 Outside I.II.III.AES.A3.Ph1.Stg2.RW Retaining Walls I.II.III.AES.A3.Ph1.BR Area 3 - EB I-270 Bridge Over I-70 I.II.III.AES.A3.Ph1.BR.1 EB I-270 over I-70 I.II.III.AES.A3.Ph1.BR.1.1 Substructure 🖶 I.II.III.AES.A3.Ph1.BR.1.1.1 Abutment 1 I.II.III.AES.A3.Ph1.BR.1.1.2 Pier 2 I.II.III.AES.A3.Ph1.BR.1.1.3 Pier 3 I.II.III.AES.A3.Ph1.BR.1.1.4 Pier 4 🖶 I.II.III.AES.A3.Ph1.BR.1.1.5 Abutment 5 I.II.III.AES.A3.Ph1.BR.1.2 Superstructure 🖶 I.II.III.AES.A3.Ph1.BR.1.2.1 Span 1 I.II.III.AES.A3.Ph1.BR.1.2.2 Span 2 I.II.III.AES.A3.Ph1.BR.1.2.3 Span 3 🖶 I.II.III.AES.A3.Ph1.BR.1.2.4 Span 4 🖶 I.II.III.AES.A3.Ph1.BR.1.2.5 Deck Finishes I.II.III.AES.A3.Ph1.Stg3 Stage 3 Page 83 of 135 © Oracle Corporation

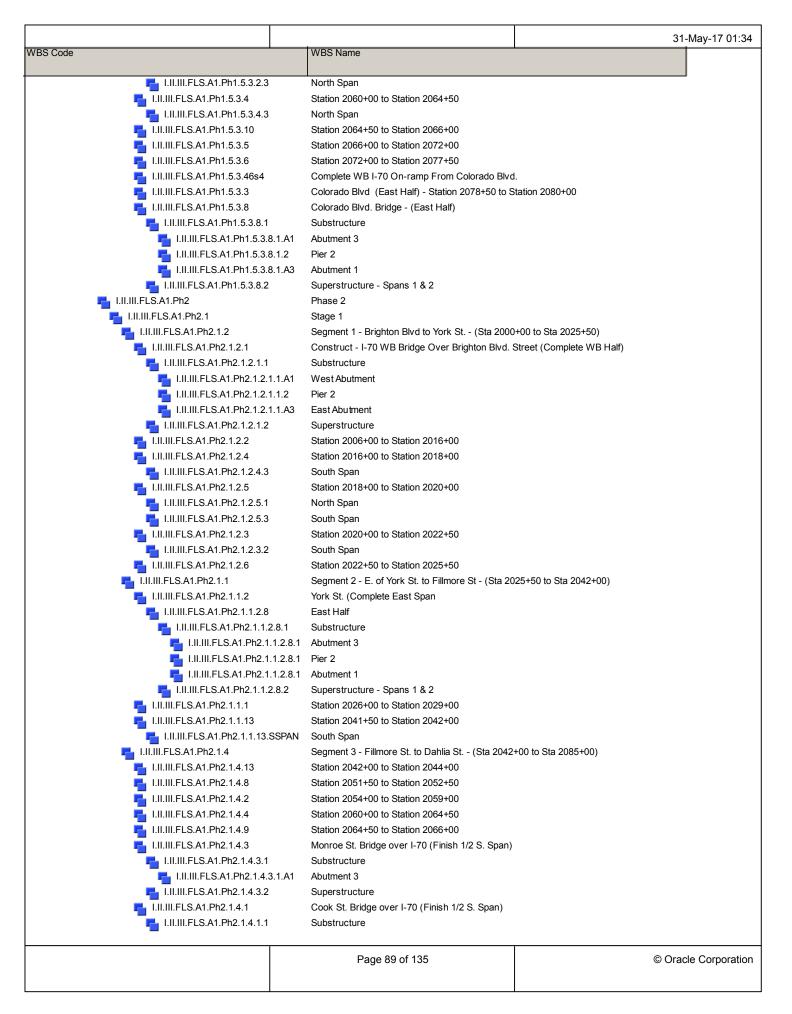
		31-May-17 01:34	
WBS Code	WBS Name		
I.II.III.AES.A5.Ph1.BR1.1.3	Abutment 3		
I.II.III.AES.A5.Ph1.BR1.1.1	Abutment 1		
I.II.III.AES.A5.Ph1.BR1.2	Superstructure		
I.II.III.AES.A5.Ph1.BR1.2.1	Span 1 Span 2		
I.II.III.AES.A5.Ph1.BR1.2.3	Deck Finishes		
I.II.III.AES.A5.Ph1.BR2	I-70 EB Bridge Widening over Peoria Street		
I.II.III.AES.A5.Ph1.BR2.1	Substructure		
I.II.III.AES.A5.Ph1.BR2.1.3	Abutment 3		
I.II.III.AES.A5.Ph1.BR2.1.1	Abutment 1		
I.II.III.AES.A5.Ph1.BR2.1.2	Pier 2		
I.II.III.AES.A5.Ph1.BR2.2	Superstructure		
I.II.III.AES.A5.Ph1.BR2.2.1	Span 1		
I.II.III.AES.A5.Ph1.BR2.2.2	Span 2		
I.II.III.AES.A5.Ph1.BR2.2.3	Deck Finishes		
I.II.III.AES.A5.Ph1.Stg3	Stage 3		
I.II.III.AES.A5.Ph1.Stg3.WB	Westbound I-70 Outside		
I.II.III.AES.A5.Ph1.Stg3.EB	Eastbound I-70 Outside		
I.II.III.AES.A5.Ph1.Stg3.SB	I-225 Southbound Widening		
I.II.III.AES.A5.Ph2	Phase 2		
I.II.III.AES.A5.Ph2.Stg1	Stage 1		
I.II.III.AES.A5.Ph2.Stg1.WB	Westbound I-70 Inside		
I.II.III.AES.A5.Ph2.Stg1.EB	Eastbound I-70 Inside		
I.II.III.AES.A5.Ph2.Stg1.PS	Peoria Street Widening		
I.II.III.AES.A5.Ph2.Stg1.3	I-70 Center Lane Bridge over Peoria Street		
I.II.III.AES.A5.Ph2.Stg1.3.1	Substructure		
I.II.III.AES.A5.Ph2.Stg1.3.1			
I.II.III.AES.A5.Ph2.Stg1.3.1			
I.II.III.AES.A5.Ph2.Stg1.3.1			
I.II.III.AES.A5.Ph2.Stg1.3.2	Superstructure		
I.II.III.AES.A5.Ph2.Stg1.3.2	Span 1 Span 2		
I.II.III.AES.A5.Ph2.Stg1.3.2	Deck Finishes		
I.II.III.FLS	Fire & Life Safety		
I.II.III.FLS.A1	Area 1 - Brighton Blvd to Dahlia St Sta 2000+00	to 2085+00 (1.61 miles)	
I.II.III.FLS.A1.Ph1	Phase 1	,	
I.II.III.FLS.A1.Ph1.1	Stage 1		
I.II.III.FLS.A1.Ph1.1.1	Segment 1 - Brighton Blvd to York St (Sta 2000)+00 to Sta 2025+50)	
I.II.III.FLS.A1.Ph1.1.1.2	Construct NB Brighton Blvd. Detour		
I.II.III.FLS.A1.Ph1.1.2	Segment 2 - E. of York St. to Fillmore St - (Sta 20	025+50 to Sta 2042+00)	
I.II.III.FLS.A1.Ph1.1.2.2	46th Ave S. Utilities - York St. to Columbine St. Sa	anitary Sewer	
I.II.III.FLS.A1.Ph1.1.2.5	46th Ave S. Utilities - Columbine St. to Clayton St	Sanitary Sewer	
I.II.III.FLS.A1.Ph1.1.2.10	Clayton St. Bridge over I-70 (Double Shifted)		
I.II.III.FLS.A1.Ph1.1.2.10.1	Substructure		
I.II.III.FLS.A1.Ph1.1.2.10			
I.II.III.FLS.A1.Ph1.1.2.10			
I.II.III.FLS.A1.Ph1.1.2.10			
I.II.III.FLS.A1.Ph1.1.2.10.2			
I.II.III.FLS.A1.Ph1.1.2.3	Utilities @ Clayton St. Bridge	100 to Cto 2005 100)	
I.II.III.FLS.A1.Ph1.1.3	Segment 3 - Fillmore St. to Dahlia St (Sta 2042	+00 to Sta 2005+00)	
I.II.III.FLS.A1.Ph1.1.3.555	Construct WR L-70 Detour On-Ramp from Steel	a St Masquaz Rlvd	
I.II.III.FLS.A1.Ph1.1.3.1	46th North - Jackson St. to Colorado Blvd.	Construct WB I-70 Detour On-Ramp from Steele St./Vasquez Blvd.	
I.II.III.FLS.A1.Ph1.1.3.9	46th North - Steele/ Vasquez to Jackson St.		
I.II.III.FLS.A1.Ph1.2	Stage 2		
	0		
	Page 85 of 135	© Oracle Corporation	

I.II.III.FLS.A1.Ph1.2.1 Segment 1 - Brighton Blvd to York St. - (Sta 2000+00 to Sta 2025+50) I.II.III.FLS.A1.Ph1.2.1.BBLVD NB Brighton Blvd. Reconstruction LII.III.FLS.A1.Ph1.2.2 Segment 2 - E. of York St. to Fillmore St - (Sta 2025+50 to Sta 2042+00) LII.III.FLS.A1.Ph1.2.2.3 Construct York St. Detour 蕌 I.II.III.FLS.A1.Ph1.2.2.1 46th Ave S. Utilities - York St. to Columbine St. 🖶 I.II.III.FLS.A1.Ph1.2.2.1.1 Storm Drain I.II.III.FLS.A1.Ph1.2.2.5 46th Ave S. Utilities - Columbine St. to Clayton St. LII.III.FLS.A1.Ph1.2.2.5.1 Storm Drain I.II.III.FLS.A1.Ph1.2.2.10 Columbine St. Bridge over I-70 (Double Shifted) I.II.III.FLS.A1.Ph1.2.2.10.1 Substructure LII.III.FLS.A1.Ph1.2.2.10.1.A1 Abutment 3 I.II.III.FLS.A1.Ph1.2.2.10.1.2 Pier 2 I.II.III.FLS.A1.Ph1.2.2.10.1.A3 Abutment 1 I.II.III.FLS.A1.Ph1.2.2.10.2 Superstructure Spans 1 & 2 I.II.III.FLS.A1.Ph1.2.2.4 Utilities @ Columbine St. Bridge 🖶 I.II.III.FLS.A1.Ph1.2.3 Segment 3 - Fillmore St. to Dahlia St. - (Sta 2042+00 to Sta 2085+00) 📇 I.II.III.FLS.A1.Ph1.2.3.4 Steele/Vasquez St. (Roadway Only) I.II.III.FLS.A1.Ph1.2.3.3 Steele/Vasquez St. Bridge over I-70 LII.III.FLS.A1.Ph1.2.3.3.1 Substructure I.II.III.FLS.A1.Ph1.2.3.3.1.A1 Abutment 3 I.II.III.FLS.A1.Ph1.2.3.3.1.P2 Pier 2 I.II.III.FLS.A1.Ph1.2.3.3.1.A3 Abutment 1 LII.III.FLS.A1.Ph1.2.3.3.2 Superstructure 🖶 I.II.III.FLS.A1.Ph1.2.3.2 Cook St. over I-70 (All N. Span & 1/2 S. Span) LII.III.FLS.A1.Ph1.2.3.2.1 Substructure LII.III.FLS.A1.Ph1.2.3.2.1.A1 Abutment 3 LII.III.FLS.A1.Ph1.2.3.2.1.2 Pier 2 LII.III.FLS.A1.Ph1.2.3.2.1.A3 Abutment 1 LII.III.FLS.A1.Ph1.2.3.2.2 Superstructure LII.III.FLS.A1.Ph1.2.3.10 BNSF Railroad over I-70 I.II.III.FLS.A1.Ph1.2.3.10.1 Substructure I.II.III.FLS.A1.Ph1.2.3.10.1.A3 Abutment 3 LII.III.FLS.A1.Ph1.2.3.10.1.2 I.II.III.FLS.A1.Ph1.2.3.10.1.A1 Abutment 1 LII.III.FLS.A1.Ph1.2.3.10.2 Superstructure Spans 1 & 2 LII.III.FLS.A1.Ph1.2.3.1 Monroe Street over I-70 (All N. Span & 1/2 S. Span) Lil.III.FLS.A1.Ph1.2.3.1.3 Substructure I.II.III.FLS.A1.Ph1.2.3.1.3.A1 Abutment 3 LII.III.FLS.A1.Ph1.2.3.1.3.P2 Pier 2 I.II.III.FLS.A1.Ph1.2.3.1.3.A3 Abutment 1 I.II.III.FLS.A1.Ph1.2.3.1.4 Superstructure Spans 1 & 2 I.II.III.FLS.A1.Ph1.ST3 I.II.III.FLS.A1.Ph1.ST3.S1 Segment 1 - Brighton Blvd to York St. - (Sta 2000+00 to Sta 2025+50) I.II.III.FLS.A1.Ph1.ST3.S1.BBLVD SB Brighton Blvd. Reconstruction I.II.III.FLS.A1.Ph1.ST3.S2 Segment 2 - E. of York St. to Fillmore St - (Sta 2025+50 to Sta 2042+00) I.II.III.FLS.A1.Ph1.ST3.S2.4 Segment 2 - E. of York St. to Fillmore St - (Sta 2025+50 to Sta 2042+00) I.II.III.FLS.A1.Ph1.ST3.S2.4.1 Station 2025+50 to Station 2027+50 🖶 I.II.III.FLS.A1.Ph1.ST3.S2.1 Station 2026+00 to Station 2029+00 I.II.III.FLS.A1.Ph1.ST3.S2.2 York St. Bridge over I-70 (All of Span 2 and 1/2 of Span 1) - East Half I.II.III.FLS.A1.Ph1.ST3.S2.2.1 Substructure I.II.III.FLS.A1.Ph1.ST3.S2.2.1. Abutment 3 I.II.III.FLS.A1.Ph1.ST3.S2.2.1. Pier 2 I.II.III.FLS.A1.Ph1.ST3.S2.2.1. Abutment 1 LII.III.FLS.A1.Ph1.ST3.S2.2.2 Superstructure - Spans 1 & 2 I.II.III.FLS.A1.Ph1.ST3.S2.9 46th Avenue N. Overhang - York St. to Josephine St.

31-May-17 01:34

WBS Code **WBS Name** I.II.III.FLS.A1.Ph1.ST3.S2.9.W3 Straddle Bent W3 I.II.III.FLS.A1.Ph1.ST3.S2.9.W2 Straddle Bent W2 🖶 I.II.III.FLS.A1.Ph1.ST3.S2.9.W1 Straddle Bent W1 I.II.III.FLS.A1.Ph1.ST3.S2.9.2 Superstructure Spans 1 & 2 I.II.III.FLS.A1.Ph1.ST3.S2.3 Josephine St. I.II.III.FLS.A1.Ph1.ST3.S2.10 Josephine St. Bridge over I-70 I.II.III.FLS.A1.Ph1.ST3.S2.10.1 Substructure I.II.III.FLS.A1.Ph1.ST3.S2.10. Abutment 3 I.II.III.FLS.A1.Ph1.ST3.S2.10. I.II.III.FLS.A1.Ph1.ST3.S2.10. Abutment 1 LII.III.FLS.A1.Ph1.ST3.S2.10.2 Superstructure Spans 1 & 2 I.II.III.FLS.A1.Ph1.ST3.S3 Segment 3 - Fillmore St. to Dahlia St. - (Sta 2042+00 to Sta 2085+00) I.II.III.FLS.A1.Ph1.ST3.S3.9 46th Avenue N. Overhang - Clayton St. to Fillmore St. LII.III.FLS.A1.Ph1.ST3.S3.9.E3 Straddle Bent E3 🖶 I.II.III.FLS.A1.Ph1.ST3.S3.9.E2 Straddle Bent E2 I.II.III.FLS.A1.Ph1.ST3.S3.9.E1 Straddle Bent E1 I.II.III.FLS.A1.Ph1.ST3.S3.9.2 Superstructure Spans 1 & 2 I.II.III.FLS.A1.Ph1.ST3.S3.1 46th Avenue N. Overhang - Fillmore St. to Milwaukee St. I.II.III.FLS.A1.Ph1.ST3.S3.1.E6 Straddle Bent E6 I.II.III.FLS.A1.Ph1.ST3.S3.1.E5 Straddle Bent E5 I.II.III.FLS.A1.Ph1.ST3.S3.1.E4 Straddle Bent E4 LII.III.FLS.A1.Ph1.ST3.S3.1.2 Superstructure Spans 1 & 2 I.II.III.FLS.A1.Ph1.ST3.S3.2 Construct Temp 46th Ave S. Detour - Clayton St. to Milwaukee St. I.II.III.FLS.A1.Ph1.ST3.S3.4 Modify WB I-70 Detour On-Ramp from Steele St./Vasquez Blvd. LII.III.FLS.A1.Ph1.ST3.S3.13 Station 2042+00 to Station 2044+50 I.II.III.FLS.A1.Ph1.ST3.S3.12 Fillmore St. Bridge over I-70 - Station 2044+50 to Station 2045+00 I.II.III.FLS.A1.Ph1.ST3.S3.12.1 Substructure I.II.III.FLS.A1.Ph1.ST3.S3.12. I.II.III.FLS.A1.Ph1.ST3.S3.12. Pier 2 I.II.III.FLS.A1.Ph1.ST3.S3.12. Abutment 1 I.II.III.FLS.A1.Ph1.ST3.S3.12.2 Superstructure Spans 1 & 2 🖶 I.II.III.FLS.A1.Ph1.ST3.S3.3 Station 2045+00 to Station 2051+50 I.II.III.FLS.A1.Ph1.ST3.S3.6 Construct NB Colorado Blvd. to WB I-70 Temp On-Ramp 🖶 I.II.III.FLS.A1.Ph1.ST3.S3.5 Construct SB Colorado Blvd. to EB I-70 Temp On-Ramp I.II.III.FLS.A1.Ph1.4 I.II.III.FLS.A1.Ph1.4.3 Segment 3 - Fillmore St. to Dahlia St. - (Sta 2042+00 to Sta 2085+00) LII.III.FLS.A1.Ph1.4.3.46s 46th Avenue North Reconstruction - Monroe St. to Colorado Blvd. 1.II.III.FLS.A1.Ph1.4.3.1 Monroe Street 🖶 I.II.III.FLS.A1.Ph1.4.3.3 Garfield St. / Cul-de-sac 🖶 I.II.III.FLS.A1.Ph1.4.3.17 Colorado Blvd (West Half) - Station 2077+50 to Station 2078+50 🖶 I.II.III.FLS.A1.Ph1.4.3.17.1 Drainage Ponds I.II.III.FLS.A1.Ph1.4.3.2 Colorado Blvd. Bridge - (West Half) 🖶 I.II.III.FLS.A1.Ph1.4.3.2.1 Substructure I.II.III.FLS.A1.Ph1.4.3.2.1.A3 Abutment 3 I.II.III.FLS.A1.Ph1.4.3.2.1.2 Pier 2 📇 I.II.III.FLS.A1.Ph1.4.3.2.1.A1 Abutment 1 I.II.III.FLS.A1.Ph1.4.3.2.2 Superstructure - Spans 1 & 2 I.II.III.FLS.A1.Ph1.4.3.7 Station 2080+00 to Station 2085+00 🖶 I.II.III.FLS.A1.Ph1.4.3.7.3 North Span 🖶 I.II.III.FLS.A1.Ph1.4.3.46s1 WB I-70/Stapleton Drive North Exit Ramp to Colorado Blvd. I.II.III.FLS.A1.Ph1.5 I.II.III.FLS.A1.Ph1.5.2 Segment 1 - Brighton Blvd to York St. - (Sta 2000+00 to Sta 2025+50) 🖶 I.II.III.FLS.A1.Ph1.5.2.9 46th Avenue North - High St. to Gaylord St. 📇 I.II.III.FLS.A1.Ph1.5.2.2 Station 2006+00 to Station 2016+00 📇 I.II.III.FLS.A1.Ph1.5.2.4 Station 2018+00 to Station 2020+00

		31-May-17 01:34		
WBS Code	WBS Name			
I.II.III.FLS.A1.Ph1.5.2.5	Station 2016+00 to Station 2018+00			
I.II.III.FLS.A1.Ph1.5.2.3	Station 2020+00 to Station 2022+50			
I.II.III.FLS.A1.Ph1.5.2.6	Station 2022+50 to Station 2025+50			
I.II.III.FLS.A1.Ph1.5.2.1	Construct - I-70 WB Bridge Over Brighton Blvd. 9	Street (North 1/3rd)		
I.II.III.FLS.A1.Ph1.5.2.1.1	Substructure			
I.II.III.FLS.A1.Ph1.5.2.1	1.A1 West Abutment			
I.II.III.FLS.A1.Ph1.5.2.1				
I.II.III.FLS.A1.Ph1.5.2.1	1.A3 East Abutment			
I.II.III.FLS.A1.Ph1.5.2.1.2	Superstructure			
I.II.III.FLS.A1.Ph1.5.1	Segment 2 - E. of York St. to Fillmore St - (Sta 20	25+50 to Sta 2042+00)		
I.II.III.FLS.A1.Ph1.5.1.2	Construct York St. Bridge (West Half) - Station 20	025+50 to Station 2026+00		
I.II.III.FLS.A1.Ph1.5.1.2.1	Substructure			
	1.A1 Abutment 3			
I.II.III.FLS.A1.Ph1.5.1.2	1.P2 Pier 2			
I.II.III.FLS.A1.Ph1.5.1.2				
I.II.III.FLS.A1.Ph1.5.1.2.2	Superstructure - Spans 1 & 2			
I.II.III.FLS.A1.Ph1.5.1.3	46th Avenue North - York St. to Gaylord St.			
I.II.III.FLS.A1.Ph1.5.1.1	Station 2030+00 to Station 2032+00			
I.II.III.FLS.A1.Ph1.5.1.1.1	North Span			
I.II.III.FLS.A1.Ph1.5.1.1.2	South Span	umbino Ct		
I.II.III.FLS.A1.Ph1.5.1.9	46th Avenue N. Overhang - Josephine St. to Coll Straddle Bent W4	unibilie St.		
I.II.III.FLS.A1.Ph1.5.1.9.W				
I.II.III. ES.A1.FI11.5.1.9.W				
I.II.III.FLS.A1.Ph1.5.1.9.2	Superstructure Spans 1 & 2			
I.II.III.FLS.A1.Ph1.5.1.8	Station 2036+26 to Station 2040+66 (Cover Secti	on) - 11b		
I.II.III.FLS.A1.Ph1.5.1.8.1	North Span	,		
I.II.III.FLS.A1.Ph1.5.1.8.2	South Span			
I.II.III.FLS.A1.Ph1.5.1.8.4	Cover/Deck			
I.II.III.FLS.A1.Ph1.5.1.4	Station 2033+00 to Station 2036+26 (Cover Secti	Station 2033+00 to Station 2036+26 (Cover Section) - 11a		
I.II.III.FLS.A1.Ph1.5.1.4.6	North Span			
I.II.III.FLS.A1.Ph1.5.1.4	6.3 North Span			
I.II.III.FLS.A1.Ph1.5.1.4.7	South Span			
	7.1 South Span			
I.II.III.FLS.A1.Ph1.5.1.4.4	Cover/Deck			
I.II.III.FLS.A1.Ph1.5.1.10	46th North - Over Cover - Station 2033+00 to Sta	ation 2040+50		
I.II.III.FLS.A1.Ph1.5.1.13	Station 2041+50 to Station 2042+00			
I.II.III.FLS.A1.Ph1.5.1.13.N				
I.II.III.FLS.A1.Ph1.5.1.7	Plenum & Ventilation Plant Room			
I.II.III.FLS.A1.Ph1.5.1.7.1	1st 120' Cast-in-Place			
I.II.III.FLS.A1.Ph1.5.1.7.2	2nd 100' Cast-in-Place			
I.II.III.FLS.A1.Ph1.5.1.7.3	3rd 100' Cast-in-Place			
I.II.III.FLS.A1.Ph1.5.1.7.4	4th 100' Cast-in-Place			
I.II.III.FLS.A1.Ph1.5.1.7.5		5th 100' Cast-in-Place		
I.II.III.FLS.A1.Ph1.5.1.7.6		6th 100' Cast-in-Place		
I.II.III.FLS.A1.Ph1.5.1.7.8	7th 100' Cast-in-Place 8th 100' Cast-in-Place			
I.II.III.FLS.A1.Ph1.5.1.7.9	9th 100' Cast-in-Place 9th 100' Cast-in-Place			
I.II.III.FLS.A1.Ph1.5.1.7.10	Last 100' Cast-in-Place			
I.II.III.FLS.A1.Ph1.5.1.7.11	Plant / Ventilation Room			
I.II.III.FLS.A1.Ph1.5.3	Segment 3 - Fillmore St. to Dahlia St (Sta 2042+00 to Sta 2085+00)			
I.II.III.FLS.A1.Ph1.5.3.15	WB I-70 On-Ramp from Steele St/Vasquez Blvd.			
I.II.III.FLS.A1.Ph1.5.3.1	Station 2045+00 to Station 2051+50			
I.II.III.FLS.A1.Ph1.5.3.13	Station 2051+50 to Station 2054+00			
I.II.III.FLS.A1.Ph1.5.3.2	Station 2054+00 to Station 2060+00			
	Page 88 of 135	© Oracle Corporation		
1	. 250 00 0. 100	S Stadio Scriptiation		



WBS Code WBS Name 31-May-17 01:34

WBS Name 1.III.III.FLS.A1.Ph2.1.4.1.1.A1 Abutment 3

 I.II.III.FLS.A1.Ph2.1.4.1.2
 Superstructure

 I.II.III.FLS.A1.Ph2.1.4.5
 Station 2066+00 to Station 2072+00

 I.II.III.FLS.A1.Ph2.1.4.6
 Station 2072+00 to Station 2077+50

 I.II.III.FLS.A1.Ph2.1.4.7
 Station 2080+00 to Station 2088+00

L.II.III.FLS.A1.Ph2.1.4.7.2 South Span

LII.III.FLS.A1.Ph2.2 Stage 2

I.II.III.FLS.A1.Ph2.2.1 Segment 3 - Fillmore St. to Dahlia St. - (Sta 2042+00 to Sta 2085+00)

I.II.III.FLS.A1.Ph2.2.1.46s Begin EB I-70 Off-ramp to Colorado Blvd.

I.II.III.FLS.A1.Ph2.3 Stage

📇 I.II.III.FLS.A1.Ph2.3.2 Segment 1 - Brighton Blvd to York St. - (Sta 2000+00 to Sta 2025+50)

I.II.III.FLS.A1.Ph2.3.2.2 Station 2006+00 to Station 2016+00

I.II.III.FLS.A1.Ph2.3.2.1 Construct - I-70 EB On-ramp from Brighton Blvd.

I.II.III.FLS.A1.Ph2.3.2.1.1 Drainage Ponds

I.II.III.FLS.A1.Ph2.3.2.3 Construct - I-70 EB Bridge Over Brighton Blvd. (Complete)

I.II.III.FLS.A1.Ph2.3.2.3.1 Substructure
I.II.III.FLS.A1.Ph2.3.2.3.1.A1 West Abutment
I.II.III.FLS.A1.Ph2.3.2.3.1.2 Pier 2

I.II.III.FLS.A1.Ph2.3.2.3.1.A3 East Abutment III.III.FLS.A1.Ph2.3.2.3.2 Superstructure

LII.III.FLS.A1.Ph2.3.2.46s1 46th Avenue South Reconstruction - Brighton St. to York St.

🔁 I.II.III.FLS.A1.Ph2.3.1 Segment 2 - E. of York St. to Fillmore St - (Sta 2025+50 to Sta 2042+00)

I.II.III.FLS.A1.Ph2.3.1.1 York St. - 46th Avenue South to 45th

I.II.III.FLS.A1.Ph2.3.1.1.1 Drainage York St. to UPRR

I.II.III.FLS.A1.Ph2.3.1.1.1.1 1st 120' Cast-in-Place

I.II.III.FLS.A1.Ph2.3.1.46s1 46th Avenue South Reconstruction - York St. to Fillmore St.

LII.III.FLS.A1.Ph2.3.1.46s1.1 Columbine St. Clayton St.

📇 I.II.III.FLS.A1.Ph2.3.4 Segment 3 - Fillmore St. to Dahlia St. - (Sta 2042+00 to Sta 2085+00)

I.II.III.FLS.A1.Ph2.3.4.2 Station 2072+00 to Station 2077+50

1.II.III.FLS.A1.Ph2.3.4.46s2 46th Avenue South Reconstruction - Fillmore St. to Steele St.

 I.II.III.FLS.A1.Ph2.3.4.46s2.1
 Fillmore St.

 Cook St.
 Cook St.

 I.II.III.FLS.A1.Ph2.3.4.46s2.3
 Milwaukee St.

 I.II.III.FLS.A1.Ph2.3.4.46s2.2
 Jackson St.

I.II.III.FLS.A1.Ph2.3.4.1 Station 2077+50 to Station 2088+00

I.II.III.FLS.A1.Ph2.3.4.46s1 46th Avenue South Reconstruction - Steele St. to Monroe St.

I.II.III.FLS.A1.Ph2.3.4.46s3 Complete EB I-70 Off-ramp to Steele St.
Complete EB I-70 Off-ramp to Colorado Bivd.

I.II.III.FLS.A1.Ph2.3.4.46s 46th Avenue South Reconstruction - Monroe St. to Colorado Blvd.

 I.II.III.FLS.A2
 Area 2 - Dahlia St to Sand Creek Bridge - Sta 2085+00 to 2192+37.89 (2.01 miles)

 I.II.III.FLS.A2.Ph1
 Phase 1

 I.II.III.FLS.A2.Ph1.Stg1
 Stage 1

I.II.III.FLS.A2.Ph1.Stg1.N
Temp MOT work on N. Stapleton Road
I.II.III.FLS.A2.Ph1.Stg1.S
Temp MOT work on S. Stapleton Road
Temp MOT work in I-70 Center Median

I.II.III.FLS.A2.Ph1.Stg2 Stage 2

I.II.III.FLS.A2.Ph1.Stg2.1 Stapleton Drive North

 I.II.III.FLS.A2.Ph1.Stg2.1.N1
 N. Stapleton Road (Sta 2085+00 to Sta 2104+00)

 I.II.III.FLS.A2.Ph1.Stg2.1.N2
 N. Stapleton Road (Sta 2104+00 to Sta 2131+00)

 I.II.III.FLS.A2.Ph1.Stg2.1.N2
 N. Stapleton Road (Sta 2131+00 to Sta 2157+50)

 I.II.III.FLS.A2.Ph1.Stg2.1.N3
 N. Stapleton Road (Sta 2157+50 to Sta 2184+00)

I.II.III.FLS.A2.Ph1.Stg2.2 Stapleton Drive South

I.II.III.FLS.A2.Ph1.Stg2.2.S1
S. Stapleton Road (Sta 2085+00 to Sta 2104+00)
S. Stapleton Road (Sta 2104+00 to Sta 2131+00)

31-May-17 01:34 WBS Code **WBS Name** I.II.III.FLS.A2.1.Stg4.CON2.4.3 East Abutment I.II.III.FLS.A2.1.Stg4.CON2.5 Superstructure I.II.III.FLS.A2.1.Stg4.QBC Construct - I-70 WB Bridge Over Quebec Street (Outside) I.II.III.FLS.A2.1.Stg4.QBC.4 Substructure I.II.III.FLS.A2.1.Stg4.QBC.4.1 West Abutment I.II.III.FLS.A2.1.Stg4.QBC.4.2 Pier 2 I.II.III.FLS.A2.1.Stg4.QBC.4.3 East Abutment I.II.III.FLS.A2.1.Stg4.QBC.5 Superstructure I.II.III.FLS.A2.1.Stg4.QBC1 Construct - I-70 EB Bridge Over Quebec Street (Outside) I.II.III.FLS.A2.1.Stg4.QBC1.4 Substructure I.II.III.FLS.A2.1.Stg4.QBC1.4.1 West Abutment I.II.III.FLS.A2.1.Stg4.QBC1.4.2 Pier 2 I.II.III.FLS.A2.1.Stg4.QBC1.4.3 East Abutment I.II.III.FLS.A2.1.Stg4.QBC1.5 Superstructure I.II.III.FLS.A2.2 Phase 3 I.II.III.FLS.A2.2.1 Stage 1 I.II.III.FLS.A2.2.1.WB1 Westbound I.II.III.FLS.A2.2.1.2 Construct Quebec St. (Outside lanes) I.II.III.FLS.A2.2.1.EB Eastbound I-70 🖶 I.II.III.FLS.A2.2.1.EB1 Eastbound 🖶 I.II.III.FLS.A2.2.1.WB Westbound I-70 🖶 I.II.III.FLS.A2.2.1.DAH Construct - I-70 EB Center Bridge Over Dahlia Street 1.II.III.FLS.A2.2.1.DAH.4 Substructure 🖶 I.II.III.FLS.A2.2.1.DAH.4.1 West Abutment 🖶 I.II.III.FLS.A2.2.1.DAH.4.3 East Abutment I.II.III.FLS.A2.2.1.DAH.2 Superstructure I.II.III.FLS.A2.2.1.HLY Construct - I-70 WB Center Bridge Over Holly Street LII.III.FLS.A2.2.1.HLY.4 Substructure 🖶 I.II.III.FLS.A2.2.1.HLY.4.1 West Abutment 🖶 I.II.III.FLS.A2.2.1.HLY.4.3 East Abutment I.II.III.FLS.A2.2.1.HLY.2 Superstructure I.II.III.FLS.A2.2.1.QBC Construct - I-70 EB & WB Bridge Over Quebec Street (Center Section) I.II.III.FLS.A2.2.1.QBC.4 Substructure 📥 I.II.III.FLS.A2.2.1.QBC.4.1 West Abutment I.II.III.FLS.A2.2.1.QBC.4.2 Pier 2 I.II.III.FLS.A2.2.1.QBC.4.3 East Abutment I.II.III.FLS.A2.2.1.QBC.2 Superstructure I.II.III.FLS.A2.2.1.MNC1 Construct - I-70 EB & WB Bridge Over RIRR (Center Section) 1.II.III.FLS.A2.2.1.MNC1.4 Substructure 🖶 I.II.III.FLS.A2.2.1.MNC1.4.1 West Abutment 🖶 I.II.III.FLS.A2.2.1.MNC1.4.3 East Abutment I.II.III.FLS.A2.2.1.MNC1.2 Superstructure I.II.III.FLS.A2.2.2 Stage 2 I.II.III.FLS.A2.2.2.17 Construct Quebec St. (Inside lanes) I.II.III.FLS.A3 Area 3 - Sand Creek Bridge to West of Havana St. - (Sta 2196+00 to Sta 2270+89.00) 📇 I.II.III.FLS.A3.KPM Key Area Milestones 🖶 I.II.III.FLS.A3.UTL Utilities I.II.III.FLS.A3.UTL.ar01 Area 3 Sta 2196+00 to Sta 2270+89.00 🖶 I.II.III.FLS.A3.UTL.ar01.1 I.II.III.FLS.A3.UTL.ar01.2 **Elect Power** I.II.III.FLS.A3.UTL.ar01.4 Water Lines - U/G 🖶 I.II.III.FLS.A3.UTL.ar01.5 OIL & GAS Lines - U/G Right of Way - Area 3 Sta 2196+00 TO Sta 2270+89.00 (0.00 miles) I.II.III.FLS.A3.ROW 📇 I.II.III.FLS.A3.ROW.PREP **ROW Site Preparation**

Procurement

🖶 I.II.III.FLS.A3.PRO

		31-May-17 01:34		
WBS Code	WBS Name			
I.II.III.FLS.A3.PRO.AR3	Area 3 - Sta 2196+00 to Sta 2270+89.00			
I.II.III.FLS.A3.Ph1	Phase 1			
I.II.III.FLS.A3.Ph1.Stg1	Stage 1			
I.II.III.FLS.A3.Ph1.Stg1.WB	Westbound I-70 Outside			
I.II.III.FLS.A3.Ph1.Stg1.EB	Eastbound I-70 Outside			
I.II.III.FLS.A3.Ph1.Stg2	Stage 2			
I.II.III.FLS.A3.Ph1.Stg2.WB	Westbound I-70 Outside			
I.II.III.FLS.A3.Ph1.Stg2.EB	Eastbound I-70 Outside	Eastbound I-70 Outside		
I.II.III.FLS.A3.Ph1.Stg2.RW	Retaining Walls	Retaining Walls		
I.II.III.FLS.A3.Ph1.BR	Area 3 - EB I-270 Bridge Over I-70	Area 3 - EB I-270 Bridge Over I-70		
I.II.III.FLS.A3.Ph1.BR.1	EB I-270 over I-70	EB I-270 over I-70		
I.II.III.FLS.A3.Ph1.BR.1.1	Substructure			
I.II.III.FLS.A3.Ph1.BR.1.1				
I.II.III.FLS.A3.Ph1.BR.1.2	Superstructure			
I.II.III.FLS.A3.Ph1.BR.1.2				
I.II.III.FLS.A3.Ph1.BR.1.2	•			
I.II.III.FLS.A3.Ph1.BR.1.2	•			
I.II.III.FLS.A3.Ph1.BR.1.2	•			
I.II.III.FLS.A3.Ph1.BR.1.2				
I.II.III.FLS.A3.Ph1.Stg3	Stage 3 Westbound I-70 Outside			
I.II.III.FLS.A3.Ph1.Stg3.EB	Eastbound I-70 Outside			
I.II.III.FLS.A3.Ph2	Phase 2			
I.II.III.FLS.A3.Ph2.1	Stage 1			
I.II.III.FLS.A3.Ph2.1.WB	Westbound I-70 Inside			
I.II.III.FLS.A3.Ph2.1.EB	Eastbound I-70 Inside			
I.II.III.FLS.A4	Area 4 - West of Havana St. to East of Havana	St (Sta 2272+00 to Sta 2307+00)		
I.II.III.FLS.A4.KPM	Key Area Milestones	(
I.II.III.FLS.A4.UTL	Utilities			
I.II.III.FLS.A4.UTL.ar01	Area 4 Sta 2272+00 to 2307+00			
I.II.III.FLS.A4.UTL.ar01.1	Telecom			
I.II.III.FLS.A4.UTL.ar01.2	Elect Power			
I.II.III.FLS.A4.UTL.ar01.4	Water Lines - U/G			
I.II.III.FLS.A4.UTL.ar01.5	OIL & GAS Lines - U/G			
I.II.III.FLS.A4.ROW	Right of Way - Area 4 Sta 2272+00 TO Sta 2307	(+00 (0.00 miles)		
I.II.III.FLS.A4.ROW.PREP	ROW Site Preparation			
I.II.III.FLS.A4.PRO	Procurement			
I.II.III.FLS.A4.PRO.AR4	Area 4 - Sta 2272+00 to Sta 2307+00			
I.II.III.FLS.A4.Ph1	Phase 1			
I.II.III.FLS.A4.Ph1.Stg1	Stage 1			
I.II.III.FLS.A4.Ph1.Stg1.WB	Westbound I-70 Outside			
I.II.III.FLS.A4.Ph1.Stg1.EB	Eastbound I-70 Outside			
I.II.III.FLS.A4.Ph1.Stg2	Stage 2			
I.II.III.FLS.A4.Ph1.Stg2.WB	Westbound I-70 Outside			
I.II.III.FLS.A4.Ph1.Stg2.EB	Eastbound I-70 Outside			
I.II.III.FLS.A4.Ph1.Stg3	Stage 3			
I.II.III.FLS.A4.Ph1.Stg3.WB	Westbound I-70 Outside			
I.II.III.FLS.A4.Ph1.Stg3.EB	Eastbound I-70 Outside			
I.II.III.FLS.A4.Ph2		Phase 2		
I.II.III.FLS.A4.Ph2.Stg1	Stage 1			
I.II.III.FLS.A4.Ph2.Stg1.WB	Westbound I-70 Inside			
	Page 93 of 135	© Oracle Corporation		
<u> </u>	1			

		31-May-17 01:34
WBS Code	WBS Name	
I.II.III.FLS.A4.Ph2.Stg1.EB	Eastbound I-70 Inside	
I.II.III.FLS.A5	Area 5 - East of Peoria St. to Chambers Road - (Sta 2307+00 to Sta 2448+43.00)
I.II.III.FLS.A5.KPM	Key Area Milestones	Sta 2007 00 to Sta 2770 10000)
I.II.III.FLS.A5.UTL	Utilities	
I.II.III.FLS.A5.UTL.ar01	Area 5 Sta 2307+00 to Sta 2448+43.00	
I.II.III.FLS.A5.UTL.ar01.1	Telecom	
I.II.III.FLS.A5.UTL.ar01.2	Elect Power	
I.II.III.FLS.A5.UTL.ar01.4	Water Lines - U/G	
_	OIL & GAS Lines - U/G	
I.II.III.FLS.A5.UTL.ar01.5		+42.00 (0.00 miles)
I.II.III.FLS.A5.ROW	Right of Way - Area 5 Sta 2307+00 TO Sta 2448+	r45.00 (0.00 ITIIIes)
I.II.III.FLS.A5.ROW.PREP	ROW Site Preparation	
I.II.III.FLS.A5.PRO	Procurement	
I.II.III.FLS.A5.PRO.AR5	Area 5 - Sta 2307+00 to Sta 2448+43.00	
I.II.III.FLS.A5.Ph1	Phase 1	
I.II.III.FLS.A5.Ph1.Stg1	Stage 1	
I.II.III.FLS.A5.Ph1.Stg1.WB	Westbound I-70 Outside	
I.II.III.FLS.A5.Ph1.Stg1.EB	Eastbound I-70 Outside	
I.II.III.FLS.A5.Ph1.Stg2	Stage 2	
I.II.III.FLS.A5.Ph1.Stg2.WB	Westbound I-70 Outside	
I.II.III.FLS.A5.Ph1.Stg2.EB	Eastbound I-70 Outside	
I.II.III.FLS.A5.Ph1.Stg2.RW	Retaining Walls	
I.II.III.FLS.A5.Ph1.BR1	I-70 WB Bridge Widening over Peoria Street	
I.II.III.FLS.A5.Ph1.BR1.1	Substructure	
I.II.III.FLS.A5.Ph1.BR1.1.2	Pier 2	
I.II.III.FLS.A5.Ph1.BR1.1.3	Abutment 3	
I.II.III.FLS.A5.Ph1.BR1.1.1	Abutment 1	
	Superstructure	
I.II.III.FLS.A5.Ph1.BR1.2.1	Span 1	
I.II.III.FLS.A5.Ph1.BR1.2.2	Span 2	
I.II.III.FLS.A5.Ph1.BR1.2.3	Deck Finishes	
I.II.III.FLS.A5.Ph1.BR2	I-70 EB Bridge Widening over Peoria Street	
I.II.III.FLS.A5.Ph1.BR2.1	Substructure	
I.II.III.FLS.A5.Ph1.BR2.1.3	Abutment 3	
I.II.III.FLS.A5.Ph1.BR2.1.1	Abutment 1	
I.II.III.FLS.A5.Ph1.BR2.1.2	Pier 2	
I.II.III.FLS.A5.Ph1.BR2.2	Superstructure	
I.II.III.FLS.A5.Ph1.BR2.2.1	Span 1	
_	•	
I.II.III.FLS.A5.Ph1.BR2.2.2	Span 2	
I.II.III.FLS.A5.Ph1.BR2.2.3	Deck Finishes	
I.II.III.FLS.A5.Ph1.Stg3	Stage 3	
I.II.III.FLS.A5.Ph1.Stg3.WB	Westbound I-70 Outside	
I.II.III.FLS.A5.Ph1.Stg3.EB	Eastbound I-70 Outside	
I.II.III.FLS.A5.Ph1.Stg3.SB	I-225 Southbound Widening	
I.II.III.FLS.A5.Ph2	Phase 2	
I.II.III.FLS.A5.Ph2.Stg1	Stage 1	
I.II.III.FLS.A5.Ph2.Stg1.WB	Westbound I-70 Inside	
I.II.III.FLS.A5.Ph2.Stg1.EB	Eastbound I-70 Inside	
I.II.III.FLS.A5.Ph2.Stg1.PS	Peoria Street Widening	
I.II.III.FLS.A5.Ph2.Stg1.3	I-70 Center Lane Bridge over Peoria Street	
I.II.III.FLS.A5.Ph2.Stg1.3.1	Substructure	
I.II.III.FLS.A5.Ph2.Stg1.3.1.3	Abutment 3	
I.II.III.FLS.A5.Ph2.Stg1.3.1.1	Abutment 1	
I.II.III.FLS.A5.Ph2.Stg1.3.1.2	Pier 2	
I.II.III.FLS.A5.Ph2.Stg1.3.2	Superstructure	
I.II.III.FLS.A5.Ph2.Stg1.3.2.1	Span 1	
	Page 94 of 135	© Oracle Corporation
		1

31-May-17 01:34 WBS Code **WBS Name** I.II.III.FLS.A5.Ph2.Stg1.3.2.2 Span 2 I.II.III.FLS.A5.Ph2.Stg1.3.2.3 Deck Finishes 📥 I.II.III.CVR Deck Covr Park Plans LII.III.CVR.A1 Area 1 - Brighton Blvd to Dahlia St.- Sta 2000+00 to 2085+00 (1.61 miles) I.II.III.CVR.A1.Ph1 Phase 1 I.II.III.CVR.A1.Ph1.1 Stage 1 I.II.III.CVR.A1.Ph1.1.1 Segment 1 - Brighton Blvd to York St. - (Sta 2000+00 to Sta 2025+50) LII.III.CVR.A1.Ph1.1.1.2 Construct NB Brighton Blvd. Detour I.II.III.CVR.A1.Ph1.1.2 Segment 2 - E. of York St. to Fillmore St - (Sta 2025+50 to Sta 2042+00) LII.III.CVR.A1.Ph1.1.2.2 46th Ave S. Utilities - York St. to Columbine St. Sanitary Sewer LII.III.CVR.A1.Ph1.1.2.5 46th Ave S. Utilities - Columbine St. to Clayton St. - Sanitary Sewer I.II.III.CVR.A1.Ph1.1.2.10 Clayton St. Bridge over I-70 (Double Shifted) LII.III.CVR.A1.Ph1.1.2.10.1 Substructure I.II.III.CVR.A1.Ph1.1.2.10.1.A3 Abutment 3 LII.III.CVR.A1.Ph1.1.2.10.1.2 I.II.III.CVR.A1.Ph1.1.2.10.1.A1 Abutment 1 LII.III.CVR.A1.Ph1.1.2.10.2 Superstructure I.II.III.CVR.A1.Ph1.1.2.3 Utilities @ Clayton St. Bridge I.II.III.CVR.A1.Ph1.1.3 Segment 3 - Fillmore St. to Dahlia St. - (Sta 2042+00 to Sta 2085+00) I.II.III.CVR.A1.Ph1.1.3.555 Construct Steele St./Vasquez Blvd. Detour I.II.III.CVR.A1.Ph1.1.3.1 Construct WB I-70 Detour On-Ramp from Steele St./Vasquez Blvd. 🖶 I.II.III.CVR.A1.Ph1.1.3.10 46th North - Jackson St. to Colorado Blvd. I.II.III.CVR.A1.Ph1.1.3.9 46th North - Steele/ Vasquez to Jackson St. I.II.III.CVR.A1.Ph1.2 I.II.III.CVR.A1.Ph1.2.1 Segment 1 - Brighton Blvd to York St. - (Sta 2000+00 to Sta 2025+50) I.II.III.CVR.A1.Ph1.2.1.BBLVD NB Brighton Blvd. Reconstruction I.II.III.CVR.A1.Ph1.2.2 Segment 2 - E. of York St. to Fillmore St - (Sta 2025+50 to Sta 2042+00) LII.III.CVR.A1.Ph1.2.2.3 Construct York St. Detour 🖶 I.II.III.CVR.A1.Ph1.2.2.1 46th Ave S. Utilities - York St. to Columbine St. I.II.III.CVR.A1.Ph1.2.2.1.1 Storm Drain I.II.III.CVR.A1.Ph1.2.2.5 46th Ave S. Utilities - Columbine St. to Clayton St. 🖶 I.II.III.CVR.A1.Ph1.2.2.5.1 Storm Drain I.II.III.CVR.A1.Ph1.2.2.10 Columbine St. Bridge over I-70 (Double Shifted) I.II.III.CVR.A1.Ph1.2.2.10.1 Substructure I.II.III.CVR.A1.Ph1.2.2.10.1.A1 Abutment 3 I.II.III.CVR.A1.Ph1.2.2.10.1.2 I.II.III.CVR.A1.Ph1.2.2.10.1.A3 Abutment 1 I.II.III.CVR.A1.Ph1.2.2.10.2 Superstructure Spans 1 & 2 🖶 I.II.III.CVR.A1.Ph1.2.2.4 Utilities @ Columbine St. Bridge I.II.III.CVR.A1.Ph1.2.3 Segment 3 - Fillmore St. to Dahlia St. - (Sta 2042+00 to Sta 2085+00) 🖶 I.II.III.CVR.A1.Ph1.2.3.4 Steele/Vasquez St. (Roadway Only) LII.III.CVR.A1.Ph1.2.3.3 Steele/Vasquez St. Bridge over I-70 I.II.III.CVR.A1.Ph1.2.3.3.1 Substructure LII.III.CVR.A1.Ph1.2.3.3.1.A1 Abutment 3 I.II.III.CVR.A1.Ph1.2.3.3.1.P2 I.II.III.CVR.A1.Ph1.2.3.3.1.A3 Abutment 1 I.II.III.CVR.A1.Ph1.2.3.3.2 Superstructure 🖶 I.II.III.CVR.A1.Ph1.2.3.2 Cook St. over I-70 (All N. Span & 1/2 S. Span) I.II.III.CVR.A1.Ph1.2.3.2.1 Substructure I.II.III.CVR.A1.Ph1.2.3.2.1.A1 Abutment 3 I.II.III.CVR.A1.Ph1.2.3.2.1.2 Pier 2 I.II.III.CVR.A1.Ph1.2.3.2.1.A3 Abutment 1 LII.III.CVR.A1.Ph1.2.3.2.2 Superstructure

BNSF Railroad over I-70

Substructure

I.II.III.CVR.A1.Ph1.2.3.10

I.II.III.CVR.A1.Ph1.2.3.10.1

I.II.III.CVR.A1.Ph1.2.3.10.1.A3 Abutment 3 I.II.III.CVR.A1.Ph1.2.3.10.1.2 Pier 2 I.II.III.CVR.A1.Ph1.2.3.10.1.A1 Abutment 1 LII.III.CVR.A1.Ph1.2.3.10.2 Superstructure Spans 1 & 2 🖶 I.II.III.CVR.A1.Ph1.2.3.1 Monroe Street over I-70 (All N. Span & 1/2 S. Span) I.II.III.CVR.A1.Ph1.2.3.1.3 Substructure I.II.III.CVR.A1.Ph1.2.3.1.3.A1 Abutment 3 LII.III.CVR.A1.Ph1.2.3.1.3.P2 Pier 2 I.II.III.CVR.A1.Ph1.2.3.1.3.A3 Abutment 1 I.II.III.CVR.A1.Ph1.2.3.1.4 Superstructure Spans 1 & 2 I.II.III.CVR.A1.Ph1.ST3 Stage 3 I.II.III.CVR.A1.Ph1.ST3.S1 Segment 1 - Brighton Blvd to York St. - (Sta 2000+00 to Sta 2025+50) I.II.III.CVR.A1.Ph1.ST3.S1.BBLVD SB Brighton Blvd. Reconstruction 📇 I.II.III.CVR.A1.Ph1.ST3.S2 Segment 2 - E. of York St. to Fillmore St - (Sta 2025+50 to Sta 2042+00) Segment 2 - E. of York St. to Fillmore St - (Sta 2025+50 to Sta 2042+00) I.II.III.CVR.A1.Ph1.ST3.S2.4 LII.III.CVR.A1.Ph1.ST3.S2.4.1 Station 2025+50 to Station 2027+50 Station 2026+00 to Station 2029+00 I.II.III.CVR.A1.Ph1.ST3.S2.1 I.II.III.CVR.A1.Ph1.ST3.S2.2 York St. Bridge over I-70 (All of Span 2 and 1/2 of Span 1) - East Half I.II.III.CVR.A1.Ph1.ST3.S2.2.1 Substructure I.II.III.CVR.A1.Ph1.ST3.S2.2.1 Abutment 3 I.II.III.CVR.A1.Ph1.ST3.S2.2.1 Pier 2 I.II.III.CVR.A1.Ph1.ST3.S2.2.1 Abutment 1 I.II.III.CVR.A1.Ph1.ST3.S2.2.2 Superstructure - Spans 1 & 2 I.II.III.CVR.A1.Ph1.ST3.S2.9 46th Avenue N. Overhang - York St. to Josephine St. I.II.III.CVR.A1.Ph1.ST3.S2.9.W3 Straddle Bent W3 I.II.III.CVR.A1.Ph1.ST3.S2.9.W2 Straddle Bent W2 I.II.III.CVR.A1.Ph1.ST3.S2.9.W1 Straddle Bent W1 I.II.III.CVR.A1.Ph1.ST3.S2.9.2 Superstructure Spans 1 & 2 I.II.III.CVR.A1.Ph1.ST3.S2.3 Josephine St. I.II.III.CVR.A1.Ph1.ST3.S2.10 Josephine St. Bridge over I-70 I.II.III.CVR.A1.Ph1.ST3.S2.10.1 Substructure I.II.III.CVR.A1.Ph1.ST3.S2.10. Abutment 3 I.II.III.CVR.A1.Ph1.ST3.S2.10. Pier 2 I.II.III.CVR.A1.Ph1.ST3.S2.10. Abutment 1 I.II.III.CVR.A1.Ph1.ST3.S2.10.2 Superstructure Spans 1 & 2 I.II.III.CVR.A1.Ph1.ST3.S3 Segment 3 - Fillmore St. to Dahlia St. - (Sta 2042+00 to Sta 2085+00) LII.III.CVR.A1.Ph1.ST3.S3.9 46th Avenue N. Overhang - Clayton St. to Fillmore St. I.II.III.CVR.A1.Ph1.ST3.S3.9.E3 Straddle Bent E3 I.II.III.CVR.A1.Ph1.ST3.S3.9.E2 Straddle Bent E2 LII.III.CVR.A1.Ph1.ST3.S3.9.E1 Straddle Bent E1 I.II.III.CVR.A1.Ph1.ST3.S3.9.2 Superstructure Spans 1 & 2 I.II.III.CVR.A1.Ph1.ST3.S3.1 46th Avenue N. Overhang - Fillmore St. to Milwaukee St. I.II.III.CVR.A1.Ph1.ST3.S3.1.E6 Straddle Bent E6 LII.III.CVR.A1.Ph1.ST3.S3.1.E5 Straddle Bent E5 I.II.III.CVR.A1.Ph1.ST3.S3.1.E4 Straddle Bent E4 I.II.III.CVR.A1.Ph1.ST3.S3.1.2 Superstructure Spans 1 & 2 I.II.III.CVR.A1.Ph1.ST3.S3.2 Construct Temp 46th Ave S. Detour - Clayton St. to Milwaukee St. I.II.III.CVR.A1.Ph1.ST3.S3.4 Modify WB I-70 Detour On-Ramp from Steele St./Vasquez Blvd. I.II.III.CVR.A1.Ph1.ST3.S3.13 Station 2042+00 to Station 2044+50 I.II.III.CVR.A1.Ph1.ST3.S3.12 Fillmore St. Bridge over I-70 - Station 2044+50 to Station 2045+00 I.II.III.CVR.A1.Ph1.ST3.S3.12.1 Substructure I.II.III.CVR.A1.Ph1.ST3.S3.12. Abutment 3 I.II.III.CVR.A1.Ph1.ST3.S3.12. Pier 2 I.II.III.CVR.A1.Ph1.ST3.S3.12. Abutment 1

I.II.III.CVR.A1.Ph1.ST3.S3.12.2 Superstructure Spans 1 & 2

		31-May-17 01:34
WBS Code	WBS Name	, , , , ,
I.II.III.CVR.A1.Ph1.ST3.S3.3	Station 2045+00 to Station 2051+50	_
I.II.III.CVR.A1.Ph1.ST3.S3.6	Construct NB Colorado Blvd. to WB I-70 Temp On-	•
I.II.III.CVR.A1.Ph1.ST3.S3.5	Construct SB Colorado Blvd. to EB I-70 Temp On-R	camp
I.II.III.CVR.A1.Ph1.4	Stage 4	0 to Sta 2005+00\
☐ I.II.III.CVR.A1.Ph1.4.3 ☐ I.II.III.CVR.A1.Ph1.4.3.46s	Segment 3 - Fillmore St. to Dahlia St (Sta 2042+0 46th Avenue North Reconstruction - Monroe St. to 0	-
I.II.III.CVR.A1.Ph1.4.3.1	Monroe Street	Solor add Bivd.
I.II.III.CVR.A1.Ph1.4.3.3	Garfield St. / Cul-de-sac	
I.II.III.CVR.A1.Ph1.4.3.17	Colorado Blvd (West Half) - Station 2077+50 to Sta	ation 2078+50
I.II.III.CVR.A1.Ph1.4.3.17.1	Drainage Ponds	
I.II.III.CVR.A1.Ph1.4.3.2	Colorado Blvd. Bridge - (West Half)	
I.II.III.CVR.A1.Ph1.4.3.2.1	Substructure	
I.II.III.CVR.A1.Ph1.4.3.2.1.	3 Abutment 3	
I.II.III.CVR.A1.Ph1.4.3.2.1.2	Pier 2	
I.II.III.CVR.A1.Ph1.4.3.2.1.A	1 Abutment 1	
I.II.III.CVR.A1.Ph1.4.3.2.2	Superstructure - Spans 1 & 2	
LII.III.CVR.A1.Ph1.4.3.7	Station 2080+00 to Station 2085+00	
I.II.III.CVR.A1.Ph1.4.3.7.3	North Span	
I.II.III.CVR.A1.Ph1.4.3.46s1	WB I-70/Stapleton Drive North Exit Ramp to Colora	do Blvd.
I.II.III.CVR.A1.Ph1.5	Stage 5	
I.II.III.CVR.A1.Ph1.5.2	Segment 1 - Brighton Blvd to York St (Sta 2000+0	0 to Sta 2025+50)
I.II.III.CVR.A1.Ph1.5.2.9	46th Avenue North - High St. to Gaylord St.	
I.II.III.CVR.A1.Ph1.5.2.2	Station 2006+00 to Station 2016+00	
I.II.III.CVR.A1.Ph1.5.2.4	Station 2018+00 to Station 2020+00	
☐ I.II.III.CVR.A1.Ph1.5.2.5 ☐ I.II.III.CVR.A1.Ph1.5.2.3	Station 2016+00 to Station 2018+00 Station 2020+00 to Station 2022+50	
I.II.III.CVR.A1.Ph1.5.2.6	Station 2022+50 to Station 2025+50	
I.II.III.CVR.A1.Ph1.5.2.1	Construct - I-70 WB Bridge Over Brighton Blvd. Str	eet (North 1/3rd)
I.II.III.CVR.A1.Ph1.5.2.1.1	Substructure	001 (1.101111 11.0111)
I.II.III.CVR.A1.Ph1.5.2.1.1.		
I.II.III.CVR.A1.Ph1.5.2.1.1.2		
I.II.III.CVR.A1.Ph1.5.2.1.1.	3 East Abutment	
I.II.III.CVR.A1.Ph1.5.2.1.2	Superstructure	
I.II.III.CVR.A1.Ph1.5.1	Segment 2 - E. of York St. to Fillmore St - (Sta 2025	+50 to Sta 2042+00)
I.II.III.CVR.A1.Ph1.5.1.2	Construct York St. Bridge (West Half) - Station 202	5+50 to Station 2026+00
- I.II.III.CVR.A1.Ph1.5.1.2.1	Substructure	
I.II.III.CVR.A1.Ph1.5.1.2.1.	1 Abutment 3	
I.II.III.CVR.A1.Ph1.5.1.2.1.F		
I.II.III.CVR.A1.Ph1.5.1.2.1.A		
I.II.III.CVR.A1.Ph1.5.1.2.2	Superstructure - Spans 1 & 2	
I.II.III.CVR.A1.Ph1.5.1.3	46th Avenue North - York St. to Gaylord St.	
I.II.III.CVR.A1.Ph1.5.1.1	Station 2030+00 to Station 2032+00	
I.II.III.CVR.A1.Ph1.5.1.1.1	North Span	
■ I.II.III.CVR.A1.Ph1.5.1.1.2 ■ I.II.III.CVR.A1.Ph1.5.1.9	South Span 46th Avenue N. Overhang - Josephine St. to Colum	hine St
I.II.III.CVR.A1.Ph1.5.1.9.W4	Straddle Bent W4	bille ot.
I.II.III.CVR.A1.Ph1.5.1.9.W5	Straddle Bent W5	
I.II.III.CVR.A1.Ph1.5.1.9.W6	Straddle Bent W6	
I.II.III.CVR.A1.Ph1.5.1.9.2	Superstructure Spans 1 & 2	
LII.III.CVR.A1.Ph1.5.1.8	Station 2036+26 to Station 2040+66 (Cover Section) - 11b
I.II.III.CVR.A1.Ph1.5.1.8.1	North Span	
I.II.III.CVR.A1.Ph1.5.1.8.2	South Span	
I.II.III.CVR.A1.Ph1.5.1.8.4	Cover/Deck	
I.II.III.CVR.A1.Ph1.5.1.4	Station 2033+00 to Station 2036+26 (Cover Section) - 11a
I.II.III.CVR.A1.Ph1.5.1.4.6	North Span	
	Page 97 of 135	© Oracle Corporation

31-May-17 01:34 WBS Code **WBS Name** I.II.III.CVR.A1.Ph1.5.1.4.6.3 North Span LII.III.CVR.A1.Ph1.5.1.4.7 South Span LII.III.CVR.A1.Ph1.5.1.4.7.1 South Span I.II.III.CVR.A1.Ph1.5.1.4.4 Cover/Deck I.II.III.CVR.A1.Ph1.5.1.10 46th North - Over Cover - Station 2033+00 to Station 2040+50 LII.III.CVR.A1.Ph1.5.1.13 Station 2041+50 to Station 2042+00 🖶 I.II.III.CVR.A1.Ph1.5.1.13.NSPAN North Span I.II.III.CVR.A1.Ph1.5.1.6 Century Link Relocation I.II.III.CVR.A1.Ph1.5.1.5 Plenum & Ventilation Plant Room 1st 120' Cast-in-Place LII.III.CVR.A1.Ph1.5.1.5.1 I.II.III.CVR.A1.Ph1.5.1.5.2 2nd 100' Cast-in-Place LII.III.CVR.A1.Ph1.5.1.5.3 3rd 100' Cast-in-Place 🖶 I.II.III.CVR.A1.Ph1.5.1.5.4 4th 100' Cast-in-Place LII.III.CVR.A1.Ph1.5.1.5.5 5th 100' Cast-in-Place 🖶 I.II.III.CVR.A1.Ph1.5.1.5.7 6th 100' Cast-in-Place I.II.III.CVR.A1.Ph1.5.1.5.6 7th 100' Cast-in-Place LII.III.CVR.A1.Ph1.5.1.5.8 8th 100' Cast-in-Place LII.III.CVR.A1.Ph1.5.1.5.9 9th 100' Cast-in-Place I.II.III.CVR.A1.Ph1.5.1.5.10 Last 100' Cast-in-Place 🖶 I.II.III.CVR.A1.Ph1.5.1.5.11 Plant / Ventilation Room I.II.III.CVR.A1.Ph1.5.3 Segment 3 - Fillmore St. to Dahlia St. - (Sta 2042+00 to Sta 2085+00) I.II.III.CVR.A1.Ph1.5.3.15 WB I-70 On-Ramp from Steele St/Vasquez Blvd. 🖶 I.II.III.CVR.A1.Ph1.5.3.1 Station 2045+00 to Station 2051+50 I.II.III.CVR.A1.Ph1.5.3.13 Station 2051+50 to Station 2054+00 I.II.III.CVR.A1.Ph1.5.3.2 Station 2054+00 to Station 2060+00 LII.III.CVR.A1.Ph1.5.3.2.3 North Span Station 2060+00 to Station 2064+50 LII.III.CVR.A1.Ph1.5.3.4 LII.III.CVR.A1.Ph1.5.3.4.3 North Span 🖶 I.II.III.CVR.A1.Ph1.5.3.10 Station 2064+50 to Station 2066+00 I.II.III.CVR.A1.Ph1.5.3.5 Station 2066+00 to Station 2072+00 I.II.III.CVR.A1.Ph1.5.3.6 Station 2072+00 to Station 2077+50 I.II.III.CVR.A1.Ph1.5.3.46s4 Complete WB I-70 On-ramp From Colorado Blvd. I.II.III.CVR.A1.Ph1.5.3.3 Colorado Blvd (East Half) - Station 2078+50 to Station 2080+00 🖶 I.II.III.CVR.A1.Ph1.5.3.8 Colorado Blvd. Bridge - (East Half) LII.III.CVR.A1.Ph1.5.3.8.1 I.II.III.CVR.A1.Ph1.5.3.8.1.A1 Abutment 3 LII.III.CVR.A1.Ph1.5.3.8.1.2 Pier 2 I.II.III.CVR.A1.Ph1.5.3.8.1.A3 Abutment 1 I.II.III.CVR.A1.Ph1.5.3.8.2 Superstructure - Spans 1 & 2 I.II.III.CVR.A1.Ph2 Phase 2 🖶 I.II.III.CVR.A1.Ph2.1 Stage 1 LII.III.CVR.A1.Ph2.1.2 Segment 1 - Brighton Blvd to York St. - (Sta 2000+00 to Sta 2025+50) 🖶 I.II.III.CVR.A1.Ph2.1.2.1 Construct - I-70 WB Bridge Over Brighton Blvd. Street (Complete WB Half) LII.III.CVR.A1.Ph2.1.2.1.1 Substructure I.II.III.CVR.A1.Ph2.1.2.1.1.A1 West Abutment I.II.III.CVR.A1.Ph2.1.2.1.1.2 Pier 2 I.II.III.CVR.A1.Ph2.1.2.1.1.A3 East Abutment I.II.III.CVR.A1.Ph2.1.2.1.2 Superstructure 🖶 I.II.III.CVR.A1.Ph2.1.2.2 Station 2006+00 to Station 2016+00 I.II.III.CVR.A1.Ph2.1.2.4 Station 2016+00 to Station 2018+00 I.II.III.CVR.A1.Ph2.1.2.4.3 South Span LII.III.CVR.A1.Ph2.1.2.5 Station 2018+00 to Station 2020+00 🖶 I.II.III.CVR.A1.Ph2.1.2.5.1 North Span 🖶 I.II.III.CVR.A1.Ph2.1.2.5.3 South Span I.II.III.CVR.A1.Ph2.1.2.3 Station 2020+00 to Station 2022+50 Page 98 of 135 © Oracle Corporation

31-May-17 01:34 WBS Code **WBS Name** I.II.III.CVR.A1.Ph2.3.4.46s2 46th Avenue South Reconstruction - Fillmore St. to Steele St. I.II.III.CVR.A1.Ph2.3.4.46s2.1 Fillmore St. I.II.III.CVR.A1.Ph2.3.4.46s2.4 Cook St. I.II.III.CVR.A1.Ph2.3.4.46s2.3 Milwaukee St I.II.III.CVR.A1.Ph2.3.4.46s2.2 Jackson St.

LII.III.CVR.A1.Ph2.3.4.1 Station 2077+50 to Station 2088+00 I.II.III.CVR.A1.Ph2.3.4.46s1 46th Avenue South Reconstruction - Steele St. to Monroe St.

I.II.III.CVR.A1.Ph2.3.4.46s3 Complete EB I-70 Off-ramp to Steele St. I.II.III.CVR.A1.Ph2.3.4.46s4 Complete EB I-70 Off-ramp to Colorado Blvd.

I.II.III.CVR.A1.Ph2.3.4.46s 46th Avenue South Reconstruction - Monroe St. to Colorado Blvd.

TOM.III.II 📇 Maintenance of Traffic LII.III.MOT.A1 Area 1 - Brighton Blvd to Dahlia St.- Sta 2000+00 to 2085+00 (1.61 miles)

🖶 I.II.III.MOT.A1.Ph1 Phase 1 LII.III.MOT.A1.Ph1.1 Stage 1

Segment 1 - Brighton Blvd to York St. - (Sta 2000+00 to Sta 2025+50) LII.III.MOT.A1.Ph1.1.1

LII.III.MOT.A1.Ph1.1.1.2 Construct NB Brighton Blvd. Detour

I.II.III.MOT.A1.Ph1.1.2 Segment 2 - E. of York St. to Fillmore St - (Sta 2025+50 to Sta 2042+00)

LII.III.MOT.A1.Ph1.1.2.2 46th Ave S. Utilities - York St. to Columbine St. Sanitary Sewer LII.III.MOT.A1.Ph1.1.2.5 46th Ave S. Utilities - Columbine St. to Clayton St. - Sanitary Sewer

🖶 I.II.III.MOT.A1.Ph1.1.2.10 Clayton St. Bridge over I-70 (Double Shifted)

Substructure

I.II.III.MOT.A1.Ph1.1.2.10.1 I.II.III.MOT.A1.Ph1.1.2.10.1.A3 Abutment 3 I.II.III.MOT.A1.Ph1.1.2.10.1.2 I.II.III.MOT.A1.Ph1.1.2.10.1.A1 Abutment 1 LII.III.MOT.A1.Ph1.1.2.10.2 Superstructure

LII.III.MOT.A1.Ph1.1.2.3 Utilities @ Clayton St. Bridge

I.II.III.MOT.A1.Ph1.1.3 Segment 3 - Fillmore St. to Dahlia St. - (Sta 2042+00 to Sta 2085+00)

I.II.III.MOT.A1.Ph1.1.3.2 Construct Steele St./Vasquez Blvd. Detour

🖶 I.II.III.MOT.A1.Ph1.1.3.3 Construct WB I-70 Detour On-Ramp from Steele St./Vasquez Blvd.

LII.III.MOT.A1.Ph1.1.3.10 46th North - Jackson St. to Colorado Blvd. I.II.III.MOT.A1.Ph1.1.3.9 46th North - Steele/ Vasquez to Jackson St.

I.II.III.MOT.A1.Ph1.2 Stage 2

L.II.III.MOT.A1.Ph1.2.1 Segment 1 - Brighton Blvd to York St. - (Sta 2000+00 to Sta 2025+50)

I.II.III.MOT.A1.Ph1.2.1.BBLVD NB Brighton Blvd. Reconstruction

I.II.III.MOT.A1.Ph1.2.2 Segment 2 - E. of York St. to Fillmore St - (Sta 2025+50 to Sta 2042+00)

LII.III.MOT.A1.Ph1.2.2.2 Construct York St. Detour

📇 I.II.III.MOT.A1.Ph1.2.2.1 46th Ave S. Utilities - York St. to Columbine St.

🖶 I.II.III.MOT.A1.Ph1.2.2.1.1 Storm Drain

🖶 I.II.III.MOT.A1.Ph1.2.2.5 46th Ave S. Utilities - Columbine St. to Clayton St.

🖶 I.II.III.MOT.A1.Ph1.2.2.5.1 Storm Drain

I.II.III.MOT.A1.Ph1.2.2.10 Columbine St. Bridge over I-70 (Double Shifted)

🖶 I.II.III.MOT.A1.Ph1.2.2.10.1 I.II.III.MOT.A1.Ph1.2.2.10.1.A1 Abutment 3 I.II.III.MOT.A1.Ph1.2.2.10.1.2 I.II.III.MOT.A1.Ph1.2.2.10.1.A3 Abutment 1

I.II.III.MOT.A1.Ph1.2.2.10.2 Superstructure Spans 1 & 2 🖶 I.II.III.MOT.A1.Ph1.2.2.4 Utilities @ Columbine St. Bridge

L.II.III.MOT.A1.Ph1.2.3 Segment 3 - Fillmore St. to Dahlia St. - (Sta 2042+00 to Sta 2085+00)

I.II.III.MOT.A1.Ph1.2.3.4 Steele/Vasquez St. (Roadway Only) I.II.III.MOT.A1.Ph1.2.3.3 Steele/Vasquez St. Bridge over I-70

I.II.III.MOT.A1.Ph1.2.3.3.1 Substructure I.II.III.MOT.A1.Ph1.2.3.3.1.A1 Abutment 3 I.II.III.MOT.A1.Ph1.2.3.3.1.P2 I.II.III.MOT.A1.Ph1.2.3.3.1.A3 Abutment 1 I.II.III.MOT.A1.Ph1.2.3.3.2 Superstructure

📇 I.II.III.MOT.A1.Ph1.2.3.2 Cook St. over I-70 (All N. Span & 1/2 S. Span) I.II.III.MOT.A1.Ph1.2.3.2.1 Substructure I.II.III.MOT.A1.Ph1.2.3.2.1.A1 Abutment 3 I.II.III.MOT.A1.Ph1.2.3.2.1.2 I.II.III.MOT.A1.Ph1.2.3.2.1.A3 Abutment 1 I.II.III.MOT.A1.Ph1.2.3.2.2 Superstructure I.II.III.MOT.A1.Ph1.2.3.10 BNSF Railroad over I-70 I.II.III.MOT.A1.Ph1.2.3.10.1 Substructure I.II.III.MOT.A1.Ph1.2.3.10.1.A3 Abutment 3 I.II.III.MOT.A1.Ph1.2.3.10.1.2 Pier 2 I.II.III.MOT.A1.Ph1.2.3.10.1.A1 Abutment 1 I.II.III.MOT.A1.Ph1.2.3.10.2 Superstructure Spans 1 & 2 🖶 I.II.III.MOT.A1.Ph1.2.3.1 Monroe Street over I-70 (All N. Span & 1/2 S. Span) LII.III.MOT.A1.Ph1.2.3.1.3 Substructure I.II.III.MOT.A1.Ph1.2.3.1.3.A1 Abutment 3 I.II.III.MOT.A1.Ph1.2.3.1.3.P2 Pier 2 I.II.III.MOT.A1.Ph1.2.3.1.3.A3 Abutment 1 LII.III.MOT.A1.Ph1.2.3.1.4 Superstructure Spans 1 & 2 I.II.III.MOT.A1.Ph1.ST3 Stage 3 🖶 I.II.III.MOT.A1.Ph1.ST3.S1 Segment 1 - Brighton Blvd to York St. - (Sta 2000+00 to Sta 2025+50) I.II.III.MOT.A1.Ph1.ST3.S1.BBLVD SB Brighton Blvd. Reconstruction I.II.III.MOT.A1.Ph1.ST3.S2 Segment 2 - E. of York St. to Fillmore St - (Sta 2025+50 to Sta 2042+00) I.II.III.MOT.A1.Ph1.ST3.S2.4 Segment 2 - E. of York St. to Fillmore St - (Sta 2025+50 to Sta 2042+00) LII.III.MOT.A1.Ph1.ST3.S2.4.1 Station 2025+50 to Station 2027+50 I.II.III.MOT.A1.Ph1.ST3.S2.1 Station 2026+00 to Station 2029+00 I.II.III.MOT.A1.Ph1.ST3.S2.2 York St. Bridge over I-70 (All of Span 2 and 1/2 of Span 1) - East Half I.II.III.MOT.A1.Ph1.ST3.S2.2.1 Substructure I.II.III.MOT.A1.Ph1.ST3.S2.2.1 Abutment 3 I.II.III.MOT.A1.Ph1.ST3.S2.2.1 Pier 2 I.II.III.MOT.A1.Ph1.ST3.S2.2.1 Abutment 1 I.II.III.MOT.A1.Ph1.ST3.S2.2.2 Superstructure - Spans 1 & 2 I.II.III.MOT.A1.Ph1.ST3.S2.9 46th Avenue N. Overhang - York St. to Josephine St. I.II.III.MOT.A1.Ph1.ST3.S2.9.W3 Straddle Bent W3 I.II.III.MOT.A1.Ph1.ST3.S2.9.W2 Straddle Bent W2 I.II.III.MOT.A1.Ph1.ST3.S2.9.W1 Straddle Bent W1 I.II.III.MOT.A1.Ph1.ST3.S2.9.2 Superstructure Spans 1 & 2 I.II.III.MOT.A1.Ph1.ST3.S2.3 Josephine St. I.II.III.MOT.A1.Ph1.ST3.S2.10 Josephine St. Bridge over I-70 LII.III.MOT.A1.Ph1.ST3.S2.10.1 Substructure I.II.III.MOT.A1.Ph1.ST3.S2.10. Abutment 3 I.II.III.MOT.A1.Ph1.ST3.S2.10. Pier 2 I.II.III.MOT.A1.Ph1.ST3.S2.10. Abutment 1 I.II.III.MOT.A1.Ph1.ST3.S2.10.2 Superstructure Spans 1 & 2 I.II.III.MOT.A1.Ph1.ST3.S3 Segment 3 - Fillmore St. to Dahlia St. - (Sta 2042+00 to Sta 2085+00) LII.III.MOT.A1.Ph1.ST3.S3.1 46th Avenue N. Overhang - Fillmore St. to Milwaukee St. I.II.III.MOT.A1.Ph1.ST3.S3.1.E6 Straddle Bent E6 I.II.III.MOT.A1.Ph1.ST3.S3.1.E5 Straddle Bent E5 I.II.III.MOT.A1.Ph1.ST3.S3.1.E4 Straddle Bent E4 I.II.III.MOT.A1.Ph1.ST3.S3.1.2 Superstructure Spans 1 & 2 I.II.III.MOT.A1.Ph1.ST3.S3.9 46th Avenue N. Overhang - Clayton St. to Fillmore St. I.II.III.MOT.A1.Ph1.ST3.S3.9.E3 Straddle Bent E3 I.II.III.MOT.A1.Ph1.ST3.S3.9.E2 Straddle Bent E2 LII.III.MOT.A1.Ph1.ST3.S3.9.E1 Straddle Bent E1 I.II.III.MOT.A1.Ph1.ST3.S3.9.2 Superstructure Spans 1 & 2 I.II.III.MOT.A1.Ph1.ST3.S3.7 Construct Temp 46th Ave S. Detour - Clayton St. to Milwaukee St.

31-May-17 01:34 WBS Code **WBS Name** I.II.III.MOT.A1.Ph1.ST3.S3.5 Modify WB I-70 Detour On-Ramp from Steele St./Vasquez Blvd. I.II.III.MOT.A1.Ph1.ST3.S3.13 Station 2042+00 to Station 2044+50 I.II.III.MOT.A1.Ph1.ST3.S3.12 Fillmore St. Bridge over I-70 - Station 2044+50 to Station 2045+00 L.II.III.MOT.A1.Ph1.ST3.S3.12.1 I.II.III.MOT.A1.Ph1.ST3.S3.12. Abutment 3 LII.III.MOT.A1.Ph1.ST3.S3.12 I.II.III.MOT.A1.Ph1.ST3.S3.12 Abutment 1 I.II.III.MOT.A1.Ph1.ST3.S3.12.2 Superstructure Spans 1 & 2 I.II.III.MOT.A1.Ph1.ST3.S3.3 Station 2045+00 to Station 2051+50 Construct NB Colorado Blvd. to WB I-70 Temp On-Ramp I.II.III.MOT.A1.Ph1.ST3.S3.8 LII.III.MOT.A1.Ph1.ST3.S3.10 Construct SB Colorado Blvd. to EB I-70 Temp On-Ramp I.II.III.MOT.A1.Ph1.4 Stage 4 I.II.III.MOT.A1.Ph1.4.3 Segment 3 - Fillmore St. to Dahlia St. - (Sta 2042+00 to Sta 2085+00) I.II.III.MOT.A1.Ph1.4.3.46s 46th Avenue North Reconstruction - Monroe St. to Colorado Blvd. 🖶 I.II.III.MOT.A1.Ph1.4.3.1 Monroe Street LII.III.MOT.A1.Ph1.4.3.3 Garfield St. / Cul-de-sac LII.III.MOT.A1.Ph1.4.3.17 Colorado Blvd (West Half) - Station 2077+50 to Station 2078+50 🖶 I.II.III.MOT.A1.Ph1.4.3.17.1 **Drainage Ponds** LII.III.MOT.A1.Ph1.4.3.2 Colorado Blvd. Bridge - (West Half) LII.III.MOT.A1.Ph1.4.3.2.1 Substructure I.II.III.MOT.A1.Ph1.4.3.2.1.A3 Abutment 3 I.II.III.MOT.A1.Ph1.4.3.2.1.2 Pier 2 I.II.III.MOT.A1.Ph1.4.3.2.1.A1 Abutment 1 I.II.III.MOT.A1.Ph1.4.3.2.2 Superstructure - Spans 1 & 2 🖶 I.II.III.MOT.A1.Ph1.4.3.7 Station 2080+00 to Station 2085+00 I.II.III.MOT.A1.Ph1.4.3.7.3 North Span I.II.III.MOT.A1.Ph1.4.3.46s1 WB I-70/Stapleton Drive North Exit Ramp to Colorado Blvd. I.II.III.MOT.A1.Ph1.5 LII.III.MOT.A1.Ph1.5.2 Segment 1 - Brighton Blvd to York St. - (Sta 2000+00 to Sta 2025+50) 🖶 I.II.III.MOT.A1.Ph1.5.2.9 46th Avenue North - High St. to Gaylord St. 🖶 I.II.III.MOT.A1.Ph1.5.2.2 Station 2006+00 to Station 2016+00 🖶 I.II.III.MOT.A1.Ph1.5.2.4 Station 2018+00 to Station 2020+00 Station 2016+00 to Station 2018+00 🖶 I.II.III.MOT.A1.Ph1.5.2.5 🖶 I.II.III.MOT.A1.Ph1.5.2.3 Station 2020+00 to Station 2022+50 🖶 I.II.III.MOT.A1.Ph1.5.2.6 Station 2022+50 to Station 2025+50 I.II.III.MOT.A1.Ph1.5.2.1 Construct - I-70 WB Bridge Over Brighton Blvd. Street (North 1/3rd) I.II.III.MOT.A1.Ph1.5.2.1.1 Substructure I.II.III.MOT.A1.Ph1.5.2.1.1.A1 West Abutment I.II.III.MOT.A1.Ph1.5.2.1.1.2 East Abutment 🖶 I.II.III.MOT.A1.Ph1.5.2.1.2 Superstructure 🖶 I.II.III.MOT.A1.Ph1.5.1 Segment 2 - E. of York St. to Fillmore St - (Sta 2025+50 to Sta 2042+00) I.II.III.MOT.A1.Ph1.5.1.2 Construct York St. Bridge (West Half) - Station 2025+50 to Station 2026+00 I.II.III.MOT.A1.Ph1.5.1.2.1 Substructure I.II.III.MOT.A1.Ph1.5.1.2.1.A1 Abutment 3 I.II.III.MOT.A1.Ph1.5.1.2.1.P2 Pier 2 I.II.III.MOT.A1.Ph1.5.1.2.1.A3 Abutment 1 🖶 I.II.III.MOT.A1.Ph1.5.1.2.2 Superstructure - Spans 1 & 2 🖶 I.II.III.MOT.A1.Ph1.5.1.3 46th Avenue North - York St. to Gaylord St. 👆 I.II.III.MOT.A1.Ph1.5.1.1 Station 2030+00 to Station 2032+00 🖶 I.II.III.MOT.A1.Ph1.5.1.1.1 North Span I.II.III.MOT.A1.Ph1.5.1.1.2 South Span 🖶 I.II.III.MOT.A1.Ph1.5.1.9 46th Avenue N. Overhang - Josephine St. to Columbine St.

Straddle Bent W4

Straddle Bent W5

I.II.III.MOT.A1.Ph1.5.1.9.W4

I.II.III.MOT.A1.Ph1.5.1.9.W5

31-May-17 01:34 WBS Code **WBS Name** I.II.III.MOT.A1.Ph1.5.1.9.W6 Straddle Bent W6 I.II.III.MOT.A1.Ph1.5.1.9.2 Superstructure Spans 1 & 2 🖶 I.II.III.MOT.A1.Ph1.5.1.8 Station 2036+26 to Station 2040+66 (Cover Section) - 11b 🖶 I.II.III.MOT.A1.Ph1.5.1.8.1 North Span I.II.III.MOT.A1.Ph1.5.1.8.2 South Span 🖶 I.II.III.MOT.A1.Ph1.5.1.8.4 Cover/Deck I.II.III.MOT.A1.Ph1.5.1.4 Station 2033+00 to Station 2036+26 (Cover Section) - 11a I.II.III.MOT.A1.Ph1.5.1.4.6 North Span LII.III.MOT.A1.Ph1.5.1.4.6.3 North Span LII.III.MOT.A1.Ph1.5.1.4.7 South Span I.II.III.MOT.A1.Ph1.5.1.4.7.1 South Span I.II.III.MOT.A1.Ph1.5.1.4.4 Cover/Deck I.II.III.MOT.A1.Ph1.5.1.10 46th North - Over Cover - Station 2033+00 to Station 2040+50 LII.III.MOT.A1.Ph1.5.1.13 Station 2041+50 to Station 2042+00 🛂 I.II.III.MOT.A1.Ph1.5.1.13.NSPAN North Span I.II.III.MOT.A1.Ph1.5.1.6 Century Link Relocation I.II.III.MOT.A1.Ph1.5.1.5 Plenum & Ventilation Plant Room LII.III.MOT.A1.Ph1.5.1.5.1 1st 120' Cast-in-Place LII.III.MOT.A1.Ph1.5.1.5.2 2nd 100' Cast-in-Place I.II.III.MOT.A1.Ph1.5.1.5.3 3rd 100' Cast-in-Place I.II.III.MOT.A1.Ph1.5.1.5.4 4th 100' Cast-in-Place LII.III.MOT.A1.Ph1.5.1.5.5 5th 100' Cast-in-Place I.II.III.MOT.A1.Ph1.5.1.5.7 6th 100' Cast-in-Place LII.III.MOT.A1.Ph1.5.1.5.6 7th 100' Cast-in-Place I.II.III.MOT.A1.Ph1.5.1.5.8 8th 100' Cast-in-Place LII.III.MOT.A1.Ph1.5.1.5.9 9th 100' Cast-in-Place I.II.III.MOT.A1.Ph1.5.1.5.10 Last 100' Cast-in-Place I.II.III.MOT.A1.Ph1.5.1.5.11 Plant / Ventilation Room 📥 I.II.III.MOT.A1.Ph1.5.3 Segment 3 - Fillmore St. to Dahlia St. - (Sta 2042+00 to Sta 2085+00) LII.III.MOT.A1.Ph1.5.3.15 WB I-70 On-Ramp from Steele St/Vasquez Blvd. I.II.III.MOT.A1.Ph1.5.3.1 Station 2045+00 to Station 2051+50 I.II.III.MOT.A1.Ph1.5.3.13 Station 2051+50 to Station 2054+00 LII.III.MOT.A1.Ph1.5.3.2 Station 2054+00 to Station 2060+00 LII.III.MOT.A1.Ph1.5.3.2.3 North Span 🖶 I.II.III.MOT.A1.Ph1.5.3.4 Station 2060+00 to Station 2064+50 I.II.III.MOT.A1.Ph1.5.3.4.3 North Span I.II.III.MOT.A1.Ph1.5.3.10 Station 2064+50 to Station 2066+00 🖶 I.II.III.MOT.A1.Ph1.5.3.5 Station 2066+00 to Station 2072+00 🖶 I.II.III.MOT.A1.Ph1.5.3.6 Station 2072+00 to Station 2077+50 I.II.III.MOT.A1.Ph1.5.3.46s4 Complete WB I-70 On-ramp From Colorado Blvd. 🖶 I.II.III.MOT.A1.Ph1.5.3.3 Colorado Blvd (East Half) - Station 2078+50 to Station 2080+00 📇 I.II.III.MOT.A1.Ph1.5.3.8 Colorado Blvd. Bridge - (East Half) I.II.III.MOT.A1.Ph1.5.3.8.1 Substructure I.II.III.MOT.A1.Ph1.5.3.8.1.A1 Abutment 3 I.II.III.MOT.A1.Ph1.5.3.8.1.2 I.II.III.MOT.A1.Ph1.5.3.8.1.A3 Abutment 1 I.II.III.MOT.A1.Ph1.5.3.8.2 Superstructure - Spans 1 & 2 🖶 I.II.III.MOT.A1.Ph2 Phase 2 🖶 I.II.III.MOT.A1.Ph2.1 I.II.III.MOT.A1.Ph2.1.2 Segment 1 - Brighton Blvd to York St. - (Sta 2000+00 to Sta 2025+50) LII.III.MOT.A1.Ph2.1.2.1 Construct - I-70 WB Bridge Over Brighton Blvd. Street (Complete WB Half) LII.III.MOT.A1.Ph2.1.2.1.1 Substructure West Abutment I.II.III.MOT.A1.Ph2.1.2.1.1.A1 I.II.III.MOT.A1.Ph2.1.2.1.1.2 I.II.III.MOT.A1.Ph2.1.2.1.1.A3 East Abutment

31-May-17 01:34 WBS Code **WBS Name**

I.II.III.MOT.A1.Ph2.3.1.1 York St. - 46th Avenue South to 45th I.II.III.MOT.A1.Ph2.3.1.1.1 Drainage York St. to UPRR 🖶 I.II.III.MOT.A1.Ph2.3.1.1.1.1 1st 120' Cast-in-Place I.II.III.MOT.A1.Ph2.3.1.46s1 46th Avenue South Reconstruction - York St. to Fillmore St. I.II.III.MOT.A1.Ph2.3.1.46s1.1 Columbine St. I.II.III.MOT.A1.Ph2.3.1.46s1.2 Clayton St. I.II.III.MOT.A1.Ph2.3.4 Segment 3 - Fillmore St. to Dahlia St. - (Sta 2042+00 to Sta 2085+00) I.II.III.MOT.A1.Ph2.3.4.2 Station 2072+00 to Station 2077+50 I.II.III.MOT.A1.Ph2.3.4.46s2 46th Avenue South Reconstruction - Fillmore St. to Steele St. 🖶 I.II.III.MOT.A1.Ph2.3.4.46s2.1 Fillmore St. - I.II.III.MOT.A1.Ph2.3.4.46s2.4 Cook St. I.II.III.MOT.A1.Ph2.3.4.46s2.3 Milwaukee St. I.II.III.MOT.A1.Ph2.3.4.46s2.2 Jackson St. 🖶 I.II.III.MOT.A1.Ph2.3.4.1 Station 2077+50 to Station 2088+00 I.II.III.MOT.A1.Ph2.3.4.46s1 46th Avenue South Reconstruction - Steele St. to Monroe St. I.II.III.MOT.A1.Ph2.3.4.46s3 Complete EB I-70 Off-ramp to Steele St. 🖶 I.II.III.MOT.A1.Ph2.3.4.46s4 Complete EB I-70 Off-ramp to Colorado Blvd. LII.III.MOT.A1.Ph2.3.4.46s 46th Avenue South Reconstruction - Monroe St. to Colorado Blvd. I.II.III.MOT.A2 Area 2 - Dahlia St to Sand Creek Bridge - Sta 2085+00 to 2192+37.89 (2.01 miles) 🖶 I.II.III.MOT.A2.Ph1 I.II.III.MOT.A2.Ph1.Stg1 Stage 1 I.II.III.MOT.A2.Ph1.Stg1.N1 Temp MOT work on N. Stapleton Road I.II.III.MOT.A2.Ph1.Stg1.S1 Temp MOT work on S. Stapleton Road I.II.III.MOT.A2.Ph1.Stg1.MED1 Temp MOT work in I-70 Center Median I.II.III.MOT.A2.Ph1.Stg2 Stage 2 I.II.III.MOT.A2.Ph1.Stg2.1 Stapleton Drive North I.II.III.MOT.A2.Ph1.Stg2.1.N1 N. Stapleton Road (Sta 2085+00 to Sta 2104+00) I.II.III.MOT.A2.Ph1.Stg2.1.N N. Stapleton Road (Sta 2104+00 to Sta 2131+00) I.II.III.MOT.A2.Ph1.Stg2.1.N2 N. Stapleton Road (Sta 2131+00 to Sta 2157+50) I.II.III.MOT.A2.Ph1.Stg2.1.N3 N. Stapleton Road (Sta 2157+50 to Sta 2184+00) I.II.III.MOT.A2.Ph1.Stg2.2 Stapleton Drive South I.II.III.MOT.A2.Ph1.Stg2.2.S1 S. Stapleton Road (Sta 2085+00 to Sta 2104+00) I.II.III.MOT.A2.Ph1.Stg2.2.S S. Stapleton Road (Sta 2104+00 to Sta 2131+00) I.II.III.MOT.A2.Ph1.Stg2.2.S2 S. Stapleton Road (Sta 2131+00 to Sta 2157+50) I.II.III.MOT.A2.Ph1.Stg2.2.S3 S. Stapleton Road (Sta 2157+50 to Sta 2184+00) I.II.III.MOT.A2.Ph1.Stg2.DAH Dahlia St. Reconstruction I.II.III.MOT.A2.Ph1.Stg2.HLY Holly St. Reconstruction 🖶 I.II.III.MOT.A2.Ph1.Stg2.MNC Monaco St. Reconstruction I.II.III.MOT.A2.Ph1.Stg2.QBC Quebec St. Reconstruction I.II.III.MOT.A2.Ph1.Stg3 I.II.III.MOT.A2.Ph1.Stg3.WB Westbound I-70 Outside Widening (2105+00 to 2170+00) I.II.III.MOT.A2.Ph1.Stg3.DAH Construct - I-70 EB Bridge Over Dahlia Street (South Half) I.II.III.MOT.A2.Ph1.Stg3.DAH.4 Substructure I.II.III.MOT.A2.Ph1.Stg3.DAH.4.1 West Abutment I.II.III.MOT.A2.Ph1.Stg3.DAH.4.3 East Abutment I.II.III.MOT.A2.Ph1.Stg3.DAH.5 Superstructure I.II.III.MOT.A2.Ph1.Stg3.EB Eastbound I-70 Outside Widening (2085+00 to 2168+00) I.II.III.MOT.A2.Ph1.Stg3.EB.1 Sta 2090+00 to 2110+00 East Bound I.II.III.MOT.A2.Ph1.Stg3.HLY Construct - I-70 WB Bridge Over Holly Street (North Half) I.II.III.MOT.A2.Ph1.Stg3.HLY.4 Substructure I.II.III.MOT.A2.Ph1.Stg3.HLY.4.1 West Abutment I.II.III.MOT.A2.Ph1.Stg3.HLY.4.3 East Abutment

> I.II.III.MOT.A2.Ph1.Stg3.HLY2 Superstructure I.II.III.MOT.A2.Ph1.Stg3.MNC Construct - I-70 EB & WB Bridges Over Monaco Street (Outside)

I.II.III.MOT.A2.Ph1.Stg3.MNC.4 Substructure WBS Code

WBS Name

I.II.III.MOT.A2.Ph1.Stg3.MNC.4.1 West Abutment
I.II.III.MOT.A2.Ph1.Stg3.MNC.2 Superstructure
I.II.III.MOT.A2.Ph1.Stg3.RIRR Construct - WB I-70 / Stapleton Drive N. over RIRR
I.II.III.MOT.A2.Ph1.Stg3.RIRR.4 Substructure
I.II.III.MOT.A2.Ph1.Stg3.RIRR.4.1 West Abutment
I.II.III.MOT.A2.Ph1.Stg3.RIRR.4.3 East Abutment

 I.II.III.MOT.A2.1
 Phase 2

 I.II.III.MOT.A2.1.Stg4
 Stage 1

I.II.III.MOT.A2.Ph1.Stg3.RIRR.2

I.II.III.MOT.A2.Ph1.Stg3.17

 I.II.III.MOT.A2.1.Stg4.WB
 Westbound I-70 (2085+00 to 2114+00)

 I.II.III.MOT.A2.1.Stg4.EB
 Eastbound I-70 (2117+00 to 2136)

 I.II.III.MOT.A2.1.Stg4.EB.5
 Sta 2166+00 to 2196+00 East Bound

LII.III.MOT.A2.1.Stg4.DAH Construct - I-70 WB Bridge Over Dahlia Street (Complete North Portion)

WB I-70 Off-Ramp to Quebec St.

I.II.III.MOT.A2.1.Stg4.DAH.4.1 Substructure
I.II.III.MOT.A2.1.Stg4.DAH.4.1 West Abutment
I.II.III.MOT.A2.1.Stg4.DAH.4.3 East Abutment
I.II.III.MOT.A2.1.Stg4.DAH.2 Superstructure

I.II.III.MOT.A2.1.Stg4.HLY Construct - I-70 EB Bridge Over Holly Street (South Half)

Superstructure

I.II.III.MOT.A2.1.Stg4.HLY.4
Substructure
I.II.III.MOT.A2.1.Stg4.HLY.4.1
West Abutment
I.II.III.MOT.A2.1.Stg4.HLY.4.3
East Abutment
Superstructure

I.II.III.MOT.A2.1.Stg4.MNC Construct - I-70 EB & WB Bridge Over Monaco Street (Inside)

I.II.III.MOT.A2.1.Stg4.MNC.MNC Construct - I-70 EB Bridge Over Monaco Street

I.II.III.MOT.A2.1.Stg4.MNC.4
Substructure
I.II.III.MOT.A2.1.Stg4.MNC.4.1
West Abutment
I.II.III.MOT.A2.1.Stg4.MNC.4.3
East Abutment
U.II.III.MOT.A2.1.Stg4.MNC.2
Superstructure

I.II.III.MOT.A2.1.Stg4.CON2 Construct - EB I-70 Off-Ramp to Quebec St over RIRR

I.II.III.MOT.A2.1.Stg4.CON2.4 Substructure
I.II.III.MOT.A2.1.Stg4.CON2.4.1 West Abutment
I.II.III.MOT.A2.1.Stg4.CON2.4.3 East Abutment
I.II.III.MOT.A2.1.Stg4.CON2.5 Superstructure

I.II.III.MOT.A2.1.Stg4.QBC Construct - I-70 WB Bridge Over Quebec Street (Outside)

I.II.III.MOT.A2.1.Stg4.QBC.4

I.II.III.MOT.A2.1.Stg4.QBC.4.1

I.II.III.MOT.A2.1.Stg4.QBC.4.2

I.II.III.MOT.A2.1.Stg4.QBC.4.3

I.II.III.MOT.A2.1.Stg4.QBC.4.3

III.III.MOT.A2.1.Stg4.QBC.5

Superstructure

I.II.III.MOT.A2.1.Stg4.QBC1 Construct - I-70 EB Bridge Over Quebec Street (Outside)

I.II.III.MOT.A2.1.Stg4.QBC1.4

Substructure

West Abutment

Pier 2

I.II.III.MOT.A2.1.Stg4.QBC1.4.3

East Abutment

I.II.III.MOT.A2.1.Stg4.QBC1.5

I.II.III.MOT.A2.1.Stg4.QBC1.5

III.MOT.A2.2

Phase 3

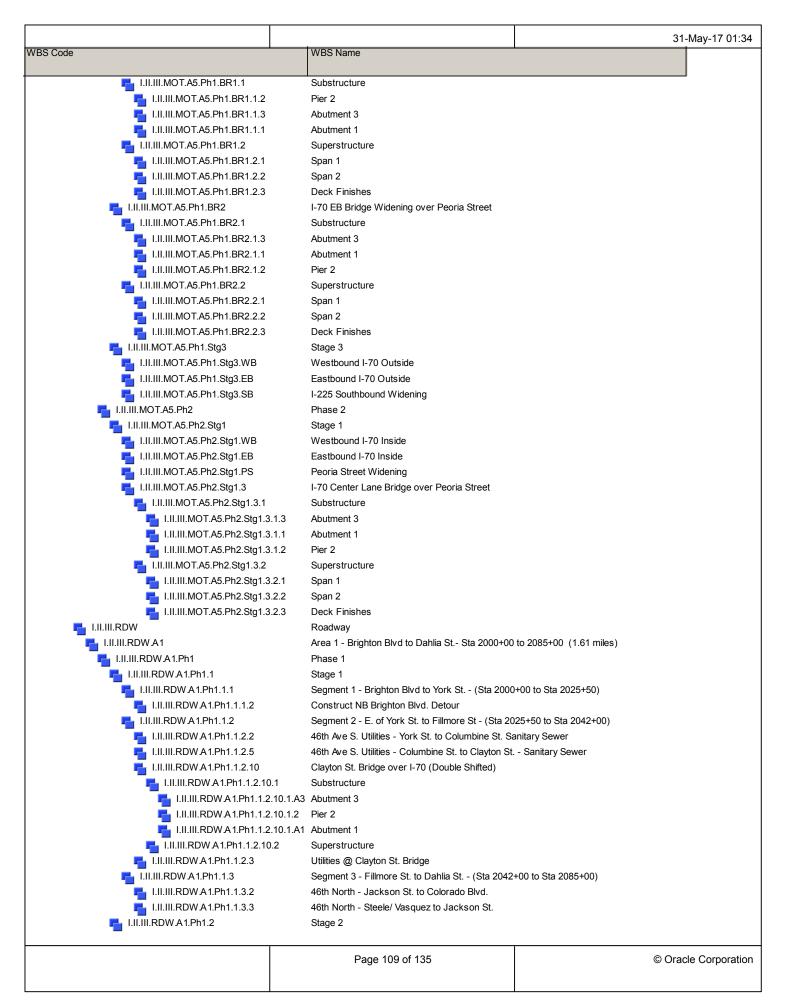
| I.II.III.MOT.A2.2 | Phase 3 | I.II.III.MOT.A2.2.1 | Stage 1 | Stage 1 | Westbound

I.II.III.MOT.A2.2.1.2 Construct Quebec St. (Outside lanes)

I.II.III.MOT.A2.2.1.EB Eastbound I-70
I.II.III.MOT.A2.2.1.EB1 Eastbound
I.II.III.MOT.A2.2.1.WB Westbound I-70

I.II.III.MOT.A2.2.1.DAH Construct - I-70 EB Center Bridge Over Dahlia Street

31-May-17 01:34 WBS Code **WBS Name** I.II.III.MOT.A2.2.1.DAH.4 Substructure 1.II.III.MOT.A2.2.1.DAH.4.1 West Abutment 🖶 I.II.III.MOT.A2.2.1.DAH.4.3 East Abutment I.II.III.MOT.A2.2.1.DAH.2 Superstructure I.II.III.MOT.A2.2.1.HLY Construct - I-70 WB Center Bridge Over Holly Street I.II.III.MOT.A2.2.1.HLY.4 I.II.III.MOT.A2.2.1.HLY.4.1 West Abutment 🖶 I.II.III.MOT.A2.2.1.HLY.4.3 East Abutment I.II.III.MOT.A2.2.1.HLY.2 Superstructure I.II.III.MOT.A2.2.1.QBC Construct - I-70 EB & WB Bridge Over Quebec Street (Center Section) I.II.III.MOT.A2.2.1.QBC.4 I.II.III.MOT.A2.2.1.QBC.4.1 West Abutment I.II.III.MOT.A2.2.1.QBC.4.2 Pier 2 I.II.III.MOT.A2.2.1.QBC.4.3 East Abutment I.II.III.MOT.A2.2.1.QBC.2 Superstructure I.II.III.MOT.A2.2.1.MNC1 Construct - I-70 EB & WB Bridge Over RIRR (Center Section) I.II.III.MOT.A2.2.1.MNC1.4 Substructure I.II.III.MOT.A2.2.1.MNC1.4.1 West Abutment LII.III.MOT.A2.2.1.MNC1.4.3 East Abutment I.II.III.MOT.A2.2.1.MNC1.2 Superstructure I.II.III.MOT.A2.2.2 Stage 2 I.II.III.MOT.A2.2.2.17 Construct Quebec St. (Inside lanes) I.II.III.MOT.A3 Area 3 - Sand Creek Bridge to West of Havana St. - (Sta 2196+00 to Sta 2270+89.00) I.II.III.MOT.A3.KPM Kev Area Milestones 🖶 I.II.III.MOT.A3.UTL Utilities I.II.III.MOT.A3.UTL.ar01 Area 3 Sta 2196+00 to Sta 2270+89.00 I.II.III.MOT.A3.UTL.ar01.1 Telecom I.II.III.MOT.A3.UTL.ar01.2 **Elect Power** I.II.III.MOT.A3.UTL.ar01.4 Water Lines - U/G I.II.III.MOT.A3.UTL.ar01.5 OIL & GAS Lines - U/G I.II.III.MOT.A3.ROW Right of Way - Area 3 Sta 2196+00 TO Sta 2270+89.00 (0.00 miles) I.II.III.MOT.A3.ROW.PREP **ROW Site Preparation** 🖶 I.II.III.MOT.A3.PRO Procurement Area 3 - Sta 2196+00 to Sta 2270+89.00 I.II.III.MOT.A3.PRO.AR3 I.II.III.MOT.A3.Ph1 I.II.III.MOT.A3.Ph1.Stg1 Stage 1 I.II.III.MOT.A3.Ph1.Stg1.WB Westbound I-70 Outside I.II.III.MOT.A3.Ph1.Stg1.EB Eastbound I-70 Outside I.II.III.MOT.A3.Ph1.Stg2 I.II.III.MOT.A3.Ph1.Stg2.WB Westbound I-70 Outside I.II.III.MOT.A3.Ph1.Stg2.EB Eastbound I-70 Outside I.II.III.MOT.A3.Ph1.Stg2.RW Retaining Walls I.II.III.MOT.A3.Ph1.BR Area 3 - EB I-270 Bridge Over I-70 I.II.III.MOT.A3.Ph1.BR.1 EB I-270 over I-70 I.II.III.MOT.A3.Ph1.BR.1.1 Substructure 📇 I.II.III.MOT.A3.Ph1.BR.1.1.1 Abutment 1 I.II.III.MOT.A3.Ph1.BR.1.1.2 Pier 2 🖶 I.II.III.MOT.A3.Ph1.BR.1.1.3 Pier 3 🖶 I.II.III.MOT.A3.Ph1.BR.1.1.4 Pier 4 🖶 I.II.III.MOT.A3.Ph1.BR.1.1.5 Abutment 5 I.II.III.MOT.A3.Ph1.BR.1.2 Superstructure I.II.III.MOT.A3.Ph1.BR.1.2.1 Span 1 I.II.III.MOT.A3.Ph1.BR.1.2.2 Span 2 I.II.III.MOT.A3.Ph1.BR.1.2.3 Span 3 🖶 I.II.III.MOT.A3.Ph1.BR.1.2.4 Span 4 Page 107 of 135 © Oracle Corporation



31-May-17 01:34

WBS Code **WBS Name** 🖶 I.II.III.RDW A 1.Ph1.2.1 Segment 1 - Brighton Blvd to York St. - (Sta 2000+00 to Sta 2025+50) I.II.III.RDW A1.Ph1.2.1.BBLVD1 NB Brighton Blvd. Reconstruction LII.III.RDW A1.Ph1.2.2 Segment 2 - E. of York St. to Fillmore St - (Sta 2025+50 to Sta 2042+00) LII.III.RDW.A1.Ph1.2.2.3 Construct York St. Detour 🖶 I.II.III.RDW.A1.Ph1.2.2.1 46th Ave S. Utilities - York St. to Columbine St. 🖶 I.II.III.RDW A 1.Ph1.2.2.1.1 Storm Drain I.II.III.RDW A 1.Ph1.2.2.5 46th Ave S. Utilities - Columbine St. to Clayton St. LII.III.RDW A 1.Ph1.2.2.5.1 Storm Drain I.II.III.RDW.A1.Ph1.2.2.10 Columbine St. Bridge over I-70 (Double Shifted) I.II.III.RDW A 1.Ph1.2.2.10.1 Substructure I.II.III.RDW A1.Ph1.2.2.10.1.A1 Abutment 3 I.II.III.RDW A 1.Ph1.2.2.10.1.2 Pier 2 I.II.III.RDW.A.1.Ph1.2.2.10.1.A3 Abutment 1 I.II.III.RDW A 1.Ph1.2.2.10.2 Superstructure Spans 1 & 2 I.II.III.RDW A1.Ph1.2.2.4 Utilities @ Columbine St. Bridge LII.III.RDW A1.Ph1.2.3 Segment 3 - Fillmore St. to Dahlia St. - (Sta 2042+00 to Sta 2085+00) I.II.III.RDW.A1.Ph1.2.3.5 Steele/Vasquez St. (Roadway Only) I.II.III.RDW.A1.Ph1.ST3 Stage 3 Segment 1 - Brighton Blvd to York St. - (Sta 2000+00 to Sta 2025+50) I.II.III.RDW A1.Ph1.ST3.S1 I.II.III.RDW A1.Ph1.ST3.S1.BBLVD1 SB Brighton Blvd. Reconstruction I.II.III.RDW A1.Ph1.ST3.S2 Segment 2 - E. of York St. to Fillmore St - (Sta 2025+50 to Sta 2042+00) I.II.III.RDW A 1.Ph1.ST3.S2.2 Station 2026+00 to Station 2029+00 I.II.III.RDW A 1.Ph1.ST3.S2.5 Josephine St. Segment 3 - Fillmore St. to Dahlia St. - (Sta 2042+00 to Sta 2085+00) I.II.III.RDW A1.Ph1.ST3.S3 LII.III.RDW A1.Ph1.ST3.S3.7 Station 2042+00 to Station 2044+50-1 LII.III.RDW.A1.Ph1.ST3.S3.8 Station 2045+00 to Station 2051+50-1 I.II.III.RDW.A1.Ph1.ST3.S3.1 46th Avenue N. Overhang - Fillmore St. to Milwaukee St. I.II.III.RDW A 1.Ph1.ST3.S3.1.E6 Straddle Bent E6 I.II.III.RDW A1.Ph1.ST3.S3.1.E5 Straddle Bent E5 I.II.III.RDW A1.Ph1.ST3.S3.1.E4 Straddle Bent E4 LII.III.RDW A 1.Ph1.ST3.S3.1.2 Superstructure Spans 1 & 2 I.II.III.RDW A 1.Ph 1.ST 3.S 3.9 46th Avenue N. Overhang - Clayton St. to Fillmore St. I.II.III.RDW A 1.Ph1.ST3.S3.9.E3 Straddle Bent E3 I.II.III.RDW A1.Ph1.ST3.S3.9.E2 Straddle Bent E2 I.II.III.RDW.A1.Ph1.ST3.S3.9.E1 Straddle Bent E1 I.II.III.RDW A 1.Ph1.ST3.S3.9.2 Superstructure Spans 1 & 2 I.II.III.RDW A1.Ph1.ST3.S3.2 Construct Temp 46th Ave S. Detour - Clayton St. to Milwaukee St. I.II.III.RDW A 1.Ph1.ST3.S3.4 Modify WB I-70 Detour On-Ramp from Steele St./Vasquez Blvd. 🖶 I.II.III.RDW A1.Ph1.ST3.S3.13 Station 2042+00 to Station 2044+50 I.II.III.RDW A1.Ph1.ST3.S3.12 Fillmore St. Bridge over I-70 - Station 2044+50 to Station 2045+00 L.II.III.RDW A1.Ph1.ST3.S3.12.1 Substructure I.II.III.RDW A 1.Ph1.ST3.S3.12 Abutment 3 I.II.III.RDW.A1.Ph1.ST3.S3.12 Pier 2 I.II.III.RDW.A1.Ph1.ST3.S3.12 Abutment 1 I.II.III.RDW A1.Ph1.ST3.S3.12.2 Superstructure Spans 1 & 2 I.II.III.RDW A1.Ph1.ST3.S3.3 Station 2045+00 to Station 2051+50 I.II.III.RDW A 1.Ph1.ST3.S3.6 Construct NB Colorado Blvd. to WB I-70 Temp On-Ramp 🖶 I.II.III.RDW A 1.Ph1.ST3.S3.5 Construct SB Colorado Blvd. to EB I-70 Temp On-Ramp I.II.III.RDW.A1.Ph1.4 LII.III.RDW A1.Ph1.4.3 Segment 3 - Fillmore St. to Dahlia St. - (Sta 2042+00 to Sta 2085+00) I.II.III.RDW A1.Ph1.4.3.4 Monroe Street LII.III.RDW A 1.Ph1.4.3.5 Garfield St. / Cul-de-sac I.II.III.RDW A1.Ph1.4.3.46s 2 46th Avenue North Reconstruction - Monroe St. to Colorado Blvd. I.II.III.RDW A 1.Ph1.4.3.6 Colorado Blvd (West Half) - Station 2077+50 to Station 2078+50 🖶 I.II.III.RDW A1.Ph1.4.3.6.1 Drainage Ponds Page 110 of 135 © Oracle Corporation

31-May-17 01:34 WBS Code **WBS Name** LII.III.RDW A1.Ph1.4.3.1 Station 2080+00 to Station 2085+00 I.II.III.RDW A 1.Ph1.4.3.46s 11 WB I-70/Stapleton Drive North Exit Ramp to Colorado Blvd. I.II.III.RDW.A1.Ph1.5 LII.III.RDW.A1.Ph1.5.2 Segment 1 - Brighton Blvd to York St. - (Sta 2000+00 to Sta 2025+50) I.II.III.RDW A1.Ph1.5.2.7 46th Avenue North - High St. to Gaylord St. LII.III.RDW A1.Ph1.5.2.8 Station 2006+00 to Station 2016+00 I.II.III.RDW A 1.Ph1.5.2.9 Station 2018+00 to Station 2020+00 LII.III.RDW A1.Ph1.5.2.10 Station 2016+00 to Station 2018+00 I.II.III.RDW A1.Ph1.5.2.11 Station 2020+00 to Station 2022+50 I.II.III.RDW A1.Ph1.5.2.12 Station 2022+50 to Station 2025+50 LII.III.RDW A 1.Ph1.5.1 Segment 2 - E. of York St. to Fillmore St - (Sta 2025+50 to Sta 2042+00) LII.III.RDW A 1.Ph1.5.1.7 46th Avenue North - York St. to Gaylord St. 🖶 I.II.III.RDW A1.Ph1.5.1.11 Station 2030+00 to Station 2032+00 LII.III.RDW A 1.Ph1.5.1.11.1 North Span 🖶 I.II.III.RDW A 1.Ph1.5.1.11.2 South Span I.II.III.RDW A 1.Ph1.5.1.12 Station 2036+26 to Station 2040+66 (Cover Section) - 11b I.II.III.RDW A 1.Ph1.5.1.12.1 North Span I.II.III.RDW A1.Ph1.5.1.12.2 South Span 🖶 I.II.III.RDW A1.Ph1.5.1.12.4 Cover/Deck LII.III.RDW A1.Ph1.5.1.14 Station 2033+00 to Station 2036+26 (Cover Section) - 11a LII.III.RDW A1.Ph1.5.1.14.6 North Span I.II.III.RDW A 1.Ph1.5.1.14.6.3 North Span 🖶 I.II.III.RDW A1.Ph1.5.1.14.7 South Span I.II.III.RDW A 1.Ph1.5.1.14.7.1 South Span 🖶 I.II.III.RDW A1.Ph1.5.1.14.4 Cover/Deck I.II.III.RDW.A1.Ph1.5.1.15 46th North - Over Cover - Station 2033+00 to Station 2040+50 I.II.III.RDW A1.Ph1.5.1.16 Station 2041+50 to Station 2042+00+ 📇 I.II.III.RDW A 1.Ph1.5.1.16.N SPAN North Span 🖶 I.II.III.RDW.A1.Ph1.5.3 Segment 3 - Fillmore St. to Dahlia St. - (Sta 2042+00 to Sta 2085+00) LII.III.RDW A 1.Ph1.5.3.7 WB I-70 On-Ramp from Steele St/Vasquez Blvd. I.II.III.RDW A 1.Ph1.5.3.9 Station 2045+00 to Station 2051+50 🖶 I.II.III.RDW A1.Ph1.5.3.11 Station 2051+50 to Station 2054+00 LII.III.RDW.A1.Ph1.5.3.12 Station 2054+00 to Station 2060+00 🖶 I.II.III.RDW A1.Ph1.5.3.12.3 North Span I.II.III.RDW A 1.Ph1.5.3.14 Station 2060+00 to Station 2064+50 🖶 I.II.III.RDW A1.Ph1.5.3.14.3 North Span I.II.III.RDW A1.Ph1.5.3.16 Station 2064+50 to Station 2066+00 🖶 I.II.III.RDW A1.Ph1.5.3.17 Station 2066+00 to Station 2072+00 🖶 I.II.III.RDW A 1.Ph1.5.3.18 Station 2072+00 to Station 2077+50 🖶 I.II.III.RDW A 1.Ph1.5.3.46s 41 Complete WB I-70 On-ramp From Colorado Blvd. I.II.III.RDW A 1.Ph1.5.3.19 Colorado Blvd (East Half) - Station 2078+50 to Station 2080+00 I.II.III.RDW.A1.Ph2 I.II.III.RDW.A1.Ph2.1 Stage 1 🖶 I.II.III.RDW.A1.Ph2.1.2 Segment 1 - Brighton Blvd to York St. - (Sta 2000+00 to Sta 2025+50) 🖶 I.II.III.RDW A1.Ph2.1.2.7 Station 2006+00 to Station 2016+00 I.II.III.RDW A 1.Ph2.1.2.8 Station 2016+00 to Station 2018+00 LII.III.RDW A1.Ph2.1.2.8.3 South Span 🖶 I.II.III.RDW A1.Ph2.1.2.9 Station 2018+00 to Station 2020+00 🖶 I.II.III.RDW A 1.Ph2.1.2.9.1 North Span LII.III.RDW A 1.Ph2.1.2.9.3 South Span Station 2020+00 to Station 2022+50 LII.III.RDW A1.Ph2.1.2.10 🖶 I.II.III.RDW A 1.Ph2.1.2.10.2 South Span Station 2022+50 to Station 2025+50 🖶 I.II.III.RDW A1.Ph2.1.2.11 LII.III.RDW A 1.Ph2.1.1 Segment 2 - E. of York St. to Fillmore St - (Sta 2025+50 to Sta 2042+00) I.II.III.RDW A1.Ph2.1.1.3 Station 2026+00 to Station 2029+00

31-May-17 01:34 WBS Code **WBS Name** LII.III.RDW A 1.Ph2.1.1.4 Station 2041+50 to Station 2042+00 I.II.III.RDW A 1.Ph2.1.1.4.SSPAN South Span 1.II.III.RDW A1.Ph2.1.4 Segment 3 - Fillmore St. to Dahlia St. - (Sta 2042+00 to Sta 2085+00) LII.III.RDW.A1.Ph2.1.4.10 Station 2042+00 to Station 2044+00 I.II.III.RDW A1.Ph2.1.4.11 Station 2051+50 to Station 2052+50 I.II.III.RDW A1.Ph2.1.4.12 Station 2054+00 to Station 2059+00 I.II.III.RDW A1.Ph2.1.4.14 Station 2060+00 to Station 2064+50 I.II.III.RDW A1.Ph2.1.4.15 Station 2064+50 to Station 2066+00 I.II.III.RDW.A1.Ph2.1.4.16 Station 2066+00 to Station 2072+00 📥 I.II.III.RDW A1.Ph2.1.4.17 Station 2072+00 to Station 2077+50 LII.III.RDW A 1.Ph2.1.4.18 Station 2080+00 to Station 2088+00 🖶 I.II.III.RDW A 1.Ph2.1.4.18.2 South Span I.II.III.RDW.A1.Ph2.2 Stage 2 I.II.III.RDW A 1.Ph2.2.1 Segment 3 - Fillmore St. to Dahlia St. - (Sta 2042+00 to Sta 2085+00) I.II.III.RDW A1.Ph2.2.1.46s 1 Begin EB I-70 Off-ramp to Colorado Blvd. I.II.III.RDW.A1.Ph2.3 Stage 3 Segment 1 - Brighton Blvd to York St. - (Sta 2000+00 to Sta 2025+50) I.II.III.RDW A1.Ph2.3.2 LII.III.RDW A1.Ph2.3.2.4 Station 2006+00 to Station 2016+00 Construct - I-70 EB On-ramp from Brighton Blvd. LII.III.RDW A 1.Ph2.3.2.5 I.II.III.RDW A 1.Ph2.3.2.46s 11 46th Avenue South Reconstruction - Brighton St. to York St. LII.III.RDW.A1.Ph2.3.1 Segment 2 - E. of York St. to Fillmore St - (Sta 2025+50 to Sta 2042+00) I.II.III.RDW A 1.Ph2.3.1.2 York St. - 46th Avenue South to 45th I.II.III.RDW A 1.Ph2.3.1.2.1 Drainage York St. to UPRR 1st 120' Cast-in-Place I.II.III.RDW A1.Ph2.3.1.2.1.1 I.II.III.RDW A 1.Ph2.3.1.46s 11 46th Avenue South Reconstruction - York St. to Fillmore St. I.II.III.RDW A 1.Ph2.3.1.46s 11.1 Columbine St. I.II.III.RDW A 1.Ph2.3.1.46s 11.2 Clayton St. 🖶 I.II.III.RDW.A1.Ph2.3.4 Segment 3 - Fillmore St. to Dahlia St. - (Sta 2042+00 to Sta 2085+00) I.II.III.RDW A 1.Ph2.3.4.3 Station 2072+00 to Station 2077+50 I.II.III.RDW A 1.Ph2.3.4.46s 21 46th Avenue South Reconstruction - Fillmore St. to Steele St. I.II.III.RDW A 1.Ph2.3.4.46s 21.1 Fillmore St. I.II.III.RDW A 1.Ph2.3.4.46s 21.4 Cook St. I.II.III.RDW A1.Ph2.3.4.46s 21.3 Milwaukee St.

LII.III.RDW A1.Ph2.3.4.46s 21.2 I.II.III.RDW A 1.Ph2.3.4.4

I.II.III.RDW A 1.Ph2.3.4.46s 11 🖶 I.II.III.RDW A 1.Ph2.3.4.46s 31

🖶 I.II.III.RDW A 1.Ph2.3.4.46s 41 I.II.III.RDW A1.Ph2.3.4.46s 5

I.II.III.RDW.A2 🖶 I.II.III.RDW.A2.Ph1 I.II.III.RDW.A2.Ph1.Stg1

> 🖶 I.II.III.RDW A2.Ph1.Stg1.N I.II.III.RDW A2.Ph1.Stg1.S 🖶 I.II.III.RDW A2.Ph1.Stg1.MED I.II.III.RDW.A2.Ph1.Stg2

LII.III.RDW A2.Ph1.Stg2.3 🖶 I.II.III.RDW.A2.Ph1.Stg2.3.N1 I.II.III.RDW A2.Ph1.Stg 2.3.N I.II.III.RDW A2.Ph1.Stg 2.3.N2 I.II.III.RDW A2.Ph1.Stg 2.3.N3

I.II.III.RDW A2.Ph1.Stg2.4 I.II.III.RDW A2.Ph1.Stg 2.4.S1 I.II.III.RDW A2.Ph1.Stg 2.4.S 📘 I.II.III.RDW A2.Ph1.Stg2.4.S2 Jackson St.

46th Avenue South Reconstruction - Steele St. to Monroe St. Complete EB I-70 Off-ramp to Steele St.

46th Avenue South Reconstruction - Monroe St. to Colorado Blvd. Area 2 - Dahlia St to Sand Creek Bridge - Sta 2085+00 to 2192+37.89 (2.01 miles)

Phase 1

Complete EB I-70 Off-ramp to Colorado Blvd.

Temp MOT work on N. Stapleton Road Temp MOT work on S. Stapleton Road Temp MOT work in I-70 Center Median

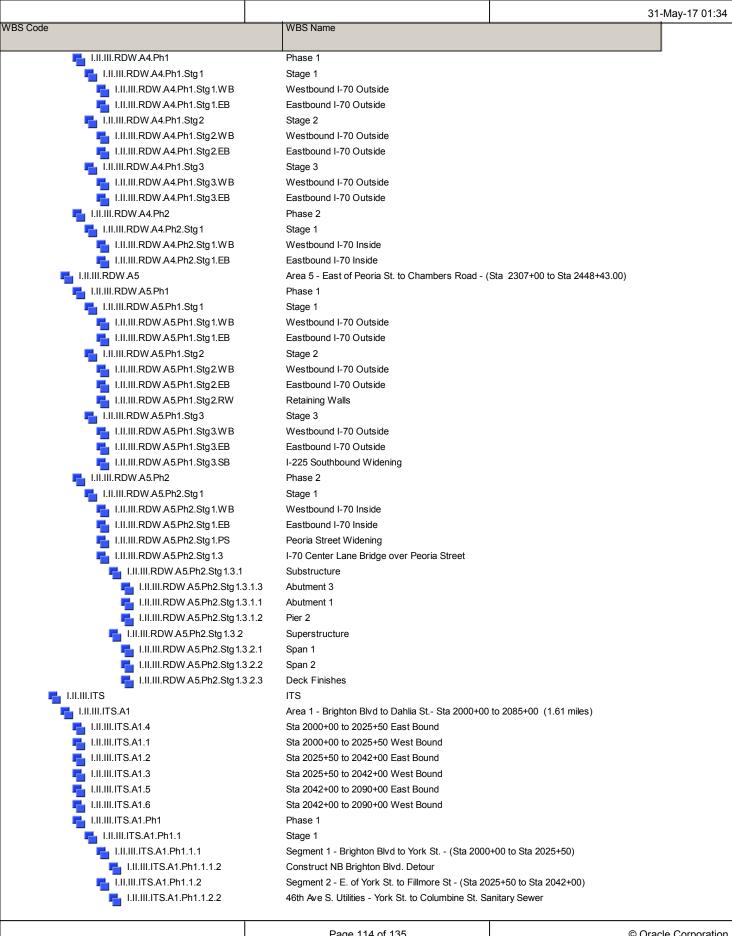
Station 2077+50 to Station 2088+00

Stage 2 Stapleton Drive North

N. Stapleton Road (Sta 2085+00 to Sta 2104+00) N. Stapleton Road (Sta 2104+00 to Sta 2131+00) N. Stapleton Road (Sta 2131+00 to Sta 2157+50) N. Stapleton Road (Sta 2157+50 to Sta 2184+00) Stapleton Drive South

S. Stapleton Road (Sta 2085+00 to Sta 2104+00) S. Stapleton Road (Sta 2104+00 to Sta 2131+00) S. Stapleton Road (Sta 2131+00 to Sta 2157+50)

		31-May-17 01:34
WBS Code	WBS Name	3.11.5, 7.5.15
I.II.III.RDW A2.Ph1.Stg 24.S)
I.II.III.RDW A2.Ph1.Stg2.DAH1	Dahlia St. Reconstruction	
I.II.III.RDW A2.Ph1.Stg2.HLY1	Holly St. Reconstruction	
I.II.III.RDW A2.Ph1.Stg2.MNC1	Monaco St. Reconstruction Quebec St. Reconstruction	
I.II.III.RDW A2.Ph1.Stg2.QBC1 III.III.RDW A2.Ph1.Stg3	Stage 3	
I.II.III.RDW A2.Ph1.Stg3.WB1	Westbound I-70 Outside Widening (2105+00 to	2170+00)
I.II.III.RDW A2.Ph1.Stg3.EB1	Eastbound I-70 Outside Widening (2085+00 to 2	•
I.II.III.RDW A2.Ph1.Stg 3.EB1	• ,	
I.II.III.RDW A2.Ph1.Stg3.1	WB I-70 Off-Ramp to Quebec St.	
I.II.III.RDW.A2.1	Phase 2	
I.II.III.RDW.A2.1.Stg4	Stage 1	
I.II.III.RDW A2.1.Stg4.WB1	Westbound I-70 (2085+00 to 2114+00)	
I.II.III.RDW A2.1.Stg4.EB1	Eastbound I-70 (2117+00 to 2136+00)	
I.II.III.RDW A2.1.Stg4.EB1.5	Sta 2166+00 to 2196+00 East Bound	
I.II.III.RDW.A2.2	Phase 3	
I.II.III.RDW A2.2.1	Stage 1	
I.II.III.RDW A2.2.1.WB11	Westbound	
I.II.III.RDW A2.2.1.1	Construct Quebec St. (Outside lanes)	
I.II.III.RDW A2.2.1.EB2	Eastbound I-70	
I.II.III.RDW A2.2.1.EB11	Eastbound	
I.II.III.RDW A2.2.1.WB2	Westbound I-70	
I.II.III.RDW A2.2 2 I.II.III.RDW A2.2 2.1	Stage 2 Construct Quebec St. (Inside lanes)	
I.II.III.RDW A3	Area 3 - Sand Creek Bridge to West of Havana	St - (Sta 2196+00 to Sta 2270+89 00)
I.II.III.RDW.A3.Ph1	Phase 1	oi. (Sid 2130.00 to Sid 2210.00.00)
I.II.III.RDW.A3.Ph1.Stg1	Stage 1	
I.II.III.RDW A3.Ph1.Stg 1.WB	Westbound I-70 Outside	
I.II.III.RDW A3.Ph1.Stg1.EB	Eastbound I-70 Outside	
I.II.III.RDW A3.Ph1.Stg2	Stage 2	
I.II.III.RDW A3.Ph1.Stg2.WB	Westbound I-70 Outside	
I.II.III.RDW A3.Ph1.Stg2.EB	Eastbound I-70 Outside	
I.II.III.RDW A3.Ph1.Stg2.RW	Retaining Walls	
I.II.III.RDW.A3.Ph1.BR	Area 3 - EB I-270 Bridge Over I-70	
I.II.III.RDW A3.Ph1.BR.1	EB I-270 over I-70	
I.II.III.RDW A3.Ph1.BR.1.1	Substructure	
I.II.III.RDW A3.Ph1.BR.1.		
I.II.III.RDW A3.Ph1.BR.1.		
I.II.III.RDW A3.Ph1.BR.1.		
I.II.III.RDW A3.Ph1.BR.1.1		
I.II.III.RDW A3.Ph1.BR.1.		
☐ I.II.III.RDW A3.Ph1.BR.1.2 ☐ I.II.III.RDW A3.Ph1.BR.1.2	Superstructure 2.1 Span 1	
I.II.III.RDW A3.PH1.BR.1.2	·	
I.II.III.RDW A3.Ph1.BR.1.2		
I.II.III.RDW A3.Ph1.BR.1.2		
I.II.III.RDW A3.Ph1.BR.1.2		
I.II.III.RDW A3.Ph1.Stg3	Stage 3	
I.II.III.RDW A3.Ph1.Stg3.WB	Westbound I-70 Outside	
I.II.III.RDW A3.Ph1.Stg3.EB	Eastbound I-70 Outside	
I.II.III.RDW.A3.Ph2	Phase 2	
I.II.III.RDW A3.Ph2.1	Stage 1	
I.II.III.RDW A3.Ph2.1.WB	Westbound I-70 Inside	
I.II.III.RDW A3.Ph2.1.EB	Eastbound I-70 Inside	
I.II.III.RDW.A4	Area 4 - West of Havana St. to East of Havana	St (Sta 2272+00 to Sta 2307+00)
	Page 113 of 135	© Oracle Corporation



I.II.III.ITS.A1.Ph1.1.2.10.2 Superstructure
I.II.III.ITS.A1.Ph1.1.2.3 Utilities @ Clayton St. Bridge

LII.III.ITS.A1.Ph1.1.3 Segment 3 - Fillmore St. to Dahlia St. - (Sta 2042+00 to Sta 2085+00)

I.II.III.ITS.A1.Ph1.1.3.555 Construct Steele St./Vasquez Blvd. Detour

I.II.III.ITS.A1.Ph1.1.3.1 Construct WB I-70 Detour On-Ramp from Steele St./Vasquez Blvd.

I.II.III.ITS.A1.Ph1.1.3.1046th North - Jackson St. to Colorado Blvd.I.II.III.ITS.A1.Ph1.1.3.946th North - Steele/ Vasquez to Jackson St.

I.II.III.ITS.A1.Ph1.2 Stage 2

L.II.III.ITS.A1.Ph1.2.1 Segment 1 - Brighton Blvd to York St. - (Sta 2000+00 to Sta 2025+50)

I.II.III.ITS.A1.Ph1.2.1.BBLVD NB Brighton Blvd. Reconstruction

L.II.III.ITS.A1.Ph1.2.2 Segment 2 - E. of York St. to Fillmore St - (Sta 2025+50 to Sta 2042+00)

I.II.III.ITS.A1.Ph1.2.2.3 Construct York St. Detour

I.II.III.ITS.A1.Ph1.2.2.1 46th Ave S. Utilities - York St. to Columbine St.

I.II.III.ITS.A1.Ph1.2.2.1.1 Storm Drain

I.II.III.ITS.A1.Ph1.2.2.5 46th Ave S. Utilities - Columbine St. to Clayton St.

I.II.III.ITS.A1.Ph1.2.2.5.1 Storm Drain

I.II.III.ITS.A1.Ph1.2.2.10 Columbine St. Bridge over I-70 (Double Shifted)

I.II.III.ITS.A1.Ph1.2.2.10.1 Substructure
I.II.III.ITS.A1.Ph1.2.2.10.1.A1 Abutment 3
I.II.III.ITS.A1.Ph1.2.2.10.1.2 Pier 2
I.II.III.ITS.A1.Ph1.2.2.10.1.A3 Abutment 1

I.II.III.ITS.A1.Ph1.2.2.10.2 Superstructure Spans 1 & 2
Utilities @ Columbine St. Bridge

L.II.III.ITS.A1.Ph1.2.3 Segment 3 - Fillmore St. to Dahlia St. - (Sta 2042+00 to Sta 2085+00)

I.II.III.ITS.A1.Ph1.2.3.4 Steele/Vasquez St. (Roadway Only)
I.II.III.ITS.A1.Ph1.2.3.3 Steele/Vasquez St. Bridge over I-70
I.II.III.ITS.A1.Ph1.2.3.3.1 Substructure

I.II.III.ITS.A1.Ph1.2.3.3.1.A1 Abutment 3
I.II.III.ITS.A1.Ph1.2.3.3.1.P2 Pier 2
I.II.III.ITS.A1.Ph1.2.3.3.1.A3 Abutment 1
I.III.III.ITS.A1.Ph1.2.3.3.2 Superstructure

LII.III.ITS.A1.Ph1.2.3.2 Cook St. over I-70 (All N. Span & 1/2 S. Span)

I.II.III.ITS.A1.Ph1.2.3.2.1

I.II.III.ITS.A1.Ph1.2.3.2.1.A1

Abutment 3

I.II.III.ITS.A1.Ph1.2.3.2.1.2

I.II.III.ITS.A1.Ph1.2.3.2.1.A3

Abutment 1

I.II.III.ITS.A1.Ph1.2.3.2.2

Superstructure

I.II.III.ITS.A1.Ph1.2.3.10

BNSF Railroad over I-70

I.II.III.ITS.A1.Ph1.2.3.10.2 Superstructure Spans 1 & 2

I.II.III.ITS.A1.Ph1.2.3.1 Monroe Street over I-70 (All N. Span & 1/2 S. Span)

I.II.III.ITS.A1.Ph1.2.3.1.3

Substructure

I.II.III.ITS.A1.Ph1.2.3.1.3.A1

Abutment 3

I.II.III.ITS.A1.Ph1.2.3.1.3.P2

Pier 2

I.II.III.ITS.A1.Ph1.2.3.1.3.A3

Abutment 1

I.II.III.ITS.A1.Ph1.2.3.1.4 Superstructure Spans 1 & 2

I.II.III.ITS.A1.Ph1.ST3 Stage 3 I.II.III.ITS.A1.Ph1.ST3.S1 Segment 1 - Brighton Blvd to York St. - (Sta 2000+00 to Sta 2025+50) 🖶 I.II.III.ITS.A1.Ph1.ST3.S1.BBLVD SB Brighton Blvd. Reconstruction I.II.III.ITS.A1.Ph1.ST3.S2 Segment 2 - E. of York St. to Fillmore St - (Sta 2025+50 to Sta 2042+00) LII.III.ITS.A1.Ph1.ST3.S2.4 Segment 2 - E. of York St. to Fillmore St - (Sta 2025+50 to Sta 2042+00) LII.III.ITS.A1.Ph1.ST3.S2.4.1 Station 2025+50 to Station 2027+50 🖶 I.II.III.ITS.A1.Ph1.ST3.S2.1 Station 2026+00 to Station 2029+00 I.II.III.ITS.A1.Ph1.ST3.S2.2 York St. Bridge over I-70 (All of Span 2 and 1/2 of Span 1) - East Half I.II.III.ITS.A1.Ph1.ST3.S2.2.1 I.II.III.ITS.A1.Ph1.ST3.S2.2.1./ Abutment 3 I.II.III.ITS.A1.Ph1.ST3.S2.2.1.I Pier 2 I.II.III.ITS.A1.Ph1.ST3.S2.2.1./ Abutment 1 I.II.III.ITS.A1.Ph1.ST3.S2.2.2 Superstructure - Spans 1 & 2 I.II.III.ITS.A1.Ph1.ST3.S2.9 46th Avenue N. Overhang - York St. to Josephine St. I.II.III.ITS.A1.Ph1.ST3.S2.9.W3 Straddle Bent W3 I.II.III.ITS.A1.Ph1.ST3.S2.9.W2 Straddle Bent W2 I.II.III.ITS.A1.Ph1.ST3.S2.9.W1 Straddle Bent W1 I.II.III.ITS.A1.Ph1.ST3.S2.9.2 Superstructure Spans 1 & 2 LII.III.ITS.A1.Ph1.ST3.S2.3 Josephine St. I.II.III.ITS.A1.Ph1.ST3.S2.10 Josephine St. Bridge over I-70 I.II.III.ITS.A1.Ph1.ST3.S2.10.1 Substructure I.II.III.ITS.A1.Ph1.ST3.S2.10.1 Abutment 3 I.II.III.ITS.A1.Ph1.ST3.S2.10.1.2 Pier 2 I.II.III.ITS.A1.Ph1.ST3.S2.10.1 Abutment 1 LII.III.ITS.A1.Ph1.ST3.S2.10.2 Superstructure Spans 1 & 2 I.II.III.ITS.A1.Ph1.ST3.S3 Segment 3 - Fillmore St. to Dahlia St. - (Sta 2042+00 to Sta 2085+00) I.II.III.ITS.A1.Ph1.ST3.S3.9 46th Avenue N. Overhang - Clayton St. to Fillmore St. I.II.III.ITS.A1.Ph1.ST3.S3.9.E3 Straddle Bent E3 1.II.III.ITS.A1.Ph1.ST3.S3.9.E2 Straddle Bent F2 🖶 I.II.III.ITS.A1.Ph1.ST3.S3.9.E1 Straddle Bent E1 I.II.III.ITS.A1.Ph1.ST3.S3.9.2 Superstructure Spans 1 & 2 🖶 I.II.III.ITS.A1.Ph1.ST3.S3.1 46th Avenue N. Overhang - Fillmore St. to Milwaukee St. 🖶 I.II.III.ITS.A1.Ph1.ST3.S3.1.E6 Straddle Bent E6 🖶 I.II.III.ITS.A1.Ph1.ST3.S3.1.E5 Straddle Bent E5 I.II.III.ITS.A1.Ph1.ST3.S3.1.E4 Straddle Bent E4 I.II.III.ITS.A1.Ph1.ST3.S3.1.2 Superstructure Spans 1 & 2 LII.III.ITS.A1.Ph1.ST3.S3.2 Construct Temp 46th Ave S. Detour - Clayton St. to Milwaukee St. 🖶 I.II.III.ITS.A1.Ph1.ST3.S3.4 Modify WB I-70 Detour On-Ramp from Steele St./Vasquez Blvd. 🖶 I.II.III.ITS.A1.Ph1.ST3.S3.13 Station 2042+00 to Station 2044+50 I.II.III.ITS.A1.Ph1.ST3.S3.12 Fillmore St. Bridge over I-70 - Station 2044+50 to Station 2045+00 L.II.III.ITS.A1.Ph1.ST3.S3.12.1 Substructure I.II.III.ITS.A1.Ph1.ST3.S3.12.1 Abutment 3 I.II.III.ITS.A1.Ph1.ST3.S3.12.1.2 Pier 2 I.II.III.ITS.A1.Ph1.ST3.S3.12.1 Abutment 1 I.II.III.ITS.A1.Ph1.ST3.S3.12.2 Superstructure Spans 1 & 2 I.II.III.ITS.A1.Ph1.ST3.S3.3 Station 2045+00 to Station 2051+50 I.II.III.ITS.A1.Ph1.ST3.S3.6 Construct NB Colorado Blvd. to WB I-70 Temp On-Ramp 🖶 I.II.III.ITS.A1.Ph1.ST3.S3.5 Construct SB Colorado Blvd. to EB I-70 Temp On-Ramp I.II.III.ITS.A1.Ph1.4 I.II.III.ITS.A1.Ph1.4.3 Segment 3 - Fillmore St. to Dahlia St. - (Sta 2042+00 to Sta 2085+00) LII.III.ITS.A1.Ph1.4.3.46s 46th Avenue North Reconstruction - Monroe St. to Colorado Blvd. I.II.III.ITS.A1.Ph1.4.3.1 Monroe Street LII.III.ITS.A1.Ph1.4.3.3 Garfield St. / Cul-de-sac 📇 I.II.III.ITS.A1.Ph1.4.3.17 Colorado Blvd (West Half) - Station 2077+50 to Station 2078+50 I.II.III.ITS.A1.Ph1.4.3.17.1 Drainage Ponds

31-May-17 01:34 WBS Code **WBS Name** LII.III.ITS.A1.Ph1.4.3.2 Colorado Blvd. Bridge - (West Half) 🖶 I.II.III.ITS.A1.Ph1.4.3.2.1 Substructure I.II.III.ITS.A1.Ph1.4.3.2.1.A3 Abutment 3 I.II.III.ITS.A1.Ph1.4.3.2.1.2 Pier 2 🖶 I.II.III.ITS.A1.Ph1.4.3.2.1.A1 Abutment 1 LII.III.ITS.A1.Ph1.4.3.2.2 Superstructure - Spans 1 & 2 📥 I.II.III.ITS.A1.Ph1.4.3.7 Station 2080+00 to Station 2085+00 I.II.III.ITS.A1.Ph1.4.3.7.3 North Span I.II.III.ITS.A1.Ph1.4.3.46s1 WB I-70/Stapleton Drive North Exit Ramp to Colorado Blvd. I.II.III.ITS.A1.Ph1.5 I.II.III.ITS.A1.Ph1.5.2 Segment 1 - Brighton Blvd to York St. - (Sta 2000+00 to Sta 2025+50) LII.III.ITS.A1.Ph1.5.2.9 46th Avenue North - High St. to Gaylord St. 1.II.III.ITS.A1.Ph1.5.2.2 Station 2006+00 to Station 2016+00 1.II.III.ITS.A1.Ph1.5.2.4 Station 2018+00 to Station 2020+00 1.II.III.ITS.A1.Ph1.5.2.5 Station 2016+00 to Station 2018+00 L.II.III.ITS.A1.Ph1.5.2.3 Station 2020+00 to Station 2022+50 I.II.III.ITS.A1.Ph1.5.2.6 Station 2022+50 to Station 2025+50 🖶 I.II.III.ITS.A1.Ph1.5.2.1 Construct - I-70 WB Bridge Over Brighton Blvd. Street (North 1/3rd) LII.III.ITS.A1.Ph1.5.2.1.1 Substructure I.II.III.ITS.A1.Ph1.5.2.1.1.A1 West Abutment I.II.III.ITS.A1.Ph1.5.2.1.1.2 Pier 2 I.II.III.ITS.A1.Ph1.5.2.1.1.A3 East Abutment 🖶 I.II.III.ITS.A1.Ph1.5.2.1.2 Superstructure I.II.III.ITS.A1.Ph1.5.1 Segment 2 - E. of York St. to Fillmore St - (Sta 2025+50 to Sta 2042+00) 1.II.III.ITS.A1.Ph1.5.1.2 Construct York St. Bridge (West Half) - Station 2025+50 to Station 2026+00 I.II.III.ITS.A1.Ph1.5.1.2.1 Substructure LII.III.ITS.A1.Ph1.5.1.2.1.A1 Abutment 3 LII.III.ITS.A1.Ph1.5.1.2.1.P2 Pier 2 I.II.III.ITS.A1.Ph1.5.1.2.1.A3 Abutment 1 I.II.III.ITS.A1.Ph1.5.1.2.2 Superstructure - Spans 1 & 2 1.II.III.ITS.A1.Ph1.5.1.3 46th Avenue North - York St. to Gaylord St. LII.III.ITS.A1.Ph1.5.1.1 Station 2030+00 to Station 2032+00 L.II.III.ITS.A1.Ph1.5.1.1.1 North Span 🖶 I.II.III.ITS.A1.Ph1.5.1.1.2

> LII.III.ITS.A1.Ph1.5.1.9 46th Avenue N. Overhang - Josephine St. to Columbine St. I.II.III.ITS.A1.Ph1.5.1.9.W4 Straddle Bent W4 I.II.III.ITS.A1.Ph1.5.1.9.W5 Straddle Bent W5

I.II.III.ITS.A1.Ph1.5.1.9.W6 Straddle Bent W6 蕌 I.II.III.ITS.A1.Ph1.5.1.9.2 Superstructure Spans 1 & 2

🖶 I.II.III.ITS.A1.Ph1.5.1.8 Station 2036+26 to Station 2040+66 (Cover Section) - 11b

South Span

L.II.III.ITS.A1.Ph1.5.1.8.1 North Span 🖶 I.II.III.ITS.A1.Ph1.5.1.8.2 South Span 🖶 I.II.III.ITS.A1.Ph1.5.1.8.4 Cover/Deck

LII.III.ITS.A1.Ph1.5.1.4 Station 2033+00 to Station 2036+26 (Cover Section) - 11a

LII.III.ITS.A1.Ph1.5.1.4.6 North Span I.II.III.ITS.A1.Ph1.5.1.4.6.3 North Span LII.III.ITS.A1.Ph1.5.1.4.7 South Span I.II.III.ITS.A1.Ph1.5.1.4.7.1 South Span LII.III.ITS.A1.Ph1.5.1.4.4 Cover/Deck

LII.III.ITS.A1.Ph1.5.1.10 46th North - Over Cover - Station 2033+00 to Station 2040+50

I.II.III.ITS.A1.Ph1.5.1.13 Station 2041+50 to Station 2042+00

LII.III.ITS.A1.Ph1.5.1.13.NSPAN North Span

LII.III.ITS.A1.Ph1.5.1.6 Century Link Relocation LII.III.ITS.A1.Ph1.5.1.5 Plenum & Ventilation Plant Room

L.II.III.ITS.A1.Ph1.5.1.5.1 1st 120' Cast-in-Place

				31-May-17 01:34
WBS Code	WBS Name			
I.II.III.ITS.A1.Ph1.5.1.5.2	2nd 100' Cast-in-Place			
I.II.III.ITS.A1.Ph1.5.1.5.3	3rd 100' Cast-in-Place			
I.II.III.ITS.A1.Ph1.5.1.5.4	4th 100' Cast-in-Place			
I.II.III.ITS.A1.Ph1.5.1.5.5	5th 100' Cast-in-Place			
I.II.III.ITS.A1.Ph1.5.1.5.7	6th 100' Cast-in-Place			
I.II.III.ITS.A1.Ph1.5.1.5.6	7th 100' Cast-in-Place			
I.II.III.ITS.A1.Ph1.5.1.5.8	8th 100' Cast-in-Place			
I.II.III.ITS.A1.Ph1.5.1.5.9	9th 100' Cast-in-Place			
I.II.III.ITS.A1.Ph1.5.1.5.10	Last 100' Cast-in-Place			
I.II.III.ITS.A1.Ph1.5.1.5.11	Plant / Ventilation Room	ablia St. (Sta 2042	±00 to \$to 2005±00)	
I.II.III.ITS.A1.Ph1.5.3	Segment 3 - Fillmore St. to D	•	+00 (0 Sta 2005+00)	
- I.II.III.ITS.A1.Ph1.5.3.15 - I.II.III.ITS.A1.Ph1.5.3.1	WB I-70 On-Ramp from Stee Station 2045+00 to Station 20	•		
I.II.III.ITS.A1.Ph1.5.3.13	Station 2051+50 to Station 20			
I.II.III.ITS.A1.Ph1.5.3.2	Station 2054+00 to Station 20			
I.II.III.ITS.A1.Ph1.5.3.2.3	North Span	00.00		
I.II.III.ITS.A1.Ph1.5.3.4	Station 2060+00 to Station 20	64+50		
I.II.III.ITS.A1.Ph1.5.3.4.3	North Span			
I.II.III.ITS.A1.Ph1.5.3.10	Station 2064+50 to Station 20	66+00		
I.II.III.ITS.A1.Ph1.5.3.5	Station 2066+00 to Station 20			
I.II.III.ITS.A1.Ph1.5.3.6	Station 2072+00 to Station 20			
I.II.III.ITS.A1.Ph1.5.3.46s4	Complete WB I-70 On-ramp	From Colorado Blvo	I.	
I.II.III.ITS.A1.Ph1.5.3.3	Colorado Blvd (East Half) -			
I.II.III.ITS.A1.Ph1.5.3.8	Colorado Blvd. Bridge - (Eas			
I.II.III.ITS.A1.Ph1.5.3.8.1	Substructure			
I.II.III.ITS.A1.Ph1.5.3.8.1.	A1 Abutment 3			
I.II.III.ITS.A1.Ph1.5.3.8.1.	Pier 2			
I.II.III.ITS.A1.Ph1.5.3.8.1.	A3 Abutment 1			
	Superstructure - Spans 1 & 2	!		
I.II.III.ITS.A1.Ph2	Phase 2			
I.II.III.ITS.A1.Ph2.1	Stage 1			
I.II.III.ITS.A1.Ph2.1.2	Segment 1 - Brighton Blvd to	York St (Sta 2000)+00 to Sta 2025+50)	
I.II.III.ITS.A1.Ph2.1.2.1	Construct - I-70 WB Bridge	over Brighton Blvd.	Street (Complete WB Half)	
- I.II.III.ITS.A1.Ph2.1.2.1.1	Substructure			
_ 🖶 I.II.III.ITS.A1.Ph2.1.2.1.1.				
I.II.III.ITS.A1.Ph2.1.2.1.2	Superstructure			
I.II.III.ITS.A1.Ph2.1.2.2	Station 2006+00 to Station 20			
I.II.III.ITS.A1.Ph2.1.2.4	Station 2016+00 to Station 20	18+00		
I.II.III.ITS.A1.Ph2.1.2.4.3	South Span	20.00		
I.II.III.ITS.A1.Ph2.1.2.5	Station 2018+00 to Station 20	20+00		
I.II.III.ITS.A1.Ph2.1.2.5.1	North Span			
- I.II.III.ITS.A1.Ph2.1.2.5.3 - I.II.III.ITS.A1.Ph2.1.2.3	South Span Station 2020+00 to Station 20	22±50		
I.II.III.ITS.A1.F12.1.2.3	South Span	22130		
I.II.III.ITS.A1.Ph2.1.2.6	Station 2022+50 to Station 20	25+50		
I.II.III.ITS.A1.Ph2.1.1	Segment 2 - E. of York St. to)25+50 to Sta 2042+00)	
I.II.III.ITS.A1.Ph2.1.1.2	York St. (Complete East Spa	· ·	20.00 to ota 20.12.00)	
I.II.III.ITS.A1.Ph2.1.1.2.8	East Half			
I.II.III.ITS.A1.Ph2.1.1.2.8.				
I.II.III.ITS.A1.Ph2.1.1.2				
I.II.III.ITS.A1.Ph2.1.1.2				
I.II.III.ITS.A1.Ph2.1.1.2				
I.II.III.ITS.A1.Ph2.1.1.2.8.		!		
	Page 118 of 135			© Oracle Corporation

Complete EB I-70 Off-ramp to Steele St.

Complete EB I-70 Off-ramp to Colorado Blvd.

46th Avenue South Reconstruction - Monroe St. to Colorado Blvd.

🖶 I.II.III.ITS.A1.Ph2.3.4.46s3

I.II.III.ITS.A1.Ph2.3.4.46s4

I.II.III.ITS.A1.Ph2.3.4.46s

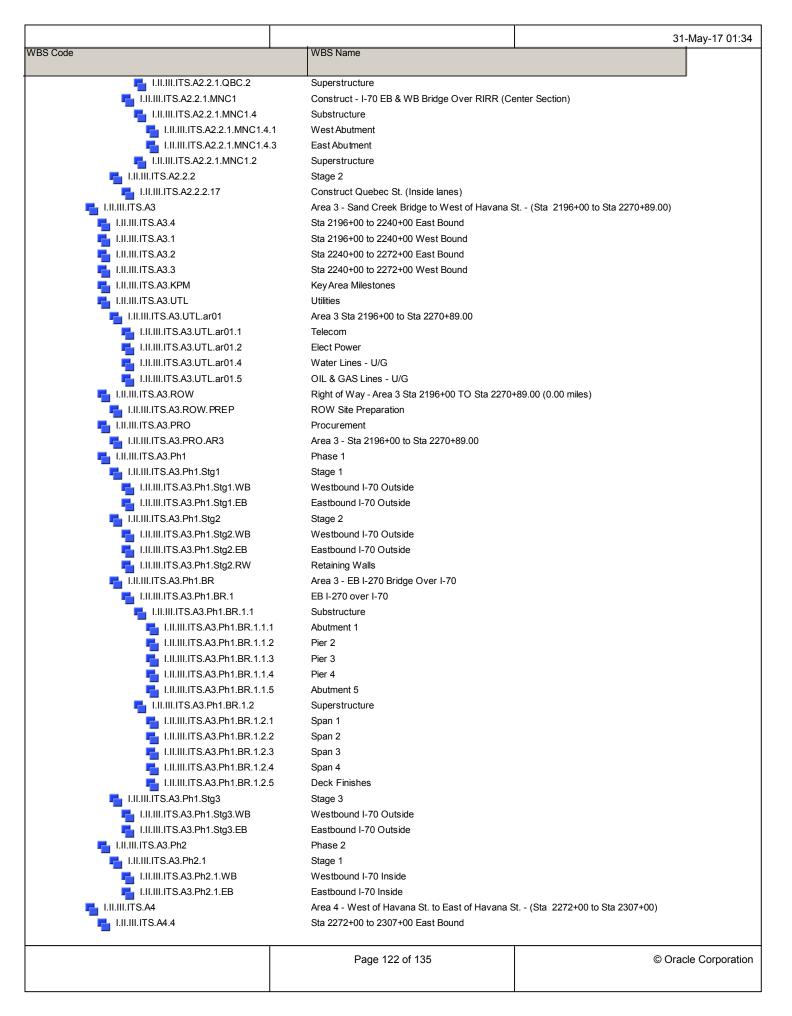
 WBS Code
 WBS Name
 31-May-17 01:34

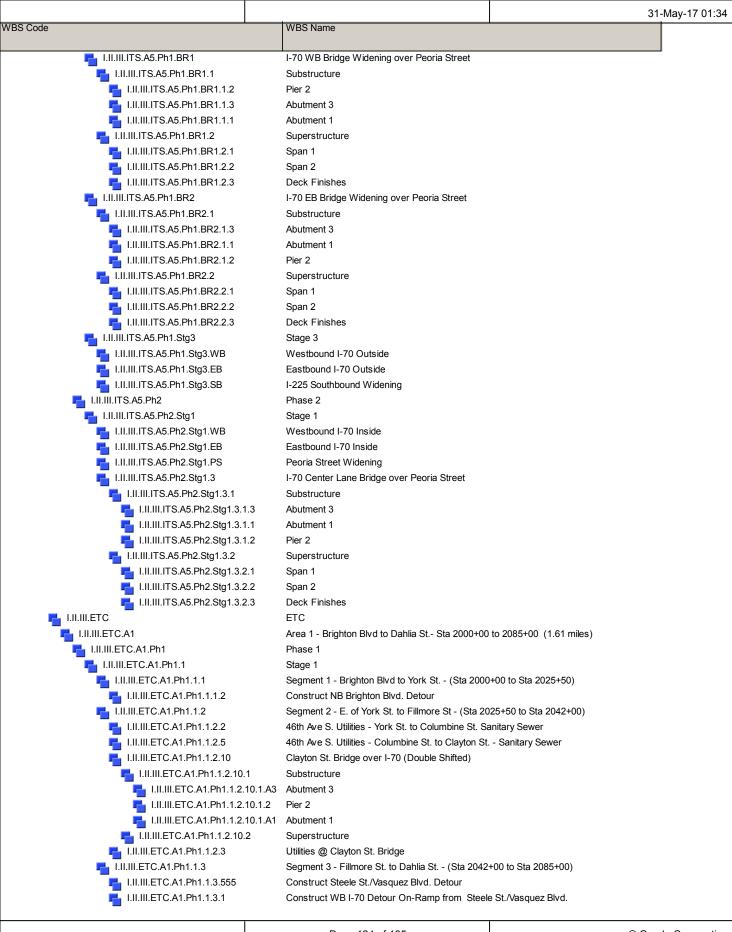
I.II.III.ITS.A2 Area 2 - Dahlia St to Sand Creek Bridge - Sta 2085+00 to 2192+37.89 (2.01 miles) 📥 I.II.III.ITS.A2.4 Sta 2090+00 to 2110+00 West Bound 🖶 I.II.III.ITS.A2.6 Sta 2166+00 to 2196+00 West Bound 👆 I.II.III.ITS.A2.3 Sta 2130+00 to 2157+00 East Bound 🖶 I.II.III.ITS.A2.5 Sta 2130+00 to 2157+00 West Bound 🖶 I.II.III.ITS.A2.Ph1 🖶 I.II.III.ITS.A2.Ph1.Stg1 Stage 1 I.II.III.ITS.A2.Ph1.Stg1.N Temp MOT work on N. Stapleton Road I.II.III.ITS.A2.Ph1.Stg1.S Temp MOT work on S. Stapleton Road I.II.III.ITS.A2.Ph1.Stg1.MED Temp MOT work in I-70 Center Median I.II.III.ITS.A2.Ph1.Stg2 Stage 2 I.II.III.ITS.A2.Ph1.Stg2.1 Stapleton Drive North I.II.III.ITS.A2.Ph1.Stg2.1.N1 N. Stapleton Road (Sta 2085+00 to Sta 2104+00) I.II.III.ITS.A2.Ph1.Stg2.1.N N. Stapleton Road (Sta 2104+00 to Sta 2131+00) I.II.III.ITS.A2.Ph1.Stg2.1.N2 N. Stapleton Road (Sta 2131+00 to Sta 2157+50) I.II.III.ITS.A2.Ph1.Stg2.1.N3 N. Stapleton Road (Sta 2157+50 to Sta 2184+00) I.II.III.ITS.A2.Ph1.Stg2.2 Stapleton Drive South I.II.III.ITS.A2.Ph1.Stg2.2.S1 S. Stapleton Road (Sta 2085+00 to Sta 2104+00) I.II.III.ITS.A2.Ph1.Stg2.2.S S. Stapleton Road (Sta 2104+00 to Sta 2131+00) I.II.III.ITS.A2.Ph1.Stg2.2.S2 S. Stapleton Road (Sta 2131+00 to Sta 2157+50) I.II.III.ITS.A2.Ph1.Stg2.2.S3 S. Stapleton Road (Sta 2157+50 to Sta 2184+00) I.II.III.ITS.A2.Ph1.Stg2.DAH Dahlia St. Reconstruction I.II.III.ITS.A2.Ph1.Stg2.HLY Holly St. Reconstruction 🛂 I.II.III.ITS.A2.Ph1.Stg2.MNC Monaco St. Reconstruction I.II.III.ITS.A2.Ph1.Stg2.QBC Quebec St. Reconstruction I.II.III.ITS.A2.Ph1.Stg3 I.II.III.ITS.A2.Ph1.Stg3.WB Westbound I-70 Outside Widening (2105+00 to 2170+00) I.II.III.ITS.A2.Ph1.Stg3.DAH Construct - I-70 EB Bridge Over Dahlia Street (South Half) I.II.III.ITS.A2.Ph1.Stg3.DAH.4 Substructure I.II.III.ITS.A2.Ph1.Stg3.DAH.4.1 West Abutment I.II.III.ITS.A2.Ph1.Stg3.DAH.4.3 East Abutment I.II.III.ITS.A2.Ph1.Stg3.DAH.5 Superstructure 📇 I.II.III.ITS.A2.Ph1.Stg3.EB Eastbound I-70 Outside Widening (2085+00 to 2168+00) I.II.III.ITS.A2.Ph1.Stg3.EB.1 Sta 2090+00 to 2110+00 East Bound I.II.III.ITS.A2.Ph1.Stg3.HLY Construct - I-70 WB Bridge Over Holly Street (North Half) I.II.III.ITS.A2.Ph1.Stg3.HLY.4 Substructure I.II.III.ITS.A2.Ph1.Stg3.HLY.4.1 West Abutment I.II.III.ITS.A2.Ph1.Stg3.HLY.4.3 East Abutment I.II.III.ITS.A2.Ph1.Stg3.HLY.2 Superstructure I.II.III.ITS.A2.Ph1.Stg3.MNC Construct - I-70 EB & WB Bridges Over Monaco Street (Outside) I.II.III.ITS.A2.Ph1.Stg3.MNC.4 Substructure I.II.III.ITS.A2.Ph1.Stg3.MNC.4.1 West Abutment I.II.III.ITS.A2.Ph1.Stg3.MNC.4.3 East Abutment I.II.III.ITS.A2.Ph1.Stg3.MNC.2 Superstructure I.II.III.ITS.A2.Ph1.Stg3.RIRR Construct - WB I-70 / Stapleton Drive N. over RIRR I.II.III.ITS.A2.Ph1.Stg3.RIRR.4 Substructure I.II.III.ITS.A2.Ph1.Stg3.RIRR.4.1 West Abutment I.II.III.ITS.A2.Ph1.Stg3.RIRR.4.3 East Abutment I.II.III.ITS.A2.Ph1.Stg3.RIRR.2 Superstructure I.II.III.ITS.A2.Ph1.Stg3.17 WB I-70 Off-Ramp to Quebec St. I.II.III.ITS.A2.1 Phase 2 I.II.III.ITS.A2.1.Stg4 Stage 1 🖶 I.II.III.ITS.A2.1.Stg4.WB Westbound I-70 (2085+00 to 2114+00) I.II.III.ITS.A2.1.Stg4.EB Eastbound I-70 (2117+00 to 2136)

Sta 2166+00 to 2196+00 East Bound

I.II.III.ITS.A2.1.Stg4.EB.5

31-May-17 01:34 WBS Code **WBS Name** 📇 I.II.III.ITS.A2.1.Stg4.DAH Construct - I-70 WB Bridge Over Dahlia Street (Complete North Portion) I.II.III.ITS.A2.1.Stg4.DAH.4 Substructure 🖶 I.II.III.ITS.A2.1.Stg4.DAH.4.1 West Abutment I.II.III.ITS.A2.1.Stg4.DAH.4.3 East Abutment I.II.III.ITS.A2.1.Stg4.DAH.2 Superstructure I.II.III.ITS.A2.1.Stg4.HLY Construct - I-70 EB Bridge Over Holly Street (South Half) I.II.III.ITS.A2.1.Stg4.HLY.4 Substructure I.II.III.ITS.A2.1.Stg4.HLY.4.1 West Abutment I.II.III.ITS.A2.1.Stg4.HLY.4.3 East Abutment I.II.III.ITS.A2.1.Stg4.HLY.2 Superstructure I.II.III.ITS.A2.1.Stg4.MNC Construct - I-70 EB & WB Bridge Over Monaco Street (Inside) I.II.III.ITS.A2.1.Stg4.MNC.MNC Construct - I-70 EB Bridge Over Monaco Street I.II.III.ITS.A2.1.Stg4.MNC.4 Substructure 🖶 I.II.III.ITS.A2.1.Stg4.MNC.4.1 West Abutment I.II.III.ITS.A2.1.Stg4.MNC.4.3 East Abutment I.II.III.ITS.A2.1.Stg4.MNC.2 Superstructure I.II.III.ITS.A2.1.Stg4.CON2 Construct - EB I-70 Off-Ramp to Quebec St over RIRR I.II.III.ITS.A2.1.Stg4.CON2.4 Substructure I.II.III.ITS.A2.1.Stg4.CON2.4.1 West Abutment I.II.III.ITS.A2.1.Stg4.CON2.4.3 East Abutment I.II.III.ITS.A2.1.Stg4.CON2.5 Superstructure I.II.III.ITS.A2.1.Stg4.QBC Construct - I-70 WB Bridge Over Quebec Street (Outside) I.II.III.ITS.A2.1.Stg4.QBC.4 Substructure 🖶 I.II.III.ITS.A2.1.Stg4.QBC.4.1 West Abutment I.II.III.ITS.A2.1.Stg4.QBC.4.2 Pier 2 I.II.III.ITS.A2.1.Stg4.QBC.4.3 East Abutment I.II.III.ITS.A2.1.Stg4.QBC.5 Superstructure I.II.III.ITS.A2.1.Stg4.QBC1 Construct - I-70 EB Bridge Over Quebec Street (Outside) I.II.III.ITS.A2.1.Stg4.QBC1.4 Substructure I.II.III.ITS.A2.1.Stg4.QBC1.4.1 West Abutment I.II.III.ITS.A2.1.Stg4.QBC1.4.2 Pier 2 I.II.III.ITS.A2.1.Stg4.QBC1.4.3 East Abutment I.II.III.ITS.A2.1.Stg4.QBC1.5 Superstructure I.II.III.ITS.A2.2 Phase 3 I.II.III.ITS.A2.2.1 Stage 1 🖶 I.II.III.ITS.A2.2.1.WB1 Westbound 🖶 I.II.III.ITS.A2.2.1.2 Construct Quebec St. (Outside lanes) 🖶 I.II.III.ITS.A2.2.1.EB Eastbound I-70 <table-of-contents> Eastbound 🖶 I.II.III.ITS.A2.2.1.WB Westbound I-70 🖶 I.II.III.ITS.A2.2.1.DAH Construct - I-70 EB Center Bridge Over Dahlia Street LIII.III.ITS.A2.2.1.DAH.4 Substructure 🖶 I.II.III.ITS.A2.2.1.DAH.4.1 West Abutment 🖶 I.II.III.ITS.A2.2.1.DAH.4.3 East Abutment I.II.III.ITS.A2.2.1.DAH.2 Superstructure I.II.III.ITS.A2.2.1.HLY Construct - I-70 WB Center Bridge Over Holly Street LII.III.ITS.A2.2.1.HLY.4 Substructure 📥 I.II.III.ITS.A2.2.1.HLY.4.1 West Abutment I.II.III.ITS.A2.2.1.HLY.4.3 East Abutment I.II.III.ITS.A2.2.1.HLY.2 Superstructure 📇 I.II.III.ITS.A2.2.1.QBC Construct - I-70 EB & WB Bridge Over Quebec Street (Center Section) I.II.III.ITS.A2.2.1.QBC.4 Substructure I.II.III.ITS.A2.2.1.QBC.4.1 West Abutment I.II.III.ITS.A2.2.1.QBC.4.2 Pier 2 I.II.III.ITS.A2.2.1.QBC.4.3 East Abutment





31-May-17 01:34 WBS Code **WBS Name** I.II.III.ETC.A1.Ph1.ST3.S2.2.1 Abutment 1 I.II.III.ETC.A1.Ph1.ST3.S2.2.2 Superstructure - Spans 1 & 2 I.II.III.ETC.A1.Ph1.ST3.S2.9 46th Avenue N. Overhang - York St. to Josephine St. I.II.III.ETC.A1.Ph1.ST3.S2.9.W3 Straddle Bent W3 I.II.III.ETC.A1.Ph1.ST3.S2.9.W2

> I.II.III.ETC.A1.Ph1.ST3.S2.9.2 Superstructure Spans 1 & 2 I.II.III.ETC.A1.Ph1.ST3.S2.3 Josephine St.

I.II.III.ETC.A1.Ph1.ST3.S2.9.W1

I.II.III.ETC.A1.Ph1.ST3.S2.10 Josephine St. Bridge over I-70

I.II.III.ETC.A1.Ph1.ST3.S2.10.1 Substructure I.II.III.ETC.A1.Ph1.ST3.S2.10. Abutment 3 I.II.III.ETC.A1.Ph1.ST3.S2.10. Pier 2 I.II.III.ETC.A1.Ph1.ST3.S2.10. Abutment 1

I.II.III.ETC.A1.Ph1.ST3.S2.10.2 Superstructure Spans 1 & 2

I.II.III.ETC.A1.Ph1.ST3.S3 Segment 3 - Fillmore St. to Dahlia St. - (Sta 2042+00 to Sta 2085+00)

Straddle Bent W2

Straddle Bent W1

I.II.III.ETC.A1.Ph1.ST3.S3.9 46th Avenue N. Overhang - Clayton St. to Fillmore St.

I.II.III.ETC.A1.Ph1.ST3.S3.9.E3 Straddle Bent E3 I.II.III.ETC.A1.Ph1.ST3.S3.9.E2 Straddle Bent E2 I.II.III.ETC.A1.Ph1.ST3.S3.9.E1 Straddle Bent E1

I.II.III.ETC.A1.Ph1.ST3.S3.9.2 Superstructure Spans 1 & 2

I.II.III.ETC.A1.Ph1.ST3.S3.1 46th Avenue N. Overhang - Fillmore St. to Milwaukee St.

LII.III.ETC.A1.Ph1.ST3.S3.1.E6 Straddle Bent E6 I.II.III.ETC.A1.Ph1.ST3.S3.1.E5 Straddle Bent E5 I.II.III.ETC.A1.Ph1.ST3.S3.1.E4 Straddle Bent E4 I.II.III.ETC.A1.Ph1.ST3.S3.1.2 Superstructure Spans 1 & 2

I.II.III.ETC.A1.Ph1.ST3.S3.2 Construct Temp 46th Ave S. Detour - Clayton St. to Milwaukee St. I.II.III.ETC.A1.Ph1.ST3.S3.4 Modify WB I-70 Detour On-Ramp from Steele St./Vasquez Blvd.

I.II.III.ETC.A1.Ph1.ST3.S3.13 Station 2042+00 to Station 2044+50

I.II.III.ETC.A1.Ph1.ST3.S3.12 Fillmore St. Bridge over I-70 - Station 2044+50 to Station 2045+00

I.II.III.ETC.A1.Ph1.ST3.S3.12.1 Substructure I.II.III.ETC.A1.Ph1.ST3.S3.12. Abutment 3 I.II.III.ETC.A1.Ph1.ST3.S3.12. Pier 2 I.II.III.ETC.A1.Ph1.ST3.S3.12. Abutment 1

I.II.III.ETC.A1.Ph1.ST3.S3.12.2 Superstructure Spans 1 & 2 I.II.III.ETC.A1.Ph1.ST3.S3.3 Station 2045+00 to Station 2051+50

I.II.III.ETC.A1.Ph1.ST3.S3.6 Construct NB Colorado Blvd. to WB I-70 Temp On-Ramp 📇 I.II.III.ETC.A1.Ph1.ST3.S3.5 Construct SB Colorado Blvd. to EB I-70 Temp On-Ramp

I.II.III.ETC.A1.Ph1.4

LII.III.ETC.A1.Ph1.4.3 Segment 3 - Fillmore St. to Dahlia St. - (Sta 2042+00 to Sta 2085+00) I.II.III.ETC.A1.Ph1.4.3.46s 46th Avenue North Reconstruction - Monroe St. to Colorado Blvd.

Monroe Street 🖶 I.II.III.ETC.A1.Ph1.4.3.1 LII.III.ETC.A1.Ph1.4.3.3 Garfield St. / Cul-de-sac

I.II.III.ETC.A1.Ph1.4.3.17 Colorado Blvd (West Half) - Station 2077+50 to Station 2078+50

I.II.III.ETC.A1.Ph1.4.3.17.1 Drainage Ponds

I.II.III.ETC.A1.Ph1.4.3.2 Colorado Blvd. Bridge - (West Half)

I.II.III.ETC.A1.Ph1.4.3.2.1 Substructure I.II.III.ETC.A1.Ph1.4.3.2.1.A3 Abutment 3 I.II.III.ETC.A1.Ph1.4.3.2.1.2 Pier 2 I.II.III.ETC.A1.Ph1.4.3.2.1.A1 Abutment 1

Superstructure - Spans 1 & 2 I.II.III.ETC.A1.Ph1.4.3.2.2 📇 I.II.III.ETC.A1.Ph1.4.3.7 Station 2080+00 to Station 2085+00

I.II.III.ETC.A1.Ph1.4.3.7.3 North Span

I.II.III.ETC.A1.Ph1.4.3.46s1 WB I-70/Stapleton Drive North Exit Ramp to Colorado Blvd.

I.II.III.ETC.A1.Ph1.5 Stage 5

I.II.III.ETC.A1.Ph1.5.2 Segment 1 - Brighton Blvd to York St. - (Sta 2000+00 to Sta 2025+50)

			31	I-May-17 01:34
WBS Code	WBS Nam	•		1
I.II.III.ETC.A1.Ph1.5.2.9	46th Avenu	e North - High St. to Gaylord St.		
I.II.III.ETC.A1.Ph1.5.2.2	Station 200	6+00 to Station 2016+00		
I.II.III.ETC.A1.Ph1.5.2.4	Station 201	8+00 to Station 2020+00		
I.II.III.ETC.A1.Ph1.5.2.5	Station 201	6+00 to Station 2018+00		
I.II.III.ETC.A1.Ph1.5.2.3		0+00 to Station 2022+50		
I.II.III.ETC.A1.Ph1.5.2.6		2+50 to Station 2025+50		
I.II.III.ETC.A1.Ph1.5.2.1		I-70 WB Bridge Over Brighton Blvd.	Street (North 1/3rd)	
I.II.III.ETC.A1.Ph1.5.2.1.1	Substructu			
I.II.III.ETC.A1.Ph1.5.2.1		nent		
I.II.III.ETC.A1.Ph1.5.2.1				
I.II.III.ETC.A1.Ph1.5.2.1				
I.II.III.ETC.A1.Ph1.5.2.1.2	Superstruc	ture - E. of York St. to Fillmore St - (Sta 20	225±50 to Sta 2042±00)	
I.II.III.ETC.A1.Ph1.5.1.2	_	fork St. Bridge (West Half) - Station 2	·	
I.II.III.ETC.A1.Ph1.5.1.2.1	Substructu	- '	320 · 30 to Station 2020 · 00	
I.II.III.ETC.A1.Ph1.5.1.2				
I.II.III.ETC.A1.Ph1.5.1.2				
I.II.III.ETC.A1.Ph1.5.1.2				
I.II.III.ETC.A1.Ph1.5.1.2.2		ture - Spans 1 & 2		
I.II.III.ETC.A1.Ph1.5.1.3		e North - York St. to Gaylord St.		
I.II.III.ETC.A1.Ph1.5.1.1		0+00 to Station 2032+00		
I.II.III.ETC.A1.Ph1.5.1.1.1	North Spar			
I.II.III.ETC.A1.Ph1.5.1.1.2	South Spar			
I.II.III.ETC.A1.Ph1.5.1.9	46th Avenu	e N. Overhang - Josephine St. to Col	lumbine St.	
I.II.III.ETC.A1.Ph1.5.1.9.W	4 Straddle Be	nt W4		
I.II.III.ETC.A1.Ph1.5.1.9.W	5 Straddle Be	nt W5		
I.II.III.ETC.A1.Ph1.5.1.9.W	6 Straddle Be	nt W6		
I.II.III.ETC.A1.Ph1.5.1.9.2	Superstruc	ture Spans 1 & 2		
I.II.III.ETC.A1.Ph1.5.1.8	Station 203	6+26 to Station 2040+66 (Cover Sect	ion) - 11b	
I.II.III.ETC.A1.Ph1.5.1.8.1	North Spar			
I.II.III.ETC.A1.Ph1.5.1.8.2	South Spar			
- I.II.III.ETC.A1.Ph1.5.1.8.4	Cover/Dec	•		
I.II.III.ETC.A1.Ph1.5.1.4		3+00 to Station 2036+26 (Cover Sect	ion) - 11a	
I.II.III.ETC.A1.Ph1.5.1.4.6	North Spar			
I.II.III.ETC.A1.Ph1.5.1.4				
I.II.III.ETC.A1.Ph1.5.1.4.7	South Spar			
I.II.III.ETC.A1.Ph1.5.1.4				
I.II.III.ETC.A1.Ph1.5.1.4.4	Cover/Dec	c - Over Cover - Station 2033+00 to St	ation 2040±50	
I.II.III.ETC.A1.Ph1.5.1.13		1+50 to Station 2042+00	ation 2040+30	
I.I.III.ETC.A1.Ph1.5.1.13.				
I.II.III.ETC.A1.Ph1.5.1.6		k Relocation		
I.II.III.ETC.A1.Ph1.5.1.5	•	entilation Plant Room		
I.II.III.ETC.A1.Ph1.5.1.5.1		st-in-Place		
I.II.III.ETC.A1.Ph1.5.1.5.2		ast-in-Place		
I.II.III.ETC.A1.Ph1.5.1.5.3	3rd 100' Ca	st-in-Place		
I.II.III.ETC.A1.Ph1.5.1.5.4	4th 100' Ca	st-in-Place		
I.II.III.ETC.A1.Ph1.5.1.5.5	5th 100' Ca	st-in-Place		
I.II.III.ETC.A1.Ph1.5.1.5.7	6th 100' Ca	st-in-Place		
I.II.III.ETC.A1.Ph1.5.1.5.6	7th 100' Ca	st-in-Place		
I.II.III.ETC.A1.Ph1.5.1.5.8	8th 100' Ca	st-in-Place		
I.II.III.ETC.A1.Ph1.5.1.5.9	9th 100' Ca	st-in-Place		
I.II.III.ETC.A1.Ph1.5.1.5.10	Last 100' C	ast-in-Place		
I.II.III.ETC.A1.Ph1.5.1.5.11	Plant / Ven	ilation Room		
I.II.III.ETC.A1.Ph1.5.3	Segment 3	- Fillmore St. to Dahlia St (Sta 2042	2+00 to Sta 2085+00)	
			1	
	1	Page 127 of 135	© Ora	cle Corporation

				31-May-17 01:34
WBS Code		WBS Name		
I.II.III.ETC.A1.Ph1.5.3.15		WB I-70 On-Ramp from Steele St/Vasquez Blvd.		
I.II.III.ETC.A1.Ph1.5.3.1		Station 2045+00 to Station 2051+50		
I.II.III.ETC.A1.Ph1.5.3.13		Station 2051+50 to Station 2054+00		
I.II.III.ETC.A1.Ph1.5.3.2		Station 2054+00 to Station 2060+00		
I.II.III.ETC.A1.Ph1.5.3.2.3		North Span		
I.II.III.ETC.A1.Ph1.5.3.4		Station 2060+00 to Station 2064+50		
I.II.III.ETC.A1.Ph1.5.3.4.3		North Span		
☐ I.II.III.ETC.A1.Ph1.5.3.10 ☐ I.II.III.ETC.A1.Ph1.5.3.5		Station 2064+50 to Station 2066+00 Station 2066+00 to Station 2072+00		
I.II.III.ETC.A1.Ph1.5.3.6		Station 2072+00 to Station 2072+50		
			l	
I.II.III.ETC.A1.Ph1.5.3.46s4		Complete WB I-70 On-ramp From Colorado Blvd Colorado Blvd (East Half) - Station 2078+50 to S		
I.II.III.ETC.A1.Ph1.5.3.8		Colorado Blvd. Bridge - (East Half)	nation 2000 to	
I.II.III.ETC.A1.Ph1.5.3.8.1		Substructure		
I.II.III.ETC.A1.Ph1.5.3.	Ω 1 Δ1	Abutment 3		
I.II.III.ETC.A1. 111.5.3.		Pier 2		
I.II.III.ETC.A1. 111.5.3.		Abutment 1		
I.II.III.ETC.A1. 111.5.3.8.2		Superstructure - Spans 1 & 2		
I.II.III.ETC.A1.Ph2		Phase 2		
I.II.III.ETC.A1.Ph2.1		Stage 1		
I.II.III.ETC.A1.Ph2.1.2		Segment 1 - Brighton Blvd to York St (Sta 2000	1+00 to Sta 2025+50)	
I.II.III.ETC.A1.Ph2.1.2.1		Construct - I-70 WB Bridge Over Brighton Blvd. S	•	
I.II.III.ETC.A1.Ph2.1.2.1.1		Substructure	oreer (complete WB Hair)	
I.II.III.ETC.A1.Ph2.1.2.	1 1 A1	West Abutment		
I.II.III.ETC.A1.Ph2.1.2.		Pier 2		
I.II.III.ETC.A1.Ph2.1.2.		East Abutment		
I.II.III.ETC.A1.Ph2.1.2.1.2		Superstructure		
I.II.III.ETC.A1.Ph2.1.2.2		Station 2006+00 to Station 2016+00		
I.II.III.ETC.A1.Ph2.1.2.4		Station 2016+00 to Station 2018+00		
I.II.III.ETC.A1.Ph2.1.2.4.3		South Span		
I.II.III.ETC.A1.Ph2.1.2.5		Station 2018+00 to Station 2020+00		
I.II.III.ETC.A1.Ph2.1.2.5.1		North Span		
I.II.III.ETC.A1.Ph2.1.2.5.3		South Span		
I.II.III.ETC.A1.Ph2.1.2.3		Station 2020+00 to Station 2022+50		
I.II.III.ETC.A1.Ph2.1.2.3.2		South Span		
I.II.III.ETC.A1.Ph2.1.2.6		Station 2022+50 to Station 2025+50		
I.II.III.ETC.A1.Ph2.1.1		Segment 2 - E. of York St. to Fillmore St - (Sta 20	25+50 to Sta 2042+00)	
I.II.III.ETC.A1.Ph2.1.1.2		York St. (Complete East Span		
I.II.III.ETC.A1.Ph2.1.1.2.8		East Half		
I.II.III.ETC.A1.Ph2.1.1.	2.8.1	Substructure		
I.II.III.ETC.A1.Ph2.1	.1.2.8.1	Abutment 3		
I.II.III.ETC.A1.Ph2.1	.1.2.8.1	Pier 2		
I.II.III.ETC.A1.Ph2.1	.1.2.8.1	Abutment 1		
I.II.III.ETC.A1.Ph2.1.1.	2.8.2	Superstructure - Spans 1 & 2		
I.II.III.ETC.A1.Ph2.1.1.1		Station 2026+00 to Station 2029+00		
I.II.III.ETC.A1.Ph2.1.1.13		Station 2041+50 to Station 2042+00		
I.II.III.ETC.A1.Ph2.1.1.13.	SSPAN	South Span		
I.II.III.ETC.A1.Ph2.1.4		Segment 3 - Fillmore St. to Dahlia St (Sta 2042)	+00 to Sta 2085+00)	
I.II.III.ETC.A1.Ph2.1.4.13		Station 2042+00 to Station 2044+00		
I.II.III.ETC.A1.Ph2.1.4.8		Station 2051+50 to Station 2052+50		
I.II.III.ETC.A1.Ph2.1.4.2		Station 2054+00 to Station 2059+00		
I.II.III.ETC.A1.Ph2.1.4.4		Station 2060+00 to Station 2064+50		
I.II.III.ETC.A1.Ph2.1.4.9		Station 2064+50 to Station 2066+00		
I.II.III.ETC.A1.Ph2.1.4.3		Monroe St. Bridge over I-70 (Finish 1/2 S. Span)		
I.II.III.ETC.A1.Ph2.1.4.3.1		Substructure		
1				
		Page 128 of 135	© (Dracle Corporation

31-May-17 01:34 WBS Code **WBS Name** 🖶 I.II.III.ETC.A1.Ph2.1.4.3.1.A1 Abutment 3 LII.III.ETC.A1.Ph2.1.4.3.2 Superstructure 🖶 I.II.III.ETC.A1.Ph2.1.4.1 Cook St. Bridge over I-70 (Finish 1/2 S. Span) I.II.III.ETC.A1.Ph2.1.4.1.1 I.II.III.ETC.A1.Ph2.1.4.1.1.A1 Abutment 3 LII.III.ETC.A1.Ph2.1.4.1.2 Superstructure I.II.III.ETC.A1.Ph2.1.4.5 Station 2066+00 to Station 2072+00 🖶 I.II.III.ETC.A1.Ph2.1.4.6 Station 2072+00 to Station 2077+50 I.II.III.ETC.A1.Ph2.1.4.7 Station 2080+00 to Station 2088+00 LII.III.ETC.A1.Ph2.1.4.7.2 South Span I.II.III.ETC.A1.Ph2.2 Stage 2 I.II.III.ETC.A1.Ph2.2.1 Segment 3 - Fillmore St. to Dahlia St. - (Sta 2042+00 to Sta 2085+00) I.II.III.ETC.A1.Ph2.2.1.46s Begin EB I-70 Off-ramp to Colorado Blvd. I.II.III.ETC.A1.Ph2.3 Segment 1 - Brighton Blvd to York St. - (Sta 2000+00 to Sta 2025+50) I.II.III.ETC.A1.Ph2.3.2 I.II.III.ETC.A1.Ph2.3.2.2 Station 2006+00 to Station 2016+00 I.II.III.ETC.A1.Ph2.3.2.1 Construct - I-70 EB On-ramp from Brighton Blvd. I.II.III.ETC.A1.Ph2.3.2.1.1 **Drainage Ponds** I.II.III.ETC.A1.Ph2.3.2.3 Construct - I-70 EB Bridge Over Brighton Blvd. (Complete) LII.III.ETC.A1.Ph2.3.2.3.1 Substructure 🖶 I.II.III.ETC.A1.Ph2.3.2.3.1.A1 West Abutment I.II.III.ETC.A1.Ph2.3.2.3.1.2 Pier 2 I.II.III.ETC.A1.Ph2.3.2.3.1.A3 East Abutment I.II.III.ETC.A1.Ph2.3.2.3.2 Superstructure I.II.III.ETC.A1.Ph2.3.2.46s1 46th Avenue South Reconstruction - Brighton St. to York St. I.II.III.ETC.A1.Ph2.3.1 Segment 2 - E. of York St. to Fillmore St - (Sta 2025+50 to Sta 2042+00) I.II.III.ETC.A1.Ph2.3.1.1 York St. - 46th Avenue South to 45th I.II.III.ETC.A1.Ph2.3.1.1.1 Drainage York St. to UPRR I.II.III.ETC.A1.Ph2.3.1.1.1.1 1st 120' Cast-in-Place I.II.III.ETC.A1.Ph2.3.1.46s1 46th Avenue South Reconstruction - York St. to Fillmore St.

I.II.III.ETC.A1.Ph2.3.1.46s1.1 Columbine St.

I.II.III.ETC.A1.Ph2.3.1.46s1.2 Clayton St. 📥 I.II.III.ETC.A1.Ph2.3.4 Segment 3 - Fillmore St. to Dahlia St. - (Sta 2042+00 to Sta 2085+00)

I.II.III.ETC.A1.Ph2.3.4.2 Station 2072+00 to Station 2077+50 I.II.III.ETC.A1.Ph2.3.4.46s2 46th Avenue South Reconstruction - Fillmore St. to Steele St.

I.II.III.ETC.A1.Ph2.3.4.46s2.1 Fillmore St. I.II.III.ETC.A1.Ph2.3.4.46s2.4 Cook St. I.II.III.ETC.A1.Ph2.3.4.46s2.3 Milwaukee St 🖶 I.II.III.ETC.A1.Ph2.3.4.46s2.2 Jackson St.

I.II.III.ETC.A1.Ph2.3.4.1 Station 2077+50 to Station 2088+00

I.II.III.ETC.A1.Ph2.3.4.46s1 46th Avenue South Reconstruction - Steele St. to Monroe St.

I.II.III.ETC.A1.Ph2.3.4.46s3 Complete EB I-70 Off-ramp to Steele St. I.II.III.ETC.A1.Ph2.3.4.46s4 Complete EB I-70 Off-ramp to Colorado Blvd.

I.II.III.ETC.A1.Ph2.3.4.46s 46th Avenue South Reconstruction - Monroe St. to Colorado Blvd. I.II.III.ETC.A2

Area 2 - Dahlia St to Sand Creek Bridge - Sta 2085+00 to 2192+37.89 (2.01 miles)

I.II.III.ETC.A2.Ph1 Phase 1 I.II.III.ETC.A2.Ph1.Stg1 Stage 1

> I.II.III.ETC.A2.Ph1.Stg1.N Temp MOT work on N. Stapleton Road I.II.III.ETC.A2.Ph1.Stg1.S Temp MOT work on S. Stapleton Road I.II.III.ETC.A2.Ph1.Stg1.MED Temp MOT work in I-70 Center Median

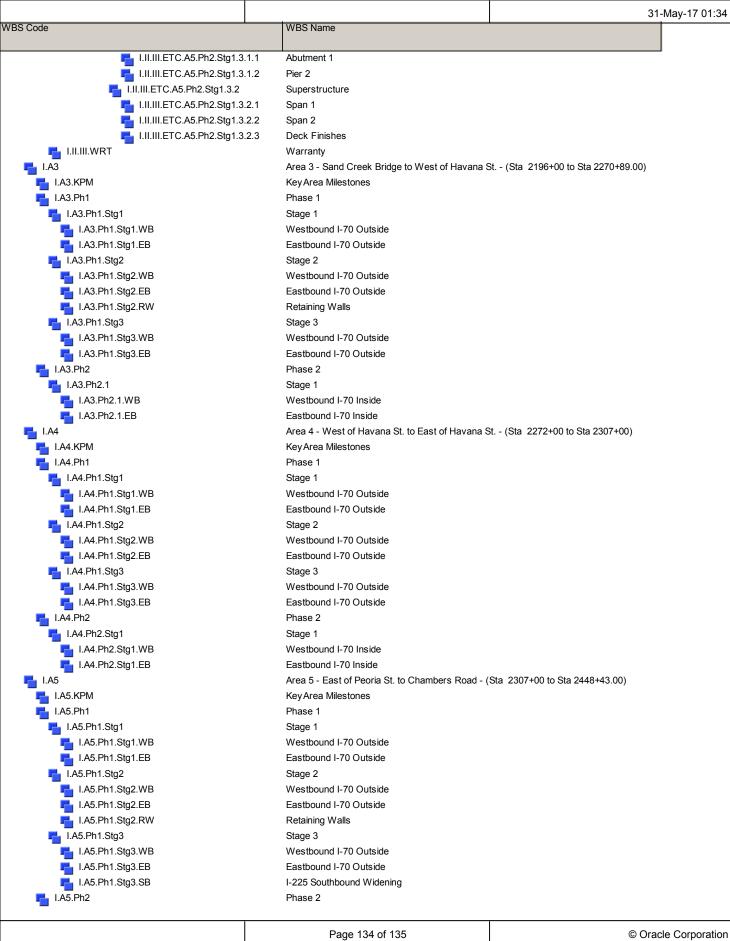
I.II.III.ETC.A2.Ph1.Stg2 Stage 2

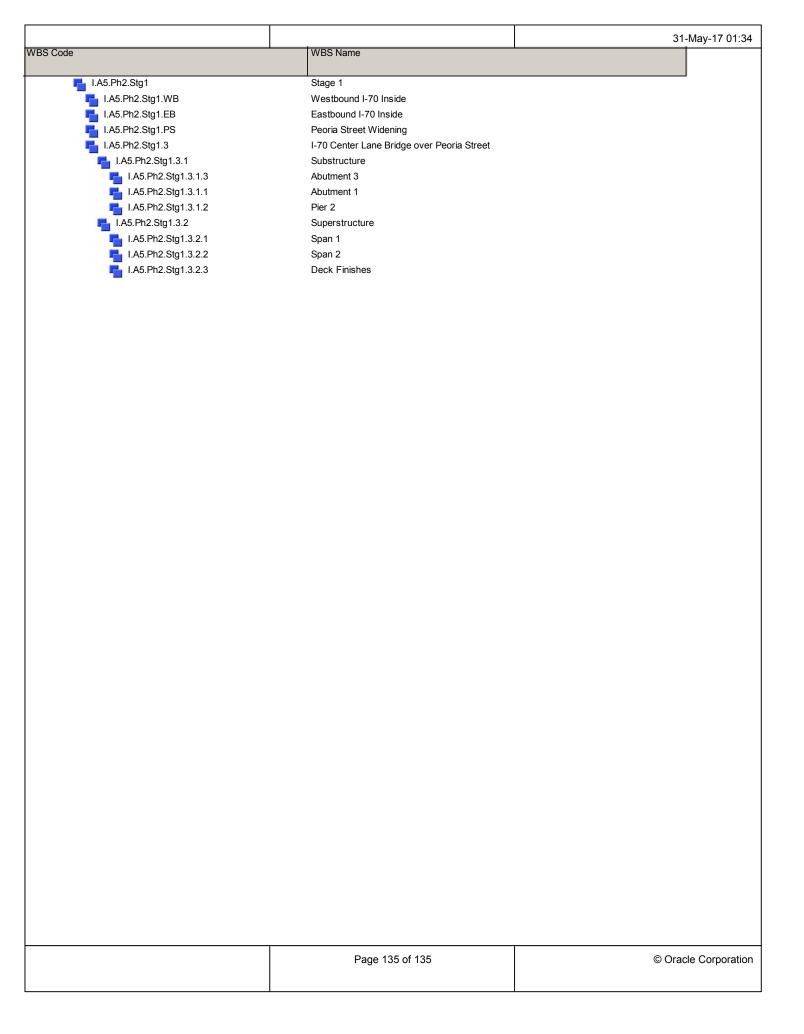
LII.III.ETC.A2.Ph1.Stg2.1 Stapleton Drive North

N. Stapleton Road (Sta 2085+00 to Sta 2104+00) I.II.III.ETC.A2.Ph1.Stg2.1.N1 I.II.III.ETC.A2.Ph1.Stg2.1.N N. Stapleton Road (Sta 2104+00 to Sta 2131+00) I.II.III.ETC.A2.Ph1.Stg2.1.N2 N. Stapleton Road (Sta 2131+00 to Sta 2157+50)

31-May-17 01:34 WBS Code **WBS Name** I.II.III.ETC.A2.1.Stg4.MNC.2 Superstructure I.II.III.ETC.A2.1.Stg4.CON2 Construct - EB I-70 Off-Ramp to Quebec St over RIRR I.II.III.ETC.A2.1.Stg4.CON2.4 Substructure I.II.III.ETC.A2.1.Stg4.CON2.4.1 West Abutment I.II.III.ETC.A2.1.Stg4.CON2.4.3 East Abutment I.II.III.ETC.A2.1.Stg4.CON2.5 Superstructure I.II.III.ETC.A2.1.Stg4.QBC Construct - I-70 WB Bridge Over Quebec Street (Outside) I.II.III.ETC.A2.1.Stg4.QBC.4 Substructure 🖶 I.II.III.ETC.A2.1.Stg4.QBC.4.1 West Abutment I.II.III.ETC.A2.1.Stg4.QBC.4.2 Pier 2 I.II.III.ETC.A2.1.Stg4.QBC.4.3 East Abutment I.II.III.ETC.A2.1.Stg4.QBC.5 Superstructure I.II.III.ETC.A2.1.Stg4.QBC1 Construct - I-70 EB Bridge Over Quebec Street (Outside) I.II.III.ETC.A2.1.Stg4.QBC1.4 Substructure I.II.III.ETC.A2.1.Stg4.QBC1.4.1 West Abutment I.II.III.ETC.A2.1.Stg4.QBC1.4.2 I.II.III.ETC.A2.1.Stg4.QBC1.4.3 East Abutment I.II.III.ETC.A2.1.Stg4.QBC1.5 Superstructure I.II.III.ETC.A2.2 Phase 3 📥 I.II.III.ETC.A2.2.1 Stage 1 I.II.III.ETC.A2.2.1.WB1 Westbound 🖶 I.II.III.ETC.A2.2.1.2 Construct Quebec St. (Outside lanes) 🖶 I.II.III.ETC.A2.2.1.EB Eastbound I-70 🖶 I.II.III.ETC.A2.2.1.EB1 Eastbound I.II.III.ETC.A2.2.1.WB Westbound I-70 I.II.III.ETC.A2.2.1.DAH Construct - I-70 EB Center Bridge Over Dahlia Street I.II.III.ETC.A2.2.1.DAH.4 Substructure 📇 I.II.III.ETC.A2.2.1.DAH.4.1 West Abutment 🖶 I.II.III.ETC.A2.2.1.DAH.4.3 East Abutment I.II.III.ETC.A2.2.1.DAH.2 Superstructure I.II.III.ETC.A2.2.1.HLY Construct - I-70 WB Center Bridge Over Holly Street I.II.III.ETC.A2.2.1.HLY.4 Substructure I.II.III.ETC.A2.2.1.HLY.4.1 West Abutment I.II.III.ETC.A2.2.1.HLY.4.3 East Abutment I.II.III.ETC.A2.2.1.HLY.2 Superstructure I.II.III.ETC.A2.2.1.QBC Construct - I-70 EB & WB Bridge Over Quebec Street (Center Section) I.II.III.ETC.A2.2.1.QBC.4 Substructure 🖶 I.II.III.ETC.A2.2.1.QBC.4.1 West Abutment 1.II.III.ETC.A2.2.1.QBC.4.2 Pier 2 I.II.III.ETC.A2.2.1.QBC.4.3 East Abutment I.II.III.ETC.A2.2.1.QBC.2 Superstructure I.II.III.ETC.A2.2.1.MNC1 Construct - I-70 EB & WB Bridge Over RIRR (Center Section) I.II.III.ETC.A2.2.1.MNC1.4 Substructure I.II.III.ETC.A2.2.1.MNC1.4.1 West Abutment I.II.III.ETC.A2.2.1.MNC1.4.3 East Abutment I.II.III.ETC.A2.2.1.MNC1.2 Superstructure I.II.III.ETC.A2.2.2 Stage 2 I.II.III.ETC.A2.2.2.17 Construct Quebec St. (Inside lanes) I.II.III.ETC.A3 Area 3 - Sand Creek Bridge to West of Havana St. - (Sta 2196+00 to Sta 2270+89.00) 🖶 I.II.III.ETC.A3.KPM Key Area Milestones 🖶 I.II.III.ETC.A3.UTL Utilities I.II.III.ETC.A3.UTL.ar01 Area 3 Sta 2196+00 to Sta 2270+89.00 🖶 I.II.III.ETC.A3.UTL.ar01.1 Telecom I.II.III.ETC.A3.UTL.ar01.2 Elect Power I.II.III.ETC.A3.UTL.ar01.4 Water Lines - U/G

		31-May-17 01:34
WBS Code	WBS Name	,
I.II.III.ETC.A4.Ph1.Stg3.EB	Eastbound I-70 Outside	
I.II.III.ETC.A4.Ph2	Phase 2	
I.II.III.ETC.A4.Ph2.Stg1	Stage 1	
I.II.III.ETC.A4.Ph2.Stg1.WB I.II.III.ETC.A4.Ph2.Stg1.EB	Westbound I-70 Inside Eastbound I-70 Inside	
I.II.III.ETC.A5	Area 5 - East of Peoria St. to Chambers Road - (S	Sta 2307+00 to Sta 2448+43 00)
I.II.III.ETC.A5.KPM	Key Area Milestones	2007 100 to the 2110 110.007
I.II.III.ETC.A5.UTL	Utilities	
I.II.III.ETC.A5.UTL.ar01	Area 5 Sta 2307+00 to Sta 2448+43.00	
I.II.III.ETC.A5.UTL.ar01.1	Telecom	
I.II.III.ETC.A5.UTL.ar01.2	Elect Power	
I.II.III.ETC.A5.UTL.ar01.4	Water Lines - U/G	
I.II.III.ETC.A5.UTL.ar01.5	OIL & GAS Lines - U/G	
I.II.III.ETC.A5.ROW	Right of Way - Area 5 Sta 2307+00 TO Sta 2448+4	43.00 (0.00 miles)
I.II.III.ETC.A5.ROW.PREP	ROW Site Preparation	
I.II.III.ETC.A5.PRO	Procurement	
I.II.III.ETC.A5.PRO.AR5	Area 5 - Sta 2307+00 to Sta 2448+43.00	
I.II.III.ETC.A5.Ph1	Phase 1	
I.II.III.ETC.A5.Ph1.Stg1	Stage 1	
I.II.III.ETC.A5.Ph1.Stg1.WB	Westbound I-70 Outside	
I.II.III.ETC.A5.Ph1.Stg1.EB	Eastbound I-70 Outside	
I.II.III.ETC.A5.Ph1.Stg2	Stage 2	
I.II.III.ETC.A5.Ph1.Stg2.WB	Westbound I-70 Outside	
I.II.III.ETC.A5.Ph1.Stg2.EB	Eastbound I-70 Outside	
I.II.III.ETC.A5.Ph1.Stg2.RW	Retaining Walls	
I.II.III.ETC.A5.Ph1.BR1 I.II.III.ETC.A5.Ph1.BR1.1	I-70 WB Bridge Widening over Peoria Street Substructure	
I.II.III.ETC.A5.Ph1.BR1.1.2	Pier 2	
I.II.III.ETC.A5.Ph1.BR1.1.3	Abutment 3	
I.II.III.ETC.A5.Ph1.BR1.1.1	Abutment 1	
I.II.III.ETC.A5.Ph1.BR1.2	Superstructure	
I.II.III.ETC.A5.Ph1.BR1.2.1	Span 1	
I.II.III.ETC.A5.Ph1.BR1.2.2	Span 2	
I.II.III.ETC.A5.Ph1.BR1.2.3	Deck Finishes	
I.II.III.ETC.A5.Ph1.BR2	I-70 EB Bridge Widening over Peoria Street	
I.II.III.ETC.A5.Ph1.BR2.1	Substructure	
I.II.III.ETC.A5.Ph1.BR2.1.3	Abutment 3	
I.II.III.ETC.A5.Ph1.BR2.1.1	Abutment 1	
I.II.III.ETC.A5.Ph1.BR2.1.2	Pier 2	
I.II.III.ETC.A5.Ph1.BR2.2	Superstructure	
I.II.III.ETC.A5.Ph1.BR2.2.1	Span 1	
I.II.III.ETC.A5.Ph1.BR2.2.2	Span 2	
I.II.III.ETC.A5.Ph1.BR2.2.3	Deck Finishes	
I.II.III.ETC.A5.Ph1.Stg3	Stage 3	
I.II.III.ETC.A5.Ph1.Stg3.WB	Westbound I-70 Outside	
I.II.III.ETC.A5.Ph1.Stg3.EB	Eastbound I-70 Outside	
I.II.III.ETC.A5.Ph1.Stg3.SB	I-225 Southbound Widening Phase 2	
I.II.III.ETC.A5.Ph2.Stg1	Stage 1	
I.II.III.ETC.A5.Ph2.Stg1.WB	Westbound I-70 Inside	
I.II.III.ETC.A5.Ph2.Stg1.EB	Eastbound I-70 Inside	
I.II.III.ETC.A5.Ph2.Stg1.PS	Peoria Street Widening	
I.II.III.ETC.A5.Ph2.Stg1.3	I-70 Center Lane Bridge over Peoria Street	
I.II.III.ETC.A5.Ph2.Stg1.3.1	Substructure	
I.II.III.ETC.A5.Ph2.Stg1.3.1	1.3 Abutment 3	
<u> </u>		
	Page 133 of 135	© Oracle Corporation
	-	·







tivity ID	Baseline Schedule Activity Name	C-70 Bridge Specialt	Finish	deficing	2018				26-May-17 0 2019	
, 10	, sorry Harris	Otart	1 111011	N D J F M /	A May J July	ASO	N D	J F M	A May	J
Review Cycl	le 1	13-Nov-17	12-Dec-17					***************************************	**********	ш
S1.05A-2090	S1.05.A - UPRR - UPRR Review - 30%	13-Nov-17	12-Dec-17	-						
S1.11B-2090	S1.11.B - Clayton - CDOT Review - 30%	13-Nov-17	01-Dec-17							
Review Cycl	le 2	20-Nov-17	08-Dec-17							
S1.13A-2090	S1.13.A - Steele - CDOT Review - 30%	20-Nov-17	08-Dec-17	-						
S1.14A-2090	S1.14.A - Cook - CDOT Review - 30%	20-Nov-17	08-Dec-17						†	
Review Cycl	le 3	29-Nov-17	19-Dec-17							
S1.05A-2100	S1.05.A - UPRR - CDOT Review - 30%	29-Nov-17	19-Dec-17	-						
Review Cycl	le 4	04-Dec-17	22-Dec-17							
ST.11.10.1240	N46th OH Fillmore to Milwaukee - CDOT Review - 30%	04-Dec-17	22-Dec-17							
Review Cycl		11-Dec-17	02-Jan-18							
S1.16A-2090	S1.16.A - Monroe - CDOT Review - 30%	11-Dec-17	02-Jan-18							
■ E17AFS-2090	S3.01.A - I270 over I70 - CDOT Review - 30%	11-Dec-17	02-Jan-18							
Review Cycl		26-Dec-17	16-Jan-18							
ST.10.10.1240	N46th OH Clayton to Fillmore - CDOT Review - 30%	26-Dec-17	16-Jan-18	- _						
Review Cycl		02-Jan-18	22-Jan-18							
S1.12A-2090	S1.12.A - Fillmore - CDOT Review - 30%	02-Jan-18	22-Jan-18	<mark>-</mark>						
ST.08.10.1240	N46th Ovrhang York to Josephine - CDOT Review - 30%	02-Jan-18	22-Jan-18							
ST.09.10.1240	N46th OH Josephine to Columbine - CDOT Review - 30%	02-Jan-18	22-Jan-18							
Review Cycl	· ·	22-Jan-18	09-Feb-18							
S2.08A.2090	S2.08.A - Quebec EB, DRIR - CDOT Review - 30%	22-Jan-18	09-Feb-18							
S1.11C-2090	S1.11.C - Columbine - CDOT Review - 30%	22-Jan-18	09-Feb-18							
		29-Jan-18	16-Feb-18							
Review Cycl S1.15A-3190	S1.15.A - BNSF Market Lead - CDOT Review - 60%	29-Jan-18	16-Feb-18	_						
		05-Feb-18	23-Feb-18							
Review Cycl				<u> </u>					. -	
S1.11B-3220	S1.11.B - Clayton - CDOT Review - 100%	05-Feb-18	23-Feb-18 02-Mar-18							
Review Cycl		12-Feb-18		_ _						
S1.13A-3220	S1.13.A - Steele - CDOT Review - 100%	12-Feb-18	02-Mar-18							
S1.14A-3220	S1.14.A - Cook - CDOT Review - 100%	12-Feb-18	02-Mar-18							
Review Cycl		05-Mar-18	23-Mar-18						ļļļ.	
S1.16A-3220	S1.16.A - Monroe - CDOT Review - 100%	05-Mar-18	23-Mar-18	_						
E17AFS-3220	S3.01.A - I270 over I70 - CDOT Review - 100%	05-Mar-18	23-Mar-18							
ST.11.20.1220	N46th OH Fillmore to Milwaukee - CDOT Review - 100%	05-Mar-18	23-Mar-18	_						
Review Cycl		15-Mar-18	04-Apr-18							
S1.12A-3220	S1.12.A - Fillmore - CDOT Review - 100%	15-Mar-18	04-Apr-18						111.	
Review Cycl	le 14	19-Mar-18	27-Apr-18							_
		ISF Review Bri		Expert - Sequencing				Central 70		
100% CI	DOT Review UPRR Review		Pag	ge 1 of 4	Front F	ange / Group				

Central 70 - Draft E	Baseline Schedule	C-70 Bridge Specialt	y Expert Sequ	encing	2018	26-May-17 08:
Stivity ID	Activity Name	Start	FINISH	N D J F N	// A May J July A S O N	D J F M A May J
S1.15A-3240	S1.15.A - BNSF Market Lead - BNSF Review 60% Package (6 weeks)) 19-Mar-18	27-Apr-18			***************************************
Review Cycl	e 15	26-Mar-18	13-Apr-18			
ST.08.20.1220	N46th Ovrhang York to Josephine - CDOT Review - 100%	26-Mar-18	13-Apr-18			
ST.09.20.1220	N46th OH Josephine to Columbine - CDOT Review - 100%	26-Mar-18	13-Apr-18	1		
ST.10.20.1220	N46th OH Clayton to Fillmore - CDOT Review - 100%	26-Mar-18	13-Apr-18			
Review Cycl	e 16	16-Apr-18	04-May-18			
S1.11B-4110	S1.11.B - Clayton - CDOT Review - RFC	16-Apr-18	04-May-18			
Review Cycl	e 17	16-Apr-18	04-May-18			
S1.13A-4110	S1.13.A - Steele - CDOT Review - RFC	16-Apr-18	04-May-18			
S1.15A-3250	S1.15.A - BNSF Market Lead - CDOT Review - 60%	16-Apr-18	04-May-18			
S1.14A-4110	S1.14.A - Cook - CDOT Review - RFC	16-Apr-18	04-May-18			
Review Cycl		07-May-18	25-May-18			
S1.16A-4110	S1.16.A - Monroe - CDOT Review - RFC	07-May-18	25-May-18	-		
E17AFS-4120	S3.01.A - I270 over I70 - CDOT Review - RFC	07-May-18	25-May-18			
ST.11.30.1110	N46th OH Fillmore to Milwaukee - CDOT Review - RFC	07-May-18	25-May-18			
Review Cycl		16-May-18	15-Jun-18			
S1.05A-4130	S1.05.A - UPRR - UPRR Review (4 weeks) - 100%	16-May-18	13-Jun-18	_		
S1.12A-4110	S1.12.A - Fillmore - CDOT Review - RFC	29-May-18	15-Jun-18	-		
ST.10.30.1110	N46th OH Clayton to Fillmore - CDOT Review - RFC	29-May-18	15-Jun-18	+		
Review Cycl	·	31-May-18	20-Jun-18	-		
S1.05A-4140	S1.05.A - UPRR - CDOT Review - 100%	31-May-18	20-Jun-18			
		04-Jun-18	22-Jun-18			
Review Cycl						
S1.11C-3220	S1.11.C - Columbine - CDOT Review - 100%	04-Jun-18	22-Jun-18		-	
Review Cycl		18-Jun-18	06-Jul-18			
S1.11A1340	Cover Tunnel 30% - CDOT Review - 30%	18-Jun-18	06-Jul-18			
Review Cycl	e 25	25-Jun-18	13-Jul-18			
S1.17A-2090	S1.17.A - Colorado - CDOT Review - 30%	25-Jun-18	13-Jul-18			
S1.19A-2090	S1.19.A - I70 EB over Dahlia - CDOT Review - 30%	25-Jun-18	13-Jul-18			
Review Cycl	e 26	02-Jul-18	20-Jul-18			
S5.01A.1340	S5.01.A - I70 WB, Peoria - CDOT Review - 30%	02-Jul-18	20-Jul-18		-	
Review Cycl	e 27	23-Jul-18	10-Aug-18			
S1.08A-2090	S1.08.A - York - CDOT Review - 30%	23-Jul-18	10-Aug-18	7	• • • • • • • •	
S2.05A.2090	S2.05.A - N. Stapleton, DRIR - CDOT Review - 30%	23-Jul-18	10-Aug-18	7		
S2.08A.3220	S2.08.A - Quebec EB, DRIR - CDOT Review - 100%	23-Jul-18	10-Aug-18	1	•	
S2.09A.2090	S2.09.A - I70 WB, Quebec - CDOT Review - 30%	23-Jul-18	10-Aug-18	1		;;;
Review Cycl	e <mark>28</mark>	30-Jul-18	24-Aug-18			
		NSF Review Bri		Expert - Sequencino		♣5 Central 70
100% CE	DOT Review UPRR Review		Pag	e 2 of 4	Front Range Mobility Group	I

tivity ID	aseline Schedule	C-70 Bridge Special	·	iencing	26-May-17 0
	Activity Name	Start	Finish	N D J F	2018 2019 M A May J July A S O N D J F M A May J
S1.15A-4180	S1.15.A - BNSF Market Lead - BNSF Review (4 weeks)	30-Jul-18	24-Aug-18		
Review Cycle	29	13-Aug-18	31-Aug-18		
S1.15A-4190	S1.15.A - BNSF Market Lead - CDOT Review - 100%	13-Aug-18	31-Aug-18		
S1.06A-2090	S1.06.A - UPRR Service Road - CDOT Review - 30%	13-Aug-18	31-Aug-18		
S2.06A.2090	S2.06.A - I70 WB, DRIR - CDOT Review - 30%	13-Aug-18	31-Aug-18	\dashv	
ST.09.30.1110	N46th OH Josephine to Columbine - CDOT Review - RFC	13-Aug-18	31-Aug-18		
Review Cycle	230	16-Aug-18	13-Sep-18		
S1.05A-5110	S1.05.A - UPRR - UPRR Review - RFC	16-Aug-18	13-Sep-18	-	
Review Cycle	231	30-Aug-18	20-Sep-18		
S1.05A-5120	S1.05.A - UPRR - CDOT Review - RFC	30-Aug-18	20-Sep-18	-	
Review Cycle	322	04-Sep-18	21-Sep-18		
S1.10A-2090	S1.08.A -Josephine - CDOT Review - 30%	04-Sep-18	21-Sep-18	-	
S2.01A.2090	S2.01.A - I70 WB, Holly - CDOT Review - 30%	04-Sep-18	21-Sep-18	+	
S2.03A.2090	S2.03.A - I70 WB, Monaco - CDOT Review - 30%	04-Sep-18	21-Sep-18		+
Review Cycle		24-Sep-18	12-Oct-18		
S1.17A-3220	S1.17.A - Colorado - CDOT Review - 100%	24-Sep-18	12-Oct-18	-	
S1.19A-3220	S1.19.A - I70 EB over Dahlia - CDOT Review - 100%	24-Sep-18	12-Oct-18	\dashv	
S2.08A.4110	S2.08.A - Quebec EB, DRIR - CDOT Review - RFC	24-Sep-18	12-Oct-18	\dashv	
S5.01A.1490	S5.01.A - I70 WB, Peoria - CDOT Review - 100%	24-Sep-18	12-Oct-18		
Review Cycle		15-Oct-18	02-Nov-18		
S1.08A-3220	S1.08.A - York - CDOT Review - 100%	15-Oct-18	02-Nov-18	-	
S2.05A.3220	S2.05.A - N. Stapleton, DRIR - CDOT Review - 100%	15-Oct-18	02-Nov-18	-	
S2.09A.3220	S2.09.A - I70 WB, Quebec - CDOT Review - 100%	15-Oct-18	02-Nov-18	-	
ST.08.30.1110	N46th Ovrhang York to Josephine - CDOT Review - RFC	15-Oct-18	02-Nov-18		
Review Cycle	236	05-Nov-18	21-Nov-18		
S1.15A-5110	S1.15.A - BNSF Market Lead - CDOT Review - RFC	05-Nov-18	21-Nov-18	_	
S1.01A-2090	S1.01.A - Brighton WB - CDOT Review - 30%	05-Nov-18	21-Nov-18		
S1.11A1490	Cover Tunnel 100% - CDOT Review - 100%	05-Nov-18	21-Nov-18	-	
S1.11C-4110	S1.11.C - Columbine - CDOT Review - RFC	05-Nov-18	21-Nov-18		
Review Cycle	37	26-Nov-18	14-Dec-18		
S1.10A-3220	S1.08.A - Josephine - CDOT Review - 100%	26-Nov-18	14-Dec-18	-	
S1.17A-4110	S1.17.A - Colorado - CDOT Review - RFC	26-Nov-18	14-Dec-18		
S1.19A-4110	S1.19.A - I70 EB over Dahlia - CDOT Review - RFC	26-Nov-18	14-Dec-18		
S5.01A.1620	S5.01.A - I70 WB, Peoria - CDOT Review - RFC	26-Nov-18	14-Dec-18		
	39	12-Dec-18	10-Jan-19		
Review Cycle	S1.15.A - BNSF Market Lead - BNSF Review	12-Dec-18	10-Jan-19	-	

Review Cycle 40 S1.08A-4110 S1.08.A - York - CDOT Review - RFC S2.05.A - N. Stapleton, DRIR - CDOT Review - RFC S2.09A.4110 S2.09.A - I70 WB, Quebec - CDOT Review - RFC S1.15A-5170 S1.15.A - BNSF Market Lead - CDOT Review - RFC Review Cycle 42 S1.06A-3220 S1.06.A - UPRR Service Road - CDOT Review - 100% S1.11A1620 Cover Tunnel RFC - CDOT Review - RFC S2.06A.3220 S2.06.A - I70 WB, DRIR - CDOT Review - 100% Review Cycle 45 S1.01A-3210 S1.01A-3210 S1.01A-3210 S1.01A-3210 S1.01A-4110 S1.08.A - Josephine - CDOT Review - RFC S2.01A.3220 S2.01A.3220 S2.03A.3220 S2.03A - I70 WB, Holly - CDOT Review - 100% S2.03A.3220 S2.03A - I70 WB, Monaco - CDOT Review - 100%	17-Dec-18 17-Dec-18 17-Dec-18 17-Dec-18 17-Dec-18 28-Dec-18 28-Dec-18 07-Jan-19 07-Jan-19 07-Jan-19 28-Jan-19 28-Jan-19 28-Jan-19 28-Jan-19	Finish 04-Jan-19 04-Jan-19 04-Jan-19 17-Jan-19 17-Jan-19 25-Jan-19 25-Jan-19 25-Jan-19 15-Feb-19 15-Feb-19	NID	J	F M	A	May J	018 July 	A S	0		J	F	2019 M A	May	J
S1.08A-4110 S1.08.A - York - CDOT Review - RFC S2.05A.4110 S2.05.A - N. Stapleton, DRIR - CDOT Review - RFC S2.09A.4110 S2.09.A - I70 WB, Quebec - CDOT Review - RFC Review Cycle 41 S1.15A-5170 S1.15.A - BNSF Market Lead - CDOT Review - RFC Review Cycle 42 S1.06A-3220 S1.06.A - UPRR Service Road - CDOT Review - 100% S1.11A1620 Cover Tunnel RFC - CDOT Review - RFC S2.06A.3220 S2.06.A - I70 WB, DRIR - CDOT Review - 100% Review Cycle 45 S1.01A-3210 S1.01.A - Brighton WB - CDOT Review - 100% S1.10A-4110 S1.08.A - Josephine - CDOT Review - RFC S2.01A.3220 S2.01.A - I70 WB, Holly - CDOT Review - 100% S2.03A.3220 S2.03.A - I70 WB, Monaco - CDOT Review - 100% Review Cycle 46	17-Dec-18 17-Dec-18 17-Dec-18 28-Dec-18 28-Dec-18 07-Jan-19 07-Jan-19 07-Jan-19 28-Jan-19 28-Jan-19	04-Jan-19 04-Jan-19 04-Jan-19 17-Jan-19 17-Jan-19 25-Jan-19 25-Jan-19 25-Jan-19 15-Feb-19														
S1.08A-4110 S1.08.A - York - CDOT Review - RFC S2.05A.4110 S2.05.A - N. Stapleton, DRIR - CDOT Review - RFC S2.09A.4110 S2.09.A - I70 WB, Quebec - CDOT Review - RFC Review Cycle 41 S1.15A-5170 S1.15.A - BNSF Market Lead - CDOT Review - RFC Review Cycle 42 S1.06A-3220 S1.06.A - UPRR Service Road - CDOT Review - 100% S1.11A1620 Cover Tunnel RFC - CDOT Review - RFC S2.06A.3220 S2.06.A - I70 WB, DRIR - CDOT Review - 100% Review Cycle 45 S1.01A-3210 S1.01.A - Brighton WB - CDOT Review - 100% S1.10A-4110 S1.08.A - Josephine - CDOT Review - RFC S2.01A.3220 S2.01.A - I70 WB, Holly - CDOT Review - 100% Review Cycle 46	17-Dec-18 17-Dec-18 28-Dec-18 28-Dec-18 07-Jan-19 07-Jan-19 07-Jan-19 28-Jan-19 28-Jan-19 28-Jan-19	04-Jan-19 04-Jan-19 17-Jan-19 17-Jan-19 25-Jan-19 25-Jan-19 25-Jan-19 15-Feb-19									<u></u>					
■ \$2.09A.4110	17-Dec-18 28-Dec-18 28-Dec-18 07-Jan-19 07-Jan-19 07-Jan-19 28-Jan-19 28-Jan-19 28-Jan-19	04-Jan-19 17-Jan-19 17-Jan-19 25-Jan-19 25-Jan-19 25-Jan-19 25-Jan-19 15-Feb-19														
Review Cycle 41 S1.15A-5170 S1.15.A- BNSF Market Lead - CDOT Review - RFC Review Cycle 42 S1.06A-3220 S1.06.A- UPRR Service Road - CDOT Review - 100% S1.11A1620 Cover Tunnel RFC - CDOT Review - RFC S2.06A.3220 S2.06.A- I70 WB, DRIR - CDOT Review - 100% Review Cycle 45 S1.01A-3210 S1.01.A- Brighton WB - CDOT Review - 100% S1.10A-4110 S1.08.A - Josephine - CDOT Review - RFC S2.01A.3220 S2.01.A- I70 WB, Holly - CDOT Review - 100% Review Cycle 46	28-Dec-18 28-Dec-18 07-Jan-19 07-Jan-19 07-Jan-19 28-Jan-19 28-Jan-19 28-Jan-19	17-Jan-19 17-Jan-19 25-Jan-19 25-Jan-19 25-Jan-19 25-Jan-19 15-Feb-19										1				
S1.15A-5170 S1.15.A- BNSF Market Lead - CDOT Review - RFC Review Cycle 42 S1.06A-3220 S1.06.A- UPRR Service Road - CDOT Review - 100% S1.11A1620 Cover Tunnel RFC - CDOT Review - RFC S2.06A.3220 S2.06.A- I70 WB, DRIR - CDOT Review - 100% Review Cycle 45 S1.01A-3210 S1.01.A- Brighton WB - CDOT Review - 100% S1.10A-4110 S1.08.A - Josephine - CDOT Review - RFC S2.01A.3220 S2.01.A- I70 WB, Holly - CDOT Review - 100% S2.03A.3220 S2.03.A- I70 WB, Monaco - CDOT Review - 100% Review Cycle 46	28-Dec-18 07-Jan-19 07-Jan-19 07-Jan-19 07-Jan-19 28-Jan-19 28-Jan-19	17-Jan-19 25-Jan-19 25-Jan-19 25-Jan-19 25-Jan-19 15-Feb-19										1				
S1.15A-5170 S1.15.A- BNSF Market Lead - CDOT Review - RFC Review Cycle 42 S1.06A-3220 S1.06.A- UPRR Service Road - CDOT Review - 100% S1.11A1620 Cover Tunnel RFC - CDOT Review - RFC S2.06A.3220 S2.06.A- I70 WB, DRIR - CDOT Review - 100% Review Cycle 45 S1.01A-3210 S1.01.A- Brighton WB - CDOT Review - 100% S1.10A-4110 S1.08.A-Josephine - CDOT Review - RFC S2.01A.3220 S2.01.A- I70 WB, Holly - CDOT Review - 100% S2.03A.3220 S2.03.A- I70 WB, Monaco - CDOT Review - 100% Review Cycle 46	07-Jan-19 07-Jan-19 07-Jan-19 07-Jan-19 28-Jan-19 28-Jan-19	25-Jan-19 25-Jan-19 25-Jan-19 25-Jan-19 15-Feb-19										1				
S1.06A-3220 S1.06.A - UPRR Service Road - CDOT Review - 100% S1.11A1620 Cover Tunnel RFC - CDOT Review - RFC S2.06A.3220 S2.06.A - I70 WB, DRIR - CDOT Review - 100% Review Cycle 45 S1.01A-3210 S1.01.A - Brighton WB - CDOT Review - 100% S1.10A-4110 S1.08.A - Josephine - CDOT Review - RFC S2.01A.3220 S2.01.A - I70 WB, Holly - CDOT Review - 100% S2.03A.3220 S2.03.A - I70 WB, Monaco - CDOT Review - 100% Review Cycle 46	07-Jan-19 07-Jan-19 07-Jan-19 28-Jan-19 28-Jan-19 28-Jan-19	25-Jan-19 25-Jan-19 25-Jan-19 15-Feb-19										1				
S1.11A1620 Cover Tunnel RFC - CDOT Review - RFC S2.06A.3220 S2.06.A - I70 WB, DRIR - CDOT Review - 100% Review Cycle 45 S1.01A-3210 S1.01.A - Brighton WB - CDOT Review - 100% S1.10A-4110 S1.08.A - Josephine - CDOT Review - RFC S2.01A.3220 S2.01.A - I70 WB, Holly - CDOT Review - 100% S2.03A.3220 S2.03.A - I70 WB, Monaco - CDOT Review - 100% Review Cycle 46	07-Jan-19 07-Jan-19 28-Jan-19 28-Jan-19 28-Jan-19	25-Jan-19 25-Jan-19 15-Feb-19										1				
S2.06A.3220 S2.06.A - I70 WB, DRIR - CDOT Review - 100% Review Cycle 45 \$\text{S1.01A-3210}\$ S1.01.A - Brighton WB - CDOT Review - 100% \$\text{S1.10A-4110}\$ S1.08.A - Josephine - CDOT Review - RFC \$\text{S2.01A.3220}\$ S2.01.A - I70 WB, Holly - CDOT Review - 100% \$\text{S2.03A.3220}\$ S2.03.A - I70 WB, Monaco - CDOT Review - 100% Review Cycle 46	07-Jan-19 28-Jan-19 28-Jan-19 28-Jan-19	25-Jan-19 15-Feb-19 15-Feb-19												- 1		- 1
Review Cycle 45 S1.01A-3210 S1.01.A - Brighton WB - CDOT Review - 100% S1.10A-4110 S1.08.A - Josephine - CDOT Review - RFC S2.01A.3220 S2.01.A - I70 WB, Holly - CDOT Review - 100% S2.03A.3220 S2.03.A - I70 WB, Monaco - CDOT Review - 100% Review Cycle 46	28-Jan-19 28-Jan-19 28-Jan-19	15-Feb-19 15-Feb-19						1 1				; —	1			
S1.01A-3210 S1.01.A - Brighton WB - CDOT Review - 100% S1.10A-4110 S1.08.A - Josephine - CDOT Review - RFC S2.01A.3220 S2.01.A - I70 WB, Holly - CDOT Review - 100% S2.03A.3220 S2.03.A - I70 WB, Monaco - CDOT Review - 100% Review Cycle 46	28-Jan-19 28-Jan-19	15-Feb-19			i			1 1								
S1.01A-3210 S1.01.A - Brighton WB - CDOT Review - 100% S1.10A-4110 S1.08.A - Josephine - CDOT Review - RFC S2.01A.3220 S2.01.A - I70 WB, Holly - CDOT Review - 100% S2.03A.3220 S2.03.A - I70 WB, Monaco - CDOT Review - 100% Review Cycle 46	28-Jan-19								1							į
S2.01A.3220 S2.01.A - I70 WB, Holly - CDOT Review - 100% S2.03A.3220 S2.03.A - I70 WB, Monaco - CDOT Review - 100% Review Cycle 46		15-Feh-19										ı				
S2.03A.3220 S2.03.A - I70 WB, Monaco - CDOT Review - 100% Review Cycle 46	28lan-19	10 1 00 10		11-		11						1				
Review Cycle 46	20 0411 10	15-Feb-19										ı				
	28-Jan-19	15-Feb-19										[
	04-Mar-19	22-Mar-19														
S1.06A-4110 S1.06.A - UPRR Service Road - CDOT Review - RFC	04-Mar-19	22-Mar-19											_	•		
S2.06A.4110 S2.06.A - I70 WB, DRIR - CDOT Review - RFC	04-Mar-19	22-Mar-19	1										_			
Review Cycle 47	25-Mar-19	19-Apr-19														
S2.01A.4110 S2.01.A - I70 WB, Holly - CDOT Review - RFC	25-Mar-19	12-Apr-19												÷		
S2.03A.4110 S2.03.A - I70 WB, Monaco - CDOT Review - RFC	25-Mar-19	12-Apr-19												Ė		
S1.01A-4110 S1.01.A - Brighton WB - CDOT Review - RFC	01-Apr-19	19-Apr-19														
Chank the openional the	01745110	10 / 10	_	<u> </u>	!	1 1		<u> </u>		!!	!	!	!			

Central 70 - Draft Baseline Schedule	C-70 Bridge Fdn Report Expert Sequencing	,									26	-May	-17 (9:40
Activity ID Activity Name		Start	Finish	D	J F	M /	A M	2018 J 3 		s c	N C	D J	20° F N 	19 1 A T
Review Cycle 1		08-Dec-17	29-Dec-17											
■ Geotechnical Product G1. 06: Area 1, Bridge S1.15.A,	Foundation Design Report, Draft Submittal	08-Dec-17	29-Dec-17	_										
Review Cycle 3		05-Jan-18	25-Jan-18											
■ Geotechnical Product G3.02: Area 345, Bridges S5.01	I.A, S5.02.A, Foundation Design Report, Draft Submittal	05-Jan-18	25-Jan-18	_	-									
Review Cycle 4		31-Jan-18	13-Feb-18											
— Geotechnical Product G1. 06: Area 1, Bridge S1.15.A,	Foundation Design Report, Final Submittal	31-Jan-18	13-Feb-18											
Review Cycle 5		12-Feb-18	02-Mar-18											
— Geotechnical Product G1.07: Area 1, Bridge S1.13.A,	Foundation Design Report, Draft Submittal	12-Feb-18	02-Mar-18		•									
— Geotechnical Product G1.08: Area 1, Bridge S1.14.A,	Foundation Design Report, Draft Submittal	12-Feb-18	02-Mar-18		-									
Review Cycle 6		26-Feb-18	09-Mar-18											
Geotechnical Product G3.02: Area 345, Bridges S5.01	I.A, S5.02.A, Foundation Design Report, Final Submittal	26-Feb-18	09-Mar-18		1	5	1							
Review Cycle 7		05-Mar-18	23-Mar-18											
■ Geotechnical Product G1. 06: Area 1, Bridge S1.16.A,	Foundation Design Report, Draft Submittal	05-Mar-18	23-Mar-18			_								
— Geotechnical Product G3.01: Area 345, Bridge S3.01. ■ ■ ■ ■ ■ ■ ■ ■ ■ ■ ■ ■ ■	A,, Foundation Design Report, Draft Submittal	05-Mar-18	23-Mar-18			_								
Review Cycle 8		15-Mar-18	16-Apr-18											
Geotechnical Product G1. 06: Area 1, Bridge S1.12.A,	Foundation Design Report, Draft Submittal	15-Mar-18	04-Apr-18				+							-1
Geotechnical Product G1.07: Area 1, Bridge S1.13.A,	Foundation Design Report, Final Submittal	03-Apr-18	16-Apr-18			_	1							
Geotechnical Product G1.08: Area 1, Bridge S1.14.A,	Foundation Design Report, Final Submittal	03-Apr-18	16-Apr-18			<u> </u>	1							
Review Cycle 9		24-Apr-18	07-May-18											
Geotechnical Product G1. 06: Area 1, Bridge S1.16.A,	Foundation Design Report, Final Submittal	24-Apr-18	07-May-18				ė			. !				
Geotechnical Product G3.01: Area 345, Bridge S3.01.	A, Foundation Design Report, Final Submittal	24-Apr-18	07-May-18				<u> </u>						f	111
Review Cycle 10		04-May-18	17-May-18							: !				
Geotechnical Product G1. 06: Area 1, Bridge S1.12.A,	Foundation Design Report, Final Submittal	04-May-18	17-May-18	-										
Review Cycle 11		16-May-18	06-Jun-18											
Geotechnical Product G1.02: Area 1, Bridges S1.05.A	, S1.06.A, Foundation Design Report, Draft Submittal	16-May-18	06-Jun-18	-										
Review Cycle 12		09-Jul-18	10-Aug-18				+				+		f	1
Geotechnical Product G1.02: Area 1, Bridges S1.05.A	, S1.06.A, Foundation Design Report, Final Submittal	09-Jul-18	20-Jul-18	-				_	•					
	, S2.07A, S2.08A, Foundation Design Report, Draft Submittal	23-Jul-18	10-Aug-18						•			-		
Review Cycle 13		12-Sep-18	04-Oct-18											
Geotechnical Product G1. 06: Area 1, Bridges S1.18.A	A, S1.19.A Foundation Design Report, Draft Submittal	14-Sep-18	04-Oct-18	1										
<u> </u>	, S2.07A, S2.08A, Foundation Design Report, Final Submittal	12-Sep-18	25-Sep-18											
Review Cycle 14		24-Sep-18	12-Oct-18											
Geotechnical Product G1. 06: Area 1, Bridge S1.17.A,	Foundation Design Report, Draft Submittal	24-Sep-18	12-Oct-18											
Geotechnical Product G1. 06: Area 1, Bridges S1.18.4		24-Sep-18	12-Oct-18											
© Geotechnical Product G3.02: Area 345, Bridges S5.01	· · · · · · · · · · · · · · · · · · ·	24-Sep-18	12-Oct-18							ė				
CDOT Review - Draft Fdn. Report CDOT Review / Acceptance	Bridge Foundation Report Sequencing Page 1 of 2	ı		ront Ra						Central	ıl 70		/	

_

Central 70 - Draft Baseline Schedule	C-70 Bridge Fdn Report Expert Sequencing		1					20	6-May	/-17	09:4
ctivity ID Activity Name		Start	Finish	DJ		2018 J J	AS	O N	DJ	Z(F 	M A
Review Cycle 15		15-Oct-18	06-Nov-18			 					
Geotechnical Product G1.03: Area 1, Bridge S1.08.A, Fo	oundation Design Report, Draft Submittal	15-Oct-18	02-Nov-18								
Geotechnical Product G2.03: Area 2, Bridge S2.05A, Fo	oundation Design Report, Draft Submittal	15-Oct-18	02-Nov-18								
Geotechnical Product G2.05: Area 2, Bridges S2.09A, S	2.10A, Foundation Design Report, Draft Submittal	17-Oct-18	06-Nov-18					=			
Review Cycle 16		05-Nov-18	16-Nov-18								
👨 Geotechnical Product G1. 06: Area 1, Bridges S1.18.A,	S1.19.A, Foundation Design Report, Final Submittal	05-Nov-18	16-Nov-18					•			
Review Cycle 17		13-Nov-18	28-Nov-18								
Seotechnical Product G1. 06: Area 1, Bridge S1.17.A, F	oundation Design Report, Final Submittal	13-Nov-18	28-Nov-18					_			
Geotechnical Product G1. 06: Area 1, Bridges S1.18.A,	S1.19.A, Foundation Design Report, Final Submittal	13-Nov-18	28-Nov-18					<u> </u>			
— Geotechnical Product G3.02: Area 345, Bridges S5.01.A	A, S5.02.A, Foundation Design Report, Final Submittal	13-Nov-18	28-Nov-18					_			
Review Cycle 18		26-Nov-18	14-Dec-18								
👨 Geotechnical Product G1. 04: Area 1, Bridge S1.10.A, F	oundation Design Report, Draft Submittal	26-Nov-18	14-Dec-18						•		
Review Cycle 19		06-Dec-18	10-Jan-19								
Geotechnical Product G1.03: Area 1, Bridge S1.08.A, Formula 1 and Formula 2 an	oundation Design Report, Final Submittal	06-Dec-18	19-Dec-18								
Geotechnical Product G2.03: Area 2, Bridge S2.05A, Fo	oundation Design Report, Final Submittal	06-Dec-18	19-Dec-18								
Geotechnical Product G2.05: Area 2, Bridges, S2.09A, S	S2.10A, Foundation Design Report, Final Submittal	27-Dec-18	10-Jan-19				1				
Review Cycle 20		07-Jan-19	25-Jan-19								
🧠 Geotechnical Product G1.02: Area 1, Bridges S1.05.A, S	S1.06.A, Foundation Design Report, Draft Submittal	07-Jan-19	25-Jan-19						-	•	
Geotechnical Product G2.04: Area 2, Bridges S2.06.A, S	S2.07A, S2.08A, Foundation Design Report, Draft Submittal	07-Jan-19	25-Jan-19						-	•	
Review Cycle 21		17-Jan-19	15-Feb-19								
👨 Geotechnical Product G1. 04: Area 1, Bridge S1.10.A, F	oundation Design Report, Final Submittal	17-Jan-19	30-Jan-19						ı		
Geotechnical Product G2.01: Area 2, Bridges S2.01.A, S	S2.02.A, Foundation Design Report, Draft Submittal	28-Jan-19	15-Feb-19							•	
Geotechnical Product G2.02: Area 2, Bridges S2.03.A, S	S2.04.A, Foundation Design Report, Draft Submittal	28-Jan-19	15-Feb-19							-	
Review Cycle 22		31-Jan-19	20-Feb-19								
Geotechnical Product G1.01: Area 1, Bridges S1.01.A,	S1.02.A, Foundation Design Report, Draft Submittal	31-Jan-19	20-Feb-19							-	
Review Cycle 23		26-Feb-19	11-Mar-19			 1	† 			-	
Geotechnical Product G1.02: Area 1, Bridges S1.05.A, S	S1.06.A, Foundation Design Report, Final Submittal	26-Feb-19	11-Mar-19							Ė	3
■ Geotechnical Product G2.04: Area 2, Bridges S2.06.A, S	S2.07A, S2.08A, Foundation Design Report, Final Submittal	26-Feb-19	11-Mar-19							<u> </u>	1
Review Cycle 24		18-Mar-19	01-Apr-19								
■ Geotechnical Product G1.01: Area 1, Bridges S1.01.A, S	S1.02.A, Foundation Design Report, Final Submittal	18-Mar-19	29-Mar-19								
Geotechnical Product G2.01: Area 2, Bridges S2.01.A, S	S2.02.A, Foundation Design Report, Final Submittal	19-Mar-19	01-Apr-19				† -				
■ Geotechnical Product G2.02: Area 2, Bridges S2.03.A, S	S2.04.A, Foundation Design Report, Final Submittal	19-Mar-19	01-Apr-19								
Review Cycle 26		02-Apr-19	18-Apr-19								
🧠 Geotechnical Product G1.01: Area 1, Bridges S1.01.A, S	S1.02.A, Foundation Design Report, Final Submittal	05-Apr-19	18-Apr-19								_
Geotechnical Product G2.02: Area 2, Bridges S2.03.A, S	S2.04.A, Foundation Design Report, Final Submittal	02-Apr-19	15-Apr-19								•
CDOT Review - Draft Fdn. Report	Bridge Foundation Report Sequencing				~		&₩ Cen	tral 70		/	
CDOT Review / Acceptance	Page 2 of 2		l f	ont Ran	ge	\dashv				7	

Central 70 - Draft Ba		C70 Drainag		· · · · · · · · · · · · · · · · · · ·	rending					2012								-17 0):Er
ivity ID	Activity Name	Sta	art	Finish	N D	J	F M	A	May	2018 J July	Α	S C) N	D	J F	M	2019 A N	May J	ŢŢ
Review Cycle	1	09	-Nov-17	04-Dec-17	111111111	шш	щш	ш	ЩЩ	ЩШ	ШШ	ЩЩ	щш	щщ	ЩЩ	ЩШ	шш	ЩШ	Щ
DC.15.10-1090	Master Water Quality Report - CDOT / COD Review - 3		-Nov-17	01-Dec-17			į									į			- 1
DC.10.10.1090	CDOT Review - Master Drainage Report - 30%		-Nov-17	01-Dec-17															
D1.02.20.1090	Area 1 - Interim Water Quality Report - CDOT / COD F		-Nov-17	01-Dec-17			į												i
DRNA1A1270	Corridor Wide Drainage - CDOT 30% Review		-Nov-17	04-Dec-17															- 1
Review Cycle			-Dec-17	15-Jan-18	 									·			<u> </u>		
D1.01.20.1090	Area 1 - Interim Drainage Report - CDOT / COD Revie		-Dec-17	15-Jan-18	.														
D2.11.20.1090	A2 Phase 1 Temp Drainage Plans - CDOT / COD Revie		-Dec-17	15-Jan-18	_ :		į												
Review Cycle	<u> </u>		-Jan-18	06-Feb-18	_														- }
DC.10.10.1190	CDOT Review - Master Drainage Report - 30%		-Jan-18	05-Feb-18	-	_													
DC.15.10-1190	CDOT / COD Review - Master Water Quality Report - 3		-Jan-18	06-Feb-18										ļļ					
D1.02.30.1080	Area 1 - Interim Water Quality Report - CDOT / COD F		-Jan-18	06-Feb-18	-														
	<u> </u>		-Feb-18	08-Mar-18			1									į			-
Review Cycle D1.01.30.1080	Area 1 - Interim Drainage Report - CDOT / COD Revie		-Feb-18	08-Mar-18	-														
D2.11.30.1090	A2 Temp Drainage Plans - CDOT / COD Review - RFC		-Feb-18	08-Mar-18	- 1											į			- {
	<u> </u>		-Apr-18	25-Apr-18	-									·					
Review Cycle D1.11.20.1090	Area 1 - Phase 1 Temp Drainage Plans - CDOT / COD		-Apr-18	25-Apr-18			-												
D1.11.20.1090	Area 1 - Phase 2 Temp Drainage Plans - CDOT/COD		-Apr-18	25-Apr-18	-														
D2.02.20.1090	A2 Interim Water Quality - CDOT / COD Review - 1009		-Apr-18	25-Apr-18	-		į									į			
D2.01.20.1090	Area 2 - Interim Drainage Report - CDOT / COD Review - 100/		-Apr-16 -Apr-18	25-Apr-18	-														
Review Cycle			-Apr-16 -May-18	29-May-18	 		·										 		
D1.08.20-1120	Area 1 - I70 & CDOT Rdwys Drainage - CDOT 100% F		-May-18	29-May-18															
D1.10.20-1120	Area 1 - Local Streets Drainage - CDOT 100% Review		-May-18	29-May-18	1											į			
D2.08.20.1120	Area 2 - I70 & CDOT Rdwys Drainage - CDOT 100% F		-May-18	29-May-18	-														- 1
D2.10.20.1120	Area 2 - Local Streets Drainage - CDOT 100% Review		-May-18	29-May-18	1											į			
Review Cycle			-May-18	19-Jun-18				11						ii			1		
D1.11.30.1090	Area 1 - Temp Drainage Plans - CDOT / COD Review		-May-18	19-Jun-18	1														
D1.12.30-1090	Area 1 - Temp Drainage Plans - CDOT/COD Review		-May-18	19-Jun-18	-				=										
D2.02.30.1080	A2 Interim Water Quality - CDOT / COD Review - RFC		-May-18	19-Jun-18	1					- (
D2.01.30.1080	Area 2 - Interim Drainage Report - CDOT / COD Revie		-May-18	19-Jun-18	- :				=	- 1						1			
Review Cycle			-Jun-18	13-Jul-18	 									· []					
D3.02.20.1090	Area 345 Interim Water Quality Report - CDOT / COD I		-Jun-18	13-Jul-18															
D3.01.20.1090	Area 345 Interim Drainage - CDOT / COD Review - 10		-Jun-18	13-Jul-18	1														
D3.11.20.1090	Area 345 Phase 1 Temp Drainage - CDOT / COD Revi		-Jun-18	13-Jul-18	1					<u>.</u>						1	1 1		i
D3.12.20.1090	Area 345 Phase 2 Temp Drainage - CDOT / COD Revi		-Jun-18	13-Jul-18	1														
Review Cycle	· · · ·		-Jul-18	09-Aug-18	 			 									 -		
D1.08.30-1110	Area 1 - I70 & CDOT Rdwys Drainage - CDOT RFC R		-Jul-18	09-Aug-18															
30% Drai	nage RFC Drainage			pert - Sequen	cing	<u> </u>	<u> </u>	<u>: </u>	<u> i </u>	Front	Ma	e	<u> </u>	-	& ₹ Cent	ral 70		/	

Central 70 - Draft Bas	Activity Name		C70 Drainage Special							2018									26-May-17 09:0 2019					
ivity io	, is a second of the second of		Start	Finish	N	D	J	F	М	A Ma			A	S	O N] D	J	FIN	/ A		J			
■ D1.10.30-1110	Area 1 - Local Streets Drainage - CDOT RFC Re	view	20-Jul-18	09-Aug-18									5											
D2.08.30.1110	Area 2 - I70 & CDOT Rdwys Drainage - CDOT R	FC Review	20-Jul-18	09-Aug-18									–											
D2.10.30.1110	Area 2 - Local Streets Drainage - CDOT RFC Re	view	20-Jul-18	09-Aug-18					į				–											
Review Cycl	e 10		16-Aug-18	06-Sep-18												-]				
D3.02.30.1090	Area 345 Interim Water Quality - CDOT / COD Re	eview - RFC	16-Aug-18	06-Sep-18					į															
D3.01.30.1090	Area 345 Interim Drainage - CDOT / COD Review	v - RFC	16-Aug-18	06-Sep-18																				
D3.11.30.1090	Area 345 Phase 1 Temp Drainage - CDOT / COD	Review - RFC	16-Aug-18	06-Sep-18																				
■ D3.12.30.1090	Area 345 Phase 2 Temp Drainage - CDOT / COD	Review - RFC	16-Aug-18	06-Sep-18																				
Review Cycle 11		07-Sep-18	27-Sep-18																					
D1.60.10-1090	Pump Station - CDOT 30% Review		07-Sep-18	27-Sep-18				- 1					ı											
D3.08.20.1120	Area 345 I70 and CDOT Drainage - CDOT 100%	Review	07-Sep-18	27-Sep-18				İ	į				ı											
■ D3.10.20.1120	Area 345 Local Streets Drainage - CDOT 100% F	Review	07-Sep-18	27-Sep-18									ı											
D2.12.20.1090	A2 Phase 2 Temp Drainage Plans - CDOT / COD	Review - 100%	07-Sep-18	27-Sep-18									ı											
Review Cycle 12		31-Oct-18	21-Nov-18]					
D2.12.30.1090	A2 Temp Drainage Plans - CDOT / COD Review	- RFC	31-Oct-18	20-Nov-18		1																		
D3.08.30.1110	Area 345 I70 and CDOT Drainage - CDOT RFC I	Review	01-Nov-18	21-Nov-18																				
Review Cycl	e 13		26-Nov-18	24-Jan-19					į															
D3.10.30.1110	Area 345 Local Streets Drainage - CDOT RFC Re	eview	26-Nov-18	14-Dec-18												,								
D1.60.20-1180	Pump Station - CDOT 100% Review		04-Jan-19	24-Jan-19				‡-													[]			
Review Cycl	e 14		28-Feb-19	20-Mar-19																				
D1.60.30-1110	Pump Station - CDOT RFC Review		28-Feb-19	20-Mar-19			i	į							į			Ė	1					

30% Drainage RFC Drainage

Drainage Specialty Expert - Sequencing Page 2 of 2





		C70 Roadway Specia		quencir	ng		26-May-17 10:5															
tivity ID	Activity Name	Start	Finish	A	SC	N	D	J I	= M	A	M	JJ	uly	A S	S O	N	D	JF	M	A	и ј	JŢ.
Review Cyc	cle 1	25-Oct-17	14-Nov-17		шш	::::::							щ	шш	щш	шш				шш	ш	щ
RC.11.10.1130		25-Oct-17	14-Nov-17			Ė																
RC.12.10.1130	CW Roadway Plans - Local Agency Roads - CDOT Review - 30%	25-Oct-17	14-Nov-17			Ė																
Review Cyc	ele 2	10-Nov-17	14-Dec-17																			
RC.10.10.1130		10-Nov-17	04-Dec-17			_	÷															
R1.30.10-1130	Area 1, 46th Ave North - CDOT Review - 30%	10-Nov-17	04-Dec-17			-	•		1										†			
R2.30.10-1160	Area 2 - Stapleton Ave - CDOT Review - 30%	22-Nov-17	14-Dec-17			ı	÷							į								
Review Cyc	ele 3	06-Feb-18	26-Feb-18																			
R1.30.20-1220	Area 1, 46th Ave North - CDOT Review - 100%	06-Feb-18	26-Feb-18											į								
Review Cyc	ele 4	21-Mar-18	20-Apr-18																			
R2.30.20-1220		21-Mar-18	10-Apr-18																			
R1.30.30-1110	Area 1, 46th Ave North - CDOT Review - RFC	02-Apr-18	20-Apr-18																			
Review Cyc	ele 5	07-May-18	08-Jun-18											į								
R3.20.20-1220		07-May-18	25-May-18								_											
R2.30.30-1110	Area 2 - Stapleton Ave - CDOT Review - RFC	15-May-18	05-Jun-18	\exists								•										
R3.10.20-1220	Area 345 Mainline RDWY - CDOT Review - 100%	18-May-18	08-Jun-18	1			·}					5										
Review Cyc	ele 6	08-Jun-18	28-Jun-18																			
R2.20.20-1220		08-Jun-18	28-Jun-18																			
Review Cycle 7		20-Jun-18	24-Jul-18																			
R2.10.20-1220		20-Jun-18	11-Jul-18									ė	ı									
R3.20.30-1110	Area 345 Local RDWY - CDOT Review - RFC	02-Jul-18	23-Jul-18																·			
R1.20.20-1220	Area 1, Local Streets - CDOT Review - 100%	03-Jul-18	24-Jul-18	\dashv									-									
R1.10.20-1240	Area 1, I-70 and CDOT Roads - CDOT Review - 100%	03-Jul-18	24-Jul-18	1								•										
Review Cyc	ele 8	03-Aug-18	23-Aug-18																			
R2.20.30-1110		03-Aug-18	23-Aug-18	_										_								
Review Cyc		15-Aug-18	18-Sep-18				†															
R2.10.30-1110		15-Aug-18	05-Sep-18	-																		
R1.20.30-1110	Area 1, Local Streets - CDOT Review - RFC	28-Aug-18	18-Sep-18	-										Ė								
R1.10.30-1110	Area 1, I-70 and CDOT Roads - CDOT Review - RFC	28-Aug-18	18-Sep-18	\exists										Ė	,							
Review Cyc	ele 10	12-Oct-18	01-Nov-18																			
R3.10.30-1110		12-Oct-18	01-Nov-18				- 	} 	 		ii	(<u>}</u> -		 		<u>.</u> ; ;	j	 	 	·	·	

Central 70 - Draft Baseline Schedule	C70 Foundation Reports(Walls) Sequencing					26	6-May	/-17 0	8:27
Activity ID		Start	Finish	NDJF		2018 [J]J]	ASO	NDJ NDJ	2019 FMA
Review Cycle 1		11-Dec-17	29-Dec-17						
ݼ Geotechnical Product G1.24: Area 1, Walls W1.2	, W1.21, W1.22, W1.23,W1.24,, Foundation Design Report, Draft S	ubmittal 11-Dec-17	29-Dec-17						
ݼ Geotechnical Product G1.25: Area 1, Walls W1.2	i, W1.26, Foundation Design Report, Draft Submittal	11-Dec-17	29-Dec-17						
👨 Geotechnical Product G1.26: Area 1, Walls W1.2	7, W1.27A, W1.28, W1.29, W1.30, W1.31, W1.32, FDR, Draft Submit	tal 11-Dec-17	29-Dec-17						
Review Cycle 2		15-Jan-18	02-Feb-18						
👨 Geotechnical Product G3.10: Area 345, Walls W3	.01, W3.02, W3.03, W3.04, Foundation Design Report, Draft Submi	ttal 15-Jan-18	02-Feb-18				-1-1-1		
Review Cycle 3		31-Jan-18	13-Feb-18						
👨 Geotechnical Product G1.24: Area 1, Walls W1.2	, W1.21, W1.22, W1.23,W1.24, Foundation Design Report, Final Su	ıbmittal 31-Jan-18	13-Feb-18	·					
👨 Geotechnical Product G1.25: Area 1, Walls W1.2	i, W1.26, Foundation Design Report, Final Submittal	31-Jan-18	13-Feb-18	•					
👨 Geotechnical Product G1.26: Area 1, Walls W1.2	7, W1.27A, W1.28, W1.29, W1.30, W1.31, W1.32, FDR, Final Submitt	tal 31-Jan-18	13-Feb-18	•					
Review Cycle 4		21-Feb-18	16-Mar-18				-1-1-1		
ݼ Geotechnical Product G1.23: Area 1, Walls W1.1	, W1.16, W1.17, W1.19, Foundation Design Report, Draft Submitta	21-Feb-18	16-Mar-18	יווווווי					
Review Cycle 5		06-Mar-18	19-Mar-18						
ݼ Geotechnical Product G3.10: Area 345, Walls W3	.01, W3.02, W3.03, W3.04, Foundation Design Report, Final Submi	ttal 06-Mar-18	19-Mar-18		•				
Review Cycle 6		12-Mar-18	30-Mar-18						
ݼ Geotechnical Product G2.10: Area 2, Walls W2.0	, W2.02, W2.03, W2.04, Foundation Design Report, Draft Submitta	al 12-Mar-18	30-Mar-18	1-1-1-1-			-1-1-1		
Review Cycle 7		26-Mar-18	13-Apr-18						
ݼ Geotechnical Product G3.11: Area 345, Wall W5.	1 Foundation Design Report, Draft Submittal	26-Mar-18	13-Apr-18						
ݼ Geotechnical Product G3.12: Area 345, Wall W5.	2, Foundation Design Report, Draft Submittal	26-Mar-18	13-Apr-18						
Review Cycle 8		02-Apr-18	20-Apr-18						
👨 Geotechnical Product G2.11: Area 2, Walls W2.0	, W2.06, W2.07, W2.08, Foundation Design Report, Draft Submitta	02-Apr-18	20-Apr-18	1-1-1-1-	•		-1-1-1		
Review Cycle 9		12-Apr-18	30-Apr-18						
👨 Geotechnical Product G1.23: Area 1, Walls W1.1	, W1.16, W1.17, W1.19, Foundation Design Report, Final Submitta	12-Apr-18	30-Apr-18		□				
Review Cycle 10		01-May-18	14-May-18						
👨 Geotechnical Product G2.02: Area 2, Bridges S2	03.A, S2.04.A, Foundation Design Report, Final Submittal	01-May-18	14-May-18		þ				
👨 Geotechnical Product G2.10: Area 2, Walls W2.0	, W2.02, W2.03. W2.04, Foundation Design Report, Final Submitta	01-May-18	14-May-18	T::::::	þ		-1-1-1		
Review Cycle 11		15-May-18	29-May-18						
ݼ Geotechnical Product G3.11: Area 345, Wall W5.	1, Foundation Design Report, Final Submittal	15-May-18	29-May-18			1			
ݼ Geotechnical Product G3.12: Area 345, Wall W5.	2, Foundation Design Report, Final Submittal	15-May-18	29-May-18			1			
Review Cycle 12		22-May-18	05-Jun-18						
Geotechnical Product G2.11: Area 2, Walls W2.0	, W2.06, W2.07, W2.08, Foundation Design Report, Final Submitta	22-May-18	05-Jun-18	7-1-1-1-		•	-1-1-1		-1-1-
Review Cycle 13		04-Jun-18	22-Jun-18						
Geotech Prod G2.12: Area 2, Walls W2.09, W2.10	W2.11, W2.12, W2.13, W2.14, W2.15, W2.16, W2.17, W2.18, Draft R	eport 04-Jun-18	22-Jun-18			=			
CDOT Review - Draft Fdn. Report CDOT Review / Acceptance	Wall Foundation Report Sequencing Page 1 of 2	Front R Mobility		+	Cent	ral 70		/	

Central 70 - Draft Baseline Schedule	C70 Foundation Reports(Walls) Sequencing	16:	ie					y-17 ()8:
tivity ID		Start	Finish	NDJ	FMA	2018 V J J	ASO	NDJ	20 F
Review Cycle 14		11-Jun-18	02-Jul-18		TITITITI	ЩЩЩЩ	IUUUUU	INTRULE	Щ
Geotechnical Product G1.27: Area 1, Walls W1.34,	V1.35, W1.36, Foundation Design Report, Draft Submittal	11-Jun-18	02-Jul-18	-					
Review Cycle 15		11-Jun-18	29-Jun-18						
Geotechnical Product G1.29: Area 1, Walls W1.41,	V1.42, W1.43, W1.44, W1.44A, W1.45, W1.45A, W1.46, W1.47, FDR, Dr	aft 11-Jun-18	29-Jun-18						
Review Cycle 16		25-Jul-18	07-Aug-18						
🧠 Geotech Prod G2.12: Area 2, Walls W2.09, W2.10, V	/2.11, W2.12, W2.13, W2.14, W2.15, W2.16, W2.17, W2.18, Draft Repor	25-Jul-18	07-Aug-18			ď	1		
Geotech Prod G2.12: Area 2, Walls W2.09, W2.10, V	/2.11, W2.12, W2.13, W2.14, W2.15, W2.16, W2.17, W2.18, Final Repor	25-Jul-18	07-Aug-18						
Review Cycle 17		26-Jul-18	14-Aug-18						-
Geotechnical Product G1.27: Area 1, Walls W1.34,	V1.35, W1.36, Foundation Design Report, Final Submittal	26-Jul-18	14-Aug-18			ı			
■ Geotechnical Product G1.29: Area 1, Walls W1.41, Value 1. **Text	V1.42, W1.43, W1.44, W1.44A, W1.45, W1.45A, W1.46, W1.47, FDR, Fir	01-Aug-18	14-Aug-18			1			
Review Cycle 18		07-Aug-18	27-Aug-18						
🤿 Geotechnical Product G1.21: Area 1, Wall 1.03, Fou	ndation Design Report, Draft Submittal	07-Aug-18	27-Aug-18						
Review Cycle 19		18-Sep-18	09-Oct-18						
Geo Product G1.30: Area 1, Walls W1.48, W1.49, W	1.50, W1.50A, W1.51, W1.51, W1.52A, W1.53, W1.54, W1.55, FDR DFT	19-Sep-18	09-Oct-18				•		
	Foundation Design Report, Draft Submittal	18-Sep-18	08-Oct-18				·		
Review Cycle 20		27-Sep-18	10-Oct-18						
Geotechnical Product G1.21: Area 1, Wall 1.03, Fou	ndation Design Report, Final Submittal	27-Sep-18	10-Oct-18				Þ		
Review Cycle 21		29-Oct-18	16-Nov-18						
Geotechnical Product G1.22: Area 1, Walls W1.06,	V1.07, W1.08, W1.09, W1.10, W1.12A, W1.12B, W1.13, FDR, Draft	29-Oct-18	16-Nov-18						
Geotechnical Product G1.28: Area 1, Walls W1.37,	V1.38, W1.39, W1.40, Foundation Design Report, Draft Submittal	29-Oct-18	16-Nov-18						
Review Cycle 22		08-Nov-18	21-Nov-18						
Geo Product G1.30: Area 1, Walls W1.48, W1.49, W	I.50, W1.50A, W1.51, W1.51, W1.52A, W1.53, W1.54, W1.55, FDR Finl	08-Nov-18	21-Nov-18						
Review Cycle 23		20-Dec-18	04-Jan-19						
Geotechnical Product G1.22: Area 1, Walls W1.06,	V1.07, W1.08, W1.09, W1.10, W1.12A, W1.12B, W1.13, FDR, Final	20-Dec-18	04-Jan-19					o i	
Geotechnical Product G1.28: Area 1, Walls W1.37,	V1.38, W1.39, W1.40, Foundation Design Report, Final Submittal	20-Dec-18	04-Jan-19	1:::					

Wall Foundation Report Sequencing

Page 2 of 2



Central 70 - Draft Baseline Schedule	C-70 Wall Specialty	Expert Sequencir	ng									26-Ma	,	09:00
activity ID Activity Name		Start Fir							2018 J July <i>A</i>) J		19 A M I	J Ju
Review Cycle 1		11-Dec-17 29		ЩП	ЩП	ЩЩ	ЩШ			ЩЩЩ	ЩЩ		ЩЩ	ЩШ
	Submittal	11-Dec-17 29												
Wall Product W1.04: Area 1, Walls W1.20, W1.21, W1.22, 30% Design S Wall Product W1.05: Area 1, Walls W1.25, W1.26, 30% Design Submitta		11-Dec-17 29		1 _										
Wall Product W1.00: Area 1, Walls W1.27, W1.27A, W1.28, W1.29, W1.3		11-Dec-17 29		- }										
	0, W1.31, W1.32, 30 /8 Design Submittal	15-Jan-18 02		- -	7									
Review Cycle 2 Wall Product W3.10: Area 345, Walls W3.01, W3.02, W3.03, W3.04, 30%	Docian Submittal	15-Jan-18 02				₫∤-				 				
v	s Design Submittal	29-Jan-18 16			- -									
Review Cycle 3	acion Cubmittal													
Wall Product W2.11: Area 2, Walls W2.05, W2.06, W2.07, W2.08, 30% D	esign Submittai	29-Jan-18 16				T								
Review Cycle 5		26-Feb-18 16				1 1	_							
Wall Product W1.03: Area 1, Walls W1.14, W1.16, W1.17, W1.19, 30% D	Jesign Submittal	26-Feb-18 16				. -	-			 				
Review Cycle 6		28-Feb-18 20					_ ;							
Wall Product W1.04: Area 1, Walls W1.20, W1.21, W1.22, 100% Design	Submittal	28-Feb-18 20					-							
Review Cycle 7		02-Mar-18 22												
Wall Product W1.05: Area 1, Walls W1.25, W1.26, 100% Design Submit		02-Mar-18 22	-Mar-18				-							
■ Wall Product W1.06: Area 1, Walls W1.27, W1.27A, W1.28, W1.29, W1.3	0, W1.31, W1.32, 100% Design Submittal	02-Mar-18 22	-Mar-18					1		 				
Review Cycle 8		12-Mar-18 30	-Mar-18											
Read 1, Wall Product W2.10 : Area 2, Walls W2.01, W2.02, W2.03, W2.04, 30% D	esign Submittal	12-Mar-18 30	-Mar-18											
Review Cycle 9		26-Mar-18 13	-Apr-18											
wall Product W3.10 : Area 345, Walls W3.01, W3.02, W3.03, W3.04, 100	% Design Submittal	26-Mar-18 13	-Apr-18				–							
🦐 Wa∥ Product W2.11: Area 345, Wall W5.01, 30% Design Submittal		26-Mar-18 13	-Apr-18		-		=							
🦐 Wa∥ Product W2.12 : Area 345, Wall W5.02, 30% Design Submittal		26-Mar-18 13	-Apr-18				<u> </u>							
Review Cycle 10		02-Apr-18 20	-Apr-18											
wall Product W2.11: Area 2, Walls W2.05, W2.06, W2.07, W2.08, 100% I	Design Submittal	02-Apr-18 20	-Apr-18				_							
Review Cycle 11		24-Apr-18 14	-May-18											
wall Product W1.04: Area 1, Walls W1.20, W1.21, W1.22, RFC Submitta	al	24-Apr-18 14	-May-18					—						
Review Cycle 12		26-Apr-18 16	-May-18				·	1 1		 	1			
Wall Product W1.05: Area 1, Walls W1.25, W1.26, RFC Submittal		26-Apr-18 16	-May-18					—						
Wall Product W1.06 : Area 1, Walls W1.27, W1.27 A, W1.28, W1.29, W1.3	0, W1.31, W1.32, RFC Submittal	26-Apr-18 16	-May-18					—						
Review Cycle 13		17-May-18 06	-Jun-18											
■ Wall Product W1.03: Area 1, Walls W1.14, W1.16, W1.17, W1.19, 100%	Design Submittal	17-May-18 06	-Jun-18											
Review Cycle 14		21-May-18 08	-Jun-18			11-		111		 	1			
Wall Product W3.10: Area 345, Walls W3.01, W3.02, W3.03, W3.04, RFC	Submittal	21-May-18 08	-Jun-18					<u></u>						
Review Cycle 15		29-May-18 15	-Jun-18											
Wall Product W2.11: Area 345, Wall W5.01, 100% Design Submittal		29-May-18 15	-Jun-18						1					
Wall Product W2.12: Area 345, Wall W5.02, 100% Design Submittal		29-May-18 15												
Review Cycle 16		11-Jun-18 29	-Jun-18			11-	· 	11		 				
Wall Product W1.07 : Area 1, Walls W1.34, W1.35, W1.36, 30% Design S	Submittal	11-Jun-18 29	-Jun-18					1	=					
Wall Product W1.09 : Area 1, Walls W1.41, W1.42, W1.43, W1.44, W1.44		sign : 11-Jun-18 29	-Jun-18					ı	=					
30% CDOT Review RFC CDOT Review [BNSF Review Wa	all Specialty Expe	rt - Sequend	cing				-	han	â''ê	Central 70)	/	
100% CDOT Review UPRR Review		Page 1 o	of 2				F	ront R	ange Group	1			7	

Central 70 - Draft Baseline Schedule	C-70 Wall	Specialty Expert Seque	encing										26-N	•	7 09:0
ctivity ID Activity Name		Start	Finish	N	D .	JF	M A	M	2018 J July <i>i</i>	A S	0 N	D J	FM	2019 A N	ı J J
- Paview Cycle 17		18- Jun-19	17-Jul-18		ЩШ	ЩЩ		ЩЩ	ЩЩШ	ЩЩ		ЩШ		ЩШ	ήЩ
Review Cycle 17	Docien Culturitte		06-Jul-18	-											
Wall Product W2.10: Area 2, Walls W2.01, W2.02, W2.03, W2.04, 100% Wall Product W2.11: Area 2, Walls W2.05, W2.06, W2.07, W2.08, RFC S			17-Jul-18				 								
	DUDITIILLAI	12-Jul-18													
Review Cycle 18	Culturitte														
Wall Product W1.03: Area 1, Walls W1.14, W1.16, W1.17, W1.19, RFC S	Submittai	12-Jul-18	-									- 1			
Review Cycle 19		23-Jul-18	10-Aug-18									į			
Wall Product W2.11: Area 345, Wall W5.01, RFC Submittal		23-Jul-18	-				 								
Wall Product W2.12: Area 345, Wall W5.02, RFC Submittal,		23-Jul-18	-						"						
Review Cycle 20			24-Aug-18							_					
Wall Product W2.12: Area 2, Walls W2.09, W2.10, W2.11, W2.12, W2.13	s, W2.16, W2.18, 100% Design S		24-Aug-18						•	-					
Review Cycle 21		07-Aug-18	27-Aug-18									į			
Wall Product W1.01 : Area 1 Wall 1.03, 30% Design Submittal		07-Aug-18	27-Aug-18	J				ļļ.						ļļ	
Review Cycle 22		13-Aug-18	31-Aug-18												
Wall Product W2.10 : Area 2, Walls W2.01, W2.02, W2.03, W2.04, RFC S	Submittal	13-Aug-18	31-Aug-18						1	=		-			
Review Cycle 23		29-Aug-18	19-Sep-18												
wall Product W1.07 : Area 1, Walls W1.34, W1.35, W1.36, 100% Design	Submittal	29-Aug-18	19-Sep-18							-		İ			
■ Wall Product W1.09: Area 1, Walls W1.41, W1.42, W1.43, W1.44, W1.44	IA, W1.45, W1.45A, W1.46, W1.4	7, 100% Desigr 29-Aug-18	19-Sep-18							-					
Review Cycle 24		17-Sep-18	03-Oct-18												
Wall Product W1.10: Area 1, Walls W1.48, W1.49, W1.50, W1.50A, W1.5	51, W1.51, W1.52A, W1.53, W1.5	4, W1.55, 30% [17-Sep-18	03-Oct-18							=					
Review Cycle 25		01-Oct-18	19-Oct-18												
Wall Product W2.12: Area 2, Walls W2.09, W2.10, W2.11, W2.12, W2.13	, W2.16, W2.18, RFC Submittal	01-Oct-18	19-Oct-18							1	-				
Review Cycle 26		24-Oct-18	13-Nov-18												
Wall Product W1.07: Area 1, Walls W1.34, W1.35, W1.36, RFC Submitta	al	24-Oct-18	13-Nov-18								–				
Wall Product W1.09: Area 1, Walls W1.41, W1.42, W1.43, W1.44, W1.44	IA, W1.45, W1.45A, W1.46, W1.4	7, RFC Submitt: 24-Oct-18	13-Nov-18												
Review Cycle 27		29-Oct-18	16-Nov-18												
Wall Product W1.02: Area 1, Walls W1.06, W1.07, W1.08, W1.09, W1.10), W1.12A, W1.12B, W1.13, 30%	Design Submitt 29-Oct-18	16-Nov-18									İ			
Wall Product W1.08 : Area 1, Walls W1.37, W1.38, W1.39, W1.40, 30% E	Design Submittal	29-Oct-18	16-Nov-18								—				
Review Cycle 28		21-Nov-1	14-Dec-18					T							TT
🦐 Wall Product W1.01 : Area 1, Wall 1.03, 100% Design Submittal		21-Nov-1	3 13-Dec-18									•			
Wall Product W1.10 : Area 1, Walls W1.48, W1.49, W1.50, W1.50A, W1.5	51, W1.51, W1.52A, W1.53, W1.5	4, W1.55, 100% 26-Nov-1	14-Dec-18								<u> </u>	•			
Review Cycle 29		22-Jan-19	07-Feb-19												
Wall Product W1.01 : Area 1, Wall 1.03, RFC Submittal		22-Jan-19	07-Feb-19									•	•		
Review Cycle 30		21-Jan-19	11-Feb-19	1				11-							1111
Wall Product W1.02 : Area 1, Walls W1.06, W1.07, W1.08, W1.09, W1.10), W1.12A, W1.12B, W1.13, 100%	6 Design Submi 21-Jan-19	08-Feb-19										-		
Wall Product W1.08: Area 1, Walls W1.37, W1.38, W1.39, W1.40, 100%	Design Submittal	21-Jan-19	08-Feb-19									•	•		
Wall Product W1.10: Area 1, Walls W1.48, W1.49, W1.50, W1.50A, W1.5	51, W1.51, W1.52A, W1.53, W1.5	4, W1.55, RFC \$ 22-Jan-19	11-Feb-19										-		
Review Cycle 31			04-Apr-19												
Wall Product W1.02: Area 1, Walls W1.06, W1.07, W1.08, W1.09, W1.10), W1.12A, W1.12B, W1.13, RFC	Submittal 15-Mar-19	04-Apr-19)	
Wall Product W1.08: Area 1, Walls W1.37, W1.38, W1.39, W1.40, RFC S			04-Apr-19												
30% CDOT Review RFC CDOT Review 100% CDOT Review UPRR Review	BNSF Review	Wall Specialty I Pag	Expert - Seque	encin	g		F	ront R lobility	ange / Group		-	িই Centra	ıl 70		<u> </u>

Central 70 - Drait E		TS Specialty	Expert Seque	ncing																	May-1	17 1	0:1
tivity ID	Activity Name	Start	Finish	N	D	J	F	М	Α	Мау	J	July	A] S	0	N	D	J	F	M .	19 A Ma	ıy J	JJ
Review Cycl	e 1	27-Mar-18	16-Apr-18		Щ	Ш	Ш	ШЩ	Щ	Щ	Ш	Ш	Ш	шш	ЩШ	ш	ΗЩ	ļШ		щ	ЩШ	ΉП	Щ
IC.20.10.1160	Corridor Wide ITS / ETC - CDOT Review - 30%	27-Mar-18	16-Apr-18					ė	-														
Review Cycl		11-Jun-18	29-Jun-18																				
IC.03.20.1090	Draft Corridor Wide ITS and ETC Device and Material Spec Sheets - CDOT Review	11-Jun-18	29-Jun-18	-																			
Review Cycl		20-Jun-18	11-Jul-18										-			-							- 1
i3.20.20.1110	ITS and ETC, Civil Design Plans and Details - CDOT Review - 100%	20-Jun-18	11-Jul-18										÷			· 	·	 !					
i3.20.20.1210	ITS and ETC, Civil Design Plans and Details - CDOT Review - 100%	20-Jun-18	11-Jul-18	\dashv																			
Review Cycl	-	27-Jun-18	18-Jul-18																				i
	ITS and ETC, Civil Design Plans and Details - CDOT Review - 100%	27-Jun-18	18-Jul-18																				
Review Cycl	<u> </u>	03-Jul-18	24-Jul-18								-												
11.20.20.1110	A1 ITS and ETC, Civil Design Plans and Details - CDOT Review - 100%	03-Jul-18	24-Jul-18														. 	<u> </u>					
	-	27-Jul-18	16-Aug-18																				
Review Cycl IC.03.20.1190			16-Aug-18										_		}	-	-						- 1
	Draft Final Corridor Wide ITS and ETC Device and Material Spec Sheets - CDOT F		10-Sep-18									'	_										
Review Cycl		20-Aug-18											_			Ì							
i3.20.30.1110	ITS and ETC, Civil Design Plans and Details - CDOT Review - RFC	20-Aug-18	10-Sep-18										<u>-</u>			-		<u> </u>					
■ I3.20.30.1240	ITS and ETC, Civil Design Plans and Details - CDOT Review - RFC	20-Aug-18	10-Sep-18										-	-									
Review Cycl		06-Sep-18	28-Sep-18																				
■ I2.20.30.1110	ITS and ETC, Civil Design Plans and Details - CDOT Review - RFC	06-Sep-18	26-Sep-18											_]								
I1.20.30.1110	A1 ITS and ETC, Civil Design Plans and Details - CDOT Review - RFC	10-Sep-18	28-Sep-18											-	3								
Review Cycl	e 10	28-Sep-18	18-Oct-18																				
I1.21.20.1190	CDOT Review - 100% A1 ITS System Design Plans / Details	28-Sep-18	18-Oct-18												—								
I2.21.20.1190	CDOT Review - 100% ITS System Design Plans / Details	28-Sep-18	18-Oct-18												<u>-</u>								
I3.21.92.1190	CDOT Review - 100% ITS System Design Plans / Details	28-Sep-18	18-Oct-18													-				-			
I3.21.92.1290	CDOT Review - 100% ITS System Design Plans / Details	28-Sep-18	18-Oct-18												<u></u>								
Review Cycl	e 11	29-Nov-18	19-Dec-18																				
I1.21.30.1190	A1 ITS System Design Plans / Details - CDOT Review - RFC	29-Nov-18	19-Dec-18										T			I]					T
I2.21.30.1190	ITS System Design Plans / Details - CDOT Review - RFC	29-Nov-18	19-Dec-18																				
I3.21.93.1190	ITS System Design Plans / Details - CDOT Review - RFC	29-Nov-18	19-Dec-18													-							
I3.21.93.1320	ITS System Design Plans / Details - CDOT Review - RFC	29-Nov-18	19-Dec-18		- 1				- 1				1	1		1				- 1	- 1		- 1

Central 70 - Draft Ba	aseline Schedule	C70 Pavement Specialt	y Expert Sequ	encing			26-May-	-17 09:3
ctivity ID	Activity Name	Start	Finish	SOND	J F M A	2018 M J July A S	2019 J F M A	M J ,
Review Cycle	1	16-Mar-18	05-Apr-18					
P1.22.30-1120	A1 Swansea School Pavement - CDOT Review - RFC	16-Mar-18	05-Apr-18					
Review Cycle	2	30-Mar-18	19-Apr-18					
P2.20.30-1120	A2 I70 and CDOT Pavement - CDOT Review - RFC	30-Mar-18	19-Apr-18					
P2.21.30-1120	A2 Local Agency Roadways Pavement - CDOT Review	- RFC 30-Mar-18	19-Apr-18					
P3.20.30-1120	A345 I70 and CDOT Pavement - CDOT Review - RFC	30-Mar-18	19-Apr-18					
P3.21.30-1120	A345 Local Agency Roadways Pavement - CDOT Review	ew - RFC 30-Mar-18	19-Apr-18					
Review Cycle	• 3	22-Jun-18	13-Jul-18					
P1.20.30-1120	A1 I70 and CDOT Pavement - CDOT Review - RFC	22-Jun-18	13-Jul-18			—		
P1.21.30-1120	A1 Local Agency Roadways Pavement - CDOT Review	- RFC 22-Jun-18	13-Jul-18	1		—		

30% Drainage
100% Drainage

RFC Drainage

Roadway Pavement Specialty Expert - Sequencing Page 1 of 1





Central 70 - Draft B			O70 WILI	Specialty Expert Se	: •				AA2 A				26-May-	17 10
tivity ID	C70 Hopper Cycle	Activity Name		Start	Finish	N D	J F M	A M	2018 J July	/ A S	O N	D J F	2019 M A	M J
Review Cycle	1			12-Oct-18	06-Nov-18									
P3.21.30-1620	01	MEP Functional Design Specification - CDC	OT Review - RFC	12-Oct-18	01-Nov-18									
FT.21.10.1100	01	Tunnel Cover MEP - CDOT Review - 30%		17-Oct-18	06-Nov-18									
Review Cycle	2			31-Dec-18	21-Jan-19									
FT.21.20.1140	02	Tunnel Cover MEP - CDOT Review - 100%)	31-Dec-18	21-Jan-19									
Review Cycle	3			22-Jan-19	11-Feb-19									
P3.21.30-1190	03	Cover Design Baseline Report - CDOT Rev	view - RFC	22-Jan-19	11-Feb-19							i i		
Review Cycle	4			15-Feb-19	07-Mar-19									
P3.21.30-1800	04	Requirements Traceability Matrix (RTM) - C	DOT Review - RFC	15-Feb-19	07-Mar-19								.	
Review Cycle	5			19-Feb-19	11-Mar-19									
P3.21.30-1420	05	MEP Commissioning Test Plan - CDOT Rev	view - RFC	19-Feb-19	11-Mar-19				ii	÷	;;; 		-	
Review Cycle	6			29-Mar-19	18-Apr-19									
FT.21.30.1120	06	Tunnel Cover MEP - CDOT Review - RFC		29-Mar-19	18-Apr-19									

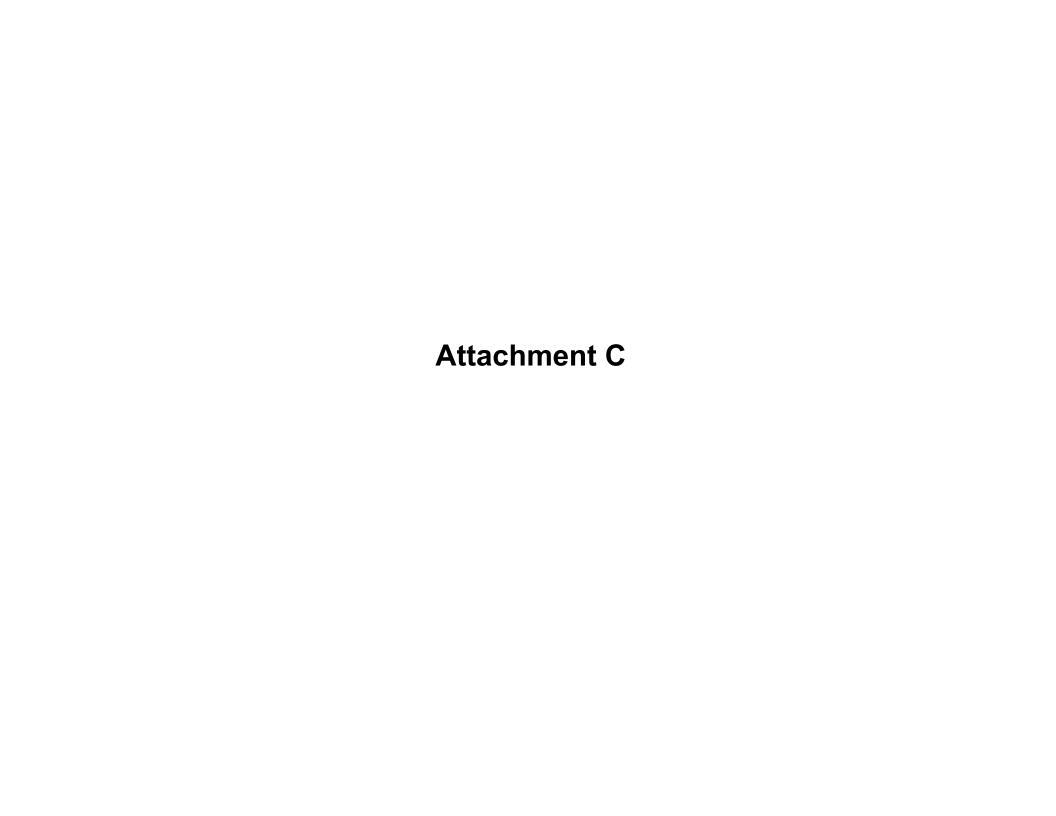
30% Drainage RFC Drainage

MEP Specialty Expert - Sequencing Page 1 of 1





	Baseline Schedule	C70 MOT Specialty		encing	1												26-Ma	-	10:2
ctivity ID	Activity Name	Start	Finish	N	D .	J F	М	AM	May J	2018 July	A 3	S O	N	D	J	FIN	2019 I A	May	JJ
Review Cycl	ele 1	08-Nov-17	30-Nov-17			шш	шш								шш	щи			шш
MOTA1-01-3560		08-Nov-17	30-Nov-17																
Review Cycl	ele 2	22-Dec-17	17-Jan-18																
M1.11.20-1120		22-Dec-17	15-Jan-18		ė														
M2.11.20.1100	A2 Phase 1 MOT 100% - CDOT Review	22-Dec-17	15-Jan-18		÷														
MOTA1-01-3660	A3 Phase 1 MOT RFC - CDOT Review	27-Dec-17	17-Jan-18		·	1		11						!!					
Review Cycl	ele 3	09-Feb-18	01-Mar-18																į
M1.11.30-1090		09-Feb-18	01-Mar-18				ij												
M2.11.30.1090	A2 Phase 1 MOT RFC - CDOT Review	09-Feb-18	01-Mar-18			_	j											i	į
Review Cycl	ele 4	12-Mar-18	30-Mar-18																
MOTA1-01-3840		12-Mar-18	30-Mar-18				-	į į			 								
Review Cycl	ele 5	25-Apr-18	15-May-18																
M2.12.20.1100		25-Apr-18	15-May-18															į	į
■ MOTA1-01-3940	A3 Phase 2 MOT RFC - CDOT Review	25-Apr-18	15-May-18					Ė	•										
Review Cycl	ele 6	12-Jun-18	02-Jul-18																
M2.12.30.1090		12-Jun-18	02-Jul-18							-									
Review Cycl		27-Aug-18	17-Sep-18													į		i	
M2.13.20.1110	A2 Phase 3 MOT 100% - CDOT Review	27-Aug-18	17-Sep-18									1							
Review Cycl	ele 8	12-Oct-18	01-Nov-18							-									
M2.13.30.1090		12-Oct-18	01-Nov-18									_	j						
Review Cycl		08-Nov-18	30-Nov-18										 					+	
M1.12.20.1110		08-Nov-18	30-Nov-18											i					
Review Cycl		28-Dec-18	18-Jan-19																
M1.12.30.1090		28-Dec-18	18-Jan-19												_				
30% Dra		MOT Specialty Ex		cing						Front Mobil	Range ity Gro	up		_ -	&₹ Ce	entral 70			



SECANT

Secant/Tangent - Crew

C70 Resource Crew Report

Resource ID Name Resource ID	Resource Name	Budgeted
		Units
Central 70 Central 70		
LABOR CREWS Labo	or Resources Crews	
SECANT Secant/1	Tangent - Crew	
SECANT	Secant/Tangent - Crew	136
SECANT	Secant/Tangent - Crew	64
SECANT	Secant/Tangent - Crew	144
SECANT	Secant/Tangent - Crew	16
SECANT	Secant/Tangent - Crew	48
SECANT	Secant/Tangent - Crew	16
SECANT	Secant/Tangent - Crew	32
SECANT	Secant/Tangent - Crew	440
SECANT	Secant/Tangent - Crew	40
SECANT	Secant/Tangent - Crew	304
SECANT	Secant/Tangent - Crew	336
SECANT	Secant/Tangent - Crew	304
SECANT	Secant/Tangent - Crew	136
SECANT	Secant/Tangent - Crew	136
SECANT	Secant/Tangent - Crew	40
SECANT	Secant/Tangent - Crew	288
SECANT	Secant/Tangent - Crew	120
SECANT	Secant/Tangent - Crew	288
SECANT	Secant/Tangent - Crew	240
SECANT	Secant/Tangent - Crew	240
SECANT	Secant/Tangent - Crew	672
SECANT	Secant/Tangent - Crew	136
SECANT	Secant/Tangent - Crew	208
SECANT	Secant/Tangent - Crew	240
SECANT	Secant/Tangent - Crew	136
SECANT	Secant/Tangent - Crew	208
SECANT	Secant/Tangent - Crew	168
SECANT	Secant/Tangent - Crew	136
SECANT	Secant/Tangent - Crew	136
SECANT	Secant/Tangent - Crew	240
SECANT	Secant/Tangent - Crew	72
SECANT	Secant/Tangent - Crew	40
SECANT	Secant/Tangent - Crew	40
	=	

136

Resource ID	Resource Name	Budgeted Units	
SECANT	Secant/Tangent - Crew	64	
SECANT	Secant/Tangent - Crew	168	
SECANT	Secant/Tangent - Crew	136	
Subtotal		6304	
EARTH Excavation	on/Emankment Crew		
EARTH	Excavation/Emankment Crew	320	
EARTH	Excavation/Emankment Crew	160	
EARTH	Excavation/Emankment Crew	120	
EARTH	Excavation/Emankment Crew	80	
EARTH	Excavation/Emankment Crew	248	
EARTH	Excavation/Emankment Crew	24	
EARTH	Excavation/Emankment Crew	168	
EARTH	Excavation/Emankment Crew	40	
EARTH	Excavation/Emankment Crew	168	
EARTH	Excavation/Emankment Crew	80	
EARTH	Excavation/Emankment Crew	80	
EARTH	Excavation/Emankment Crew	16	
EARTH	Excavation/Emankment Crew	16	
EARTH	Excavation/Emankment Crew	24	
EARTH	Excavation/Emankment Crew	24	
EARTH	Excavation/Emankment Crew	24	
EARTH	Excavation/Emankment Crew	24	
EARTH	Excavation/Emankment Crew	24	
EARTH	Excavation/Emankment Crew	24	
EARTH	Excavation/Emankment Crew	24	
EARTH	Excavation/Emankment Crew	24	
EARTH	Excavation/Emankment Crew	24	
EARTH	Excavation/Emankment Crew	24	
EARTH	Excavation/Emankment Crew	24	
EARTH	Excavation/Emankment Crew	24	
EARTH	Excavation/Emankment Crew	16	
EARTH	Excavation/Emankment Crew	24	
EARTH	Excavation/Emankment Crew	24	
EARTH	Excavation/Emankment Crew	24	
EARTH	Excavation/Emankment Crew	24	
EARTH	Excavation/Emankment Crew	24	
₩ XIII	EXOCATOR FUNDAMENTAL OF CA	27	

Resource	ID I	Name
----------	------	------

esource ID	Resource Name	Budgeted Units
EARTH	Excavation/Emankment Crew	56
EARTH	Excavation/Emankment Crew	24
EARTH	Excavation/Emankment Crew	24
EARTH	Excavation/Emankment Crew	160
EARTH	Excavation/Emankment Crew	160
EARTH	Excavation/Emankment Crew	120
EARTH	Excavation/Emankment Crew	120
EARTH	Excavation/Emankment Crew	376
EARTH	Excavation/Emankment Crew	40
EARTH	Excavation/Emankment Crew	
		80
EARTH	Excavation/Emankment Crew	112
EARTH	Excavation/Emankment Crew	80
EARTH	Excavation/Emankment Crew	112
EARTH	Excavation/Emankment Crew	96
EARTH	Excavation/Emankment Crew	80
EARTH	Excavation/Emankment Crew	80
EARTH	Excavation/Emankment Crew	40
EARTH	Excavation/Emankment Crew	24
EARTH	Excavation/Emankment Crew	24
EARTH	Excavation/Emankment Crew	80
Subtotal		3832
LAND Landscap	oina Crew/Sub	
LAND	Landscaping Crew/Sub	40
LAND	Landscaping Crew/Sub	40
LAND	Landscaping Crew/Sub	160
	3	
LAND	Landscaping Crew/Sub	160
LAND	Landscaping Crew/Sub	160 80
LAND	Landscaping Crew/Sub	80
LAND LAND	Landscaping Crew/Sub Landscaping Crew/Sub	80 80
LAND LAND LAND	Landscaping Crew/Sub Landscaping Crew/Sub Landscaping Crew/Sub	80 80 40
LAND LAND LAND LAND	Landscaping Crew/Sub Landscaping Crew/Sub Landscaping Crew/Sub Landscaping Crew/Sub	80 80 40 40
LAND LAND LAND LAND LAND	Landscaping Crew/Sub Landscaping Crew/Sub Landscaping Crew/Sub Landscaping Crew/Sub Landscaping Crew/Sub	80 80 40 40 40
LAND LAND LAND LAND LAND LAND	Landscaping Crew/Sub Landscaping Crew/Sub Landscaping Crew/Sub Landscaping Crew/Sub Landscaping Crew/Sub Landscaping Crew/Sub	80 80 40 40 40
LAND LAND LAND LAND LAND LAND LAND	Landscaping Crew/Sub Landscaping Crew/Sub Landscaping Crew/Sub Landscaping Crew/Sub Landscaping Crew/Sub Landscaping Crew/Sub Landscaping Crew/Sub	80 80 40 40 40 40
LAND LAND LAND LAND LAND LAND LAND LAND	Landscaping Crew/Sub Landscaping Crew/Sub Landscaping Crew/Sub Landscaping Crew/Sub Landscaping Crew/Sub Landscaping Crew/Sub Landscaping Crew/Sub Landscaping Crew/Sub	80 80 40 40 40 40 80
LAND LAND LAND LAND LAND LAND LAND	Landscaping Crew/Sub Landscaping Crew/Sub Landscaping Crew/Sub Landscaping Crew/Sub Landscaping Crew/Sub Landscaping Crew/Sub Landscaping Crew/Sub	80 80 40 40 40 40 80

Resource	ID I	Name
----------	------	------

esource ID	Resource Name	Budgeted Units	
LAND	Landscaping Crew/Sub	40	
LAND	Landscaping Crew/Sub	80	
LAND	Landscaping Crew/Sub	80	
LAND	Landscaping Crew/Sub	80	
LAND	Landscaping Crew/Sub	120	
LAND	Landscaping Crew/Sub	120	
LAND	Landscaping Crew/Sub	160	
LAND	Landscaping Crew/Sub	160	
LAND	Landscaping Crew/Sub	160	
LAND	Landscaping Crew/Sub	160	
LAND	Landscaping Crew/Sub	32	
LAND	Landscaping Crew/Sub	40	
LAND	Landscaping Crew/Sub	8	
LAND	Landscaping Crew/Sub	160	
LAND	Landscaping Crew/Sub	160	
LAND	Landscaping Crew/Sub	40	
LAND	Landscaping Crew/Sub	40	
LAND	Landscaping Crew/Sub	40	
LAND	Landscaping Crew/Sub	40	
LAND	Landscaping Crew/Sub	40	
LAND	Landscaping Crew/Sub	40	
Subtotal		2720	
STRP Signing &	Striping Sub		
STRP	Signing & Striping Sub	160	
STRP	Signing & Striping Sub	160	
STRP	Signing & Striping Sub	8	
STRP	Signing & Striping Sub	8	
STRP	Signing & Striping Sub	24	
STRP	Signing & Striping Sub	24	
STRP	Signing & Striping Sub	160	
STRP	Signing & Striping Sub	160	
STRP	Signing & Striping Sub	16	
STRP	Signing & Striping Sub	16	
STRP	Signing & Striping Sub	16	
STRP	Signing & Striping Sub	16	
STRP	Signing & Striping Sub	40	

Resource ID Name		
Resource ID	Resource Name	Budgeted Units
STRP	Signing & Striping Sub	40
STRP	Signing & Striping Sub	16
STRP	Signing & Striping Sub	16
STRP	Signing & Striping Sub	16
STRP	Signing & Striping Sub	16
STRP	Signing & Striping Sub	24
STRP	Signing & Striping Sub	24
STRP	Signing & Striping Sub	24
STRP	Signing & Striping Sub	24
STRP	Signing & Striping Sub	24
STRP	Signing & Striping Sub	80
STRP	Signing & Striping Sub	24
STRP	Signing & Striping Sub	24
STRP	Signing & Striping Sub	24
STRP	Signing & Striping Sub	24
STRP	Signing & Striping Sub	80
STRP	Signing & Striping Sub	80
STRP	Signing & Striping Sub	80
STRP		16
STRP	Signing & Striping Sub	
	Signing & Striping Sub	80
STRP	Signing & Striping Sub	80
STRP	Signing & Striping Sub	16
STRP	Signing & Striping Sub	16
STRP	Signing & Striping Sub	16
STRP	Signing & Striping Sub	32
STRP	Signing & Striping Sub	32
STRP	Signing & Striping Sub	160
STRP	Signing & Striping Sub	160
STRP	Signing & Striping Sub	16
STRP	Signing & Striping Sub	16
STRP	Signing & Striping Sub	16
STRP	Signing & Striping Sub	160
STRP	Signing & Striping Sub	16
STRP	Signing & Striping Sub	160
STRP	Signing & Striping Sub	24
STRP	Signing & Striping Sub	24
STRP	Signing & Striping Sub	24

Resource ID	Resource Name	Budgeted Units
STRP	Signing & Striping Sub	24
STRP	Signing & Striping Sub	32
STRP	Signing & Striping Sub	24
STRP	Signing & Striping Sub	24
STRP	Signing & Striping Sub	24
STRP	Signing & Striping Sub	56
STRP	Signing & Striping Sub	24
STRP	Signing & Striping Sub	16
STRP	Signing & Striping Sub	24
STRP	Signing & Striping Sub	24
STRP	Signing & Striping Sub	32
STRP	Signing & Striping Sub	24
STRP	Signing & Striping Sub	8
STRP	Signing & Striping Sub	16
STRP	Signing & Striping Sub	8
STRP	Signing & Striping Sub	24
STRP	Signing & Striping Sub	40
STRP	Signing & Striping Sub	56
STRP	Signing & Striping Sub	32
STRP	Signing & Striping Sub	24
STRP	Signing & Striping Sub	48
STRP	Signing & Striping Sub	56
STRP	Signing & Striping Sub	48
STRP	Signing & Striping Sub	24
STRP	Signing & Striping Sub	24
STRP	Signing & Striping Sub	24
STRP	Signing & Striping Sub	48
STRP	Signing & Striping Sub	48
STRP	Signing & Striping Sub	32
STRP	Signing & Striping Sub	40
STRP	Signing & Striping Sub	32
STRP	Signing & Striping Sub	24
STRP	Signing & Striping Sub	32
STRP	Signing & Striping Sub	32
STRP	Signing & Striping Sub	32
STRP	Signing & Striping Sub	48
STRP	Signing & Striping Sub	56
JINF	Signing & Surping Sub	50

Resource ID Name

esource in Name			
Resource ID	Resource Name	Budgeted Units	
STRP	Signing & Striping Sub	48	
STRP	Signing & Striping Sub	56	
STRP	Signing & Striping Sub	56	
STRP	Signing & Striping Sub	24	
STRP	Signing & Striping Sub	24	
STRP	Signing & Striping Sub	24	
STRP	Signing & Striping Sub	24	
STRP	Signing & Striping Sub	24	
STRP	Signing & Striping Sub	24	
STRP	Signing & Striping Sub	24	
STRP	Signing & Striping Sub	24	
STRP	Signing & Striping Sub	24	
STRP	Signing & Striping Sub	24	
STRP	Signing & Striping Sub	24	
STRP	Signing & Striping Sub	24	
STRP	Signing & Striping Sub	24	
STRP	Signing & Striping Sub	24	
STRP	Signing & Striping Sub	24	
STRP	Signing & Striping Sub	16	
STRP	Signing & Striping Sub	160	
STRP	Signing & Striping Sub	160	
STRP	Signing & Striping Sub	24	
STRP	Signing & Striping Sub	24	
STRP	Signing & Striping Sub	8	
STRP	Signing & Striping Sub	8	
STRP	Signing & Striping Sub	16	
STRP	Signing & Striping Sub	160	
STRP	Signing & Striping Sub	160	
STRP	Signing & Striping Sub	8	
STRP	Signing & Striping Sub	8	
STRP	Signing & Striping Sub	24	
STRP	Signing & Striping Sub	24	
STRP	Signing & Striping Sub	80	
STRP	Signing & Striping Sub	80	
STRP	Signing & Striping Sub	80	
STRP	Signing & Striping Sub	80	

Subtotal 5336

Resource	ID	Name
----------	----	------

esource ID	Resource Name	Budgeted Units	
SEED Seeding/Mu	Iching Crew/Sub		
SEED	Seeding/Mulching Crew/Sub	16	
SEED	Seeding/Mulching Crew/Sub	16	
SEED	Seeding/Mulching Crew/Sub	16	
SEED	Seeding/Mulching Crew/Sub	24	
SEED	Seeding/Mulching Crew/Sub	16	
SEED	Seeding/Mulching Crew/Sub	24	
SEED	Seeding/Mulching Crew/Sub	24	
SEED	Seeding/Mulching Crew/Sub	16	
SEED	Seeding/Mulching Crew/Sub	16	
SEED	Seeding/Mulching Crew/Sub	16	
SEED	Seeding/Mulching Crew/Sub	24	
SEED	Seeding/Mulching Crew/Sub	24	
SEED	Seeding/Mulching Crew/Sub	16	
SEED	Seeding/Mulching Crew/Sub	16	
SEED	Seeding/Mulching Crew/Sub	24	
SEED	Seeding/Mulching Crew/Sub	24	
SEED	Seeding/Mulching Crew/Sub	16	
SEED	Seeding/Mulching Crew/Sub	24	
SEED	Seeding/Mulching Crew/Sub	16	
SEED	Seeding/Mulching Crew/Sub	16	
SEED	Seeding/Mulching Crew/Sub	24	
SEED	Seeding/Mulching Crew/Sub	32	
SEED	Seeding/Mulching Crew/Sub	32	
SEED	Seeding/Mulching Crew/Sub	16	
Subtotal		488	
COPE Precast Wal	l Coping Crew		
COPE	Precast Wall Coping Crew	88	
COPE	Precast Wall Coping Crew	88	
COPE	Precast Wall Coping Crew	280	
COPE	Precast Wall Coping Crew	280	
COPE	Precast Wall Coping Crew	216	
COPE	Precast Wall Coping Crew	216	
COPE	Precast Wall Coping Crew	280	
COPE	Precast Wall Coping Crew	24	

Resource	ID	Name
----------	----	------

source ID	Resource Name	Budgeted Units	
COPE	Precast Wall Coping Crew	192	
COPE	Precast Wall Coping Crew	216	
COPE	Precast Wall Coping Crew	16	
COPE	Precast Wall Coping Crew	192	
COPE	Precast Wall Coping Crew	88	
COPE	Precast Wall Coping Crew	88	
COPE	Precast Wall Coping Crew	24	
COPE	Precast Wall Coping Crew	184	
COPE	Precast Wall Coping Crew	184	
COPE	Precast Wall Coping Crew	136	
COPE	Precast Wall Coping Crew	136	
COPE	Precast Wall Coping Crew	432	
COPE	Precast Wall Coping Crew	112	
COPE	Precast Wall Coping Crew	88	
COPE	Precast Wall Coping Crew	128	
COPE	Precast Wall Coping Crew	88	
COPE	Precast Wall Coping Crew	88	
COPE	Precast Wall Coping Crew	128	
COPE	Precast Wall Coping Crew	112	
COPE	Precast Wall Coping Crew	88	
COPE	Precast Wall Coping Crew	88	
COPE	Precast Wall Coping Crew	192	
COPE	Precast Wall Coping Crew	216	
COPE	Precast Wall Coping Crew	192	
COPE	Precast Wall Coping Crew	16	
COPE	Precast Wall Coping Crew	24	
COPE	Precast Wall Coping Crew	24	
COPE	Precast Wall Coping Crew	88	
COPE	Precast Wall Coping Crew	40	
COPE	Precast Wall Coping Crew	160	
Subtotal		5232	
CIP Cast-n-Place	Concrete Sub/Crew		
CIP	Cast-n-Place Concrete Sub/Crew	40	
CIP	Cast-n-Place Concrete Sub/Crew	40	
CIP	Cast-n-Place Concrete Sub/Crew	32	

Resource ID	Resource Name	Budgeted Units	
CIP	Cast-n-Place Concrete Sub/Crew	48	
CIP	Cast-n-Place Concrete Sub/Crew	32	
CIP	Cast-n-Place Concrete Sub/Crew	48	
CIP	Cast-n-Place Concrete Sub/Crew	32	
CIP	Cast-n-Place Concrete Sub/Crew	48	
CIP	Cast-n-Place Concrete Sub/Crew	32	
CIP	Cast-n-Place Concrete Sub/Crew	48	
CIP	Cast-n-Place Concrete Sub/Crew	32	
CIP	Cast-n-Place Concrete Sub/Crew	48	
CIP	Cast-n-Place Concrete Sub/Crew	32	
CIP	Cast-n-Place Concrete Sub/Crew	48	
CIP	Cast-n-Place Concrete Sub/Crew	48	
CIP	Cast-n-Place Concrete Sub/Crew	80	
CIP	Cast-n-Place Concrete Sub/Crew	48	
CIP	Cast-n-Place Concrete Sub/Crew	80	
CIP	Cast-n-Place Concrete Sub/Crew	32	
CIP	Cast-n-Place Concrete Sub/Crew	48	
CIP	Cast-n-Place Concrete Sub/Crew	32	
CIP	Cast-n-Place Concrete Sub/Crew	48	
CIP	Cast-n-Place Concrete Sub/Crew	64	
CIP	Cast-n-Place Concrete Sub/Crew	48	
CIP	Cast-n-Place Concrete Sub/Crew	48	
CIP	Cast-n-Place Concrete Sub/Crew	64	
CIP	Cast-n-Place Concrete Sub/Crew	48	
CIP	Cast-n-Place Concrete Sub/Crew	64	
CIP	Cast-n-Place Concrete Sub/Crew	48	

Resource ID	Resource Name	Budgeted Units	
CIP	Cast-n-Place Concrete Sub/Crew	64	
CIP	Cast-n-Place Concrete Sub/Crew	48	
CIP	Cast-n-Place Concrete Sub/Crew	48	
CIP	Cast-n-Place Concrete Sub/Crew	32	
CIP	Cast-n-Place Concrete Sub/Crew	48	
CIP	Cast-n-Place Concrete Sub/Crew	32	
CIP	Cast-n-Place Concrete Sub/Crew	48	
CIP	Cast-n-Place Concrete Sub/Crew	32	
CIP	Cast-n-Place Concrete Sub/Crew	48	
CIP	Cast-n-Place Concrete Sub/Crew	32	
CIP	Cast-n-Place Concrete Sub/Crew	48	
CIP	Cast-n-Place Concrete Sub/Crew	32	
CIP	Cast-n-Place Concrete Sub/Crew	48	
CIP	Cast-n-Place Concrete Sub/Crew	32	
CIP	Cast-n-Place Concrete Sub/Crew	80	
CIP	Cast-n-Place Concrete Sub/Crew	32	
CIP	Cast-n-Place Concrete Sub/Crew	80	
CIP	Cast-n-Place Concrete Sub/Crew	32	
CIP	Cast-n-Place Concrete Sub/Crew	48	
CIP	Cast-n-Place Concrete Sub/Crew	32	
CIP	Cast-n-Place Concrete Sub/Crew	48	
CIP	Cast-n-Place Concrete Sub/Crew	48	
CIP	Cast-n-Place Concrete Sub/Crew	64	
CIP	Cast-n-Place Concrete Sub/Crew	48	
CIP	Cast-n-Place Concrete Sub/Crew	64	
CIP	Cast-n-Place Concrete Sub/Crew	48	

Resource ID	Resource Name	Budgeted Units	
CIP	Cast-n-Place Concrete Sub/Crew	64	
CIP	Cast-n-Place Concrete Sub/Crew	64	
CIP	Cast-n-Place Concrete Sub/Crew	48	
CIP	Cast-n-Place Concrete Sub/Crew	32	
CIP	Cast-n-Place Concrete Sub/Crew	32	
CIP	Cast-n-Place Concrete Sub/Crew	104	
CIP	Cast-n-Place Concrete Sub/Crew	104	
CIP	Cast-n-Place Concrete Sub/Crew	80	
CIP	Cast-n-Place Concrete Sub/Crew	80	
CIP	Cast-n-Place Concrete Sub/Crew	104	
CIP	Cast-n-Place Concrete Sub/Crew	24	
CIP	Cast-n-Place Concrete Sub/Crew	72	
CIP	Cast-n-Place Concrete Sub/Crew	80	
CIP	Cast-n-Place Concrete Sub/Crew	16	
CIP	Cast-n-Place Concrete Sub/Crew	72	
CIP	Cast-n-Place Concrete Sub/Crew	32	
CIP	Cast-n-Place Concrete Sub/Crew	32	
CIP	Cast-n-Place Concrete Sub/Crew	40	
CIP	Cast-n-Place Concrete Sub/Crew	32	
CIP	Cast-n-Place Concrete Sub/Crew	40	
CIP	Cast-n-Place Concrete Sub/Crew	32	
CIP	Cast-n-Place Concrete Sub/Crew	48	
CIP	Cast-n-Place Concrete Sub/Crew	64	
CIP	Cast-n-Place Concrete Sub/Crew	32	
CIP	Cast-n-Place Concrete Sub/Crew	48	
CIP	Cast-n-Place Concrete Sub/Crew	64	

Resource ID	Resource Name	Budgeted Units	
CIP	Cast-n-Place Concrete Sub/Crew	32	
CIP	Cast-n-Place Concrete Sub/Crew	48	
CIP	Cast-n-Place Concrete Sub/Crew	64	
CIP	Cast-n-Place Concrete Sub/Crew	32	
CIP	Cast-n-Place Concrete Sub/Crew	48	
CIP	Cast-n-Place Concrete Sub/Crew	64	
CIP	Cast-n-Place Concrete Sub/Crew	32	
CIP	Cast-n-Place Concrete Sub/Crew	48	
CIP	Cast-n-Place Concrete Sub/Crew	64	
CIP	Cast-n-Place Concrete Sub/Crew	32	
CIP	Cast-n-Place Concrete Sub/Crew	48	
CIP	Cast-n-Place Concrete Sub/Crew	64	
CIP	Cast-n-Place Concrete Sub/Crew	32	
CIP	Cast-n-Place Concrete Sub/Crew	32	
CIP	Cast-n-Place Concrete Sub/Crew	64	
CIP	Cast-n-Place Concrete Sub/Crew	32	
CIP	Cast-n-Place Concrete Sub/Crew	48	
CIP	Cast-n-Place Concrete Sub/Crew	64	
CIP	Cast-n-Place Concrete Sub/Crew	32	
CIP	Cast-n-Place Concrete Sub/Crew	48	
CIP	Cast-n-Place Concrete Sub/Crew	64	
CIP	Cast-n-Place Concrete Sub/Crew	80	
CIP	Cast-n-Place Concrete Sub/Crew	64	
CIP	Cast-n-Place Concrete Sub/Crew	96	
CIP	Cast-n-Place Concrete Sub/Crew	96	
CIP	Cast-n-Place Concrete Sub/Crew	8	

Resource ID	Resource Name	Budgeted Units	
CIP	Cast-n-Place Concrete Sub/Crew	80	
CIP	Cast-n-Place Concrete Sub/Crew	160	
CIP	Cast-n-Place Concrete Sub/Crew	80	
CIP	Cast-n-Place Concrete Sub/Crew	120	
CIP	Cast-n-Place Concrete Sub/Crew	48	
CIP	Cast-n-Place Concrete Sub/Crew	48	
CIP	Cast-n-Place Concrete Sub/Crew	160	
CIP	Cast-n-Place Concrete Sub/Crew	40	
CIP	Cast-n-Place Concrete Sub/Crew	32	
CIP	Cast-n-Place Concrete Sub/Crew	48	
CIP	Cast-n-Place Concrete Sub/Crew	32	
CIP	Cast-n-Place Concrete Sub/Crew	32	
CIP	Cast-n-Place Concrete Sub/Crew	48	
CIP	Cast-n-Place Concrete Sub/Crew	40	
CIP	Cast-n-Place Concrete Sub/Crew	32	
CIP	Cast-n-Place Concrete Sub/Crew	32	
CIP	Cast-n-Place Concrete Sub/Crew	72	
CIP	Cast-n-Place Concrete Sub/Crew	80	
CIP	Cast-n-Place Concrete Sub/Crew	96	
CIP	Cast-n-Place Concrete Sub/Crew	16	
CIP	Cast-n-Place Concrete Sub/Crew	24	
CIP	Cast-n-Place Concrete Sub/Crew	8	
CIP	Cast-n-Place Concrete Sub/Crew	32	
CIP	Cast-n-Place Concrete Sub/Crew	96	
CIP	Cast-n-Place Concrete Sub/Crew	96	
CIP	Cast-n-Place Concrete Sub/Crew	40	

Resource ID Name

Resource ID Name			
Resource ID	Resource Name	Budgeted Units	
CIP	Cast-n-Place Concrete Sub/Crew	40	
CIP	Cast-n-Place Concrete Sub/Crew	40	
CIP	Cast-n-Place Concrete Sub/Crew	40	
CIP	Cast-n-Place Concrete Sub/Crew	40	
CIP	Cast-n-Place Concrete Sub/Crew	40	
CIP	Cast-n-Place Concrete Sub/Crew	32	
CIP	Cast-n-Place Concrete Sub/Crew	80	
CIP	Cast-n-Place Concrete Sub/Crew	80	
CIP	Cast-n-Place Concrete Sub/Crew	80	
CIP	Cast-n-Place Concrete Sub/Crew	80	
CIP	Cast-n-Place Concrete Sub/Crew	80	
CIP	Cast-n-Place Concrete Sub/Crew	32	
CIP	Cast-n-Place Concrete Sub/Crew	64	
CIP	Cast-n-Place Concrete Sub/Crew	32	
CIP	Cast-n-Place Concrete Sub/Crew	64	
CIP	Cast-n-Place Concrete Sub/Crew	32	
CIP	Cast-n-Place Concrete Sub/Crew	64	
CIP	Cast-n-Place Concrete Sub/Crew	80	
CIP	Cast-n-Place Concrete Sub/Crew	80	
CIP	Cast-n-Place Concrete Sub/Crew	32	
CIP	Cast-n-Place Concrete Sub/Crew	80	
CIP	Cast-n-Place Concrete Sub/Crew	80	
CIP	Cast-n-Place Concrete Sub/Crew	32	
CIP	Cast-n-Place Concrete Sub/Crew	80	

Subtotal 8328

Resource ID	Resource Name	Budgeted Units	
CSL CSL Testing	Sub/Crew		
CSL	CSL Testing Sub/Crew	136	
CSL	CSL Testing Sub/Crew	64	
CSL	CSL Testing Sub/Crew	144	
CSL	CSL Testing Sub/Crew	16	
CSL	CSL Testing Sub/Crew	16	
CSL	CSL Testing Sub/Crew	16	
CSL	CSL Testing Sub/Crew	48	
CSL	CSL Testing Sub/Crew	16	
CSL	CSL Testing Sub/Crew	16	
CSL	CSL Testing Sub/Crew	16	
CSL	CSL Testing Sub/Crew	16	
CSL	CSL Testing Sub/Crew	32	
CSL	CSL Testing Sub/Crew	16	
CSL	CSL Testing Sub/Crew	440	
CSL	CSL Testing Sub/Crew	40	
CSL	CSL Testing Sub/Crew	304	
CSL	CSL Testing Sub/Crew	336	
CSL	CSL Testing Sub/Crew	304	
CSL	CSL Testing Sub/Crew	136	
CSL	CSL Testing Sub/Crew	136	
CSL	CSL Testing Sub/Crew	40	
CSL	CSL Testing Sub/Crew	288	
CSL	CSL Testing Sub/Crew	120	
CSL	CSL Testing Sub/Crew	288	
CSL	CSL Testing Sub/Crew	240	
CSL	CSL Testing Sub/Crew	240	
CSL	CSL Testing Sub/Crew	672	
CSL	CSL Testing Sub/Crew	136	
CSL	CSL Testing Sub/Crew	208	
CSL	CSL Testing Sub/Crew	240	
CSL	CSL Testing Sub/Crew	136	
CSL	CSL Testing Sub/Crew	208	
CSL	CSL Testing Sub/Crew	168	
CSL	CSL Testing Sub/Crew	136	
CSL	CSL Testing Sub/Crew	136	
CSL	CSL Testing Sub/Crew	240	

esource ID	Resource Name	Budgeted Units	
CSL	CSL Testing Sub/Crew	72	
CSL	CSL Testing Sub/Crew	40	
CSL	CSL Testing Sub/Crew	40	
CSL	CSL Testing Sub/Crew	136	
CSL	CSL Testing Sub/Crew	64	
CSL	CSL Testing Sub/Crew	168	
CSL	CSL Testing Sub/Crew	136	
Subtotal		6400	
CPAVE Concrete	Paving Crew		
CPAVE	Concrete Paving Crew	40	
CPAVE	Concrete Paving Crew	40	
CPAVE	Concrete Paving Crew	40	
CPAVE	Concrete Paving Crew	40	
CPAVE	Concrete Paving Crew	40	
CPAVE	Concrete Paving Crew	120	
CPAVE	Concrete Paving Crew	120	
CPAVE	Concrete Paving Crew	120	
CPAVE	Concrete Paving Crew	120	
CPAVE	Concrete Paving Crew	120	
CPAVE	Concrete Paving Crew	120	
CPAVE	Concrete Paving Crew	120	
CPAVE	Concrete Paving Crew	120	
CPAVE	Concrete Paving Crew	40	
CPAVE	Concrete Paving Crew	40	
CPAVE	Concrete Paving Crew	24	
CPAVE	Concrete Paving Crew	40	
CPAVE	Concrete Paving Crew	32	
CPAVE	Concrete Paving Crew	40	
CPAVE	Concrete Paving Crew	32	
CPAVE	Concrete Paving Crew	32	
CPAVE	Concrete Paving Crew	24	
CPAVE	Concrete Paving Crew	72	
CPAVE	Concrete Paving Crew	24	
CPAVE	Concrete Paving Crew	40	
CPAVE	Concrete Paving Crew	56	
CPAVE	Concrete Paving Crew	24	

Resource ID	Resource Name	Budgeted Units	
CPAVE	Concrete Paving Crew	40	
CPAVE	Concrete Paving Crew	16	
CPAVE	Concrete Paving Crew	40	
CPAVE	Concrete Paving Crew	40	
CPAVE	Concrete Paving Crew	40	
CPAVE	Concrete Paving Crew	24	
CPAVE	Concrete Paving Crew	40	
CPAVE	Concrete Paving Crew	16	
CPAVE	Concrete Paving Crew	56	
CPAVE	Concrete Paving Crew	72	
CPAVE	Concrete Paving Crew	8	
CPAVE	Concrete Paving Crew	40	
CPAVE	Concrete Paving Crew	48	
CPAVE	Concrete Paving Crew	56	
CPAVE	Concrete Paving Crew	16	
CPAVE	Concrete Paving Crew	48	
CPAVE	Concrete Paving Crew	32	
CPAVE	Concrete Paving Crew	24	
CPAVE	Concrete Paving Crew	32	
CPAVE	Concrete Paving Crew	40	
CPAVE	Concrete Paving Crew	8	
CPAVE	Concrete Paving Crew	48	
CPAVE	Concrete Paving Crew	88	
CPAVE	Concrete Paving Crew	88	
CPAVE	Concrete Paving Crew	48	
CPAVE	Concrete Paving Crew	40	
CPAVE	Concrete Paving Crew	80	
CPAVE	Concrete Paving Crew	80	
CPAVE	Concrete Paving Crew	40	
CPAVE	Concrete Paving Crew	112	
CPAVE	Concrete Paving Crew	32	
CPAVE	Concrete Paving Crew	24	
CPAVE	Concrete Paving Crew	40	
CPAVE	Concrete Paving Crew	32	
CPAVE	Concrete Paving Crew	24	
CPAVE	Concrete Paving Crew	80	
CPAVE	Concrete Paving Crew	24	

Resource	ID	Name
----------	----	------

source ID	Resource Name	Budgeted Units	
CPAVE	Concrete Paving Crew	32	
CPAVE	Concrete Paving Crew	40	
CPAVE	Concrete Paving Crew	32	
CPAVE	Concrete Paving Crew	24	
CPAVE	Concrete Paving Crew	24	
CPAVE	Concrete Paving Crew	48	
CPAVE	Concrete Paving Crew	56	
CPAVE	Concrete Paving Crew	24	
CPAVE	Concrete Paving Crew	24	
CPAVE	Concrete Paving Crew	48	
CPAVE	Concrete Paving Crew	56	
CPAVE	Concrete Paving Crew	16	
CPAVE	Concrete Paving Crew	8	
CPAVE	Concrete Paving Crew	80	
CPAVE	Concrete Paving Crew	8	
CPAVE	Concrete Paving Crew	24	
CPAVE	Concrete Paving Crew	40	
CPAVE	Concrete Paving Crew	40	
CPAVE	Concrete Paving Crew	40	
CPAVE	Concrete Paving Crew	80	
CPAVE	Concrete Paving Crew	80	
CPAVE	Concrete Paving Crew	80	
CPAVE	Concrete Paving Crew	40	
CPAVE	Concrete Paving Crew	40	
CPAVE	Concrete Paving Crew	40	
CPAVE	Concrete Paving Crew	40	
CPAVE	Concrete Paving Crew	40	
CPAVE	Concrete Paving Crew	40	
Subtotal		4440	
APAVE Asphalt F	Pavina Crow		
APAVE ASPITALL P	Asphalt Paving Crew	184	
APAVE	Asphalt Paving Crew	184	
APAVE	Asphalt Paving Crew	24	
APAVE	Asphalt Paving Crew	24	
	Asphalt i avilly Clew	24	
APAVE	Asphalt Paving Crew	40	

Resource ID Name		
Resource ID	Resource Name	Budgeted Units
APAVE	Asphalt Paving Crew	120
APAVE	Asphalt Paving Crew	184
APAVE	Asphalt Paving Crew	184
APAVE	Asphalt Paving Crew	24
APAVE	Asphalt Paving Crew	24
APAVE	Asphalt Paving Crew	24
APAVE	Asphalt Paving Crew	32
APAVE		120
	Asphalt Paving Crew	
APAVE	Asphalt Paving Crew	120
APAVE	Asphalt Paving Crew	24
APAVE	Asphalt Paving Crew	32
APAVE	Asphalt Paving Crew	40
APAVE	Asphalt Paving Crew	40
APAVE	Asphalt Paving Crew	48
APAVE	Asphalt Paving Crew	104
APAVE	Asphalt Paving Crew	104
APAVE	Asphalt Paving Crew	104
APAVE	Asphalt Paving Crew	104
APAVE	Asphalt Paving Crew	32
APAVE	Asphalt Paving Crew	24
APAVE	Asphalt Paving Crew	24
APAVE	Asphalt Paving Crew	24
APAVE	Asphalt Paving Crew	80
APAVE	Asphalt Paving Crew	80
APAVE	Asphalt Paving Crew	24
APAVE	Asphalt Paving Crew	24
APAVE	Asphalt Paving Crew	32
APAVE	Asphalt Paving Crew	24
APAVE	Asphalt Paving Crew	32
APAVE	Asphalt Paving Crew	40
APAVE	Asphalt Paving Crew	8
APAVE	Asphalt Paving Crew	8
APAVE	Asphalt Paving Crew	16
APAVE	Asphalt Paving Crew	24
APAVE	Asphalt Paving Crew	8
APAVE	Asphalt Paving Crew	24
APAVE	Asphalt Paving Crew	24

Resource ID Name		
Resource ID	Resource Name	Budgeted Units
APAVE	Asphalt Paving Crew	8
APAVE	Asphalt Paving Crew	24
APAVE	Asphalt Paving Crew	8
APAVE	Asphalt Paving Crew	80
APAVE	Asphalt Paving Crew	64
APAVE	Asphalt Paving Crew	16
APAVE	Asphalt Paving Crew	64
APAVE	Asphalt Paving Crew	64
APAVE	Asphalt Paving Crew	64
APAVE	Asphalt Paving Crew	16
APAVE	Asphalt Paving Crew	40
APAVE	Asphalt Paving Crew	64
APAVE	Asphalt Paving Crew	64
APAVE	Asphalt Paving Crew	32
APAVE	Asphalt Paving Crew	24
APAVE	Asphalt Paving Crew	8
APAVE	Asphalt Paving Crew	16
APAVE		80
APAVE	Asphalt Paving Crew	8
	Asphalt Paving Crew	
APAVE	Asphalt Paving Crew	8
APAVE	Asphalt Paving Crew	8
APAVE	Asphalt Paving Crew	16
APAVE	Asphalt Paving Crew	24
APAVE	Asphalt Paving Crew	16
APAVE	Asphalt Paving Crew	40
APAVE	Asphalt Paving Crew	80
APAVE	Asphalt Paving Crew	64
APAVE	Asphalt Paving Crew	8
APAVE	Asphalt Paving Crew	64
APAVE	Asphalt Paving Crew	8
APAVE	Asphalt Paving Crew	64
APAVE	Asphalt Paving Crew	8
APAVE	Asphalt Paving Crew	64
APAVE	Asphalt Paving Crew	8
APAVE	Asphalt Paving Crew	8
APAVE	Asphalt Paving Crew	8
APAVE	Asphalt Paving Crew	64
	. •	

source ID Name			
Resource ID	Resource Name	Budgeted Units	
APAVE	Asphalt Paving Crew	64	
APAVE	Asphalt Paving Crew	64	
APAVE	Asphalt Paving Crew	16	
APAVE	Asphalt Paving Crew	16	
APAVE	Asphalt Paving Crew	16	
APAVE	Asphalt Paving Crew	32	
APAVE	Asphalt Paving Crew	64	
APAVE	Asphalt Paving Crew	64	
APAVE	Asphalt Paving Crew	16	
APAVE	Asphalt Paving Crew	16	
APAVE	Asphalt Paving Crew	16	
APAVE	Asphalt Paving Crew	16	
APAVE	Asphalt Paving Crew	64	
APAVE	Asphalt Paving Crew	64	
APAVE	Asphalt Paving Crew	64	
APAVE	Asphalt Paving Crew	64	
APAVE	Asphalt Paving Crew	40	
APAVE	Asphalt Paving Crew	40	
APAVE	Asphalt Paving Crew	24	
APAVE	Asphalt Paving Crew	184	
APAVE	Asphalt Paving Crew	184	
APAVE	Asphalt Paving Crew	120	
APAVE	Asphalt Paving Crew	120	
APAVE	Asphalt Paving Crew	24	
APAVE	Asphalt Paving Crew	24	
APAVE	Asphalt Paving Crew	40	
APAVE	Asphalt Paving Crew	48	
APAVE	Asphalt Paving Crew	184	
APAVE	Asphalt Paving Crew	184	
APAVE	Asphalt Paving Crew	24	
APAVE	Asphalt Paving Crew	24	
APAVE	Asphalt Paving Crew	64	
APAVE	Asphalt Paving Crew	64	
APAVE	Asphalt Paving Crew	64	
APAVE	Asphalt Paving Crew	64	
APAVE	Asphalt Paving Crew	96	
APAVE	Asphalt Paving Crew	96	

Resource ID	Resource Name	Budgeted
		Units
Subtotal		6232
_	nd Utility Crew/Sub	
PIPE	Underground Utility Crew/Sub	160
PIPE	Underground Utility Crew/Sub	160
PIPE	Underground Utility Crew/Sub	120
PIPE	Underground Utility Crew/Sub	120
PIPE	Underground Utility Crew/Sub	160
PIPE	Underground Utility Crew/Sub	160
PIPE	Underground Utility Crew/Sub	320
PIPE	Underground Utility Crew/Sub	120
PIPE	Underground Utility Crew/Sub	320
PIPE	Underground Utility Crew/Sub	120
PIPE	Underground Utility Crew/Sub	120
PIPE	Underground Utility Crew/Sub	120
PIPE	Underground Utility Crew/Sub	120
PIPE	Underground Utility Crew/Sub	120
PIPE	Underground Utility Crew/Sub	120
PIPE	Underground Utility Crew/Sub	272
PIPE	Underground Utility Crew/Sub	120
PIPE	Underground Utility Crew/Sub	120
PIPE	Underground Utility Crew/Sub	120
PIPE	Underground Utility Crew/Sub	120
PIPE	Underground Utility Crew/Sub	272
PIPE	Underground Utility Crew/Sub	272
PIPE	Underground Utility Crew/Sub	272
PIPE	Underground Utility Crew/Sub	320
PIPE	Underground Utility Crew/Sub	320
PIPE	Underground Utility Crew/Sub	280
PIPE	Underground Utility Crew/Sub	280
PIPE	Underground Utility Crew/Sub	160
PIPE	Underground Utility Crew/Sub	160
PIPE	Underground Utility Crew/Sub	640
PIPE	Underground Utility Crew/Sub	640
PIPE	Underground Utility Crew/Sub	160
PIPE	Underground Utility Crew/Sub	32
PIPE	Underground Utility Crew/Sub	32
FIFE	Onderground Offitty Crew/Sub	32

Resource ID Name		_
Resource ID	Resource Name	Budgeted Units
PIPE	Underground Utility Crew/Sub	104
PIPE	Underground Utility Crew/Sub	280
PIPE	Underground Utility Crew/Sub	240
PIPE	Underground Utility Crew/Sub	160
PIPE	Underground Utility Crew/Sub	160
PIPE	Underground Utility Crew/Sub	80
PIPE	Underground Utility Crew/Sub	80
PIPE	Underground Utility Crew/Sub	160
PIPE	Underground Utility Crew/Sub	240
PIPE	Underground Utility Crew/Sub	80
PIPE	Underground Utility Crew/Sub	280
PIPE	Underground Utility Crew/Sub	160
PIPE	Underground Utility Crew/Sub	80
PIPE	Underground Utility Crew/Sub	280
PIPE	Underground Utility Crew/Sub	104
PIPE	Underground Utility Crew/Sub	16
PIPE	Underground Utility Crew/Sub	104
PIPE	Underground Utility Crew/Sub	160
PIPE	Underground Utility Crew/Sub	72
PIPE	Underground Utility Crew/Sub	80
PIPE	Underground Utility Crew/Sub	16
PIPE	Underground Utility Crew/Sub	72
PIPE	Underground Utility Crew/Sub	32
PIPE	Underground Utility Crew/Sub	32
PIPE	Underground Utility Crew/Sub	240
PIPE	Underground Utility Crew/Sub	120
PIPE	Underground Utility Crew/Sub	8
PIPE	Underground Utility Crew/Sub	80
PIPE	Underground Utility Crew/Sub	80
PIPE	Underground Utility Crew/Sub	48
PIPE	Underground Utility Crew/Sub	48
PIPE	Underground Utility Crew/Sub	160
PIPE	Underground Utility Crew/Sub	40
PIPE	Underground Utility Crew/Sub	240
PIPE	Underground Utility Crew/Sub	32
PIPE	Underground Utility Crew/Sub	48
PIPE	Underground Utility Crew/Sub	32
- ·· <u>-</u>	2	32

Resource ID Name		
Resource ID	Resource Name	Budgeted Units
PIPE	Underground Utility Crew/Sub	160
PIPE	Underground Utility Crew/Sub	40
PIPE	Underground Utility Crew/Sub	48
PIPE	Underground Utility Crew/Sub	40
PIPE	Underground Utility Crew/Sub	32
PIPE	Underground Utility Crew/Sub	32
PIPE	Underground Utility Crew/Sub	72
PIPE	Underground Utility Crew/Sub	80
PIPE	Underground Utility Crew/Sub	72
PIPE	Underground Utility Crew/Sub	120
PIPE	Underground Utility Crew/Sub	16
PIPE	Underground Utility Crew/Sub	8
PIPE	Underground Utility Crew/Sub	160
PIPE	Underground Utility Crew/Sub	8
PIPE	Underground Utility Crew/Sub	32
PIPE	Underground Utility Crew/Sub	160
PIPE	Underground Utility Crew/Sub	40
PIPE	Underground Utility Crew/Sub	120
PIPE	Underground Utility Crew/Sub	80
PIPE	Underground Utility Crew/Sub	160
PIPE	Underground Utility Crew/Sub	80
PIPE	Underground Utility Crew/Sub	80
PIPE		160
	Underground Utility Crew/Sub	
PIPE	Underground Utility Crew/Sub	160
PIPE	Underground Utility Crew/Sub	80
PIPE	Underground Utility Crew/Sub	80
PIPE	Underground Utility Crew/Sub	80
PIPE	Underground Utility Crew/Sub	80
PIPE	Underground Utility Crew/Sub	160
PIPE	Underground Utility Crew/Sub	160
PIPE	Underground Utility Crew/Sub	160
PIPE	Underground Utility Crew/Sub	160
PIPE	Underground Utility Crew/Sub	160
PIPE	Underground Utility Crew/Sub	160
PIPE	Underground Utility Crew/Sub	24
PIPE	Underground Utility Crew/Sub	160
PIPE	Underground Utility Crew/Sub	160

Resource	ID	Name
----------	----	------

uice ib Name			
esource ID	Resource Name	Budgeted Units	
PIPE	Underground Utility Crew/Sub	120	
PIPE	Underground Utility Crew/Sub	120	
PIPE	Underground Utility Crew/Sub	24	
PIPE	Underground Utility Crew/Sub	160	
PIPE	Underground Utility Crew/Sub	160	
PIPE	Underground Utility Crew/Sub	80	
PIPE	Underground Utility Crew/Sub	80	
PIPE	Underground Utility Crew/Sub	96	
PIPE	Underground Utility Crew/Sub	96	
PIPE	Underground Utility Crew/Sub	120	
PIPE	Underground Utility Crew/Sub	120	
PIPE	Underground Utility Crew/Sub	120	
Subtotal		16080	
DEMO Demo Sub	/Crew		
DEMO	Demo Sub/Crew	480	
DEMO	Demo Sub/Crew	320	
DEMO	Demo Sub/Crew	320	
DEMO	Demo Sub/Crew	160	
DEMO	Demo Sub/Crew	40	
DEMO	Demo Sub/Crew	480	
DEMO	Demo Sub/Crew	160	
DEMO	Demo Sub/Crew	40	
DEMO	Demo Sub/Crew	160	
DEMO	Demo Sub/Crew	104	
DEMO	Demo Sub/Crew	320	
DEMO	Demo Sub/Crew	104	
DEMO	Demo Sub/Crew	104	
DEMO	Demo Sub/Crew	104	
DEMO	Demo Sub/Crew	40	
DEMO	Demo Sub/Crew	40	
DEMO	Demo Sub/Crew	160	
DEMO	Demo Sub/Crew	160	
DEMO	Demo Sub/Crew	160	
DEMO	Demo Sub/Crew	160	
DEMO	Demo Sub/Crew	40	
DEMO	Demo Sub/Crew	40	

Resource ID Name		
Resource ID	Resource Name	Budgeted Units
DEMO	Demo Sub/Crew	40
DEMO	Demo Sub/Crew	40
DEMO	Demo Sub/Crew	40
DEMO	Demo Sub/Crew	320
DEMO	Demo Sub/Crew	80
DEMO	Demo Sub/Crew	320
DEMO	Demo Sub/Crew	320
DEMO	Demo Sub/Crew	40
	Demo Sub/Crew	40
DEMO		
DEMO	Demo Sub/Crew	40
DEMO	Demo Sub/Crew	80
DEMO	Demo Sub/Crew	40
DEMO	Demo Sub/Crew	80
DEMO	Demo Sub/Crew	80
DEMO	Demo Sub/Crew	40
DEMO	Demo Sub/Crew	80
DEMO	Demo Sub/Crew	80
DEMO	Demo Sub/Crew	40
DEMO	Demo Sub/Crew	120
DLINO	Demo Gus/Orew	120

Resource ID	Resource Name	Budgeted Units	
DEMO	Demo Sub/Crew	120	
DEMO	Demo Sub/Crew	104	
DEMO	Demo Sub/Crew	80	
DEMO	Demo Sub/Crew	80	
DEMO	Demo Sub/Crew	80	
DEMO	Demo Sub/Crew	104	
DEMO	Demo Sub/Crew	104	
DEMO	Demo Sub/Crew	104	
DEMO	Demo Sub/Crew	104	
DEMO	Demo Sub/Crew	104	
DEMO	Demo Sub/Crew	120	
DEMO	Demo Sub/Crew	120	
DEMO	Demo Sub/Crew	40	
DEMO	Demo Sub/Crew	104	
DEMO	Demo Sub/Crew	104	
DEMO	Demo Sub/Crew	104	
DEMO	Demo Sub/Crew	104	
DEMO	Demo Sub/Crew	40	
DEMO	Demo Sub/Crew	40	
DEMO	Demo Sub/Crew	120	
DEMO	Demo Sub/Crew	104	
DEMO	Demo Sub/Crew	104	
DEMO	Demo Sub/Crew	120	
DEMO	Demo Sub/Crew	104	
DEMO	Demo Sub/Crew	40	
DEMO	Demo Sub/Crew	104	
DEMO	Demo Sub/Crew	104	
DEMO	Demo Sub/Crew	104	
DEMO	Demo Sub/Crew	104	
DEMO	Demo Sub/Crew	40	
DEMO	Demo Sub/Crew	104	
DEMO	Demo Sub/Crew	104	
DEMO	Demo Sub/Crew	104	
DEMO	Demo Sub/Crew	40	
DEMO	Demo Sub/Crew	40	
DEMO	Demo Sub/Crew	80	
DEMO	Demo Sub/Crew	80	

DEMO Demo Sub/Crew 80 DEMO Demo Sub/Crew 80 DEMO Demo Sub/Crew 40 DEMO Demo Sub/Crew 24 DEMO Demo Sub/Crew 40 DEMO Demo Sub/Crew 40 DEMO Demo Sub/Crew 80 DEMO Demo Sub/Crew 40 DEMO Demo Sub/Crew 104 DEMO Demo Sub/Crew 104 DEMO Demo Sub/Crew 104	Resource ID	Resource Name	Budgeted Units	
DEMO Demo Sub/Crew 24 DEMO Demo Sub/Crew 24 DEMO Demo Sub/Crew 40 DEMO Demo Sub/Crew 40 DEMO Demo Sub/Crew 104 DEMO Demo Sub/Crew 80 DEMO Demo Sub/Crew 40 DEMO Demo Sub/Crew 80 DEMO Demo Sub/Crew 40 DEMO Demo Sub/Crew 40 DEMO Demo Sub/Crew 40 DEMO Demo Sub/Crew 104	DEMO	Demo Sub/Crew	80	
DEMO Demo Sub/Crew 24 DEMO Demo Sub/Crew 40 DEMO Demo Sub/Crew 104 DEMO Demo Sub/Crew 104 DEMO Demo Sub/Crew 80 DEMO Demo Sub/Crew 40 DEMO Demo Sub/Crew 104 DEMO Demo Sub/Crew 104 DEMO Demo Sub/Crew 40 DEMO Demo Sub/Crew 104	DEMO	Demo Sub/Crew	80	
DEMO Demo Sub/Crew 40 DEMO Demo Sub/Crew 40 DEMO Demo Sub/Crew 104 DEMO Demo Sub/Crew 80 DEMO Demo Sub/Crew 40 DEMO Demo Sub/Crew 80 DEMO Demo Sub/Crew 80 DEMO Demo Sub/Crew 40 DEMO Demo Sub/Crew 40 DEMO Demo Sub/Crew 40 DEMO Demo Sub/Crew 104	DEMO	Demo Sub/Crew	40	
DEMO Demo Sub/Crew 104 DEMO Demo Sub/Crew 104 DEMO Demo Sub/Crew 80 DEMO Demo Sub/Crew 40 DEMO Demo Sub/Crew 40 DEMO Demo Sub/Crew 40 DEMO Demo Sub/Crew 104 DEMO Demo Sub/Crew 40	DEMO	Demo Sub/Crew	24	
DEMO Demo Sub/Crew 80 DEMO Demo Sub/Crew 80 DEMO Demo Sub/Crew 80 DEMO Demo Sub/Crew 80 DEMO Demo Sub/Crew 80 DEMO Demo Sub/Crew 80 DEMO Demo Sub/Crew 40 DEMO Demo Sub/Crew 80 DEMO Demo Sub/Crew 40 DEMO Demo Sub/Crew 40 DEMO Demo Sub/Crew 40 DEMO Demo Sub/Crew 104 DEMO Demo Sub/Crew 40 DEMO Demo Sub/Crew 40 DEMO Demo Sub/Crew 40	DEMO	Demo Sub/Crew	40	
DEMO Demo Sub/Crew 80 DEMO Demo Sub/Crew 80 DEMO Demo Sub/Crew 80 DEMO Demo Sub/Crew 80 DEMO Demo Sub/Crew 80 DEMO Demo Sub/Crew 40 DEMO Demo Sub/Crew 80 DEMO Demo Sub/Crew 80 DEMO Demo Sub/Crew 40 DEMO Demo Sub/Crew 40 DEMO Demo Sub/Crew 40 DEMO Demo Sub/Crew 104 DEMO Demo Sub/Crew 40 DEMO Demo Sub/Crew 40 DEMO Demo Sub/Crew 8	DEMO	Demo Sub/Crew	40	
DEMO Demo Sub/Crew 80 DEMO Demo Sub/Crew 80 DEMO Demo Sub/Crew 80 DEMO Demo Sub/Crew 80 DEMO Demo Sub/Crew 40 DEMO Demo Sub/Crew 80 DEMO Demo Sub/Crew 40 DEMO Demo Sub/Crew 40 DEMO Demo Sub/Crew 40 DEMO Demo Sub/Crew 40 DEMO Demo Sub/Crew 104 DEMO Demo Sub/Crew 40 DEMO Demo Sub/Crew 40 DEMO Demo Sub/Crew 8 DEMO Demo Sub/Crew 8	DEMO	Demo Sub/Crew	104	
DEMO Demo Sub/Crew 80 DEMO Demo Sub/Crew 80 DEMO Demo Sub/Crew 80 DEMO Demo Sub/Crew 40 DEMO Demo Sub/Crew 80 DEMO Demo Sub/Crew 40 DEMO Demo Sub/Crew 40 DEMO Demo Sub/Crew 40 DEMO Demo Sub/Crew 104 DEMO Demo Sub/Crew 104 DEMO Demo Sub/Crew 40 DEMO Demo Sub/Crew 104 DEMO Demo Sub/Crew 40 DEMO Demo Sub/Crew 40 DEMO Demo Sub/Crew 40 DEMO Demo Sub/Crew 8 DEMO Demo Sub/Crew 8	DEMO	Demo Sub/Crew	80	
DEMO Demo Sub/Crew 80 DEMO Demo Sub/Crew 80 DEMO Demo Sub/Crew 40 DEMO Demo Sub/Crew 80 DEMO Demo Sub/Crew 40 DEMO Demo Sub/Crew 40 DEMO Demo Sub/Crew 40 DEMO Demo Sub/Crew 104 DEMO Demo Sub/Crew 104 DEMO Demo Sub/Crew 40 DEMO Demo Sub/Crew 104 DEMO Demo Sub/Crew 40 DEMO Demo Sub/Crew 40 DEMO Demo Sub/Crew 40 DEMO Demo Sub/Crew 40 DEMO Demo Sub/Crew 8 DEMO Demo Sub/Crew 8 DEMO Demo Sub/Crew 8	DEMO	Demo Sub/Crew	80	
DEMO Demo Sub/Crew 40 DEMO Demo Sub/Crew 40 DEMO Demo Sub/Crew 80 DEMO Demo Sub/Crew 40 DEMO Demo Sub/Crew 40 DEMO Demo Sub/Crew 40 DEMO Demo Sub/Crew 40 DEMO Demo Sub/Crew 104 DEMO Demo Sub/Crew 40 DEMO Demo Sub/Crew 40 DEMO Demo Sub/Crew 40 DEMO Demo Sub/Crew 104 DEMO Demo Sub/Crew 104 DEMO Demo Sub/Crew 104 DEMO Demo Sub/Crew 40 DEMO Demo Sub/Crew 40 DEMO Demo Sub/Crew 40 DEMO Demo Sub/Crew 40 DEMO Demo Sub/Crew 8 DEMO Demo Sub/Crew 8 DEMO Demo Sub/Crew 8 DEMO Demo Sub/Crew 8 <td< td=""><td>DEMO</td><td>Demo Sub/Crew</td><td>80</td><td></td></td<>	DEMO	Demo Sub/Crew	80	
DEMO Demo Sub/Crew 40 DEMO Demo Sub/Crew 80 DEMO Demo Sub/Crew 40 DEMO Demo Sub/Crew 40 DEMO Demo Sub/Crew 40 DEMO Demo Sub/Crew 104 DEMO Demo Sub/Crew 104 DEMO Demo Sub/Crew 40 DEMO Demo Sub/Crew 104 DEMO Demo Sub/Crew 40 DEMO Demo Sub/Crew 40 DEMO Demo Sub/Crew 8 <	DEMO	Demo Sub/Crew	80	
DEMO Demo Sub/Crew 80 DEMO Demo Sub/Crew 80 DEMO Demo Sub/Crew 40 DEMO Demo Sub/Crew 40 DEMO Demo Sub/Crew 40 DEMO Demo Sub/Crew 104 DEMO Demo Sub/Crew 40 DEMO Demo Sub/Crew 104 DEMO Demo Sub/Crew 40 DEMO Demo Sub/Crew 40 DEMO Demo Sub/Crew 40 DEMO Demo Sub/Crew 8	DEMO	Demo Sub/Crew	80	
DEMO Demo Sub/Crew 80 DEMO Demo Sub/Crew 40 DEMO Demo Sub/Crew 40 DEMO Demo Sub/Crew 40 DEMO Demo Sub/Crew 104 DEMO Demo Sub/Crew 40 DEMO Demo Sub/Crew 40 DEMO Demo Sub/Crew 40 DEMO Demo Sub/Crew 8 DE	DEMO	Demo Sub/Crew	40	
DEMO Demo Sub/Crew 40 DEMO Demo Sub/Crew 40 DEMO Demo Sub/Crew 40 DEMO Demo Sub/Crew 104 DEMO Demo Sub/Crew 40 DEMO Demo Sub/Crew 104 DEMO Demo Sub/Crew 104 DEMO Demo Sub/Crew 104 DEMO Demo Sub/Crew 104 DEMO Demo Sub/Crew 40 DEMO Demo Sub/Crew 40 DEMO Demo Sub/Crew 8 DEMO Demo Sub/Crew 104 DEM	DEMO	Demo Sub/Crew	80	
DEMO Demo Sub/Crew 40 DEMO Demo Sub/Crew 40 DEMO Demo Sub/Crew 104 DEMO Demo Sub/Crew 40 DEMO Demo Sub/Crew 40 DEMO Demo Sub/Crew 104 DEMO Demo Sub/Crew 104 DEMO Demo Sub/Crew 104 DEMO Demo Sub/Crew 40 DEMO Demo Sub/Crew 40 DEMO Demo Sub/Crew 8 DEMO Demo Sub/Crew 104 DEMO Demo Sub/Crew 104 DEM	DEMO	Demo Sub/Crew	80	
DEMO Demo Sub/Crew 40 DEMO Demo Sub/Crew 104 DEMO Demo Sub/Crew 104 DEMO Demo Sub/Crew 40 DEMO Demo Sub/Crew 104 DEMO Demo Sub/Crew 104 DEMO Demo Sub/Crew 104 DEMO Demo Sub/Crew 104 DEMO Demo Sub/Crew 40 DEMO Demo Sub/Crew 40 DEMO Demo Sub/Crew 8 DEMO<	DEMO	Demo Sub/Crew	40	
DEMO Demo Sub/Crew 104 DEMO Demo Sub/Crew 104 DEMO Demo Sub/Crew 40 DEMO Demo Sub/Crew 104 DEMO Demo Sub/Crew 104 DEMO Demo Sub/Crew 104 DEMO Demo Sub/Crew 104 DEMO Demo Sub/Crew 40 DEMO Demo Sub/Crew 40 DEMO Demo Sub/Crew 8 DEMO Demo Sub/Crew 104 DEMO Demo Sub/Crew 104 DEMO Demo Sub/Crew 104	DEMO	Demo Sub/Crew	40	
DEMO Demo Sub/Crew 104 DEMO Demo Sub/Crew 40 DEMO Demo Sub/Crew 104 DEMO Demo Sub/Crew 104 DEMO Demo Sub/Crew 104 DEMO Demo Sub/Crew 104 DEMO Demo Sub/Crew 40 DEMO Demo Sub/Crew 40 DEMO Demo Sub/Crew 8 DEMO Demo Sub/Crew 104 DEMO Demo Sub/Crew 104 DEMO Demo Sub/Crew 104	DEMO	Demo Sub/Crew	40	
DEMO Demo Sub/Crew 40 DEMO Demo Sub/Crew 104 DEMO Demo Sub/Crew 104 DEMO Demo Sub/Crew 104 DEMO Demo Sub/Crew 104 DEMO Demo Sub/Crew 40 DEMO Demo Sub/Crew 40 DEMO Demo Sub/Crew 8 DEMO Demo Sub/Crew 104 DEMO Demo Sub/Crew 104 DEMO Demo Sub/Crew 128	DEMO	Demo Sub/Crew	104	
DEMO Demo Sub/Crew 104 DEMO Demo Sub/Crew 104 DEMO Demo Sub/Crew 104 DEMO Demo Sub/Crew 104 DEMO Demo Sub/Crew 40 DEMO Demo Sub/Crew 40 DEMO Demo Sub/Crew 8 DEMO Demo Sub/Crew 104 DEMO Demo Sub/Crew 104 DEMO Demo Sub/Crew 128	DEMO	Demo Sub/Crew	104	
DEMO Demo Sub/Crew 104 DEMO Demo Sub/Crew 104 DEMO Demo Sub/Crew 104 DEMO Demo Sub/Crew 40 DEMO Demo Sub/Crew 40 DEMO Demo Sub/Crew 8 DEMO Demo Sub/Crew 104 DEMO Demo Sub/Crew 104 DEMO Demo Sub/Crew 128	DEMO	Demo Sub/Crew	40	
DEMO Demo Sub/Crew 104 DEMO Demo Sub/Crew 104 DEMO Demo Sub/Crew 104 DEMO Demo Sub/Crew 40 DEMO Demo Sub/Crew 8 DEMO Demo Sub/Crew 104 DEMO Demo Sub/Crew 104 DEMO Demo Sub/Crew 128	DEMO	Demo Sub/Crew	104	
DEMO Demo Sub/Crew 104 DEMO Demo Sub/Crew 104 DEMO Demo Sub/Crew 40 DEMO Demo Sub/Crew 8 DEMO Demo Sub/Crew 104 DEMO Demo Sub/Crew 128	DEMO	Demo Sub/Crew	104	
DEMO Demo Sub/Crew 104 DEMO Demo Sub/Crew 40 DEMO Demo Sub/Crew 40 DEMO Demo Sub/Crew 8 DEMO Demo Sub/Crew 104 DEMO Demo Sub/Crew 128	DEMO	Demo Sub/Crew	104	
DEMO Demo Sub/Crew 40 DEMO Demo Sub/Crew 40 DEMO Demo Sub/Crew 8 DEMO Demo Sub/Crew 104 DEMO Demo Sub/Crew 128	DEMO	Demo Sub/Crew	104	
DEMO Demo Sub/Crew 40 DEMO Demo Sub/Crew 8 DEMO Demo Sub/Crew 104 DEMO Demo Sub/Crew 128	DEMO	Demo Sub/Crew	104	
DEMO Demo Sub/Crew 8 DEMO Demo Sub/Crew 8 DEMO Demo Sub/Crew 8 DEMO Demo Sub/Crew 8 DEMO Demo Sub/Crew 8 DEMO Demo Sub/Crew 8 DEMO Demo Sub/Crew 8 DEMO Demo Sub/Crew 104 DEMO Demo Sub/Crew 128	DEMO	Demo Sub/Crew	40	
DEMO Demo Sub/Crew 8 DEMO Demo Sub/Crew 8 DEMO Demo Sub/Crew 8 DEMO Demo Sub/Crew 8 DEMO Demo Sub/Crew 8 DEMO Demo Sub/Crew 104 DEMO Demo Sub/Crew 128	DEMO	Demo Sub/Crew	40	
DEMO Demo Sub/Crew 8 DEMO Demo Sub/Crew 8 DEMO Demo Sub/Crew 8 DEMO Demo Sub/Crew 8 DEMO Demo Sub/Crew 104 DEMO Demo Sub/Crew 128	DEMO	Demo Sub/Crew	8	
DEMO Demo Sub/Crew 8 DEMO Demo Sub/Crew 8 DEMO Demo Sub/Crew 8 DEMO Demo Sub/Crew 104 DEMO Demo Sub/Crew 128	DEMO	Demo Sub/Crew	8	
DEMO Demo Sub/Crew 8 DEMO Demo Sub/Crew 8 DEMO Demo Sub/Crew 104 DEMO Demo Sub/Crew 128	DEMO	Demo Sub/Crew	8	
DEMO Demo Sub/Crew 8 DEMO Demo Sub/Crew 104 DEMO Demo Sub/Crew 128	DEMO	Demo Sub/Crew	8	
DEMO Demo Sub/Crew 104 DEMO Demo Sub/Crew 128	DEMO	Demo Sub/Crew	8	
DEMO Demo Sub/Crew 128	DEMO	Demo Sub/Crew	8	
	DEMO	Demo Sub/Crew	104	
DEMO Demo Sub/Crew 152	DEMO	Demo Sub/Crew	128	
	DEMO	Demo Sub/Crew	152	

Resource	ID I	Name
----------	------	------

Source ID Name			
Resource ID	Resource Name	Budgeted Units	
DEMO	Demo Sub/Crew	240	
DEMO	Demo Sub/Crew	240	
DEMO	Demo Sub/Crew	56	
DEMO	Demo Sub/Crew	104	
DEMO	Demo Sub/Crew	152	
DEMO	Demo Sub/Crew	184	
DEMO	Demo Sub/Crew	240	
DEMO	Demo Sub/Crew	240	
DEMO	Demo Sub/Crew	56	
DEMO	Demo Sub/Crew	72	
DEMO	Demo Sub/Crew	48	
- DEIVIO	Dellio Gub/OLEM	40	
Subtotal		13736	
FNCE Chainlink	Fence Sub/Crew		
FNCE	Chainlink Fence Sub/Crew	40	
FNCE	Chainlink Fence Sub/Crew	40	
FNCE	Chainlink Fence Sub/Crew	40	
FNCE	Chainlink Fence Sub/Crew	40	
FNCE	Chainlink Fence Sub/Crew	24	
FNCE	Chainlink Fence Sub/Crew	40	
FNCE	Chainlink Fence Sub/Crew	24	
FNCE	Chainlink Fence Sub/Crew	40	
FNCE	Chainlink Fence Sub/Crew	40	
FNCE	Chainlink Fence Sub/Crew	24	
FNCE	Chainlink Fence Sub/Crew	24	
FNCE	Chainlink Fence Sub/Crew	24	
FNCE	Chainlink Fence Sub/Crew	24	
FNCE	Chainlink Fence Sub/Crew	24	
FNCE	Chainlink Fence Sub/Crew	24	
FNCE	Chainlink Fence Sub/Crew	24	
FNCE	Chainlink Fence Sub/Crew	40	
FNCE	Chainlink Fence Sub/Crew	24	
FNCE	Chainlink Fence Sub/Crew	24	
FNCE	Chainlink Fence Sub/Crew	24	
FNCE	Chainlink Fence Sub/Crew	24	
FNCE	Chainlink Fence Sub/Crew	24	
FNCE	Chainlink Fence Sub/Crew	24	
	3		

esource ID	Resource Name	Budgeted Units	
FNCE	Chainlink Fence Sub/Crew	24	
FNCE	Chainlink Fence Sub/Crew	40	
FNCE	Chainlink Fence Sub/Crew	40	
FNCE	Chainlink Fence Sub/Crew	40	
FNCE	Chainlink Fence Sub/Crew	40	
FNCE	Chainlink Fence Sub/Crew	40	
FNCE	Chainlink Fence Sub/Crew	40	
Subtotal		944	
BRAIL Slip Bridge Rai	l/Barrier Sub/Crew		
BRAIL	Slip Bridge Rail/Barrier Sub/Crew	40	
BRAIL	Slip Bridge Rail/Barrier Sub/Crew	40	
BRAIL	Slip Bridge Rail/Barrier Sub/Crew	40	
BRAIL	Slip Bridge Rail/Barrier Sub/Crew	40	
BRAIL	Slip Bridge Rail/Barrier Sub/Crew	40	
BRAIL	Slip Bridge Rail/Barrier Sub/Crew	24	
BRAIL	Slip Bridge Rail/Barrier Sub/Crew	40	
BRAIL	Slip Bridge Rail/Barrier Sub/Crew	24	
BRAIL	Slip Bridge Rail/Barrier Sub/Crew	24	
BRAIL	Slip Bridge Rail/Barrier Sub/Crew	24	
BRAIL	Slip Bridge Rail/Barrier Sub/Crew	40	
BRAIL	Slip Bridge Rail/Barrier Sub/Crew	40	
BRAIL	Slip Bridge Rail/Barrier Sub/Crew	40	
BRAIL	Slip Bridge Rail/Barrier Sub/Crew	40	
BRAIL	Slip Bridge Rail/Barrier Sub/Crew	40	
BRAIL	Slip Bridge Rail/Barrier Sub/Crew	24	
BRAIL	Slip Bridge Rail/Barrier Sub/Crew	40	
BRAIL	Slip Bridge Rail/Barrier Sub/Crew	40	
BRAIL	Slip Bridge Rail/Barrier	40	

source ID	Resource Name	Budgeted Units	
BRAIL	Slip Bridge Rail/Barrier Sub/Crew	24	
BRAIL	Slip Bridge Rail/Barrier Sub/Crew	24	
BRAIL	Slip Bridge Rail/Barrier Sub/Crew	40	
BRAIL	Slip Bridge Rail/Barrier Sub/Crew	40	
BRAIL	Slip Bridge Rail/Barrier Sub/Crew	40	
BRAIL	Slip Bridge Rail/Barrier Sub/Crew	40	
BRAIL	Slip Bridge Rail/Barrier Sub/Crew	40	
BRAIL	Slip Bridge Rail/Barrier Sub/Crew	40	
BRAIL	Slip Bridge Rail/Barrier Sub/Crew	40	
BRAIL	Slip Bridge Rail/Barrier Sub/Crew	40	
Subtotal STRCT Structure	s Crew	1048	
STRCT Structure			
STRCT Structure	Structures Crew	144	
STRCT Structure STRCT STRCT	Structures Crew Structures Crew	144 144	
STRCT Structure	Structures Crew	144	
STRCT Structure STRCT STRCT	Structures Crew Structures Crew	144 144	
STRCT Structure STRCT STRCT STRCT	Structures Crew Structures Crew	144 144 144	
STRCT Structure STRCT STRCT STRCT STRCT	Structures Crew Structures Crew Structures Crew	144 144 144	
STRCT Structure STRCT STRCT STRCT SUbtotal	Structures Crew Structures Crew Structures Crew	144 144 144 432	
STRCT Structure STRCT STRCT STRCT SUbtotal FLAT Concrete F	Structures Crew Structures Crew Structures Crew Iatwork Sub/Crew Concrete Flatwork Sub/Crew	144 144 144 432	
STRCT Structure STRCT STRCT STRCT Subtotal FLAT Concrete F FLAT FLAT	Structures Crew Structures Crew Structures Crew Iatwork Sub/Crew Concrete Flatwork Sub/Crew Concrete Flatwork Sub/Crew	144 144 144 432 32 64	
STRCT Structure STRCT STRCT STRCT Subtotal FLAT Concrete F FLAT FLAT FLAT	Structures Crew Structures Crew Structures Crew Iatwork Sub/Crew Concrete Flatwork Sub/Crew Concrete Flatwork Sub/Crew Concrete Flatwork Sub/Crew	144 144 144 432 32 64 64	
STRCT Structure STRCT STRCT STRCT Subtotal FLAT Concrete F FLAT FLAT FLAT FLAT FLAT FLAT	Structures Crew Structures Crew Structures Crew Iatwork Sub/Crew Concrete Flatwork Sub/Crew Concrete Flatwork Sub/Crew Concrete Flatwork Sub/Crew Concrete Flatwork Sub/Crew	144 144 144 432 32 64 64 64	
STRCT Structure STRCT STRCT STRCT Subtotal FLAT Concrete F FLAT FLAT FLAT FLAT FLAT FLAT FLAT FLA	Structures Crew Structures Crew Structures Crew Iatwork Sub/Crew Concrete Flatwork Sub/Crew	144 144 144 432 32 64 64 64 64	
STRCT Structure STRCT STRCT STRCT Subtotal FLAT Concrete F FLAT FLAT FLAT FLAT FLAT FLAT FLAT FLA	Structures Crew Structures Crew Structures Crew Iatwork Sub/Crew Concrete Flatwork Sub/Crew	144 144 144 432 32 64 64 64 64 64	
STRCT Structure STRCT STRCT STRCT Subtotal FLAT Concrete F FLAT FLAT FLAT FLAT FLAT FLAT FLAT FLA	Structures Crew Structures Crew Structures Crew Iatwork Sub/Crew Concrete Flatwork Sub/Crew	144 144 144 432 32 64 64 64 64 64	
STRCT Structure STRCT STRCT STRCT Subtotal FLAT Concrete F FLAT FLAT FLAT FLAT FLAT FLAT FLAT FLA	Structures Crew Structures Crew Structures Crew Structures Crew Iatwork Sub/Crew Concrete Flatwork Sub/Crew	144 144 144 432 32 64 64 64 64 64 64	
STRCT Structure STRCT STRCT STRCT Subtotal FLAT Concrete F FLAT FLAT FLAT FLAT FLAT FLAT FLAT FLA	Structures Crew Structures Crew Structures Crew Structures Crew Iatwork Sub/Crew Concrete Flatwork Sub/Crew	144 144 144 432 32 64 64 64 64 64 64 64	
STRCT Structure STRCT STRCT STRCT SUbtotal FLAT Concrete F FLAT FLAT FLAT FLAT FLAT FLAT FLAT FLA	Structures Crew Structures Crew Structures Crew Structures Crew Iatwork Sub/Crew Concrete Flatwork Sub/Crew	144 144 144 432 32 64 64 64 64 64 64 64 64 64 64	

Resource ID Name		
Resource ID	Resource Name	Budgeted Units
FLAT	Concrete Flatwork Sub/Crew	80
FLAT	Concrete Flatwork Sub/Crew	80
FLAT	Concrete Flatwork Sub/Crew	32
FLAT	Concrete Flatwork Sub/Crew	48
FLAT	Concrete Flatwork Sub/Crew	48
FLAT	Concrete Flatwork Sub/Crew	32
FLAT	Concrete Flatwork Sub/Crew	48
FLAT	Concrete Flatwork Sub/Crew	48
FLAT	Concrete Flatwork Sub/Crew	48
FLAT	Concrete Flatwork Sub/Crew	48
FLAT	Concrete Flatwork Sub/Crew	32
FLAT	Concrete Flatwork Sub/Crew	120
FLAT	Concrete Flatwork Sub/Crew	80
FLAT	Concrete Flatwork Sub/Crew	80
FLAT	Concrete Flatwork Sub/Crew	32
FLAT	Concrete Flatwork Sub/Crew	80
FLAT	Concrete Flatwork Sub/Crew	80
FLAT	Concrete Flatwork Sub/Crew	80
FLAT	Concrete Flatwork Sub/Crew	80
FLAT	Concrete Flatwork Sub/Crew	40
FLAT	Concrete Flatwork Sub/Crew	40
FLAT	Concrete Flatwork Sub/Crew	80
FLAT	Concrete Flatwork Sub/Crew	80
FLAT	Concrete Flatwork Sub/Crew	120
FLAT	Concrete Flatwork Sub/Crew	80
FLAT	Concrete Flatwork Sub/Crew	32
FLAT	Concrete Flatwork Sub/Crew	32
FLAT	Concrete Flatwork Sub/Crew	120
FLAT	Concrete Flatwork Sub/Crew	32
FLAT	Concrete Flatwork Sub/Crew	40
FLAT	Concrete Flatwork Sub/Crew	32
FLAT	Concrete Flatwork Sub/Crew	160
FLAT	Concrete Flatwork Sub/Crew	120
FLAT	Concrete Flatwork Sub/Crew	80
FLAT	Concrete Flatwork Sub/Crew	80
FLAT	Concrete Flatwork Sub/Crew	32
FLAT	Concrete Flatwork Sub/Crew	80
i LAI	Control of Indiwork Cub/Orew	00

Resource ID	Resource Name	Budgeted Units
FLAT	Concrete Flatwork Sub/Crew	80
FLAT	Concrete Flatwork Sub/Crew	48
FLAT	Concrete Flatwork Sub/Crew	48
FLAT	Concrete Flatwork Sub/Crew	80
FLAT	Concrete Flatwork Sub/Crew	80
FLAT	Concrete Flatwork Sub/Crew	32
FLAT	Concrete Flatwork Sub/Crew	80
FLAT	Concrete Flatwork Sub/Crew	80
FLAT	Concrete Flatwork Sub/Crew	32
FLAT	Concrete Flatwork Sub/Crew	32
FLAT	Concrete Flatwork Sub/Crew	32
FLAT	Concrete Flatwork Sub/Crew	80
FLAT	Concrete Flatwork Sub/Crew	80
FLAT	Concrete Flatwork Sub/Crew	80
FLAT	Concrete Flatwork Sub/Crew	80
FLAT	Concrete Flatwork Sub/Crew	80
FLAT	Concrete Flatwork Sub/Crew	80
FLAT	Concrete Flatwork Sub/Crew	40
FLAT	Concrete Flatwork Sub/Crew	40
FLAT	Concrete Flatwork Sub/Crew	40
FLAT	Concrete Flatwork Sub/Crew	40
FLAT	Concrete Flatwork Sub/Crew	40
FLAT	Concrete Flatwork Sub/Crew	40
FLAT	Concrete Flatwork Sub/Crew	80
FLAT	Concrete Flatwork Sub/Crew	80
FLAT	Concrete Flatwork Sub/Crew	40
FLAT	Concrete Flatwork Sub/Crew	40
FLAT	Concrete Flatwork Sub/Crew	40
FLAT	Concrete Flatwork Sub/Crew	40
FLAT	Concrete Flatwork Sub/Crew	40
FLAT	Concrete Flatwork Sub/Crew	40
FLAT	Concrete Flatwork Sub/Crew	40
FLAT	Concrete Flatwork Sub/Crew	40
FLAT	Concrete Flatwork Sub/Crew	80
FLAT	Concrete Flatwork Sub/Crew	80
FLAT	Concrete Flatwork Sub/Crew	80
FLAT	Concrete Flatwork Sub/Crew	80
i LAI	Controle Flatwork Gab/Orew	00

Resource	ID N	lame
----------	------	------

Resource ID	Resource Name	Budgeted Units	
FLAT	Concrete Flatwork Sub/Crew	80	
FLAT	Concrete Flatwork Sub/Crew	80	
FLAT	Concrete Flatwork Sub/Crew	80	
FLAT	Concrete Flatwork Sub/Crew	80	
Subtotal		5768	
CRANE Bridge G	irder Crew		
CRANE	Bridge Girder Crew	296	
CRANE	Bridge Girder Crew	296	
CRANE	Bridge Girder Crew	296	
CRANE	Bridge Girder Crew	296	
CRANE	Bridge Girder Crew	240	
CRANE	Bridge Girder Crew	240	
CRANE	Bridge Girder Crew	240	
CRANE	Bridge Girder Crew	240	
Subtotal		2144	
DRILL Drilled Cai	isson/Shaft Sub/Crew		
DRILL	Drilled Caisson/Shaft Sub/Crew	40	
DRILL	Drilled Caisson/Shaft Sub/Crew	40	
DRILL	Drilled Caisson/Shaft Sub/Crew	40	
DRILL	Drilled Caisson/Shaft Sub/Crew	40	
DRILL	Drilled Caisson/Shaft Sub/Crew	40	
DRILL	Drilled Caisson/Shaft Sub/Crew	40	
DRILL	Drilled Caisson/Shaft Sub/Crew	24	
DRILL	Drilled Caisson/Shaft Sub/Crew	64	
DRILL	Drilled Caisson/Shaft Sub/Crew	32	
DRILL	Drilled Caisson/Shaft Sub/Crew	32	
DRILL	Drilled Caisson/Shaft Sub/Crew	32	
DRILL	Drilled Caisson/Shaft Sub/Crew	32	
DRILL	Drilled Caisson/Shaft Sub/Crew	32	
DRILL	Drilled Caisson/Shaft Sub/Crew	32	
DRILL	Drilled Caisson/Shaft Sub/Crew	48	
DRILL	Drilled Caisson/Shaft Sub/Crew	32	
DRILL	Drilled Caisson/Shaft Sub/Crew	32	
DRILL	Drilled Caisson/Shaft Sub/Crew	32	
DIVILL	Diffica Galosoff Gilait Gab/Ofew	J2	

Resource Name	Budgeted Units
Drilled Caisson/Shaft Sub/Crew	32
Drilled Caisson/Shaft Sub/Crew	32
Drilled Caisson/Shaft Sub/Crew	32
Drilled Caisson/Shaft Sub/Crew	32
Drilled Caisson/Shaft Sub/Crew	32
Drilled Caisson/Shaft Sub/Crew	32
Drilled Caisson/Shaft Sub/Crew	32
Drilled Caisson/Shaft Sub/Crew	32
Drilled Caisson/Shaft Sub/Crew	32
Drilled Caisson/Shaft Sub/Crew	24
Drilled Caisson/Shaft Sub/Crew	24
Drilled Caisson/Shaft Sub/Crew	16
Drilled Caisson/Shaft Sub/Crew	24
Drilled Caisson/Shaft Sub/Crew	24
Drilled Caisson/Shaft Sub/Crew	24
	24
	16
	24
	32
	32
	32
	32
	32
	32
	24
	120
	24
	24
	24
	24
	40
	40
Drilled Caisson/Shaft Sub/Crew	40
Drilled Caisson/Shaft Sub/Crew	56
Drilled Caisson/Shaft Sub/Crew	136
Drilled Caisson/Shaft Sub/Crew	128
Drilled Caisson/Shaft Sub/Crew	128
	Drilled Caisson/Shaft Sub/Crew Drilled Caisson/Shaft Sub/Crew

Resource ID	Resource Name	Budgeted Units
DRILL	Drilled Caisson/Shaft Sub/Crew	56
DRILL	Drilled Caisson/Shaft Sub/Crew	80
DRILL	Drilled Caisson/Shaft Sub/Crew	48
DRILL	Drilled Caisson/Shaft Sub/Crew	80
DRILL	Drilled Caisson/Shaft Sub/Crew	40
DRILL	Drilled Caisson/Shaft Sub/Crew	40
DRILL	Drilled Caisson/Shaft Sub/Crew	40
DRILL	Drilled Caisson/Shaft Sub/Crew	40
DRILL	Drilled Caisson/Shaft Sub/Crew	40
DRILL	Drilled Caisson/Shaft Sub/Crew	40
DRILL	Drilled Caisson/Shaft Sub/Crew	40
DRILL	Drilled Caisson/Shaft Sub/Crew	40
DRILL	Drilled Caisson/Shaft Sub/Crew	40
DRILL	Drilled Caisson/Shaft Sub/Crew	40
DRILL	Drilled Caisson/Shaft Sub/Crew	40
DRILL	Drilled Caisson/Shaft Sub/Crew	40
DRILL	Drilled Caisson/Shaft Sub/Crew	40
DRILL	Drilled Caisson/Shaft Sub/Crew	40
DRILL	Drilled Caisson/Shaft Sub/Crew	40
DRILL	Drilled Caisson/Shaft Sub/Crew	40
DRILL	Drilled Caisson/Shaft Sub/Crew	40
DRILL	Drilled Caisson/Shaft Sub/Crew	40
DRILL	Drilled Caisson/Shaft Sub/Crew	40
DRILL	Drilled Caisson/Shaft Sub/Crew	40
DRILL	Drilled Caisson/Shaft Sub/Crew	40
DRILL	Drilled Caisson/Shaft Sub/Crew	40
DRILL	Drilled Caisson/Shaft Sub/Crew	40
DRILL	Drilled Caisson/Shaft Sub/Crew	40
DRILL	Drilled Caisson/Shaft Sub/Crew	40
DRILL	Drilled Caisson/Shaft Sub/Crew	40
DRILL	Drilled Caisson/Shaft Sub/Crew	40
DRILL	Drilled Caisson/Shaft Sub/Crew	40
DRILL	Drilled Caisson/Shaft Sub/Crew	40
DRILL	Drilled Caisson/Shaft Sub/Crew	40
DRILL	Drilled Caisson/Shaft Sub/Crew	40
DRILL	Drilled Caisson/Shaft Sub/Crew	40
DRILL	Drilled Caisson/Shaft Sub/Crew	40

Resource	ID Name
----------	---------

uice ib Name			
esource ID	Resource Name	Budgeted Units	
DRILL	Drilled Caisson/Shaft Sub/Crew	40	
DRILL	Drilled Caisson/Shaft Sub/Crew	40	
DRILL	Drilled Caisson/Shaft Sub/Crew	40	
DRILL	Drilled Caisson/Shaft Sub/Crew	40	
DRILL	Drilled Caisson/Shaft Sub/Crew	40	
DRILL	Drilled Caisson/Shaft Sub/Crew	40	
DRILL	Drilled Caisson/Shaft Sub/Crew	40	
DRILL	Drilled Caisson/Shaft Sub/Crew	40	
DRILL	Drilled Caisson/Shaft Sub/Crew	40	
DRILL	Drilled Caisson/Shaft Sub/Crew	40	
DRILL	Drilled Caisson/Shaft Sub/Crew	40	
DRILL	Drilled Caisson/Shaft Sub/Crew	40	
DRILL	Drilled Caisson/Shaft Sub/Crew	40	
DRILL	Drilled Caisson/Shaft Sub/Crew	40	
Subtotal		4296	
SUTLY	Shallow Utilities Sub/Crew	32	
SUTLY	Shallow Utilities Sub/Crew	32	
SUTLY	Shallow Utilities Sub/Crew	104	
SUTLY	Shallow Utilities Sub/Crew	80	
SUTLY	Shallow Utilities Sub/Crew	80	
SUTLY	Shallow Utilities Sub/Crew	104	
SUTLY	Shallow Utilities Sub/Crew	8	
SUTLY	Shallow Utilities Sub/Crew	72	
SUTLY	Shallow Utilities Sub/Crew	80	
SUTLY	Shallow Utilities Sub/Crew	16	
SUTLY	Shallow Utilities Sub/Crew	72	
SUTLY	Shallow Utilities Sub/Crew	32	
SUTLY	Shallow Utilities Sub/Crew	32	
SUTLY	Shallow Utilities Sub/Crew	8	
SUTLY	Shallow Utilities Sub/Crew	80	
SUTLY	Shallow Utilities Sub/Crew	48	
SUTLY	Shallow Utilities Sub/Crew	160	
SUTLY	Shallow Utilities Sub/Crew	40	
SUTLY			
SUTLY	Shallow Utilities Sub/Crew Shallow Utilities Sub/Crew	32 48	

Resource ID	Name
-------------	------

Resource ID	Resource Name	Budgeted Units
SUTLY	Shallow Utilities Sub/Crew	32
SUTLY	Shallow Utilities Sub/Crew	120
SUTLY	Shallow Utilities Sub/Crew	40
SUTLY	Shallow Utilities Sub/Crew	48
SUTLY	Shallow Utilities Sub/Crew	40
SUTLY	Shallow Utilities Sub/Crew	32
SUTLY	Shallow Utilities Sub/Crew	32
SUTLY	Shallow Utilities Sub/Crew	72
SUTLY	Shallow Utilities Sub/Crew	80
SUTLY	Shallow Utilities Sub/Crew	72
SUTLY	Shallow Utilities Sub/Crew	80
SUTLY	Shallow Utilities Sub/Crew	16
SUTLY	Shallow Utilities Sub/Crew	8
SUTLY	Shallow Utilities Sub/Crew	120
SUTLY	Shallow Utilities Sub/Crew	8
	Shallow Utilities Sub/Crew	
SUTLY		32
SUTLY	Shallow Utilities Sub/Crew	120
SUTLY	Shallow Utilities Sub/Crew	120
SUTLY	Shallow Utilities Sub/Crew	120
Subtotal		2352
PILE Drive Pile Su	ıb/Crew	
PILE	Drive Pile Sub/Crew	00
PILE		32
	Drive Pile Sub/Crew	32 16
PILE	Drive Pile Sub/Crew Drive Pile Sub/Crew	
		16
PILE	Drive Pile Sub/Crew	16 32
PILE PILE	Drive Pile Sub/Crew Drive Pile Sub/Crew	16 32 16
PILE PILE PILE PILE	Drive Pile Sub/Crew Drive Pile Sub/Crew Drive Pile Sub/Crew Drive Pile Sub/Crew	16 32 16 32 16
PILE PILE PILE PILE	Drive Pile Sub/Crew Drive Pile Sub/Crew Drive Pile Sub/Crew Drive Pile Sub/Crew Drive Pile Sub/Crew	16 32 16 32 16 48
PILE PILE PILE PILE PILE PILE	Drive Pile Sub/Crew Drive Pile Sub/Crew Drive Pile Sub/Crew Drive Pile Sub/Crew Drive Pile Sub/Crew Drive Pile Sub/Crew	16 32 16 32 16 48
PILE PILE PILE PILE PILE PILE PILE	Drive Pile Sub/Crew Drive Pile Sub/Crew Drive Pile Sub/Crew Drive Pile Sub/Crew Drive Pile Sub/Crew Drive Pile Sub/Crew Drive Pile Sub/Crew	16 32 16 32 16 48 48
PILE PILE PILE PILE PILE PILE PILE PILE	Drive Pile Sub/Crew Drive Pile Sub/Crew Drive Pile Sub/Crew Drive Pile Sub/Crew Drive Pile Sub/Crew Drive Pile Sub/Crew Drive Pile Sub/Crew Drive Pile Sub/Crew	16 32 16 32 16 48 48 32
PILE PILE PILE PILE PILE PILE PILE PILE	Drive Pile Sub/Crew Drive Pile Sub/Crew Drive Pile Sub/Crew Drive Pile Sub/Crew Drive Pile Sub/Crew Drive Pile Sub/Crew Drive Pile Sub/Crew Drive Pile Sub/Crew Drive Pile Sub/Crew Drive Pile Sub/Crew	16 32 16 32 16 48 48 32 16 48
PILE PILE PILE PILE PILE PILE PILE PILE	Drive Pile Sub/Crew Drive Pile Sub/Crew Drive Pile Sub/Crew Drive Pile Sub/Crew Drive Pile Sub/Crew Drive Pile Sub/Crew Drive Pile Sub/Crew Drive Pile Sub/Crew Drive Pile Sub/Crew Drive Pile Sub/Crew Drive Pile Sub/Crew	16 32 16 32 16 48 48 32 16 48
PILE PILE PILE PILE PILE PILE PILE PILE	Drive Pile Sub/Crew Drive Pile Sub/Crew Drive Pile Sub/Crew Drive Pile Sub/Crew Drive Pile Sub/Crew Drive Pile Sub/Crew Drive Pile Sub/Crew Drive Pile Sub/Crew Drive Pile Sub/Crew Drive Pile Sub/Crew Drive Pile Sub/Crew Drive Pile Sub/Crew	16 32 16 32 16 48 48 32 16 48 48
PILE PILE PILE PILE PILE PILE PILE PILE	Drive Pile Sub/Crew Drive Pile Sub/Crew Drive Pile Sub/Crew Drive Pile Sub/Crew Drive Pile Sub/Crew Drive Pile Sub/Crew Drive Pile Sub/Crew Drive Pile Sub/Crew Drive Pile Sub/Crew Drive Pile Sub/Crew Drive Pile Sub/Crew	16 32 16 32 16 48 48 32 16 48 48

source ID	Resource Name	Budgeted Units	
PILE	Drive Pile Sub/Crew	16	
PILE	Drive Pile Sub/Crew	16	
PILE	Drive Pile Sub/Crew	32	
PILE	Drive Pile Sub/Crew	32	
PILE	Drive Pile Sub/Crew	16	
PILE	Drive Pile Sub/Crew	32	
PILE	Drive Pile Sub/Crew	16	
PILE	Drive Pile Sub/Crew	16	
PILE	Drive Pile Sub/Crew	32	
PILE	Drive Pile Sub/Crew	48	
PILE	Drive Pile Sub/Crew	48	
PILE	Drive Pile Sub/Crew	48	
PILE	Drive Pile Sub/Crew	48	
PILE	Drive Pile Sub/Crew	40	
PILE	Drive Pile Sub/Crew	40	
PILE	Drive Pile Sub/Crew	40	
PILE	Drive Pile Sub/Crew	40	
PILE	Drive Pile Sub/Crew	40	
PILE	Drive Pile Sub/Crew	40	
Subtotal		1152	
SOIL Soil Nail Cre	ew		
SOIL	Soil Nail Crew	120	
SOIL	Soil Nail Crew	120	
Subtotal		240	
TANGNT Tangent	t Wall Sub/Crew		
TANGNT	Tangent Wall Sub/Crew	128	
Subtotal		128	
SILT Install Temp	Silt Fence / Erosion Control Measure	es - Sub/Crew	
SILT	Install Temp Silt Fence / Erosion Control Measures -	32	
SILT	Install Temp Silt Fence / Erosion Control Measures -	32	
	Install Temp Silt Fence /		

Resource ID Name			
Resource ID	Resource Name	Budgeted Units	
SILT	Install Temp Silt Fence / Erosion Control Measures -	24	
SILT	Install Temp Silt Fence / Erosion Control Measures -	40	
SILT	Install Temp Silt Fence / Erosion Control Measures -	24	
SILT	Install Temp Silt Fence / Erosion Control Measures -	24	
SILT	Install Temp Silt Fence / Erosion Control Measures -	40	
SILT	Install Temp Silt Fence / Erosion Control Measures -	24	
SILT	Install Temp Silt Fence / Erosion Control Measures -	40	
SILT	Install Temp Silt Fence / Erosion Control Measures -	40	
SILT	Install Temp Silt Fence / Erosion Control Measures -	40	
SILT	Install Temp Silt Fence / Erosion Control Measures -	80	
SILT	Install Temp Silt Fence / Erosion Control Measures -	32	
SILT	Install Temp Silt Fence / Erosion Control Measures -	32	
SILT	Install Temp Silt Fence / Erosion Control Measures -	32	
SILT	Install Temp Silt Fence / Erosion Control Measures -	32	
SILT	Install Temp Silt Fence / Erosion Control Measures -	32	
SILT	Install Temp Silt Fence / Erosion Control Measures -	32	
SILT	Install Temp Silt Fence / Erosion Control Measures -	32	
SILT	Install Temp Silt Fence / Erosion Control Measures -	32	
SILT	Install Temp Silt Fence / Erosion Control Measures -	24	
SILT	Install Temp Silt Fence / Erosion Control Measures -	24	
SILT	Install Temp Silt Fence / Erosion Control Measures -	24	
SILT	Install Temp Silt Fence / Erosion Control Measures -	24	
SILT	Install Temp Silt Fence / Erosion Control Measures -	56	
SILT	Install Temp Silt Fence / Erosion Control Measures -	56	
SILT	Install Temp Silt Fence / Erosion Control Measures -	40	
SILT	Install Temp Silt Fence / Erosion Control Measures -	40	

Nesource ib ivanic		
Resource ID	Resource Name	Budgeted Units
SILT	Install Temp Silt Fence / Erosion Control Measures -	40
SILT	Install Temp Silt Fence / Erosion Control Measures -	16
SILT	Install Temp Silt Fence / Erosion Control Measures -	24
SILT	Install Temp Silt Fence / Erosion Control Measures -	40
SILT	Install Temp Silt Fence / Erosion Control Measures -	16
SILT	Install Temp Silt Fence / Erosion Control Measures -	32
SILT	Install Temp Silt Fence / Erosion Control Measures -	16
SILT	Install Temp Silt Fence / Erosion Control Measures -	16
SILT	Install Temp Silt Fence / Erosion Control Measures -	24
SILT	Install Temp Silt Fence / Erosion Control Measures -	16
SILT	Install Temp Silt Fence / Erosion Control Measures -	16
SILT	Install Temp Silt Fence / Erosion Control Measures -	24
SILT	Install Temp Silt Fence / Erosion Control Measures -	16
SILT	Install Temp Silt Fence / Erosion Control Measures -	32
SILT	Install Temp Silt Fence / Erosion Control Measures -	104
SILT	Install Temp Silt Fence / Erosion Control Measures -	16
SILT	Install Temp Silt Fence / Erosion Control Measures -	24
SILT	Install Temp Silt Fence / Erosion Control Measures -	56
SILT	Înstall Temp Silt Fence / Erosion Control Measures -	16
SILT	Install Temp Silt Fence / Erosion Control Measures -	32
SILT	Install Temp Silt Fence / Erosion Control Measures -	16
SILT	Install Temp Silt Fence / Erosion Control Measures -	32
SILT	Install Temp Silt Fence / Erosion Control Measures -	32
SILT	Install Temp Silt Fence / Erosion Control Measures -	16
SILT	Install Temp Silt Fence / Erosion Control Measures -	80
SILT	Install Temp Silt Fence / Erosion Control Measures -	16

Resource ID Name			
Resource ID	Resource Name	Budgeted Units	
SILT	Install Temp Silt Fence / Erosion Control Measures -	16	
SILT	Install Temp Silt Fence / Erosion Control Measures -	24	
SILT	Install Temp Silt Fence / Erosion Control Measures -	16	
SILT	Install Temp Silt Fence / Erosion Control Measures -	32	
SILT	Install Temp Silt Fence / Erosion Control Measures -	16	
SILT	Install Temp Silt Fence / Erosion Control Measures -	32	
SILT	Install Temp Silt Fence / Erosion Control Measures -	16	
SILT	Install Temp Silt Fence / Erosion Control Measures -	24	
SILT	Install Temp Silt Fence / Erosion Control Measures -	56	
SILT	Install Temp Silt Fence / Erosion Control Measures -	16	
SILT	Install Temp Silt Fence / Erosion Control Measures -	24	
SILT	Install Temp Silt Fence / Erosion Control Measures -	40	
SILT	Install Temp Silt Fence / Erosion Control Measures -	80	
SILT	Install Temp Silt Fence / Erosion Control Measures -	56	
SILT	Install Temp Silt Fence / Erosion Control Measures -	104	
SILT	Install Temp Silt Fence / Erosion Control Measures -	16	
SILT	Install Temp Silt Fence / Erosion Control Measures -	16	
SILT	Install Temp Silt Fence / Erosion Control Measures -	32	
SILT	Install Temp Silt Fence / Erosion Control Measures -	72	
SILT	Install Temp Silt Fence / Erosion Control Measures -	80	
SILT	Install Temp Silt Fence / Erosion Control Measures -	16	
SILT	Install Temp Silt Fence / Erosion Control Measures -	72	
SILT	Install Temp Silt Fence / Erosion Control Measures -	32	
SILT	Install Temp Silt Fence / Erosion Control Measures -	32	
SILT	Install Temp Silt Fence / Erosion Control Measures -	16	
SILT	Install Temp Silt Fence / Erosion Control Measures -	40	

Nesource ib ivanic		
Resource ID	Resource Name	Budgeted Units
SILT	Install Temp Silt Fence / Erosion Control Measures -	16
SILT	Install Temp Silt Fence / Erosion Control Measures -	16
SILT	Install Temp Silt Fence / Erosion Control Measures -	40
SILT	Install Temp Silt Fence / Erosion Control Measures -	8
SILT	Install Temp Silt Fence / Erosion Control Measures -	80
SILT	Install Temp Silt Fence / Erosion Control Measures -	80
SILT	Install Temp Silt Fence / Erosion Control Measures -	48
SILT	Install Temp Silt Fence / Erosion Control Measures -	48
SILT	Install Temp Silt Fence / Erosion Control Measures -	160
SILT	Install Temp Silt Fence / Erosion Control Measures -	16
SILT	Install Temp Silt Fence / Erosion Control Measures -	64
SILT	Install Temp Silt Fence / Erosion Control Measures -	32
SILT	Install Temp Silt Fence / Erosion Control Measures -	48
SILT	Install Temp Silt Fence / Erosion Control Measures -	32
SILT	Install Temp Silt Fence / Erosion Control Measures -	80
SILT	Install Temp Silt Fence / Erosion Control Measures -	32
SILT	Install Temp Silt Fence / Erosion Control Measures -	48
SILT	Install Temp Silt Fence / Erosion Control Measures -	40
SILT	Install Temp Silt Fence / Erosion Control Measures -	32
SILT	Install Temp Silt Fence / Erosion Control Measures -	32
SILT	Install Temp Silt Fence / Erosion Control Measures -	40
SILT	Install Temp Silt Fence / Erosion Control Measures -	80
SILT	Install Temp Silt Fence / Erosion Control Measures -	72
SILT	Install Temp Silt Fence / Erosion Control Measures -	80
SILT	Install Temp Silt Fence / Erosion Control Measures -	16
SILT	Install Temp Silt Fence / Erosion Control Measures -	8

Resource ID Name			
Resource ID	Resource Name	Budgeted Units	
SILT	Install Temp Silt Fence / Erosion Control Measures -	80	
SILT	Install Temp Silt Fence / Erosion Control Measures -	8	
SILT	Install Temp Silt Fence / Erosion Control Measures -	32	
SILT	Install Temp Silt Fence / Erosion Control Measures -	16	
SILT	Install Temp Silt Fence / Erosion Control Measures -	32	
SILT	Install Temp Silt Fence / Erosion Control Measures -	40	
SILT	Install Temp Silt Fence / Erosion Control Measures -	80	
SILT	Install Temp Silt Fence / Erosion Control Measures -	16	
SILT	Install Temp Silt Fence / Erosion Control Measures -	32	
SILT	Install Temp Silt Fence / Erosion Control Measures -	16	
SILT	Install Temp Silt Fence / Erosion Control Measures -	32	
SILT	Install Temp Silt Fence / Erosion Control Measures -	16	
SILT	Install Temp Silt Fence / Erosion Control Measures -	16	
SILT	Install Temp Silt Fence / Erosion Control Measures -	16	
SILT	Install Temp Silt Fence / Erosion Control Measures -	16	
SILT	Install Temp Silt Fence / Erosion Control Measures -	16	
SILT	Install Temp Silt Fence / Erosion Control Measures -	8	
SILT	Install Temp Silt Fence / Erosion Control Measures -	16	
SILT	Install Temp Silt Fence / Erosion Control Measures -	32	
SILT	Install Temp Silt Fence / Erosion Control Measures -	16	
SILT	Install Temp Silt Fence / Erosion Control Measures -	16	
SILT	Install Temp Silt Fence / Erosion Control Measures -	16	
SILT	Install Temp Silt Fence / Erosion Control Measures -	16	
SILT	Install Temp Silt Fence / Erosion Control Measures -	16	
SILT	Install Temp Silt Fence / Erosion Control Measures -	16	
SILT	Install Temp Silt Fence / Erosion Control Measures -	16	

Resource ID Name

Resource ID Name			
Resource ID	Resource Name	Budgeted Units	
SILT	Install Temp Silt Fence / Erosion Control Measures -	16	
SILT	Install Temp Silt Fence / Erosion Control Measures -	16	
SILT	Install Temp Silt Fence / Erosion Control Measures -	32	
SILT	Install Temp Silt Fence / Erosion Control Measures -	40	
SILT	Install Temp Silt Fence / Erosion Control Measures -	16	
SILT	Install Temp Silt Fence / Erosion Control Measures -	32	
SILT	Install Temp Silt Fence / Erosion Control Measures -	16	
SILT	Install Temp Silt Fence / Erosion Control Measures -	32	
SILT	Install Temp Silt Fence / Erosion Control Measures -	40	
SILT	Install Temp Silt Fence / Erosion Control Measures -	16	
SILT	Install Temp Silt Fence / Erosion Control Measures -	32	
SILT	Install Temp Silt Fence / Erosion Control Measures -	32	
SILT	Install Temp Silt Fence / Erosion Control Measures -	32	
SILT	Install Temp Silt Fence / Erosion Control Measures -	8	
SILT	Install Temp Silt Fence / Erosion Control Measures -	32	
SILT	Install Temp Silt Fence / Erosion Control Measures -	32	
SILT	Install Temp Silt Fence / Erosion Control Measures -	32	
SILT	Install Temp Silt Fence / Erosion Control Measures -	32	
SILT	Install Temp Silt Fence / Erosion Control Measures -	32	
SILT	Install Temp Silt Fence / Erosion Control Measures -	32	
SILT	Install Temp Silt Fence / Erosion Control Measures -	8	
SILT	Install Temp Silt Fence / Erosion Control Measures -	24	
SILT	Install Temp Silt Fence / Erosion Control Measures -	24	
SILT	Install Temp Silt Fence / Erosion Control Measures -	24	
SILT	Install Temp Silt Fence / Erosion Control Measures -	40	

Subtotal 5304

Resource ID	Resource Name	Budgeted Units	
SHORE Temp Sh	oring Crew		
SHORE	Temp Shoring Crew	40	
SHORE	Temp Shoring Crew	40	
SHORE	Temp Shoring Crew	32	
SHORE	Temp Shoring Crew	32	
SHORE	Temp Shoring Crew	24	
SHORE	Temp Shoring Crew	24	
SHORE	Temp Shoring Crew	64	
SHORE	Temp Shoring Crew	64	
SHORE	Temp Shoring Crew	24	
SHORE	Temp Shoring Crew	24	
SHORE	Temp Shoring Crew	24	
SHORE	Temp Shoring Crew	24	
SHORE	Temp Shoring Crew	64	
SHORE	Temp Shoring Crew	160	
SHORE	Temp Shoring Crew	40	
SHORE	Temp Shoring Crew	40	
SHORE	Temp Shoring Crew	16	
SHORE	Temp Shoring Crew	16	
SHORE	Temp Shoring Crew	16	
SHORE	Temp Shoring Crew	16	
SHORE	Temp Shoring Crew	208	
SHORE	Temp Shoring Crew	16	
SHORE	Temp Shoring Crew	144	
SHORE	Temp Shoring Crew	160	
SHORE	Temp Shoring Crew	32	
SHORE	Temp Shoring Crew	64	
SHORE	Temp Shoring Crew	24	
SHORE	Temp Shoring Crew	64	
SHORE	Temp Shoring Crew	24	
SHORE	Temp Shoring Crew	16	
SHORE	Temp Shoring Crew	32	
SHORE	Temp Shoring Crew	32	
SHORE	Temp Shoring Crew	32	
SHORE	Temp Shoring Crew	32	
SHORE	Temp Shoring Crew	32	

Resource ID	Name
-------------	------

esource ID	Resource Name	Budgeted Units	
SHORE	Temp Shoring Crew	32	
SHORE	Temp Shoring Crew	16	
SHORE	Temp Shoring Crew	32	
SHORE	Temp Shoring Crew	32	
SHORE	Temp Shoring Crew	32	
SHORE	Temp Shoring Crew	136	
SHORE	Temp Shoring Crew	120	
SHORE	Temp Shoring Crew	320	
SHORE	Temp Shoring Crew	64	
SHORE	Temp Shoring Crew	96	
SHORE	Temp Shoring Crew	64	
SHORE	Temp Shoring Crew	80	
SHORE	Temp Shoring Crew	64	
SHORE	Temp Shoring Crew	64	
SHORE	Temp Shoring Crew	144	
SHORE	Temp Shoring Crew	160	
SHORE	Temp Shoring Crew	32	
SHORE	Temp Shoring Crew	16	
SHORE	Temp Shoring Crew	16	
SHORE	Temp Shoring Crew	64	
SHORE	Temp Shoring Crew	32	
SHORE	Temp Shoring Crew	32	
SHORE	Temp Shoring Crew	40	
SHORE	Temp Shoring Crew	40	
SHORE	Temp Shoring Crew	40	
SHORE	Temp Shoring Crew	40	
SHORE	Temp Shoring Crew	40	
SHORE	Temp Shoring Crew	40	
SHORE	Temp Shoring Crew	40	
Subtotal		3624	
MOT Maintanenc	ee of Traffic Crew/Sub		
MOT	Maintanence of Traffic Crew/Sub	8	
MOT	Maintanence of Traffic Crew/Sub	8	
MOT	Maintanence of Traffic Crew/Sub	8	

Resource ID	Resource Name	Budgeted Units	
MOT	Maintanence of Traffic Crew/Sub	8	
MOT	Maintanence of Traffic Crew/Sub	160	
MOT	Maintanence of Traffic Crew/Sub	160	
MOT	Maintanence of Traffic Crew/Sub	8	
MOT	Maintanence of Traffic Crew/Sub	8	
MOT	Maintanence of Traffic Crew/Sub	8	
MOT	Maintanence of Traffic Crew/Sub	120	
MOT	Maintanence of Traffic Crew/Sub	120	
MOT	Maintanence of Traffic Crew/Sub	120	
MOT	Maintanence of Traffic Crew/Sub	120	
MOT	Maintanence of Traffic Crew/Sub	104	
MOT	Maintanence of Traffic Crew/Sub	120	
MOT	Maintanence of Traffic Crew/Sub	120	
MOT	Maintanence of Traffic Crew/Sub	120	
MOT	Maintanence of Traffic Crew/Sub	120	
MOT	Maintanence of Traffic Crew/Sub	104	
MOT	Maintanence of Traffic Crew/Sub	104	
MOT	Maintanence of Traffic Crew/Sub	104	
MOT	Maintanence of Traffic Crew/Sub	8	
MOT	Maintanence of Traffic Crew/Sub	8	
MOT	Maintanence of Traffic Crew/Sub	8	
MOT	Maintanence of Traffic Crew/Sub	8	
MOT	Maintanence of Traffic Crew/Sub	8	
MOT	Maintanence of Traffic Crew/Sub	8	
MOT	Maintanence of Traffic Crew/Sub	8	
MOT	Maintanence of Traffic Crew/Sub	8	

Resour	rce ID	Resource Name	Budgeted Units	
	МОТ	Maintanence of Traffic Crew/Sub	8	
Sub	total		1824	
BAS	SE Aggregate Base	e Course Crew		
	BASE	Aggregate Base Course Crew	120	
	BASE	Aggregate Base Course Crew	120	
	BASE	Aggregate Base Course Crew	24	
	BASE	Aggregate Base Course Crew	24	
	BASE	Aggregate Base Course Crew	120	
	BASE	Aggregate Base Course Crew	120	
	BASE	Aggregate Base Course Crew	120	
	BASE	Aggregate Base Course Crew	120	
	BASE	Aggregate Base Course Crew	120	
	BASE	Aggregate Base Course Crew	120	
	BASE	Aggregate Base Course Crew	120	
	BASE	Aggregate Base Course Crew	120	
	BASE	Aggregate Base Course Crew	64	
	BASE	Aggregate Base Course Crew	120	
	BASE	Aggregate Base Course Crew	120	
	BASE	Aggregate Base Course Crew	120	
	BASE	Aggregate Base Course Crew	120	
	BASE	Aggregate Base Course Crew	128	
	BASE	Aggregate Base Course Crew	120	
	BASE	Aggregate Base Course Crew	120	
	BASE	Aggregate Base Course Crew	120	
	BASE	Aggregate Base Course Crew	120	
	BASE	Aggregate Base Course Crew	128	
	BASE	Aggregate Base Course Crew	128	
	BASE	Aggregate Base Course Crew	128	
	BASE	Aggregate Base Course Crew	160	
	BASE	Aggregate Base Course Crew	160	
	BASE	Aggregate Base Course Crew	160	
	BASE	Aggregate Base Course Crew	160	
	BASE	Aggregate Base Course Crew	120	
	BASE	Aggregate Base Course Crew	120	
	BASE	Aggregate Base Course Crew	64	

Resource ID	Resource Name	Budgeted Units
BASE	Aggregate Base Course Crew	240
BASE	Aggregate Base Course Crew	240
BASE	Aggregate Base Course Crew	80
BASE	Aggregate Base Course Crew	32
BASE	Aggregate Base Course Crew	64
BASE	Aggregate Base Course Crew	64
BASE	Aggregate Base Course Crew	40
BASE	Aggregate Base Course Crew	32
BASE	Aggregate Base Course Crew	104
BASE	Aggregate Base Course Crew	32
BASE	Aggregate Base Course Crew	160
BASE	Aggregate Base Course Crew	120
BASE	Aggregate Base Course Crew	120
BASE	Aggregate Base Course Crew	120
BASE	Aggregate Base Course Crew	80
BASE	Aggregate Base Course Crew	40
BASE	Aggregate Base Course Crew	80
BASE	Aggregate Base Course Crew	120
BASE	Aggregate Base Course Crew	64
BASE	Aggregate Base Course Crew	64
BASE	Aggregate Base Course Crew	160
BASE	Aggregate Base Course Crew	80
BASE	Aggregate Base Course Crew	16
BASE	Aggregate Base Course Crew	80
BASE	Aggregate Base Course Crew	16
BASE	Aggregate Base Course Crew	80
BASE	Aggregate Base Course Crew	80
BASE	Aggregate Base Course Crew	160
BASE	Aggregate Base Course Crew Aggregate Base Course Crew	100
BASE	Aggregate Base Course Crew Aggregate Base Course Crew	8
BASE	Aggregate Base Course Crew	120
BASE	Aggregate Base Course Crew	72
BASE	Aggregate Base Course Crew	80
BASE	Aggregate Base Course Crew	16
BASE	Aggregate Base Course Crew	72
BASE	Aggregate Base Course Crew	24
BASE	Aggregate Base Course Crew	32

Resource ID Name		
Resource ID	Resource Name	Budgeted Units
BASE	Aggregate Base Course Crew	80
BASE	Aggregate Base Course Crew	8
BASE	Aggregate Base Course Crew	16
BASE	Aggregate Base Course Crew	16
BASE	Aggregate Base Course Crew	16
BASE	Aggregate Base Course Crew	16
BASE	Aggregate Base Course Crew	16
BASE	Aggregate Base Course Crew	16
BASE	Aggregate Base Course Crew	8
BASE	Aggregate Base Course Crew	16
BASE	Aggregate Base Course Crew	16
BASE	Aggregate Base Course Crew	32
BASE	Aggregate Base Course Crew	80
BASE	Aggregate Base Course Crew	8
BASE	Aggregate Base Course Crew	80
BASE	Aggregate Base Course Crew	80
BASE	Aggregate Base Course Crew	48
BASE	Aggregate Base Course Crew	48
BASE	Aggregate Base Course Crew	160
BASE	Aggregate Base Course Crew	40
BASE	Aggregate Base Course Crew	120
BASE	Aggregate Base Course Crew	32
BASE	Aggregate Base Course Crew	48
BASE	Aggregate Base Course Crew	32
BASE	Aggregate Base Course Crew	120
BASE	Aggregate Base Course Crew	32
BASE	• • •	32 48
	Aggregate Base Course Crew	
BASE	Aggregate Base Course Crew	40
BASE	Aggregate Base Course Crew	32
BASE	Aggregate Base Course Crew	32
BASE	Aggregate Base Course Crew	72
BASE	Aggregate Base Course Crew	80
BASE	Aggregate Base Course Crew	72
BASE	Aggregate Base Course Crew	80
BASE	Aggregate Base Course Crew	16
BASE	Aggregate Base Course Crew	8
BASE	Aggregate Base Course Crew	120

Resource ID Name		
Resource ID	Resource Name	Budgeted Units
BASE	Aggregate Base Course Crew	8
BASE	Aggregate Base Course Crew	32
BASE	Aggregate Base Course Crew	120
BASE	Aggregate Base Course Crew	40
BASE	Aggregate Base Course Crew	40
BASE	Aggregate Base Course Crew	96
BASE	Aggregate Base Course Crew	80
BASE	Aggregate Base Course Crew	40
BASE	Aggregate Base Course Crew	40
BASE	Aggregate Base Course Crew	40
BASE	Aggregate Base Course Crew	120
BASE	Aggregate Base Course Crew	40
BASE	Aggregate Base Course Crew	40
BASE	Aggregate Base Course Crew	40
BASE	Aggregate Base Course Crew	40
BASE	Aggregate Base Course Crew Aggregate Base Course Crew	40 120
BASE	Aggregate Base Course Crew Aggregate Base Course Crew	120
	•••	
BASE	Aggregate Base Course Crew	120
BASE	Aggregate Base Course Crew	120
BASE	Aggregate Base Course Crew	120
BASE	Aggregate Base Course Crew	120
BASE	Aggregate Base Course Crew	24
BASE	Aggregate Base Course Crew	120
BASE	Aggregate Base Course Crew	120
BASE	Aggregate Base Course Crew	120
BASE	Aggregate Base Course Crew	120
BASE	Aggregate Base Course Crew	24
BASE	Aggregate Base Course Crew	24
BASE	Aggregate Base Course Crew	32
BASE	Aggregate Base Course Crew	120
BASE	Aggregate Base Course Crew	120
BASE	Aggregate Base Course Crew	24
BASE	Aggregate Base Course Crew	24
BASE	Aggregate Base Course Crew	64
BASE	Aggregate Base Course Crew	64
BASE	Aggregate Base Course Crew	64
BASE	Aggregate Base Course Crew	64
	00 0 11 11 11 11	

Resource ID	Resource Name	Budgeted Units	
BASE	Aggregate Base Course Crew	80	
BASE	Aggregate Base Course Crew	80	
Subtotal		11432	
REBAR Rebar Tie Sub)		
REBAR	Rebar Tie Sub	344	
REBAR	Rebar Tie Sub	344	
REBAR	Rebar Tie Sub	256	
REBAR	Rebar Tie Sub	256	
Subtotal		1200	
PNT Paint Crew/Sub			
PNT	Paint Crew/Sub	32	
PNT	Paint Crew/Sub	32	
PNT	Paint Crew/Sub	32	
PNT	Paint Crew/Sub	48	
PNT	Paint Crew/Sub	32	
PNT	Paint Crew/Sub	32	
PNT	Paint Crew/Sub	24	
PNT	Paint Crew/Sub	24	
PNT	Paint Crew/Sub	24	
PNT	Paint Crew/Sub	32	
PNT	Paint Crew/Sub	104	
PNT	Paint Crew/Sub	80	
PNT	Paint Crew/Sub	80	
PNT	Paint Crew/Sub	104	
PNT	Paint Crew/Sub	8	
PNT	Paint Crew/Sub	72	
PNT	Paint Crew/Sub	80	
PNT	Paint Crew/Sub	16	
PNT	Paint Crew/Sub	72	
PNT	Paint Crew/Sub	24	
PNT	Paint Crew/Sub	32	
PNT	Paint Crew/Sub	24	
PNT	Paint Crew/Sub	8	
PNT	Paint Crew/Sub	80	

esource ID	Resource Name	Budgeted Units	
PNT	Paint Crew/Sub	80	
PNT	Paint Crew/Sub	48	
PNT	Paint Crew/Sub	48	
PNT	Paint Crew/Sub	160	
PNT	Paint Crew/Sub	40	
PNT	Paint Crew/Sub	32	
PNT	Paint Crew/Sub	48	
PNT	Paint Crew/Sub	32	
PNT	Paint Crew/Sub	80	
PNT	Paint Crew/Sub	32	
PNT	Paint Crew/Sub	48	
PNT	Paint Crew/Sub	40	
PNT	Paint Crew/Sub	32	
PNT	Paint Crew/Sub	32	
PNT	Paint Crew/Sub	72	
PNT	Paint Crew/Sub	80	
PNT	Paint Crew/Sub	72	
PNT	Paint Crew/Sub	16	
PNT	Paint Crew/Sub	8	
PNT	Paint Crew/Sub	80	
PNT	Paint Crew/Sub	8	
PNT	Paint Crew/Sub	32	
PNT	Paint Crew/Sub	80	
PNT	Paint Crew/Sub	80	
PNT	Paint Crew/Sub	80	
PNT	Paint Crew/Sub	32	
PNT	Paint Crew/Sub	32	
Subtotal		2520	
MECH Mechanic	al/Ventilation Crew/Sub		
MECH	Mechanical/Ventilation Crew/Sub	64	
MECH	Mechanical/Ventilation Crew/Sub	32	
MECH	Mechanical/Ventilation Crew/Sub	64	
MECH	Mechanical/Ventilation Crew/Sub	32	
MECH	Mechanical/Ventilation Crew/Sub	208	

Resource ID	Resource Name	Budgeted Units	
MECH	Mechanical/Ventilation Crew/Sub	104	
MECH	Mechanical/Ventilation Crew/Sub	208	
MECH	Mechanical/Ventilation Crew/Sub	104	
MECH	Mechanical/Ventilation Crew/Sub	16	
MECH	Mechanical/Ventilation Crew/Sub	8	
MECH	Mechanical/Ventilation Crew/Sub	144	
MECH	Mechanical/Ventilation Crew/Sub	72	
MECH	Mechanical/Ventilation Crew/Sub	160	
MECH	Mechanical/Ventilation Crew/Sub	80	
MECH	Mechanical/Ventilation Crew/Sub	32	
MECH	Mechanical/Ventilation Crew/Sub	48	
MECH	Mechanical/Ventilation Crew/Sub	144	
MECH	Mechanical/Ventilation Crew/Sub	72	
MECH	Mechanical/Ventilation Crew/Sub	64	
MECH	Mechanical/Ventilation Crew/Sub	32	
MECH	Mechanical/Ventilation Crew/Sub	64	
MECH	Mechanical/Ventilation Crew/Sub	32	
MECH	Mechanical/Ventilation Crew/Sub	40	
MECH	Mechanical/Ventilation Crew/Sub	640	
MECH	Mechanical/Ventilation Crew/Sub	16	
MECH	Mechanical/Ventilation Crew/Sub	8	
MECH	Mechanical/Ventilation Crew/Sub	88	
MECH	Mechanical/Ventilation Crew/Sub	280	
MECH	Mechanical/Ventilation Crew/Sub	280	
MECH	Mechanical/Ventilation Crew/Sub	136	
MECH	Mechanical/Ventilation Crew/Sub	136	

Resource ID	Resource Name	Budgeted Units	
MECH	Mechanical/Ventilation Crew/Sub	136	
MECH	Mechanical/Ventilation Crew/Sub	280	
MECH	Mechanical/Ventilation Crew/Sub	136	
MECH	Mechanical/Ventilation Crew/Sub	136	
MECH	Mechanical/Ventilation Crew/Sub	136	
MECH	Mechanical/Ventilation Crew/Sub	88	
MECH	Mechanical/Ventilation Crew/Sub	280	
MECH	Mechanical/Ventilation Crew/Sub	80	
MECH	Mechanical/Ventilation Crew/Sub	208	
MECH	Mechanical/Ventilation Crew/Sub	208	
MECH	Mechanical/Ventilation Crew/Sub	120	
MECH	Mechanical/Ventilation Crew/Sub	120	
MECH	Mechanical/Ventilation Crew/Sub	120	
MECH	Mechanical/Ventilation Crew/Sub	120	
MECH	Mechanical/Ventilation Crew/Sub	80	
MECH	Mechanical/Ventilation Crew/Sub	208	
MECH	Mechanical/Ventilation Crew/Sub	208	
MECH	Mechanical/Ventilation Crew/Sub	120	
MECH	Mechanical/Ventilation Crew/Sub	120	
MECH	Mechanical/Ventilation Crew/Sub	320	
MECH	Mechanical/Ventilation Crew/Sub	160	
MECH	Mechanical/Ventilation Crew/Sub	80	
MECH	Mechanical/Ventilation Crew/Sub	40	
MECH	Mechanical/Ventilation Crew/Sub	64	
MECH	Mechanical/Ventilation Crew/Sub	88	
MECH	Mechanical/Ventilation Crew/Sub	96	

Resource ID	Resource Name	Budgeted Units	
MECH	Mechanical/Ventilation Crew/Sub	48	
MECH	Mechanical/Ventilation Crew/Sub	64	
MECH	Mechanical/Ventilation Crew/Sub	32	
MECH	Mechanical/Ventilation Crew/Sub	64	
MECH	Mechanical/Ventilation Crew/Sub	88	
MECH	Mechanical/Ventilation Crew/Sub	96	
MECH	Mechanical/Ventilation Crew/Sub	48	
MECH	Mechanical/Ventilation Crew/Sub	80	
MECH	Mechanical/Ventilation Crew/Sub	40	
MECH	Mechanical/Ventilation Crew/Sub	64	
MECH	Mechanical/Ventilation Crew/Sub	32	
MECH	Mechanical/Ventilation Crew/Sub	64	
MECH	Mechanical/Ventilation Crew/Sub	32	
MECH	Mechanical/Ventilation Crew/Sub	144	
MECH	Mechanical/Ventilation Crew/Sub	72	
MECH	Mechanical/Ventilation Crew/Sub	160	
MECH	Mechanical/Ventilation Crew/Sub	80	
MECH	Mechanical/Ventilation Crew/Sub	144	
MECH	Mechanical/Ventilation Crew/Sub	72	
MECH	Mechanical/Ventilation Crew/Sub	32	
MECH	Mechanical/Ventilation Crew/Sub	48	
MECH	Mechanical/Ventilation Crew/Sub	16	
MECH	Mechanical/Ventilation Crew/Sub	8	
MECH	Mechanical/Ventilation Crew/Sub	16	
MECH	Mechanical/Ventilation Crew/Sub	8	
MECH	Mechanical/Ventilation Crew/Sub	64	

MECH Subtotal ubtotal	Mechanical/Ventilation Crew/Sub	88 8864	
ubtotal		8864	
CN SOLIADS Control		132400	
SN SQUADS Central	70 Design Squads		
B Bridge Structure	s		
В	Bridge Structures	280	
В	Bridge Structures	1744	
В	Bridge Structures	968	
В	Bridge Structures	1704	
В	Bridge Structures	560	
В	Bridge Structures	400	
В	Bridge Structures	2104	
Subtotal		7760	
M Maintenance of 1	Traffia		
M Mannenance of	Maintenance of Traffic	304	
M	Maintenance of Traffic	376	
М	Maintenance of Traffic	304	
М	Maintenance of Traffic	384	
М	Maintenance of Traffic	384	
М	Maintenance of Traffic	304	
М	Maintenance of Traffic	376	
М	Maintenance of Traffic	304	
М	Maintenance of Traffic	384	
М	Maintenance of Traffic	304	
М	Maintenance of Traffic	384	
М	Maintenance of Traffic	304	
М	Maintenance of Traffic	304	
М	Maintenance of Traffic	384	
Subtotal		4800	
P-1 Roadway Pave	ments Roadway Pavements	280	

Resource ID	Resource Name	Budgeted Units	
P-1	Roadway Pavements	384	
Subtotal		664	
W Retaining Wa	II Structures		
W	Retaining Wall Structures	392	
W	Retaining Wall Structures	712	
W	Retaining Wall Structures	264	
W	Retaining Wall Structures	320	
W	Retaining Wall Structures	392	
W	Retaining Wall Structures	712	
W	Retaining Wall Structures	264	
W	Retaining Wall Structures	320	
W	Retaining Wall Structures	392	
W	Retaining Wall Structures	712	
W	Retaining Wall Structures	264	
W	Retaining Wall Structures	320	
W	Retaining Wall Structures	392	
W	Retaining Wall Structures	712	
W	Retaining Wall Structures	264	
W	Retaining Wall Structures	320	
W	Retaining Wall Structures	264	
W	Retaining Wall Structures	320	
W	Retaining Wall Structures	392	
W	Retaining Wall Structures	712	
W	Retaining Wall Structures	264	
W	Retaining Wall Structures	560	
W	Retaining Wall Structures	392	
W	Retaining Wall Structures	712	
W	Retaining Wall Structures	712	
W	Retaining Wall Structures	264	
W	Retaining Wall Structures	320	
W	Retaining Wall Structures	392	
W	Retaining Wall Structures	712	
W	Retaining Wall Structures	264	
W	Retaining Wall Structures	560	
W	Retaining Wall Structures	392	
W	Retaining Wall Structures	392	

Resource ID Name		
Resource ID	Resource Name	Budgeted Units
W	Retaining Wall Structures	712
W	Retaining Wall Structures	264
W	Retaining Wall Structures	560
W	Retaining Wall Structures	392
W	Retaining Wall Structures	712
W	Retaining Wall Structures	264
W	Retaining Wall Structures	320
W	Retaining Wall Structures	392
W	Retaining Wall Structures	712
W	Retaining Wall Structures	264
W	Retaining Wall Structures	320
W	Retaining Wall Structures	392
W	Retaining Wall Structures	712
W	Retaining Wall Structures	264
W	Retaining Wall Structures	320
W	Retaining Wall Structures	320
W	Retaining Wall Structures	392
W	Retaining Wall Structures	712
W	Retaining Wall Structures	264
W	Retaining Wall Structures	392
W	Retaining Wall Structures	712
W	Retaining Wall Structures	264
W	Retaining Wall Structures	560
W	Retaining Wall Structures	392
W	Retaining Wall Structures	712
W	Retaining Wall Structures	264
W	Retaining Wall Structures	320
W	Retaining Wall Structures	392
W	Retaining Wall Structures	712
W	Retaining Wall Structures	264
W	Retaining Wall Structures	320
W	Retaining Wall Structures	320 392
W	•	712
W	Retaining Wall Structures	712 264
W	Retaining Wall Structures	320
	Retaining Wall Structures	
W	Retaining Wall Structures	392 712
W	Retaining Wall Structures	712

Resource ID Name		
Resource ID	Resource Name	Budgeted Units
W	Retaining Wall Structures	264
W	Retaining Wall Structures	320
W	Retaining Wall Structures	392
W	Retaining Wall Structures	712
W	Retaining Wall Structures	264
W	Retaining Wall Structures	320
W	Retaining Wall Structures	392
W	Retaining Wall Structures	712
W	Retaining Wall Structures	264
W	Retaining Wall Structures	320
W	Retaining Wall Structures	392
W	Retaining Wall Structures	712
W	Retaining Wall Structures	264
W	Retaining Wall Structures	320
W	Retaining Wall Structures	392
W	Retaining Wall Structures	456
W	Retaining Wall Structures	264
W	Retaining Wall Structures	432
W	Retaining Wall Structures	392
W	Retaining Wall Structures	456
W	Retaining Wall Structures	264
W	Retaining Wall Structures	320
W	Retaining Wall Structures	392
W	Retaining Wall Structures	480
W	Retaining Wall Structures	264
W	Retaining Wall Structures	432
W	Retaining Wall Structures	392
W	Retaining Wall Structures	456
W	Retaining Wall Structures	264
W	Retaining Wall Structures	432
W	Retaining Wall Structures	392
W	Retaining Wall Structures	456
W	Retaining Wall Structures	264
W	Retaining Wall Structures	432
W	Retaining Wall Structures	432
W	Retaining Wall Structures	392
W	Retaining Wall Structures	456
v v	Metalling Wall Structures	400

Resource ID Name		
Resource ID	Resource Name	Budgeted Units
W	Retaining Wall Structures	264
W	Retaining Wall Structures	400
W	Retaining Wall Structures	392
W	Retaining Wall Structures	496
W	Retaining Wall Structures	344
W	Retaining Wall Structures	264
W	Retaining Wall Structures	432
W	Retaining Wall Structures	392
W	Retaining Wall Structures	456
W	Retaining Wall Structures	392
W	Retaining Wall Structures	456
W	Retaining Wall Structures	264
W	Retaining Wall Structures	432
W	Retaining Wall Structures	392
W	Retaining Wall Structures	456
W	Retaining Wall Structures	264
W	Retaining Wall Structures	432
W	Retaining Wall Structures	392
W	Retaining Wall Structures	456
W	Retaining Wall Structures	264
W	Retaining Wall Structures	432
W	Retaining Wall Structures	392
W	Retaining Wall Structures	456
W	Retaining Wall Structures	264
W	Retaining Wall Structures	320
W	Retaining Wall Structures	392
W	Retaining Wall Structures	456
W	Retaining Wall Structures	264
W	Retaining Wall Structures	776
W	Retaining Wall Structures	392
W	Retaining Wall Structures	456
W	Retaining Wall Structures	264
W	Retaining Wall Structures	320
W	Retaining Wall Structures	392
W	Retaining Wall Structures	456
W	Retaining Wall Structures	264
W	Retaining Wall Structures	320
V V	retaining wan on detailes	320

Resource ID Name		
Resource ID	Resource Name	Budgeted Units
W	Retaining Wall Structures	392
W	Retaining Wall Structures	456
W	Retaining Wall Structures	264
W	Retaining Wall Structures	432
W	Retaining Wall Structures	392
W	Retaining Wall Structures	456
W	Retaining Wall Structures	264
W	Retaining Wall Structures	320
W	Retaining Wall Structures	392
W	Retaining Wall Structures	456
W	Retaining Wall Structures	264
W	Retaining Wall Structures	320
W	Retaining Wall Structures	392
W	Retaining Wall Structures	456
W	Retaining Wall Structures	264
W	Retaining Wall Structures	320
W	Retaining Wall Structures	392
W	Retaining Wall Structures	496
W	Retaining Wall Structures	344
W	Retaining Wall Structures	400
W	Retaining Wall Structures	392
W	Retaining Wall Structures	496
W	Retaining Wall Structures	344
W	Retaining Wall Structures	400
W	Retaining Wall Structures	392
W	Retaining Wall Structures	496
W	Retaining Wall Structures	344
W	Retaining Wall Structures	400
W	Retaining Wall Structures	392
W	Retaining Wall Structures	496
W	Retaining Wall Structures	344
W	Retaining Wall Structures	400
W	Retaining Wall Structures	392
W	Retaining Wall Structures	456
W	Retaining Wall Structures	264
W	Retaining Wall Structures	320
W	Retaining Wall Structures	392
vV	Retaining Wall Structures	392

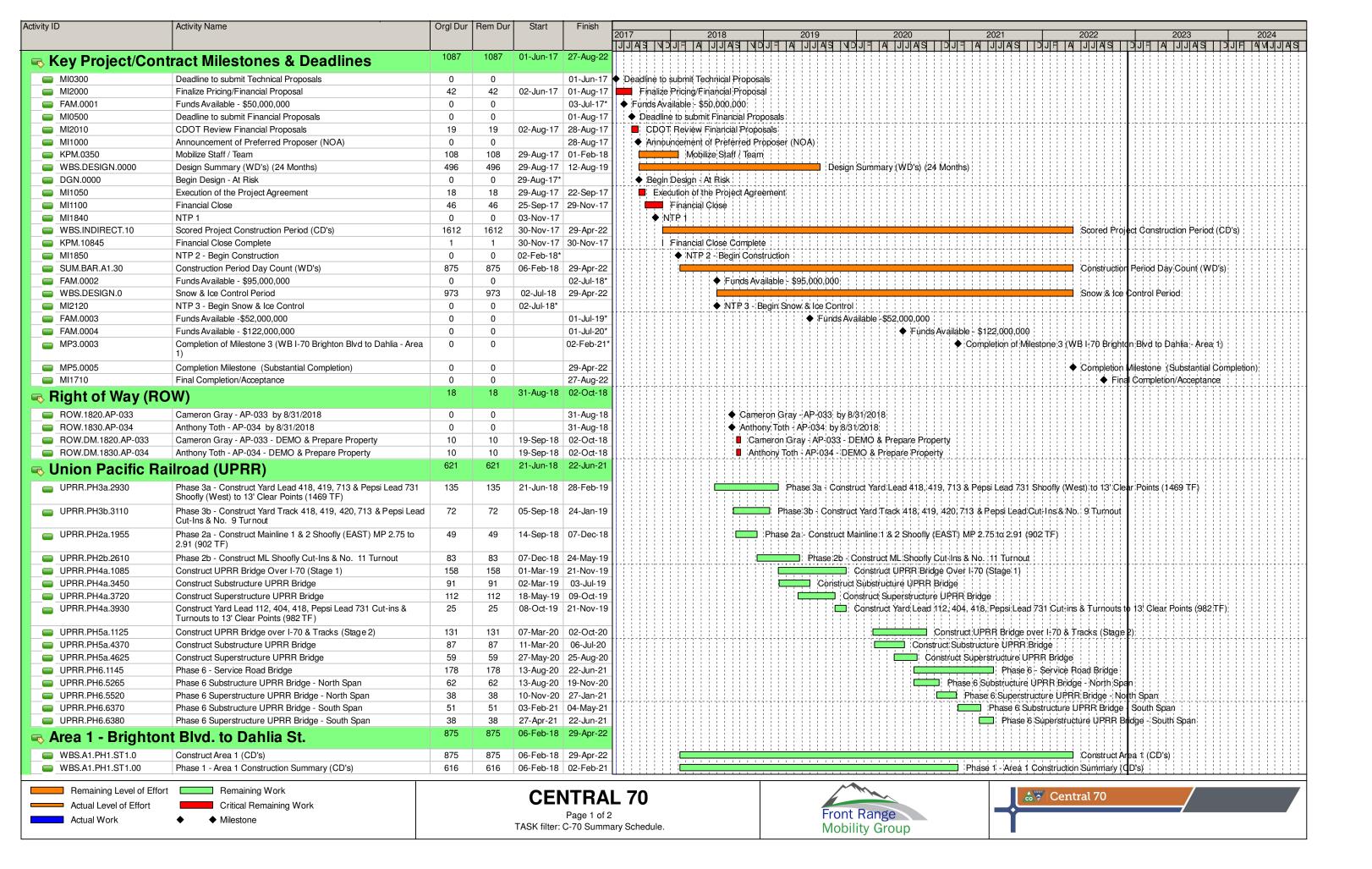
Resource ID	Resource Name	Budgeted Units	
W	Retaining Wall Structures	456	
W	Retaining Wall Structures	264	
W	Retaining Wall Structures	320	
W	Retaining Wall Structures	392	
W	Retaining Wall Structures	456	
W	Retaining Wall Structures	264	
W	Retaining Wall Structures	320	
W	Retaining Wall Structures	392	
W	Retaining Wall Structures	456	
W	Retaining Wall Structures	264	
W	Retaining Wall Structures	320	
W	Retaining Wall Structures	392	
W	Retaining Wall Structures	456	
W	Retaining Wall Structures	264	
W	Retaining Wall Structures	320	
W	Retaining Wall Structures	392	
W	Retaining Wall Structures	456	
W	Retaining Wall Structures	264	
W	Retaining Wall Structures	320	
W	Retaining Wall Structures	392	
W	Retaining Wall Structures	456	
W	Retaining Wall Structures	264	
W	Retaining Wall Structures	320	
W	Retaining Wall Structures	392	
W	Retaining Wall Structures	456	
W	Retaining Wall Structures	264	
W	Retaining Wall Structures	320	
W	Retaining Wall Structures	392	
W	Retaining Wall Structures	456	
W	Retaining Wall Structures	264	
W	Retaining Wall Structures	320	
W	Retaining Wall Structures	392	
W	Retaining Wall Structures	456	
W	Retaining Wall Structures	264	
W	Retaining Wall Structures	320	
W	Retaining Wall Structures	392	
W	Retaining Wall Structures	456	

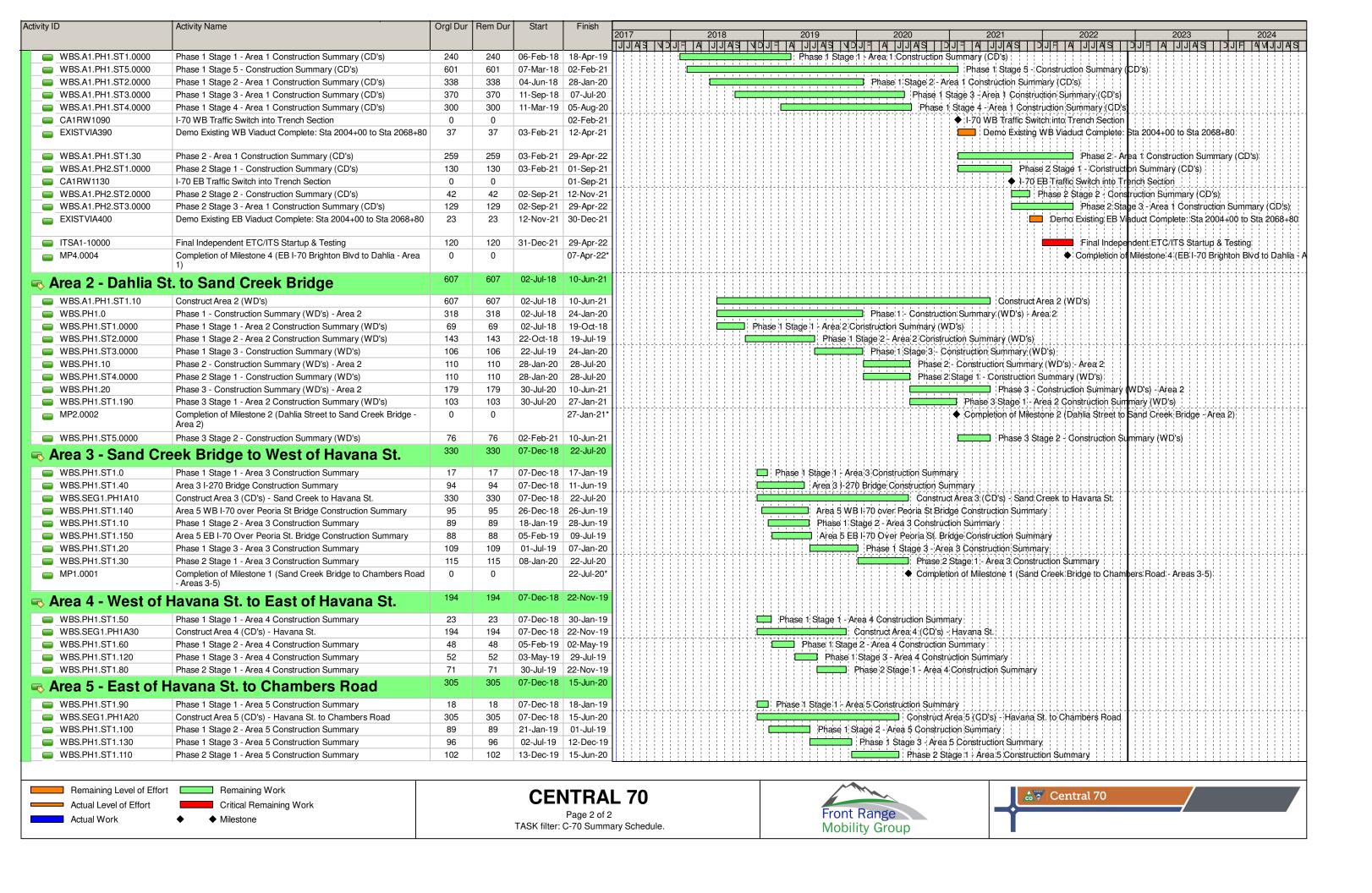
Resource ID Name		
Resource ID	Resource Name	Budgeted Units
W	Retaining Wall Structures	264
W	Retaining Wall Structures	320
W	Retaining Wall Structures	392
W	Retaining Wall Structures	456
W	Retaining Wall Structures	264
W	Retaining Wall Structures	320
W	Retaining Wall Structures	392
W	Retaining Wall Structures	456
W	Retaining Wall Structures	264
W	Retaining Wall Structures	320
W	Retaining Wall Structures	392
W	Retaining Wall Structures	456
W	Retaining Wall Structures	264
W	Retaining Wall Structures	320
W	Retaining Wall Structures	392
W	Retaining Wall Structures	456
W	Retaining Wall Structures	264
W	Retaining Wall Structures	320
W	Retaining Wall Structures	392
W	Retaining Wall Structures	456
W	Retaining Wall Structures	264
W	Retaining Wall Structures	320
W	Retaining Wall Structures	392
W	Retaining Wall Structures	456
W	Retaining Wall Structures	264
W	Retaining Wall Structures	320
W	Retaining Wall Structures	392
W	Retaining Wall Structures	456
W	Retaining Wall Structures	264
W	Retaining Wall Structures	320
W	Retaining Wall Structures	456
W	Retaining Wall Structures	264
W	Retaining Wall Structures	320
W	Retaining Wall Structures	392
W	Retaining Wall Structures	392
W	Retaining Wall Structures	456
W	Retaining Wall Structures	264
V V	retaining wan on detailes	204

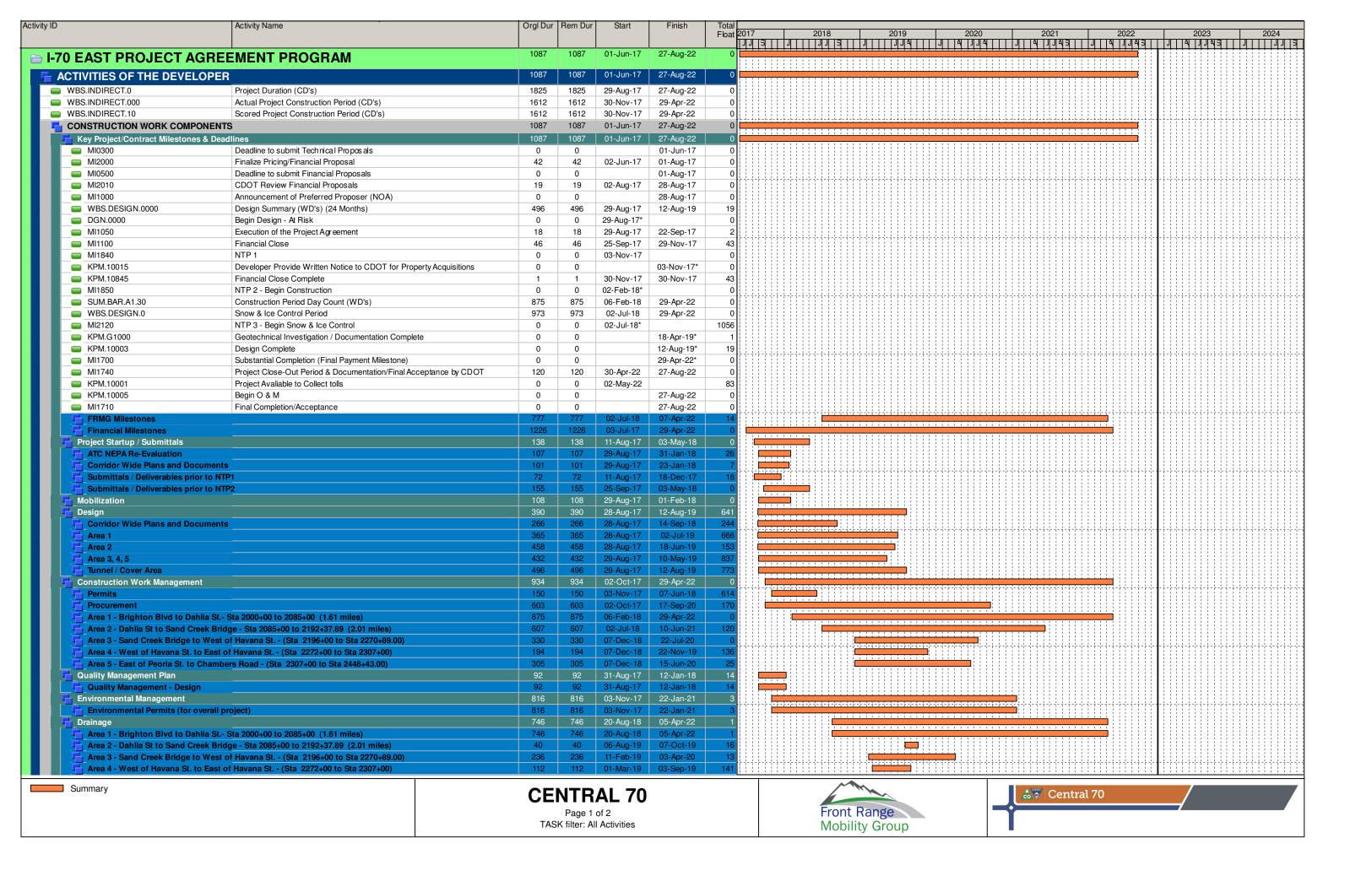
Resource ID Name		
Resource ID	Resource Name	Budgeted Units
W	Retaining Wall Structures	320
W	Retaining Wall Structures	320
W	Retaining Wall Structures	392
W	Retaining Wall Structures	456
W	Retaining Wall Structures	264
W	Retaining Wall Structures	392
W	Retaining Wall Structures	456
W	Retaining Wall Structures	264
W	Retaining Wall Structures	320
W	Retaining Wall Structures	392
W	Retaining Wall Structures	456
W	Retaining Wall Structures	264
W	Retaining Wall Structures	320
W	Retaining Wall Structures	392
W	Retaining Wall Structures	456
W	Retaining Wall Structures	264
W	Retaining Wall Structures	320
W	Retaining Wall Structures	392
W	Retaining Wall Structures	456
W	Retaining Wall Structures	264
W	Retaining Wall Structures	320
W	Retaining Wall Structures	456
W	Retaining Wall Structures	264
W	Retaining Wall Structures	320
W	Retaining Wall Structures	392
W	Retaining Wall Structures	392
W	Retaining Wall Structures	456
W	Retaining Wall Structures	264
W	Retaining Wall Structures	320
W	Retaining Wall Structures	392
W	Retaining Wall Structures	456
W	Retaining Wall Structures	264
W	Retaining Wall Structures	320
W	Retaining Wall Structures	392
W	Retaining Wall Structures	456
W	Retaining Wall Structures	264
W	Retaining Wall Structures	320
- •		0_0

Resource	ID I	Name
----------	------	------

Resource ID	Resource Name	Budgeted Units	
W	Retaining Wall Structures	392	
W	Retaining Wall Structures	456	
W	Retaining Wall Structures	264	
W	Retaining Wall Structures	320	
W	Retaining Wall Structures	456	
W	Retaining Wall Structures	392	
W	Retaining Wall Structures	496	
W	Retaining Wall Structures	400	
W	Retaining Wall Structures	344	
W	Retaining Wall Structures	392	
Subtotal		117384	
X Railroads			
X	Railroads	704	
Χ	Railroads	1312	
X	Railroads	768	
Χ	Railroads	704	
X	Railroads	696	
Χ	Railroads	648	
X	Railroads	752	
X	Railroads	720	
Χ	Railroads	648	
X	Railroads	616	
X	Railroads	768	
X	Railroads	1312	
Χ	Railroads	704	
X	Railroads	704	
Subtotal		11056	
Subtotal		141664	
btotal		274064	
al		274064	







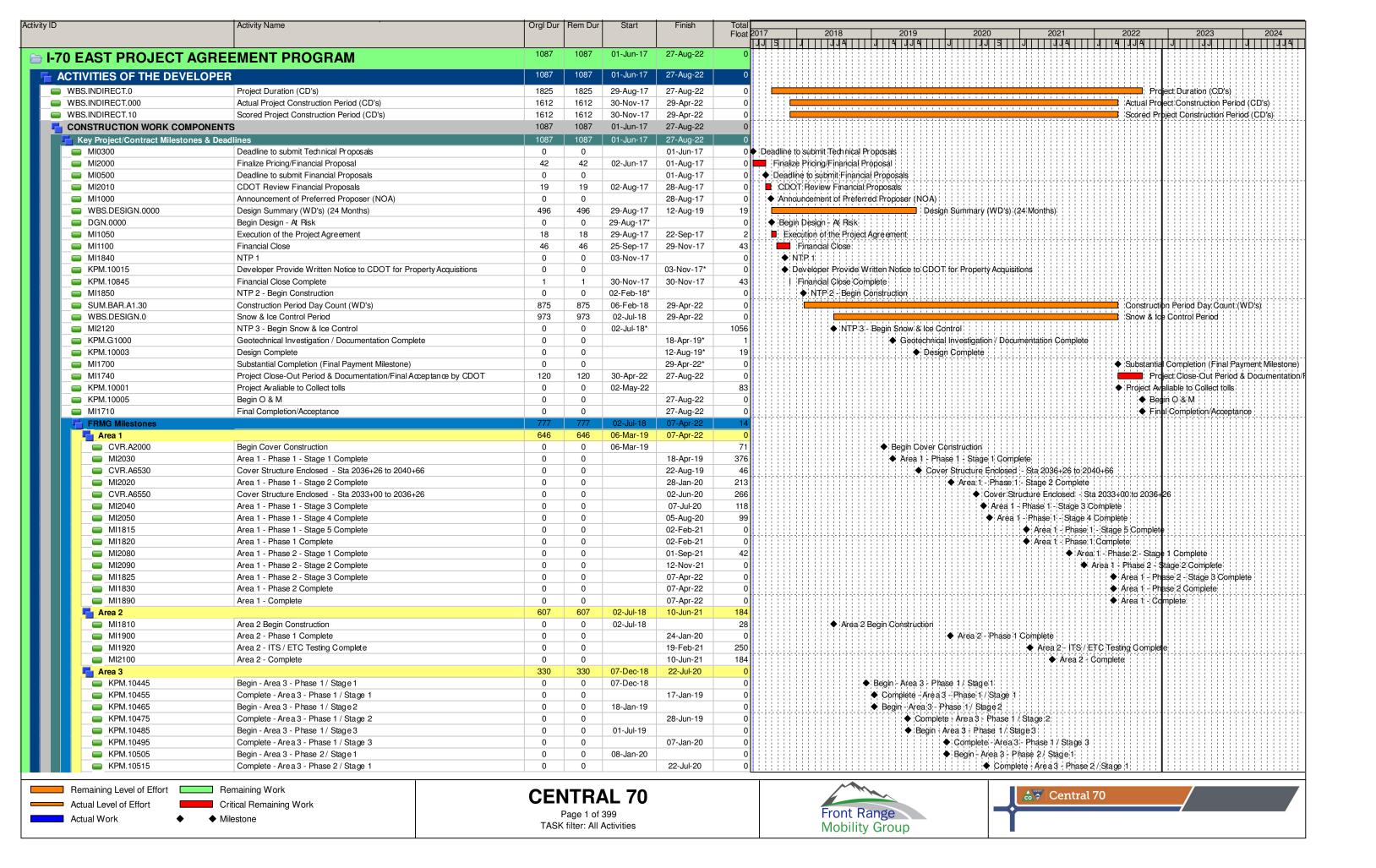


CENTRAL 70

Page 2 of 2
TASK filter: All Activities

Summary





ivity ID		Activity Name	Orgl Dur	Rem Dur	Start	Finish	Total	
							Float 20	2017 2018 2019 2020 2021 2022 2023 2024 2019 2021 2022 2023 2024 2025 2025 2025 2026
Ar	rea 4		194	194	07-Dec-18	22-Nov-19	136	
	KPM.10685	Begin - Area 4 - Phase 1 / Stage 1	0	0	07-Dec-18		136	♦ Begin - Area 4 - Phase 1 / Stage 1
	KPM.10695	Complete - Area 4 - Phase 1 / Stage 1	0	0		30-Jan-19	136	∥
	KPM.10705	Begin - Area 4 - Phase 1 / Stage 2	0	0	05-Feb-19		136	↓
	KPM.10715	Complete - Area 4 - Phase 1 / Stage 2	0	0	00 1 00 10	02-May-19	136	1
	KPM.10725	Begin - Area 4 - Phase 1 / Stage 3	0	0	03-May-19	OZ Way 10	136	
	KPM.10735	Complete - Area 4 - Phase 1 / Stage 3	0	0	00-Way-19	20 Jul 10	136	• • • • • • • • • • • • • • • • • • • •
			-	-	00 1 1 40	29-Jul-19		∥
	KPM.10745	Begin - Area 4 - Phase 2/ Stage 1	0	0	30-Jul-19		136	┩ ╿╸╸╸╸╸╸╸╸╸╸╸╸╸╸╸╸╸╸╸╸╸╸ ┩ ╿╸╸╸╸╸╸╸╸╸╸╸ ┩ ╿╸╸╸ ╸ ╸ ╸
	KPM.10755	Complete - Area 4 - Phase 2 / Stage 1	0	0		22-Nov-19	136	1
Ar Ar	rea 5		305	305	07-Dec-18	15-Jun-20	25	
	KPM.10765	Begin - Area 5 - Phase 1 / Stage 1	0	0	07-Dec-18		25	♦ Begin - Area 5 - Phase 1 / Stage 1
	KPM.10775	Complete - Area 5 - Phase 1 / Stage 1	0	0		18-Jan-19	25	♦ Complete - Are a 5 - Phase it / Stage it
	KPM.10785	Begin - Area 5 - Phase 1 / Stage 2	0	0	21-Jan-19		25	♦ Beginl - Airea: 5 - Phase: 1/ Stagle 2
	KPM.10795	Complete - Area 5 - Phase 1 / Stage 2	0	0		01-Jul-19	25	♦ Complete - Ariea 5 - Phalse 1 / Stage 2
	KPM.10805	Begin - Area 5 - Phase 1 / Stage 3	0	0	02-Jul-19		25	♦ Begin - Area 5 - Phase 1 / Stage 3
	KPM.10815	Complete - Are a 5 - Phase 1 / Stage 3	0	0		12-Dec-19	25	
	KPM.10825	Begin - Area 5 - Phase 2/ Stage 1	0	0	13-Dec-19	.2 2 3 0 . 0	25	•
	KPM.10835	Complete - Area 5 - Phase 2 / Stage 1	0	0	10 DCC 13	15-Jun-20	25	∥
		Complete - Area 5 - Friase 27 Stage 1	-		00 1.1.17		25	♥ Complete -Area 5 - Friase 27 Stage 1
	incial Milestones		1226	1226	03-Jul-17	29-Apr-22	0	
	unds Available		762	762	03-Jul-17	01-Jul-20	448	
	FAM.0001	Funds Available - \$50,000,000	0	0		03-Jul-17*		4
	FAM.0002	Funds Available - \$95,000,000	0	0		02-Jul-18*	653	♦ Funds Available -\\$95,000,000
	FAM.0003	Funds Available -\$52,000,000	0	0		01-Jul-19*	403	♦ Funds Aivailable -\$52,000,000
	FAM.0004	Funds Available - \$122,000,000	0	0		01-Jul-20*	448	♦ Funds Available - \$122,000,000
□ Mi	lilestone Payment		450	450	22-Jul-20	29-Apr-22	0	
	MP1.0001	Completion of Milestone 1 (Sand Creek Bridge to Chambers Road - Areas 3-5)	0	0		22-Jul-20*	0	◆ Completion of Milestone 1 (Sand Creek Bridge to Chambers Road - Areas 3-5)
-	MP2.0002	Completion of Milestone 2 (Dahlia Street to Sand Creek Bridge - Area 2)	0	0		27-Jan-21*	0	♦ Completion of Milestone 2;(Dahlia Stileet; to Sand Creek Bridge: Area 2)
-	MP3.0003	Completion of Milestone 3 (WB I-70 Brighton Blvd to Dahlia - Area 1)	0	0		02-Feb-21*	0	◆ Completion of Milestone;3 (W.B;1-70 Brighton Blvd to Dahlia: Area:1)
-	MP4.0004	Completion of Milestone 4 (EB I-70 Brighton Blvd to Dahlia - Area 1)	0	0		07-Apr-22*	0	♦: Campletian of Milestone 4 (EB J-70 Brighton Bit
	MP5.0005	Completion Milestone (Substantial Completion)	0	0		29-Apr-22	0	
Project	Startup / Submittals		138	138	11-Aug-17	03-May-18	0	
	NEPA Re-Evaluation		107	107	29-Aug-17	31-Jan-18	26	
	EPA.2110	NEPA Re-Evaluation Process	107	107	29-Aug-17	31-Jan-18	1	NEPA Re-Evaluation Process
■ NE		NEPA Re-Evaluation Process Analysis of impacts	107 65				1 23	<u> </u>
■ NE	EPA.2110 EPA.2120	Analysis of impacts	65	65	29-Aug-17	30-Nov-17	1 23 30	Analysis of impacts
□ NE □ NE □ NE	EPA.2110 EPA.2120 EPA.2230	Analysis of impacts Department review of design concept	65 85	65 85	29-Aug-17 25-Sep-17	30-Nov-17 25-Jan-18	1 23 30	Analysis of impacts Limit Department; review, of design concept
NE NE	EPA.2110 EPA.2120 EPA.2230 EPA.2130	Analysis of impacts Department review of design concept Local agency/stakeholder outreach	65 85 40	65 85 40	29-Aug-17 25-Sep-17 03-Nov-17	30-Nov-17 25-Jan-18 03-Jan-18		Analysis of impacts Department; review of design concept Local agency/stakeholder outreach
NE NE NE	EPA.2110 EPA.2120 EPA.2230 EPA.2130 EPA.2180	Analysis of impacts Department review of design concept Local agency/stakeholder outreach Development of Form 1399	65 85 40 20	65 85 40 20	29-Aug-17 25-Sep-17 03-Nov-17 17-Nov-17	30-Nov-17 25-Jan-18 03-Jan-18 18-Dec-17		Analysis of impacts IDepartment; review of design concept ILocal agency/stakeholder outreach Development of Form 1399
NE NE NE NE NE NE NE NE NE NE NE NE NE	EPA.2110 EPA.2120 EPA.2230 EPA.2130 EPA.2180 EPA.2190	Analysis of impacts Department review of design concept Local agency/stakeholder outreach Development of Form 1399 Public notification of design change	65 85 40 20 20	65 85 40 20 20	29-Aug-17 25-Sep-17 03-Nov-17 17-Nov-17 05-Dec-17	30-Nov-17 25-Jan-18 03-Jan-18 18-Dec-17 03-Jan-18		Analysis of impacts Department; review of design concept Local agency/stakeholder outreach Development of Form 1399 Public notification of design change
NE NE NE	EPA.2110 EPA.2120 EPA.2230 EPA.2130 EPA.2180 EPA.2190 EPA.2220	Analysis of impacts Department review of design concept Local agency/stakeholder outreach Development of Form 1399 Public notification of design change Finalize Form 1399	65 85 40 20 20 5	65 85 40 20 20 5	29-Aug-17 25-Sep-17 03-Nov-17 17-Nov-17	30-Nov-17 25-Jan-18 03-Jan-18 18-Dec-17 03-Jan-18 10-Jan-18		Analysis of impacts Department; review of design concept Local agency/stakeholder outreach Development of Form 1399 Public notification of design change
NE NE NE NE NE NE NE NE NE NE NE NE NE N	EPA.2110 EPA.2120 EPA.2230 EPA.2130 EPA.2180 EPA.2190 EPA.2220 EPA.2140	Analysis of impacts Department review of design concept Local agency/stakeholder outreach Development of Form 1399 Public notification of design change Finalize Form 1399 Submit Form 1399	65 85 40 20 20 5	65 85 40 20 20 5	29-Aug-17 25-Sep-17 03-Nov-17 17-Nov-17 05-Dec-17 04-Jan-18	30-Nov-17 25-Jan-18 03-Jan-18 18-Dec-17 03-Jan-18 10-Jan-18		Analysis of impacts Department;review of design concept Local agency/stakeholder outreach Development of Form 1399 Public notification of design change Finalize; Form 1399 Submit Form 1399
NE NE NE NE NE NE NE NE NE NE NE NE NE N	EPA.2110 EPA.2120 EPA.2230 EPA.2130 EPA.2180 EPA.2190 EPA.2220	Analysis of impacts Department review of design concept Local agency/stakeholder outreach Development of Form 1399 Public notification of design change Finalize Form 1399	65 85 40 20 20 5	65 85 40 20 20 5	29-Aug-17 25-Sep-17 03-Nov-17 17-Nov-17 05-Dec-17	30-Nov-17 25-Jan-18 03-Jan-18 18-Dec-17 03-Jan-18 10-Jan-18		Analysis of impacts Department; review of design concept Local agency/stakeholder outreach Development of Form 1399 Public notification of design change
NE NE NE NE NE NE NE NE NE NE NE NE NE N	EPA.2110 EPA.2120 EPA.2230 EPA.2130 EPA.2180 EPA.2190 EPA.2220 EPA.2140	Analysis of impacts Department review of design concept Local agency/stakeholder outreach Development of Form 1399 Public notification of design change Finalize Form 1399 Submit Form 1399	65 85 40 20 20 5	65 85 40 20 20 5	29-Aug-17 25-Sep-17 03-Nov-17 17-Nov-17 05-Dec-17 04-Jan-18	30-Nov-17 25-Jan-18 03-Jan-18 18-Dec-17 03-Jan-18 10-Jan-18		Analysis of impacts Department;review of design concept Local agency/stakeholder outreach Development of Form 1399 Public notification of design change Finalize; Form 1399 Submit Form 1399
- NE - NE - NE - NE - NE - NE - NE - NE	EPA.2110 EPA.2120 EPA.2230 EPA.2130 EPA.2180 EPA.2190 EPA.2220 EPA.2140 EPA.2200	Analysis of impacts Department review of design concept Local agency/stakeholder outreach Development of Form 1399 Public notification of design change Finalize Form 1399 Submit Form 1399 Review & Approval of Reevaluation Approval of Reevaluation	65 85 40 20 20 5 0	65 85 40 20 20 5 0	29-Aug-17 25-Sep-17 03-Nov-17 17-Nov-17 05-Dec-17 04-Jan-18	30-Nov-17 25-Jan-18 03-Jan-18 18-Dec-17 03-Jan-18 10-Jan-18 10-Jan-18 31-Jan-18		Analysis of impacts Department; review of design concept Local agency/stakeholder outreach Development of Form 1399 Public notification of design change Finalize; Form 1399 Submit Form 1399 Review & Approv.at of Reevaluation
NE NE NE NE NE NE NE NE NE NE NE NE NE N	EPA.2110 EPA.2120 EPA.2230 EPA.2130 EPA.2180 EPA.2190 EPA.2220 EPA.2140 EPA.2200 EPA.2210 idor Wide Plans and Documents	Analysis of impacts Department review of design concept Local agency/stakeholder outreach Development of Form 1399 Public notification of design change Finalize Form 1399 Submit Form 1399 Review & Approval of Reevaluation Approval of Reevaluation	65 85 40 20 20 5 0 15	65 85 40 20 20 5 0 15	29-Aug-17 25-Sep-17 03-Nov-17 17-Nov-17 05-Dec-17 04-Jan-18	30-Nov-17 25-Jan-18 03-Jan-18 18-Dec-17 03-Jan-18 10-Jan-18 10-Jan-18 31-Jan-18		Analysis of impacts Department; review of design concept Local agency/stakeholder outreach Development of Form 1399 Public notification of design change Finalize; Form 1399 Submit Form 1399 Review & Approv.at of Reevaluation
NE NE NE NE NE NE NE NE NE NE NE NE NE N	EPA.2110 EPA.2120 EPA.2230 EPA.2230 EPA.2130 EPA.2180 EPA.2190 EPA.2220 EPA.2240 EPA.2210 EPA.2210 idor Wide Plans and Documents	Analysis of impacts Department review of design concept Local agency/stakeholder outreach Development of Form 1399 Public notification of design change Finalize Form 1399 Submit Form 1399 Review & Approval of Reevaluation Approval of Reevaluation	65 85 40 20 20 5 0 15 0	65 85 40 20 20 5 0 15 0	29-Aug-17 25-Sep-17 03-Nov-17 17-Nov-17 05-Dec-17 04-Jan-18 11-Jan-18	30-Nov-17 25-Jan-18 03-Jan-18 18-Dec-17 03-Jan-18 10-Jan-18 31-Jan-18 31-Jan-18 23-Jan-18		Analysis of impacts Department; review of design concept Local agency/stakeholder outreach Development of Form 1399 Public notification of design change Finalize; Form 1399 Submit Form 1399 Review & Approv.at of Reevaluation
NE NE NE NE NE NE NE NE NE NE NE NE NE N	EPA.2110 EPA.2120 EPA.2230 EPA.2230 EPA.2180 EPA.2190 EPA.2220 EPA.2140 EPA.2200 EPA.2210 idor Wide Plans and Documents roject Management Plan - Design Project Management Plan (PMF	Analysis of impacts Department review of design concept Local agency/stakeholder outreach Development of Form 1399 Public notification of design change Finalize Form 1399 Submit Form 1399 Review & Approval of Reevaluation Approval of Reevaluation	65 85 40 20 20 5 0 15 0	65 85 40 20 20 5 0 15 0	29-Aug-17 25-Sep-17 03-Nov-17 17-Nov-17 05-Dec-17 04-Jan-18 11-Jan-18 29-Aug-17 05-Sep-17	30-Nov-17 25-Jan-18 03-Jan-18 18-Dec-17 03-Jan-18 10-Jan-18 31-Jan-18 31-Jan-18 23-Jan-18 19-Oct-17 19-Oct-17	30 1 1 1 1 1 1 1 1 7 10 10	Analysis of impacts Local agency/stakeholder outreach Local pevelopment of Form 1399 Public notification of design change If Finalize Form 1399 Submit Form 1399 I Review & Approval of Reevaluation Approval of Reevaluation
NE NE NE NE NE NE NE NE NE NE NE NE NE N	EPA.2110 EPA.2120 EPA.2230 EPA.2130 EPA.2180 EPA.2190 EPA.2220 EPA.2220 EPA.2210 idor Wide Plans and Documents roject Management Plan (PMF PMP-1140)	Analysis of impacts Department review of design concept Local agency/stakeholder outreach Development of Form 1399 Public notification of design change Finalize Form 1399 Submit Form 1399 Review & Approval of Ree valuation Approval of Reevaluation **P) - Design Finalize Project Management Plan (PMP)	65 85 40 20 20 5 0 15 0 101 33 33	65 85 40 20 20 5 0 15 0 101 33 33 15	29-Aug-17 25-Sep-17 03-Nov-17 17-Nov-17 05-Dec-17 04-Jan-18 11-Jan-18 29-Aug-17 05-Sep-17 05-Sep-17	30-Nov-17 25-Jan-18 03-Jan-18 18-Dec-17 03-Jan-18 10-Jan-18 31-Jan-18 31-Jan-18 23-Jan-18 19-Oct-17 19-Oct-17 25-Sep-17	30 1 1 1 1 1 1 1 1 7 10 10	Analysis of impacts Local agency/stakeholder outreach Development of Form 1399 Public notification of design change Finalize Form 1399 Submit Form 1399 Submit Form 1399 Analysis of impacts Analysis of impacts Local agency/stakeholder outreach Public notification of design change Finalize Form 1399 Analysis of impacts Analysis of
NE NE NE NE NE NE NE NE NE NE NE NE NE N	EPA.2110 EPA.2120 EPA.2230 EPA.2130 EPA.2180 EPA.2190 EPA.2220 EPA.2140 EPA.2200 EPA.2210 ridor Wide Plans and Documents roject Management Plan - Design PMP-1140 PMP-0900	Analysis of impacts Department review of design concept Local agency/stakeholder outreach Development of Form 1399 Public notification of design change Finalize Form 1399 Submit Form 1399 Review & Approval of Ree valuation Approval of Reevaluation P) - Design Finalize Project Management Plan (PMP) Project Management Plan	65 85 40 20 20 5 0 15 0 101 33 33 15	65 85 40 20 20 5 0 15 0 101 33 33 15	29-Aug-17 25-Sep-17 03-Nov-17 17-Nov-17 05-Dec-17 04-Jan-18 11-Jan-18 29-Aug-17 05-Sep-17	30-Nov-17 25-Jan-18 03-Jan-18 18-Dec-17 03-Jan-18 10-Jan-18 31-Jan-18 31-Jan-18 23-Jan-18 19-Oct-17 19-Oct-17 19-Oct-17	30 1 1 1 1 1 1 1 7 10 10 10	Analysis of impacts Department: review of design concept Local agency/stakeholder: outreach Development of: Form 1399 Public niftication of design change Finalize: Form 1399 Submit Form 1399 Review & Approval of Reevaluation Approval of: Reevaluation Project: Management Plan (PMP) Project: Management Plan
NE NE NE NE NE NE NE NE NE NE NE NE NE N	EPA.2110 EPA.2120 EPA.2120 EPA.2230 EPA.2130 EPA.2180 EPA.2190 EPA.2220 EPA.2140 EPA.2200 EPA.2210 ridor Wide Plans and Documents roject Management Plan - Design PMP-1140 PMP-0900 PMP-1150	Analysis of impacts Department review of design concept Local agency/stakeholder outreach Development of Form 1399 Public notification of design change Finalize Form 1399 Submit Form 1399 Review & Approval of Ree valuation Approval of Reevaluation Son P) - Design Finalize Project Management Plan (PMP) Project Management Plan Draft Final Project Management Plan Submittal	65 85 40 20 20 5 0 15 0 101 33 33 15 33 0	65 85 40 20 20 5 0 15 0 101 33 33 15 33 0	29-Aug-17 25-Sep-17 03-Nov-17 17-Nov-17 05-Dec-17 04-Jan-18 11-Jan-18 29-Aug-17 05-Sep-17 05-Sep-17 05-Sep-17	30-Nov-17 25-Jan-18 03-Jan-18 18-Dec-17 03-Jan-18 10-Jan-18 31-Jan-18 31-Jan-18 23-Jan-18 19-Oct-17 19-Oct-17 25-Sep-17 19-Oct-17 25-Sep-17	30	Analysis of impacts: Department; review of design concept Local agency/stakeholder joutreach Development of: Form 1399 Public notification of design change If Finalize; Form 1399 Submit Form 1399 Review & Approval of Reevaluation Approval of: Reevaluation Finalize Project Management Plan (PMP) Project Management Plan Draft; Final Project Management Plan Submittal
NE NE NE NE NE NE NE NE NE NE NE NE NE N	EPA.2110 EPA.2120 EPA.2230 EPA.2230 EPA.2130 EPA.2180 EPA.2190 EPA.2220 EPA.2210 EPA.2210 Fidor Wide Plans and Documents roject Management Plan (PMF) PMP-1140 PMP-0900 PMP-1150 PMP-1160	Analysis of impacts Department review of design concept Local agency/stakeholder outreach Development of Form 1399 Public notification of design change Finalize Form 1399 Submit Form 1399 Review & Approval of Ree valuation Approval of Reevaluation Son P) - Design Finalize Project Management Plan (PMP) Project Management Plan Draft Final Project Management Plan Submittal CJV Document Processing	65 85 40 20 20 5 0 15 0 101 33 33 15 33 0	65 85 40 20 20 5 0 15 0 101 33 33 15 33 0	29-Aug-17 25-Sep-17 03-Nov-17 17-Nov-17 05-Dec-17 04-Jan-18 11-Jan-18 29-Aug-17 05-Sep-17 05-Sep-17	30-Nov-17 25-Jan-18 03-Jan-18 18-Dec-17 03-Jan-18 10-Jan-18 31-Jan-18 31-Jan-18 23-Jan-18 19-Oct-17 19-Oct-17 25-Sep-17 19-Oct-17 25-Sep-17 28-Sep-17	30 1 1 1 1 1 1 1 7 10 10 10 10 10	Analysis of impacts Department: review of design concept Local agency/stakeholder outreach Development of:Forim 1399 Public notification of design change I: Finalize: Form 1399 Submit Form 1399 Submit Form 1399 Review & Approval of Reevaluation Approval of: Reevaluation Finalize Project Management Plan (PMP) Project: Management Plan Oraft: Final Project Management Plan Submittal OJV Document: Processing
NE NE NE NE NE NE NE NE NE NE NE NE NE N	EPA.2110 EPA.2120 EPA.2230 EPA.2230 EPA.2130 EPA.2180 EPA.2190 EPA.2220 EPA.2140 EPA.2200 EPA.2210 ridor Wide Plans and Documents roject Management Plan - Design Project Management Plan (PMF) PMP-1140 PMP-0900 PMP-1150 PMP-1160 PMP-1170	Analysis of impacts Department review of design concept Local agency/stakeholder outreach Development of Form 1399 Public notification of design change Finalize Form 1399 Submit Form 1399 Review & Approval of Ree valuation Approval of Reevaluation Solution P) - Design Finalize Project Management Plan (PMP) Project Management Plan Draft Final Project Management Plan Submittal CJV Document Processing Submit Draft Final Project Management Plan to CDOT	65 85 40 20 20 5 0 15 0 101 33 33 15 33 0	65 85 40 20 20 5 0 15 0 101 33 33 15 33 0	29-Aug-17 25-Sep-17 03-Nov-17 17-Nov-17 05-Dec-17 04-Jan-18 11-Jan-18 29-Aug-17 05-Sep-17 05-Sep-17 05-Sep-17 05-Sep-17	30-Nov-17 25-Jan-18 03-Jan-18 18-Dec-17 03-Jan-18 10-Jan-18 31-Jan-18 31-Jan-18 23-Jan-18 19-Oct-17 19-Oct-17 25-Sep-17 19-Oct-17 25-Sep-17 28-Sep-17 28-Sep-17	30 1 1 1 1 1 1 1 7 10 10 10 10 10 10 10	Analysis of impacts Department; review of design concept □ Local agency/stakeholder outreach □ Development of Form 1399 □ Public notification of design change □ Finalize; Form 1399 ◆ Submit Form 1399 □ Review & Approval of Reevaluation ◆ Approval of Reevaluation ● Approval of Reevaluation ● Draft Final Project Management Plan (PMP) □ Project: Management Plan ● Draft Final Project Management Plan Submittal □ CJV Document; Processing ● Submit Draft Final Project Management Plan to CDOT
NE NE NE NE NE NE NE NE NE NE NE NE NE N	EPA.2110 EPA.2120 EPA.2230 EPA.2230 EPA.2130 EPA.2180 EPA.2190 EPA.2220 EPA.2210 EPA.2210 Foject Management Plan - Design PMP-1140 PMP-0900 PMP-1150 PMP-1160 PMP-1170 PMP-1180	Analysis of impacts Department review of design concept Local agency/stakeholder outreach Development of Form 1399 Public notification of design change Finalize Form 1399 Submit Form 1399 Review & Approval of Ree valuation Approval of Reevaluation Solution P) - Design Finalize Project Management Plan (PMP) Project Management Plan Draft Final Project Management Plan Submittal CJV Document Processing Submit Draft Final Project Management Plan to CDOT CDOT Review	65 85 40 20 20 5 0 15 0 101 33 33 15 33 0	65 85 40 20 20 5 0 15 0 101 33 33 15 33 0 3 15	29-Aug-17 25-Sep-17 03-Nov-17 17-Nov-17 05-Dec-17 04-Jan-18 11-Jan-18 29-Aug-17 05-Sep-17 05-Sep-17 05-Sep-17	30-Nov-17 25-Jan-18 03-Jan-18 18-Dec-17 03-Jan-18 10-Jan-18 31-Jan-18 31-Jan-18 23-Jan-18 19-Oct-17 19-Oct-17 25-Sep-17 19-Oct-17 28-Sep-17 28-Sep-17 19-Oct-17	30 1 1 1 1 1 1 1 7 10 10 10 10 10 10 10	Analysis of impacts Department; review, of design concept Local agency/stakeholder outreach Development of Form 1399 Public notification of design change Pinalize Form 1399 Submit Form 1399 Review & Approval of Reevaluation Review & Approval of Reevaluation Project Management Plan (PMP) Project Management Plan (PMP) Oraft Final Project Management Plan Submittal OJV Dodument Processing Submit Draft Final Project Management Plan to CDOT CDOT Review
NE NE NE NE NE NE NE NE NE NE NE NE NE N	EPA.2110 EPA.2120 EPA.2120 EPA.2230 EPA.2130 EPA.2180 EPA.2190 EPA.2220 EPA.2140 EPA.2200 EPA.2210 ridor Wide Plans and Documents roject Management Plan (PMF) PMP-1140 PMP-0900 PMP-1150 PMP-1160 PMP-1170 PMP-1180 PMP-1250	Analysis of impacts Department review of design concept Local agency/stakeholder outreach Development of Form 1399 Public notification of design change Finalize Form 1399 Submit Form 1399 Review & Approval of Ree valuation Approval of Reevaluation Approval of Reevaluation Solution P) - Design Finalize Project Management Plan (PMP) Project Management Plan Draft Final Project Management Plan Submittal CJV Document Processing Submit Draft Final Project Management Plan to CDOT CDOT Review Project Management Plan Acceptance	65 85 40 20 20 5 0 15 0 101 33 33 15 33 0 15 0	65 85 40 20 20 5 0 15 0 101 33 33 15 33 0 3 0	29-Aug-17 25-Sep-17 03-Nov-17 17-Nov-17 05-Dec-17 04-Jan-18 11-Jan-18 29-Aug-17 05-Sep-17 05-Sep-17 05-Sep-17 26-Sep-17	30-Nov-17 25-Jan-18 03-Jan-18 18-Dec-17 03-Jan-18 10-Jan-18 31-Jan-18 31-Jan-18 23-Jan-18 19-Oct-17 19-Oct-17 25-Sep-17 19-Oct-17 28-Sep-17 28-Sep-17 19-Oct-17 19-Oct-17	30 1 1 1 1 1 1 1 7 10 10 10 10 10 10 10	Analysis of impacts Department; review of design concept Local agency/stakeholder outreach Development of Form 1399 Public notification of design change I Finalize Form 1399 Submit Form 1399 Review & Approval of Reevaluation Review & Approval of Reevaluation Project Management Plan (PMP) Project: Management Plan (PMP) Oraft: Final Project Management Plan Submittal OJV Dodument: Processing Submit Draft Final Project Management Plan to: CDOT CDOT Review
NE NE NE NE NE NE NE NE NE NE NE NE NE N	EPA.2110 EPA.2120 EPA.2230 EPA.2230 EPA.2130 EPA.2180 EPA.2190 EPA.2220 EPA.2210 EPA.2210 Foject Management Plan - Design PMP-1140 PMP-0900 PMP-1150 PMP-1160 PMP-1170 PMP-1180	Analysis of impacts Department review of design concept Local agency/stakeholder outreach Development of Form 1399 Public notification of design change Finalize Form 1399 Submit Form 1399 Review & Approval of Ree valuation Approval of Reevaluation Approval of Reevaluation Solution P) - Design Finalize Project Management Plan (PMP) Project Management Plan Draft Final Project Management Plan Submittal CJV Document Processing Submit Draft Final Project Management Plan to CDOT CDOT Review Project Management Plan Acceptance	65 85 40 20 20 5 0 15 0 101 33 33 15 33 0	65 85 40 20 20 5 0 15 0 101 33 33 15 33 0 3 0 15 0	29-Aug-17 25-Sep-17 03-Nov-17 17-Nov-17 05-Dec-17 04-Jan-18 11-Jan-18 29-Aug-17 05-Sep-17 05-Sep-17 05-Sep-17 05-Sep-17	30-Nov-17 25-Jan-18 03-Jan-18 18-Dec-17 03-Jan-18 10-Jan-18 31-Jan-18 31-Jan-18 23-Jan-18 19-Oct-17 19-Oct-17 25-Sep-17 19-Oct-17 28-Sep-17 28-Sep-17 19-Oct-17	30 1 1 1 1 1 1 1 7 10 10 10 10 10 10 10	Analysis of impacts Department; review, of design concept Local agency/stakeholder outreach Development of Form 1399 Public notification of design change Pinalize Form 1399 Submit Form 1399 Review & Approval of Reevaluation Review & Approval of Reevaluation Project Management Plan (PMP) Project Management Plan (PMP) Oraft Final Project Management Plan Submittal OJV Dodument Processing Submit Draft Final Project Management Plan to CDOT CDOT Review
NE NE NE NE NE NE NE NE NE NE NE NE NE N	EPA.2110 EPA.2120 EPA.2120 EPA.2230 EPA.2130 EPA.2180 EPA.2190 EPA.2220 EPA.2140 EPA.2200 EPA.2210 ridor Wide Plans and Documents roject Management Plan (PMF) PMP-1140 PMP-0900 PMP-1150 PMP-1160 PMP-1170 PMP-1180 PMP-1250	Analysis of impacts Department review of design concept Local agency/stakeholder outreach Development of Form 1399 Public notification of design change Finalize Form 1399 Submit Form 1399 Review & Approval of Reevaluation Approval of Reevaluation P) - Design Finalize Project Management Plan (PMP) Project Management Plan Draft Final Project Management Plan Submittal CJV Document Processing Submit Draft Final Project Management Plan to CDOT CDOT Review Project Management Plan Acceptance	65 85 40 20 20 5 0 15 0 101 33 33 15 33 0 15 0	65 85 40 20 20 5 0 15 0 101 33 33 15 33 0 3 0	29-Aug-17 25-Sep-17 03-Nov-17 17-Nov-17 05-Dec-17 04-Jan-18 11-Jan-18 29-Aug-17 05-Sep-17 05-Sep-17 05-Sep-17 26-Sep-17	30-Nov-17 25-Jan-18 03-Jan-18 18-Dec-17 03-Jan-18 10-Jan-18 31-Jan-18 31-Jan-18 23-Jan-18 19-Oct-17 19-Oct-17 25-Sep-17 19-Oct-17 28-Sep-17 28-Sep-17 19-Oct-17 19-Oct-17	30 1 1 1 1 1 1 1 7 10 10 10 10 10 10 10	Analysis of impacts Department: review of design concept Local agency/stakeholder outreach Development of: Form 1399 Public notification of design change II: Finalize: Form 1399 Submit Form 1399 II: Review & 'Approval of Reevaluation II: Review & 'Approval of Reevaluation III: Finalize Project Management Plan (PMP) III: Project Management Plan Submittal III: GJY Document: Project Management Plan Submittal III: GJY Document: Project Management Plan to: CDOT III: CDOT: Review Project: Management Plan Acceptance
NE NE NE NE NE NE NE NE NE NE NE NE NE N	EPA.2110 EPA.2120 EPA.2120 EPA.2230 EPA.2130 EPA.2180 EPA.2190 EPA.2220 EPA.2210 idor Wide Plans and Documents roject Management Plan (PMF) PMP-1140 PMP-0900 PMP-1150 PMP-1160 PMP-1180 PMP-1250 nvironmental Compliance - Designeral Policy Po	Analysis of impacts Department review of design concept Local agency/stakeholder outreach Development of Form 1399 Public notification of design change Finalize Form 1399 Submit Form 1399 Review & Approval of Reevaluation Approval of Reevaluation P) - Design Finalize Project Management Plan (PMP) Project Management Plan Draft Final Project Management Plan Submittal CJV Document Processing Submit Draft Final Project Management Plan to CDOT CDOT Review Project Management Plan Acceptance	65 85 40 20 20 5 0 15 0 101 33 33 15 33 0 15 0 90	65 85 40 20 20 5 0 15 0 101 33 33 15 33 0 3 0 15 0	29-Aug-17 25-Sep-17 03-Nov-17 17-Nov-17 05-Dec-17 04-Jan-18 11-Jan-18 29-Aug-17 05-Sep-17 05-Sep-17 05-Sep-17 26-Sep-17 29-Sep-17	30-Nov-17 25-Jan-18 03-Jan-18 18-Dec-17 03-Jan-18 10-Jan-18 31-Jan-18 31-Jan-18 23-Jan-18 19-Oct-17 19-Oct-17 25-Sep-17 25-Sep-17 28-Sep-17 28-Sep-17 19-Oct-17 19-Oct-17 19-Oct-17 08-Jan-18	30 1 1 1 1 1 1 1 7 10 10 10 10 10 10 10 10 10 10	Analysis of impacts: Department review, of design concept Clocal agency/stakeholder outreach Development of Form 1399 Public notification of design change Finalizer Form 1399 Submit Form 1399 Review & Approval of Ree valuation Approval of Reevaluation Approval of Reevaluation Finalize Project Management Plan (PMP) Project:Management Plan Draft Final Project Management Plan Submittal CUV Document Processing Submit Draft Final Project Management Plan to CDOT CDOT Review Project:Management Plan Acceptance
NE NE NE NE NE NE NE NE NE NE NE NE NE N	EPA.2110 EPA.2120 EPA.2120 EPA.2230 EPA.2130 EPA.2180 EPA.2190 EPA.2140 EPA.2200 EPA.2210 ridor Wide Plans and Documents roject Management Plan (PMF) PMP-1140 PMP-0900 PMP-1150 PMP-1160 PMP-1170 PMP-1180 PMP-1250 rovironmental Compliance - Designation Plan Plan Plan Plan PMP-1250 rovironmental Compliance - Designation Plan Plan PMP-1250	Analysis of impacts Department review of design concept Local agency/stakeholder outreach Development of Form 1399 Public notification of design change Finalize Form 1399 Submit Form 1399 Review & Approval of Ree valuation Approval of Reevaluation Solution P) - Design Finalize Project Management Plan (PMP) Project Management Plan Draft Final Project Management Plan Submittal CJV Document Processing Submit Draft Final Project Management Plan to CDOT CDOT Review Project Management Plan Acceptance Ign n - Design	65 85 40 20 20 5 0 15 0 101 33 33 15 33 0 15 0 90	65 85 40 20 20 5 0 15 0 101 33 33 15 33 0 15 0 90	29-Aug-17 25-Sep-17 03-Nov-17 17-Nov-17 05-Dec-17 04-Jan-18 11-Jan-18 29-Aug-17 05-Sep-17 05-Sep-17 05-Sep-17 26-Sep-17 29-Sep-17	30-Nov-17 25-Jan-18 03-Jan-18 18-Dec-17 03-Jan-18 10-Jan-18 31-Jan-18 31-Jan-18 23-Jan-18 19-Oct-17 19-Oct-17 25-Sep-17 19-Oct-17 28-Sep-17 28-Sep-17 19-Oct-17 19-Oct-17 19-Oct-17 08-Jan-18 08-Jan-18	30 1 1 1 1 1 1 1 1 7 10 10 10 10 10 10 10 10 10 10	in Analysis of impacts
NE NE NE NE NE NE NE NE NE NE NE NE NE N	EPA.2110 EPA.2120 EPA.2120 EPA.2230 EPA.2130 EPA.2180 EPA.2190 EPA.2210 EPA.2210 EPA.2210 idor Wide Plans and Documents roject Management Plan - Design Project Management Plan (PMF) PMP-1140 PMP-0900 PMP-1150 PMP-1160 PMP-1180 PMP-1180 PMP-1250 Invironmental Compliance - Design Project Management Plan Compliance Plan Plan Plan PMP-1180 ED-1000 ECP-0900	Analysis of impacts Department review of design concept Local agency/stakeholder outreach Development of Form 1399 Public notification of design change Finalize Form 1399 Submit Form 1399 Review & Approval of Reevaluation Approval of Reevaluation P) - Design Finalize Project Management Plan (PMP) Project Management Plan Draft Final Project Management Plan Submittal CJV Document Processing Submit Draft Final Project Management Plan to CDOT CDOT Review Project Management Plan Acceptance gn n - Design Draft Environmental Compliance Plan Environmental Compliance Plan	65 85 40 20 20 5 0 15 0 101 33 33 15 33 0 15 0 90 90 15	65 85 40 20 20 5 0 15 0 101 33 33 15 33 0 15 0 90 90 15	29-Aug-17 25-Sep-17 03-Nov-17 17-Nov-17 05-Dec-17 04-Jan-18 11-Jan-18 29-Aug-17 05-Sep-17 05-Sep-17 05-Sep-17 29-Sep-17 29-Aug-17 29-Aug-17 29-Aug-17 29-Aug-17 29-Aug-17	30-Nov-17 25-Jan-18 03-Jan-18 18-Dec-17 03-Jan-18 10-Jan-18 31-Jan-18 31-Jan-18 23-Jan-18 19-Oct-17 19-Oct-17 25-Sep-17 28-Sep-17 28-Sep-17 19-Oct-17 19-Oct-17 08-Jan-18 08-Jan-18 19-Sep-17 08-Jan-18	30 1 1 1 1 1 1 1 1 1 1 1 1 1	Analysis of impacts Department: review of design concept Local agency/stakeholder outreach Development of Form 1399 Public notification of design change Finalize: Form 1399 Finalize: Form 1399 Finalize: Form 1399 Finalize: Form 1399 Finalize: Review & Approval of Reevaluation Approval of Reevaluation Finalize: Project Management: Plan (PMP) Project Management: Plan (PMP) Project Management: Plan Submittal CJV Document: Processing Submit Draft Final Project Management Plan to CDOT CDOT Review Project: Management: Plan Acceptance
NE NE NE NE NE NE NE NE NE NE NE NE NE N	EPA.2110 EPA.2120 EPA.2120 EPA.2230 EPA.2230 EPA.2130 EPA.2180 EPA.2190 EPA.2220 EPA.2210 idor Wide Plans and Documents roject Management Plan - Design Project Management Plan (PMF) PMP-1140 PMP-0900 PMP-1150 PMP-1160 PMP-1180 PMP-1180 PMP-1250 Invironmental Compliance - Design Ervironmental Compliance Plan ECP-1000 ECP-0900 ECP-0900	Analysis of impacts Department review of design concept Local agency/stakeholder outreach Development of Form 1399 Public notification of design change Finalize Form 1399 Submit Form 1399 Review & Approval of Ree valuation Approval of Reevaluation P) - Design Finalize Project Management Plan (PMP) Project Management Plan Draft Final Project Management Plan Submittal CJV Document Processing Submit Draft Final Project Management Plan to CDOT CDOT Review Project Management Plan Acceptance gn n - Design Draft Environmental Compliance Plan Environmental Compliance Plan Interdisciplinary Review / QC Review / CJV Review	65 85 40 20 20 5 0 15 0 101 33 33 15 33 0 15 0 90 90 15 90 3	65 85 40 20 20 5 0 15 0 101 33 33 15 33 0 15 0 90 90 15 90 3	29-Aug-17 25-Sep-17 03-Nov-17 17-Nov-17 05-Dec-17 04-Jan-18 11-Jan-18 29-Aug-17 05-Sep-17 05-Sep-17 05-Sep-17 29-Sep-17 29-Aug-17 29-Aug-17 29-Aug-17 29-Aug-17 29-Aug-17 29-Aug-17 29-Aug-17	30-Nov-17 25-Jan-18 03-Jan-18 18-Dec-17 03-Jan-18 10-Jan-18 10-Jan-18 31-Jan-18 31-Jan-18 19-Oct-17 19-Oct-17 25-Sep-17 28-Sep-17 28-Sep-17 19-Oct-17 19-Oct-17 08-Jan-18 19-Sep-17 08-Jan-18 19-Sep-17 08-Jan-18 19-Sep-17	30	Analysis of impacts: Department review of design concept Local agency/stakeholder/outreach Development of Form 1399 Public notification of design change If Finalize Form 1399 Submit Form 1399 If Review & Approval of Reevaluation Approval of Reevaluation Approval of Reevaluation Interdisciplinary Project Management Plan (PMP) Project Management Plan Submittal Cy/ Document Processing Submit Draft Final Project Management Plan to CDOT CDOT Review Project Management Plan Acceptance Draft Environmental Compliance Plan Environmental Compliance Plan First Environmental Compliance Plan Environmental Compliance Plan Environmental Compliance Plan
NE NE NE NE NE NE NE NE NE NE NE NE NE N	EPA.2110 EPA.2120 EPA.2120 EPA.2230 EPA.2130 EPA.2180 EPA.2190 EPA.2210 EPA.2210 EPA.2210 idor Wide Plans and Documents roject Management Plan - Design Project Management Plan (PMF) PMP-1140 PMP-0900 PMP-1150 PMP-1160 PMP-1180 PMP-1180 PMP-1250 Invironmental Compliance - Design Project Management Plan Compliance Plan Plan Plan PMP-1180 ED-1000 ECP-0900	Analysis of impacts Department review of design concept Local agency/stakeholder outreach Development of Form 1399 Public notification of design change Finalize Form 1399 Submit Form 1399 Review & Approval of Reevaluation Approval of Reevaluation P) - Design Finalize Project Management Plan (PMP) Project Management Plan Draft Final Project Management Plan Submittal CJV Document Processing Submit Draft Final Project Management Plan to CDOT CDOT Review Project Management Plan Acceptance gn n - Design Draft Environmental Compliance Plan Environmental Compliance Plan	65 85 40 20 20 5 0 15 0 101 33 33 15 33 0 15 0 90 90 15 90	65 85 40 20 20 5 0 15 0 101 33 33 15 33 0 15 0 90 90 15 90	29-Aug-17 25-Sep-17 03-Nov-17 17-Nov-17 05-Dec-17 04-Jan-18 11-Jan-18 29-Aug-17 05-Sep-17 05-Sep-17 05-Sep-17 29-Sep-17 29-Aug-17 29-Aug-17 29-Aug-17 29-Aug-17 29-Aug-17	30-Nov-17 25-Jan-18 03-Jan-18 18-Dec-17 03-Jan-18 10-Jan-18 31-Jan-18 31-Jan-18 23-Jan-18 19-Oct-17 19-Oct-17 25-Sep-17 28-Sep-17 28-Sep-17 19-Oct-17 19-Oct-17 08-Jan-18 08-Jan-18 19-Sep-17 08-Jan-18	30 1 1 1 1 1 1 1 1 1 1 1 1 1	Analysis of impacts: Department review of design concept Local agency/stakeholder/outreach Development of Form 1399 Public notification of design change If Finalize Form 1399 Submit Form 1399 If Review & Approval of Reevaluation Approval of Reevaluation Approval of Reevaluation Interdisciplinary Project Management Plan (PMP) Project Management Plan Submittal Cy/ Document Processing Submit Draft Final Project Management Plan to CDOT CDOT Review Project Management Plan Acceptance Draft Environmental Compliance Plan Environmental Compliance Plan First Environmental Compliance Plan Environmental Compliance Plan Environmental Compliance Plan
NE NE NE NE NE NE NE NE NE NE NE NE NE N	EPA.2110 EPA.2120 EPA.2120 EPA.2230 EPA.2130 EPA.2180 EPA.2190 EPA.2210 EPA.2210 EPA.2210 EPA.2210 EPA.2210 EPA.2210 EPA.2210 EPA.2210 FIOOR Wide Plans and Documents roject Management Plan - Design Project Management Plan (PMF PMP-1140 PMP-0900 PMP-1150 PMP-1160 PMP-1170 PMP-1180 PMP-1250 ENVIRONMENTAL Compliance - Design Environmental Compliance Plan ECP-1000 ECP-0900 ECP-1020 ECP-1040	Analysis of impacts Department review of design concept Local agency/stakeholder outreach Development of Form 1399 Public notification of design change Finalize Form 1399 Submit Form 1399 Review & Approval of Ree valuation Approval of Reevaluation Approval of Reevaluation The inalize Project Management Plan (PMP) Project Management Plan Draft Final Project Management Plan Submittal CJV Document Processing Submit Draft Final Project Management Plan to CDOT CDOT Review Project Management Plan Acceptance In Design Draft Environmental Compliance Plan Environmental Compliance Plan Interdisciplinary Review / QC Review / CJV Review Finalize	65 85 40 20 20 5 0 15 0 101 33 33 15 33 0 15 0 90 90 15 90 3 3	65 85 40 20 20 5 0 15 0 101 33 33 15 33 0 15 0 90 90 15 90 3 3	29-Aug-17 25-Sep-17 03-Nov-17 17-Nov-17 05-Dec-17 04-Jan-18 11-Jan-18 29-Aug-17 05-Sep-17 05-Sep-17 05-Sep-17 29-Sep-17 29-Aug-17 29-Aug-17 29-Aug-17 29-Aug-17 29-Aug-17 29-Aug-17 29-Aug-17 29-Aug-17 29-Sep-17	30-Nov-17 25-Jan-18 03-Jan-18 18-Dec-17 03-Jan-18 10-Jan-18 10-Jan-18 31-Jan-18 31-Jan-18 19-Oct-17 19-Oct-17 25-Sep-17 28-Sep-17 28-Sep-17 19-Oct-17 19-Oct-17 08-Jan-18 19-Sep-17 08-Jan-18 19-Sep-17 08-Jan-18 19-Sep-17	30	Analysis of impacts: Department review of design concept Local agency/stakeholder coureach Development of Form 1399 Public notification of design change Finalize Form 1399 Submit Form 1399 Review & Approval of Reevaluation Approval of Reevaluation Finalize Project Management Plan (PMP) Project Management Plan Draft Final Project Management Plan Submittal OUT Decument Project Management Plan Submittal FOUT Fleview Folget: Management Plan to CDOT Draft Environmental Compliance Plan Interdisciplinary Review // QC Review // CJV Review Finalize
Remainin	EPA.2110 EPA.2120 EPA.2120 EPA.2230 EPA.2230 EPA.2130 EPA.2180 EPA.2190 EPA.2220 EPA.2210 EPA.2210 Idor Wide Plans and Documents roject Management Plan - Design Project Management Plan (PMF) PMP-1140 PMP-0900 PMP-1150 PMP-1160 PMP-1170 PMP-1180 PMP-1180 PMP-1250 Invironmental Compliance - Design Environmental Compliance Plan ECP-1000 ECP-0900 ECP-1020 ECP-1040	Analysis of impacts Department review of design concept Local agency/stakeholder outreach Development of Form 1399 Public notification of design change Finalize Form 1399 Submit Form 1399 Review & Approval of Ree valuation Approval of Reevaluation Approval of Reevaluation P) - Design Finalize Project Management Plan (PMP) Project Management Plan Draft Final Project Management Plan Submittal CJV Document Processing Submit Draft Final Project Management Plan to CDOT CDOT Review Project Management Plan Acceptance Ign Draft Environmental Compliance Plan Environmental Compliance Plan Interdisciplinary Review / QC Review / CJV Review Finalize	65 85 40 20 20 5 0 15 0 101 33 33 15 33 0 15 0 90 90 15 90 3 3	65 85 40 20 20 5 0 15 0 101 33 33 15 33 0 15 0 90 90 15 90 3 3	29-Aug-17 25-Sep-17 03-Nov-17 17-Nov-17 05-Dec-17 04-Jan-18 11-Jan-18 29-Aug-17 05-Sep-17 05-Sep-17 05-Sep-17 29-Sep-17 29-Aug-17 29-Aug-17 29-Aug-17 29-Aug-17 29-Aug-17 29-Aug-17 29-Aug-17 29-Aug-17 29-Sep-17	30-Nov-17 25-Jan-18 03-Jan-18 18-Dec-17 03-Jan-18 10-Jan-18 10-Jan-18 31-Jan-18 31-Jan-18 19-Oct-17 19-Oct-17 25-Sep-17 28-Sep-17 28-Sep-17 19-Oct-17 19-Oct-17 08-Jan-18 19-Sep-17 08-Jan-18 19-Sep-17 08-Jan-18 19-Sep-17	30	Analysis of impacts: Department review of design concept Local agency/stakeholder/outreach Development of Form 1399 Public notification of design change If Finalize Form 1399 Submit Form 1399 If Review & Approval of Reevaluation Approval of Reevaluation Approval of Reevaluation Interdisciplinary Project Management Plan (PMP) Project Management Plan Submittal Cy/ Document Processing Submit Draft Final Project Management Plan to CDOT CDOT Review Project Management Plan Acceptance Draft Environmental Compliance Plan Environmental Compliance Plan First Environmental Compliance Plan Environmental Compliance Plan Environmental Compliance Plan
Remainin Actual Lev	EPA.2110 EPA.2120 EPA.2120 EPA.2230 EPA.2230 EPA.2130 EPA.2180 EPA.2190 EPA.2210 EPA.2210 EPA.2210 idor Wide Plans and Documents roject Management Plan - Design Project Management Plan (PMF) PMP-1140 PMP-0900 PMP-1150 PMP-1160 PMP-1170 PMP-1180 PMP-1250 Invironmental Compliance - Design Environmental Compliance Plan ECP-1020 ECP-1020 ECP-1040 ECP-1040 EQUAL OF Effort Research Compliance Plan ECP-1040 EVEN ENVIRONMENT COMPLIANCE PLAN EVEN ENVIRONMENT COMPLIANCE PLAN EVEN EVEN ENVIRONMENT COMPLIANCE PLAN EVEN EVEN EVEN EVEN EVEN EVEN EVEN EV	Analysis of impacts Department review of design concept Local agency/stakeholder outreach Development of Form 1399 Public notification of design change Finalize Form 1399 Submit Form 1399 Review & Approval of Ree valuation Approval of Reevaluation Approval of Reevaluation The inalize Project Management Plan (PMP) Project Management Plan Draft Final Project Management Plan Submittal CJV Document Processing Submit Draft Final Project Management Plan to CDOT CDOT Review Project Management Plan Acceptance In Design Draft Environmental Compliance Plan Environmental Compliance Plan Interdisciplinary Review / QC Review / CJV Review Finalize	65 85 40 20 20 5 0 15 0 101 33 33 15 33 0 15 0 90 90 15 90 3 3	65 85 40 20 20 5 0 15 0 101 33 33 15 33 0 15 0 90 90 15 90 3 3	29-Aug-17 25-Sep-17 03-Nov-17 17-Nov-17 05-Dec-17 04-Jan-18 11-Jan-18 29-Aug-17 05-Sep-17 05-Sep-17 05-Sep-17 29-Sep-17 29-Aug-17 29-Aug-17 29-Aug-17 29-Aug-17 29-Aug-17 29-Aug-17 29-Aug-17 29-Sep-17	30-Nov-17 25-Jan-18 03-Jan-18 18-Dec-17 03-Jan-18 10-Jan-18 10-Jan-18 31-Jan-18 31-Jan-18 19-Oct-17 19-Oct-17 25-Sep-17 28-Sep-17 28-Sep-17 19-Oct-17 19-Oct-17 08-Jan-18 19-Sep-17 08-Jan-18 19-Sep-17 08-Jan-18 19-Sep-17	30	Analysis of impacts: Department review of design concept Local agency/stakeholder outreach Development of Form 1399 Public notification of design change Finalize Form 1399 Submit Form 1399 Beview & Approval of Reevaluation Approval of Reevaluation Approval of Reevaluation Finalize Project Management Plan (PMP) Project Management Plan Oratit Final Project Management Plan Submittal Outrett Final Project Management Plan to CDOT COD'T Review Project Management Plan Acceptance Interdisciplinate Project Management Plan to CDOT Interdisciplinate Project Management Plan Acceptance Interdisciplinate Project Management Plan Interdisciplinate Plan Acceptance Interdisciplinate Project Management Plan Interdisciplinate Plan Interdis
Remainin	EPA.2110 EPA.2120 EPA.2120 EPA.2230 EPA.2230 EPA.2130 EPA.2180 EPA.2190 EPA.2210 EPA.2210 EPA.2210 idor Wide Plans and Documents roject Management Plan - Design Project Management Plan (PMF) PMP-1140 PMP-0900 PMP-1150 PMP-1160 PMP-1170 PMP-1180 PMP-1250 Invironmental Compliance - Design Environmental Compliance Plan ECP-1020 ECP-1020 ECP-1040 ECP-1040 EQUAL OF Effort Research Compliance Plan ECP-1040 EVEN ENVIRONMENT COMPLIANCE PLAN EVEN ENVIRONMENT COMPLIANCE PLAN EVEN EVEN ENVIRONMENT COMPLIANCE PLAN EVEN EVEN EVEN EVEN EVEN EVEN EVEN EV	Analysis of impacts Department review of design concept Local agency/stakeholder outreach Development of Form 1399 Public notification of design change Finalize Form 1399 Submit Form 1399 Review & Approval of Ree valuation Approval of Reevaluation Approval of Reevaluation P) - Design Finalize Project Management Plan (PMP) Project Management Plan Draft Final Project Management Plan Submittal CJV Document Processing Submit Draft Final Project Management Plan to CDOT CDOT Review Project Management Plan Acceptance Ign Draft Environmental Compliance Plan Environmental Compliance Plan Interdisciplinary Review / QC Review / CJV Review Finalize	65 85 40 20 20 5 0 15 0 101 33 33 15 33 0 15 0 90 90 15 90 3 3	65 85 40 20 20 5 0 15 0 101 33 33 15 33 0 15 0 90 90 15 90 3 3 3	29-Aug-17 25-Sep-17 03-Nov-17 17-Nov-17 05-Dec-17 04-Jan-18 11-Jan-18 29-Aug-17 05-Sep-17 05-Sep-17 05-Sep-17 29-Sep-17 29-Aug-17 29-Aug-17 29-Aug-17 29-Aug-17 29-Aug-17 29-Aug-17 29-Aug-17 29-Aug-17 29-Aug-17 39-Aug-17 39-Aug-17 39-Aug-17	30-Nov-17 25-Jan-18 03-Jan-18 18-Dec-17 03-Jan-18 10-Jan-18 10-Jan-18 31-Jan-18 31-Jan-18 19-Oct-17 19-Oct-17 25-Sep-17 28-Sep-17 28-Sep-17 19-Oct-17 19-Oct-17 08-Jan-18 19-Sep-17 08-Jan-18 19-Sep-17 08-Jan-18 19-Sep-17	30	Analysis of impacts Department review of design concept Local agency/stakeholder outreach Development of Form 1399 Public notification of design change Finalize Form 1399 Submit Form 1399 Finalize From 1399 Review & Approval of Reevaluation Approval of Reevaluation Finalize Project Management Plan (PMP) Project Management Plan (PMP) Project Management Plan Submittal CUV Document/Processing Submit Draft Final Project Management Plan to CDOT CDOT Review Project Management Plan Acceptance District Final Project Management Plan Acceptance In Interdisciplinary Review / QC Review / CJV Review Finalize Front Range
Remainin Actual Lev	EPA.2110 EPA.2120 EPA.2120 EPA.2230 EPA.2230 EPA.2130 EPA.2180 EPA.2190 EPA.2210 EPA.2210 EPA.2210 idor Wide Plans and Documents roject Management Plan - Design Project Management Plan (PMF) PMP-1140 PMP-0900 PMP-1150 PMP-1160 PMP-1170 PMP-1180 PMP-1250 Invironmental Compliance - Design Environmental Compliance Plan ECP-1020 ECP-1020 ECP-1040 ECP-1040 EQUAL OF Effort Research Compliance Plan ECP-1040 EVEN ENVIRONMENT COMPLIANCE PLAN EVEN ENVIRONMENT COMPLIANCE PLAN EVEN EVEN ENVIRONMENT COMPLIANCE PLAN EVEN EVEN EVEN EVEN EVEN EVEN EVEN EV	Analysis of impacts Department review of design concept Local agency/stakeholder outreach Development of Form 1399 Public notification of design change Finalize Form 1399 Submit Form 1399 Review & Approval of Ree valuation Approval of Reevaluation P) - Design Finalize Project Management Plan (PMP) Project Management Plan Draft Final Project Management Plan Submittal CJV Document Processing Submit Draft Final Project Management Plan to CDOT CDOT Review Project Management Plan Acceptance Ign n - Design Draft Environmental Compliance Plan Environmental Compliance Plan Interdisciplinary Review / QC Review / CJV Review Finalize Emaining Work ritical Remaining Work	65 85 40 20 20 5 0 15 0 101 33 33 15 33 0 15 0 90 90 15 90 3 3	65 85 40 20 20 5 0 15 0 101 33 33 15 33 0 15 0 90 90 15 90 3 3	29-Aug-17 25-Sep-17 03-Nov-17 17-Nov-17 05-Dec-17 04-Jan-18 11-Jan-18 29-Aug-17 05-Sep-17 05-Sep-17 05-Sep-17 29-Sep-17 29-Aug-17 29-Aug-17 29-Aug-17 29-Aug-17 29-Aug-17 29-Aug-17 29-Aug-17 29-Aug-17 29-Aug-17 39-Aug-17 39-Aug-17 39-Aug-17	30-Nov-17 25-Jan-18 03-Jan-18 18-Dec-17 03-Jan-18 10-Jan-18 10-Jan-18 31-Jan-18 31-Jan-18 19-Oct-17 19-Oct-17 25-Sep-17 28-Sep-17 28-Sep-17 19-Oct-17 19-Oct-17 08-Jan-18 19-Sep-17 08-Jan-18 19-Sep-17 08-Jan-18 19-Sep-17	30	Analysis of impacts: Department review of design concept Local agency/stakeholder outreach Development of Form 1399 Public notification of design change Finalize Form 1399 Submit Form 1399 Beview & Approval of Reevaluation Approval of Reevaluation Approval of Reevaluation Finalize Project Management Plan (PMP) Project Management Plan Oratit Final Project Management Plan Submittal Outrett Final Project Management Plan to CDOT COD'T Review Project Management Plan Acceptance Interdisciplinate Project Management Plan to CDOT Interdisciplinate Project Management Plan Acceptance Interdisciplinate Project Management Plan Interdisciplinate Plan Acceptance Interdisciplinate Project Management Plan Interdisciplinate Plan Interdis

	Activity Name	Orgi Dui	Rem Dur	Start	Finish	Total _ Float 20	017 2018 2019 2020 2021 2022 2023
500 / 250							
ECP-1050	Draft Environmental Compliance Plan Submittal	0	0	00.0	27-Sep-17	18	Draft Environmental Compliance Plan Submittal
ECP-1060	CJV Document Processing	3	3	28-Sep-17	02-Oct-17	18	I CJV Document Processing
ECP-1070	Submit Draft Environmental Compliance Plan to CDOT	0	0	00 0 1 17	02-Oct-17	18	♦ Submit Draft Environmental Compliance Plan to CDOT
ECP-1080	CDOT Review	15	15	03-Oct-17	23-Oct-17	18	D CDOT Review
ECP-1090	Comment Resolution Meeting (Optional)	1 -	1 -	23-Oct-17	23-Oct-17	18	[Comment Resolution Meeting (Optional):
■ ECP-1100	Incorporate Comments / Revise Draft Environmental Compliance Plan	5	5	24-Oct-17	30-Oct-17	18	I Incorporate;Comments / Revise Draft Environmental Compliance Plan
■ ECP-1120	Interdisciplinary Review / QC Review / CJV Review	3	3	31-Oct-17	02-Nov-17	18	I Interdisciplinary, Review / QC;Review / CJV;Review
■ ECP-1140	Finalize	3	3	03-Nov-17	07-Nov-17	18	1 Finalize
■ ECP-1150	Draft Final Environmental Compliance Plan Submittal	0	0		07-Nov-17	18	Draft Final Environmental Compliance Plan Submittal
■ ECP-1160	CJV Document Processing	5	5	08-Nov-17	14-Nov-17	18	II GJV Document Processing
■ ECP-1170	Submit Draft Final Environmental Compliance Plan to CDOT	0	0		14-Nov-17	18	◆ Şubmit Draft Final Environmental Compliance Plan to CDOT
ECP-1180	CDOT Review	15	15	15-Nov-17	07-Dec-17	18	🗓 CDOT Review:
ECP-1190	Comment Resolution Meeting (Optional)	1	1	07-Dec-17	07-Dec-17	18	Camment Resolution Meeting (Optianal)
■ ECP-1200	Incorporate Comments / Revise Final Environmental Compliance Plan	5	5	08-Dec-17	14-Dec-17	18	II Incorporate Comments:/ Revise:Final Environmental Compliance Plan
= FCD 1210	Final Project Management Plan Cultmittel	0	0		14 Dec 17	18	A Fibril De Sale Mandalahahi Diak Culabini d
ECP-1210	Final Project Management Plan Submittal	0	5	15-Dec-17	14-Dec-17	18	Final Project Management Plan Submittal
■ ECP-1220 ■ ECP-1230	CJV Document Processing Submit Environmental Compliance Plan to CDOT	5		13-Dec-17	21-Dec-17	18	CUV Decument Processing Submit Environmental Compliance Plan to CDOT.
ECP-1230 ECP-1240	CDOT Approval - Project Management Plan	10	10	22-Dec-17	21-Dec-17	18	♦ Submit:Environmental Compliance Plan to CDOT □ CDOT Approval: Project:Management:Plan
ECP-1240	Environmental Compliance Plan Approval	0	0	22-D60-17	08-Jan-18 08-Jan-18	18	Environmental Compliance Plan Approval
Management of Traffic (MOT)	Environmental compliance Fian Apploval	101	101	29-Aug-17	23-Jan-18	7	Ψ. Επνικατιπετίται κοιπριαπός παιταγρίοναι
Transportation Management	t Plan	101	101	29-Aug-17 29-Aug-17	23-Jan-18 23-Jan-18	7	
MOTCOR1000	Prepare Draft Transportation Management Plan	20	20	29-Aug-17	26-Sep-17	7	☐ Prepare Draft Transportation Management Plan
MOTCOR1000	Draft Transportation Management Plan	101	101	29-Aug-17 29-Aug-17	23-Jan-18	7	Draft Transportation Management Plan
MOTCOR1020	Interdisciplinary Review / QC Review / CJV Review	5	5	27-Sep-17	03-Oct-17	7	Interdisciplinary, Review / QC Review / CJV:Review
MOTCOR1040	Finalize	3	3	04-Oct-17	06-Oct-17	7	Finalize
MOTCOR1050	Draft Traffic Management Plan Submittal	0	0	04 000 17	06-Oct-17	7	♦ Draft Traffic Management Plan Submittal
MOTCOR1060	CJV Document Processing	5	5	09-Oct-17	13-Oct-17	7	I CJV Document Processing
MOTCOR1070	Submit Draft Traffic Management to CDOT	0	0	03 00: 17	13-Oct-17	7	Submit Draft; Traffic Management to CDOT:
MOTCOR1080	CDOT Review	15	15	16-Oct-17	03-Nov-17	7	CDOT Review
MOTCOR1090	Comment Resolution Meeting (Optional)	1	1	03-Nov-17	03-Nov-17	7	1 Comment Resolution Meeting (Optional)
MOTCOR1100	Incorporate Comments / Revise Draft Traffic Management Plan	5	5	06-Nov-17	10-Nov-17	7	I Incorporate Comments / Revise Draft Traffic Management Plan
MOTCOR1120	Interdisciplinary Review / QC Review / CJV Review	5	5	13-Nov-17	17-Nov-17	7	I Interdisciplinary Review / QC Review / CJV Review
MOTCOR1140	Finalize	3	3	20-Nov-17	22-Nov-17	7	I Finalize
MOTCOR1150	Draft Final Traffic Management Plan Submittal	0	0	201101 17	22-Nov-17	7	♦ Draft:Final:Traffic Management Plan Submittal
MOTCOR1160	CJV Document Processing	5	5	27-Nov-17	01-Dec-17	7	II CJV Document Processing
MOTCOR1170	Submit Draft Final Traffic Management Plan to CDOT	0	0		01-Dec-17	7	♦ Submit Draft Final Traffic Management Plan to CDOT
MOTCOR1180	CDOT Review	15	15	04-Dec-17	22-Dec-17	7	☐ CDOT Review
MOTCOR1190	Comment Resolution Meeting (Optional)	1	1	22-Dec-17	22-Dec-17	7	I; Comment Resolution:Meeting;(Optional);
MOTCOR-1195	Final Transportation Management Plan	20	20	26-Dec-17	23-Jan-18	7	□ Final Transportation Management Plan
MOTCOR1200	Incorporate Comments / Revise Final Traffic Management Plan	5	5	26-Dec-17	02-Jan-18	7	II Incorporate Comments / Revise Final Traffic Management Plan
MOTCOR1210	Final Traffic Management Plan Submittal	0	0		02-Jan-18	7	♦ Final Traffic Management Plan Submittal
MOTCOR1220	CJV Document Processing	5	5	03-Jan-18	09-Jan-18	7	I CJV Document Processing
MOTCOR1230	Submit Final Traffic Management Plan to CDOT	0	0		09-Jan-18	7	♦ Submit Final Traffic Management Plan to CDOT
MOTCOR1240	CDOT Approval - Traffic Management Plan	10	10	10-Jan-18	23-Jan-18	7	III: CDOT Approval -: Traffic Management Plan
MOTCOR1250	Transportation Management Plan Approval	0	0		23-Jan-18	7	◆ Transportation Management Plan Approval
Submittals / Deliverables prior to	NTP1	72	72	11-Aug-17	18-Dec-17	18	
Schedule 8		72	72	11-Aug-17	18-Dec-17	18	
DEL.1010	WBS BY NTP1	30	30	11-Aug-17	22-Sep-17	29	□ WBS; BY NTP1;
DEL.1014	Site Survey / Mark Right-of-Way Boundaries	30	30	11-Aug-17	22-Sep-17	29	∷ Site Survey / Mark Right+of-Way Boundaries
DEL.1030	Progress Report format BY NTP1	30	30	11-Aug-17	22-Sep-17	29	Progress Report format BY NTP1
■ DEL.1040	Schedule Work Plan BY NTP1	30	30	11-Aug-17	22-Sep-17	29	□ Schedule Work Plan BY NTP1
■ DEL.1050	Developer Provided Facilities BY NTP1	30	30	11-Aug-17	22-Sep-17	29	□ Developer Provided Facilities BY NTP1
■ DEL.1060	Pre-construction photo and video survey BY NTP1	30	30	11-Aug-17	22-Sep-17	29	. □ Pre-construction photo and video survey BY:NTP1
■ DEL.1070	Project Directory BY NTP1	30	30	11-Aug-17	22-Sep-17	29	Project Directory BY NTP1
DEL.1080	Developer DCS correspondence categorization and serialization method BY NTP1	30	30	11-Aug-17	22-Sep-17	29	Developer DCS correspondence categorization and serialization method BY NTP1
■ DEL.1090	Safety Management Plan (SMP) BY NTP1	30	30	11-Aug-17	22-Sep-17	29	Safety Management Plan (SMP) BY NTP1
■ DEL.1110	Durability Plan BY NTP1	25	25	13-Sep-17	17-Oct-17	12	Durability Plan BY:NTP1
DEL.1140	Durability Plan 60 Calendar Days after the issuance of NTP1	30	30	18-Oct-17	16-Nov-17*	47	□ Durability Plan 60 Calendar Days after the issuance of NTP1
	Remaining Work			AL 70			

Actual Work

Milestone

Page 3 of 399 TASK filter: All Activities





Activity ID		Activity Name	Orgl Dur	Rem Dur	Start	Finish	Total
							Float 2017 2018 2019 2020 2021 2022 2023 2024
	■ DEL.1130	Evidence of ASQ certification of ICMP and CPCM as per Section 6.2.7.f BY NTP2	30	30	03-Nov-17	18-Dec-17	31 Evidence of ASQ certification of ICMP and CPCM as per Section 6.2.7.f BY NTP.2
	Baseline Schedule	NIF2	47	47	29-Aug-17	02-Nov-17	
	QMPS1-1265	Finalize - Baseline Schedule	29	29	29-Aug-17	09-Oct-17	0 Finalize;- Baseline;Schedule
	■ QMPS1-1260	Develop Baseline Schedule	47	47	29-Aug-17	02-Nov-17	0 Develop Baseline Schedule
	■ QMPS1-1270	Final Baseline Schedule Submittal	0	0	23-Aug-17	09-Oct-17	0
	QMPS1-1310	CJV Document Processing -Baseline Schedule	3	3	10-Oct-17	12-Oct-17	0 CJV Document Processing - Baseline Schedule
		-	0	0	10-001-17		0
	QMPS1-1320	Submit Baseline Schedule to CDOT for Review & Comment	-	-	10.0-1.17	12-Oct-17	
	QMPS1-1280	CDOT Review - Baseline Schedule	15 0	15	13-Oct-17	02-Nov-17	0 CDOT Review - Baseline Schedule O ♦ Baseline Schedule Approved
	@ QMPS1-1380	Baseline Schedule Approved	-	0	11 0 17	02-Nov-17	
	Schedule 14	Developed Communication Town Details for left mostly Oak Districtly	30	30	11-Aug-17	22-Sep-17	29
	■ DEL.1190	Developer's Communications Team Details for Information Only - Prior to the issuance of NTP1	30	30	11-Aug-17	22-Sep-17	29 Developer's Communications Team Details for Information Only - Prior to the issuance of NT P1
	DEL.1200	Public Involvement Services Contact Sheet for Information Only - Prior to the issuance of NTP1	30	30	11-Aug-17	22-Sep-17	29 Public Involvement Services Contact Sheet for Information Only - Prior to the issuance of NTP1
	■ DEL.1210	Construction Period Communications Plan (CPCP) - Prior to the issuance of NTP1	30	30	11-Aug-17	22-Sep-17	29 Construction Period Communications Plan (CPCP) - Prior to the issuance of NTP1
	DEL.1240	Crisis Communications Plan (CCP) - Prior to the issuance of NTP1	30	30	11-Aug-17	22-Sep-17	29 Crisis Communications Plan (CCP) - Prior to the issuance of NTP1
	Schedule 15		30	30	11-Aug-17	22-Sep-17	29
	■ DEL.1150	Details of the Civil Rights Program Manager (CRPM) Prior to the issuance of NTP1	30	30	11-Aug-17	22-Sep-17	29 Details of the Civil Rights Program Manager (CRPM) Prior to the issuance of NTP1
	■ DEL.1160	Small and Disadvantaged Business Participation Plan (SDBPP) Prior to the issuance of NTP1	30	30	11-Aug-17	22-Sep-17	29 Small and Disadvantaged Business Participation Plan (SDBPP) Prior to the issuarice of NTP1
	■ DEL.1170	Workforce Development Plan (WDP) Prior to the issuance of NTP1	30	30	11-Aug-17	22-Sep-17	29 Development Plan (WDP) Prior to the issuance of NTP1
	Submittals / Deliverables prior to	NTP2	155	155	25-Sep-17	03-May-18	
	Schedule 10		40	40	25-Sep-17	17-Nov-17	50
	■ DEL.1260	Existing Signing and Striping Inventory Prior to the issuance of NTP2	40	40	25-Sep-17	17-Nov-17	50 Existing Signing and Striping Inventory Prior to the issuance of NTP2
	DEL.1270	Existing Lighting Inventory List Prior to the issuance of NTP2	40	40	25-Sep-17	17-Nov-17	50 Existing Lighting Inventory List Prior to the issuance of NTP2
	DEL.1280	List of MOT Task Force Members Prior to the issuance of NTP2	40	40	25-Sep-17	17-Nov-17	50 List of MOT Task Force Members Prior to the issuance of NTP2
	DEL.1290	Incident Management Plan (IMP) Prior to the issuance of NTP2	40	40	25-Sep-17	17-Nov-17	50 Incident Management, Plan (IMP) Prior to the issuance of NTP2
	DEL.1300	Transpiration Management Plan (TMP) Prior to the issuance of NTP2	40	40	25-Sep-17	17-Nov-17	50 Transpiration Management Plan (TMP) Prior to the issuance of NTP2
	BEE.1000	Transpiration Management Flam (TMI) Fine to the localities of TTT 2		10	20 Cop 17	17 1404 17	
	Schedule 14		155	155	25-Sep-17	03-May-18	0
	DEL.1250	Existing Landscape Site Inventory Prior to the issuance of NTP2	20	20	25-Sep-17	20-Oct-17	70 Existing Landscape Site Inventory Prior to the issuance of NTP2
	■ DEL.1220	Stakeholder Distribution List Prior to the issuance of NTP2	40	40	03-Nov-17	03-Jan-18	21 Stakeholder Distribution List Prior to the issuance of NTP2
	■ DEL.1230	CPCP Quarterly Report 90 CD's After the issuance of NTP2	20	20	06-Apr-18	03-May-18*	0 GPCP Quarterly Report 90 CD's After the issuance of NTP2
	Schedule 15	, , , , , , , , , , , , , , , , , , , ,	20	20	03-Nov-17	04-Dec-17	41
	■ DEL.1180	Community Development Program report Prior to the issuance of NTP2	20	20	03-Nov-17	04-Dec-17	41
	la billion at a m		400	100	00.4	04 5-1-40	
	obilization	MIT OF WIT				01-Feb-18	
	KPM.0350	Mobilize Staff / Team	108	108		01-Feb-18	0 Mobilize Staff / Team
	KPM.0275	Setup Offices / Co-locate with Team	30	30	17-Oct-17	29-Nov-17	44 ☐ Setup Offices / Co-locate with Team
	esign		390	390	28-Aug-17		641
	Corridor Wide Plans and Docume		266	266	28-Aug-17		244
		stem (ITS) / Electronic Toll Collection (ETC)	194	194	12-Dec-17	14-Sep-18	244
		6 Level) Plan Package - Corridor Wide	93	93	12-Dec-17	23-Apr-18	0
	☐ IC.20.10.1000	ITS and ETC Preliminary Design (30%)	93	93	12-Dec-17	23-Apr-18	0 ITS and ETC Preliminary Design (30%)
	☐ IC.20.10.1010	ITS System Preliminary Design Roll Plot	55	55	12-Dec-17	28-Feb-18	0 ITS \$ystem Prelliminary Design Roll Plot
	☐ IC.20.10.1020	Cross Sections for ITS and ETC Structures, 30%	55	55	12-Dec-17	28-Feb-18	0 Cross Sections for JTS and ETC Structures, 30%
	■ IC.20.10.1030	ITS Pole and Tower Cross Sections for CCTV, MVRD, TTI, DSRC Poles, RWIS, and Env Friction	55	55	12-Dec-17	28-Feb-18	0 ITS Pole and Tower Cross Sections for CCTV, MVRD, TTI, DSRC Poles, RWIS, and Env Friction
	■ IC.20.10.1040	Ramp Metering Equipment and Ground Mounted Cabinet Cross Sections, 30%	55	55	12-Dec-17	28-Feb-18	0 Ramp Metering Equipment and Ground Mounted Cabinet Cross Sections, 30%
	■ IC.20.10.1050	Corridor Wide ITS / ETC - Interdiscipline Coordination	60	60	12-Dec-17	07-Mar-18	0 Cornidor Wide ITS://ETC - Interdiscipline Codrdination
	■ IC.20.10.1060	Corridor Wide ITS / ETC - Profile Plans for LUS, SMVMS, DMS and VTMS	55	55	12-Dec-17	28-Feb-18	0 Corridor Wide ITS / ETG - Profile Plans for LUS, SMVMS, DMS and VTMS Structures, 30%
		Structures, 30%					
	☐ IC.20.10.1070	Corridor Wide ITS / ETC - CCTV and DSRC Coverage Plans, 30%	55	55	12-Dec-17	28-Feb-18	0 Corridor: Wide ITS / ETC - CCTV and DSRC Coverage Plans, 30%
	■ IC.20.10.1080	Corridor Wide ITS / ETC - 30% Plan Package	5	5	01-Mar-18	07-Mar-18	0 I Corridor Wide ITSI/ETC - 30% Plan Package:
	■ IC.20.10.1090	Corridor Wide ITS / ETC - QC / CJV / Interdiscipline Review	5	5	08-Mar-18	14-Mar-18	0 I Corridor Wide ITS / ETC - QC / CJV / Interdiscipline Review
	☐ IC.20.10.1120	Corridor Wide ITS / ETC - Finalize 30% Plan Package	3	3	15-Mar-18	19-Mar-18	0 I. Corridor Wide ITS / ETC - Finalize 30% Plan Package
Actu	maining Level of Effort ual Level of Effort	Remaining Work Critical Remaining Work		NTR	AL 70		Front Range
Acti	ual Work	Milestone		filter: All			Mobility Group

Activity ID		Activity Name	Orgl Dur	Rem Dur	Start	Finish	Total Float 20	17 2018 2019 2020 2021 2022 2023 2024
	■ IC.20.10.1130	Corridor Wide ITS / ETC - (30% Level) Plan Package Submittal	0	0		19-Mar-18	0	♦ Corridor Wide (ITS / ETC; - (30% Level) Plan Package Submittat
	IC.20.10.1140	Corridor Wide ITS / ETC - CJV Document Processing	5	5	20-Mar-18	26-Mar-18	0	II: Corridor Wide ITS / ETC - CJV Document Processing
	IC.20.10.1150	Corridor Wide ITS / ETC - Submit Preliminary (30% Level) Plan Package to CDOT	0	0		26-Mar-18	0	◆ Corridor Wide ITS / ETC - Submit Prellminary (30% Lével) Plan Package to CDOT
	☐ IC.20.10.1160	Corridor Wide ITS / ETC - CDOT Review - 30%	15	15	27-Mar-18	16-Apr-18	0	□ Corridor Wide;ITS /:ETC:- CDOT:Review - 30%
	■ IC.20.10.1170	Corridor Wide ITS / ETC - Comment Resolution Meeting (Optional)	1	1	16-Apr-18	16-Apr-18	0	Córridor Wide:ITS /:ETC:- Comment Resolutión Meeting:(Optional);
	■ IC.20.10.1180	Corridor Wide ITS / ETC - Comment incorporation / Disposition	5	5	17-Apr-18	23-Apr-18	0	☐ Corridor Wide ITS / ETC - Comment incorporation / Disposition ☐ Corridor Wide ITS / ETC - Comment incorporation / Disposition ☐ Corridor Wide ITS / ETC - Comment incorporation / Disposition ☐ Corridor Wide ITS / ETC - Comment incorporation / Disposition ☐ Corridor Wide ITS / ETC - Comment incorporation / Disposition ☐ Corridor Wide ITS / ETC - Comment incorporation / Disposition ☐ Corridor Wide ITS / ETC - Comment incorporation / Disposition ☐ Corridor Wide ITS / ETC - Comment incorporation / Disposition ☐ Corridor Wide ITS / ETC - Comment incorporation / Disposition ☐ Corridor Wide ITS / ETC - Comment incorporation / Disposition ☐ Corridor Wide ITS / ETC - Comment incorporation / Disposition
	ITS and ETC Device and Mater		101	101	24-Apr-18	14-Sep-18	244	
	□ IC.03.20.1000	Corridor Wide (including Cover), ITS and ETC Device and Material Spec She	ets 81	81	24-Apr-18	16-Aug-18	244	Corridor Wide (including Cover), ITS and ETC Device and Material Spec Sheets
	■ IC.03.20.1010	Draft Corridor Wide ITS and ETC Device and Material Spec Sheets	20	20	24-Apr-18	21-May-18	244	☐: Draft Corridor Wide ITS and ETC Device and Material Spec Sheets
	■ IC.03.20.1020	Corridor Wide ITS and ETC Device and Material Spec Sheets - QC / CJV / Interdiscipline Review	5	5	22-May-18	29-May-18	244	It : Corridor;Wide ITS and ETC Device and Material Spec Sheets - QC / CJV / Interdiscipline Review
	☐ IC.03.20.1050	Draft Corridor Wide ITS and ETC Device and Material Spec Sheets - Finalize	3	3	30-May-18	01-Jun-18	244	Draft Corridor Wide ITS and ETC Device and Material Spec Sheets - Finalize
	C.03.20.1060	Draft Draft Corridor Wide ITS and ETC Device and Material Spec Sheets Submittal	0	0		01-Jun-18	244	◆ Draft Draft Corridor Wide:ITS and ETC Device and Material Spec Sheets Submittal
	☐ IC.03.20.1070	Draft Corridor Wide ITS and ETC Device and Material Spec Sheets - CJV Document Processing	5	5	04-Jun-18	08-Jun-18	244	II Draft Corridor Wide ITS and ETC Device and Material Spec Sheets - CJV Document Processing
	☐ IC.03.20.1080	Submit Draft Corridor Wide ITS and ETC Device and Material Spec Sheets	0	0		08-Jun-18	244	◆ Submit Draft Corridor Wide ITS and ETC Device and Material Spec Sheets
	☐ IC.03.20.1090	Draft Corridor Wide ITS and ETC Device and Material Spec Sheets - CDOT Review - 100%	15	15	11-Jun-18	29-Jun-18	244	☐ Draft;Corridor, Wide ITS and ETC Device and Material Spec Sheets - CDOT Review - 100%
	☐ IC.03.20.1100	Draft Corridor Wide ITS and ETC Device and Material Spec Sheets - Comme Resolution Meeting	nt 1	1	29-Jun-18	29-Jun-18	244	I Draft; Corridor, Wide ITS and ETC Device and Material Spec Sheets - Comment Resplution Meeting
	☐ IC.03.20.1110	Incorporate Comments / Revise Draft Corridor Wide ITS and ETC Device and Material Spec Sheets	j 5	5	02-Jul-18	09-Jul-18	244	II : Incorporate Comments / Revise Draft;Corridor;Wide ITS and ETC Device and Material;Spec Sheets
	■ IC.03.20.1120	Draft Final Corridor Wide ITS and ETC Device and Material Spec Sheets - QCCJV / Interdiscipline Review	5	5	10-Jul-18	16-Jul-18	244	II Draft Final Corridor Wide ITS and ETC Device and Material Spec Sheets - QC / CJV / Interdiscipline Review
	■ IC.03.20.1150	Finalize Corridor Wide ITS and ETC Device and Material Spec Sheets	3	3	17-Jul-18	19-Jul-18	244	II: Finalize Corridor Wide ITS and ETC Device and Material Spec Sheets
	■ IC.03.20.1160	Final Corridor Wide ITS and ETC Device and Material Spec Sheets Submittal	0	0		19-Jul-18	244	♦ Final Corridor Wide ITS and ETC Device and Material Spec Sheets Submittal
ш	☐ IC.03.20.1170	Final Corridor Wide ITS and ETC Device and Material Spec Sheets - CJV Document Processing	5	5	20-Jul-18	26-Jul-18	244	It Final Corridor Wide ITS and ETC Device and Material Spec Sheets - CUV Document Processing
ш	☐ IC.03.20.1180	Submit Draft Final Corridor Wide ITS and ETC Device and Material Spec She to CDOT	ets 0	0		26-Jul-18	244	♦ Submit Draft Final Corridor Wide ITS and ETC Device and Material Spec Sheets to CDOT
ш	☐ IC.03.20.1190	Draft Final Corridor Wide ITS and ETC Device and Material Spec Sheets - CDOT Review - 100%	15	15	27-Jul-18	16-Aug-18	244	☐ Draft Final;Corridor Wide ITS and ETC Device and Material;Spec;Sheets - CDOT Review;-:100%
ш	☐ IC.03.20.1200	Draft Final Corridor Wide ITS and ETC Device and Material Spec Sheets - Comment Resolution Meeting	1	1	16-Aug-18	16-Aug-18	244	I: Draft Final;Corridor;Wide ITS and ETC Device and Material;Spec Sheets - Comment Resolution Meeting
	C.03.30.1000	Final Corridor Wide ITS and ETC Device and Material Spec Sheets	20	20	17-Aug-18	14-Sep-18	244	📮 Final Conridor Wide:ITS and ETC Device and Material Spec Sheets
	☐ IC.03.30.1010	Incorporate Comments / Revise Final Corridor Wide ITS and ETC Device and Material Spec Sheets	5	5	17-Aug-18	23-Aug-18	244	II Incorporate Comments / Revise Final Corridor Wide ITS and ETC Device and Material Spec Sheets
	C.03.30.1020	Final Corridor Wide ITS and ETC Device and Material Spec Sheets Submitta	0	0		23-Aug-18	244	◆ Final Corridor Wide ITS and ETC Device and Material Spec Sheets Submittal
	☐ IC.03.30.1030	Corridor Wide ITS and ETC Device and Material Spec Sheets - CJV Docume Processing	nt 5	5	24-Aug-18	30-Aug-18	244	II :Corridor Wide ITS and ETC Device and Material Spec Sheets - CJV Document Propessing
	☐ IC.03.30.1040	Submit Final Corridor Wide ITS and ETC Device and Material Spec Sheets to CDOT	0	0		30-Aug-18	244	♦ Submit Final Corridor Wide ITS and ETC Device and Material Spec Sheets to CDOT
	☐ IC.03.30.1050	CDOT Approval - Corridor Wide ITS and ETC Device and Material Spec She	ets 10	10	31-Aug-18	14-Sep-18	244	CDOT Approval - Corridor Wide ITS and ETC Device and Material Spec Sheets
	☐ IC.03.30.1060	Corridor Wide ITS and ETC Device and Material Spec Sheets - Approval	0	0		14-Sep-18	244	◆ Corridor Wide:ITS and ETC Device and Material Spec Sheets: - Approval
	Drainage		172	172	25-Sep-17	29-May-18	153	
	Drainage Concept Report 30%		59	59	25-Sep-17	18-Dec-17	103	
	☐ DRNA1A1310	Corridor Wide Drainage 30% - Drainage Concept Report - 30% Corridor Wid	e 49	49	25-Sep-17	04-Dec-17	53	Corridor Wide Drainage 30% - Drainage Concept Report: 30% Corridor Wide
	■ DRNA1A1160	Corridor Wide Drainage 30% - Pond Design	20	20	25-Sep-17	20-Oct-17	54	□ Corridor Wide Drainage 30% - Pond Design
	■ DRNA1A1170	Corridor Wide Drainage 30% - Details	20	20	25-Sep-17	20-Oct-17	54	□ Corridor Wide Drainage 30% - Details
	■ DRNA1A1180	Corridor Wide Drainage 30% - Profiles	20	20	25-Sep-17	20-Oct-17	54	🔲 Corridor Wide Drainage 30% - Profiles
	■ DRNA1A1190	Corridor Wide Drainage 30% - Hydraulics	20	20	25-Sep-17	20-Oct-17	54	□ Conridor Wide Drainage 30% - Hydraulics
	Remaining Level of Effort R	Remaining Work						
			CFI	NTR	4L 70			Central 70
	Actual Level of Effort C	Critical Remaining Work						
	Actual Work ♦ N	filestone		Page 5 of				Front Range
			IASK	K filter: All	ACTIVITIES			Mobility Group
		<u> </u>						

	Activity Name	Jorgi Dul	Rem Du	r Start	Finish	Float 20	17 2018 2019 2020 2021 2022 2023 J \$ J J J J J J J
■ DRNA1A1200	Corridor Wide Drainage 30% - Hydrology	20	20	25-Sep-17	20-Oct-17	54	□: Corridor Wide Drainage 30% - Hydrology
■ DRNA1A1300	Corridor Wide Drainage 30% - Preliminary 30% Plan Package	20	20	25-Sep-17	20-Oct-17	54	□: Corridor Wide: Drainage 30% - Preliminary 30%: Plan Package
■ DRNA1A1290	Corridor Wide Drainage 30% - QC / CJV / Interdiscipline Review	5	5	23-Oct-17	27-Oct-17	54	I Corridor: Wide Drainage 30% - QC / CJV / Interdiscipline Review:
■ DRNA1A1230	Corridor Wide Drainage 30% - Finalize	3	3	30-Oct-17	01-Nov-17	54	l Corridor Wide Drainage 30% - Finalize
DRNA1A1280	Corridor Wide Drainage 30% - Drainage Concept Report (30% Level) Plan	0	0	00 000 17	01-Nov-17	54	◆ Corridor Wide Drainage 30% - Drainage Concept Report (30% Level) Plan Package Submittal
BINAIAI200	Package Submittal				01-1107-17	54	Y COLLOS, Wide Prairiage 30% - Prairiage Collogia (30% Leve) Frairi actage Collinia
DRNA1A1220	Corridor Wide Drainage 30% - CJV Document Processing	5	5	02-Nov-17	08-Nov-17	54	I Corridor Wide Drainage 30% - CJV Document Processing
■ DRNA1A1210	Corridor Wide Drainage 30% - Submit Preliminary (30% Level)Plan Package to CDOT	0	0		09-Nov-17	53	♦ Corridor Wide Drainage 30% - Submit Preliminary (β0% Level)Plan Package to CDOT
DRNA1A1270	Corridor Wide Drainage - CDOT 30% Review	15	15	10-Nov-17	04-Dec-17	53	□ Corridor Wide Drainage - CDOT 30% Review
■ DRNA1A1260	Corridor Wide Drainage 30% - Comment Resolution Meeting (Optional)	1	1	04-Dec-17	04-Dec-17	53	1 Corridor Wide Drainage 30% - Comment Resolution Meeting (Optional)
	<u> </u>	10	10				
DRNA1A1320	Corridor Wide Drainage 30% - Incorporate / Disposition CDOT Comments	10	10	05-Dec-17	18-Dec-17	103	□ Corridor Wide Drainage 30% - Incorporate / Disposition CDOT Comments
Master Water Quality Report		113	113	25-Sep-17	06-Mar-18	64	
■ DC.15.10-1000	Master Water Quality Report	113	113	25-Sep-17	06-Mar-18	64	Master Water Quality Report:
DC.15.10-1010	Prepare Draft Master Water Quality Report	20	20	25-Sep-17	20-Oct-17	54	□ Prepare Draft Master Water Quality Report
DC.15.10-1020	QC / CJV / Interdiscipline Review - Master Water Quality Report	5	5	23-Oct-17	27-Oct-17	54	I QC /:CJV / Interdiscipline Review - Master Water Quality Report
DC.15.10-1050	Finalize - Master Water Quality Report	3	3	30-Oct-17	01-Nov-17	54	l Finalize - Master Water Quality Report
DC.15.10-1060	Draft Master Water Quality Report Submittal	0	0	00 000 17	01-Nov-17	54	◆ Draft Master Water Quality Report Submittal
DC.15.10-1070	CJV Document Processing - Draft Master Water Quality Report	5	5	02-Nov-17	08-Nov-17	64	CJV:Document Processing - Draft Master; Water; Quality Report
DC.15.10-1070	Submit Draft Master Water Quality Report to CDOT / COD	0	0	02-1100-17	08-Nov-17	64	Submit Draft Master; Water; Quality, Report to; CDQT; //COD;
DC.15.10-1000	Master Water Quality Report - CDOT / COD Review - 30%	15	15	09-Nov-17	01-Dec-17	64	□ Master Water Quality Report - CDOT/ COD Review - 30%
DC.15.10-1090	Master Water Quality Report - Comment Resolution Meeting (Optional)	1	10	01-Dec-17	01-Dec-17	64	I Master Water Quality Report - Comment Resolution Meeting (Optional)
DG.13.10-1100	Master Water Quality Report - Comment Resolution Meeting (Optional)	'	Į.	01-Dec-17	01-Dec-17	04	i Masier Water Quality nepoti- Comment nesolutor Meeting (Optional)
DC.15.10-1110	Incorporate Comments / Revise Draft Master Water Quality Report	10	10	04-Dec-17	15-Dec-17	64	1 Incorporate Comments/ Revise Draft Master Water Quality Report
DC.15.10-1120	Master Water Quality Report - QC / CJV / Interdiscipline Review	5	5	18-Dec-17	22-Dec-17	64	I Master Water Quality Report - QC / CJV / Interdiscipline Review
DC.15.10-1150	Master Water Quality Report - Finalize	10	10	26-Dec-17	09-Jan-18	64	Master Water Quality Report - Finalize
DC.15.10-1160	Draft Final Master Water Quality Report Submittal	0	0		09-Jan-18	64	◆ Draft Final Master Water Quality Report Submittal
■ DC.15.10-1170	CJV Document Processing - Draft Master Water Quality Report	5	5	10-Jan-18	16-Jan-18	64	I CJV Document Processing - Draft Master, Water, Quality Report
DC.15.10-1180	Submit Draft Final Water Quality Report to CDOT / COD	0	0		16-Jan-18	64	Submit Draft; Final; Water; Quality Report to; CDOT; / COiD
DC.15.10-1190	CDOT / COD Review - Master Water Quality Report - 30%	15	15	17-Jan-18	06-Feb-18	64	□ CDOT / COD Review - Master Water Quality Report - 30%
DC.15.10-1200	Comment Resolution Meeting (Optional) - Master Water Quality Report	1	1	06-Feb-18	06-Feb-18	64	I Comment Resolution Meeting (Optional) - Master Water Quality Report
			_				
DC.15.10-1210	Incorporate Comments / Revise Final Master Water Quality Report	5	5	07-Feb-18	13-Feb-18	64	ն Incorporate Comments / Revise Final Master Water Quality Report
DC.15.10-1220	Final Water Quality Report Submittal - Master Water Quality Report	0	0		13-Feb-18	64	♦ Final Water Quality Report Submittal - Master Water Quality Report
DC.15.10-1230	CJV Document Processing - Master Water Quality Report	5	5	14-Feb-18	20-Feb-18	64	II CJV Document Processing ∹Master Water Quality Report
DC.15.10-1240	Submit Final Master Water Quality Report to CDOT / COD	0	0		20-Feb-18	64	◆ Submit Final Master Water Quality Report to CDOT / COD
DC.15.10-1250	CDOT / COD Approval - Master Water Quality Report	10	10	21-Feb-18	06-Mar-18	64	□ CDOT /:COD Approval - Master:Water Quality Report
DC.15.10-1260	Master Water Quality Report Approval	0	0	211 00 10	06-Mar-18	64	◆ Master Water Quality Report Approval
Master Drainage Report	mader train adamy reports pprova	123	123	25-Sep-17	20-Mar-18	64	
DC.10.10.1000	Master Drainage Report	123	123	25-Sep-17	20-Mar-18	64	Master Drainage Report
DC.10.10.1010	Prepare Draft Master Drainage Report	20	20	25-Sep-17	20-Oct-17	54	□ Prepare Draft Master Drainage Report
DC.10.10.1020	QC / CJV / Interdiscipline Review - Master Water Quality Report	5	5	23-Oct-17	27-Oct-17	54	I QQ /QJV / Interdiscipline Review - Master Water Quality Report
■ DC.10.10.1050	Finalize - Master Drainage Report	3	3	30-Oct-17	01-Nov-17	54	Finalize - Master Drainage Report
DC.10.10.1060	Draft Master Drainage Report Submittal	0	0		01-Nov-17	54	. ♦ Draft Master Drainage Report Submittal
DC.10.10.1070	CJV Document Processing - Master Drainage Report	5	5	02-Nov-17	08-Nov-17	75	CJV Document Processing - Master Drainage Report
DC.10.10.1080	Submit Draft Master Drainage Report to CDOT	0	0		08-Nov-17	75	♦ Submit Draft Master Drainage Report to CDOT
DC.10.10.1090	CDOT Review - Master Drainage Report - 30%	15	15	09-Nov-17	01-Dec-17	75	□ CDOT Review: Master Drainage Report: 30%
DC.10.10.1000	Comment Resolution Meeting (Optional) - Master Drainage Report	1	1	01-Dec-17	01-Dec-17	75	I ;Comment;Resolution Meeting (Optional) - Master Drainage;Report
= DC 10 10 1110	Incorporate Comments / Device Dueft Master During	10	10	04.0-: 47	15 Dec 47	75	
DC.10.10.1110	Incorporate Comments / Revise Draft - Master Drainage Report	10	10	04-Dec-17	15-Dec-17	75	II Incorporate Comments:/ Revise:Draft -: Master Drainage Report:
DC.10.10.1120	QC / CJV / Interdiscipline Review - Master Drainage Report	5	5	18-Dec-17	22-Dec-17	75	I_QC://CJV / Interdiscipline Review - Master:Drainage Report:
■ DC.10.10.1150	Finalize - Master Drainage Report	9	9	26-Dec-17	08-Jan-18	75	□ Finalize:- Master Drainage Report
DC.10.10.1160	Draft Final Master Drainage Report Submittal	0	0		08-Jan-18	75	◆ Draft Final Master Drainage Report Submittal
■ DC.10.10.1170	CJV Document Processing - Master Drainage Report	5	5	09-Jan-18	15-Jan-18	75	II CJV Document Processing;- Master Drainage Report;
aining Level of Effort	Remaining Work	051	ITP	A1 70			A COOP O
•	Critical Remaining Work			AL 70			& ♥ Central 70
	Milestone		Page 6 o				Front Range
▼ ▼	THIOGOTO	TASK	K filter: All	I Activities			Mobility Group





						Float	
DC.10.10.1180	Submit Draft Final Master Drainage Report to CDOT	0	0		15-Jan-18	75	J J </th
DC.10.10.1190	CDOT Review - Master Drainage Report - 30%	15	15	16-Jan-18	05-Feb-18	75	CDOT Review - Master Drainage Report - 30%
DC.10.10.1200	Comment Resolution Meeting (Optional) - Master Drainage Report	1	1	05-Feb-18	05-Feb-18	75	II Comment Resolution Meeting (Optional) - Master Drainage Report
■ DC.10.10.1210	Incorporate Comments / Revise Final - Master Drainage Report	5	5	06-Feb-18	12-Feb-18	75	II Incorporate Comments// Revise Final - Master Drainage Report
■ DC.10.10.1220	Final Master Drainage Report Submittal	0	0		12-Feb-18	75	♦ Final Master Drainage Report Submittal
■ DC.10.10.1230	CJV Document Processing - Master Drainage Report	5	5	13-Feb-18	19-Feb-18	75	II CJV Document Processing - Master Drainage Report
■ DC.10.10.1240	Submit Final Master Drainage Report to CDOT	0	0		06-Mar-18	64	♦ Submit Final Master Drainage Report to CDOT
DC.10.10.1250	CDOT Approval - Master Drainage Report	10	10	07-Mar-18	20-Mar-18	64	::::::::::::::::::::::::::::::::::::::
DC.10.10.1260	Master Drainage Report Acceptance	0	0		20-Mar-18	64	♦ Master Drainage Report Acceptance
FEMA - Conditional Letter of		143	143	03-Nov-17	29-May-18	153	
DC.40.20.1000	FEMA - CLOMR	143	143	03-Nov-17	29-May-18	153	FEMA- CLOMR
DC.40.20.1010	Prepare Draft CLOMR	20	20	03-Nov-17	04-Dec-17	153	☐ Prepare Draft CLOMR
DC.40.20.1020	QC / CJV / Interdiscipline Review - CLOMR	5	5	05-Dec-17	11-Dec-17	153	I QC / CJV / Interdiscipline Review - CLOMB
DC.40.20.1050	Finalize CLOMR	3	3	12-Dec-17	14-Dec-17	153	Finalize CLOMR
DC.40.20.1060	CLOMR Submittal	0	0	.2 200 11	14-Dec-17	153	CLOMR Submittel
DC.40.20.1070	CJV Document Processing - CLOMR	5	5	15-Dec-17	21-Dec-17	153	■ CJV Document Processing - GLOMR
DC.40.20.1080	FEMA Review - CLOMR	0	0	10 DCC 17	21-Dec-17	153	◆ FEMA Review - CLOMR
DC.40.20.1090	Comment Resolution Meeting (Optional) - CLOMR	90	90	22-Dec-17	30-Apr-18	153	Comment Resolution Meeting (Optional) - CLOMR
		90			· ·		
DC.40.20.1100	CJV Document Processing - CLOMR	1 -	1 -	30-Apr-18	30-Apr-18	153	CJV Dodument Processing - CLOMR
DC.40.30.1000	Incorporate Comments / Revise Final CLOMR	5	5	01-May-18	07-May-18	153	Il Incorporate Comments / Revise Final CLOMR
DC.40.30.1010	Final CLOMR Submittal	0	0		07-May-18	153	♦ Fiṇal ÇLOMR \$ubmittal
DC.40.30.1020	CJV Document Processing - CLOMR	5	5	08-May-18	14-May-18	153	II. CJV, Document Processing:-CLOMR
DC.40.30.1030	Submit Final CLOMR to CDOT / COD	0	0		14-May-18	153	Submit Final CLOMR to CDOT / COD
■ DC.40.30.1040	Approval / Acceptance - CLOMR	10	10	15-May-18	29-May-18	153	II :Approval /:Acceptance:- CLOMR
DC.40.30.1050	CLOMR Acceptance / Approval	0	0		29-May-18	153	
Roadway		72	72	28-Aug-17	11-Dec-17	48	
Roadway Plans and Profiles, RC.10.10.1000	I-70 Mainline, 30% Design Submittal CW Roadway Plans - I-70 Mainline - Receipt of New Survey Data	72 0	72 0	28-Aug-17	11-Dec-17	0	◆ CW Roadway Plans - I-70 Mainline - Receipt of New Survey Data
	CW Roadway Plans - 1-70 Mainline - Receipt of New Survey Data	U	0		28-Aug-17	12	◆ Cw Hoadway Hans - I-70 Mainline - Receipt of New Survey Data
RC.10.10.1010	RC.10: Corridor Wide, Roadway Plans and Profiles, I-70 Mainline, 30% Design Submittal	67	67	29-Aug-17	04-Dec-17	0	: RC.10: Corridor Wide, Roadway Plans and Profiles, I-70 Mainline, 30% Design Submittal:
RC.10.10.1020	CW Roadway Plans - I-70 Mainline - Preliminary 30% Plan Package	20	20	29-Aug-17	26-Sep-17	12	□ CW Roadway Plans + I-70 Mainline - Preliminary 30% Plan Package
RC.10.10.1030	CW Roadway Plans - I-70 Mainline - Horizontal & Vertical Geometry (GAD)	20	20	29-Aug-17	26-Sep-17	12	□ CW Roadway Plans + I-70 Mainline - Horizontal & Vertical Geometry (G AD)
RC.10.10.1040	CW Roadway Plans - I-70 Mainline - Proposed Finish Grade Surface	20	20	29-Aug-17	26-Sep-17	12	□: CW Roadway Plans - I-70 Mainline - Proposed Finish Grade Surface
RC.10.10.1050	CW Roadway Plans - I-70 Mainline - Cross Sections	20	20	29-Aug-17	26-Sep-17	12	□ CW Roadway Plans - I-70 Mainline - Cross Sections
RC.10.10.1060	CW Roadway Plans - I-70 Mainline - QC / CJV / Interdiscipline Review	5	5	27-Sep-17	03-Oct-17	12	l 'CW Roadway Plans'- I-70 Mainline - QC / CJV/ Interdiscipline Review
- PC 10 10 1000	CW Roadway Plans - I-70 Mainline - Finalize	10	10	04 Oct 17	17 Oct 17	10	1 OW Postura Plana 170 Mainting Finaling
RC.10.10.1090	,	0	0	04-Oct-17	17-Oct-17	12	1 CW: Roadway Plans - I-70 Mainline - Finalize ★ CW: Roadway Plans - I-70 Mainline - Preliminary (30% Level) Plan Package Submittal
RC.10.10.1100	CW Roadway Plans - I-70 Mainline - Preliminary (30% Level)Plan Package Submittal	0	0		17-Oct-17	12	▼ CW-noadway-rians -1-70 Mainline - Freilinnary (30% Level) rian Fackage Submittal
RC.10.10.1110	CW Roadway Plans - I-70 Mainline - CJV Document Processing	5	5	18-Oct-17	24-Oct-17	12	II CW Roadway Plans - I-70 Mainline - CJV Document Processing
RC.10.10.1120	CW Roadway Plans - I-70 Mainline - Submit Preliminary (30% Level)Plan Package to CDOT	0	0		09-Nov-17	0	◆ CW Roadway Plans - I-70 Mainline - Submit Preliminary (30% Level) Plan Package to CDOT
RC.10.10.1130	CW Roadway Plans - I-70 Mainline - CDOT Review - 30%	15	15	10-Nov-17	04-Dec-17	0	GW Roadway Plans - I-70 Mainline - CDOT Review - 30%
RC.10.10.1140	CW Roadway Plans - I-70 Mainline - Comment Resolution Meeting (Optional)	1	1	04-Dec-17	04-Dec-17	0	l GW Roadway Plans - I-70 Mainline - Comment Resolution Meeting (Optional)
RC.10.10.1150	CW Roadway Plans - I-70 Mainline - Comment Incorporation / Dispostion	5	5	05-Dec-17	11-Dec-17	0	II . ¢W:Roadway Plans:-:I-70 Mainlíné - Comment Incorporation /:Dispostion
Roadway Plans and Profiles.	CDOT Roads, 30% Design Submittal	60	60	28-Aug-17	21-Nov-17	60	
RC.11.10.1000	CW Roadway Plans - CDOT Roads - Receipt of New Survey Data	0	0		28-Aug-17	25	◆ CW Roadway Plans - CDOT Roads - Receipt of New Survey Data
-	,						
RC.11.10.1010	CW Roadway Plans - CDOT Roads - 30% Design	55	55	29-Aug-17	14-Nov-17	60	CW: Roadway Plans - CDOT: Roads - 30% Design
RC.11.10.1020	CW Roadway Plans - CDOT Roads - Preliminary 30% Plan Package	20	20	29-Aug-17	26-Sep-17	25	□: CW Roadway Plans - CDOT Roads - Preliminary 30% Plan Package
RC.11.10.1030	CW Roadway Plans - CDOT Roads - Horizontal & Vertical Geometry (GAD)	20	20	29-Aug-17	26-Sep-17	25	CW Roadway Plans - CDOT Roads - Horizorital & Vertical Geometry (GAD)
RC.11.10.1040	CW Roadway Plans - CDOT Roads - Proposed Finish Grade Surface	20	20	29-Aug-17	26-Sep-17	25	CW Roadway Plans - CDOT Roads - Proposed Finish Grade Surface:

Actual Level of Effort Actual Work

Critical Remaining Work Milestone

Page 7 of 399 TASK filter: All Activities





	Activity Name	Orgl Dur	Rem Dur	Start	Finish	Total Float 20	017 2018 2019 2020 2021 2022 2023
■ RC.11.10.1050	CW Roadway Plans - CDOT Roads - Cross Sections	20	20	29-Aug-17	26-Sep-17	25	□: CW Roadway Plans - CDOT Roads - Cross Sections
RC.11.10.1060	CW Roadway Plans - CDOT Roads - QC / CJV / Interdiscipline Review	5	5	27-Sep-17	03-Oct-17	25	I :CW Roadway Plans - CDOT Roads - QC / CJV / Interdiscipline Review
RC.11.10.1090	CW Roadway Plans - CDOT Roads - Finalize	10	10	04-Oct-17	17-Oct-17	25	11: CW: Roadway: Plans -: CDOT Roads -: Finalize:
RC.11.10.1100	CW Roadway Plans - CDOT Roads - Preliminary (30% Level)Plan Package Submittal	0	0		17-Oct-17	25	♦ CW Roadway Plans - CDOT Roads - Preliminary (30% Level) Plan Package Submittal
RC.11.10.1110	CW Roadway Plans - CDOT Roads - CJV Document Processing	5	5	18-Oct-17	24-Oct-17	60	II CW Roadway Plans - CDOT Roads - CJV Document Processing
RC.11.10.1120	CW Roadway Plans - CDOT Roads - Submit Preliminary (30% Level)Plan Package to CDOT	0	0		24-Oct-17	60	◆ CW Roadway Plans - CDOT Roads - Submit Preliminary (30% Level) Plan Package to CDOT
RC.11.10.1130	CW Roadway Plans - CDOT Roads - CDOT Review - 30%	15	15	25-Oct-17	14-Nov-17	60	CW: Roadway Plans - CDOT Roads - CDOT Review - 30%
RC.11.10.1140	CW Roadway Plans - CDOT Roads - Comment Resolution Meeting (Optional)	1	1	14-Nov-17	14-Nov-17	60	II ÇW: Roadway Plans - GDOT Roads - Comment Resolution Meeting (Optional)
RC.11.10.1150	CW Roadway Plans - CDOT Roads - Comment Incorporation / Dispostion	5	5	15-Nov-17	21-Nov-17	60	II: CW Roadway Plans - CDOT Roads - Comment Incorporation / Dispostion
Roadway Plans and Profile	s, Local Agency Roads, 30% Design Submittal	60	60	28-Aug-17	21-Nov-17	60	
RC.12.10.1000	CW Roadway Plans - Local Agency Roads - Receipt of New Survey Data	0	0	20 / tag 1 /	28-Aug-17	25	♦ CW Roadway Plans - Local Agency Roads - Receipt of New Survey Data
					-		
RC.12.10.1010	CW Roadway Plans - Local Agency Roads - 30% Design	55	55	29-Aug-17	14-Nov-17	60	CW: Roadway Plans - Local Agency Roads - 80% Design
RC.12.10.1020	CW Roadway Plans - Local Agency Roads - Preliminary 30% Plan Pack age	20	20	29-Aug-17	26-Sep-17	25	🔲: CW. Roadway Plans - Local Agency Roads - Preliminary 30% Plan Package:
RC.12.10.1030	CW Roadway Plans - Local Agency Roads - Horizontal & Vertical Geometry (GAD)	20	20	29-Aug-17	26-Sep-17	25	🔲 CW Roadway Plans - Local Agency Roads - Horizontal & Vertical Geometry (GAD):
RC.12.10.1040	CW Roadway Plans - Local Agency Roads - Proposed Finish Grade Surface	20	20	29-Aug-17	26-Sep-17	25	🔲: C.W. Roadway, Plans - Local Agency Roads - Proposed Finish Grade Surface
RC.12.10.1050	CW Roadway Plans - Local Agency Roads - Cross Sections	20	20	29-Aug-17	26-Sep-17	25	📑 🖫 CW Roadway Plans - Local Agency Roads - Cross Sections
RC.12.10.1060	CW Roadway Plans - Local Agency Roads - QC / CJV / Interdiscipline Review	5	5	27-Sep-17	03-Oct-17	25	I :CW Roadway Plans - Local Agency Roads - QC / CJV / Interdisopline:Review
RC.12.10.1090	CW Roadway Plans - Local Agency Roads - Finalize	10	10	04-Oct-17	17-Oct-17	25	II: CW: Roadway: Plans -: Local Agency: Roads:-: Finalize::::::::::::::::::::::::::::::::::::
RC.12.10.1100	CW Roadway Plans - Local Agency Roads - Preliminary (30% Level)Plan Package Submittal	0	0		17-Oct-17	25	♦ CW Roadway Plans - Local Agency Roads - Preliminary (30% Level)Plan Package Submittal
RC.12.10.1110	CW Roadway Plans - Local Agency Roads - CJV Document Processing	5	5	18-Oct-17	24-Oct-17	60	II: CW Roadway Plans - Local Agency Roads - CJV Document Processing
RC.12.10.1120	CW Roadway Plans - Local Agency Roads - Submit Preliminary (30% Level) Plan Package to CDOT	0	0		24-Oct-17	60	♦ CW Roadway Plans - Local Agency Roads - Submit Preliminary (30% Level) Plan Package to CDOT
RC.12.10.1130	CW Roadway Plans - Local Agency Roads - CDOT Review - 30%	15	15	25-Oct-17	14-Nov-17	60	□ CW: Roadway Plans - Local Agency Roads - CDOT Review - 30%
RC.12.10.1140	CW Roadway Plans - Local Agency Roads - Comment Resolution Meeting (Optional)	1	1	14-Nov-17	14-Nov-17	60	II CW: Roadway Plans ∹ Local Agency Roads - Comment Resolution Meeting (Optional)
RC.12.10.1150	CW Roadway Plans - Local Agency Roads - Comment Incorporation / Dispostion	5	5	15-Nov-17	21-Nov-17	60	II: CW Roadway Plans - Local Agency Roads - Comment∶ncorporation / Dispostion
Signing, Pavement Markings,	Signalization and Lighting	78	78	12-Dec-17	02-Apr-18	279	
	evel) Plan Package - Corridor Wide	78	78		02-Apr-18	279	
TC.20.10.1000	Corridor Wide Traffic 30% - TC.20: CW, Class III, Overhead Signs, Sign Structure Cross Sections	78	78	12-Dec-17	02-Apr-18	279	Corridor Wide Traffic 30% - T.C. 20; CW; Class III, Overhead Signs, Sign Structure Cross Sections
TC.20.10.1010	Corridor Wide Traffic 30% - Base Sheet Development	30	30	12-Dec-17	24-Jan-18	274	Corridor Wide Traffic 30% - Base Sheet Development
TC.20.10.1020	Corridor Wide Traffic 30% - Interdiscipline Coordination	40	40	12-Dec-17	07-Feb-18	274	📛 Çarnidor Wide Triaffic 30% - Interdiscipline Coordination
TC.20.10.1030	Corridor Wide Traffic 30% - Lighting	30	30	27-Dec-17	07-Feb-18	274	☐ Carridor Wide Traffic 30% - Lighting
TC.20.10.1040	Corridor Wide Traffic 30% - Signing	30	30	27-Dec-17	07-Feb-18	274	Corridor Wide Traffic 30% + Signing
TC.20.10.1050	Corridor Wide Traffic 30% - Pavement Striping / Marking	30	30	27-Dec-17	07-Feb-18	274	Corridor Wide Traffic 30% - Pavement Striping / Marking
TC.20.10.1060	Corridor Wide Traffic 30% - Traffic Signals	30	30	27-Dec-17	07-Feb-18	274	Corridor Wide Traffic 30% - Traffic Signals
TC.20.10.1070	Corridor Wide Traffic 30% - 30% Plan Package	5	5	08-Feb-18	14-Feb-18	274	II. Corridor Wide:Traffic 30% - 30% Plan Package
		5				274	Corridor Wide Traffic 30% - QC / CJV / Interdiscipline Review
TC.20.10.1080	Corridor Wide Traffic 30% - QC / CJV / Interdiscipline Review	-	5	15-Feb-18	21-Feb-18		
TC.20.10.1110	Corridor Wide Traffic 30% - Finalize 30% Plan Package	3	3	22-Feb-18	26-Feb-18	274	
TC.20.10.1120	Corridor Wide Traffic 30% - (30% Level) Plan Package Submittal	0	0		26-Feb-18	274	♦ Corridor Wide Traffic 30% -(30% Level) Plan Package Submittal
TC.20.10.1130	Corridor Wide Traffic 30% - CJV Document Processing	5	5	27-Feb-18	05-Mar-18	279	I Corridor Wide Traffic 30% - CJV Document Processing
TC.20.10.1140	Corridor Wide Traffic 30% - Submit Preliminary (30% Level)Plan Package to CDOT	0	0		05-Mar-18	279	♦ Çorridor, Wide Tratfic 30% - Submit Preliminary (30% Level) Plan Package to CDOT
TC.20.10.1150	Corridor Wide Traffic 30% - CDOT Review	15	15	06-Mar-18	26-Mar-18	279	□ Corridor Wide Traffic 30% - CDOT Review
TC.20.10.1160	Corridor Wide Traffic 30% - Comment Resolution Meeting (Optional)	1	1	26-Mar-18	26-Mar-18	279	l Corridor:Wide Traffic 30% - Comment Resolution Meeting (Optional):
TC.20.10.1170	Corridor Wide Traffic 30% - Comment incorporation / Disposition	5	5	27-Mar-18	02-Apr-18	279	II :Corridor: Wide Traffic 30% -:Comment:incorporation / Disposition:

◆ Milestone

Page 8 of 399 TASK filter: All Activities





Urban Design / Aesthetics and I	l anderson						JJ S J JJA J A JJ A J J
	Landscape	97	97	09-Oct-17	26-Feb-18	179	
Corridor Wide Landscape & I	rrigation	78	78	03-Nov-17	26-Feb-18	179	
Landscape Plans, 30% Des	sign Submittal	78	78	03-Nov-17	26-Feb-18	179	
LC.20.10.1000	CW Landscape Plans - 30% Design	78	78	03-Nov-17	26-Feb-18	179	CW Landscape Plans - 30% Design
LC.20.10.1010	CW Landscape Plans 30% - Base Sheet Development	30	30	03-Nov-17	18-Dec-17	179	CW Landscape Plans 30% - Base Sheet Development
LC.20.10.1020	CW Landscape Plans 30% - Interdiscipline Coordination	35	35	03-Nov-17	26-Dec-17	189	CW Landscape Plans 30% - Interdiscipline Coordination
LC.20.10.1030	CW Landscape Plans 30% - Landscape and Seeding Plans	30	30	17-Nov-17	03-Jan-18	179	CW Landscape Plans 30% - Landscape and Seeding Plans
LC.20.10.1040	CW Landscape Plans 30% - Irrigation Plans	30	30	17-Nov-17	03-Jan-18	179	CW Landscape Plans 30% - Irrigation Plans
	CW Landscape Plans 30% - Irrigation Plans CW Landscape Plans 30% - Draft Specifications			-		179	
LC.20.10.1050	·	30	30	17-Nov-17	03-Jan-18		CW Landscape Plans 30% - Draft Specifications
LC.20.10.1060	CW Landscape Plans - 30% Plan Package	5	5	04-Jan-18	10-Jan-18	179	II ¢W;Landscape Plans;-;30%;Plan Package;
LC.20.10.1070	CW Landscape Plans 30% - QC / CJV / Interdiscipline Review	5	5	11-Jan-18	17-Jan-18	179	II; CW Landscape Plans 30% - QC / CJV / Interdiscipline Review.
	OWL I BLOOK ET I OOK BLD I			10 1 10	00 1 10	170	
LC.20.10.1100	CW Landscape Plans 30% - Finalize 30% Plan Package	3	3	18-Jan-18	22-Jan-18	179	I CW Landscape Plans 30% - Finalize 30% Plan Package
LC.20.10.1110	CW Landscape Plans - (30% Level) Plan Package Submittal	0	0		22-Jan-18	179	:::::: 📤 CW Landscape:Plans - (30% Level) Plan Package Submittal :::::::::::::::::::::::::::::::::::
LC.20.10.1120	CW Landscape Plans 30% - CJV Document Processing	5	5	23-Jan-18	29-Jan-18	179	CW Landscape Plans 30% - CJV Document Processing
LC.20.10.1130	CW Landscape Plans 30% - Submit Preliminary (30% Level)Plan Package to	0	0		29-Jan-18	179	♦ CW Landscape Plans 30% - Submit Preliminary (30% Level) Plan Package to CDOT
	CDOT						
LC.20.10.1140	CW Landscape Plans 30% - CDOT Review	15	15	30-Jan-18	19-Feb-18	179	□ CW Landscape Plans 30% - CDOT Review
LC.20.10.1150	CW Landscape Plans 30% - Comment Resolution Meeting (Optional)	1	1	19-Feb-18	19-Feb-18	179	I CW Landscape Plans 30% - Comment Resolution Meeting (Optional)
	,					-	
LC.20.10.1160	CW Landscape Plans 30% - Comment incorporation / Disposition	5	5	20-Feb-18	26-Feb-18	179	CW Landscape: Plans 30% - Comment incorporation: / Disposition
	211 Zandosapo i lano 3070 Common insorpsi alion / Disposition		ŭ	20 . 00 .0	20.00.0		
Existing Corridor Site Invento	ory (Must be Approved by CDOT prior to NTP 2 notification)	68	68	09-Oct-17	16-Jan-18	12	
URBSI-0900	Existing Corridor Site Inventory	68	68	09-Oct-17	16-Jan-18	12	Existing Corridor, Site Inventory
■ URBSI-1002	Corridor Wide Site Inventory - Base Sheet Development	10	10	09-Oct-17	20-Oct-17	12	: Corridor Wide Site Inventory - Base Sheet Development
URBSI-1000	Draft Corridor Site Inventory	15	15	16-Oct-17	03-Nov-17	12	□ Draft Corridor Site Inventory
URBSI-1004	Corridor Wide Site Inventory - On-Site Inventory	10	10	16-Oct-17	27-Oct-17	12	[Corridor Wide Site Inventory - On-Site Inventory
URBSI-1006	Corridor Wide Site Inventory - Inventory Documentation	15	15	16-Oct-17	03-Nov-17	12	☐ Corridor Wide Site Inventory - Inventory Documentation
URBSI-1008	Corridor Wide Site Inventory - Summary of Impact by Parcel (spreadsheet)	15	15	16-Oct-17	03-Nov-17	12	☐ Corridor, Wide Site Inventory - Summary of Impact by Parcel (spreadsheet)
URBSI-1010	Corridor Wide Site Inventory - QC / CJV / Interdiscipline Review	3	3	06-Nov-17	08-Nov-17	12	: Carridor Wide Site Inventory: QC/CJV / Interdiscipline Review
■ URBSI-1040	Corridor Wide Site Inventory - Finalize Draft Site Inventory Report	3	3	09-Nov-17	13-Nov-17	12	Corridor Wide Site Inventory, - Finalize Draft Site Inventory Report
_							
■ URBSI-1050	Corridor Wide Site Inventory - Draft Site Inventory Report Submittal	0	0		13-Nov-17	12	◆ Corridor Wide Site Inventory - Draft Site Inventory Report Submittal
_							
■ URBSI-1060	Corridor Wide Site Inventory - CJV Document Processing	3	3	14-Nov-17	16-Nov-17	12	II: Corridor Wide:Site Inventory, -: CJV Document:Processing
■ URBSI-1070	Corridor Wide Site Inventory - Submit Draft Site Inventory Report to CDOT	0	0		16-Nov-17	12	Corridor Wide Site Inventory, - Submit Draft Site Inventory Report to CDOT
			•				
■ URBSI-1080	Corridor Wide Site Inventory - CDOT Review	15	15	17-Nov-17	11-Dec-17	12	Corridor Wide Site Inventory,-:CDOT:Review
URBSI-1090	Corridor Wide Site Inventory - Comment Resolution Meeting (Optional)	1	1	11-Dec-17	11-Dec-17	12	Corridor Wide Site InventoryComment Resolution Meeting (Optional)
■ 011B3F1090	Corridor wide Site inventory - Confinient Resolution Meeting (Optional)	'	'	11-Dec-17	11-060-17	12	Condo wide Size invalidity - Comment resolution Meeting (Optional)
	Corridor Wide Site Inventory - Incorporate Comments / Revise Site Inventory	5		10 Dec 17	10 Dec 17	10	
URBSI-1100	Report	5	5	12-Dec-17	18-Dec-17	12	1 Corridor Wide Site Inventory - Incorporate Comments / Revise Site Inventory Report
LIBBOL 4440	·			10.5 17	01 5 17		
URBSI-1110	Corridor Wide Site Inventory - QC / CJV / Interdiscipline Review	3	3	19-Dec-17	21-Dec-17	12	I Corridor Wide Site Invertory - QC / CJV/ Interdiscipline Review
- LIDDOL 1112	Operation Miles Of the control of the Control of th			00.5 :=	07.5		
■ URBSI-1140	Corridor Wide Site Inventory - Finalize Site Inventory Report	3	3	22-Dec-17	27-Dec-17	12	Corridor Wide Site Inventory - Finalize Site Inventory Report
URBSI-1150	Corridor Wide Site Inventory - Final Site Inventory Report Submittal	0	0		27-Dec-17	12	◆ Corridor Wide Site Inventory - Final Site Inventory Report Submittal
URBSI-1160	Corridor Wide Site Inventory - CJV Document Processing	3	3	28-Dec-17	02-Jan-18	12	Corridor Wide Site Inventory - CJV Document Processing
URBSI-1230	Corridor Wide Site Inventory - Submit Site Inventory Report to CDOT	0	0		02-Jan-18	12	♦ Corridor Wide Site Inventory - Submit Site Inventory Report to CDOT
URBSI-1240	Corridor Wide Site Inventory - CDOT Approval - Site Inventory Report	10	10	03-Jan-18	16-Jan-18	12	: : : : : 1] Corridor Wide Site Inventory - CDOT Approval - Site Inventory Report: : : : : : : : : : : : : : :
URBSI-1250	Corridor Wide Site Inventory - Site Inventory Report Acceptance	0	0		16-Jan-18	12	
ea 1		365	365	28-Aug-17	02-Jul-19	666	
Maintenance of Traffic (MOT)		310	310	03-Nov-17	25-Jan-19	158	
Area 1 - Phase 1 MOT 100% F	Plan Package	48	48	03-Nov-17	15-Jan-18	61	
M1.11.20-1000	Area 1 - Phase 1 MOT 100% Plan Package	48	48	03-Nov-17	15-Jan-18	61	Area 1 - Phase 1 MOT 100% Plan Package
M1.11.20-1000	Area 1 - Phase 1 - Prepare 100% MOT Plan	20		03-Nov-17	04-Dec-17	61	☐ Area 1 - Phase 1 - Prepare 100% MOT Plan
	·	4	20				······································
M1.11.20-1030	Area 1 - Phase 1 MOT Design Progress Review Meeting	1	1	03-Nov-17	03-Nov-17	76) Area 1: - Phase 1: MOT Design Progress Review Meeting

Actual Level of Effort Critical Remaining Work Actual Work Milestone

Page 9 of 399 TASK filter: All Activities





	Activity Name	Orgl Dur Rer	m Dur Sta	art Finis		
					Floa	t 2017 2018 2019 2020 2021 2022 2023 3 3 3 4 5 5 6 6 6 6 6 6 6 6 6 6 6 6 6 6 6 6 6
■ M1.11.20-1040	Area 1 - Phase 1 MOT - Prepare Progress Review Meeting Minutes	4	4 06-No	ov-17 09-Nov	-17 7	
_						
M1.11.20-1050	Area 1 - Phase 1 MOT - QC / CJV / Interdiscipline Review	5	5 05-De	ec-17 11-Dec	-17 6	II : Area 1 - Phase 1: MOT - QC:/ CJV, /; Interdiscipline; Review
■ M1.11.20-1080	Area 1 - Phase 1 MOT - Finalize 100% MOT Plan	3	3 12-De	ec-17 14-Dec	-17 6	II. Area 1 - Phase 1 MOT - Finalize 1:00%:MOT Plan
■ M1.11.20-1090	Area 1 - Phase 1 - 100% MOT Plan Submittal	0	0	14-Dec	-17 6	∐
■ M1.11.20-1100	Area 1 - Phase 1 MOT - CJV Document Processing	5	5 15-De	ec-17 21-Dec	-17 6	I Nrea:1 - Phase 1 MOT - CJV Document Processing
■ M1.11.20-1110	Area 1 - Phase 1 - Submit 100% MOT to CDOT	0	0	21-Dec	-17 6	♦ Area:1- Phase 1 - Submit:100% MOT to CDOT
■ M1.11.20-1120	Area 1 - Phase 1 MOT - CDOT Review - 100%	15	15 22-De	ec-17 15-Jan	-18 6	□ Area 1 - Phase 1 MOT - CDOT Review - 100%
■ M1.11.20-1130	Area 1 - Phase 1 MOT - Comment Resolution Meeting (Optional)	1	1 15-Ja	n-18 15-Jan	-18 6	II Area 1 - Phase 1 MOT - Comment Resolution Meeting (Optional)
L						
Area 1 - Phase 1 MOT Relea	• •		38 16-Ja			
■ M1.11.30-1000	Area 1 - Phase 1 MOT RFC		38 16-Ja		-	∐
■ M1.11.30-1010	Area 1 - Phase 1 MOT - Incorporate Comments / Revise MOT Plan (RFC)	5	5 16-Ja	n-18 22-Jan	-18 6	II Area 1 - Phase 1 MOT - Incorporate Comments / Revise MOT Plan (RFC)
■ M1.11.30-1020	Avec 1. Phase 1 MOT. OC / C IV / Interdiscipling Province	5	5 23-Ja	n-18 29-Jan	-18 6	II Area 1 - Phase 1 MOT - QC / CJV / Interdiscipline Review
M1.11.30-1020	Area 1 - Phase 1 MOT - QC / CJV / Interdiscipline Review Area 1 - Phase 1 MOT - Finalize MOT Plan (RFC)	-	5 23-Ja			-∥ · · · · · · · · · · · · · · · · · · ·
	,	-	0			
M1.11.30-1060	Area 1 - Phase 1 RFC MOT Plan Submittal	-	-	01-Feb		- : : : : : : : : : : : : : : : : : :
M1.11.30-1070	Area 1 - Phase 1 MOT - CJV Document Processing	-	5 02-Fe			-
M1.11.30-1080	Area 1 - Phase 1 - Submit RFC MOT Plan to CDOT	-	0	08-Feb		-
M1.11.30-1090	Area 1 - Phase 1 MOT - CDOT Review - RFC	15	15 09-Fe		-	
■ M1.11.30-1100	Area 1 - Phase 1 MOT - Comment Resolution Meeting (Mandatory)	1	1 01-M	ar-18 01-Mar	-18 6	L'Area 1 - Phase 1 MOT - Comment Resolution Meeting (Mandatory)
■ M1.11.30-1110	Area 1 - Phase 1 MOT - Acceptance	0	0	01-Mar	-18 6	♦ Area 1 - Phase 1 MOT - Acceptance
M1.11.30-1110	Area 1 - Phase 1 MOT - Final	-	5 02-M			
M1.11.30-1130	Area 1 - Phase 1 - RFC Documents to Field / MOT Approval	-	0	08-Mar		
Area 1 - Phase 2 MOT 100%	"		48 24-Se			-
M1.12.20.1000	Area 1 - Phase 2 - MOT Plan - 100%	-	48 24-Se	•		<mark>-</mark>
M1.12.20.1010	Area 1 - Phase 2 MOT - Prepare 100% MOT Plan	-	20 24-Se			
M1.12.20.1020	Area 1 - Phase 2 MOT - Design Progress Review Meeting	1	1 24-Se			- : : : : : : : : : : : : : : : : : :
M1.12.20.1030	Area 1 - Phase 2 MOT - Prepare Progress Review Meeting Minutes	4	4 25-Se			−1
W11.12.20.1030	Area 1-1 hase 2 mon-rrepare rrogress rieview wieeting willtutes	"	25-06	ρ-10 20-0ep	17	A data in made 2 mod in a negative in ogress neview integring minutes.
M1.12.20.1040	Area 1 - Phase 2 MOT - QC / CJV / Interdiscipline Review	5	5 22-0	ct-18 26-Oct	·18 15	I. 'Area:1:- Phase 2 MOT:-'QC / CJV / Interdisciplinė Review
M1.12.20.1070	Area 1 - Phase 2 MOT - Finalize 100% MOT Plan	-	3 29-0			
M1.12.20.1080	Area 1 - Phase 2 MOT - 100% MOT Plan Submittal		0	31-Oct		
M1.12.20.1090	Area 1 - Phase 2 MOT - CJV Document Processing	-	-	ov-18 07-Nov		-
M1.12.20.1100	Area 1 - Phase 2 MOT - Submit 100% MOT to CDOT	-	0	07-Nov		- : : : : : : : : : : : : : : : : : :
M1.12.20.1110	Area 1 - Phase 2 MOT - CDOT Review - 100%	-	-	ov-18 30-Nov		
M1.12.20.1120	Area 1 - Phase 2 MOT - Comment Resolution Meeting (Optional)			ov-18 30-Nov		-1
•	(
Area 1 - Phase 2 MOT Relea	ase for Construction (RFC)	38	38 03-De	ec-18 25-Jan	-19 15	
M1.12.30.1000	Area 1 - Phase 2 MOT RFC	38	38 03-De	ec-18 25-Jan	19 15	Area 1- Phase 2 MOT RFC
M1.12.30.1010	Area 1 - Phase 2 MOT - Incorporate Comments / Revise MOT Plan (RFC)	5	5 03-De	ec-18 07-Dec	-18 15	B : Area 1 - Phase 2 MΦT - Incorporate Comments / Revise MOT Plan (RFC);
■ M1.12.30.1020	Area 1 - Phase 2 MOT - QC / CJV / Interdiscipline Review	5	5 10-De			
■ M1.12.30.1050	Area 1 - Phase 2 MOT - Finalize MOT Plan (RFC)	3	3 17-De			
■ M1.12.30.1060	Area 1 - Phase 2 MOT - RFC MOT Plan Submittal	0	0	19-Dec	-18 15	-
■ M1.12.30.1070	Area 1 - Phase 2 MOT - CJV Document Processing	5	5 20-De			-
■ M1.12.30.1080	Area 1 - Phase 2 MOT - Submit RFC MOT Plan to CDOT		0	27-Dec	-18 15	B
■ M1.12.30.1090	Area 1 - Phase 2 MOT - CDOT Review - RFC	15	15 28-De	ec-18 18-Jan	19 15	= : : : : : : : : : : : : : : : : : :
■ M1.12.30.1100	Area 1 - Phase 2 MOT - Comment Resolution Meeting (Mandatory)	1	1 18-Ja	n-19 18-Jan	-19 15	B II. Area 1 - Phase 2 MOT - Comment Resolution; Meeting (Mandatory)
			_			
M1.12.30.1110	Area 1 - Phase 2 MOT - Acceptance	-	0	18-Jan		=
M1.12.30.1120	Area 1 - Phase 2 MOT - Final		5 21-Ja			
■ M1.12.30.1130	Area 1 - Phase 2 MOT - Area 1 - Phase 2 MOT - RFC Documents to Field /	0	0	25-Jan	19 15	B Area;1:- Phase 2 MOT;-Area;1:- Phase 2 MOT;-RFC Documents;to Field / MΦT Approval
Intelligent Transporterio	MOT Approval	170	170 04 1	10	10 10	
	stem (ITS) / Electronic Toll Collection (ETC)		176 24-A _l 120 24-A _l			_
ITS / ETC Civil A1 ITS/ETC Civil - Final	(100% Lovel) Plan Backage					┡ ┡╶╏╌┞╶┞╌┞╌┞╌┞╌┞╌┞╌┞╌┞╌┞╌┞╌┞╌┞╌┞╌┞╌┞╌┞╌┞╌┞
11.20.20.1000	A1 ITS and ETC, Civil Design Plans and Details - 100% Design		70 24-A_I70 24-A_I			
ii.20.20.1000	AT 113 and ETG, Givii Design Flans and Details - 100% Design	/0	70 24-A	UI-AUG סו-וכ	-10 19	; yri, i q q attu; cir Q; qiyii; qesigit riatis attu qetaliş - i yuyo; qesigit
■ I1.20.20.1010	A1 ITS and ETC, Civil Design Plans and Details - Interdiscipline Coordination	25	25 24-A _l	or-18 29-May	-18 1	D A1 ITS and ETC, Civil Design Plans and Details - Interdiscipline Coordination
11.20.20.1010	110 and E10, own beargn hans and betails - interdisophine coordination	25 '	24-A	23-10ld)	.5	,
■ I1.20.20.1020	Prepare A1 ITS and ETC, Civil Design Plans and Details	20	20 24-A _l	or-18 21-May	-18	D Prepare A1 ITS and ETC, Civil Design Plans and Details:
	I Demonstra Week		'	'	'	
	Remaining Work					(001)
emaining Level of Effort	Tromaning work	(; N i	$R \Delta I$	7()		co > Central 70
emaining Level of Effort ctual Level of Effort	Critical Remaining Work	CENT		70		Ĉ → Central 70
tual Level of Effort	9	Page	HAL 10 of 399 er: All Activitie			Front Range Mobility Group

	Activity Name	Orgi Dui	Rem Dur	Start	Finish	Total 2017	2018 2019 2020 2021 2022 2023
■ I1.20.20.1030	A1 ITS and ETC, Civil Design Plans and Details - 100% Plan Package	5	5	22-May-18	29-May-18	0 3 3	It A1 ITS and ETC, Civil Design; Plans and Details - 100% Plan Package;
	AAUTO and ETO CO II Paring Plant and Patrille CO (CIV/Unitarinity			00.1440	05 1 40		
■ I1.20.20.1060	A1 ITS and ETC, Civil Design Plans and Details - QC / CJV / Interdiscipline Review	5	5	30-May-18	05-Jun-18	0	ੀ :A1:।TS and ETC, Civil;Design Plans and Details ; QC / CJV/ Interdisciptine Review
■ I1.20.20.1070	A1 ITS and ETC, Civil Design Plans and Details - Final 100% Design Package	5	5	06-Jun-18	12-Jun-18	0	1 A1 ITS and ETC, Civil Design Plans and Details - Final 100% Design Package
■ I1.20.20.1080	Submit Final A1 ITS and ETC, Civil Design Plans and Details - (100% Level) Plan Package to CJV	0	0		12-Jun-18	169	♦ Submit Final At ITS and ETC, Civil Design Plans and Details:- (100% Level) Plan Package; to CJV
■ I1.20.20.1090	A1 ITS and ETC, Civil Design Plans and Details - CJV Document Processing	5	5	13-Jun-18	19-Jun-18	200	II. A1 ITS and ETC, Civil Design Plans and Details - CJV Document Processing
■ I1.20.20.1100	A1 ITS and ETC, Civil Design Plans and Details - Submit Final (100% Level) Plan Package to CDOT	0	0		02-Jul-18	191	♦ A1 ITS and ETC, Civil Design Plans and Details - Submit Final (100% Level) Plan Package to CDOT
■ I1.20.20.1110	A1 ITS and ETC, Civil Design Plans and Details - CDOT Review - 100%	15	15	03-Jul-18	24-Jul-18	191	☐: A1 ITS:and ETC, Civil Design Plans and Details:- CDOT Review - 100%
■ I1.20.20.1120	A1 ITS and ETC, Civil Design Plans and Details - Comment Resolution Meeting (Mandatory)	1	1	25-Jul-18	25-Jul-18	191	(A1)TS and ETC, Civil Design Plans and Details - Comment Resolution Meeting (Mandatory)
■ I1.20.20.1130	A1 ITS and ETC, Civil Design Plans and Details - CDOT Comment Incorporation / Disposition	5	5	26-Jul-18	01-Aug-18	191	
A1 ITS/ETC Civil - Release	se for Construction (RFC)	57	57	24-Jul-18	11-Oct-18	191	
■ I1.20.30.1000	A1 ITS and ETC, Civil Design Plans and Details - Release for Construction (RFC)	57	57	24-Jul-18	11-Oct-18	191	A1, ITS and ETC; Civit Design Plans;and Details - Release for Construction;(RFC):
■ I1.20.30.1010	A1 ITS and ETC, Civil Design Plans and Details - Civil Design/Drawings Revisions	10	10	24-Jul-18	06-Aug-18	191	☐ A1:ITS and ETC, Civil:Design Plans and Details - Civil:Design/Drawings:Revisions
■ I1.20.30.1020	A1 ITS and ETC, Civil Design Plans and Details - Update Special Provisions	5	5	31-Jul-18	06-Aug-18	191	II : A1: ITS and ETC, Civil Design Plans and Details - Update Special Provisions
i1.20.30.1030	A1 ITS and ETC, Civil Design Plans and Details - RFC Documents	3	3	07-Aug-18	09-Aug-18	191	II A1 ITS and ETC, Civit Design Plans and Details - RFC Documents
■ I1.20.30.1060	A1 ITS and ETC, Civil Design Plans and Details - QC / CJV / Interdiscipline Review	5	5	10-Aug-18	16-Aug-18	191	II At ITS and ETC, Civil Design Plans and Details - Q/C//CJV / Interdiscipline Review
■ I1.20.30.1070	A1 ITS and ETC, Civil Design Plans and Details - Finalize RFC Package	10	10	17-Aug-18	30-Aug-18	191	A1:ITS and ETC, Civil:Design Plans and Details -: Finalize RFC Package
■ I1.20.30.1080	A1 ITS and ETC, Civil Design Plans and Details - Release for Construction (RFC) Submittal to CJV	0	0		30-Aug-18	191	♦ A1:ITS and ETC, Civil:Design Plans and Details -: Release for Construction (RFC) Submittat to CJV
■ I1.20.30.1090	A1 ITS and ETC, Civil Design Plans and Details - CJV Document Processing	5	5	31-Aug-18	07-Sep-18	191	A1: ITS and ETC, Civil Design Plans and Details - CJV Document Processing:
■ I1.20.30.1100	A1 ITS and ETC, Civil Design Plans and Details - Release for Construction (RFC) Submittal to CDOT	0	0		07-Sep-18	191	◆ A1: ITS and ETC; Civil Design Plans and Details - Release for Construction (RFC) Submittal to CDOT
■ I1.20.30.1110	A1 ITS and ETC, Civil Design Plans and Details - CDOT Review - RFC	15	15	10-Sep-18	28-Sep-18	191	. ☐ :A1 ITS and ETC, Civil Design Plans and Details - CDOT Review - RFC
■ I1.20.30.1120	A1 ITS and ETC, Civil Design Plans and Details - Comment Resolution Meeting	1	1	01-Oct-18	01-Oct-18	191	I:A1:ITS and ETC, Civil Design Plans and Details - Comment:Resolution Meeting
■ I1.20.30.1130	A1 ITS and ETC, Civil Design Plans and Details - Acceptance	0	0		01-Oct-18	194	◆ A1 1TS and ETC, Civil Design Plans and Details - Acceptance:
11.20.30.1140	A1 ITS and ETC, Civil Design Plans and Details - CDOT Comment Incorporation / Disposition	5	5	02-Oct-18	08-Oct-18	191	1 A1:ITS and ETC, Civil Design Plans and Details - CDOT Comment Incorporation / Disposition
■ I1.20.30.1150	A1 ITS and ETC, Civil Design Plans and Details - Final RFC Package	5	5	05-Oct-18	11-Oct-18	191	1 A1 ITS and ETC, Civil Design Plans and Details - Final RFC Package
■ I1.20.30.1160	A1 ITS and ETC, Civil Design Plans and Details - RFC Documents to Field	0	0		11-Oct-18	191	♦ A1 ITS and ETC; Civil Design Plans and Details - RFC Documents to Field
A1 ITS / ETC System Design	Plane and Dotaile	141	141	13-Jun-18	03-Jan-19	169	
	ign Plans - Final (100% Level) Plan Package	96	96	13-Jun-18	26-Oct-18	169	
■ I1.21.20.1000	A1 ITS System Design Plans / Details, 100% Design	96	96	13-Jun-18	26-Oct-18	169	A1 ITS System Design: Plans / Details, 100% Design
I1.21.20.1020	A1 ITS Network and Splicing Plans, 100%	45	45	13-Jun-18	15-Aug-18	169	At ITS Network; and Splicing; Plans, 100%
I1.21.20.1030	Cross Sections for A1 ITS and ETC Structures, 100%	45	45	13-Jun-18	15-Aug-18	169	Cross Sections for A1:ITS and ETC Structures, 100%
I1.21.20.1030	A1 ITS pole / tower x-sections for CCTV, MVRD, TTL, DSRC poles; RWIS; Env Friction Sys, 100%	45	45	13-Jun-18	15-Aug-18	169	A1 ITS pole / tower x-sections for CCTV, MVRD, TTL, DSRC poles; RWIS; Env Friction Sys, 100%
■ I1.21.20.1050	A1 Ramp metering equipment and ground mounted cabinet cross sections, 100%	45	45	13-Jun-18	15-Aug-18	169	A1 Ramp metering equipment and ground mounted cabinet cross sections, 100%
■ I1.21.20.1060	A1 Profile Plans for LUS, SMVMS, DMS and VTMS structures, 100%	45	45	13-Jun-18	15-Aug-18	169	A1 Profile Plans for LUS, SMVMS, DMS and VTMS structures, 100%
■ I1.21.20.1070	A1 CCTV and DSRC Coverage Plans, 100%	45	45	13-Jun-18	15-Aug-18	169	A1 CCTV and DSRC Coverage:Plans, 100%
I1.21.20.1070	Area 1 Device Orientation Details, 100%	45	45	13-Jun-18	15-Aug-16	169	Area 1 Device Orientation Details, 100%
I1.21.20.1080	Area 1 Device Orientation Details, 100% Area 1 ITS Supporting Reports and design calculations, 100%	45	45	13-Jun-18 13-Jun-18	15-Aug-18 15-Aug-18	169	Area 1 Device Orientation Details; 100% Area 1 :ITS Supporting Reports and design calculations, 100%
I 1.21.20.1100	Area 1 ITS Testing Plan for the Network Design, 100%	45	45	13-Jun-18	15-Aug-18	169	Area 1 (TS: Testing Plan for the Network Design, 100%:
ining Level of Effort	Remaining Work	CEN	JTD /	AL 70			co € Central 70

♦ Milestone

Page 11 of 399 TASK filter: All Activities



	Activity Name	Orgl Dur	Rem Dur	Start	Finish	Total Float 201	17	2018 2019 2020 2021 2022 2023
							., J §	
il.21.20.1010	A1 ITS System Design Plans / Details - Interdiscipline Coordination	60	60	27-Jun-18	20-Sep-18	169		A1 ITS:System Design Plans /:Details:-Interdiscipline:Coordination
■ I1.21.20.1110	A1 ITS System Design Plans / Details - 100% Plan Package	5	5	16-Aug-18	22-Aug-18	169		I: A1 ITS;System Design Plans /: Details -: 100% Plan Package;
I1.21.20.1140	A1 ITS System Design Plans / Details - QC / CJV / Interdiscipline Review	5	5	23-Aug-18		169		I A1 ITS System Design Plans / Details - QC / CJV / Interdiscipline Review
				_	_			
I1.21.20.1150	A1 ITS System Design Plans / Details - Final Design	15	15	30-Aug-18	20-Sep-18	169		□ A1 lTS:System Design Plans / Details: -:Final Design
I1.21.20.1160	Submit 100% A1 ITS System Design Plans / Details, to CJV	0	0	01.010	20-Sep-18	169		◆ Submit/100% A1 ITS System Design Plans/Details, to CUV
■ I1.21.20.1170	A1 ITS System Design Plans / Details - CJV Document Processing	5	5	21-Sep-18	27-Sep-18	169		I At ITS System Design Plans / Details - CJV Document Processing
■ I1.21.20.1180	Submit 100% A1 ITS System Design Plans / Details, to CDOT	0	0		27-Sep-18	169		♦ Submit 100% A1 ITS System Design Plans / Details, to CDOT
■ I1.21.20.1190	CDOT Review - 100% A1 ITS System Design Plans / Details	15	15	28-Sep-18	18-Oct-18	169		□ CDOT Review - 100% A1 ITS System Design Plans / Details
I1.21.20.1200	100% A1 ITS System Design Plans / Details - Comment Resolution Meeting (Mandatory)	1	1	19-Oct-18	19-Oct-18	169		: 1 100% А1: П\$ System Design Plans / Details - Comment Resolution Meeting (Mandatory)
■ I1.21.20.1210	A1 ITS System Design Plans / Details - CDOT Comment Incorporation / Disposition	5	5	22-Oct-18	26-Oct-18	169		II: A1 ITS System Design Plans / Details - CDOT Comment Incorporation / Disposition
A1 ITS / ETC System Design	gn Plans - Release for Construction (RFC)	52	52	18-Oct-18	03-Jan-19	169		
■ I1.21.30.1000	A1 ITS System Design Plans / Details - Release for Construction (RFC)	52	52	18-Oct-18	03-Jan-19	169		A1:ITS System Design Plans / Details - Release for Construction (RFC)
■ I1.21.30.1010	A1 ITS Network and Splicing Plans, RFC	10	10	18-Oct-18	31-Oct-18	169		. I A1:ITS Network and Splicing Plans, RFC
■ I1.21.30.1020	Cross Sections for A1ITS and ETC Structures, RFC	10	10	18-Oct-18	31-Oct-18	169		Cross Sections for A1 ITS and ETC Structures, RFC
■ I1.21.30.1030	A1 ITS pole / tower x-sections for CCTV, MVRD, TTL, DSRC poles; RWIS; Env Friction Sys, RFC	10	10	18-Oct-18	31-Oct-18	169		□ A11TS pole/tower x-sections for CCTV, MVRD, TTL, DSRC poles; RWIS; Env Friction Sys, RFC
■ I1.21.30.1040	Area 1 Ramp metering equipment and ground mounted cabinet cross sections, RFC	10	10	18-Oct-18	31-Oct-18	169		Area 1 Ramp metering equipment and ground mounted cabinet cross sections, RFC
■ I1.21.30.1050	Area 1 ITS Profile Plans for LUS, SMVMS, DMS and VTMS structures, RFC	10	10	18-Oct-18	31-Oct-18	169		□ :Area 1 ITS Profile Plans for LUS, SMVMS, DMS and VTMS structures, RFC
I1.21.30.1060	Area 1 CCTV and DSRC Coverage Plans, RFC	10	10	18-Oct-18	31-Oct-18	169		□ Area 1 CCTV and DSRC Coverage Plans, RFC
<u>■</u> I1.21.30.1070	Area 1 ITS Device Orientation Details, RFC	10	10	18-Oct-18	31-Oct-18	169		🗓 Area 1 ITS Device Orientation Details, RFC
I1.21.30.1080	Area 1 ITS Supporting Reports and design calculations, RFC	10	10	18-Oct-18	31-Oct-18	169		:
I1.21.30.1090	Area 1 ITS Testing Plan for the Network Design, RFC	10	10	18-Oct-18	31-Oct-18	169		□ Area 1 ITS Testing Plan for the Network Design, RFC
il 11.21.30.1100	A1 ITS System Design Plans / Details - Update Special Provisions	5	5	25-Oct-18	31-Oct-18	169		II A11 ITS System Design Plans / Details - Update Special Provisions
<u> </u>	A1 ITS System Design Plans / Details - RFC Documents	3	3	01-Nov-18	05-Nov-18	169		I A1:ITS System Design Plans / Details - RFC Documents
■ I1.21.30.1140	A1 ITS System Design Plans / Details - QC / CJV / Interdiscipline Review	5	5	06-Nov-18	12-Nov-18	169		1 A1 ITS Sýstem Design Plans/ Details - QC/ CJV / Interdiscipline Review
I 1.21.30.1150	A1 ITS System Design Plans / Details - Finalize RFC Package	5	5	13-Nov-18	19-Nov-18	169	- - - - -	. II. A1 ITS Syştem Design Plans / Details - Finalize RF¢ Package
11.21.30.1160	A1 ITS System Design Plans / Details - Release for Construction (RFC) Submittal	0	0	10 1407 10	19-Nov-18	169		A1 ITS System Design Plans / Defails - Release for Construction (RFC) Submittal to CJV
	to CJV							
I 1.21.30.1170	A1 ITS System Design Plans / Details - CJV Document Processing	5	5	20-Nov-18	28-Nov-18	169		II. Ait ITS System Design Plans / Details - CJV Document Processing
I 1.21.30.1180	A1 ITS System Design Plans / Details - Release for Construction (RFC) Submittal to CDOT	0	0		28-Nov-18	169		♦ Ait ITS System Design Plans / Details - Release for Construction (RFC) Submittal to CDOT
■ I1.21.30.1190	A1 ITS System Design Plans / Details - CDOT Review - RFC	15	15	29-Nov-18	19-Dec-18	169		□: A1 ITS:System Design Plans:/:Details:-:CDOT:Review - RFC
i1.21.30.1200	A1 ITS System Design Plans / Details - Comment Resolution Meeting	1	1	20-Dec-18	20-Dec-18	169		l: A1 ITS;System Design Plans / Details; - Comment Resolution Meeting:
I1.21.30.1210	A1 ITS System Design Plans / Details - Acceptance	0	0		20-Dec-18	172		♦ A1 ITS System Design Plans /: Details: - Acceptance
I1.21.30.1220	A1 ITS System Design Plans / Details - CDOT Comment Incorporation / Disposition	5	5	21-Dec-18	28-Dec-18	169		II: A1:ITS \$ystem Design:Plans / Details - CDOT Comment Incorporation / Disposition
■ I1.21.30.1230	A1 ITS System Design Plans / Details - Final RFC Package	5	5	27-Dec-18	03-Jan-19	169		☐ :A1;ITS System;Design Plans / Details - Final RFC Package;
I1.21.30.1240	A1 ITS System Design Plans / Details - RFC Documents to Field	0	0		03-Jan-19	169		♦: A1:ITS System: Design Plans / Details - RFC Documents to Field:
Area 1 Roadway Pavements		180	180	03-Nov-17	20-Jul-18	42	- + - - + - -	
	OT Roadway Pavement Design Report	53	53	07-May-18	20-Jul-18	42		
P1.20.30-1000	A1 I70 and CDOT Pavement	48	48	07-May-18	13-Jul-18	42		A1 170 and ODOT Payement
P1.20.30-1010	A1 I70 and CDOT Pavement - Cross Sections	20	20	07-May-18	04-Jun-18	42		☐ A1 I70 and CDOT Pavement:- Cross Sections
P1.20.30-1020	A1 I70 and CDOT Pavement - Traffic Counts / Calcs and Assumptions	20	20	07-May-18	04-Jun-18	42		□ A1:I70 and CDOT:Pavement-:Traffic Counts / Calcs and Assumptions
P1.20.30-1030	A1 I70 and CDOT Pavement - Geotech Data / Geotechnical Design Assumptions	20	20	07-May-18	04-Jun-18	42		□ : A1:170 and CDO:T;Pavement:-;Geotech; Data /;Geotechnical Design;Assumptions
P1.20.30-1040	A1 I70 and CDOT Pavement - Material Property Assumptions	20	20	07-May-18	04-Jun-18	42		: A1:170 and CDOT: Pavement: -: Material Property: Assumptions
P1.20.30-1050	A1 I70 and CDOT Pavement - QC / CJV / Interdiscipline Review	5	5	05-Jun-18	11-Jun-18	42		1 A1 170 and CDOT Pavement - QC / C.N / Interdiscipline Review
P1.20.30-1080	A1 170 and CDOT Pavement - Finalize	0	0	12-Jun-18	14-Jun-18	42		I A1 I70 and CDOT Pavement - Finalize
P1.20.30-1090	A1 I70 and CDOT Pavement - Draft Pavement Design Report Submittal	U	U		14-Jun-18	42		♦ A1 170 and CDOT Pavement - Draft Pavement Design Report Submittal
Remaining Level of Effort	Remaining Work	CEN	ITP	AL 70				© Central 70
Actual Level of Effort	Critical Remaining Work							
	Milestone		age 12 of					Front Range
•		TASK	tilter: All	Activities				Mobility Group

	Activity Name	Orgl Dur	neili Duf	Start	Finish	Float 2017	7 2018 2019 2020 2021 2022 2023
■ P1.20.30-1100	A1 I70 and CDOT Pavement - CJV Document Processing	5	5	15-Jun-18	21-Jun-18	42	I: A1 I70 and CDOT Pavement + CJV Document Processing
P1.20.30-1110	A1 I70 and CDOT Pavement - Submit Pavement Design Report to CDOT	0	0		21-Jun-18	42	♦ A1 I70 and CDOT Pavement - Submit Pavement Design Report to CDOT:
■ P1.20.30-1120	A1 I70 and CDOT Pavement - CDOT Review - RFC	15	15	22-Jun-18	13-Jul-18	42	☐ : A1: I70 and :CDOT: Pavement -: CDOT: Review:- RFC
P1.20.30-1120	A1 170 and CDOT Pavement - Comment Resolution Meeting (Optional)	1	1	13-Jul-18	13-Jul-18	42	A1 170 and CDOT Pavement - Comment Resolution Meeting (Optional)
	,						
P1.20.30-1140	A1 I70 and CDOT Pavement - Comment Incorporation / Dispostion	5	5	16-Jul-18	20-Jul-18	42	II A1 170 and CDOT Pavement - Comment Incorporation / Dispostion
■ P1.20.30-1150	A1 I70 and CDOT Pavement - Pavement Design Report Acceptance	0	0		20-Jul-18	42	A1 I70 and CDOT Pavement - Pavement Design Report Acceptance:
1 1.20.00 1100	71 170 and 05011 avenient 1 avenient 500gh Hoport/Neceptance				20 001 10	72	
	adways Pavement Design Report	53	53	07-May-18	20-Jul-18	42	
P1.21.30-1000 P1.21.30-1010	A1 Local Agency Roadways Pavement A1 Local Agency Roadways Pavement - Cross Sections	48 20	48 20	07-May-18 07-May-18	13-Jul-18 04-Jun-18	42	A1, Local Agency Roadways Pavement A1, Local Agency Roadways Pavement - Cross Sections
P1.21.30-1010	A1 Local Agency Roadways Pavement - Cross Sections A1 Local Agency Roadways Pavement - Traffic Counts / Calcs and Assumptions	20	20	07-May-18	04-Jun-18	42	:□ :A1:Local Agency Roadways Ravement -: Traffic Counts / Calcs and Assumptions
11.21.00 1020	711 Educating on the artifact of the artifact			or may to	01001110		1 - 1 - 1 - 1 - 1 - 1 - 1 - 1 - 1 - 1 -
P1.21.30-1030	A1 Local Agency Roadways Pave ment - Geotech Data / Geotechnical Design	20	20	07-May-18	04-Jun-18	42	. ☐ : A1: Local Agency Roadways Ravement -: G eotech Data / G eotechnical: Design Assumptions
P1.21.30-1040	Assumptions Assumptions Assumptions Assumptions	20	20	07 May 19	04-Jun-18	42	At Upped Assess People of Post a most - Material Brandth Assumptions
F1.21.30-1040	A1 Local Agency Roadways Pavement - Material Property Assumptions	20	20	07-May-18	04-Jun-16	42	.□ A1,Local Agency Roadways Pavement - Material Property Assumptions:
P1.21.30-1050	A1 Local Agency Roadways Pavement - QC / CJV / Interdiscipline Review	5	5	05-Jun-18	11-Jun-18	42	11. A1. Local Agency; Roadways Pavement + Q.C./ C.J.V./; Interdiscipline; Review
P1.21.30-1080	A1 Local Agency Roadways Pavement - Finalize	3	0	12-Jun-18	14-Jun-18	42	I A1 Local Agency Roadways Pavement - Finalize
P1.21.30-1090	A1 Local Agency Roadways Pavement - Draft Pavement Design Report Submittal	U	U		14-Jun-18	42	♦: A1: Local Agency: Roadway's Pave ment - Draft Pavement Design Report Submittal:
P1.21.30-1100	A1 Local Agency Roadways Pavement - CJV Document Processing	5	5	15-Jun-18	21-Jun-18	42	II. A1 Local Agency Roadways Pavement - CJV Document Processing
— D1 01 00 1110	At Local Agongs Boods on the Colomb Devices and Devices Devices	0	0		01 lum 10	42	A 11 goob Managary Backhurd to Dayle has the Caldwell Dayle and the Dayl
P1.21.30-1110	A1 Local Agency Roadways Pave ment - Submit Pavement Design Report to CDOT	U	U		21-Jun-18	42	♦ A1 Local Agency Roadway's Pavement - Submit Pavement Design Report to CDOT
■ P1.21.30-1120	A1 Local Agency Roadways Pavement - CDOT Review - RFC	15	15	22-Jun-18	13-Jul-18	42	☐ A1 Local Agency:Roadways Pavement + CDOT Review:RFC
P1.21.30-1130	A1 Local Agency Roadways Pavement - Comment Resolution Meeting (Optional)	1	1	13-Jul-18	13-Jul-18	42	II. A1: Local Agency Roadways Pavement - Comment Resolution Meeting (Optional)
— D1 01 00 11/0	At Local Agongs Boods are to Comment to a rest for / Discussion			16 1.1.10	20 1.1 40	42	P. Ad Food Made by Docklind up Decision in Charlest the analysis in A. State 1:
■ P1.21.30-1140	A1 Local Agency Roadways Pavement - Comment Incorporation / Dispostion	5	5	16-Jul-18	20-Jul-18	42	II A1 Local Agency Roadways Pavement - Comment Incomporation / Dispostion
P1.21.30-1150	A1 Local Agency Roadways Pave ment - Pavement Design Report Acceptance	0	0		20-Jul-18	42	◆ A1 Local Agency Roadways Pavement - Pavement Design Report Acceptance
Aron 1 Curanaca Flament	ow School Boyoment Design Pensit	86	86	12-Dec-17	12-Apr-18	111	
P1.22.30-1000	ary School Pavement Design Report A1 Swansea School Pavement	81	86	12-Dec-17 12-Dec-17	05-Apr-18	111	A1 Swansea School Pavement
P1.22.30-1010	A1 Swansea School Pavement - Cross Sections	20	20	12-Dec-17	10-Jan-18	144	□ A1 Swansea School Pavement - Cross Sections:
P1.22.30-1020	A1 Swansea School Pavement - Traffic Counts / Calcs and Assumptions	20	20	12-Dec-17	10-Jan-18	144	🗖 : A1; Swansea School; Pavement -: T;raffic; Counts /; Calcs and; Assumptions
— D1 00 00 1040	A1 Suppose School Payament Material Preparity A	20	20	10 Dec 17	10 lon 10	144	A 1 Suppose School Day amount Matarial Days the Assessment
P1.22.30-1040	A1 Swansea School Pavement - Material Property Assumptions	20	20	12-Dec-17	10-Jan-18	144	□ A1; Śwansea: Schopl; Pavement - Materiali Property Assumptions
■ P1.22.30-1030	A1 Swansea School Pavement - Geotech Data / Geotechnical Design	20	20	30-Jan-18	26-Feb-18	111	A1 Swansea School Pavement - Geotech Data: / Geotechnical Design Assumptions
	Assumptions						
P1.22.30-1050	A1 Swansea School Pavement - QC / CJV / Interdiscipline Review	5	5	27-Feb-18	05-Mar-18	111	I :A1:Swansea School Pavement - QC / CJV / Interdiscipline Review:
P1.22.30-1080	A1 Swansea School Pavement - Finalize	3	3	06-Mar-18	08-Mar-18	111	A1 Swansea School Pavement - Finalize
P1.22.30-1090	A1 Swansea School Pavement - Draft Pavement Design Report Submittal	0	0		08-Mar-18	111	♦: A1: Swansea School: Pavement: -: Draft: Pavement Design Report: Submittal
- D4 00 00 4465	M.O. varan Orbert Brown in O. W.D.			00.14	45.4		
P1.22.30-1100 P1.22.30-1110	A1 Swansea School Pavement - CJV Document Processing A1 Swansea School Pavement - Submit Pavement Design Report to CDOT	5	5	09-Mar-18	15-Mar-18 15-Mar-18	111	II À 1 Swansea School Pavement - CJV Document Processing ➡ A1 Swansea School Pavement - Submit Pavement Design Report to CDOT
<u> </u>	AT Swansea School Lavernent - Submit Favement Design Report to GDOT	0	U		10-IVIAI-10	'''	wanaca outour ravenicit Juditik Favenietik Design neputiku ODU i
P1.22.30-1120	A1 Swansea School Pavement - CDOT Review - RFC	15	15	16-Mar-18	05-Apr-18	111	□ A1:Swahsea Schobl Pavement:-CDOT/Review - RFC
P1.22.30-1130	A1 Swansea School Pavement - Comment Resolution Meeting (Optional)	1	1	05-Apr-18	05-Apr-18	111	l A1 Swansea School Pavement - Comment Resolution Meeting (Optional)
P1.22.30-1140	A1 Swansea School Pavement - Comment Incorporation / Dispostion	5	5	06-Apr-18	12-Apr-18	111	1 A1 Swansea School Pavement - Comment Incorporation / Dispostion
11.22.00 1140	orranded contests a small comment most potation / Disposition			55 Apr-10	12 / Ipi 10		, yaa qaa saloo a qaalaa a salaa aa
P1.22.30-1150	A1 Swansea School Pavement - Pavement Design Report Acceptance	0	0		12-Apr-18	111	♦ A1 Şwansea School Pavement - Pavement Design Report Acceptance
Aroa 1 Supplemental Con	ntechnical Investigation Penert 1 70 Mainline	53	53	12-Dec-17	26-Feb-18	110	
P1.01.30-1000	otechnical Investigation Report - I-70 Mainline A1 I70 Mainline - Supplemental Geotech Invest Report	48	48	12-Dec-17 12-Dec-17	19-Feb-18	119	A1 170 Mainline - Supplemental Geotech Invest Report:
	Prepare Draft Supplemental Geotech Invest Report -A1 I70 Mainline	20	20	12-Dec-17	10-Jan-18	119	: D: Prepare Draft Supplemental Geotech Invest Report; -A1 I70 Mainline
P1.01.30-1010				1			
P1.01.30-1010	I70 Mainline Supp Geo Rpt - QC / CJV / Interdiscipline Review	5	5	11-Jan-18	17-Jan-18	119	II: J70 Mainline Supp; Geo; Rpt - QC / CJV:/ Interdiscipline Review

♦ Milestone

Page 13 of 399 TASK filter: All Activities



	Activity Name	Orgl Dur	Rem Dur	Start	Finish	Total Float 20	017 2018 2019 2020 2021 2022 2023 2 JJ S J J J A J J J J J
P1.01.30-1050	I70 Mainline Supp Geo Rpt - Finalize	3	3	18-Jan-18	22-Jan-18	119	It 170 Mainline Supp Geo Rpt + Finalize
P1.01.30-1060	170 Mainline Supp Geo Rpt - Draft Submittal	0	0		22-Jan-18	119	♦ 170 Mainline;Supp Ged Rpt + Draft Submittal
P1.01.30-1070	170 Mainline Supp Geo Rpt - CJV Document Processing	5	5	23-Jan-18	29-Jan-18	119	■ 170 Mainline Supp Geo Rpt - CJV Document Processing
P1.01.30-1080	170 Mainline Supp Geo Rpt - Submit to CDOT	0	0	20 04.1 10	29-Jan-18	119	♦ 170 Mainline Supp Geo Rot - Submit to CDOT
P1.01.30-1090	170 Mainline Supp Geo Rpt - CDOT Review	15	15	30-Jan-18	19-Feb-18	119	□ 170 Mainline Supp Geo Rot - CDOT Review
P1.01.30-1100	170 Mainline Supp Geo Rpt - Comment Resolution Meeting (Optional)	1	1	19-Feb-18	19-Feb-18	119	II 170 Mainline Supp Geo Rot - Comment Resolution Meeting (Optional)
F 1.01.30-1100	170 Mainline Supp Geo ript - Comment resolution Meeting (Optional)	'	'	19-1 60-10	19-1 60-10	119	
P1.01.30-1110	I70 Mainline Supp Geo Rpt - Comment Incorporation / Dispostion	5	5	20-Feb-18	26-Feb-18	119	I :I70:Mainline;Supp Ged Rpt - Comment Incorporation / Dispostion
P1.01.30-1120	170 Mainline Supp Geo Rpt - Geotech Invest Report Acceptance	0	0		26-Feb-18	119	. ♦ :170:Mainline:Supp Geo Rpt - Geotech Invest Report Acceptance
Area 1 Supplemental Geo	otechnical Investigation Report - CDOT Roadways	53	53	12-Dec-17	26-Feb-18	119	
P1.02.30-1000	A1 CDOT Roadways - Supplemental Geotech Invest Report	48	48	12-Dec-17	19-Feb-18	119	: A1 CDOT Roadways - Supplemental Geotech Invest Report
P1.02.30-1010	Prepare Draft Supplemental Geotech Invest Report -A1 CDOT Roadways	20	20	12-Dec-17	10-Jan-18	119	☐ Prepare Draft Supplemental Geotech Invest Report -A1 CDOT Roadways
P1.02.30-1020	A1 CDOT Roadways Supp Geo Rpt - QC / CJV / Interdiscipline Review	5	5	11-Jan-18	17-Jan-18	119	II. A1 CDOT Roadways Supp Géo Rpt - QC / CJV / Intérdiscipline Review
P1.02.30-1050	A1 CDOT Roadways Supp Geo Rpt - Finalize	3	3	18-Jan-18	22-Jan-18	119	II. 'A1 CDOT Roadways Supp Geo Rpt - Finalize
	, ·	0		10-0411-10			
P1.02.30-1060	A1 CDOT Roadways Supp Geo Rpt - Draft Submittal	-	0	00 1 10	22-Jan-18	119	♦ A1 CDOT Roadways Supp Geo Rpt - Draft Submittal
P1.02.30-1070	A1 CDOT Roadways Supp Geo Rpt - CJV Document Processing	5	5	23-Jan-18	29-Jan-18	119	II A1 CDOT Roadways \$upp Geo Rpt⊱CJV Document Processing
P1.02.30-1080	A1 CDOT Roadways Supp Geo Rpt - Submit to CDOT	0	0		29-Jan-18	119	. ♦ A1 CDOT Roadways Supp Geo Rpt:- Submit to CDOT
P1.02.30-1090	A1 CDOT Roadways Supp Geo Rpt - CDOT Review	15	15	30-Jan-18	19-Feb-18	119	☐ A1 CDOT Roadways Supp Ged Rpt - CDOT Review
P1.02.30-1100	A1 CDOT Roadways Supp Geo Rpt - Comment Resolution Meeting (Optional)	1	1	19-Feb-18	19-Feb-18	119	I A1 CDOT Roadways Supp Ged Rpt - Comment Resolution Meeting (Optional)
P1.02.30-1110	A1 CDOT Roadways Supp Geo Rpt - Comment Incorporation / Dispostion	5	5	20-Feb-18	26-Feb-18	119	II A1 CDOT Roadways Supp Geo Rpt:- Comment Incorporation / Dispostion
P1.02.30-1120	A1 CDOT Roadways Supp Geo Rpt - Geotech Invest Report Acceptance	0	0		26-Feb-18	119	.♦ A1 CDOT Roadways Supp Geó Rpt:- Geotech: Invest Report Acceptance
Area 1 Supplemental Geo	otechnical Investigation Report - Local Agency Roadways	53	53	12-Dec-17	26-Feb-18	111	
P1.03.30-1000	A1 Local Agency Roadways - Supplemental Geotech Invest Report	48	48	12-Dec-17	19-Feb-18	111	A1 Local Agency Roadways - Supplemental Geotech Invest Report
P1.03.30-1010	Prepare Draft Supplemental Geotech Invest Report -Local Roadways	20	20	12-Dec-17	10-Jan-18	111	□ Preparé Draft Supplemental Geotech Invest Report-Local Roadways
P1.03.30-1020	A1 Local Roadways Supp Geo Rpt - QC / CJV / Interdiscipline Review	5	5	11-Jan-18	17-Jan-18	111	II A1 Local Roadways Supp Geo Rpt ⊱ QC / CJV / Interdiscipline Review
■ P1.03.30-1050	A1 Local Roadways Supp Geo Rpt - Finalize	3	3	18-Jan-18	22-Jan-18	111	II A1 Local Roadways Supp Geo Rpt - Finalize
P1.03.30-1060	A1 Local Roadways Supp Geo Rpt - Draft Submittal	0	0		22-Jan-18	111	♦ A1 Local Roadways Supp Geo Rpt- Draft Submittal
P1.03.30-1070	A1 Local Roadways Supp Geo Rpt - CJV Document Processing	5	5	23-Jan-18	29-Jan-18	111	[] :A1:Local Roadways Տաթթ։Geo Rpt -:CJV Document Processing
P1.03.30-1080	A1 Local Roadways Supp Geo Rpt - Submit to CDOT	0	0		29-Jan-18	111	♦ A1 Local Roadways Supp Geo Rpt - Submit to CDOT
P1.03.30-1090	A1 Local Roadways Supp Geo Rpt - CDOT Review	15	15	30-Jan-18	19-Feb-18	111	□ A1 Local Roadways Supp Geo Rpt; CDOT Review
P1.03.30-1090	A1 Local Roadways Supp Geo Rpt - Comment Resolution Meeting (Optional)	1	1	19-Feb-18	19-Feb-18	111	II A1 Local Roadways Supp Geo Rpt - Comment Resolution Meeting (Optional)
P1.03.30-1110	A1 Local Roadways Supp Geo Rpt - Comment Incorporation / Dispostion	5	5	20-Feb-18	26-Feb-18	111	I A1 Local Roadways Supp Geb Rpt:-Comment Incorporation / Dispostion
P1.03.30-1120	A1 Local Roadways Supp Geo Rpt - Geotech Invest Report Acceptance	0	0		26-Feb-18	111	♦ A1 Local Roadways Supp Geo Rot:-Geotech Invest;Report Acceptance
				10.5. 17			
	otechnical Investigation Report - Swansea School Area	53	53	12-Dec-17	26-Feb-18	111	W. Chapted Cobast Cobast Cobast Cobast Company
P1.04.30-1000	A1 Swansea School - Supplemental Geotech Invest Report	48	48	12-Dec-17	19-Feb-18	111	A1 Swansea School - Supplemental Geotech Invest Report
P1.04.30-1010	Prepare Draft Supplemental Geotech Invest Report - A1 Swansea School	20	20	12-Dec-17	10-Jan-18	111	📮 Preparé Draft Supplemental Geotech Invest Report - A1 Swansea School
P1.04.30-1020	A1 Swansea School - Supp Geo Rpt - QC / CJV / Interdiscipline Review	5	5	11-Jan-18	17-Jan-18	111	II. A1 Swánsea School - Supp Geo Rpt - QC / CJV / Interdiscipline Review
P1.04.30-1050	A1 Swansea School - Supp Geo Rpt - Finalize	3	3	18-Jan-18	22-Jan-18	111	II. A1 Swansea School - Supp Geo Rpt - Finalize
P1.04.30-1060	A1 Swansea School - Supp Geo Rpt - Draft Submittal	0	0		22-Jan-18	111	♦ A1 Swansea School - Supp Geo Rpt - Draft Submittal
P1.04.30-1070	A1 Swansea School - Supp Geo Rpt - CJV Document Processing	5	5	23-Jan-18	29-Jan-18	111	A1 Swansea School - Supp Geo Rpt; - CJV Document Processing
P1.04.30-1080	A1 Swansea School - Supp Geo Rpt - Submit to CDOT	0	0	00.1	29-Jan-18	111	♦ A1 Swansea School - Supp Geo Rpt: -Submit to CDOT
P1.04.30-1090	A1 Swansea School - Supp Geo Rpt - CDOT Review	15	15	30-Jan-18	19-Feb-18	111	☐ A1 Swansea School - Supp Geo Rpt - CDOT Review
P1.04.30-1100	A1 Swansea School - Supp Geo Rpt - Comment Resolution Meeting (Optional)	1	1	19-Feb-18	19-Feb-18	111	li A1 Swansea School - Supp Geo Rpt - Comment Resolution Meeting (Optional)
P1.04.30-1110	A1 Swansea School - Supp Geo Rpt - Comment Incorporation / Dispostion	5	5	20-Feb-18	26-Feb-18	111	II :A1 Swansed School - Supp Geb Rpt - Comment Incorporation / Dispostion
Remaining Level of Effort	Remaining Work						
•		CEN	NTR	AL 70			Ĉ ♥ Central 70
Actual Level of Effort	Critical Remaining Work		Page 14 o				Front Range
Actual Work ◆	◆ Milestone		-				
•		TASK	tilter All	Activities			Mobility Group





	Activity Name	Orgl Dur				Float 201	17 2018 2019 2020 2021 2022 2023 2 J S J J J J J
P1.04.30-1120	A1 Swansea School - Supp Geo Rpt - Geotech Invest Report Acceptance	0	0		26-Feb-18	111	
	· · · · · · · · · · · · · · · · · · ·						
Area 1, PCCP Jointing Pla		101	101	03-Nov-17	29-Mar-18	121	
P1.70.20-1000	Draft A1 I70 Mainline PCCP Jointing Plan	20	20	03-Nov-17	04-Dec-17	121	☐ Draft A1:170 Mainline PCCP Jointing Plan
P1.70.20-1010	A1 Mainline PCCP Jointing Plan - QC / CJV / Interdiscipline Review	5	5	05-Dec-17	11-Dec-17	121	I A1 Mainline PCCP Jointing Plan - QC / CJW / Interdiscipline Review
■ P1.70.20-1040	A1 Mainline PCCP Jointing Plan - Finalize	3	3	12-Dec-17	14-Dec-17	121	II. A1 Máinline PCCP Jointing Plan - Finalize
P1.70.20-1050	A1 Mainline PCCP Jointing Plan - Draft A1 Mainline PCCP Jointing Plan Submittal	0	0		14-Dec-17	121	♦ A1 Mainline PCCP Jointing Plan - Draft A1 Mainline PCCP Jointing Plan Submittal
P1.70.20-1060	A1 Mainline PCCP Jointing Plan - CJV Document Processing	5	5	15-Dec-17	21-Dec-17	121	A1 Mainline PCCP Jointing Plan - CJV Document Processing
P1.70.20-1070	A1 Mainline PCCP Jointing Plan - Submit Draft A1 Mainline PCCP Jointing Plan to CDOT	0	0		21-Dec-17	121	◆ A1 Mainline PCCP Jointing Plan: Submit Draft A1: Mainline PCCP Jointing Plan to CDCT
■ P1.70.20-1080		15	15	22-Dec-17	15-Jan-18	121	□ A1 Mainline PCCP Jointing:Plan - CDOT Review
P1.70.20-1080	A1 Mainline PCCP Jointing Plan - CDOT Review A1 Mainline PCCP Jointing Plan - Comment Resolution Meeting (Optional)	1	1	15-Jan-18	15-Jan-18	121	II. A1 Mainline PCCP Jointing Plan - Comment Resolution Meeting (Optional)
11.70.20-1090	At Mainline (Optional)		'	13-3411-16	13-0411-10	121	
P1.70.30-1000	A1 Mainline PCCP Jointing Plan - Incorporate Comments / Revise Draft	5	5	16-Jan-18	22-Jan-18	121	II: A1 Mainline PCCP Jointing Plan: Incorporate Comments / Revise Draft
	, ,						
P1.70.30-1010	A1 Mainline PCCP Jointing Plan - QC / CJV / Interdiscipline Review	5	5	23-Jan-18	29-Jan-18	121	II :A1:Mainline:PCCP Jointing Plan - QC / CJV:/:Interdiscipline Review
P1.70.30-1040	A1 Mainline PCCP Jointing Plan - Finalize	3	3	30-Jan-18	01-Feb-18	121	I A1 Maintine; PCCP; Jointing Plan - Finalize
P1.70.30-1050	A1 Mainline PCCP Jointing Plan - Draft Final A1 Mainline PCCP Jointing Plan Submittal	0	0		01-Feb-18	121	. ♦ A1; Mainline; PCCP; Jointing Plan - Draft Final A1 Mainline PCCP; Jointing; Plan Submittal
P1.70.30-1060	A1 Mainline PCCP Jointing Plan - CJV Document Processing	5	5	02-Feb-18	08-Feb-18	121	1 A1 Mainline PCCP Jointing Plan - CJV Document Processing
P1.70.30-1070	A1 Mainline PCCP Jointing Plan - Submit Draft Final to CDOT	0	0	02 : 02 :0	08-Feb-18	121	♦ A1 Mainline PCCP Jointing:Plan - Submit 'Draft' Final to CDOT
P1.70.30-1080	A1 Mainline PCCP Jointing Plan - CDOT Review	15	15	09-Feb-18	01-Mar-18	121	☐ 'A'1 Mainfine PCCP Jointing Plan - CDOT Review
P1.70.30-1090	A1 Mainline PCCP Jointing Plan - Comment Resolution Meeting (Optional)	1	1	01-Mar-18	01-Mar-18	121	A1 Mainline PCCP Jointing Plan - Comment Resolution Meeting (Optional)
P1.70.30-1100	A1 Mainline PCCP Jointing Plan - Incorporate Comments / Revise Final	5	5	02-Mar-18	08-Mar-18	121	II A1 Mainline PCCP Jointing Plan - Incorporate Comments / Revise Final
P1.70.30-1110	A1 Mainline PCCP Jointing Plan - Final Plan Submittal	0	0		08-Mar-18	121	♦ A1 Mainline PCCP Jointing Plan - Final Plan Submittal
P1.70.30-1120	A1 Mainline PCCP Jointing Plan - CJV Document Processing	5	5	09-Mar-18	15-Mar-18	121	II : A1: Mainline PCCP, Jointing:Plan - CJV, Document Processing
P1.70.30-1130	A1 Mainline PCCP Jointing Plan - Submit Final Plan to CDOT	0	0		15-Mar-18	121	♦ A1 Mainline PCCP, Jointing Plan - Submit Final Plan to CDOT
P1.70.30-1140	A1 Mainline PCCP Jointing Plan - CDOT Approval	10	10	16-Mar-18	29-Mar-18	121	III A1 Mainline PCCP Jointing Plan - CDOT Approval
P1.70.30-1150	A1 Mainline PCCP Jointing Plan - Approval	0	0		29-Mar-18	121	♦ A1 Mainfine PCCP Jointing Plan -Approval
	n, CDOT and Local Agency Roadways	101	101	03-Nov-17	29-Mar-18	121	
P1.70.20-1200	Draft A1 CDOT & Local PCCP Jointing Plan	20	20	03-Nov-17	04-Dec-17	121	□ Draft A1;CDOT, & Local PCCP Jointing Plan
P1.70.20-1210	A1 CDOT & Local PCCP Jointing Plan - QC / CJV / Interdiscipline Review	5	5	05-Dec-17	11-Dec-17	121	I A1 CDOT & Local PCCP Jointing Plan - QC / CUV / Interdiscipline Review
P1.70.20-1270	A1 CDOT & Local PCCP Jointing Plan - Finalize	3	3	12-Dec-17	14-Dec-17	121	II A1 CDOT & Local: PCCP Jointing Plan - Finalize
P1.70.20-1220	A1 CDOT & Local PCCP Jointing Plan - Draft A1 CDOT & Local PCCP Jointing	0	0		14-Dec-17	121	♦ A1 CDOT & Local PCCP Jointing Plan - Draft A1 CDOT & Local PCCP Jointing Plan Submittal
	Plan Submittal						
P1.70.20-1280	A1 CDOT & Local PCCP Jointing Plan - CJV Document Processing	5	5	15-Dec-17	21-Dec-17	121	A1 CDOT & Local PCCP Jointing Plan - CJV Document Processing
■ P1.70.20-1290	A1 CDOT & Local PCCP Jointing Plan - Submit Draft A1 CDOT & Local PCCP	0	0		21-Dec-17	121	♦ All CDOT &:Local PCCP Jointing PlanSubmit Draft All CDOT & Local PCCP Jointing Plan to CDOT
F1.70.20-1290	Jointing Plan to CDOT	U	0		21-060-17	121	▼ A1 CDO1 & COGI POOF JUILLING FIGHT-SUBTILL DIGITAL AT CDO1 & ECCAL POOF JUILLING FIGHTO CDO1
P1.70.20-1230	A1 CDOT & Local PCCP Jointing Plan - CDOT Review	15	15	22-Dec-17	15-Jan-18	121	☐ A1 CDOT & Local PCCP Jointing Plan - CDOT Review
P1.70.20-1240	A1 CDOT & Local PCCP Jointing Plan - Comment Resolution Meeting	1	1	15-Jan-18	15-Jan-18	121	II A1 CDOT & Local PCCP Jointing Plan - Comment Resolution Meeting (Optional)
	(Optional)						
P1.70.30-1320	A1 CDOT & Local PCCP Jointing Plan - Incorporate Comments / Revise Draft	5	5	16-Jan-18	22-Jan-18	121	II A1 CDOT & Local PCCP Jointing Plan - Incorporate Comments / Revise Draft
— D1 70 20 1220	A1 CDOT 9 Local DCCD lainting Plan CC / C IV / Interdiscipling Payious	5	5	00 lon 10	20 lon 10	101	1 A4 CDOT 0 Load BCCCD kinking Dlad DC 4 C N/ /Inhadicialistica Dollibus
P1.70.30-1330	A1 CDOT & Local PCCP Jointing Plan - QC / CJV / Interdiscipline Review	5	5	23-Jan-18	29-Jan-18	121	II A1 CDOT & Local PCCP Jointing Plan - QC / CJV / Interdiscipline Review
P1.70.30-1390	A1 CDOT & Local PCCP Jointing Plan - Finalize	3	3	30-Jan-18	01-Feb-18	121	I A1 CDOT & Local PCCP Jointing Plan - Finalize
P1.70.30-1340	A1 CDOT & Local PCCP Jointing Plan - Draft Final A1 CDOT & Local PCCP	0	0	00 000	01-Feb-18	121	◆ A1 CDOT & Local POCP Jointing Plan - Draft Final A1 CDOT & Local PCCP Jointing Plan Submittal
	Jointing Plan Submittal						1 1 1 1 1 1 1 1 1 1 1 1 1 1 1 1 1 1 1
P1.70.30-1400	A1 CDOT & Local PCCP Jointing Plan - CJV Document Processing	5	5	02-Feb-18	08-Feb-18	121	II A1 CDOT & Local PCCP Jointing Plan - CJV Document Processing
P1.70.30-1410	A1 CDOT & Local PCCP Jointing Plan - Submit Draft Final to CDOT	0	0		08-Feb-18	121	♦ A1 CDOT & Local: PCCP Jointing Plan - Submit Draft Final to CDOT
■ P1.70.30-1350	A1 CDOT & Local PCCP Jointing Plan - CDOT Review	15	15	09-Feb-18	01-Mar-18	121	□ 'A1 CDOT'& Local PCCP Jointing Plan - CDOT Review
P1.70.30-1360	A1 CDOT & Local PCCP Jointing Plan - Comment Resolution Meeting	1	1	01-Mar-18	01-Mar-18	121	A1 CDOT: & Local :PCCP: Jointing Plan - Comment Resolution Meeting (Optional)
1 1.7 0.00 1000	(Optional)	'	'	01 11101 10	01 11101	' :	in the second is low, someting a first a destructed a society in structural (Whiteletti)
■ P1.70.30-1420	A1 CDOT & Local PCCP Jointing Plan - Incorporate Comments / Revise Final	5	5	02-Mar-18	08-Mar-18	121	J A1 CDOT & Local PCCP Jointing Plan + Incorporate Comments/ Revise Final:

♦ Milestone

Activity ID

Actual Work

Page 15 of 399 TASK filter: All Activities





Activity ID		Activity Name	Orgl Dur	Rem Dur	Start	Finish	Total	
							Float 2	at 2017 2018 2019 2020 2021 2022 2023 2024 14 14 14 15 15 15 15 1
	P1.70.30-1430	A1 CDOT & Local PCCP Jointing Plan - Final Plan Submittal	0	0		08-Mar-18	121	
	P1.70.30-1440	A1 CDOT & Local PCCP Jointing Plan - CJV Document Processing	5	5	09-Mar-18	15-Mar-18	121	———————————————————————————————————————
	P1.70.30-1450	A1 CDOT & Local PCCP Jointing Plan - Submit Final Plan to CDOT	0	0		15-Mar-18	121	21
	P1.70.30-1460	A1 CDOT & Local PCCP Jointing Plan - CDOT Approval	10	10	16-Mar-18	29-Mar-18	121	
	P1.70.30-1470	A1 CDOT & Local PCCP Jointing Plan - Approval	0	0		29-Mar-18	121	
	Earthwork / Geotechnical Inve	estigation	416	416	29-Aug-17	18-Apr-19	853	
	Pavement	A 48	111	111	03-Nov-17	12-Apr-18	259	—
	G1P.10.1020	Area 1 Pavement - Geotech Fieldwork / Lab Analysis	35	35	03-Nov-17	26-Dec-17	111	—
	G1P.10.1030	Area 1 Pavement - Field Exploration	10	10	03-Nov-17	16-Nov-17	111	= : : : : : : : : : : : : : : : : : : : : : : :
	G1P.10.1040	Area 1 Pavement - Lab Testing Area 1 Pavement - Analysis	20	20	10-Nov-17 28-Nov-17	11-Dec-17 26-Dec-17	111	-
	G1P.10.1050 G1P.10.1060	Area 1 Pavement - Arianysis Area 1 Pavement - Prepare Geotechnical Tech Memo	5	20 5	05-Dec-17	11-Dec-17	111	— : : : : : : : : : : : : : : : : : :
	G1P.20.1010	Area 1 Pavement - Pavements Report	76	76	27-Dec-17	12-Apr-18	259	
	G1P.20.1000	Area 1 Pavement - Prepare Preliminary Draft Pavements Report	15	15	27-Dec-17 27-Dec-17	17-Jan-18	259	= : : : : : : : : : : : : : : : : : :
	■ G1P.20.1040	Area 1 Pavement - QC / CJV / Interdiscipline Review	5	5	18-Jan-18	24-Jan-18	259	59 I. Area 1: Pavement: -: QC /: CJV / Interdiscipline Review.
	G1P.20.1050	Area 1 Pavement - Finalize Draft Pavements Report	5	5	25-Jan-18	31-Jan-18	259	59 I Area 1 Pavement - Finalize Draft Pavements Report
	G1P.20.1060	Area 1 Pavement - Submit Draft Pavements Report to CJV	0	0		31-Jan-18	259	
	■ G1P.20.1070	Area 1 Pavement - CJV Document Processing	5	5	01-Feb-18	07-Feb-18	259	
	■ G1P.20.1080	Area 1 Pavement - Submit Draft Pavements Report to CDOT	0	0		07-Feb-18	259	
	G1P.20.1090	Area 1 Pavement - CDOT Review - Draft Fdn. Report	15	15	08-Feb-18	28-Feb-18	259	
	■ G1P.20.1100	Area 1 Pavement - Comment Resolution Meeting (Optional)	1	1	01-Mar-18	01-Mar-18	259	—I
	G1P.30.1000	Area 1 Pavement - Address CDOT Comments	5	5	02-Mar-18	08-Mar-18	259	
	G1P.30.1010	Area 1 Pavement - Finalize Pavements Report	5	5	09-Mar-18	15-Mar-18	259	
	G1P.30.1040	Area 1 Pavement - QC / CJV / Interdiscipline Review	5	5	16-Mar-18	22-Mar-18	259	—
	G1P.30.1050	Area 1 Pavement - Submit Final Pavements Report to CJV	0	0	00.14 40	22-Mar-18	259	+
	G1P.30.1060	Area 1 Pavement - CJV Document Processing	5	5	23-Mar-18	29-Mar-18	259	
	G1P.30.1070	Area 1 Pavement - Submit Final Pavements Report to CDOT	0	0	00.1440	29-Mar-18	259	
	G1P.30.1080	Area 1 Pavement - CDOT Review / Acceptance	10	10	30-Mar-18	12-Apr-18	259	
	Fig. 1.01.A - E-17-AEU 170 V	MD avon Brighton Blad	416	416 185	29-Aug-17 09-Jul-18	18-Apr-19 29-Mar-19	78 92	<mark></mark>
	G1.01.10A-1000	S1.01.A - Geotech Fieldwork / Lab Analysis	185 35	35	09-Jul-18	24-Aug-18	130	
	G1.01.10A-1030	S1.01.A - Field Exploration	5	5	09-Jul-18	13-Jul-18	130	
	G1.01.10A-1030	S1.01.A - Lab Testing	20	20	16-Jul-18	10-Aug-18	130	
	G1.01.10A-1050	S1.01.A - Data Analysis	20	20	30-Jul-18	24-Aug-18	130	
	G1.01.10A-1060	S1.01.A - Prepare Geotechnical Tech Memo	5	5	06-Aug-18	10-Aug-18	130	
	G1.01.20A-1000	S1.01.A - Foundation Report	145	145	20-Aug-18	15-Mar-19	92	
	G1.01.20A-1010	S1.01.A - Prepare Preliminary Draft Foundation Report	15	15	20-Aug-18	10-Sep-18	175	75 🔲 \$1.01,A - Prepare Preliminary Draft Foundation Report
	G1.01.20A-1040	S1.01.A - QC / CJV / Inter discipline Review	5	5		17-Sep-18	175	75 II S1.01.A-QC/CJV/Interdiscipline Review
	G1.01.20A-1050	S1.01.A - Finalize Draft Foundation Report	5	5	18-Sep-18	24-Sep-18	175	75 ILS1.01.A+ Finalize: Draft Foundation Report
	G1.01.20A-1060	S1.01.A - Submit Draft Foundation Report to CJV	0	0		24-Sep-18	175	75
	G1.01.20A-1070	S1.01.A - CJV Document Processing	5	5	25-Sep-18	01-Oct-18	175	75 S1:01:A- CJV Document Processing
	G1.01.20A-1080	S1.01.A - Submit Draft Foundation Report to CDOT	0	0		30-Jan-19	92	22
	G1.01.20A-1090	S1.01.A - CDOT Review - Draft Fdn. Report	15	15	31-Jan-19	20-Feb-19	92	D; St.0t.A-CDOT Review-Draft Fdn. Report
	G1.01.20A-1100	S1.01.A - Comment Resolution Meeting (Optional)	1	1	21-Feb-19	21-Feb-19	92	—II
	G1.01.30A-1000	S1.01.A - Address CDOT Comments	5	5	22-Feb-19	28-Feb-19	92	
	G1.01.30A-1010	S1.01.A - Finalize Foundation Report	5	5	01-Mar-19	07-Mar-19	92	—
	G1.01.30A-1040	S1.01.A - QC / CJV / Interdiscipline Review	3	3	08-Mar-19	12-Mar-19	92	
	G1.01.30A-1050	S1.01.A - Submit Final Foundation Report to CJV	0	0		12-Mar-19	92	
	G1.01.30A-1060	S1.01.A - CJV Document Processing	3	3	13-Mar-19	15-Mar-19	92	—II
	G1.01.30A-1070	S1.01.A - Submit Final Foundation Report to CDOT	0	0	40.1440	15-Mar-19	92	
	G1.01.30A-1090	S1.01.A - CDOT Review / Acceptance	10	10	18-Mar-19	29-Mar-19	92	02 S1:01.A+ CDOT Review / Acceptance
	S1.02.A - E-17-AEV 170 E		199	199	09-Jul-18	18-Apr-19	25	35 S1.02.A+ Geotech Fieldwork / Lab Analysis
	G1.01.10B-1000	S1.02.A - Geotech Fieldwork / Lab Analysis	35	35	09-Jul-18	24-Aug-18	35 35	—
	G1.01.10B-1030 G1.01.10B-1040	S1.02.A - Field Exploration S1.02.A - Lab Testing	10 20	10 20	09-Jul-18 16-Jul-18	20-Jul-18 10-Aug-18	35	———————————————————————————————————————
	G1.01.10B-1040	S1.02.A - Analysis	20	20	30-Jul-18	24-Aug-18	35	
	G1.01.10B-1050	S1.02.A - Arialysis S1.02.A - Prepare Geotechnical Tech Memo	5	5	06-Aug-18	10-Aug-18	35	— ················
	G1.01.20B-1000	S1.02.A - Freque d'externition rechimento	169	169	20-Aug-18	18-Apr-19	1	1 S1.02.A - Foundation Report
	G1.01.20B-1000	S1.02.A - Prepare Preliminary Draft Foundation Report	15	15	20-Aug-10 20-Aug-18	10-Apr-13	84	
						1 200 10	<u> </u>	The second secon
	Remaining Level of Effort	Remaining Work	CEN	ITD	AL 70			Ĉ ♥ Central 70
	Actual Level of Effort	Critical Remaining Work						
		▶ Milestone		Page 16 of				Front Range
	•		TASK	filter: All	Activities			Mobility Group

	Activity Name	Orgi Dui	Rem Dur	Start	Finish	Total	
						Float	2017 2018 2019 2020 2021 2022 2023 2
■ G1.01.20B-1040	S1.02.A - QC / CJV / Interdiscipline Review	5	5	11-Sep-18	17-Sep-18	84	
G1.01.20B-1050	S1.02.A - Finalize Draft Foundation Report	5	5	18-Sep-18	24-Sep-18	84	I S1.02.A+ Finalize Draft Foundation Report
G1.01.20B-1060	S1.02.A - Submit Draft Foundation Report to CJV	0	0		24-Sep-18	84	♦ S1.02.A-Submit Draft Foundation Report to CW
G1.01.20B-1070	S1.02.A - CJV Document Processing	5	5	25-Sep-18	01-Oct-18	84	∤
G1.01.20B-1080	S1.02.A - Submit Draft Foundation Report to CDOT	0	0		30-Jan-19	1	♦ S1,02.A- Submit Draft Foundation Report to CDOT
G1.01.20B-1090	S1.02.A - CDOT Review - Draft Fdn. Report	15	15	31-Jan-19	20-Feb-19	1	D. S1.02.A - CDOT Review, - Draft Fdn. Report
G1.01.20B-1100	S1.02.A - Comment Resolution Meeting (Optional)	1	1	21-Feb-19	21-Feb-19	1	I S1.02.A - Comment Resolution Meeting (Optional)
G1.01.30B-1000	S1.02.A - Address CDOT Comments	5	5	22-Feb-19	28-Feb-19	1	S1.02.A- Address CDOT Comments
		5	5			1	
G1.01.30B-1010	S1.02.A - Finalize Foundation Report			01-Mar-19	07-Mar-19	1	S1.02.A-Finalize Foundation Report
G1.01.30B-1040	S1.02.A - QC / CJV / Inter discipline Review	10	10	08-Mar-19	21-Mar-19	1	□ S1.02.A - QC / CJV / Interdisciptine Review
G1.01.30B-1050	S1.02.A - Submit Final Foundation Report to CJV	0	0		21-Mar-19	1	♦ S1.02.A - Submit Final Foundation Report to CJV
G1.01.30B-1060	S1.02.A - CJV Document Processing	10	10	22-Mar-19	04-Apr-19	1	□ S1:02.A- CJV Document Processing:
G1.01.30B-1070	S1.02.A - Submit Final Foundation Report to CDOT	0	0		04-Apr-19	1	♦ S1:02.A- Submiti Final Foundation Report to CDOT
G1.01.30B-1080	S1.02.A - CDOT Review / Acceptance	10	10	05-Apr-19	18-Apr-19	1	II \$1.02.A - GDOT Réview/ Acceptance
S1.05.A - E-17-AEW UPRI	R over I70	222	222	06-Sep-17	20-Jul-18	155	
G1.02.10A-1000	S1.05.A - Geotech Fieldwork / Lab Analysis	35	35	06-Sep-17	24-Oct-17	15	S1.05.A÷ Gedtech Fieldwork / Lab Analysis
G1.02.10A-1030	S1.05.A - Field Exploration	5	5	06-Sep-17	12-Sep-17	15	II \$1.05.A : Field Exploration
G1.02.10A-1040	S1.05.A - Lab Testing	20	20	13-Sep-17	10-Oct-17	15	□ \$1:.05;A-:Lab Testing
■ G1.02.10A-1050	S1.05.A - Data Analysis	20	20	27-Sep-17	24-Oct-17	15	
G1.02.10A-1060	S1.05.A - Prepare G eotechnical Tech Memo	5	5	04-Oct-17	10-Oct-17	15	
G1.02.20A-1000	S1.05.A - Foundation Report	108	108	19-Feb-18	20-Jul-18	155	#1 : : : : : : : : : : : : : : : : : : :
	·			19-Feb-18			
G1.02.20A-1010	S1.05.A - Prepare Preliminary Draft Foundation Report	15	15		09-Mar-18	187	4
G1.02.20A-1040	S1.05.A - QC / CJV / Interdiscipline Review	5	5	12-Mar-18	16-Mar-18	187	∦ () () () () () () () () () (
G1.02.20A-1050	S1.05.A - Finalize Draft Foundation Report	5	5	19-Mar-18	23-Mar-18	187	# : - : - : - : - : - : - : - : - : - :
G1.02.20A-1060	S1.05.A - Submit Draft Foundation Report to CJV	0	0		23-Mar-18	187	
G1.02.20A-1070	S1.05.A - CJV Document Processing	5	5	26-Mar-18	30-Mar-18	187	I S1.05.A+ CJV Document Processing
G1.02.20A-1080	S1.05.A - Submit Draft Foundation Report to CDOT	0	0		15-May-18	155	S1.05.A - Submit Draft Foundation Report to CDOT
G1.02.20A-1090	S1.05.A - CDOT Review - Draft Fdn. Report	15	15	16-May-18	06-Jun-18	155	☐ S1.05.A- CDOT:Review - Draft Fdrl. Report
G1.02.30A-1000	S1.05.A - Comment Resolution Meeting (Optional)	1	1	07-Jun-18	07-Jun-18	155) \$1:05:A- Comment Resolution Meeting (Optional)
G1.02.30A-1010	S1.05.A - Address CDOT Comments	5	5	08-Jun-18	14-Jun-18	155	I S1.05,A - Address CDOT Comments
G1.02.30A-1020	S1.05.A - Finalize Foundation Report	5	5	15-Jun-18	21-Jun-18	155	Ⅱ
G1.02.30A-1050	S1.05.A - QC / CJV / Interdiscipline Review	5	5	22-Jun-18	28-Jun-18	155	
G1.02.30A-1060	S1.05.A - Submit Final Foundation Report to CJV	0	0	22 0dil 10	28-Jun-18	155	
	·	5		00 lun 10			.
G1.02.30A-1070	S1.05.A - CJV Document Processing		5	29-Jun-18	06-Jul-18	155	■
G1.02.30A-1080	S1.05.A - Submit Final Foundation Report to CDOT	0	0		06-Jul-18	155	
G1.02.30A-1090	S1.05.A - CDOT Review / Acceptance	10	10	09-Jul-18	20-Jul-18	155	
S1.06.A - E-17-AEX 170 UI		214	214	07-May-18	11-Mar-19	29	<mark>-</mark>
G1.02.10B-1000	S1.06.A - Geotech Fieldwork / Lab Analysis	35	35	07-May-18	25-Jun-18	86	∦
■ G1.02.10B-1030	S1.06.A - Field Exploration	10	10	07-May-18	18-May-18	86	ID S1.06.A - Field Exploration
G1.02.10B-1040	S1.06.A - Lab Testing	20	20	14-May-18	11-Jun-18	86	□ \$1.06;A -Lab Testing
G1.02.10B-1050	S1.06.A - Analysis	20	20	29-May-18	25-Jun-18	86	□ S1.06.A - Analysis
■ G1.02.10B-1060	S1.06.A - Prepare Geotechnical Tech Memo	5	5	05-Jun-18	11-Jun-18	86	1 St.06.A - Prépare G eotechnical Tech Memo
■ G1.02.20B-1000	S1.06.A - Foundation Report	184	184	19-Jun-18	11-Mar-19	29	
G1.02.20B-1010	S1.06.A - Prepare Preliminary Draft Foundation Report	15	15	19-Jun-18	10-Jul-18	137	∮ ()
G1.02.20B-1040	S1.06.A - QC / CJV / Interdiscipline Review	5	5	11-Jul-18	17-Jul-18	137	
	·	- J	-	18-Jul-18		137	!
G1.02.20B-1050	S1.06.A - Finalize Draft Foundation Report	5	5	10-Jul-10	24-Jul-18		
G1.02.20B-1060	S1.06.A - Submit Draft Foundation Report to CJV	0	0	05 1140	24-Jul-18	137	♥ * * * * * * * * * * * * * * * * * * *
G1.02.20B-1070	S1.06.A - CJV Document Processing	5	5	25-Jul-18	31-Jul-18	137	∦ !!!!!!!!!!!!!!!!!!!!!!!!!!!!!!!!!
G1.02.20B-1080	S1.06.A - Submit Draft Foundation Report to CDOT	0	0		04-Jan-19	29	4
G1.02.20B-1090	S1.06.A - CDOT Review - Draft Fdn. Report	15	15	07-Jan-19	25-Jan-19	29	国: S1.06.A;CDのTReview;Draft Fdn; Report
■ G1.02.20B-1100	S1.06.A - Comment Resolution Meeting (Optional)	1	1	28-Jan-19	28-Jan-19	29	I. S1:06.A - Comment Resolution Meeting (Optional).
G1.02.30B-1000	S1.06.A - Address CDOT Comments	5	5	29-Jan-19	04-Feb-19	29	I S1:06:A- Address CDOT Comments
G1.02.30B-1010	S1.06.A - Finalize Foundation Report	5	5	05-Feb-19	11-Feb-19	29	1 S1.06.A - Finalize Foundation Report
■ G1.02.30B-1040	S1.06.A - QC / CJV / Interdisapline Review	5	5	12-Feb-19	18-Feb-19	29	II S1.06.A → QC / CJV / Interdiscipline Review
G1.02.30B-1050	S1.06.A - Submit Final Foundation Report to CJV	0	0		18-Feb-19	29	4
G1.02.30B-1060	S1.06.A - CJV Document Processing	5	5	19-Feb-19	25-Feb-19	29	Ⅱ : : : : : : : : : : : : : : : : : : :
		0	-	10 1 60-19			
G1.02.30B-1070	S1.06.A - Submit Final Foundation Report to CDOT	-	0	06 5-5-40	25-Feb-19	29	4 1 1 1 1 1 1 1 1 1 1
G1.02.30B-1080	S1.06.A - CDOT Review / Acceptance	10	10	26-Feb-19	11-Mar-19	29	<mark>- </mark>
S1.08.A - E-17-AEY York S		158	158	07-May-18	19-Dec-18	85	▋;;;;;;;;;;;;;;;;,;;;;;;;;;;;;;;;;;;;;
G1.03.10-1000	S1.08.A - Geotech Fieldwork / Lab Analysis	35	35	07-May-18	25-Jun-18	105	
■ G1.03.10-1030	S1.08.A - Field Exploration	10	10	07-May-18	18-May-18	105	ID S1.08.A - Field Exploration

♦ Milestone

Page 17 of 399 TASK filter: All Activities





	Activity Name	Orgi Dur	Rem Dur	Start	Finish	Total	
						Float	017 2018 2019 2020 2021 2022 2023 JJ 5 J J J J J J
G1.03.10-1040	S1.08.A - Lab Testing	20	20	14-May-18	11-Jun-18	105	49 9 1 1 1 1 1 1 1 1
G1.03.10-1050	S1.08.A - Analysis	20	20	29-May-18	25-Jun-18	105	☐: S1.08.A - Arialysis
G1.03.10-1060	S1.08.A - Prepare Geotechnical Tech Memo	5	5	05-Jun-18	11-Jun-18	105	1 S1.08.A - Prépare G éofechnical Téch Memb
G1.03.20-1000	S1.08.A - Foundation Report	128	128	19-Jun-18	19-Dec-18	85	S1.08.A - Foundation Report
G1.03.20-1010	S1.08.A - Prepare Preliminary Draft Foundation Report	15	15	19-Jun-18	10-Jul-18	137	☐ S1:08:APrepare Preliminary Draft Foundation Report
G1.03.20-1040	S1.08.A - QC / CJV / Interdiscipline Review	5	5	11-Jul-18	17-Jul-18	137	II S1.08.A - QC / CJV / Interdisciptine Review
	·						
G1.03.20-1050	S1.08.A - Finalize Draft Foundation Report	5	5	18-Jul-18	24-Jul-18	137	I S1.08.A - Finalize Dráft Foundation Report
G1.03.20-1060	S1.08.A - Submit Draft Foundation Report to CJV	0	0		24-Jul-18	137	♦ S1.08.A - Şubmit Dráft Foundation Report to C.W
G1.03.20-1070	S1.08.A - CJV Document Processing	5	5	25-Jul-18	31-Jul-18	137	I S1.08.A- CÿV Þócument Processing
G1.03.20-1080	S1.08.A - Submit Draft Foundation Report to CDOT	0	0		12-Oct-18	85	♦ \$1:08;A - Submit Draft Foundation Report to ODOT.
G1.03.20-1090	S1.08.A - CDOT Review - Draft Fdn. Report	15	15	15-Oct-18	02-Nov-18	85	☐ S1:08:A- CDOT Review - Draft Fdn. Report
G1.03.20-1100	S1.08.A - Comment Resolution Meeting (Optional)	1	1	05-Nov-18	05-Nov-18	85	1 S1:08:A:- Comment Resolution Meeting (Optional)
G1.03.30-1000	S1.08.A - Address CDOT Comments	5	5	06-Nov-18	12-Nov-18	85	1 S1.08.A - Address CDOT Comments
G1.03.30-1010	S1.08.A - Finalize Foundation Report	5	5	13-Nov-18	19-Nov-18	85	II: S1.08.A - Finalize Foundation Report
G1.03.30-1040	S1.08.A - QC / CJV / Interdiscipline Review	5	5	20-Nov-18	28-Nov-18	85	I S1.08.A-QC/CJV /Interdisapline Review
	·			20-1100-10			
G1.03.30-1050	S1.08.A - Submit Final Foundation Report to CJV	0	0		28-Nov-18	85	♦ S1.08.A; Submit Final Foundation Report to CJV
■ G1.03.30-1060	S1.08.A - CJV Document Processing	5	5	29-Nov-18	05-Dec-18	85	I S1:08.A:- CUV Document Processing
G1.03.30-1070	S1.08.A - Submit Final Foundation Report to CDOT	0	0		05-Dec-18	85	♦ S1:08:A:- Submit: Final: Foundation: Report: to CDO:T
G1.03.30-1080	S1.08.A - CDOT Review / Acceptance	10	10	06-Dec-18	19-Dec-18	85	II S1.08.A - CDOT Réview/ Acceptance
S1.10.A - E-17-AEZ Jose	ephine Street over I70	186	186	07-May-18	30-Jan-19	57	
G1.04.10-1000	S1.10.A - Geotech Fieldwork / Lab Analysis	35	35	07-May-18	25-Jun-18	96	S1.10.A. Gegtech Fieldwork / Lab Analysis
G1.04.10-1030	S1.10.A - Field Exploration	10	10	07-May-18	18-May-18	96	IB S1.10.A - Field Exploration
G1.04.10-1040	S1.10.A - Lab Testing	20	20	14-May-18	11-Jun-18	96	□ S1.10\A-\Lab Testing
G1.04.10-1050	S1.10.A - Analysis	20	20	29-May-18	25-Jun-18	96	□ S1.10.A - Analysis
G1.04.10-1060	S1.10.A - Prepare Geotechnical Tech Memo	5	5	05-Jun-18	11-Jun-18	96	II \$1.10,A - Prepare Geotechnical Tech Memo
G1.04.20-1000	S1.10.A - Foundation Report	156	156	19-Jun-18	30-Jan-19	57	S1:10:A- Foundation Report
G1.04.20-1010	S1.10.A - Prepare Preliminary Draft Foundation Report	15	15	19-Jun-18	10-Jul-18	137	□ S1:10:A:- Prepare:Preliminary Draft:Foundation Report
G1.04.20-1040	S1.10.A - QC / CJV / Interdiscipline Review	5	5	11-Jul-18	17-Jul-18	137	II S1.10.A - QC / CJV / Interdisabline Review
G1.04.20-1050	S1.10.A - Finalize Draft Foundation Report	5	5	18-Jul-18	24-Jul-18	137	I S1.10.A - Finalize Draft Foundation Report
G1.04.20-1060	S1.10.A - Submit Draft Foundation Report to CJV	0	0		24-Jul-18	137	♦ S1.10.A - Submit Draft Foundation Report to CW
G1.04.20-1070	S1.10.A - CJV Document Processing	5	5	25-Jul-18	31-Jul-18	137	S1:10.A+ CJV Document Processing;
		-	0	25-001-10		57	
G1.04.20-1080	S1.10.A - Submit Draft Foundation Report to CDOT	0			21-Nov-18		S1.10.A- Submit Draft Foundation Report to CDOT
G1.04.20-1090	S1.10.A - CDOT Review - Draft Fdn. Report	15	15	26-Nov-18	14-Dec-18	57	□ \$1.10.A - CDOT Review - Draft Fdn. Report
G1.04.20-1100	S1.10.A - Comment Resolution Meeting (Optional)	1	1	17-Dec-18	17-Dec-18	57	I Ş1.10.A - Ço'mme'nt Rejsplution Meeting (Optional)
G1.04.20-1110	S1.10.A - Address CDOT Comments	5	5	18-Dec-18	24-Dec-18	57	II S1.10.A⊹ Address CDOT Comments
G1.04.30-1000	S1.10.A - Finalize Foundation Report	5	5	26-Dec-18	02-Jan-19	57	I S1:10:A:- Finalize Foundation Report
G1.04.30-1030	S1.10.A - QC / CJV / Interdiscipline Review	5	5	03-Jan-19	09-Jan-19	57	I \$1:.10:A - QC / CJV / Interdiscipline Review
■ G1.04.30-1040	S1.10.A - Submit Final Foundation Report to CJV	0	0		09-Jan-19	57	♦ St. 10.A - Submit Final Foundation Report to CJV
G1.04.30-1050	S1.10.A - CJV Document Processing	5	5	10-Jan-19	16-Jan-19	57	II S1.10.A - CJV Document Processing
G1.04.30-1060	S1.10.A - Submit Final Foundation Report to CDOT	0	0	10 0411 13	16-Jan-19	57	◆ S1.10.A - Submit Final Foundation Report to CDOT
	'			47 1- 40		0.	
G1.04.30-1070	S1.10.A - CDOT Review / Acceptance	10	10	17-Jan-19	30-Jan-19	57	□ S1:10:A- CDOTReview / Acceptance:
S1.12.A - E-17-AEN Fillr		165	165	25-Sep-17	17-May-18	234	
G1.06.10-1000	S1.12.A - Geotech Fieldwork / Lab Analysis	35	35	25-Sep-17	10-Nov-17	248	S1:12;A-;Geotech Fieldwork:/:Lab Analysis
G1.06.10-1030	S1.12.A - Field Exploration	10	10	25-Sep-17	06-Oct-17	248	🗓 S1,12,A-Field Exploration
G1.06.10-1040	S1.12.A - Lab Testing	20	20	02-Oct-17	27-Oct-17	248	□ S1,12.A- Lab Testing
G1.06.10-1050	S1.12.A - Analysis	20	20	16-Oct-17	10-Nov-17	248	□ S1.12;A - Analysis;
G1.06.10-1060	S1.12.A - Prepare Geotechnical Tech Memo	5	5	23-Oct-17	27-Oct-17	248	I S1.12.A - Prepare Geatechnical Tech Memo
G1.06.20-1000	S1.12.A - Foundation Report	135	135	06-Nov-17	17-May-18	234	S1.12.A - Foundation Report
	·				-		
G1.06.20-1010	S1.12.A - Prepare Preliminary Draft Foundation Report	15	15	06-Nov-17	28-Nov-17	293	□ S1.12.A- Prepare Preliminary Draft Foundation Report
G1.06.20-1040	S1.12.A - QC / CJV / Interdiscipline Review	5	5	29-Nov-17	05-Dec-17	293	II S1:12:A-QC /CJV / Interdisciptine Review
G1.06.20-1050	S1.12.A - Finalize Draft Foundation Report	5	5	06-Dec-17	12-Dec-17	293	II \$1.12.A - Finalize Draft Foundation Report:
G1.06.20-1060	S1.12.A - Submit Draft Foundation Report to CJV	0	0		12-Dec-17	293	♦ \$1.12.A - Submit Draft:Foundation Report to CJV
G1.06.20-1070	S1.12.A - CJV Document Processing	5	5	13-Dec-17	19-Dec-17	293	II S1.12.A - CJV Document Processing
G1.06.20-1080	S1.12.A - Submit Draft Foundation Report to CDOT	0	0		14-Mar-18	234	♦ \$1.12.A - Submit Draft Foundation Report to CDOT
G1.06.20-1090	S1.12.A - CDOT Review - Draft Fdn. Report	15	15	15-Mar-18	04-Apr-18	234	S1:12:A- CDOT Review - Draft Fdn. Report
	·	1 1	1		<u>.</u>		I S1:12:A- Comment Resolution Meeting (Optional):
G1.06.20-1100	S1.12.A - Comment Resolution Meeting (Optional)			05-Apr-18	05-Apr-18	234	
G1.06.30-1000	S1.12.A - Address CDOT Comments	5	5	06-Apr-18	12-Apr-18	234	1 \$1.12;A-:Address;CDOT;Comments
G1.06.30-1010	S1.12.A - Finalize Foundation Report	5	5	13-Apr-18	19-Apr-18	234	II S1.12.A - Finalize Foundation Report
G1.06.30-1040	S1.12.A - QC / CJV / Interdiscipline Review	5	5	20-Apr-18	26-Apr-18	234	II St.:12.A-QC/CJV /Interdisapline:Review
G1.06.30-1050	S1.12.A - Submit Final Foundation Report to CJV	0	0		26-Apr-18	234	. ♦ St.;t2.A- Submit;Final Foundation Report;to C.W
G1.06.30-1060	S1.12.A - CJV Document Processing	5	5	27-Apr-18	03-May-18	234	I S1:12:A: CJV Document Processing
			-				· · · · · · · · · · · · · · · · · · ·

◆ Milestone

Page 18 of 399 TASK filter: All Activities





					Float 20	017 2018 2019 2020 	2021		22 . 	2023	+
1.12.A - Submit Final Foundation Report to CDOT	0	0	03-	-May-18	234	S1;12:A- Submit; Final Foundation Report to CDO:	11144711	11411714	<u> </u>	111199111	++0
1.12.A - CDOT Review / Acceptance	10	10 04	4-May-18 17-	'-May-18	234	☐ S1.12.A - CDOT Review:/ Acceptance					
et over I70	160			S-Apr-18	257						
1.13.A - Geotech Fieldwork / Lab Analysis	45	45 29	9-Aug-17 31-	-Oct-17	257	S1:13.A- Geotech Fieldwork / Lab Analysis					
1.14.A - Encroachment Permit	10	10 29	9-Aug-17 12-	-Sep-17	257	D \$1.14.A - Encroachment Permit					
1.14.A - Utility Clearance	10	10 29	9-Aug-17 12-	-Sep-17	257	:: D: \$1.14.A -: Utility Clearance : : : : : : : : : : : : : : : : : : :					
1.13.A - Field Exploration	10	10 13	3-Sep-17 26-	-Sep-17	257	S1.13.A + Field Exploration					
1.13.A - Lab Testing	20	20 20	0-Sep-17 17-	'-Oct-17	257	S1.13.A - Lab Testing					11
1.13.A - Analysis	20	20 04	4-Oct-17 31	-Oct-17	257	☐ S1.13.A- Analysis					
1.13.A - Prepare Geotechnical Tech Memo	5	5 11	1-Oct-17 17-	'-Oct-17	257	II \$1.13.A - Prepare Geotechnical Tech Memo					
1.13.A - Foundation Report	120	120 25	5-Oct-17 16	6-Apr-18	257	\$1.13.A - Foundation Report					11
1.13.A - Prepare Preliminary Draft Foundation Report	15	15 25	5-Oct-17 14-	-Nov-17	301	\$1.13.A-: Prepare: Preliminary Draft: Foundation Report:					
1.13.A - QC / CJV / Interdiscipline Review	5	5 15	5-Nov-17 21-	-Nov-17	301	II St. 13.A - QC / CJV / Interdiscipline Review					
1.13.A - Finalize Draft Foundation Report	5	5 22	2-Nov-17 30-	-Nov-17	301	S1:13.A-Finalize Draft Foundation Report					
1.13.A - Submit Draft Foundation Report to CJV	0	0	30-	-Nov-17	301	♦ S1:13.A- Submit Draft Foundation Report to CJV		1-1-2-1-2-1			11
1.13.A - CJV Document Processing	5	5 01	1-Dec-17 07-	'-Dec-17	301	I S1:13:A-CJV Document Pracessing					
1.13.A - Submit Draft Foundation Report to CDOT	0	0	09-	-Feb-18	257	S1.13.A - Submit Draft Foundation Report to CDOT					11
1.13.A - CDOT Review - Draft Fdn. Report	15	15 12	2-Feb-18 02-	!-Mar-18	257	S1:13.A- CDOT Review - Draft Fdn. Report					
i1.13.A - Comment Resolution Meeting (Optional)	1	1 05		-Mar-18	257	I S1:13.A- Comment Resolution Meeting (Optional)					
i1.13.A - Address CDOT Comments	5			-Mar-18	257	I \$1,13,A-Address,CDOT,Comments					11
1.13.A - Finalize Foundation Report	5			-Mar-18	257	I S1.13.A - Finalize Foundation Report					
i1.13.A - QC / CJV / Interdiscipline Review	5	5 20	0-Mar-18 26-	i-Mar-18	257	I: S1.13.A+QC/CJV/Interdiscipline:Review:					
1.13.A - Submit Final Foundation Report to CJV	0	0		-Mar-18	257	◆ S1.13.A+ Submit Final Foundation Report to CJV					
i1.13.A - CJV Document Processing	5	5 27	7-Mar-18 02-	2-Apr-18	257	S1.13.A - CJV Document Processing					-
i1.13.A - Submit Final Foundation Report to CDOT	0	0		2-Apr-18	257	♦ S1.13.A- Submit Final Foundation Report to CDOT	+			+	11
11.13.A - CDOT Review / Acceptance	10			6-Apr-18	257	S1.13.A - CDOT Review / Acceptance					
over I70				6-Apr-18	257						Н
i1.14.A - Geotech Fieldwork / Lab Analysis			-	-Oct-17	257	S1.14.A- Geotech Fieldwork / Lab Analysis					
1.14.A - Encroachment Permit	10			!-Sep-17	257	S1.14.A - Encroachment Permit					11
1.14.A - Utility Clearance	10		-	-Sep-17	257	□ \$1.14.A - Utility Clearance	+		++++	+	11
1.14.A - Field Exploration			-	-Sep-17	257	D S1.14.A - Field Exploration					Ш
i1.14.A - Lab Testing				'-Oct-17	257	☐ S1.14.A - Lab Testing					
i1.14.A - Analysis			· ·	-Oct-17	257	S1:14.A- Analysis					
1.1.4.A - Prepare Geotechnical Tech Memo	5			7-Oct-17	257	I S1.14.A - Prépare Geotechnical Tech Memo					11
1.1.4.A - Foundation Report	120			6-Apr-18	257	\$1.14.A - Foundation Report					11
1.14.A - Prepare Preliminary Draft Foundation Report				-Nov-17	301	S1.14.A - Prepare Preliminary Draft Foundation Report					
1.1.4.A - QC / CJV / Interdiscipline Review	5			-Nov-17	301	II: S1.14.A - QC / CJV. / Interdiscipline Review					
1.14.A - Finalize Draft Foundation Report	5			-Nov-17	301	S1:14.A- Finalize Draft Foundation Report					
1.1.4.A - Submit Draft Foundation Report to CJV	0	0		-Nov-17	301	◆ S1.14.A- Submit Draft Foundation Report to CJV					11
i1.14.A - CJV Document Processing	5			'-Dec-17	301	S1.14;A-CJV Document Processing			++++		11
1.1.4.A - Submit Draft Foundation Report to CDOT	0	0		-Feb-18	257	S1.14.A - Submit Draft Foundation Report to CDOT					
1.14.A - CDOT Review - Draft Fdn. Report	15			-Mar-18	257	S1:14.A- CDO.T.Review + Draft Fdn. Report					
1.14.A - Comment Resolution Meeting (Optional)	1			-Mar-18	257	1 S1:14.A - Comment Resolution Meeting (Optional)					П
1.1.14.A - Address CDOT Comments	5			-Mar-18	257	I \$1.14.A - Address CDOT Comments					
1.14.A - Finalize Foundation Report	5			-Mar-18	257	I \$1.14.A - Finalize Foundation Report					1-1-
1.1.4.A - QC / CJV / Interdiscipline Review	5			-Mar-18	257	I S1.14.A + QC / CJV / Interdiscipline Review					11
11.14.A - Submit Final Foundation Report to CJV	0	0		-Mar-18	257	◆ S1.14.A + Submit :Final :Foundation Report to CJV:					
1.1.4.A - CJV Document Processing	5			2-Apr-18	257	S1.14.A- CJV Document Processing					
1.1.4.A - Submit Final Foundation Report to CDOT	0	0		2-Apr-18	257	◆ S1.14.A- Submit Final Foundation Report to CDOT			111111		11
1.1.4.A - CDOT Review / Acceptance	10			6-Apr-18	257	☐ \$1.14.A - CDOT Review / Acceptance	++++++++	 - - - - - - - - - - - - - - - - - - -	++++ -		
et Lead over I70				Feb-18	301						
11.15.A - Geotech Fieldwork / Lab Analysis				-Oct-17	166	S1:15.A;- Geotech Fieldwork / Lab Analysis					
11.15.A - Encroachment Permit	10				166	S1.15.A - Geolean Fieldwork / Lau Analysis					11
				!-Sep-17							
11.15.A - Utility Clearance	10			!-Sep-17	166	S1.15.A - Utilitý Clearance		4-4-4-4-4-4-4			4-4-
11.15.A - Field Exploration	5		-	-Sep-17	166	I S1.15.A - Field Exploration					
11.15.A - Lab Testing				7-Oct-17	166	St.15.A - Lab Testing					
11.15.A - Data Analysis				-Oct-17	166	□ S1:15.A- Data Analysis					11
11.15.A - Prepare Geotechnical Tech Memo	5			7-Oct-17	171	S1.15.A - Prépare G éotechnical Tech Memo					H
i1.15.A - Foundation Report				-Feb-18	301	\$1.15.A - Foundation Report	. - - - - - - - - -		4444 .		4-4-
1.15.A - Prepare Preliminary Draft Foundation Report						; ; ; □; \$1.15.A-; Prepare; Preliminary; Draft; Foundation Report; ; ; ; ; ;					
1.15.A - QC / CJV / Interdiscipline Review	5	5 15	5-Nov-17 21-	-Nov-17	166	;;;;u; S1.15.A;QC;CUV;/;Interpliscip/line;Review;;;;;;;;;;;;;;;;;;;;;;;;;;;;;;;;;;;					
											_
•	•	sapline Review 5	scipline Review 5 5 1		scipline Review 5 5 15-Nov-17 21-Nov-17	scipline Review 5 5 15-Nov-17 21-Nov-17 166	rry Draft Foundation Report 15 15 25-Oct-17 14-Nov-17 166 S1.15.A - Prepare Preliminary Draft Foundation Report scipline Review 5 5 15-Nov-17 21-Nov-17 166 S1.15.A - QC / CJV / Interdiscipline Review	rry Draft Foundation Report 15 15 25-Oct-17 14-Nov-17 166 □ \$1.15.A - Prepare Preliminary Draft Foundation Report scipline Review 5 5 15-Nov-17 21-Nov-17 166 □ □ \$1.15.A - QC / CJV / Interdisaptine Review □ 5 5 15-Nov-17 21-Nov-17 166 □ □ \$1.15.A - QC / CJV / Interdisaptine Review □ □ □ □ □ □ □ □ □ □ □ □ □ □ □ □ □ □ □	rry Draft Foundation Report 15 15 25-Oct-17 14-Nov-17 166 □ \$1.15.A - Prepare Preliminary Draft Foundation Report scipline Review 5 5 15-Nov-17 21-Nov-17 166 □ \$1.15.A - QC / CJV / Interdisaptine Review	rry Draft Foundation Report 15 15 25-Oct-17 14-Nov-17 166 □ \$1.15.A - Prepare Preliminary Draft Foundation Report scipline Review 5 5 15-Nov-17 21-Nov-17 166 □ \$1.15.A - QC / CJV / Interdiscipline Review	rry Draft Foundation Report 15 15 25-Oct-17 14-Nov-17 166 □ \$1.15.A → Prepare Preliminary Draft; Foundation Report scipline Review 5 5 15-Nov-17 21-Nov-17 166 □ \$1.15.A → QC / C.JV / Interplisophine Review

◆ Milestone

Page 19 of 399 TASK filter: All Activities





					Float	2017 2018 2019 2020 2021 2022 2023
■ G1.09.20-1050	S1.15.A - Finalize Draft Foundation Report	5 5	22-Nov-17	' 30-Nov-17	166	S1:15.A+ Finalize Draft Foundation Report
G1.09.20-1060	S1.15.A - Submit Draft Foundation Report to CJV	0 0		30-Nov-17	166	♦ S1:15.A- Submitt Draft Foundation Report to CJV
G1.09.20-1070	S1.15.A - CJV Document Processing	5 5	01-Dec-17	07-Dec-17	166	II S1.15,A-CUV Document Processing
G1.09.20-1080	S1.15.A - Submit Draft Foundation Report to CDOT	0 0		07-Dec-17	166	◆ S1.15:A-Submit Draff Foundation Report to CDOT
G1.09.20-1090	S1.15.A - CDOT Review - Draft Fdn. Report	15 15	5 08-Dec-17		301	☐ S1:15.A- CDOT Review - Draft Fdn; Report
G1.09.20-1100	S1.15.A - Comment Resolution Meeting (Optional)	1 1	02-Jan-18		301	S1:15.A-Comment Resolution Meeting (Optional);
G1.09.30-1000	S1.15.A - Address CDOT Comments	5 5			301	1 S1.15.A-Address CDOT. Comments
G1.09.30-1010	S1.15.A - Finalize Foundation Report				301	I S1.15.A - Finalize Foundation Report
G1.09.30-1040	S1.15.A - QC / CJV / Interdiscipline Review	5 5			301	II S1.15.A+QC / CJV /Interdiscipline Review
G1.09.30-1050	S1.15.A - Submit Final Foundation Report to CJV	0 0		23-Jan-18	301	♦ S1.15.A÷Şubmit Final Foundation Report to CJV
G1.09.30-1060	S1.15.A - CJV Document Processing	5 5	24-Jan-18		301	■ S1:15.A- CJV Dacument Processing:
G1.09.30-1070	S1.15.A - Submit Final Foundation Report to CDOT	0 0		30-Jan-18	301	◆ S1:15.A:- Submitt:Final; Foundation Report: to CDOT
G1.09.30-1080	S1.15.A - CDOT Review / Acceptance	10 10	31-Jan-18	13-Feb-18	301	□ S1.15.A - CDO T Review / Acceptance
51.16.A - E-17-AFC Monroe	Street over I70	175 17	5 29-Aug-17	07-May-18	41	
G1.10.10-1000	S1.16.A - Geotech Fieldwork / Lab Analysis	45 45	5 29-Aug-17	31-Oct-17	30	S1,16.A- Geotech Fieldwork / Lab Analysis
G1.10.10-1010	S1.16.A - Encroachment Permit	10 10			30	□ S1.16.A - Encrpachment Permit
G1.10.10-1020	S1.16.A - Utility Clearance	10 10			30	□ \$1.16.A - Utility Clearance
		10 10			30	II S1.16.A+ Field Exploration
G1.10.10-1030	S1.16.A - Field Exploration					
G1.10.10-1040	S1.16.A - Lab Testing	20 20			30	□ S1.16.A - Lab Testing
G1.10.10-1050	S1.16.A - Analysis	20 20			30	☐ S1;16.A- Analysis
G1.10.10-1060	S1.16.A - Prepare Geotechnical Tech Memo	5 5	11-Oct-17	17-Oct-17	30	II S1.16.A-Prepare Geotephnical Tech Memo:
G1.10.20-1000	S1.16.A - Foundation Report	135 13	5 25-Oct-17	07-May-18	41	S1:16:A:- Foundation Report:
G1.10.20-1010	S1.16.A - Prepare Preliminary Draft Foundation Report	15 15	5 25-Oct-17	14-Nov-17	100	□ S1.16.A - Prépare Préliminary Draft Foundation Report
G1.10.20-1040	S1.16.A - QC / CJV / Interdisapline Review	5 5	15-Nov-17	21-Nov-17	100	S1.16.A-QC / CJV / Interdisoptine Review
G1.10.20-1050	S1.16.A - Finalize Draft Foundation Report	5 5			100	S1.16.A - Finalize Draft Foundation Report
G1.10.20-1060	S1.16.A - Submit Draft Foundation Report to CJV	0 0		30-Nov-17	100	◆ S1:16.A - Submit Draft Foundation Report to CJV
	·					N : : : : : : : : : : : : : : : : : : :
G1.10.20-1070	S1.16.A - CJV Document Processing	5 5			100	I S1.16.A-CJV Document Processing
G1.10.20-1080	S1.16.A - Submit Draft Foundation Report to CDOT	0 0		02-Mar-18	41	♦ S1.16.A- Submit Draft Foundation Report to CDOT
G1.10.20-1090	S1.16.A - CDOT Review - Draft Fdn. Report	15 15	5 05-Mar-18	23-Mar-18	41	□ S1.16.A-CDOT Réview-Draft Fdh.Report
G1.10.20-1100	S1.16.A - Comment Resolution Meeting (Optional)	1 1	26-Mar-18	26-Mar-18	41	II S1-16.A-Çonnment Resolution Meeting (Optional)
G1.10.30-1000	S1.16.A - Address CDOT Comments	5 5	27-Mar-18	02-Apr-18	41	II S1:16.A. Address CDOT Comments
G1.10.30-1010	S1.16.A - Finalize Foundation Report	5 5	03-Apr-18	09-Apr-18	41	I S1.16:A-Finalize Foundation Report
G1.10.30-1040	S1.16.A - QC / CJV / Interdiscipline Review	5 5		· ·	41	II S1.16.A - QC / CJV / Interdiscipline Review
	S1.16.A - Submit Final Foundation Report to CJV		14 141 14		41	4 d d d d d d d d d d d d d d d d d d d
G1.10.30-1050	·			16-Apr-18		♦ \$1.16.A - Submit Final Foundation Report to CJV
G1.10.30-1060	S1.16.A - CJV Document Processing	5 5	- I -	· ·	41	II S1.16.A - CJV Document Processing
■ G1.10.30-1070	S1.16.A - Submit Final Foundation Report to CDOT	0 0		23-Apr-18	41	S1.16.A Submit Final Foundation Report to CDOT
G1.10.30-1080	S1.16.A - CDOT Review / Acceptance	10 10) 24-Apr-18	07-May-18	41	🗓 S1:16:A- CDOT Review / Acceptance
S1.17.A - E-17-AFD Colorad	lo Blvd over I70	198 19	8 19-Feb-18	28-Nov-18	100	
G1.11.10-1000	S1.17.A - Geotech Fieldwork / Lab Analysis	35 35	5 19-Feb-18	06-Apr-18	140	S1:17.A- Geotech Fieldwork / Lab Analysis
G1.11.10-1030	S1.17.A - Field Exploration	10 10	19-Feb-18	02-Mar-18	140	0 S1;17:A- Field Exploration
G1.11.10-1040	S1.17.A - Lab Testing	20 20			140	□ S1.17.A- Lab Testing
G1.11.10-1050	S1.17.A - Analysis	20 20			140	□ S1.1.7.'A\- 'Anallysis
	,				140	
G1.11.10-1060	S1.17.A - Prepare Geotechnical Tech Memo				-	S1.17.A - Prepare Géotéchnical Tech! Memo!
■ G1.11.20-1000	S1.17.A - Foundation Report	168 16			100	Sil.:17.A-Foundation Report
G1.11.20-1010	S1.17.A - Prepare Preliminary Draft Foundation Report	15 15	5 02-Apr-18	20-Apr-18	192	□ S1.17.A - Prepare Preliminary/Draft Foundation Report
G1.11.20-1040	S1.17.A - QC / CJV / Interdiscipline Review	5 5	23-Apr-18	27-Apr-18	192	ILS1:17.A-; QC / CJV / Interdiscipline Review
■ G1.11.20-1050	S1.17.A - Finalize Draft Foundation Report	5 5	30-Apr-18	04-May-18	192	I :S1:17:A Finalize Draft Foundation Report:
G1.11.20-1060	S1.17.A - Submit Draft Foundation Report to CJV	0 0		04-May-18	192	♦ S1:17:A- Submit Draft Foundation Report to CJV
G1.11.20-1070	S1.17.A - CJV Document Processing	5 5	07-May-18		192	I S1.17/A CuV Dodument Processing
G1.11.20-1080	S1.17.A - Submit Draft Foundation Report to CDOT	0 0		21-Sep-18	100	♦ S1.17.A. Submit Draft Foundation Report to CDOT
	·			· ·		N - 1 - 1 - 1 - 1 - 1 - 1 - 1 - 1 - 1 -
G1.11.20-1090	S1.17.A - CDOT Review - Draft Fdn. Report	15 15	-		100	🗓 ;\$1;.1,7;A-;CDO,T;Review + Draft Fdn. Repart;
G1.11.20-1100	S1.17.A - Comment Resolution Meeting (Optional)	1 1	15-Oct-18		100	II: \$1.17.A -: Comment: Resolution Meeting (Optional)
G1.11.30-1000	S1.17.A - Address CDOT Comments	5 5	16-Oct-18		100	II S1.17.A- Address CDOT Comments
■ G1.11.30-1010	S1.17.A - Finalize Foundation Report	5 5	23-Oct-18	29-Oct-18	100	I Sti.17.A-Finalize Foundation Report
G1.11.30-1040	S1.17.A - QC / CJV / Interdiscipline Review	5 5	30-Oct-18	05-Nov-18	100	I S1;17;A-QC/CUV / Interdiscipline Review
G1.11.30-1050	S1.17.A - Submit Final Foundation Report to CJV	0 0		05-Nov-18	100	♦ S1;17;A- Submit; Final Foundation; Report to CUV
G1.11.30-1060	S1.17.A - CJV Document Processing	5 5			100	1 S1: 17.A - CJV Document; Processing
G1.11.30-1000	S1.17.A - Submit Final Foundation Report to CDOT	0 0		12-Nov-18	100	S1.17.A - Submit Final Foundation Report to CDOT
G1.11.30-1080	S1.17.A - CDOT Review / Acceptance	10 10			100	□ St.17.A - CDOT Review / Acceptance
· Welle		342 34			75	
- Walls				05 4 40	050	.a
RW1.17 - UPRR Southeast S	Side Wing Wall	167 16	7 29-Aug-17	25-Apr-18	250	<u> </u>

Actual Level of Effort Critical Remaining Work Actual Work ◆ Milestone

Page 20 of 399 TASK filter: All Activities





ID		Activity Name	Orgl Dur	Rem Dur	Start	Finish	Total	000
							Float 20	017 2018 2019 2020 2021 2022 2023 202
	■ GW1.17.1020	RW1.17 - Encroachment Permit / Utility Clearance	10	10	29-Aug-17	12-Sep-17	300	D RW1:17 - Encroachment/Permit//Utility/Clearance
	■ GW1.17.1000	RW1.17 - Geotech Fieldwork / Lab Analysis	35	35	13-Sep-17	31-Oct-17	300	E RW 1.17 Geotech Fieldwork / Lab Analysis
	■ GW1.17.1030	RW1.17 - Field Exploration	10	10	13-Sep-17	26-Sep-17	300	III RW 1.17: Field Exploration
	■ GW1.17.1040	RW1.17 - Lab Testing	20	20	20-Sep-17	17-Oct-17	300	□ RW1:17 - Lab Testing
	GW1.17.1050	RW1.17 - Analysis	20	20	04-Oct-17	31-Oct-17	300	□ RW1.17-Analysis
	GW1.17.1060	RW1.17 - Prepare Geotechnical Tech Memo	5	5	11-Oct-17	17-Oct-17	305	II. RW:1:17 - Prepare Geotechnical Tech Memo
	GW1.17.1070	RW1.17 - Foundation Report	127	127	25-Oct-17	25-Apr-18	250	RW1.17:- Foundation Report
	GW1.17.1070	RW1.17 - Prepare Preliminary Draft Foundation Report	15	15	25-Oct-17	14-Nov-17	300	RW1:17 + Prepare Preliminary Draft Foundation Report
			5	5			300	
	GW1.17.1090	RW1.17 - QC / CJV / Interdiscipline			15-Nov-17	21-Nov-17		II RW1:17 - QC:/CUV / Interdiscipline
	GW1.17.1120	RW1.17 - Finalize Draft Foundation Report	6	6	22-Nov-17	01-Dec-17	300	RW1.17 - Finalize Draft Foundation Report
	GW1.17.1130	RW1.17 - Submit Draft Foundation Report to CJV	0	0	0.4.504.7	01-Dec-17	300	♦ RW1.17 - Submit Draft:Foundation Report to CJV
	■ GW1.17.1140	RW1.17 - CJV Document Processing	5	5	04-Dec-17	08-Dec-17	300	1 RW1.17 - CJV Document Processing
	■ GW1.17.1150	RW1.17 - Submit Draft Foundation Report to CDOT	0	0		20-Feb-18	250	♦ RW1.17 - Sùbmit Dràft Foundation Report to CDOT
	■ GW1.17.1160	RW1.17 - CDOT Review - Draft Fdn. Report	15	15	21-Feb-18	13-Mar-18	250	□ RW1:17 - CDOT Review - Draft Fon: Report
	■ GW1.17.1170	RW1.17 - Comment Resolution Meeting (Optional)	1	1	14-Mar-18	14-Mar-18	250	I RW1:17 - Comment Resplution Meeting (Optional)
	■ GW1.17.1180	RW1.17 - Address CDOT Comments	5	5	15-Mar-18	21-Mar-18	250	II: RW1:17 - Address CDOT Comments
	■ GW1.17.1190	RW1.17 - Finalize Foundation Report	5	5	22-Mar-18	28-Mar-18	250	II RW1.17,-Finalize Foundation Report
	■ GW1.17.1200	RW1.17 - QC / CJV / Interdiscipline	5	5	29-Mar-18	04-Apr-18	250	II RW1.17 - QC / CJV / Interdiscipline
	■ GW1.17.1230	RW1.17 - Submit Final Foundation Report to CJV	0	0		04-Apr-18	250	◆ RW1.17 - Submit Final Foundation Report to CJV
	■ GW1.17.1240	RW1.17 - CJV Document Processing	5	5	05-Apr-18	11-Apr-18	250	II RW1.17 - CJV/Document Processing
	GW1.17.1250	RW1.17 - Submit Final Foundation Report to CDOT	0	0		11-Apr-18	250	♠ RW1.17 - Submit Final Foundation Report to CDOT
	GW1.17.1260	RW1.17 - CDOT Review / Acceptance	10	10	12-Apr-18	25-Apr-18	250	■ RW1.17 - CDOT Review / Acceptance
	RW1.20 - York Street So	·	116	116	29-Aug-17	13-Feb-18	301	
	GW1.20.1000	RW1.20 - Geotech Fieldwork / Lab Analysis	45	45	-	31-Oct-17	301	RW1.20 - Geotech Fieldwork / Lab Analysis
		·			29-Aug-17			
	GW1.20.1010	RW1.20 - Utility Clearance	10	10	29-Aug-17	12-Sep-17	301	RW1.20 - Utility Clearance
	GW1.20.1020	RW1.20 - Encroachment Permit	10	10	29-Aug-17	12-Sep-17	301	□ RW1.20 - Encroachment Permit
	GW1.20.1030	RW1.20 - Field Exploration	10	10	13-Sep-17	26-Sep-17	301	. RW1:20:- Field: Exploration
	■ GW1.20.1040	RW1.20 - Lab Testing	20	20	20-Sep-17	17-Oct-17	301	RW1:20 - Lab Testing
	GW1.20.1050	RW1.20 - Analysis	20	20	04-Oct-17	31-Oct-17	301	□ RW1.20 - Analysis
	■ GW1.20.1060	RW1.20 - Prepare Geotechnical Tech Memo	5	5	11-Oct-17	17-Oct-17	322	II. RW:1;20 : Prepare Geotechnical Tech Memo
	■ GW1.20.1070	RW1.20 - Foundation Report	76	76	25-Oct-17	13-Feb-18	301	RW1.20 - Foundation Report
	■ GW1.20.1080	RW1.20 - Prepare Preliminary Draft Foundation Report	15	15	25-Oct-17	14-Nov-17	301	☐: RW1.20 - Prepare Preliminary Draft Foundation Report
	GW1.20.1090	RW1.20 - QC / CJV / Interdiscipline	5	5	15-Nov-17	21-Nov-17	301	RW1:20 - QC:/CUV / Interdiscipline
	GW1.20.1120	RW1.20 - Finalize Draft Foundation Report	6	6	22-Nov-17	01-Dec-17	301	RW1.20 - Finalize Draft Foundation Report
	GW1.20.1130	RW1.20 - Submit Draft Foundation Report to CJV	0	0		01-Dec-17	301	♦ RW1.20 - Submit Draft Foundation Report to CJV
	GW1.20.1140	RW1.20 - CJV Document Processing	5	5	04-Dec-17	08-Dec-17	301	1 RW1.20 - CJV: Document Processing:
			0	0	04-060-17			RW1.20 - Submit Draft Foundation Report to CDOT
	GW1.20.1150	RW1.20 - Submit Draft Foundation Report to CDOT			44 D 47	08-Dec-17	301	4 - 8 - 10 - 10 - 10 - 10 - 10 - 10 - 10
	GW1.20.1160	RW1.20 - CDOT Review - Draft Fdn. Report	14	14	11-Dec-17	29-Dec-17	301	RW1.20:-CDOT Review - Draft Fdn. Report
	■ GW1.20.1170	RW1.20 - Comment Resolution Meeting (Optional)	1	1	02-Jan-18	02-Jan-18	301	RW1.20 - Comment Resolution Meeting (Optional)
	■ GW1.20.1180	RW1.20 - Address CDOT Comments	5	5	03-Jan-18	09-Jan-18	301	I RW1.20 - Address CDOT Comments:
	■ GW1.20.1190	RW1.20 - Finalize Foundation Report	5	5	10-Jan-18	16-Jan-18	301	I: RW1.20 - Finalize;Foundation;Report
	■ GW1.20.1200	RW1.20 - QC / CJV / Interdiscipline	5	5	17-Jan-18	23-Jan-18	301	III RW1:20:- QC:/ CUV / Interdiscipline
	■ GW1.20.1230	RW1.20 - Submit Final Foundation Report to CJV	0	0		23-Jan-18	301	♦ RW1:20:- Submit:Final Foundation:Report to CJV
	■ GW1.20.1240	RW1.20 - CJV Document Processing	5	5	24-Jan-18	30-Jan-18	301	I RW1.20 - CJV Document Processing
	■ GW1.20.1250	RW1.20 - Submit Final Foundation Report to CDOT	0	0		30-Jan-18	301	♦ RW1.20 - Submit Final Foundation Report to CDOT
	■ GW1.20.1260	RW1.20 - CDOT Review / Acceptance	10	10	31-Jan-18	13-Feb-18	301	□ RW1.20 + CDOT Review //Acceptance
	RW1.21 - Drainage Brid		116	116	29-Aug-17	13-Feb-18	301	
	GW1.21.1000	RW1.21 - Geotech Fieldwork / Lab Analysis	45	45	29-Aug-17	31-Oct-17	301	RW1.21:- Geotech Fieldwork / Lab Analysis
	GW1.21.1000	RW1.21 - Geolech Fledwork / Lab Arialysis RW1.21 - Utility Clearance	10	10	29-Aug-17 29-Aug-17	12-Sep-17	301	RW1.21 - Utility Clearance
	GW1.21.1020	RW1.21 - Encroachment Permit	10	10	29-Aug-17	12-Sep-17	301	RW1.21 - Encroachment Permit
	GW1.21.1030	RW1.21 - Field Exploration	10	10	13-Sep-17	26-Sep-17	301	III RW1:21 - Field Exploration
	GW1.21.1040	RW1.21 - Lab Testing	20	20	20-Sep-17	17-Oct-17	301	□ RW:1:21 - Lab:Testing
	GW1.21.1050	RW1.21 - Analysis	20	20	04-Oct-17	31-Oct-17	301	□ RW1.21-Ahalysis
	■ GW1.21.1060	RW1.21 - Prepare Geotechnical Tech Memo	5	5	11-Oct-17	17-Oct-17	322	II RW1½1 - Preparė Geotechnical Tech Memo
	■ GW1.21.1070	RW1.21 - Foundation Report	76	76	25-Oct-17	13-Feb-18	301	RW1.21 - Foundation Report
	■ GW1.21.1080	RW1.21 - Prepare Preliminary Draft Foundation Report	15	15	25-Oct-17	14-Nov-17	301	D: RW1.21 + Prepare Preliminary Draft Foundation Report
	■ GW1.21.1090	RW1.21 - QC / CJV / Interdiscipline	5	5	15-Nov-17	21-Nov-17	301	II. RW1:21 - QC://CUV / Interdiscipline
	■ GW1.21.1120	RW1.21 - Finalize Draft Foundation Report	6	6	22-Nov-17	01-Dec-17	301	RW1.21 - Finalize Draft/Foundation Report
	■ GW1.21.1130	RW1.21 - Submit Draft Foundation Report to CJV	0	0	1	01-Dec-17	301	♦ RW1.21 - Submit Draft Foundation Report to CJV
	GW1.21.1140	RW1.21 - CJV Document Processing	5	5	04-Dec-17	08-Dec-17	301	RW1.21 - CJV: Document Processing:
	GW1.21.1150	-	0	0	0- 0-0-17			RW1.21 - Submit Draft Foundation Report to CDOT
	<u> </u>	RW1.21 - Submit Draft Foundation Report to CDOT	U	U		08-Dec-17	301	i i i i i i i i i i i i i i i i i i i

◆ Milestone

Page 21 of 399 TASK filter: All Activities





GW1.21.1170 RV GW1.21.1180 RV GW1.21.1190 RV GW1.21.1230 RV GW1.21.1250 RV GW1.21.1260 RV GW1.21.1260 RV GW1.22.1000 RV GW1.22.1010 RV GW1.22.1010 RV GW1.22.1020 RV GW1.22.1020 RV GW1.22.1030 RV GW1.22.1040 RV GW1.22.1050 RV GW1.22.1050 RV GW1.22.1050 RV GW1.22.1050 RV GW1.22.1050 RV GW1.22.1050 RV GW1.22.1050 RV GW1.22.1050 RV GW1.22.1060 RV GW1.22.1060 RV GW1.22.1070 RV GW1.22.1080 RV GW1.22.1080 RV GW1.22.110 RV GW1.22.1120 RV GW1.22.1120 RV GW1.22.1120 RV GW1.22.1130 RV GW1.22.1140 RV GW1.22.1150 RV GW1.22.1150 RV GW1.22.1150 RV GW1.22.1160 RV GW1.22.1160 RV GW1.22.1180 RV GW1.22.1180 RV GW1.22.1180 RV GW1.22.1190 RV GW1.22.1190 RV GW1.22.1200 RV GW1.22.1200 RV GW1.22.1200 RV GW1.22.1200 RV GW1.22.1200 RV GW1.22.1200 RV GW1.22.1260 RV GW1.22.1260 RV GW1.23.10-1010 RV GM1.23.10-1000 RV GM1.23.10-1000 RV GM1.23.10-1000 RV GM1.23.10-1000 RV GM1.23.20-1000 RV	RW1.21 - CDOT Review - Draft Fdn. Report RW1.21 - Comment Resolution Meeting (Optional) RW1.21 - Address CDOT Comments RW1.21 - Finalize Foundation Report RW1.21 - QC / CJV / Interdiscipline RW1.21 - Submit Final Foundation Report to CJV RW1.21 - CJV Document Processing RW1.21 - Submit Final Foundation Report to CDOT RW1.21 - CDOT Review / Acceptance	14 1 5 5 5 0 5 0	14 1 5 5 5 0	11-Dec-17 02-Jan-18 03-Jan-18 10-Jan-18 17-Jan-18	29-Dec-17 02-Jan-18 09-Jan-18 16-Jan-18	301 301 301	2017 2018 2019 2020 2021 2022 2023 20 JJ S
GW1.21.1170 RV GW1.21.1180 RV GW1.21.1190 RV GW1.21.1230 RV GW1.21.1250 RV GW1.21.1260 RV GW1.22.1000 RV GW1.22.1000 RV GW1.22.1010 RV GW1.22.1010 RV GW1.22.1020 RV GW1.22.1020 RV GW1.22.1030 RV GW1.22.1040 RV GW1.22.1050 RV GW1.22.1050 RV GW1.22.1050 RV GW1.22.1050 RV GW1.22.1050 RV GW1.22.1060 RV GW1.22.1060 RV GW1.22.1070 RV GW1.22.1070 RV GW1.22.1080 RV GW1.22.1080 RV GW1.22.1100 RV GW1.22.110 RV GW1.22.1120 RV GW1.22.1120 RV GW1.22.1130 RV GW1.22.1120 RV GW1.22.1130 RV GW1.22.1140 RV GW1.22.1150 RV GW1.22.1150 RV GW1.22.1150 RV GW1.22.1160 RV GW1.22.1160 RV GW1.22.1160 RV GW1.22.1180 RV GW1.22.1180 RV GW1.22.1180 RV GW1.22.1190 RV GW1.22.1190 RV GW1.22.1200 RV	RW1.21 - Comment Resolution Meeting (Optional) RW1.21 - Address CDOT Comments RW1.21 - Finalize Foundation Report RW1.21 - QC / CJV / Interdiscipline RW1.21 - Submit Final Foundation Report to CJV RW1.21 - CJV Document Processing RW1.21 - Submit Final Foundation Report to CDOT RW1.21 - CDOT Review / Acceptance	1 5 5 5 0 5	1 5 5 5 0	02-Jan-18 03-Jan-18 10-Jan-18	02-Jan-18 09-Jan-18	301 301 301	□ RW1.21;-;CDOT;Review - Draft Fdn. Report I :RW1.21;-;Comment;Resolution Meeting (Optional)
GW1.21.1180 RV GW1.21.1190 RV GW1.21.1200 RV GW1.21.1230 RV GW1.21.1250 RV GW1.21.1260 RV GW1.22.1000 RV GW1.22.1000 RV GW1.22.1000 RV GW1.22.1001 RV GW1.22.1001 RV GW1.22.1030 RV GW1.22.1030 RV GW1.22.1040 RV GW1.22.1050 RV GW1.22.1050 RV GW1.22.1050 RV GW1.22.1060 RV GW1.22.1060 RV GW1.22.1070 RV GW1.22.1070 RV GW1.22.1080 RV GW1.22.1080 RV GW1.22.1190 RV GW1.22.1190 RV GW1.22.1120 RV GW1.22.1130 RV GW1.22.1120 RV GW1.22.1130 RV GW1.22.1130 RV GW1.22.1140 RV GW1.22.1150 RV GW1.22.1150 RV GW1.22.1150 RV GW1.22.1160 RV GW1.22.1160 RV GW1.22.1160 RV GW1.22.1160 RV GW1.22.1180 RV GW1.22.1180 RV GW1.22.1180 RV GW1.22.1180 RV GW1.22.1190 RV GW1.22.1200 RV GW1.22.1200 RV GW1.22.1200 RV GW1.22.1200 RV GW1.22.1200 RV GW1.22.1200 RV GW1.22.1260 RV GW1.22.1260 RV GW1.23.10-1000 RV G1.23.10-1000 RV G1.23.10-1000 RV G1.23.10-1000 RV G1.23.10-1000 RV G1.23.10-1000 RV G1.23.10-1000 RV G1.23.20-1000 RV	RW1.21 - Address CDOT Comments RW1.21 - Finalize Foundation Report RW1.21 - QC / CJV / Interdiscipline RW1.21 - Submit Final Foundation Report to CJV RW1.21 - CJV Document Processing RW1.21 - Submit Final Foundation Report to CDOT RW1.21 - CDOT Review / Acceptance	5 5 5 0 5	5 5 5 0	03-Jan-18 10-Jan-18	09-Jan-18	301	
GW1.21.1190 RV GW1.21.1200 RV GW1.21.1230 RV GW1.21.1250 RV GW1.21.1260 RV GW1.21.1260 RV GW1.21.1260 RV GW1.22.1000 RV GW1.22.1000 RV GW1.22.1010 RV GW1.22.1030 RV GW1.22.1030 RV GW1.22.1040 RV GW1.22.1050 RV GW1.22.1050 RV GW1.22.1050 RV GW1.22.1060 RV GW1.22.1060 RV GW1.22.1060 RV GW1.22.1070 RV GW1.22.1080 RV GW1.22.1090 RV GW1.22.1100 RV GW1.22.1100 RV GW1.22.1120 RV GW1.22.1120 RV GW1.22.1120 RV GW1.22.1120 RV GW1.22.1120 RV GW1.22.1130 RV GW1.22.1140 RV GW1.22.1140 RV GW1.22.1150 RV GW1.22.1150 RV GW1.22.1160 RV GW1.22.1160 RV GW1.22.1160 RV GW1.22.1160 RV GW1.22.1160 RV GW1.22.1160 RV GW1.22.1180 RV GW1.22.1200 RV GW1.22.1200 RV GW1.22.1200 RV GW1.22.1200 RV GW1.22.1200 RV GW1.22.1200 RV GW1.22.1200 RV GW1.22.1200 RV GW1.22.1200 RV GW1.23.10-1010 RV GW1.23.10-1000 RV GW1.23.10-1000 RV GW1.23.10-1000 RV GW1.23.20-1000 RV	RW1.21 - Finalize Foundation Report RW1.21 - QC / CJV / Interdiscipline RW1.21 - Submit Final Foundation Report to CJV RW1.21 - CJV Document Processing RW1.21 - Submit Final Foundation Report to CDOT RW1.21 - CDOT Review / Acceptance	5 5 0 5	5 5 0	10-Jan-18			<u> </u>
GW1.21.1190 RV GW1.21.1200 RV GW1.21.1230 RV GW1.21.1250 RV GW1.21.1260 RV GW1.21.1260 RV GW1.22.1000 RV GW1.22.1000 RV GW1.22.1000 RV GW1.22.1010 RV GW1.22.1030 RV GW1.22.1030 RV GW1.22.1050 RV GW1.22.1050 RV GW1.22.1050 RV GW1.22.1050 RV GW1.22.1050 RV GW1.22.1060 RV GW1.22.1060 RV GW1.22.1070 RV GW1.22.1070 RV GW1.22.1080 RV GW1.22.1080 RV GW1.22.1120 RV GW1.22.1120 RV GW1.22.1120 RV GW1.22.1120 RV GW1.22.1130 RV GW1.22.1140 RV GW1.22.1150 RV GW1.22.1150 RV GW1.22.1150 RV GW1.22.1150 RV GW1.22.1160 RV GW1.22.1160 RV GW1.22.1160 RV GW1.22.1160 RV GW1.22.1160 RV GW1.22.1160 RV GW1.22.1160 RV GW1.22.1160 RV GW1.22.1160 RV GW1.22.1160 RV GW1.22.1160 RV GW1.22.1200 RV	RW1.21 - QC / CJV / Interdiscipline RW1.21 - Submit Final Foundation Report to CJV RW1.21 - CJV Document Processing RW1.21 - Submit Final Foundation Report to CDOT RW1.21 - CDOT Review / Acceptance	5 0 5 0	5		16-Jan-18	201	
GW1.21.1200 RV GW1.21.1230 RV GW1.21.1250 RV GW1.21.1260 RV GW1.21.1260 RV GW1.22.1000 RV GW1.22.1000 RV GW1.22.1010 RV GW1.22.1020 RV GW1.22.1030 RV GW1.22.1040 RV GW1.22.1050 RV GW1.22.1050 RV GW1.22.1050 RV GW1.22.1050 RV GW1.22.1077 RV GW1.22.1080 RV GW1.22.1080 RV GW1.22.1100 RV GW1.22.1100 RV GW1.22.1100 RV GW1.22.1100 RV GW1.22.1100 RV GW1.22.1100 RV GW1.22.1100 RV GW1.22.1100 RV GW1.22.1100 RV GW1.22.1100 RV GW1.22.1100 RV GW1.22.110 RV GW1.22.110 RV GW1.22.110 RV GW1.22.110 RV GW1.22.110 RV GW1.22.110 RV GW1.22.110 RV GW1.22.110 RV GW1.22.110 RV GW1.22.110 RV GW1.22.110 RV GW1.22.110 RV GW1.22.110 RV GW1.22.120 RV	RW1.21 - QC / CJV / Interdiscipline RW1.21 - Submit Final Foundation Report to CJV RW1.21 - CJV Document Processing RW1.21 - Submit Final Foundation Report to CDOT RW1.21 - CDOT Review / Acceptance	0 5 0	0			301	I RW1.21 - Finalize Foundation Report
GW1.21.1230 RV GW1.21.1240 RV GW1.21.1250 RV GW1.21.1260 RV GW1.22.1000 RV GW1.22.1000 RV GW1.22.1010 RV GW1.22.1030 RV GW1.22.1030 RV GW1.22.1040 RV GW1.22.1050 RV GW1.22.1050 RV GW1.22.1050 RV GW1.22.1060 RV GW1.22.1070 RV GW1.22.1070 RV GW1.22.1080 RV GW1.22.1080 RV GW1.22.1120 RV GW1.22.1130 RV GW1.22.1120 RV GW1.22.1120 RV GW1.22.1130 RV GW1.22.1140 RV GW1.22.1140 RV GW1.22.1150 RV GW1.22.1140 RV GW1.22.1150 RV GW1.22.1160 RV GW1.22.1160 RV GW1.22.1160 RV GW1.22.1170 RV GW1.22.1180 RV GW1.22.1190 RV GW1.22.1190 RV GW1.22.1190 RV GW1.22.1190 RV GW1.22.1190 RV GW1.22.1190 RV GW1.22.1200 RV GW1.22.1200 RV GW1.22.1000 RV GW1.23.10-1000 RV GW1.23.10-1000 RV GW1.23.10-1000 RV GW1.23.20-1000 RV	RW1.21 - Submit Final Foundation Report to CJV RW1.21 - CJV Document Processing RW1.21 - Submit Final Foundation Report to CDOT RW1.21 - CDOT Review / Acceptance	5 0	0		23-Jan-18	301	II RW1,21 - QC / CJV / Interdiscipline
GW1.21.1240 GW1.21.1250 GW1.21.1260 RV GW1.21.1260 RV GW1.22.1000 GW1.22.1000 GW1.22.1010 RV GW1.22.1020 RV GW1.22.1030 RV GW1.22.1050 RV GW1.22.1050 RV GW1.22.1060 RV GW1.22.1060 RV GW1.22.1070 RV GW1.22.1080 RV GW1.22.1100 RV GW1.22.1120 RV GW1.22.1120 RV GW1.22.1120 RV GW1.22.1120 RV GW1.22.1130 RV GW1.22.1140 RV GW1.22.1140 RV GW1.22.1140 RV GW1.22.1150 RV GW1.22.1150 RV GW1.22.1160 RV GW1.22.1160 RV GW1.22.1170 RV GW1.22.1180 RV GW1.22.1190 RV GW1.22.1190 RV GW1.22.1190 RV GW1.22.1190 RV GW1.22.1190 RV GW1.22.1190 RV GW1.22.1190 RV GW1.22.1190 RV GW1.22.1190 RV GW1.22.1190 RV GW1.22.1190 RV GW1.22.1190 RV GW1.22.1000 RV GW1.22.1000 RV GW1.22.1000 RV GW1.22.1000 RV GW1.22.1000 RV GW1.22.1000 RV GW1.22.1000 RV GW1.22.1000 RV GW1.22.1000 RV GW1.22.1000 RV GW1.23.10-1000 RV GW1.23.10-1000 RV GW1.23.10-1000 RV GW1.23.10-1000 RV GW1.23.20-1000 RV GW1.23.30-1000 RV GW1.23.30-1000 RV	RW1.21 - CJV Document Processing RW1.21 - Submit Final Foundation Report to CDOT RW1.21 - CDOT Review / Acceptance	5 0	-		23-Jan-18	301	◆ RW1,21 - Submit, Final Foundation, Report to CJV
GW1.21.1250 RV GW1.21.1260 RV GW1.22.1000 RV GW1.22.1010 RV GW1.22.1020 RV GW1.22.1030 RV GW1.22.1040 RV GW1.22.1050 RV GW1.22.1060 RV GW1.22.1060 RV GW1.22.1060 RV GW1.22.1070 RV GW1.22.1080 RV GW1.22.1120 RV GW1.22.1120 RV GW1.22.1120 RV GW1.22.1120 RV GW1.22.1130 RV GW1.22.1140 RV GW1.22.1150 RV GW1.22.1150 RV GW1.22.1150 RV GW1.22.1150 RV GW1.22.1160 RV GW1.22.1160 RV GW1.22.1160 RV GW1.22.1160 RV GW1.22.1170 RV GW1.22.1180 RV GW1.22.1190 RV GW1.22.1200 RV GW1.22.1200 RV GW1.22.1200 RV GW1.22.1200 RV GW1.22.1200 RV GW1.22.1200 RV GW1.22.1200 RV GW1.22.1200 RV GW1.22.1260 RV GW1.22.1260 RV GW1.22.1260 RV GW1.22.1260 RV GW1.23.10-1010 RV GRI.23.10-1010 RV GRI.23.10-1010 RV GRI.23.10-1020 RV GRI.23.10-1050 RV GRI.23.10-1050 RV GRI.23.20-1000 RV	RW1.21 - Submit Final Foundation Report to CDOT RW1.21 - CDOT Review / Acceptance	0		24-Jan-18	30-Jan-18	301	RW1.21 - CJV Document Processing
GW1.22.1000 RV GW1.22.1010 RV GW1.22.1010 RV GW1.22.1030 RV GW1.22.1040 RV GW1.22.1050 RV GW1.22.1060 RV GW1.22.1060 RV GW1.22.1060 RV GW1.22.1080 RV GW1.22.1090 RV GW1.22.1100 RV GW1.22.1100 RV GW1.22.1120 RV GW1.22.1120 RV GW1.22.1130 RV GW1.22.1140 RV GW1.22.1140 RV GW1.22.1150 RV GW1.22.1150 RV GW1.22.1150 RV GW1.22.1160 RV GW1.22.1160 RV GW1.22.1160 RV GW1.22.1170 RV GW1.22.1170 RV GW1.22.1180 RV GW1.22.1190 RV GW1.22.1190 RV GW1.22.1190 RV GW1.22.1200 RV	RW1.21 - CDOT Review / Acceptance	-	-	24-Jaii- 10			∥
RW1.22 - York Street to Josephin	phine North	1 10	0	04 1 40	30-Jan-18	301	◆ RW1.21: Submit Final Foundation Report to CDOT
GW1.22.1000 GW1.22.1010 GW1.22.1020 GW1.22.1030 GW1.22.1040 GW1.22.1050 GW1.22.1060 GW1.22.1060 GW1.22.1070 GW1.22.1090 GW1.22.1120 GW1.22.1120 GW1.22.1130 GW1.22.1140 GW1.22.1150 GW1.22.1160 GW1.22.1160 GW1.22.1160 GW1.22.1160 GW1.22.1170 GW1.22.1180 GW1.22.1180 GW1.22.1180 GW1.22.1190 GW1.22.1190 GW1.22.1190 GW1.22.1190 GW1.22.100 GW1.22			10	31-Jan-18	13-Feb-18	301	□ RW1:21 + CDOT Review / Acceptance
GW1.22.1010 RV GW1.22.1020 RV GW1.22.1030 RV GW1.22.1040 RV GW1.22.1060 RV GW1.22.1060 RV GW1.22.1080 RV GW1.22.1090 RV GW1.22.1120 RV GW1.22.1120 RV GW1.22.1120 RV GW1.22.1140 RV GW1.22.1150 RV GW1.22.1150 RV GW1.22.1150 RV GW1.22.1160 RV GW1.22.1160 RV GW1.22.1160 RV GW1.22.1170 RV GW1.22.1180 RV GW1.22.1190 RV GW1.22.1200 RV GW1.22.1200 RV GW1.22.1200 RV GW1.22.1200 RV GW1.22.1200 RV GW1.22.1250 RV GW1.22.1250 RV GW1.22.1260 RV	RW1.22 - Geotech Fieldwork / Lab Analysis	116	116	29-Aug-17	13-Feb-18	301	
GW1.22.1020 RV GW1.22.1030 RV GW1.22.1040 RV GW1.22.1060 RV GW1.22.1060 RV GW1.22.1080 RV GW1.22.1090 RV GW1.22.1120 RV GW1.22.1120 RV GW1.22.1130 RV GW1.22.1140 RV GW1.22.1150 RV GW1.22.1160 RV GW1.22.1160 RV GW1.22.1160 RV GW1.22.1160 RV GW1.22.1170 RV GW1.22.1180 RV GW1.22.1180 RV GW1.22.1200 RV GW1.22.1200 RV GW1.22.1200 RV GW1.22.1200 RV GW1.22.1200 RV GW1.22.1250 RV GW1.22.1250 RV GW1.22.1250 RV GW1.22.1260 RV	,	45	45	29-Aug-17	31-Oct-17	301	RW1.22 - Geotech Fieldwork / Lab Analysis
GW1.22.1030 RV GW1.22.1040 RV GW1.22.1050 RV GW1.22.1060 RV GW1.22.1080 RV GW1.22.1090 RV GW1.22.1120 RV GW1.22.1120 RV GW1.22.1130 RV GW1.22.1140 RV GW1.22.1150 RV GW1.22.1160 RV GW1.22.1160 RV GW1.22.1160 RV GW1.22.1170 RV GW1.22.1180 RV GW1.22.1180 RV GW1.22.1190 RV GW1.22.1200 RV GW1.22.1200 RV GW1.22.1200 RV GW1.22.1200 RV GW1.22.1200 RV GW1.22.1250 RV GW1.22.1250 RV GW1.22.1250 RV GW1.22.1260 RV GW1.23.10-1000 RV G1.23.10-1000 RV G1.23.10-1000 RV G1.23.10-1000 RV G1.23.10-1000 RV G1.23.10-1050 RV G1.23.10-1050 RV G1.23.20-1000 RV	RW1.22 - Utility Clearance	10	10	29-Aug-17	12-Sep-17	301	□ : RW1.22 ÷ Utility Clearance:
GW1.22.1040 RV GW1.22.1050 RV GW1.22.1060 RV GW1.22.1070 RV GW1.22.1090 RV GW1.22.1120 RV GW1.22.1120 RV GW1.22.1140 RV GW1.22.1150 RV GW1.22.1160 RV GW1.22.1160 RV GW1.22.1160 RV GW1.22.1170 RV GW1.22.1180 RV GW1.22.1180 RV GW1.22.1200 RV GW1.22.1200 RV GW1.22.1200 RV GW1.22.1200 RV GW1.22.1200 RV GW1.22.1250 RV GW1.22.1250 RV GW1.22.1250 RV GW1.22.1250 RV GW1.23.10-1000 RV G1.23.10-1000 RV G1.23.10-1010 RV G1.23.10-1050 RV G1.23.10-1050 RV G1.23.10-1050 RV G1.23.20-1040 RV G1.23.20-1040 RV G1.23.20-1050 RV G1.23.20-1050 RV G1.23.20-1070 RV G1.23.20-1080 RV G1.23.20-1090 RV G1.23.20-1090 RV G1.23.20-1090 RV G1.23.20-1090 RV G1.23.20-1090 RV G1.23.20-1090 RV G1.23.20-1090 RV G1.23.20-1090 RV G1.23.20-1090 RV G1.23.20-1090 RV G1.23.20-1000 RV G1.23.20-1090 RV G1.23.20-1000 RV G1.23.20-1090 RV G1.23.20-1000 RV	RW1.22 - Encroachment Permit	10	10	29-Aug-17	12-Sep-17	301	□ RW1.22 - Encroachment Permit
GW1.22.1050 RV GW1.22.1060 RV GW1.22.1070 RV GW1.22.1090 RV GW1.22.1120 RV GW1.22.1130 RV GW1.22.1140 RV GW1.22.1150 RV GW1.22.1160 RV GW1.22.1160 RV GW1.22.1170 RV GW1.22.1170 RV GW1.22.1180 RV GW1.22.1180 RV GW1.22.1200 RV GW1.22.1200 RV GW1.22.1200 RV GW1.22.1200 RV GW1.22.1200 RV GW1.22.1200 RV GW1.22.1200 RV GW1.22.1250 RV GW1.22.1250 RV GW1.22.1250 RV GW1.22.1260 RV GW1.23.10-1000 RV G1.23.10-1000 RV G1.23.10-1000 RV G1.23.10-1000 RV G1.23.10-1050 RV G1.23.10-1050 RV G1.23.10-1050 RV G1.23.20-1050 RV G1.23.20-1050 RV G1.23.20-1050 RV G1.23.20-1050 RV G1.23.20-1060 RV G1.23.20-1060 RV G1.23.20-1060 RV G1.23.20-1060 RV G1.23.20-1070 RV G1.23.20-1080 RV G1.23.20-1090 RV G1.23.20-1090 RV G1.23.30-1010 RV G1.23.30-1010 RV G1.23.30-1010 RV	RW1.22 - Field Exploration	10	10	13-Sep-17	26-Sep-17	301	II RW1:22- Field Exploration
GW1.22.1060 RV GW1.22.1070 RV GW1.22.1080 RV GW1.22.1120 RV GW1.22.1120 RV GW1.22.1140 RV GW1.22.1150 RV GW1.22.1160 RV GW1.22.1160 RV GW1.22.1170 RV GW1.22.1180 RV GW1.22.1190 RV GW1.22.1200 RV GW1.22.1200 RV GW1.22.1200 RV GW1.22.1200 RV GW1.22.1200 RV GW1.22.1200 RV GW1.22.1200 RV GW1.22.1250 RV GW1.22.1250 RV GW1.22.1250 RV GW1.22.1250 RV GW1.22.1250 RV GW1.22.1260 RV GW1.23.10-1000 RV G1.23.10-1000 RV G1.23.10-1010 RV G1.23.10-1020 RV G1.23.10-1030 RV G1.23.10-1040 RV G1.23.10-1050 RV G1.23.20-1050 RV G1.23.20-1060 RV G1.23.20-1070 RV G1.23.20-1080 RV G1.23.20-1090 RV G1.23.20-1090 RV G1.23.20-1090 RV G1.23.20-1000 RV G1.23.20-1090 RV G1.23.20-1000 RV G1.23.20-1090 RV G1.23.20-1000 RV G1.23.20-1090 RV G1.23.20-1000 RV G1.23.20-1090 RV G1.23.20-1000 RV	RW1.22 - Lab Testing	20	20	20-Sep-17	17-Oct-17	301	다 RW:1;22 - Ļab;Testing
GW1.22.1070 RV GW1.22.1080 RV GW1.22.1120 RV GW1.22.1130 RV GW1.22.1140 RV GW1.22.1150 RV GW1.22.1150 RV GW1.22.1160 RV GW1.22.1170 RV GW1.22.1170 RV GW1.22.1180 RV GW1.22.1180 RV GW1.22.1200 RV GW1.22.1200 RV GW1.22.1200 RV GW1.22.1200 RV GW1.22.1250 RV GW1.22.1250 RV GW1.22.1250 RV GW1.22.1250 RV GW1.22.1260 RV GW1.23.10-1000 RV G1.23.10-1000 RV G1.23.10-1010 RV G1.23.10-1020 RV G1.23.10-1050 RV G1.23.10-1050 RV G1.23.10-1060 RV G1.23.20-1000 RV G1.23.20-1010 RV G1.23.20-1010 RV G1.23.20-1050 RV G1.23.20-1060 RV G1.23.20-1070 RV G1.23.20-1080 RV G1.23.20-1090 RV G1.23.20-1090 RV G1.23.20-1090 RV G1.23.20-1090 RV G1.23.20-1090 RV G1.23.20-1090 RV G1.23.20-1000 RV G1.23.20-1090 RV G1.23.20-1000 RV G1.23.20-1090 RV G1.23.20-1000 RV	RW1.22 - Analysis	20	20	04-Oct-17	31-Oct-17	301	□ RW1.22 - Analysis
GW1.22.1080 RV GW1.22.1120 RV GW1.22.1120 RV GW1.22.1130 RV GW1.22.1140 RV GW1.22.1150 RV GW1.22.1160 RV GW1.22.1160 RV GW1.22.1170 RV GW1.22.1170 RV GW1.22.1180 RV GW1.22.1200 RV GW1.22.1200 RV GW1.22.1200 RV GW1.22.1200 RV GW1.22.1250 RV GW1.22.1250 RV GW1.22.1250 RV GW1.22.1260 RV GW1.23.10-1000 RV G1.23.10-1000 RV G1.23.10-1010 RV G1.23.10-1020 RV G1.23.10-1050 RV G1.23.10-1050 RV G1.23.10-1050 RV G1.23.20-1050 RV G1.23.20-1070 RV G1.23.20-1070 RV G1.23.20-1070 RV G1.23.20-1080 RV G1.23.20-1090 RV G1.23.20-1090 RV G1.23.30-1000 RV G1.23.20-1000 RV G1.23.20-1090 RV G1.23.20-1090 RV G1.23.20-1000 RV G1.23.20-1090 RV G1.23.30-1000 RV G1.23.30-1000 RV G1.23.30-1000 RV	RW1.22 - Prepare Geotechnical Tech Memo	5	5	11-Oct-17	17-Oct-17	322	III RW:1:22 - Prepare Gedtechnical Tech Memo
GW1.22.1080 RV GW1.22.1190 RV GW1.22.1120 RV GW1.22.1140 RV GW1.22.1150 RV GW1.22.1160 RV GW1.22.1170 RV GW1.22.1180 RV GW1.22.1180 RV GW1.22.1190 RV GW1.22.1200 RV GW1.22.1200 RV GW1.22.1200 RV GW1.22.1200 RV GW1.22.1250 RV GW1.22.1250 RV GW1.22.1260 RV GW1.22.1260 RV GW1.22.1260 RV GW1.23.10-1000 RV G1.23.10-1000 RV G1.23.10-1000 RV G1.23.10-1000 RV G1.23.10-1050 RV G1.23.10-1060 RV G1.23.20-1000 RV	RW1.22 - Foundation Report	76	76	25-Oct-17	13-Feb-18	301	RW1.22 - Foundation Report
GW1.22.1090 GW1.22.1120 GW1.22.1130 GW1.22.1140 GW1.22.1150 GW1.22.1150 GW1.22.1160 GW1.22.1170 GW1.22.1180 GW1.22.1190 GW1.22.1200 GW1.22.1200 GW1.22.1200 GW1.22.1200 GW1.22.1250 GW1.22.1250 GW1.22.1250 RV GW1.22.1250 RV GW1.22.1250 RV GW1.22.1250 RV GW1.23.10-1000 RV G1.23.10-1000 RV G1.23.10-1010 RV G1.23.10-1020 G1.23.10-1050 RV G1.23.10-1060 RV G1.23.20-1000 RV	RW1.22 - Prepare Preliminary Draft Foundation Report	15	15	25-Oct-17	14-Nov-17	301	□ RW1.22 - Prepare Preliminary Draft Foundation Report
GW1.22.1120 GW1.22.1130 GW1.22.1140 GW1.22.1150 GW1.22.1150 GW1.22.1160 GW1.22.1170 GW1.22.1180 GW1.22.1190 GW1.22.1200 GW1.22.1200 GW1.22.1200 GW1.22.1200 GW1.22.1250 GW1.22.1250 GW1.22.1250 GW1.22.1260 RV GW1.22.1260 RV GW1.23.10-1000 G1.23.10-1010 G1.23.10-1010 G1.23.10-1020 G1.23.10-1050 G1.23.10-1050 G1.23.10-1060 G1.23.20-1000 G1.23.20-1000 G1.23.20-1000 G1.23.20-1000 RV G1.23.20-1000 G1.23.20-1050 G1.23.20-1060 G1.23.20-1060 G1.23.20-1060 G1.23.20-1070 G1.23.20-1080 G1.23.20-1090 G1.23.20-1090 G1.23.20-1000 RV G1.23.20-1000 RV G1.23.20-1000 RV G1.23.20-1090 RV G1.23.20-1090 RV G1.23.20-1000 RV G1.23.20-1000 RV G1.23.20-1000 RV G1.23.20-1000 RV G1.23.20-1000 RV G1.23.20-1000 RV G1.23.20-1000 RV G1.23.20-1000 RV G1.23.20-1000 RV G1.23.20-1000 RV G1.23.20-1000 RV G1.23.20-1000 RV	RW1.22 - QC / CJV / Interdiscipline	5	5	15-Nov-17	21-Nov-17	301	II RW1;22 - QC:/ CJV / Interdiscipline
GW1.22.1130 GW1.22.1140 GW1.22.1150 GW1.22.1160 GW1.22.1170 GW1.22.1180 GW1.22.1180 GW1.22.1190 GW1.22.1200 GW1.22.1200 GW1.22.1230 GW1.22.1250 GW1.22.1250 GW1.22.1250 GW1.22.1250 RV GW1.22.1260 RV GW1.22.1260 RV GW1.23.10-1000 G1.23.10-1000 G1.23.10-1010 RV G1.23.10-1020 G1.23.10-1030 G1.23.10-1040 RV G1.23.10-1050 G1.23.10-1060 RV G1.23.20-1000 RV	RW1.22 - Finalize Draft Foundation Report	6	6	22-Nov-17	01-Dec-17	301	BW1.22 - Finalize Draft; Foundation Report;
GW1.22.1140 GW1.22.1150 GW1.22.1160 GW1.22.1170 GW1.22.1180 GW1.22.1190 GW1.22.1200 RV GW1.22.1200 RV GW1.22.1230 RV GW1.22.1250 RV GW1.22.1250 RV GW1.22.1260 RV GW1.22.1260 RV GW1.23.10-1000 RV G1.23.10-1000 RV G1.23.10-1030 RV G1.23.10-1040 RV G1.23.10-1050 RV G1.23.10-1060 RV G1.23.20-1000 RV	·	-	-	ZZ-110V-17			◆ RW1.22 - Submit Draft:Foundation Report to CJV
GW1.22.1150 RV GW1.22.1160 RV GW1.22.1170 RV GW1.22.1180 RV GW1.22.1190 RV GW1.22.1200 RV GW1.22.1230 RV GW1.22.1250 RV GW1.22.1250 RV GW1.22.1260 RV GW1.22.1260 RV GW1.22.1260 RV GW1.23.10-1000 RV G1.23.10-1010 RV G1.23.10-1010 RV G1.23.10-1020 RV G1.23.10-1050 RV G1.23.10-1050 RV G1.23.10-1060 RV G1.23.20-1000 RV G1.23.20-1000 RV G1.23.20-1000 RV G1.23.20-1000 RV G1.23.20-1000 RV G1.23.20-1000 RV G1.23.20-1050 RV G1.23.20-1050 RV G1.23.20-1060 RV G1.23.20-1060 RV G1.23.20-1060 RV G1.23.20-1060 RV G1.23.20-1090 RV G1.23.20-1090 RV G1.23.20-1090 RV G1.23.20-1000 RV G1.23.20-1000 RV G1.23.20-1000 RV G1.23.20-1000 RV G1.23.20-1000 RV G1.23.20-1000 RV	RW1.22 - Submit Draft Foundation Report to CJV	0	0	04.0	01-Dec-17	301	<mark> </mark>
GW1.22.1160 GW1.22.1170 GW1.22.1180 GW1.22.1190 GW1.22.1200 RV GW1.22.1230 RV GW1.22.1240 RV GW1.22.1250 RV GW1.22.1250 RV GW1.22.1260 RV GW1.22.1260 RV GU1.23.10-1000 RV G1.23.10-1010 RV G1.23.10-1010 RV G1.23.10-1030 RV G1.23.10-1050 RV G1.23.10-1050 RV G1.23.10-1060 RV G1.23.20-1000 RV	RW1.22 - CJV Document Processing	5	5	04-Dec-17	08-Dec-17	301	1 RW1.22 - CJV Document Processing
GW1.22.1170 GW1.22.1180 GW1.22.1190 GW1.22.1200 GW1.22.1230 GW1.22.1240 GW1.22.1250 GW1.22.1250 GW1.22.1260 RV GW1.22.1260 RV GW1.23.10-1000 G1.23.10-1000 G1.23.10-1000 G1.23.10-1030 G1.23.10-1040 G1.23.10-1050 G1.23.10-1060 G1.23.20-1000 G1.23.20-1000 G1.23.20-1000 G1.23.20-1000 RV	RW1.22 - Submit Draft Foundation Report to CDOT	0	0		08-Dec-17	301	♦ RW1.22 - Submit Draft Foundation Report to CDOT
GW1.22.1180 RV GW1.22.1190 RV GW1.22.1200 RV GW1.22.1240 RV GW1.22.1250 RV GW1.22.1250 RV GW1.22.1260 RV GW1.22.1260 RV GW1.23.10-1000 RV G1.23.10-1010 RV G1.23.10-1020 RV G1.23.10-1030 RV G1.23.10-1050 RV G1.23.10-1050 RV G1.23.10-1050 RV G1.23.20-1000 RV	RW1.22 - CDOT Review - Draft Fdn. Report	14	14	11-Dec-17	29-Dec-17	301	D: RW1.22:-CDOT:Review - Draft Fdn. Report
GW1.22.1190 GW1.22.1200 GW1.22.1230 GW1.22.1240 GW1.22.1250 GW1.22.1260 RV GW1.22.1260 RV GW1.23.10-1000 G1.23.10-1010 RV G1.23.10-1020 RV G1.23.10-1030 RV G1.23.10-1050 RV G1.23.10-1050 RV G1.23.10-1060 RV G1.23.20-1000 RV	RW1.22 - Comment Resolution Meeting (Optional)	1	1	02-Jan-18	02-Jan-18	301	I;RW1.22 - Comment;Resolution Meeting (Optional)
GW1.22.1200 RV GW1.22.1230 RV GW1.22.1240 RV GW1.22.1250 RV GW1.22.1260 RV GW1.22.1260 RV GW1.23.10-1000 RV G1.23.10-1010 RV G1.23.10-1030 RV G1.23.10-1030 RV G1.23.10-1050 RV G1.23.10-1050 RV G1.23.10-1050 RV G1.23.10-1050 RV G1.23.20-1000 RV G1.23.20-1000 RV G1.23.20-1000 RV G1.23.20-1000 RV G1.23.20-1000 RV G1.23.20-1000 RV G1.23.20-1050 RV G1.23.20-1050 RV G1.23.20-1050 RV G1.23.20-1050 RV G1.23.20-1050 RV G1.23.20-1050 RV G1.23.20-1050 RV G1.23.20-1050 RV G1.23.20-1050 RV G1.23.20-1050 RV G1.23.20-1050 RV G1.23.20-1050 RV G1.23.20-1050 RV G1.23.20-1050 RV	RW1.22 - Address CDOT Comments	5	5	03-Jan-18	09-Jan-18	301	1 RW1.22 - Address CDOT Comments
GW1.22.1230 RV GW1.22.1240 RV GW1.22.1250 RV GW1.22.1260 RV GW1.23.10-1000 RV G1.23.10-1010 RV G1.23.10-1030 RV G1.23.10-1050 RV G1.23.10-1050 RV G1.23.10-1060 RV G1.23.20-1000 RV G1.23.20-1010 RV G1.23.20-1000 RV G1.23.20-1000 RV G1.23.20-1000 RV G1.23.20-1000 RV G1.23.20-1000 RV G1.23.20-1050 RV G1.23.20-1050 RV G1.23.20-1050 RV G1.23.20-1050 RV G1.23.20-1050 RV G1.23.20-1060 RV G1.23.20-1090 RV G1.23.20-1090 RV G1.23.20-1090 RV G1.23.20-1100 RV G1.23.20-1100 RV G1.23.30-1000 RV	RW1.22 - Finalize Foundation Report	5	5	10-Jan-18	16-Jan-18	301	I RW1.22 - Finalize Foundation Report
GW1.22.1240 GW1.22.1250 GW1.22.1260 RV GW1.23 - Josephine to Cover Sou G1.23.10-1000 G1.23.10-1010 RV G1.23.10-1020 RV G1.23.10-1030 RV G1.23.10-1050 RV G1.23.10-1050 RV G1.23.10-1060 RV G1.23.20-1000 RV G1.23.20-1010 RV G1.23.20-1000 RV G1.23.20-1000 RV G1.23.20-1000 RV G1.23.20-1000 RV G1.23.20-1000 RV G1.23.20-1000 RV G1.23.20-1000 RV G1.23.20-1000 RV G1.23.20-1000 RV G1.23.20-1000 RV G1.23.20-1000 RV G1.23.20-1000 RV G1.23.20-1000 RV G1.23.20-1000 RV G1.23.20-1000 RV G1.23.20-1000 RV G1.23.20-1000 RV G1.23.20-1000 RV G1.23.20-1100 RV G1.23.30-1000 RV	RW1.22 - QC / CJV / Interdiscipline	5	5	17-Jan-18	23-Jan-18	301	■ RW1,22- QC / CJV / Interdiscipline
GW1.22.1240 GW1.22.1250 GW1.22.1260 RV GW1.23 - Josephine to Cover Sou G1.23.10-1000 RV G1.23.10-1010 RV G1.23.10-1020 RV G1.23.10-1030 RV G1.23.10-1050 RV G1.23.10-1060 RV G1.23.20-1000 RV G1.23.20-1000 RV G1.23.20-1010 RV G1.23.20-1000 RV G1.23.20-1000 RV G1.23.20-1000 RV G1.23.20-1000 RV G1.23.20-1000 RV G1.23.20-1000 RV G1.23.20-1000 RV G1.23.20-1000 RV G1.23.20-1000 RV G1.23.20-1000 RV G1.23.20-1000 RV G1.23.20-1000 RV G1.23.20-1000 RV G1.23.20-1000 RV G1.23.20-1000 RV G1.23.20-1000 RV G1.23.20-1000 RV G1.23.20-1000 RV G1.23.20-1000 RV G1.23.30-1000 RV	RW1.22 - Submit Final Foundation Report to CJV	0	0		23-Jan-18	301	◆ RW1,22- Submit Final Foundation Report to CJV
GW1.22.1250 RV GW1.22.1260 RV GW1.23 - Josephine to Cover Sou G1.23.10-1000 RV G1.23.10-1010 RV G1.23.10-1020 RV G1.23.10-1030 RV G1.23.10-1050 RV G1.23.10-1050 RV G1.23.10-1050 RV G1.23.20-1000 RV G1.23.20-1010 RV G1.23.20-1010 RV G1.23.20-1040 RV G1.23.20-1050 RV G1.23.20-1050 RV G1.23.20-1050 RV G1.23.20-1050 RV G1.23.20-1050 RV G1.23.20-1060 RV G1.23.20-1060 RV G1.23.20-1090 RV G1.23.20-1090 RV G1.23.20-1090 RV G1.23.20-1100 RV G1.23.30-1000 RV G1.23.30-1000 RV	RW1.22 - CJV Document Processing	5	5	24-Jan-18	30-Jan-18	301	II RW 1.22 - CJV Document Processing
GW1.22.1260 RW1.23 - Josephine to Cover Soul G1.23.10-1000 RV G1.23.10-1010 RV G1.23.10-1020 RV G1.23.10-1030 RV G1.23.10-1050 RV G1.23.10-1060 RV G1.23.20-1000 RV G1.23.20-1010 RV G1.23.20-1000 RV G1.23.20-1040 RV G1.23.20-1050 RV G1.23.20-1050 RV G1.23.20-1050 RV G1.23.20-1060 RV G1.23.20-1060 RV G1.23.20-1060 RV G1.23.20-1070 RV G1.23.20-1080 RV G1.23.20-1090 RV G1.23.20-1090 RV G1.23.20-1100 RV G1.23.30-1000 RV G1.23.30-1000 RV	RW1.22 - Submit Final Foundation Report to CDOT	0	0	2.000	30-Jan-18	301	◆ RW1.22 - Submit Final Foundation Report to CDOT
G1.23.10-1000 RV G1.23.10-1010 RV G1.23.10-1020 RV G1.23.10-1030 RV G1.23.10-1030 RV G1.23.10-1050 RV G1.23.10-1060 RV G1.23.10-1060 RV G1.23.20-1000 RV G1.23.20-1010 RV G1.23.20-1050 RV G1.23.20-1050 RV G1.23.20-1050 RV G1.23.20-1050 RV G1.23.20-1060 RV G1.23.20-1060 RV G1.23.20-1080 RV G1.23.20-1090 RV G1.23.20-1090 RV G1.23.20-1100 RV G1.23.20-1100 RV G1.23.30-1000 RV G1.23.30-1000 RV	RW1.22 - CDOT Review / Acceptance	10	10	31-Jan-18	13-Feb-18	301	□ RW1.22 + CDOT Review //Acceptance
G1.23.10-1000 RV G1.23.10-1010 RV G1.23.10-1020 RV G1.23.10-1030 RV G1.23.10-1040 RV G1.23.10-1050 RV G1.23.10-1060 RV G1.23.20-1000 RV G1.23.20-1010 RV G1.23.20-1050 RV G1.23.20-1050 RV G1.23.20-1060 RV G1.23.20-1060 RV G1.23.20-1060 RV G1.23.20-1060 RV G1.23.20-1070 RV G1.23.20-1080 RV G1.23.20-1090 RV G1.23.20-1100 RV G1.23.20-1100 RV G1.23.30-1000 RV G1.23.30-1000 RV	·					301	B RW122+ CDOT Review /Acceptance
G1.23.10-1010 RV G1.23.10-1020 RV G1.23.10-1030 RV G1.23.10-1040 RV G1.23.10-1050 RV G1.23.10-1060 RV G1.23.20-1000 RV G1.23.20-1010 RV G1.23.20-1050 RV G1.23.20-1050 RV G1.23.20-1050 RV G1.23.20-1060 RV G1.23.20-1060 RV G1.23.20-1080 RV G1.23.20-1090 RV G1.23.20-1090 RV G1.23.20-1100 RV G1.23.30-1000 RV G1.23.30-1000 RV		116	116	29-Aug-17	13-Feb-18		
G1.23.10-1020 RV G1.23.10-1030 RV G1.23.10-1040 RV G1.23.10-1050 RV G1.23.10-1060 RV G1.23.20-1000 RV G1.23.20-1010 RV G1.23.20-1040 RV G1.23.20-1050 RV G1.23.20-1050 RV G1.23.20-1060 RV G1.23.20-1060 RV G1.23.20-1070 RV G1.23.20-1080 RV G1.23.20-1090 RV G1.23.20-1100 RV G1.23.20-1100 RV G1.23.30-1000 RV G1.23.30-1000 RV	RW1.23 - Geotech Fieldwork / Lab Analysis	45	45	29-Aug-17	31-Oct-17	301	RW1.23 - Geotech Fieldwork / Lab Analysis
G1.23.10-1030 RV G1.23.10-1040 RV G1.23.10-1050 RV G1.23.10-1060 RV G1.23.20-1000 RV G1.23.20-1010 RV G1.23.20-1050 RV G1.23.20-1050 RV G1.23.20-1050 RV G1.23.20-1060 RV G1.23.20-1060 RV G1.23.20-1070 RV G1.23.20-1080 RV G1.23.20-1090 RV G1.23.20-1100 RV G1.23.20-1100 RV G1.23.30-1000 RV G1.23.30-1010 RV	RW1.23 - Encroachment Permit	10	10	29-Aug-17	12-Sep-17	301	□ RW1.23 - Ericroachment Permit
G1.23.10-1040 RV G1.23.10-1050 RV G1.23.10-1060 RV G1.23.20-1000 RV G1.23.20-1010 RV G1.23.20-1050 RV G1.23.20-1050 RV G1.23.20-1050 RV G1.23.20-1060 RV G1.23.20-1060 RV G1.23.20-1070 RV G1.23.20-1080 RV G1.23.20-1090 RV G1.23.20-1100 RV G1.23.30-1000 RV G1.23.30-1000 RV	RW1.23 - Utility Clearance	10	10	29-Aug-17	12-Sep-17	301	□ RW1.23 + Utility Clearance:
G1.23.10-1050 RV G1.23.10-1060 RV G1.23.20-1000 RV G1.23.20-1010 RV G1.23.20-1040 RV G1.23.20-1050 RV G1.23.20-1060 RV G1.23.20-1060 RV G1.23.20-1070 RV G1.23.20-1080 RV G1.23.20-1090 RV G1.23.20-1090 RV G1.23.20-1100 RV G1.23.30-1000 RV G1.23.30-1010 RV G1.23.30-1010 RV	RW1.23 - Field Exploration	10	10	13-Sep-17	26-Sep-17	301	II RW11:23:- Field Exploration
G1.23.10-1060 RV G1.23.20-1000 RV G1.23.20-1010 RV G1.23.20-1040 RV G1.23.20-1050 RV G1.23.20-1060 RV G1.23.20-1060 RV G1.23.20-1070 RV G1.23.20-1080 RV G1.23.20-1090 RV G1.23.20-1100 RV G1.23.30-1000 RV G1.23.30-1000 RV	RW1.23 - Lab Testing	20	20	20-Sep-17	17-Oct-17	301	📮 RW1 23 - Ļab Testing
G1.23.20-1000 RV G1.23.20-1010 RV G1.23.20-1040 RV G1.23.20-1050 RV G1.23.20-1060 RV G1.23.20-1070 RV G1.23.20-1080 RV G1.23.20-1090 RV G1.23.20-1100 RV G1.23.30-1000 RV G1.23.30-1010 RV G1.23.30-1010 RV	RW1.23 - Analysis	20	20	04-Oct-17	31-Oct-17	301	□ RW1.23 - Analysis
G1.23.20-1000 RV G1.23.20-1010 RV G1.23.20-1040 RV G1.23.20-1050 RV G1.23.20-1060 RV G1.23.20-1070 RV G1.23.20-1080 RV G1.23.20-1090 RV G1.23.20-1100 RV G1.23.30-1000 RV G1.23.30-1000 RV	RW1.23 - Prepare Geotechnical Tech Memo	5	5	11-Oct-17	17-Oct-17	322	II. RW:1.23 - Prepare Gegtechnical Tech Memo
G1.23.20-1010 RV G1.23.20-1040 RV G1.23.20-1050 RV G1.23.20-1060 RV G1.23.20-1080 RV G1.23.20-1090 RV G1.23.20-1090 RV G1.23.30-1000 RV G1.23.30-1000 RV G1.23.30-1010 RV	RW1.23 - Foundation Report	76	76	25-Oct-17	13-Feb-18	301	RW1.23 ÷ Foundation Report
G1.23.20-1040 RV G1.23.20-1050 RV G1.23.20-1060 RV G1.23.20-1070 RV G1.23.20-1080 RV G1.23.20-1090 RV G1.23.20-1100 RV G1.23.30-1000 RV G1.23.30-1010 RV G1.23.30-1010 RV	RW1.23 - Prepare Preliminary Draft Foundation Report	15	15	25-Oct-17	14-Nov-17	301	□ RW1.23 + Prepare Preliminary Draft Foundation Report
G1.23.20-1050 RV G1.23.20-1060 RV G1.23.20-1070 RV G1.23.20-1080 RV G1.23.20-1090 RV G1.23.20-1100 RV G1.23.30-1000 RV G1.23.30-1010 RV G1.23.30-1040 RV	RW1.23 - QC / CJV / Interdiscipline	5	5	15-Nov-17	21-Nov-17	301	II RW1;23 - QC:/ CJV / Interdiscipline
G1.23.20-1060 RV G1.23.20-1070 RV G1.23.20-1080 RV G1.23.20-1090 RV G1.23.20-1100 RV G1.23.30-1000 RV G1.23.30-1010 RV G1.23.30-1010 RV	RW1.23 - Finalize Draft Foundation Report	6	6	22-Nov-17	01-Dec-17	301	RW1.23 - Finalize Draft Foundation Report
G1.23.20-1070 RV G1.23.20-1080 RV G1.23.20-1090 RV G1.23.20-1100 RV G1.23.30-1000 RV G1.23.30-1010 RV G1.23.30-1040 RV	·	0	-	ZZ-110V-17			♦ RW1.23 - Submit Draft:Foundation Report to CJV
G1.23.20-1080 RV G1.23.20-1090 RV G1.23.20-1100 RV G1.23.30-1000 RV G1.23.30-1010 RV G1.23.30-1040 RV	RW1.23 - Submit Draft Foundation Report to CJV	0	0	04.0	01-Dec-17	301	
G1.23.20-1090 RV G1.23.20-1100 RV G1.23.30-1000 RV G1.23.30-1010 RV G1.23.30-1040 RV	RW1.23 - CJV Document Processing	5	5	04-Dec-17	08-Dec-17	301	1 RW1.23 - CJV Document Processing
G1.23.20-1100 RV G1.23.30-1000 RV G1.23.30-1010 RV G1.23.30-1040 RV	RW1.23 - Submit Draft Foundation Report to CDOT	0	0		08-Dec-17	301	♦ RW1.23 - Submit Draft Foundation Report to CDOT
G1.23.30-1000 RV G1.23.30-1010 RV G1.23.30-1040 RV	RW1.23 - CDOT Review - Draft Fdn. Report	14	14	11-Dec-17	29-Dec-17	301	□ RW1.23-CDOTReview - Draft Fdn. Report
G1.23.30-1010 RV G1.23.30-1040 RV	RW1.23 - Comment Resolution Meeting (Optional)	1	1	02-Jan-18	02-Jan-18	301	RW1.23 - Comment;Resolution Meeting (Optional)
G1.23.30-1040 RV	RW1.23 - Address CDOT Comments	5	5	03-Jan-18	09-Jan-18	301	J : RW1.23 - Address CDOT Comments
	RW1.23 - Finalize Foundation Report	5	5	10-Jan-18	16-Jan-18	301	II: RW:1:23 - Finalize: Foundation: Report
	RW1.23 - QC / CJV / Interdiscipline	5	5	17-Jan-18	23-Jan-18	301	II: RW1:23:- QC://CJV / Interdiscipline
■ G1.23.30-1050 RV	RW1.23 - Submit Final Foundation Report to CJV	0	0		23-Jan-18	301	♦ RW1,23:- Submit Final Foundation Report to CJV
	RW1.23 - CJV Document Processing	5	5	24-Jan-18	30-Jan-18	301	II RW1.23 - CJV Document Processing
	RW1.23 - Submit Final Foundation Report to CDOT	0	0	_ : 50.1 10	30-Jan-18	301	♦ RW 1.23 - Submit Final Foundation Report to CDOT
	RW1.23 - CDOT Review / Acceptance	10	10	31-Jan-18	13-Feb-18	301	□ RW1.23 - CDOT Review //Acceptance
	·						
RW1.24 - Josephine to Cover Nor		115	115	29-Aug-17	12-Feb-18	302	<u> </u>
	RW1.24 - Geotech Fieldwork / Lab Analysis	45	45	29-Aug-17	31-Oct-17	303	
	RW1.24 - Encroachment Permit	10	10	29-Aug-17	12-Sep-17	303	Ⅱ
G1.24.10-1020 RV	RW1.24 - Utility Clearance	10	10	29-Aug-17	12-Sep-17	303	□ RW1.24 - Utility Clearance:
Remaining Level of Effort Remain	emaining Work		ITD	A 1 70			A Control 70
· ·	itical Remaining Work	CEN	NIK	AL 70			Central 70

♦ Milestone

Page 22 of 399 TASK filter: All Activities





ID	Activity Name	Orgl Dur	Rem Dur	Start	Finish	Total	0017 0010 0010 0000 0001 0000 0000
						Float 201	017 2018 2019 2020 2021 2022 2023 202
G1.24.10-1030	RW1.24 - Field Exploration	10	10	13-Sep-17	26-Sep-17	303	II, RW1,24 - Field Exploration
G1.24.10-1040	RW1.24 - Lab Testing	20	20	20-Sep-17	17-Oct-17	303	□ RWi1:24 - Lab/Testing
G1.24.10-1050	RW1.24 - Analysis	20	20	04-Oct-17	31-Oct-17	303	□ RW1.24 - Ahalysis
G1.24.10-1060	RW1.24 - Prepare Geotechnical Tech Memo	5	5	11-Oct-17	17-Oct-17	319	II RW1:24 - Prepare Geotechnidal Tech Memo
G1.24.20-1000	RW1.24 - Foundation Report	75	75	25-Oct-17	12-Feb-18	302	RW1.24 - Foundation Report
G1.24.20-1010	RW1.24 - Prepare Preliminary Draft Foundation Report	15	15	25-Oct-17	14-Nov-17	303	🔲 RW1.24 - Prepare Preliminary, Draft Foundation, Report
G1.24.20-1040	RW1.24 - QC / CJV / Interdiscipline	5	5	15-Nov-17	21-Nov-17	303	II: RW1:24 - QC:/CJV / Interdiscipline
G1.24.20-1050	RW1.24 - Finalize Draft Foundation Report	6	6	22-Nov-17	01-Dec-17	303	□ RW1.24 - Finalize Draft Foundation Report
	·	0	0	22-1100-17		303	♦ RW1.24 - Submit Draft Foundation Report to CJV
G1.24.20-1060	RW1.24 - Submit Draft Foundation Report to CJV	-		04 D 17	01-Dec-17		
G1.24.20-1070	RW1.24 - CJV Document Processing	5	5	04-Dec-17	08-Dec-17	303	II RW1.24 - CJV Document Processing
G1.24.20-1080	RW1.24 - Submit Draft Foundation Report to CDOT	0	0	100 17	11-Dec-17	302	♦ RW1.24 - Submit Draft Foundation Report to CDOT
G1.24.20-1090	RW1.24 - CDOT Review - Draft Fdn. Report	13	13	12-Dec-17	29-Dec-17	302	☐ RW1.24;-CDOT;Review - Draft Fdn. Report:
G1.24.20-1100	RW1.24 - Comment Resolution Meeting (Optional)	1	1	02-Jan-18	02-Jan-18	302	I RW1.24 - Comment Resolution Meeting (Optional)
G1.24.30-1000	RW1.24 - Address CDOT Comments	5	5	03-Jan-18	09-Jan-18	302	1 RW1.24 - Address CDOT Comments
G1.24.30-1010	RW1.24 - Finalize Foundation Report	5	5	10-Jan-18	16-Jan-18	302	I RW1 24 - Finalize Foundation Report
■ G1.24.30-1040	RW1.24 - QC / CJV / Interdiscipline	5	5	17-Jan-18	23-Jan-18	302	II; RW1.24-QC/CJV / Interdiscipline
■ G1.24.30-1050	RW1.24 - Submit Final Foundation Report to CJV	0	0		23-Jan-18	302	♦ RW1:24 - Submit:Final Foundation Report to CJV
G1.24.30-1060	RW1.24 - CJV Document Processing	4	4	24-Jan-18	29-Jan-18	302	I RW1.24 - CJV Dodument Processing
G1.24.30-1070	RW1.24 - Submit Final Foundation Report to CDOT	0	0		29-Jan-18	302	◆ RW1.24 - Submit Final Foundation Report to CDOT
G1.24.30-1080	RW1.24 - CDOT Review / Acceptance	10	10	30-Jan-18	12-Feb-18	302	D RW1.24 - CDOT Review //Acceptance
RW1.25 - Clayton Street	·	116	116	29-Aug-17	13-Feb-18	301	
■ GW1.25.1000	RW1.25 - Geotech Fieldwork / Lab Analysis	45	45	29-Aug-17	31-Oct-17	301	RW1.25 - 'Geotech' Fieldwork' / 'Lab Analysis'
GW1.25.1000 GW1.25.1010	RW1.25 - Geoleci Hieldwork / Lab Arialysis	10	10	29-Aug-17 29-Aug-17	12-Sep-17	301	RW1.25 - Utility Clearance:
	·						
GW1.25.1020	RW1.25 - Encroachment Permit	10	10	29-Aug-17	12-Sep-17	301	D RW1.25 - Encroachment Permit
■ GW1.25.1030	RW1.25 - Field Exploration	10	10	13-Sep-17	26-Sep-17	301	III RW1.25 - Field Exploration
■ GW1.25.1040	RW1.25 - Lab Testing	20	20	20-Sep-17	17-Oct-17	301	□ RW,1,25 - Lab,Testing
■ GW1.25.1050	RW1.25 - Analysis	20	20	04-Oct-17	31-Oct-17	301	RW1.25 - Analysis
GW1.25.1060	RW1.25 - Prepare Geotechnical Tech Memo	5	5	11-Oct-17	17-Oct-17	377	II RW:1:25 - Prepare Geotechnical Tech Memo
■ GW1.25.1070	RW1.25 - Foundation Report	76	76	25-Oct-17	13-Feb-18	301	RW1.25 - Foundation Report
■ GW1.25.1080	RW1.25 - Prepare Preliminary Draft Foundation Report	15	15	25-Oct-17	14-Nov-17	301	RW1.25 - Prepare Preliminary Draff Foundation Report
■ GW1.25.1090	RW1.25 - QC / CJV / Interdiscipline	5	5	15-Nov-17	21-Nov-17	301	II. RW1;25 - QC/CJV / Interdiscipline
GW1.25.1120	RW1.25 - Finalize Draft Foundation Report	6	6	22-Nov-17	01-Dec-17	301	0 RW1.25 - Finalize Draft: Foundation Report:
GW1.25.1130	RW1.25 - Submit Draft Foundation Report to CJV	0	0	LL HOV 17	01-Dec-17	301	◆ RW1.25 - Submit Draft Foundation Report to CJV
GW1.25.1140	RW1.25 - CJV Document Processing	5	5	04-Dec-17	08-Dec-17	301	■ RW1.25 - C.W Document Processing
		0	0	04-Dec-17			
GW1.25.1150	RW1.25 - Submit Draft Foundation Report to CDOT	-			08-Dec-17	301	♦ RW1.25 - Submit Draft Foundation Report to CDOT
GW1.25.1160	RW1.25 - CDOT Review - Draft Fdn. Report	14	14	11-Dec-17	29-Dec-17	301	□ RW1.25; CDOT Review - Draft Fdn. Report:
■ GW1.25.1170	RW1.25 - Comment Resolution Meeting (Optional)	1	1	02-Jan-18	02-Jan-18	301	I :RW1.25 -: Comment: Resolution Meeting (Optional)
■ GW1.25.1180	RW1.25 - Address CDOT Comments	5	5	03-Jan-18	09-Jan-18	301	1 RW1.25 - Address CDOT Comments
■ GW1.25.1190	RW1.25 - Finalize Foundation Report	5	5	10-Jan-18	16-Jan-18	301	I RW:1.25 - Finalize Foundation Report
■ GW1.25.1200	RW1.25 - QC / CJV / Interdiscipline	5	5	17-Jan-18	23-Jan-18	301	II, RW1,25,-QC/C/V/ / Interdiscipline
■ GW1.25.1230	RW1.25 - Submit Final Foundation Report to CJV	0	0		23-Jan-18	301	◆ RW1:25:- Submit:Final Foundation:Report to CJV
■ GW1.25.1240	RW1.25 - CJV Document Processing	5	5	24-Jan-18	30-Jan-18	301	
GW1.25.1250	RW1.25 - Submit Final Foundation Report to CDOT	0	0		30-Jan-18	301	♦ RW1.25 - Submit Final Foundation Report to CDOT
GW1.25.1260	RW1.25 - CDOT Review / Acceptance	10	10	31-Jan-18	13-Feb-18	301	□ RW1.25 - CDOT Review //Acceptance
RW1.26 - Clayton Street	· ·	116	116	29-Aug-17	13-Feb-18	301	B 1117.44 9591 19101 7 400 1010
	RW1.26 - Geotech Fieldwork / Lab Analysis					11-4-	RW 1.26 - 'Geotech' Fieldwork' / Lab Analysis
GW1.22.2100	·	45	45	29-Aug-17	31-Oct-17	301	
GW1.22.2330	RW1.26 - Utility Clearance	10	10	29-Aug-17	12-Sep-17	301	□ : RW1.26 ÷ Utility Clearance:
■ GW1.22.2340	RW1.26 - Encroachment Permit	10	10	29-Aug-17	12-Sep-17	301	□ RW1.26 - Ericroachment/Permit
■ GW1.22.2320	RW1.26 - Field Exploration	10	10	13-Sep-17	26-Sep-17	301	II RW1.26 Field Exploration
■ GW1.22.2310	RW1.26 - Lab Testing	20	20	20-Sep-17	17-Oct-17	301	□ RW1,26 - Lab Testing
■ GW1.22.2110	RW1.26 - Analysis	20	20	04-Oct-17	31-Oct-17	301	☐ RW1.26 - Analysis
■ GW1.22.2080	RW1.26 - Prepare Geotechnical Tech Memo	5	5	11-Oct-17	17-Oct-17	323	II RW:1:26 - Prepare Gedtechnical Tech Memo
■ GW1.22.2090	RW1.26 - Foundation Report	76	76	25-Oct-17	13-Feb-18	301	RW1.26 - Foundation Report
■ GW1.22.2300	RW1.26 - Prepare Preliminary Draft Foundation Report	15	15	25-Oct-17	14-Nov-17	301	RW1.26 - Prepare Preliminary Draft Foundation Report
■ GW1.22.2270	RW1.26 - QC / CJV / Interdiscipline	5	5	15-Nov-17	21-Nov-17	301	II RW1:26 - QC/ CUV / Interdiscipline
GW1.22.2260	RW1.26 - Finalize Draft Foundation Report	6	6	22-Nov-17	01-Dec-17	301	RW1.26 - Finalize Draft Foundation Report:
GW1.22.2250	RW1.26 - Submit Draft Foundation Report to CJV	0	0	1107 17	01-Dec-17	301	♦ RW1.26 - Submit Draft: Foundation Report to CJV
	·	5	5	04 Dec 17		301	
GW1.22.2220	RW1.26 - CJV Document Processing	-		04-Dec-17	08-Dec-17		1 RW1.26 - C.W Document Processing
	·	-					
	·	14	14			11-11	
■ GW1.22.2230	RW1.26 - Comment Resolution Meeting (Optional)	1	1	02-Jan-18	02-Jan-18	301	I :RW1.26 - Comment;Resolution Meeting (Optional)
GW1.22.2210 GW1.22.2240 GW1.22.2230 Remaining Level of Effort Actual Level of Effort	RW1.26 - Submit Draft Foundation Report to CDOT RW1.26 - CDOT Review - Draft Fdn. Report RW1.26 - Comment Resolution Meeting (Optional) Remaining Work Critical Remaining Work	0 14 1	0 14 1	11-Dec-17 02-Jan-18	08-Dec-17 29-Dec-17 02-Jan-18	301 301 301	RW1.26 - Submit Draft Foundation Report to CPOT RW1.26 - CDOT Review - Draft Fdn. Report RW1.26 - Comment Resolution Meeting (Optional) Front Range Central 70

◆ Milestone

Page 23 of 399 TASK filter: All Activities





tivity ID	Activity Name	Orgl Dur Re	em Dur Start	Finish	Total	2010 2010 2010	20 2021 2022	2023 2024
					Float 20	2018 2019 202 2019 202	20 2021 2022 JI SI I JI I J J J A I J J A J J J A I	2023 2024 J J J J J J J A
■ GW1.22.2200	RW1.26 - Address CDOT Comments	5	5 03-Jan-18	09-Jan-18	301	# RW1.26 - Address CDOT Comments		1 1 1 1 1 1 1 1 1 1 1 1 1 1 1 1 1 1 1 1
■ GW1.22.2160	RW1.26 - Finalize Foundation Report	5	5 10-Jan-18	16-Jan-18	301	I: RW1.26 - Finalize Foundation Report		
■ GW1.22.2170	RW1.26 - QC / CJV / Interdiscipline	5	5 17-Jan-18	23-Jan-18	301	RW1:26:- QC://CUV / Interdiscipline		
■ GW1.22.2150	RW1.26 - Submit Final Foundation Report to CJV	0	0	23-Jan-18	301	◆ RW1.26 - Submit Final Foundation Report to CJV		
■ GW1.22.2130	RW1.26 - CJV Document Processing	5	5 24-Jan-18	30-Jan-18	301	RW1.26 - CJV Document Processing		1
GW1.22.2120	RW1.26 - Submit Final Foundation Report to CDOT	0	0	30-Jan-18	301	RW 1, 26 - Submit Final Foundation Report to CDC	Э́Т	
GW1.22.2140	RW1.26 - CDOT Review / Acceptance	10	10 31-Jan-18	13-Feb-18	301	RW1.26 + CDOT Review / Acceptance		
RW1.27 - West of Milwa	·		116 29-Aug-17	13-Feb-18	301			
GW1.27.1000	RW1.27 - Geotech Fieldwork / Lab Analysis		45 29-Aug-17		301	RW1.27 - Geotech Fieldwork / Lab Analysis		
GW1.27.1010	RW1.27 - Utility Clearance	10	10 29-Aug-17		301	☐ RW1.27 - Utility Clearance		
GW1.27.1020	RW1.27 - Encroachment Permit	10	10 29-Aug-17		301	RW1.27 - Encroachment Permit		
GW1.27.1030	RW1.27 - Field Exploration	10	10 13-Sep-17	26-Sep-17	301	II RW1.27: Field Exploration		
GW1.27.1040	RW1.27 - Lab Testing	20	20 20-Sep-17	17-Oct-17	301	RW:1:27 - Lab Testing		
GW1.27.1050	RW1.27 - Analysis		20 04-Oct-17	31-Oct-17	301	☐ RW1.27 - Analysis		
GW1.27.1060	RW1.27 - Prepare Geotechnical Tech Memo	5	5 11-Oct-17	17-Oct-17	322	I RW:1:27 - Prepare Geotechnical Tech Memo		1-
GW1.27.1000	RW1.27 - Foundation Report	76	76 25-Oct-17	13-Feb-18	301	RW1.27 + Foundation Report		
GW1.27.1070	RW1.27 - Prepare Preliminary Draft Foundation Report	15	15 25-Oct-17	14-Nov-17	301	RW1.27 + Prepare Preliminary Draft Foundation Repo		
GW1.27.1080	RW1.27 - QC / CJV / Interdiscipline	5	5 15-Nov-17	21-Nov-17	301	RW1.27 - Q/C//CJV / Interdiscipline	16	
	RW1.27 - Finalize Draft Foundation Report	6			301	RW1.27 - Finalize Draft Foundation Report		
GW1.27.1120	·							
GW1.27.1130	RW1.27 - Submit Draft Foundation Report to CJV	0	0 04 Dec 17	01-Dec-17	301	◆ RW1.27 - Submit Draft Foundation Report to CJV		
GW1.27.1140	RW1.27 - CJV Document Processing	5	5 04-Dec-17	_	301	RW1.27 - CJV Document Processing		
GW1.27.1150	RW1.27 - Submit Draft Foundation Report to CDOT	0	0	08-Dec-17	301	♦ RW1.27 - Submit Draft Foundation Report to CDOT		
GW1.27.1160	RW1.27 - CDOT Review - Draft Fdn. Report	14	14 11-Dec-17	_	301	RW1.27 - CDOT Review - Draft Fdn. Report		
GW1.27.1170	RW1.27 - Comment Resolution Meeting (Optional)	1	1 02-Jan-18	02-Jan-18	301	RW1.27 - Comment Resolution Meeting (Optional)		
GW1.27.1180	RW1.27 - Address CDOT Comments	5	5 03-Jan-18	_	301	I RW1.27 - Address CDOT Comments		
GW1.27.1190	RW1.27 - Finalize Foundation Report	5	5 10-Jan-18	16-Jan-18	301	I RW1.27 - Finalize Foundation Report		
GW1.27.1200	RW1.27 - QC / CJV / Interdiscipline	5	5 17-Jan-18		301	II: RW1:27 - QC://CJV / Interdiscipline		
GW1.27.1230	RW1.27 - Submit Final Foundation Report to CJV	0	0	23-Jan-18	301	RW1127 - Submit Final Foundation Report to CJV		
GW1.27.1240	RW1.27 - CJV Document Processing	5	5 24-Jan-18		301	RW1.27 - CJV Document Processing		
■ GW1.27.1250	RW1.27 - Submit Final Foundation Report to CDOT	0	0	30-Jan-18	301	♦ RW1.27 - Submit Final Foundation Report to CDC	Э Т ; ; ; ; ; ; ; ; ; ; ; ; ; ; ; ; ; ; ;	
GW1.27.1260	RW1.27 - CDOT Review / Acceptance	10	10 31-Jan-18		301	RW1.27 + CDOT Review / Acceptance		
RW1.27A - East of Milw	a ukee South	116	116 29-Aug-17	13-Feb-18	301			
■ GW1.27A.1000	RW1.27A - Geotech Fieldwork / Lab Analysis	45	45 29-Aug-17	31-Oct-17	301	RW1.27A-Geotech Fieldwork / Lab Ahalysis		
<u></u> GW1.27A.1010	RW1.27A - Utility Clearance	10	10 29-Aug-17	12-Sep-17	301	□ RW1.27A -Utility Clearance		
GW1.27A.1020	RW1.27A - Encroachment Permit	10	10 29-Aug-17	12-Sep-17	301	□ RW1.27A -Encroachment Permit		
<u></u> GW1.27A.1030	RW1.27A - Field Exploration	10	10 13-Sep-17	26-Sep-17	301	II RW1:27A:Field Exploration		
■ GW1.27A.1040	RW1.27A - Lab Testing	20	20 20-Sep-17	17-Oct-17	301	RW:1.27A -Lab Testing		
■ GW1.27A.1050	RW1.27A - Analysis	20	20 04-Oct-17	31-Oct-17	301	RW1.27A-Analysis		
■ GW1.27A.1060	RW1.27A - Prepare Geotechnical Tech Memo	5	5 11-Oct-17	17-Oct-17	318	I RW1.27A - Prepare Geotechnical Tech Memo		
■ GW1.27A.1070	RW1.27A - Foundation Report	76	76 25-Oct-17	13-Feb-18	301	RW1.27A-Foundation Report		
■ GW1.27A.1080	RW1.27A - Prepare Preliminary Draft Foundation Report	15	15 25-Oct-17	14-Nov-17	301	RW1.27A - Prepare Preliminary Draft Foundation Repo	ort: : : : : : : : : : : : : : : : : : :	
■ GW1.27A.1090	RW1.27A -QC / CJV / Interdiscipline	5	5 15-Nov-17	21-Nov-17	301	RW1.27A+QC / CJV / Interdiscipline		
■ GW1.27A.1120	RW1.27A-Finalize Draft Foundation Report	6	6 22-Nov-17	01-Dec-17	301	RW1.27A:-Finalize Draft Foundation Report		
■ GW1.27A.1130	RW1.27A - Submit Draft Foundation Report to CJV	0	0	01-Dec-17	301	◆ RW1.27A-Submit Draft Foundation Report to CJV		
■ GW1.27A.1140	RW1.27A - CJV Document Processing	5	5 04-Dec-17	08-Dec-17	301	■ RW1.27A -CJV Document Processing		
■ GW1.27A.1150	RW1.27A - Submit Draft Foundation Report to CDOT	0	0	08-Dec-17	301	RW1.27A - Submit Draft Foundation Report to CDOT		
■ GW1.27A.1160	RW1.27A - CDOT Review - Draft Fdn. Report	14	14 11-Dec-17	29-Dec-17	301	RW1.27A- CDOT Review - Draft Fdn. Report		
■ GW1.27A.1170	RW1.27A - Comment Resolution Meeting (Optional)	1	1 02-Jan-18	02-Jan-18	301	I RW1.27A-Comment Resolution Meeting (Optional)	, ; ; ; ; ; ; ; ; ; ; ; ; ; ; ; ; ; ; ;	
■ GW1.27A.1180	RW1.27A -Address CDOT Comments	5	5 03-Jan-18	09-Jan-18	301	RW1.27A - Address CDOT Comments		
GW1.27A.1190	RW1.27A - Finalize Foundation Report	5	5 10-Jan-18	16-Jan-18	301	I RW1.27A Finalize Foundation Report		
GW1.27A.1200	RW1.27A -QC / CJV / Interdiscipline	5	5 17-Jan-18	23-Jan-18	301	I RW1.27A+QC/CJV/Interdiscipline		
GW1.27A.1230	RW1.27A - Submit Final Foundation Report to CJV	0	0	23-Jan-18	301	◆ RW1:27A Submit Final Foundation Report to CJV	/: : : : : : : : : : : : : : : : : : :	
GW1.27A.1240	RW1.27A - CJV Document Processing	5	5 24-Jan-18		301	RW1.27A-CJV Document Processing		
GW1.27A.1250	RW1.27A -Submit Final Foundation Report to CDOT	0	0	30-Jan-18	301	◆ RW1.27A-Submit Final Foundation Report to CD	, фт : : : : : : : : : : : : : : : : : :	1::::::::::::::::::::::::::::::::::::::
GW1.27A.1260	RW1.27A - CDOT Review / Approval	10	10 31-Jan-18	13-Feb-18	301	RW1.27A-CDOT Review / Approval	~	1-
RW1.28 - East of Milwar			116 29-Aug-17	13-Feb-18	301	, , , , , , , , , , , , , , , , , , ,		
■ GW1.28.1000	RW1.28 - Geotech Fieldwork / Lab Analysis		45 29-Aug-17		301	RW1.28 - Geotech Fieldwork / Lab Analysis		
GW1.28.1000 GW1.28.1010		10			301			
	RW1.28 - Utility Clearance RW1.28 - Encroachment Permit			· ·		RW1.28 - Utility Clearance		
GW1.28.1020		10	10 29-Aug-17	· · · · · · · · · · · · · · · · · · ·	301	RW1.28 - Encroachment Permit		1-
GW1.28.1030	RW1.28 - Field Exploration	10	10 13-Sep-17	26-Sep-17	301	□ RW1:28 - Field Exploration		
GW1.28.1040	RW1.28 - Lab Testing	20	20 20-Sep-17	17-Oct-17	301	RW:1;28 - Lab:Testing	<u></u>	<u> 1 : : : : : : : : : : : : : : : : : : </u>
Remaining Level of Effort	Remaining Work	OFNIT	TDAL 70				A coor Control 70	
Actual Level of Effort	Critical Remaining Work	CEN	TRAL 70				Central 70	

Actual Level of Effort Actual Work

Critical Remaining Work Milestone

Page 24 of 399 TASK filter: All Activities





— OWI 00 1050						2017 2018 2019 2020 2021 2022 2023
— OM4 00 40E0						
■ GW1.28.1050	RW1.28 - Analysis	20 20	04-Oct-17	31-Oct-17	301	☐ :RW1.28 - Analysis
■ GW1.28.1060	RW1.28 - Prepare Geotechnical Tech Memo	5 5	11-Oct-17	17-Oct-17	322	:IL: RW:1:28 - Prepare Gedtechnical Tech Memα
■ GW1.28.1070	RW1.28 - Foundation Report	76 76	25-Oct-17	13-Feb-18	301	RW1.28 - Foundation Report
■ GW1.28.1080	RW1.28 - Prepare Preliminary Draft Foundation Report	15 15	25-Oct-17	14-Nov-17	301	□ RW1.28 : Preparé Preliminary Draft Foundation Report
■ GW1.28.1090	RW1.28 - QC / CJV / Interdiscipline	5 5	15-Nov-17	21-Nov-17	301	II; RW1;28 - QC/CJV / Interdiscipline
■ GW1.28.1120	RW1.28 - Finalize Draft Foundation Report	6 6	22-Nov-17	01-Dec-17	301	RW1.28 - Finalize Draft Foundation Report
■ GW1.28.1130	RW1.28 - Submit Draft Foundation Report to CJV	0 0		01-Dec-17	301	♦ RW1.28 - Submit Draft:Foundation Report to CJV
GW1.28.1140	RW1.28 - CJV Document Processing	5 5	04-Dec-17	08-Dec-17	301	1 RW1.28 - CJV Document Processing
GW1.28.1150	RW1.28 - Submit Draft Foundation Report to CDOT	0 0	01 200 17	08-Dec-17	301	RW1.28 - Submit Draft Foundation Report to CDOT
	RW1.28 - CDOT Review - Draft Fdn. Report	14 14	11-Dec-17	29-Dec-17	301	□ RW1.28 - CDOT Review - Draft Fdn. Report
GW1.28.1160	'					l :
GW1.28.1170	RW1.28 - Comment Resolution Meeting (Optional)	1 1	02-Jan-18	02-Jan-18	301	I RW1.28 - Comment Resolution Meeting (Optional)
■ GW1.28.1180	RW1.28 - Address CDOT Comments	5 5	03-Jan-18	09-Jan-18	301	I RW1.28 - Address CDOT Comments
■ GW1.28.1190	RW1.28 - Finalize Foundation Report	5 5	10-Jan-18	16-Jan-18	301	II RW1.28 - Finalize Foundation Report
■ GW1.28.1200	RW1.28 - QC / CJV / Interdiscipline	5 5	17-Jan-18	23-Jan-18	301	II RW1:28- QC/ CJV / Interdiscipline
■ GW1.28.1230	RW1.28 - Submit Final Foundation Report to CJV	0 0		23-Jan-18	301	♦ RW1;28:- Submit;Final Foundation Report to CJV
■ GW1.28.1240	RW1.28 - CJV Document Processing	5 5	24-Jan-18	30-Jan-18	301	I RW 1.28 - QJV Document Processing
■ GW1.28.1250	RW1.28 - Submit Final Foundation Report to CDOT	0 0		30-Jan-18	301	♦ RW1.28 - Submit Final Foundation Report to CDOT
■ GW1.28.1260	RW1.28 - CDOT Review / Acceptance	10 10	31-Jan-18	13-Feb-18	301	RW1.28 - CDOT Review // Acceptance
RW1.29 - Eastbound of	f-ramp to Steel	116 116	29-Aug-17	13-Feb-18	301	
■ GW1.29.1000	RW1.29 - Geotech Fieldwork / Lab Analysis	45 45	29-Aug-17	31-Oct-17	301	RW1.29 - Geotech Fieldwork / Lab Analysis
GW1.29.1010	RW1.29 - Utility Clearance	10 10	29-Aug-17	12-Sep-17	301	□ RW1.29 - Utility Clearance
	RW1.29 - Encroachment Permit	10 10	29-Aug-17	12-Sep-17	301	□ RW1.29 + Ericroachiment: Permit:
GW1.29.1020				-		
GW1.29.1030	RW1.29 - Field Exploration	10 10	13-Sep-17	26-Sep-17	301	
■ GW1.29.1040	RW1.29 - Lab Testing	20 20	20-Sep-17	17-Oct-17	301	RW1;29 - Lab Testing
■ GW1.29.1050	RW1.29 - Analysis	20 20	04-Oct-17	31-Oct-17	301	☐ RW1.29 - Analysis
■ GW1.29.1060	RW1.29 - Prepare Geotechnical Tech Memo	5 5	11-Oct-17	17-Oct-17	322	:B: RW;1;29 - Prepare Geotechnical Tech; Memo;
■ GW1.29.1070	RW1.29 - Foundation Report	76 76	25-Oct-17	13-Feb-18	301	RW1.29 + Foundation Report
■ GW1.29.1080	RW1.29 - Prepare Preliminary Draft Foundation Report	15 15	25-Oct-17	14-Nov-17	301	☐ RW1.29 - Prepare Preliminary Draft Foundation Report
■ GW1.29.1090	RW1.29 - QC / CJV / Interdiscipline	5 5	15-Nov-17	21-Nov-17	301	II; RW1;29 - QC://CuV / Interdiscipline
■ GW1.29.1120	RW1.29 - Finalize Draft Foundation Report	6 6	22-Nov-17	01-Dec-17	301	I RW1.29 - Finalize Draft Foundation Report
■ GW1.29.1130	RW1.29 - Submit Draft Foundation Report to CJV	0 0		01-Dec-17	301	♦ RW1.29 - Submit Draft Foundation Report to CJV
■ GW1.29.1140	RW1.29 - CJV Document Processing	5 5	04-Dec-17	08-Dec-17	301	1 RW1.29 - CJV Document Processing
GW1.29.1150	RW1.29 - Submit Draft Foundation Report to CDOT	0 0	01 200 17	08-Dec-17	301	RW1.29 - Submit Draft Foundation Report to CDOT
GW1.29.1160	RW1.29 - CDOT Review - Draft Fdn. Report	14 14	11-Dec-17	29-Dec-17	301	□ RW1.29i-CDOT Review - Draft Fdn. Report
	•	1 1	02-Jan-18	02-Jan-18	301	I RW1.29 - Comment Resolution Meeting (Optional)
GW1.29.1170	RW1.29 - Comment Resolution Meeting (Optional)					
GW1.29.1180	RW1.29 - Address CDOT Comments	5 5	03-Jan-18	09-Jan-18	301	J RW1.29 - Address CDOT Comments
■ GW1.29.1190	RW1.29 - Finalize Foundation Report	5 5	10-Jan-18	16-Jan-18	301	II; RW:1.29 - Finalize: Foundation: Report
■ GW1.29.1200	RW1.29 - QC / CJV / Interdiscipline	5 5	17-Jan-18	23-Jan-18	301	II RW1129- QC//CJV / Interdiscipline
■ GW1.29.1230	RW1.29 - Submit Final Foundation Report to CJV	0 0		23-Jan-18	301	. ♦ RW1;29:- Submit;Final Foundation Report to CJV
■ GW1.29.1240	RW1.29 - CJV Document Processing	5 5	24-Jan-18	30-Jan-18	301	【 RW1.29, CJV Document Processing
■ GW1.29.1250	RW1.29 - Submit Final Foundation Report to CDOT	0 0		30-Jan-18	301	♦ RW 1:29; - Submit Final Foundation Report to CDOT
■ GW1.29.1260	RW1.29 - CDOT Review / Acceptance	10 10	31-Jan-18	13-Feb-18	301	☐ RW129+CDOT Review //Acceptance
RW1.30 - Eastbound I-7	0 to Steele	116 116	29-Aug-17	13-Feb-18	301	
■ GW1.30.1000	RW1.30 - Geotech Fieldwork / Lab Analysis	45 45	29-Aug-17	31-Oct-17	301	RW1.30 - Geotech Fieldwork / Lab Analysis
■ GW1.30.1010	RW1.30 - Utility Clearance	10 10	29-Aug-17	12-Sep-17	301	□ RW1.30 - Utility Clearance
GW1.30.1020	RW1.30 - Encroachment Permit	10 10	29-Aug-17	12-Sep-17	301	□ RW1.30 - Encroachment/Permit
GW1.30.1020	RW1.30 - Field Exploration	10 10	13-Sep-17		301	RW1:30;-Field Exploration
	·		· · · · · · · · · · · · · · · · · · ·	26-Sep-17		
GW1.30.1040	RW1.30 - Lab Testing	20 20	20-Sep-17	17-Oct-17	301	RW:1:30 - Lab:Testing
■ GW1.30.1050	RW1.30 - Analysis	20 20	04-Oct-17	31-Oct-17	301	□ RW1.30 - Ahatiysis
■ GW1.30.1060	RW1.30 - Prepare Geotechnical Tech Memo	5 5	11-Oct-17	17-Oct-17	323	լն՝ RW1 (30 - Prepare Geotechnical Tech Memo
■ GW1.30.1070	RW1.30 - Foundation Report	76 76	25-Oct-17	13-Feb-18	301	RW1.30 - Foundation Report
■ GW1.30.1080	RW1.30 - Prepare Preliminary Draft Foundation Report	15 15	25-Oct-17	14-Nov-17	301	□ RW:1.30 - Prepare Preliminary Draft Foundation Report
■ GW1.30.1090	RW1.30 - QC / CJV / Interdiscipline	5 5	15-Nov-17	21-Nov-17	301	II: RW1.30 - QC://CUV / Interdiscipline
■ GW1.30.1120	RW1.30 - Finalize Draft Foundation Report	6 6	22-Nov-17	01-Dec-17	301	RW1.30 - Finalize Draft Foundation Report
■ GW1.30.1130	RW1.30 - Submit Draft Foundation Report to CJV	0 0		01-Dec-17	301	♦ RW1.30 - Submit Draft Foundation Report to CJV
■ GW1.30.1140	RW1.30 - CJV Document Processing	5 5	04-Dec-17	08-Dec-17	301	1 RW1.30 - CJV Document Processing
■ GW1.30.1150	RW1.30 - Submit Draft Foundation Report to CDOT	0 0	2 : 2 3 3 17	08-Dec-17	301	♦ RW1.30 - Submit Draft Foundation Report to CDOT
GW1.30.1160	RW1.30 - Submit Draft Foundation Report to GBO1	14 14	11-Dec-17	29-Dec-17	301	□ RW1.30CDOT/Review - Draft Fdn. Report
	·					
GW1.30.1170	RW1.30 - Comment Resolution Meeting (Optional)	1 1	02-Jan-18	02-Jan-18	301	RW1.30 - Comment Resolution Meeting (Optional)
GW1.30.1180	RW1.30 - Address CDOT Comments	5 5	03-Jan-18	09-Jan-18	301	I RW1.30 - Address CDOT Comments
■ GW1.30.1190	RW1.30 - Finalize Foundation Report	5 5	10-Jan-18	16-Jan-18	301	II: RW1.30 : Finalize:Foundation:Report

♦ Milestone

Page 25 of 399 TASK filter: All Activities





	Activity Name	Orgl Dur		r Start	Finish	Float 20	17 2018 2019 2020 2021 2022 2023 J S J J J
■ GW1.30.1200	RW1.30 - QC / CJV / Interdiscipline	5	5	17-Jan-18	23-Jan-18	301	II. RW1;30;- QC;/ CJV / Interdiscipline
■ GW1.30.1230	RW1.30 - Submit Final Foundation Report to CJV	0	0		23-Jan-18	301	♦ RW1:30:- Submit:Final Foundation Report to CJV
■ GW1.30.1240	RW1.30 - CJV Document Processing	5	5	24-Jan-18	30-Jan-18	301	■ RW1.30 - CJV Dodument Processing
■ GW1.30.1250	RW1.30 - Submit Final Foundation Report to CDOT	0	0		30-Jan-18	301	♦ RW1.30 - Submit Final Foundation Report to CDOT
■ GW1.30.1260	RW1.30 - CDOT Review / Acceptance	10	10	31-Jan-18	13-Feb-18	301	□ RW1.30 - CDOT Review / Acceptance
RW1.31 - Westbound I-70 V	·	116	116	29-Aug-17	13-Feb-18	301	B. W. App. 979 (Wildin 7) Application
			45	-			RW1.31; -; Geotech Fieldwork: /; Lab Analysis
GW1.22.2370	RW1.31 - Geotech Fieldwork / Lab Analysis	45		29-Aug-17	31-Oct-17	301	
■ GW1.22.2600	RW1.31 - Utility Clearance	10	10	29-Aug-17	12-Sep-17	301	RW1:31 - Utility Clearance
GW1.22.2610	RW1.31 - Encroachment Permit	10	10	29-Aug-17	12-Sep-17	301	□ RW1.31 + Encroachment Permit
■ GW1.22.2590	RW1.31 - Field Exploration	10	10	13-Sep-17	26-Sep-17	301	D P(W1:31:- Field:Exploration
■ GW1.22.2580	RW1.31 - Lab Testing	20	20	20-Sep-17	17-Oct-17	301	□ RW1 31 - Lab Testing
■ GW1.22.2380	RW1.31 - Analysis	20	20	04-Oct-17	31-Oct-17	301	□ RW1.31;-Analysis
■ GW1.22.2350	RW1.31 - Prepare Geotechnical Tech Memo	5	5	11-Oct-17	17-Oct-17	316	II RW/1/31 - Prepare Geotechnidal Tech Memo
■ GW1.22.2360	RW1.31 - Foundation Report	76	76	25-Oct-17	13-Feb-18	301	RW131 - Foundation Report
■ GW1.22.2570	RW1.31 - Prepare Preliminary Draft Foundation Report	15	15	25-Oct-17	14-Nov-17	301	□ RW1.31 - Prepare Preliminary Draft Foundation Report
GW1.22.2540	RW1.31 - QC / CJV / Interdiscipline	5	5	15-Nov-17	21-Nov-17	301	RW1:31 - QC://CJV / Interdiscipline
	·	-	9				
GW1.22.2530	RW1.31 - Finalize Draft Foundation Report	6	Ь	22-Nov-17	01-Dec-17	301	RW1.31:-Finalize Draft:Foundation Report:
■ GW1.22.2520	RW1.31 - Submit Draft Foundation Report to CJV	0	0		01-Dec-17	301	♦ RW1.31 - Subrhit Draft Foundation Report to CJV
■ GW1.22.2490	RW1.31 - CJV Document Processing	5	5	04-Dec-17	08-Dec-17	301	II RW1.31 - CJV Document Processing
■ GW1.22.2480	RW1.31 - Submit Draft Foundation Report to CDOT	0	0		08-Dec-17	301	♦ RW1.31 - Submit Draft Foundation Report to CPQT
■ GW1.22.2510	RW1.31 - CDOT Review - Draft Fdn. Report	14	14	11-Dec-17	29-Dec-17	301	D: RW1.31:-CDOT Review - Draft Fdn. Report:
■ GW1.22.2500	RW1.31 - Comment Resolution Meeting (Optional)	1	1	02-Jan-18	02-Jan-18	301	I RW1.31:-Comment:Resolution Meeting (Optional)
■ GW1.22.2470	RW1.31 - Address CDOT Comments	5	5	03-Jan-18	09-Jan-18	301	RW1.31 - Address CDOT Comments
GW1.22.2430	RW1.31 - Finalize Foundation Report	5	5	10-Jan-18	16-Jan-18	301	RW1.31 - Finalize Foundation Report
	·	-	-				
GW1.22.2440	RW1.31 - QC / CJV / Interdiscipline	5	5	17-Jan-18	23-Jan-18	301	□ RW1.31 - QC / CJV / Interdiscipline
■ GW1.22.2420	RW1.31 - Submit Final Foundation Report to CJV	0	0		23-Jan-18	301	. ♦ R.W.1.31:- Submit:Final Foundation:Report to CJV
■ GW1.22.2400	RW1.31 - CJV Document Processing	5	5	24-Jan-18	30-Jan-18	301	■ RW1.31 - CJV Document Processing
■ GW1.22.2390	RW1.31 - Submit Final Foundation Report to CDOT	0	0		30-Jan-18	301	♦ RW1:31:-Submit Final Foundation Report to CDOT:
■ GW1.22.2410	RW1.31 - CDOT Review / Acceptance	10	10	31-Jan-18	13-Feb-18	301	□ RW1.31 - CDOT Review / Acceptance
RW1.32 - Westbound on-ra	mp from Vasquez	116	116	29-Aug-17	13-Feb-18	301	
GW1.22.2640	RW1.32 - Geotech Fieldwork / Lab Analysis	45	45	29-Aug-17	31-Oct-17	301	RW1.32 - Geotech Fieldwork / Lab Analysis
■ GW1.22.2870	RW1.32 - Utility Clearance	10	10	29-Aug-17	12-Sep-17	301	RW1.32 - Utility Clearance
GW1.22.2880	RW1.32 - Encroachment Permit	10	10		12-Sep-17	301	RW1.32 - Ericroachment Permit
				29-Aug-17			
GW1.22.2860	RW1.32 - Field Exploration	10	10	13-Sep-17	26-Sep-17	301	ID RW1:32: Field Exploration
■ GW1.22.2850	RW1.32 - Lab Testing	20	20	20-Sep-17	17-Oct-17	301	□ RW1;32 - Lab Testing
■ GW1.22.2650	RW1.32 - Analysis	20	20	04-Oct-17	31-Oct-17	301	☐ RW1.32 - Analysis
■ GW1.22.2620	RW1.32 - Prepare Geotechnical Tech Memo	5	5	11-Oct-17	17-Oct-17	316	II. RW:1:32 : Prepare Gedtechnical Tech Memo
■ GW1.22.2630	RW1.32 - Foundation Report	76	76	25-Oct-17	13-Feb-18	301	RW1.32 - Foundation Report
■ GW1.22.2840	RW1.32 - Prepare Preliminary Draft Foundation Report	15	15	25-Oct-17	14-Nov-17	301	RW1.32 - Prepare Preliminary Draff Foundation Report
■ GW1.22.2810	RW1.32 - QC / CJV / Interdiscipline	5	5	15-Nov-17	21-Nov-17	301	II RW1.32 - QC:/ CJV / Interdiscipline
■ GW1.22.2800	RW1.32 - Finalize Draft Foundation Report	6	6	22-Nov-17		301	RW1.32 - Finalize Draft; Foundation Report;
_	·	-	0	22-1100-17			
■ GW1.22.2790	RW1.32 - Submit Draft Foundation Report to CJV	0	0		01-Dec-17	301	♦ RW1.32 - Submit Draft Foundation Report to CJV.
■ GW1.22.2760	RW1.32 - CJV Document Processing	5	5	04-Dec-17	08-Dec-17	301	1 RW1.32 - CJV Document Processing
■ GW1.22.2750	RW1.32 - Submit Draft Foundation Report to CDOT	0	0		08-Dec-17	301	→ RW1.92 - Şubmit Draft Foundation Report to СРОТ
■ GW1.22.2780	RW1.32 - CDOT Review - Draft Fdn. Report	14	14	11-Dec-17	29-Dec-17	301	Ш :RW1:32;-;CDOT:Review - Draft Fdn. Report
■ GW1.22.2770	RW1.32 - Comment Resolution Meeting (Optional)	1	1	02-Jan-18	02-Jan-18	301	I RW 1.32 - Comment Resolution Meeting (Optional)
■ GW1.22.2740	RW1.32 - Address CDOT Comments	5	5	03-Jan-18	09-Jan-18	301	1 RW1.32 - Address CDOT Comments
■ GW1.22.2700	RW1.32 - Finalize Foundation Report	5	5	10-Jan-18	16-Jan-18	301	RW1.32 - Finalize Foundation Report
GW1.22.2710	RW1.32 - QC / CJV / Interdiscipline	5	5	17-Jan-18	23-Jan-18	301	© RW1:32:- QC:/'CJV / Interdiscipline
GW1.22.2690	RW1.32 - Submit Final Foundation Report to CJV	0	0	σαπ το	23-Jan-18	301	RW1;32:- Submit Final Foundation:Report to CJV
	·		-	04 los 40			
GW1.22.2670	RW1.32 - CJV Document Processing	5	5	24-Jan-18	30-Jan-18	301	RW1.32 - CJV Document Processing A RW1.32 - CJV Triad Fracessing
■ GW1.22.2660	RW1.32 - Submit Final Foundation Report to CDOT	0	0		30-Jan-18	301	◆ RW1.32 - Submit Final Foundation Report to CDOT
GW1.22.2680	RW1.32 - CDOT Review / Acceptance	10	10	31-Jan-18	13-Feb-18	301	□ RW1.32 - CDOT Review /: Acceptance
RW1.12A - 46th Avenue No	rth (North Wall)	295	295	03-Nov-17	04-Jan-19	75	
■ GW1.12A.1000	RW1.12A - Geotech Fieldwork / Lab Analysis	35	35	03-Nov-17	26-Dec-17	249	🔛 🛁 RW 1:12A - Geotech Fieldwork / Lab Analysis
■ GW1.12A.1030	RW1.12A - Field Exploration	10	10	03-Nov-17	16-Nov-17	249	0 RW:1.12A - Field Exploration
■ GW1.12A.1040	RW1.12A - Lab Testing	20	20	10-Nov-17	11-Dec-17	249	. □ RW1.12A-; Lab Testing
GW1.12A.1050	RW1.12A - Analysis	20	20	28-Nov-17	26-Dec-17	249	□ RW1.12A Analysis
	•	5					
GW1.12A.1060	RW1.12A - Prepare Geotechnical Tech Memo	-	5	05-Dec-17	11-Dec-17	249	I RW1.12A - Prepare Geotechnical Tech Memo
■ GW1.12A.1070	RW1.12A - Foundation Report	265	265	19-Dec-17	04-Jan-19	75	RW1.12A- Foundation Report
GW1.12A.1080	RW1.12A - Prepare Preliminary Draft Foundation Report	15	15	19-Dec-17	10-Jan-18	264	□ RW1.12A - Prepare Preliminary Draft;Foundation Report

Actual Work ◆ Milestone

Page 26 of 399 TASK filter: All Activities





	Activity Name	Orgribui	Rem Dui	r Start	Finish	Float 2017	7 2018 2019 2020 2021 2022 2023
■ GW1.12A.1090	RW1.12A - QC / CJV / Interdiscipline	5	5	11-Jan-18	17-Jan-18	264	III: RW1;12A-QC / CJV./;Interdiscipline;
■ GW1.12A.1120	RW1.12A - Finalize Draft Foundation Report	5	5	18-Jan-18	24-Jan-18	264	II. RW1.12A - Finalize Draft Foundation Report
■ GW1.12A.1130	RW1.12A - Submit Draft Foundation Report to CJV	0	0		24-Jan-18	264	→ RW1.12A- Submit: Draft Foundation Report to CUV
■ GW1.12A.1140	RW1.12A - CJV Document Processing	5	5	25-Jan-18	31-Jan-18	264	I RW1.12A-CJV Document Processing
■ GW1.12A.1150	RW1.12A - Submit Draft Foundation Report to CDOT	0	0		26-Oct-18	75	♦ RW1.12A- Submit Draft Foundation Report to CDOT
■ GW1.12A.1160	RW1.12A - CDOT Review - Draft Fdn. Report	15	15	29-Oct-18	16-Nov-18	75	□ RW1:12A-CDOT Review:-Draft Fdn. Report
GW1.12A.1170	RW1.12A - Comment Resolution Meeting (Optional)	1	1	19-Nov-18	19-Nov-18	75	II RW1.12A+ Comment Resolution Meeting (Optional)
		5	5	20-Nov-18	28-Nov-18	75	RW1.12A- Address CDOT Comments
GW1.12A.1180	RW1.12A - Address CDOT Comments	-	-				
GW1.12A.1190	RW1.12A - Finalize Foundation Report	5	5	29-Nov-18	05-Dec-18	75	RW1.12A- Finalize Foundation Report
■ GW1.12A.1200	RW1.12A - QC / CJV / Interdiscipline	5	5	06-Dec-18	12-Dec-18	75	II ; RW1.12A - QC / CJV / Interdiscipline
■ GW1.12A.1230	RW1.12A - Submit Final Foundation Report to CJV	0	0		12-Dec-18	75	♦ RW1.12A - Submit Final Foundation Report to QJV
■ GW1.12A.1240	RW1.12A - CJV Document Processing	5	5	13-Dec-18	19-Dec-18	75	II: RW1:12A+ CJV:Dobument Processing:
■ GW1.12A.1250	RW1.12A - Submit Final Foundation Report to CDOT	0	0		19-Dec-18	75	◆ RW1,12A - Şubmit Final Foundation Report to CDOT
■ GW1.12A.1260	RW1.12A - CDOT Review / Acceptance	10	10	20-Dec-18	04-Jan-19	75	□ RW1.12A-CDOT Review / Acceptance
RW1.14 - 46th Avenue No	rth (South Wall)	123	123	03-Nov-17	30-Apr-18	247	
■ GW1.14.1000	RW1.14 - Geotech Fieldwork / Lab Analysis	35	35	03-Nov-17	26-Dec-17	263	RW 1: 14: Gleotech Fieldwork: / Lab Analysis:
■ GW1.14.1030	RW1.14 - Field Exploration	10	10	03-Nov-17	16-Nov-17	263	1 RW:1.:14 - Field Exploration
■ GW1.14.1040	RW1.14 - Lab Testing	20	20	10-Nov-17	11-Dec-17	263	RW1.14 - Lab Testing
■ GW1.14.1050	RW1.14 - Analysis	20	20	28-Nov-17	26-Dec-17	263	□ RW1.14-Analysis
■ GW1.14.1060	RW1.14 - Prepare Geotechnical Tech Memo	5	5	05-Dec-17	11-Dec-17	341	I RW1.14 - Prepare Geotechnical Tech Memo
GW1.14.1070	RW1.14 - Foundation Report	93	93	19-Dec-17	30-Apr-18	247	RW1, 14: Foundation Report;
	·						□ RW1.14 - Prepare Preliminary Draft Foundation Report
GW1.14.1080	RW1.14 - Prepare Preliminary Draft Foundation Report	15	15	19-Dec-17	10-Jan-18	263	
GW1.14.1090	RW1.14 - QC / CJV / Interdiscipline	5	5	11-Jan-18	17-Jan-18	263	II RW1:14- QC/ CJV / Interdiscipline
■ GW1.14.1120	RW1.14 - Finalize Draft Foundation Report	6	6	18-Jan-18	25-Jan-18	263	🖟 RW1.14- Finalize Draft Foundation Report
■ GW1.14.1130	RW1.14 - Submit Draft Foundation Report to CJV	0	0		25-Jan-18	263	. ♦ RW1.14- Submit Draft Foundation Report to CJV
■ GW1.14.1140	RW1.14 - CJV Document Processing	5	5	26-Jan-18	01-Feb-18	263	■ RW1.14 - CJV Document Processing
■ GW1.14.1150	RW1.14 - Submit Draft Foundation Report to CDOT	0	0		23-Feb-18	247	◆ RW1:14:- Submit Draft Foundation Report to CDOT
GW1.14.1160	RW1.14 - CDOT Review - Draft Fdn. Report	15	15	26-Feb-18	16-Mar-18	247	☐ RW1:14 - CDOT Review - Draft Fdn; Report
■ GW1.14.1170	RW1.14 - Comment Resolution Meeting (Optional)	1	1	19-Mar-18	19-Mar-18	247	RW1 14 - Comment Resolution Meeting (Optional)
■ GW1.14.1180	RW1.14 - Address CDOT Comments	5	5	20-Mar-18	26-Mar-18	247	IFRW1:14 - Address CDOT Comments
■ GW1.14.1190	RW1.14 - Finalize Foundation Report	5	5	27-Mar-18	02-Apr-18	247	II RW1.14 - Finalize Foundation Report
■ GW1.14.1200	RW1.14 - QC / CJV / Interdiscipline	5	5	03-Apr-18	09-Apr-18	247	I RW1.14 - QC / CJV / Interdiscipline
GW1.14.1230	RW1.14 - Submit Final Foundation Report to CJV	0	0	307.45. 10	09-Apr-18	247	◆ RW1.14 - Submit Final Foundation Report to CJV
GW1.14.1240	RW1.14 - CJV Document Processing	5	5	10-Apr-18	16-Apr-18	247	RW1.14 - CJV Document Processing
GW1.14.1250	RW1.14 - GOV Blockment Processing RW1.14 - Submit Final Foundation Report to CDOT	0	0	10-дрі-10		247	RW1:14 - Submit Final Foundation Report to CDOT
GW1.14.1250	RW1.14 - CDOT Review / Acceptance	10	10	17-Apr-18	16-Apr-18	247	☐ RW1.14CDOT Review / Acceptance
RW1.16 - UPRR Northeas	·	123			30-Apr-18 30-Apr-18	247	■ Inwitt4-CD01 neview / Acceptance
	RW1.16 - Geotech Fieldwork / Lab Analysis		123	03-Nov-17			TWM 1 45 Constability Tolk August / Jak Angelong
GW1.16.1000	,	35	35	03-Nov-17	26-Dec-17	263	RW1:16;- Geotech Fieldwork / Lab Analysis
GW1.16.1030	RW1.16 - Field Exploration	10	10	03-Nov-17	16-Nov-17	263	□ RW1.16 - Field Exploration
■ GW1.16.1040	RW1.16 - Lab Testing	20	20	10-Nov-17		263	i□ RW1.16-Lab Testing
■ GW1.16.1050	RW1.16 - Analysis	20	20	28-Nov-17	26-Dec-17	263	□: RW1:16: Analysis
■ GW1.16.1060	RW1.16 - Prepare Geotechnical Tech Memo	5	5	05-Dec-17	11-Dec-17	279	II : RW1.:16 - Prepare Geotechnical: Tech: Memo:
GW1.16.1070	RW1.16 - Foundation Report	93	93	19-Dec-17	30-Apr-18	247	RW1.16;-Foundation Report
■ GW1.16.1080	RW1.16 - Prepare Preliminary Draft Foundation Report	15	15	19-Dec-17	10-Jan-18	263	📮 RW1.16 - Prepare Preliminary Draft Foundation Report
■ GW1.16.1090	RW1.16 - QC / CJV / Interdiscipline	5	5	11-Jan-18	17-Jan-18	263	, III. RW1;16- QC / CJV / Interdiscipline
■ GW1.16.1120	RW1.16 - Finalize Draft Foundation Report	6	6	18-Jan-18	25-Jan-18	263	I RW1: 16;-Finalize Draft Foundation Report:
■ GW1.16.1130	RW1.16 - Submit Draft Foundation Report to CJV	0	0		25-Jan-18	263	♦ RW1: 16;-Submit: Draft Foundation Report to CJV
GW1.16.1140	RW1.16 - CJV Document Processing	5	5	26-Jan-18	01-Feb-18	263	■ RW1.16 - CJV Document Processing
GW1.16.1150	RW1.16 - Submit Draft Foundation Report to CDOT	0	0		23-Feb-18	247	◆ RW1.16:- Submit Draft Foundation Report to CDOT
GW1.16.1160	RW1.16 - CDOT Review - Draft Fdn. Report	15	15	26-Feb-18	16-Mar-18	247	□ RW1;16 - CDOT Review - Draft Fdn; Report
	·		1 1			247	
GW1.16.1170	RW1.16 - Comment Resolution Meeting (Optional)	1		19-Mar-18	19-Mar-18	- i - i - i	RW1:16 - Comment Resolution Meeting (Optional)
GW1.16.1180	RW1.16 - Address CDOT Comments	5	5	20-Mar-18	26-Mar-18	247	RW1.16: Address CDOT Comments
GW1.16.1190	RW1.16 - Finalize Foundation Report	7	/	27-Mar-18	04-Apr-18	247	RW1.16 - Finalize Foundation Report
■ GW1.16.1230	RW1.16 - Submit Final Foundation Report to CJV	0	0		04-Apr-18	247	♦ RW1.16 - Submit Final Foundation Report to CJV
■ GW1.16.1240	RW1.16 - CJV Document Processing	5	5	05-Apr-18	11-Apr-18	247	II RW1.16 - CJV Document Processing
■ GW1.16.1250	RW1.16 - Submit Final Foundation Report to CDOT	0	0		11-Apr-18	247	♦ RW:1.16 - Submit Final Foundation Report to CDOT:
■ GW1.16.1260	RW1.16 - CDOT Review / Acceptance	10	10	17-Apr-18	30-Apr-18	247	☐ :RW1.16;-:CDOT: Review / Acceptance
RW1.19 - 46th Avenue So	uth (North Wall)	123	123	03-Nov-17	30-Apr-18	247	
■ GW1.19.1000	RW1.19 - Geotech Fieldwork / Lab Analysis	35	35	03-Nov-17	26-Dec-17	263	RW 1.19- Geotech Fieldwork / Lab Analysis
■ GW1.19.1030	RW1.19 - Field Exploration	10	10	03-Nov-17	16-Nov-17	263	I RW1.19 - Field Exploration
		20	20	10-Nov-17	11-Dec-17	263	RW1.19 - Lab Testing
■ GW1.19.1040	RW1.19 - Lab Testing			1 ()-[\(\alpha\cdot\) - 1 /			

Actual Level of Effort

Actual Work

Remaining Work

Critical Remaining Work

Milestone

Page 27 of 399 TASK filter: All Activities





GW1.19.1070 GW1.19.1080 GW1.19.1090 GW1.19.1090 GW1.19.1090 RW1.19 - Prepar GW1.19.1120 RW1.19 - Finalize GW1.19.1130 RW1.19 - Submit GW1.19.1150 RW1.19 - Submit GW1.19.1160 RW1.19 - CDOT GW1.19.1170 RW1.19 - CDOT GW1.19.1170 RW1.19 - CDOT GW1.19.1180 RW1.19 - Addres GW1.19.1180 RW1.19 - Submit GW1.19.1180 RW1.19 - Submit GW1.19.1200 RW1.19 - Submit GW1.19.1200 RW1.19 - Submit GW1.19.1200 RW1.19 - CDOT GW1.19.1200 RW1.19 - Submit GW1.19.1200 RW1.19 - Submit GW1.19.1250 RW1.19 - Submit GW1.19.1260 RW1.19 - Submit GW1.34 - Finalize GW1.35 - Finalize GW1.35 - Finaliz	e Geotechnical Tech Memo ation Report e Preliminary Draft Foundation Report JV / Interdiscipline Draft Foundation Report Draft Foundation Report to CJV Document Processing Draft Foundation Report to CDOT Review - Draft Fdn. Report ent Resolution Meeting (Optional) S CDOT Comments Draft Foundation Report to CJV Document Processing Final Foundation Report to CJV Document Processing Final Foundation Report to CDOT Review / Acceptance Heriedwork / Lab Analysis Report Entral Foundation Report DV / Interdiscipline Entral Foundation Report Draft Foundation Report Entral Foundation Report Draft Foundation Report Entral Foundation Report Draft Foundation Report Entral Foundation Report Draft Foundation Report Draft Foundation Report Draft Foundation Report Entral Foundation Report Draft Foundation Report Entral Resolution Meeting (Optional) Entral Foundation Report DV / Interdiscipline Final Foundation Report Draft Foundation Report Draft Resolution Meeting (Optional) Entral Foundation Report DV / Interdiscipline Final Foundation Report DV / Interdiscipline DV / Interdiscipline DV / Interdisci	20 5 93 15 5 6 0 5 0 15 1 5 5 0 15 5 0 10 125 35 10 20 20 5 95 15 5	20 5 93 15 5 6 0 5 0 15 1 5 5 0 15 5 0 15 5 0 15 1 5 0 15 1 5 0 15 1 1 1 2 1 1 1 1 1 1 1 1 1 1 1 1 1	28-Nov-17 05-Dec-17 19-Dec-17 19-Dec-17 11-Jan-18 18-Jan-18 26-Feb-18 19-Mar-18 27-Mar-18 03-Apr-18 17-Apr-18 19-Feb-18 19-Feb-18 19-Feb-18 19-Feb-18 19-Feb-18 19-Feb-18 12-Mar-18	26-Dec-17 11-Dec-17 30-Apr-18 10-Jan-18 17-Jan-18 25-Jan-18 25-Jan-18 01-Feb-18 23-Feb-18 16-Mar-18 19-Mar-18 02-Apr-18 09-Apr-18 16-Apr-18 16-Apr-18 16-Apr-18 30-Apr-18 16-Apr-18 16-Apr-18 30-Apr-18 16-Apr-18 30-Apr-18	Float 2017 263 268 247 263 263 263 263 263 2647 247 247 247 247 247 247 247 247 247 2	7
GW1.19.1060 GW1.19-1070 GW1.19-1080 GW1.19-1080 RW1.19- Frounds GW1.19-1090 RW1.19- Prepar GW1.19-1120 RW1.19- Submit GW1.19.1130 RW1.19- Submit GW1.19.1140 RW1.19- Submit GW1.19.1150 RW1.19- Submit GW1.19.1160 RW1.19- Submit GW1.19.1170 RW1.19- CDOT GW1.19.1180 RW1.19- Frontaize GW1.19.1180 RW1.19- Frontaize GW1.19.1200 RW1.19- Submit GW1.19.1200 RW1.19- Frontaize GW1.19.1250 RW1.19- CDOT GW1.19.1250 RW1.19- Submit GW1.19.1260 RW1.19- CDOT RW1.34- West of Cook Street South - Drainage GW1.34.1030 RW1.34- Fried E GW1.34.1040 RW1.34- Fried E GW1.34.1050 RW1.34- RW1.34- Fried E GW1.34.1060 RW1.34- Fried E GW1.34.1070 RW1.34- Fried E GW1.34.1080 RW1.34- Fried E GW1.34.1090 RW1.34- Submit RW1.34- Submit RW1.34- Submit RW1.34- Submit RW1.34- RW1.34- Fried E RW1.35- Fried E RW1.35- RW1.35- Fried E RW1.35- RW1.35- Fried E RW1.35- RW1.35- Fried E RW1.35- RW1.35- Fried E RW1.35- RW1.35- Fried E RW1.35- RW1.35- Fried E RW1.35- RW1.35- Frie	e Geotechnical Tech Memo stion Report e Preliminary Draft Foundation Report JV / Interdiscipline e Draft Foundation Report Draft Foundation Report to CJV comment Processing Draft Foundation Report to CDOT Review - Draft Fdn. Report ent Resolution Meeting (Optional) s CDOT Comments e Foundation Report to CJV comment Processing Final Foundation Report to CDOT Review / Acceptance sh Fieldwork / Lab Analysis copionation sting se Geotechnical Tech Memo stion Report Draft Foundation Report to CJV comment Processing se Geotechnical Tech Memo stion Report e Preliminary Draft Foundation Report Draft Foundation Report Draft Foundation Report Draft Foundation Report Ent Resolution Meeting (Optional) se COOT Comments e COOT Comments e COOT Comments e Foundation Report to CDOT Review - Draft Fdn. Report ent Resolution Meeting (Optional) s COOT Comments e Foundation Report DV / Interdiscipline Final Foundation Report to CDOT Review - Draft Fdn. Report ent Resolution Meeting (Optional) se COOT Comments e Foundation Report DV / Interdiscipline Final Foundation Report to CDOT Review / Acceptance th Fieldwork / Lab Analysis exploration sting se Geotechnical Tech Memo stion Report e Preliminary Draft Foundation Report DV / Interdiscipline e Geotechnical Tech Memo stion Report e Preliminary Draft Foundation Report DV / Interdiscipline e Draft Foundation Report DV / Interdiscipline e Draft Foundation Report DV / Interdiscipline e Draft Foundation Report DV / Interdiscipline e Draft Foundation Report DV / Interdiscipline e Draft Foundation Report DV / Interdiscipline e Draft Foundation Report DV / Interdiscipline e Draft Foundation Report DV / Interdiscipline e Draft Foundation Report DV / Interdiscipline e Draft Foundation Report DV / Interdiscipline e Draft Foundation Report DV / Interdiscipline	5 93 15 5 6 0 0 5 0 15 1 1 5 5 5 0 0 10 125 35 10 20 20 5 95 15 5	5 93 15 5 6 0 5 0 15 1 5 5 0 5 0 10 125 35 10 20 20 5 95	05-Dec-17 19-Dec-17 19-Dec-17 11-Jan-18 18-Jan-18 26-Jan-18 26-Feb-18 19-Mar-18 27-Mar-18 03-Apr-18 10-Apr-18 17-Apr-18 19-Feb-18 19-Feb-18 19-Feb-18 19-Feb-18 26-Feb-18	11-Dec-17 30-Apr-18 10-Jan-18 17-Jan-18 25-Jan-18 25-Jan-18 01-Feb-18 23-Feb-18 16-Mar-18 19-Mar-18 02-Apr-18 09-Apr-18 16-Apr-18 16-Apr-18 16-Apr-18 30-Apr-18 14-Aug-18 06-Apr-18	263 268 247 263 263 263 263 263 247 247 247 247 247 247 247 247	□: RW1:19: - Repare Geotechnical Tech Memo RW1:19: - Prepare Preliminary Draft Foundation Report RW1:19: - Prepare Preliminary Draft Foundation Report RW1:19: - Finalize Draft Foundation Report RW1:19: - Finalize Draft Foundation Report RW1:19: - Submit: Draft Foundation Report to CJV: RW1:19: - Submit: Draft Foundation Report to CDDT RW1:19: - CDDT Review - Draft Foundation Report RW1:19: - CDDT Review - Draft Foundation Report RW1:19: - Comment Resolution Meeting (Optional) RW1:19: - Finalize Foundation Report RW1:19: - Finalize Foundation Report RW1:19: - Submit Final Foundation Report RW1:19: - Submit Final Foundation Report RW1:19: - Submit Final Foundation Report RW1:19: - Submit Final Foundation Report RW1:19: - Submit Final Foundation Report RW1:19: - Submit Final Foundation Report RW1:19: - Submit Final Foundation Report to CDV RW1:19: - Submit Final Foundation Report to CDOT RW1:19: - CDOT Review / Acceptance
GW1.19.1060 GW1.19 - 1070 GW1.19 - 1080 GW1.19 - 1080 GW1.19 - 1080 GW1.19 - 1080 GW1.19 - 1120 GW1.19 - 1140 GW1.19 - 1140 GW1.19 - 1150 GW1.19 - 1140 GW1.19 - 1160 GW1.19 - 1200 GW1.19 - 1200 GW1.19 - 1200 GW1.19 - 20 / C GW1.19 - 1200 GW1.19 - 20 / C GW1.19 - 1200 GW1.19 - 20 / C GW1.19 - 1200 GW1.19 - 250 GW1.19 - 1250 GW1.19 - 1250 GW1.19 - 1250 GW1.19 - 1250 GW1.34 - 1030 GW1.34 - 1030 GW1.34 - Field E GW1.34 - 1030 GW1.34 - 1060 GW1.34 - 1060 GW1.34 - 1070 GW1.34 - 1080 GW1.35 - 1080 GW1.35 - Field E GW1.35 - Field E GW1.35 - Field E GW1.35 - 1080 GW1.35	ation Report Preliminary Draft Foundation Report JV / Interdiscipline Draft Foundation Report Draft Foundation Report to CJV Draft Foundation Report to CDOT Review - Draft Fdn. Report Processing Draft Foundation Meeting (Optional) Sciport Comments Foundation Report to CJV Draft Foundation Report to CJV Draft Foundation Report to CJV Draft Foundation Report to CDOT Review / Acceptance In Fieldwork / Lab Analysis Report to Praft Foundation Report Draft Foundation Report to CJV Draft Foundation Report to CDOT Review - Draft Foundation Report Draft Foundation Report Draft Foundation Report Draft Foundation Report to CDOT Review / Acceptance Draft Foundation Report to CDOT Review / Acceptance Draft Foundation Report Draf	5 93 15 5 6 0 0 5 0 15 1 1 5 5 5 0 0 10 125 35 10 20 20 5 95 15 5	93 15 5 6 0 5 0 15 1 5 5 0 15 1 1 5 5 0 10 125 35 10 20 20 5 95	19-Dec-17 19-Dec-17 11-Jan-18 18-Jan-18 26-Jan-18 26-Feb-18 19-Mar-18 27-Mar-18 03-Apr-18 10-Apr-18 17-Apr-18 19-Feb-18 19-Feb-18 19-Feb-18 26-Feb-18	30-Apr-18 10-Jan-18 17-Jan-18 25-Jan-18 25-Jan-18 01-Feb-18 23-Feb-18 16-Mar-18 19-Mar-18 02-Apr-18 09-Apr-18 09-Apr-18 16-Apr-18 16-Apr-18 16-Apr-18 16-Apr-18 30-Apr-18 16-Apr-18 30-Apr-18	268 247 263 263 263 263 263 247 247 247 247 247 247 247 247 247 247	RW1.19:-Fbundation Report □ RW1.19:-Prepare Preliminary Draft Foundation Report □ RW1.19:-Prepare Preliminary Draft Foundation Report □ RW1.19:-Submit: Draft Foundation Report • RW1.19:-Submit: Draft Foundation Report to CDOT □ RW1.19:-Submit: Draft Foundation Report to CDOT □ RW1.19:-Submit: Draft Foundation Report to CDOT □ RW1.19:-CDOT Review - Draft Fdn; Report □ RW1.19:-Address CDOT Comments □ RW1.19:-Address CDOT Comments □ RW1.19:-Finalize Foundation Report □ RW1.19:-Submit Final Foundation Report □ RW1.19:-Submit Final Foundation Report □ RW1.19:-Submit Final Foundation Report to CJV □ RW1.19:-CDOT Review / Acceptance
GW1.19.1070 GW1.19-1080 GW1.19-1080 GW1.19-1090 GW1.19-1090 GW1.19-1120 GW1.19-1120 GW1.19-1130 RW1.19- Submit GW1.19-1150 RW1.19- Submit GW1.19-1150 RW1.19- Submit GW1.19-1160 RW1.19- COVD GW1.19-1170 RW1.19- COVD GW1.19-1180 RW1.19- Finalize GW1.19-1180 RW1.19- Finalize GW1.19-1180 RW1.19- Finalize GW1.19-1200 RW1.19- Submit GW1.19-1200 RW1.19- Submit GW1.19-1200 RW1.19- Submit GW1.19-1200 RW1.19- Submit GW1.19-1200 RW1.19- Submit GW1.19-1200 RW1.19- Submit GW1.19-1200 RW1.19- Submit GW1.19-1200 RW1.19- Submit GW1.19-1200 RW1.19- Submit GW1.19-1200 RW1.19- Submit GW1.19-1200 RW1.19- Submit RW1.34- West of Cook Street South - Drainage GW1.34-1000 RW1.34- Field E GW1.34-1000 RW1.34- Field E GW1.34-1000 RW1.34- Field E GW1.34-1060 RW1.34- Prepar GW1.34-1060 RW1.34- Prepar GW1.34-1060 RW1.34- Field E GW1.34-1120 RW1.34- Field E GW1.34-1120 RW1.34- Submit GW1.34-1120 RW1.34- Submit GW1.34-1140 RW1.34- Submit GW1.34-1150 RW1.34- Submit GW1.34-1160 RW1.34- CJV DC GW1.34-1160 RW1.34- CDOT RW1.34- Submit GW1.34-1160 RW1.34- Submit GW1.34-1160 RW1.34- Submit GW1.34-1160 RW1.34- Submit GW1.34-1160 RW1.34- Submit GW1.34-1190 RW1.34- Submit GW1.34-1190 RW1.34- Submit GW1.34-1190 RW1.34- Submit GW1.34-1190 RW1.34- Submit GW1.34-1190 RW1.34- Submit GW1.34-1190 RW1.34- Submit GW1.34-1190 RW1.34- Submit GW1.34-1190 RW1.34- Submit GW1.34-1200 RW1.34- Submit GW1.34-1200 RW1.34- Submit GW1.34-1200 RW1.34- Submit GW1.34-1200 RW1.34- Submit GW1.34-1200 RW1.34- Submit GW1.34-1200 RW1.34- Submit GW1.34-1200 RW1.34- Submit GW1.34-1200 RW1.35- Field E GW1.35- Fiel	ation Report Preliminary Draft Foundation Report JV / Interdiscipline Draft Foundation Report Draft Foundation Report to CJV Draft Foundation Report to CDOT Review - Draft Fdn. Report Processing Draft Foundation Meeting (Optional) Sciport Comments Foundation Report to CJV Draft Foundation Report to CJV Draft Foundation Report to CJV Draft Foundation Report to CDOT Review / Acceptance In Fieldwork / Lab Analysis Report to Praft Foundation Report Draft Foundation Report to CJV Draft Foundation Report to CDOT Review - Draft Foundation Report Draft Foundation Report Draft Foundation Report Draft Foundation Report to CDOT Review / Acceptance Draft Foundation Report to CDOT Review / Acceptance Draft Foundation Report Draf	15 5 6 0 5 0 15 1 5 5 5 0 10 125 35 10 20 20 5 95 15 5	15 5 6 0 5 0 15 1 5 5 0 5 0 10 125 35 10 20 20 5 95	19-Dec-17 19-Dec-17 11-Jan-18 18-Jan-18 26-Jan-18 26-Feb-18 19-Mar-18 27-Mar-18 03-Apr-18 10-Apr-18 17-Apr-18 19-Feb-18 19-Feb-18 19-Feb-18 26-Feb-18	30-Apr-18 10-Jan-18 17-Jan-18 25-Jan-18 25-Jan-18 01-Feb-18 23-Feb-18 16-Mar-18 19-Mar-18 02-Apr-18 09-Apr-18 09-Apr-18 16-Apr-18 16-Apr-18 16-Apr-18 16-Apr-18 30-Apr-18 16-Apr-18 30-Apr-18	247 263 263 263 263 263 247 247 247 247 247 247 247 247 247 247	RW1.19:-Fbundation Report □ RW1.19:-Prepare Preliminary Draft Foundation Report □ RW1.19:-Prepare Preliminary Draft Foundation Report □ RW1.19:-Submit: Draft Foundation Report • RW1.19:-Submit: Draft Foundation Report to CDOT □ RW1.19:-Submit: Draft Foundation Report to CDOT □ RW1.19:-Submit: Draft Foundation Report to CDOT □ RW1.19:-CDOT Review - Draft Fdn; Report □ RW1.19:-Address CDOT Comments □ RW1.19:-Address CDOT Comments □ RW1.19:-Finalize Foundation Report □ RW1.19:-Submit Final Foundation Report □ RW1.19:-Submit Final Foundation Report □ RW1.19:-Submit Final Foundation Report to CJV □ RW1.19:-CDOT Review / Acceptance
GW1.19.1080 RW1.19 - Prepar GW1.19.1090 RW1.19 - QC / C GW1.19.1120 RW1.19 - Submit GW1.19.1130 RW1.19 - Submit GW1.19.1140 RW1.19 - CDV DC GW1.19.1150 RW1.19 - Submit GW1.19.1160 RW1.19 - CDOT GW1.19.1170 RW1.19 - Comm GW1.19.1170 RW1.19 - Finalize GW1.19.1180 RW1.19 - Finalize GW1.19.1190 RW1.19 - Finalize GW1.19.1200 RW1.19 - Submit GW1.19.1230 RW1.19 - Submit GW1.19.1240 RW1.19 - Submit GW1.19.1250 RW1.19 - Submit GW1.19.1250 RW1.19 - Submit GW1.19.1260 RW1.19 - CDOT RW1.34 - West of Cook Street South - Drainage GW1.34.1000 RW1.34 - Field EW1.34.1000 RW1.34 - Field EW1.34.1100 RW1.34 - Submit RW1.34 - Field EW1.34.1100 RW1.34 - Submit RW1.34 - Field EW1.34.1100 RW1.34 - Submit RW1.34 - Field EW1.34.1100 RW1.34 - Submit RW1.34 - Field EW1.34.1100 RW1.34 - Submit RW1.34 - Field EW1.34.1100 RW1.34 - Submit RW1.34 - Field EW1.34.1100 RW1.34 - Submit RW1.34 - Field EW1.34.1100 RW1.34 - Submit RW1.34 - Field EW1.34.1100 RW1.34 - Submit RW1.34 - Field EW1.34.1100 RW1.34 - Submit RW1.34 - Field EW1.34.1100 RW1.34 - Field EW1.34.1100 RW1.34 - Field EW1.34 e Preliminary Draft Foundation Report JV / Interdiscipline part Foundation Report Draft Foundation Report to CJV poument Processing Draft Foundation Report to CDOT Review - Draft Fdn. Report ent Resolution Meeting (Optional) so CDOT Comments proundation Report to CJV poument Processing Final Foundation Report to CDOT Review / Acceptance sh Fieldwork / Lab Analysis end Geotechnical Tech Memo ation Report braft Foundation Report to CJV poument Processing Final Foundation Report braft Foundation Report braft Foundation Report braft Foundation Report braft Foundation Report braft Foundation Report braft Foundation Report braft Foundation Report braft Foundation Report braft Foundation Report braft Foundation Report braft Resolution Meeting (Optional) so CDOT Comments brown Foundation Report	15 5 6 0 5 0 15 1 5 5 5 0 10 125 35 10 20 20 5 95 15 5	15 5 6 0 5 0 15 1 5 5 0 5 0 10 125 35 10 20 20 5 95	19-Dec-17 11-Jan-18 18-Jan-18 26-Jan-18 26-Feb-18 19-Mar-18 20-Mar-18 03-Apr-18 10-Apr-18 17-Apr-18 19-Feb-18 19-Feb-18 19-Feb-18 26-Feb-18	10-Jan-18 17-Jan-18 25-Jan-18 25-Jan-18 01-Feb-18 23-Feb-18 16-Mar-18 19-Mar-18 02-Apr-18 09-Apr-18 09-Apr-18 16-Apr-18 16-Apr-18 30-Apr-18 16-Apr-18 30-Apr-18 10-Apr-18	263 263 263 263 263 247 247 247 247 247 247 247 247 247 247	□ RW1.19 - Prepare Preliminary Draft Foundation Report □ RW1.19 - Finalize Draft Foundation Report □ RW1.19 - Finalize Draft Foundation Report • RW1.19 - Submit Draft Foundation Report to CJV □ RW1.19 - CJV Document Processing • RW1.19 - Submit Draft Foundation Report to CDOT □ RW1.19 - Submit Draft Foundation Report □ RW1.19 - CDOT Review - Draft Fon, Report □ RW1.19 - COMMent Resolution Meeting (Optional) □ RW1.19 - Finalize Foundation Report □ RW1.19 - Finalize Foundation Report □ RW1.19 - Submit Final Foundation Report to CJV □ RW1.19 - Submit Final Foundation Report to CJV □ RW1.19 - Submit Final Foundation Report to CDOT □ RW1.19 - Submit Final Foundation Report to CDOT	
GW1.19.1090 GW1.19.1120 GW1.19.1130 GW1.19.1140 RW1.19 - Submit GW1.19.1150 RW1.19 - Submit GW1.19.1160 RW1.19 - CDOT GW1.19.1170 RW1.19 - CDOT GW1.19.1170 RW1.19 - CDOT GW1.19.1190 RW1.19 - COOT GW1.19.1190 RW1.19 - COOT GW1.19.1190 RW1.19 - COOT GW1.19.1200 RW1.19 - COOT GW1.19.1200 RW1.19 - COOT GW1.19.1230 RW1.19 - CJV Do GW1.19.1250 RW1.19 - CDOT FW1.19 - COOT RW1.19 - COOT RW1.34 - West of Cook Street GW1.34 - Food GW1.35 - Food GW1.35 - Fo	JV / Interdiscipline part Foundation Report Draft Foundation Report to CJV poument Processing Draft Foundation Report to CDOT Review - Draft Fdn. Report ent Resolution Meeting (Optional) so CDOT Comments proundation Report to CJV poument Processing Final Foundation Report to CJV poument Processing Final Foundation Report to CDOT Review / Acceptance sh Fieldwork / Lab Analysis exploration string se Geotechnical Tech Memo attion Report e Preliminary Draft Foundation Report JV / Interdiscipline e Draft Foundation Report to CJV poument Processing Draft Foundation Report Draft Foundation Report Draft Foundation Report Draft Foundation Report to CJV poument Processing Draft Resolution Meeting (Optional) so CDOT Comments proundation Report JV / Interdiscipline Final Foundation Report JV / Interdiscipline Final Foundation Report Draft Foundation Report JV / Interdiscipline Final Foundation Report JV / Interdiscipline Final Foundation Report JV / Interdiscipline Final Foundation Report to CDOT Review / Acceptance th Fieldwork / Lab Analysis exploration string se Geotechnical Tech Memo attion Report to Preliminary Draft Foundation Report to Praft Foundation Report to Draft Foundation Report	5 6 0 5 0 15 1 1 5 5 5 0 0 5 0 10 125 35 10 20 20 5 95 15 5	5 6 0 5 0 15 1 5 5 5 0 10 125 35 10 20 20 5	11-Jan-18 18-Jan-18 26-Jan-18 26-Jan-18 26-Feb-18 19-Mar-18 27-Mar-18 03-Apr-18 10-Apr-18 19-Feb-18 19-Feb-18 19-Feb-18 26-Feb-18	17-Jan-18 25-Jan-18 25-Jan-18 01-Feb-18 23-Feb-18 16-Mar-18 19-Mar-18 02-Apr-18 09-Apr-18 09-Apr-18 16-Apr-18 16-Apr-18 30-Apr-18 14-Aug-18 06-Apr-18 02-Mar-18	263 263 263 247 247 247 247 247 247 247 247 247 247	II RW1:19 - Finalize Draft Foundation Report II RW1:19 - Finalize Draft Foundation Report RW1:19 - Submit: Draft Foundation Report to CJV RW1:19 - CJV Document: Processing NW1:19 - Submit: Draft Foundation Report to CDOT RW1:19 - CDOT Review - Draft Fdn; Report RW1:19 - Comment Resolution Meeting (Optional) RW1:19 - Address CDOT Comments RW1:19 - Finalize Foundation Report RW1:19 - QC / CJV / Interdiscipline RW1:19 - Submit Final Foundation Report to CJV RW1:19 + CJV Document Processing RW1:19 - Submit Final: Foundation Report to CDOT RW1:19 - CDOT Review / Acceptance
GW1.19.1120 GW1.19.1130 GW1.19.1140 GW1.19.1150 GW1.19.1150 GW1.19.1160 GW1.19.1170 GW1.19.1170 GW1.19.1170 GW1.19.1180 GW1.19.1180 GW1.19.1180 GW1.19.1190 GW1.19.1200 GW1.19.1200 GW1.19.1200 GW1.19.1230 GW1.19.1230 GW1.19.1240 GW1.19.1250 GW1.19.1260 GW1.19.1260 GW1.19.1260 GW1.19.1260 GW1.34.1000 GW1.34.1000 GW1.34.4 - CDOTT GW1.34.1050 GW1.34.1050 GW1.34.1060 GW1.34.1060 GW1.34.1070 GW1.34.1080 GW1.34.1090 GW1.34.1090 GW1.34.1090 GW1.34.1090 GW1.34.1120 GW1.34.1120 GW1.34.1130 GW1.34.1150 GW1.34.1150 GW1.34.1160 GW1.34.1160 GW1.34.1160 GW1.34.1160 GW1.34.1160 GW1.34.1170 GW1.34.1180 GW1.34.1180 GW1.34.1190 GW1.34.1200 GW1.35.1000 G	Partit Foundation Report Draft Foundation Report to CJV Draft Foundation Report to CDOT Review - Draft Fdn. Report ent Resolution Meeting (Optional) is CDOT Comments Proundation Report to CJV Draft Foundation Report Draft Foundation Report to CJV Draft Foundation Report to CDOT Review / Acceptance In Fieldwork / Lab Analysis Report Foundation Report Draft Foundation Report Draft Foundation Report Draft Foundation Report Draft Foundation Report Draft Foundation Report Draft Foundation Report Draft Foundation Report Draft Foundation Report Draft Foundation Report Draft Foundation Report Draft Foundation Report Draft Foundation Report Draft Foundation Report Draft Resolution Meeting (Optional) School Comments Draft Foundation Report Draft Foundation Report Draft Foundation Report Draft Foundation Report Draft Foundation Report Draft Foundation Report Draft Foundation Report Draft Foundation Report Draft Foundation Report Draft Foundation Report Draft Foundation Report Draft Foundation Report to CDOT Review / Acceptance The Fieldwork / Lab Analysis Report Draft Foundation Report	6 0 5 0 15 1 1 5 5 5 0 0 5 0 10 125 35 10 20 20 5 95 15 5	6 0 5 0 15 1 5 5 5 0 10 125 35 10 20 20 5	18-Jan-18 26-Jan-18 26-Jan-18 19-Mar-18 20-Mar-18 27-Mar-18 03-Apr-18 10-Apr-18 19-Feb-18 19-Feb-18 19-Feb-18 26-Feb-18	25-Jan-18 25-Jan-18 01-Feb-18 23-Feb-18 16-Mar-18 19-Mar-18 02-Apr-18 09-Apr-18 09-Apr-18 16-Apr-18 16-Apr-18 30-Apr-18 14-Aug-18 06-Apr-18	263 263 263 247 247 247 247 247 247 247 247 247 247	RW1:19: Finalize Draft Foundation Report RW1:19: Submit: Draft Foundation Report to CJV RW1:19: GJV Document Processing RW1:19: Submit: Draft Foundation Report to CDOT RW1:19: CDOT Review - Draft Fdn: Report RW1:19: CDOT Review - Draft Fdn: Report RW1:19: Comment Resolution Meeting (Optional) RW1:19: Address CDOT Comments RW1:19: Finalize Foundation Report RW1:19: GJV/ Interdiscipline RW1:19: Submit Final Foundation Report to GJV RW1:19: Submit Final Foundation Report to CDOT RW1:19: Submit Final Foundation Report to CDOT RW1:19: CDOT Review / Acceptance
GW1.19.1130 RW1.19 - Submit GW1.19.1140 RW1.19 - CJV Dc GW1.19.1150 RW1.19 - CJV Dc GW1.19.1160 RW1.19 - CDOTT GW1.19.1170 RW1.19 - CODOTT GW1.19.1170 RW1.19 - CDOTT GW1.19.1180 RW1.19 - Addres GW1.19.1180 RW1.19 - Finalize GW1.19.1230 RW1.19 - CJV Dc GW1.19.1230 RW1.19 - Submit GW1.19.1240 RW1.19 - CJV Dc GW1.19.1250 RW1.19 - Submit GW1.19.1260 RW1.19 - CDOTT RW1.34 - West of Cook Street South - Drainage GW1.34.1000 RW1.34 - Field E GW1.34.1030 RW1.34 - Field E GW1.34.1050 RW1.34 - Analysis GW1.34.1060 RW1.34 - Prepar GW1.34.1070 RW1.34 - Founda GW1.34.1070 RW1.34 - Founda GW1.34.1090 RW1.34 - Founda GW1.34.1120 RW1.34 - Submit GW1.34.1130 RW1.34 - Submit GW1.34.1150 RW1.34 - Submit GW1.34.1150 RW1.34 - Submit GW1.34.1160 RW1.34 - CDOT GW1.34.1170 RW1.34 - CDOT GW1.34.1170 RW1.34 - CDOT GW1.34.1170 RW1.34 - CDOT GW1.34.1170 RW1.34 - CDOT GW1.34.1170 RW1.34 - CDOT GW1.34.1190 RW1.34 - Finalize GW1.34.1190 RW1.34 - Addres GW1.34.1190 RW1.34 - CDOT GW1.34.1190 RW1.34 - Submit GW1.34.1190 RW1.34 - CDOT GW1.34.1190 RW1.34 - CDOT GW1.34.1190 RW1.34 - CDOT GW1.34.1190 RW1.34 - Addres GW1.34.1190 RW1.34 - CDOT GW1.34.1230 RW1.34 - Submit GW1.34.1230 RW1.34 - Submit GW1.34.1230 RW1.34 - Submit GW1.34.1250 RW1.34 - Submit GW1.34.1250 RW1.34 - Submit GW1.34.1250 RW1.34 - Submit GW1.34.1250 RW1.34 - Submit GW1.34.1250 RW1.34 - Submit GW1.34.1250 RW1.34 - Submit GW1.34.1250 RW1.34 - Submit GW1.35 - Field E GW1.35.1060 RW1.35 - Field E GW1.35.1060 RW1.35 - Field E GW1.35.1060 RW1.35 - Field E GW1.35.1070 RW1.35 - Field E GW1.35.1070 RW1.35 - Field E GW1.35.1070 RW1.35 - Field E GW1.35.1070 RW1.35 - Field E GW1.35.1070 RW1.35 - Field E GW1.35.1070 RW1.35 - Field E GW1.35.1070 RW1.35 - Field E GW1.35.1070 RW1.35 - Field E GW1.35.1070 RW1.35 - Field E GW1.35.1170 RW1.35 - CDOTT GW1.35.1170 RW1.35 - CDOTT GW1.35.1170 RW1.35 - Addres	Draft Foundation Report to CJV comment Processing Draft Foundation Report to CDOT Review - Draft Fdn. Report ent Resolution Meeting (Optional) is CDOT Comments is Foundation Report JV / Interdiscipline Final Foundation Report to CJV comment Processing Final Foundation Report to CDOT Review / Acceptance is Application Sting is Geotechnical Tech Memo attion Report Draft Foundation Report to CJV comment Processing Final Foundation Report Draft Foundation Report Draft Foundation Report Draft Foundation Report Draft Foundation Report Draft Foundation Report Draft Foundation Report Draft Foundation Report to CDOT Review - Draft Fdn. Report ent Resolution Meeting (Optional) is CDOT Comments Draft Foundation Report to CJV comment Processing Final Foundation Report to CJV comment Processing Final Foundation Report to CDOT Review / Acceptance The Fieldwork / Lab Analysis Application Sting Draft Foundation Report to CDOT Review / Acceptance The Fieldwork / Lab Analysis Application Sting Draft Foundation Report to CDOT Review / Acceptance The Fieldwork / Lab Analysis Application Sting Draft Foundation Report	0 5 0 15 1 1 5 5 5 0 0 10 125 35 10 20 20 5 95 15 5	0 5 0 15 1 5 5 5 0 10 125 35 10 20 20 5	26-Jan-18 26-Feb-18 19-Mar-18 20-Mar-18 27-Mar-18 03-Apr-18 10-Apr-18 19-Feb-18 19-Feb-18 19-Feb-18 26-Feb-18	25-Jan-18 01-Feb-18 23-Feb-18 16-Mar-18 19-Mar-18 02-Apr-18 09-Apr-18 16-Apr-18 16-Apr-18 30-Apr-18 14-Aug-18 06-Apr-18	263 263 247 247 247 247 247 247 247 247 247 247	 RW1.19 - Submit: Draft Foundation Report to CJV RW1.19 - GJV Document Processing RW1.19 - Submit: Draft Foundation Report to CDOT RW1.19 - Submit: Draft Foundation Report RW1.19 - CDOT Review - Draft Fdn; Report RW1.19 - Comment Resolution Meeting (Optional) RW1.19 - Address CDOT Comments RW1.19 - Finalize Foundation Report RW1.19 - QC / CJV/ Interdiscipline RW1.19 - Submit Final Foundation Report to CJV RW1.19 + CJV Document Processing RW1.19 - Submit Final Foundation Report to CDOT RW1.19 - CDOT Review / Acceptance
GW1.19.1140 RW1.19 - CJV Do GW1.19.1150 RW1.19 - Submit GW1.19.1170 RW1.19 - CDOT GW1.19.1170 RW1.19 - COMM GW1.19.1180 RW1.19 - Finalize GW1.19.1190 RW1.19 - Finalize GW1.19.1200 RW1.19 - CJV Do GW1.19.1240 RW1.19 - CJV Do GW1.19.1250 RW1.19 - CDOT FW1.19.1260 RW1.19 - CDOT RW1.34 - West of Cook Street South - Drainage GW1.34.1000 RW1.34 - Geotec GW1.34.1030 RW1.34 - Field E GW1.34.1040 RW1.34 - Field E GW1.34.1050 RW1.34 - Field E GW1.34.1050 RW1.34 - Field E GW1.34.1060 RW1.34 - Prepar GW1.34.1070 RW1.34 - Found GW1.34.1080 RW1.34 - Frepar GW1.34.1090 RW1.34 - Submit GW1.34.1120 RW1.34 - Submit GW1.34.1150 RW1.34 - Submit GW1.34.1160 RW1.34 - Submit GW1.34.1160 RW1.34 - Found GW1.34.1160 RW1.34 - CJV Do GW1.34.1170 RW1.34 - CODOT GW1.34.1180 RW1.34 - Addres GW1.34.1190 RW1.34 - Addres GW1.34.1190 RW1.34 - Submit GW1.34.1190 RW1.34 - Submit GW1.34.1190 RW1.34 - Submit GW1.34.1190 RW1.34 - Submit GW1.34.1190 RW1.34 - Submit GW1.34.1190 RW1.34 - CDOT GW1.34.1190 RW1.34 - Submit GW1.34.120 RW1.34 - Submit GW1.34.120 RW1.34 - Submit GW1.34.120 RW1.34 - Submit GW1.34.120 RW1.34 - Submit GW1.34.120 RW1.34 - Submit GW1.34.120 RW1.34 - Submit GW1.34.120 RW1.34 - Submit GW1.34.120 RW1.34 - Submit GW1.34.120 RW1.34 - Submit GW1.34.120 RW1.34 - Submit GW1.34.120 RW1.34 - Submit GW1.34.120 RW1.34 - Submit GW1.34.120 RW1.34 - Submit GW1.34.120 RW1.35 - Repar GW1.35.100 RW1.35 - Repar GW1.35.100 RW1.35 - Repar GW1.35.100 RW1.35 - Prepar GW1.35.100 RW1.35 - Submit GW1.35.110 RW1.35 - Submit GW1.35.110 RW1.35 - Submit GW1.35.110 RW1.35 - Submit GW1.35.110 RW1.35 - Submit GW1.35.110 RW1.35 - Submit GW1.35.110 RW1.35 - Submit GW1.35.110 RW1.35 - Addres	Draft Foundation Report to CDOT Review - Draft Fdn. Report ent Resolution Meeting (Optional) is CDOT Comments is Foundation Report JV / Interdiscipline Final Foundation Report to CJV iocument Processing Final Foundation Report to CDOT Review / Acceptance is final Foundation Report to CDOT Review / Acceptance is final Foundation Report to CDOT Review / Acceptance is final Foundation Report to CDOT Review / Acceptance is final Foundation Report iocument Processing iocument Processing iocument Processing iocument Processing iocument Processing iocument Processing iocument Processing iocument Processing iocument Report to CDOT Review - Draft Fdn. Report iocument Resolution Meeting (Optional) iocument Processing iocument	5 0 15 1 1 5 5 5 0 0 5 0 10 125 35 10 20 20 5 95 15 5	5 0 15 1 5 5 5 0 5 0 10 125 35 10 20 20 5	26-Feb-18 19-Mar-18 20-Mar-18 27-Mar-18 03-Apr-18 10-Apr-18 17-Apr-18 19-Feb-18 19-Feb-18 19-Feb-18 26-Feb-18	01-Feb-18 23-Feb-18 16-Mar-18 19-Mar-18 26-Mar-18 02-Apr-18 09-Apr-18 16-Apr-18 16-Apr-18 30-Apr-18 14-Aug-18 06-Apr-18 02-Mar-18	263 247 247 247 247 247 247 247 247 247 247	RW1.19 - GJV Document Processing → RW1:19 - Submit Draft Foundation Report to CDOT □ RW1:19 - CDOT Review - Draft Fdn: Report I RW1:19 - Comment Resolution Meeting (Optional) I RW1:19 - Address CDOT Comments I RW1:19 - Finalize Foundation Report I RW1:19 - QC / CJV/ Interdiscipline RW1:19 - Submit Final Foundation Report to CJV I RW1:19 - CJV Document Processing RW1:19 - Submit Final Foundation Report to CDOT I RW1:19 - CDOT Review / Acceptance
GW1.19.1150 RW1.19 - Submit GW1.19.1160 RW1.19 - CDOT GW1.19.1160 RW1.19 - CDOT GW1.19.1170 RW1.19 - COMT GW1.19.1180 RW1.19 - Finalize GW1.19.1190 RW1.19 - Finalize GW1.19.1200 RW1.19 - CJ C C GW1.19.1230 RW1.19 - CJ V DC GW1.19.1250 RW1.19 - CDOT GW1.19.1260 RW1.19 - CDOT GW1.19.1260 RW1.19 - CDOT GW1.19.1260 RW1.34 - Finalize GW1.34.1000 RW1.34 - Finalize GW1.34.1030 RW1.34 - Finalize GW1.34.1050 RW1.34 - Finalize GW1.34.1050 RW1.34 - Finalize GW1.34.1060 RW1.34 - Frepar GW1.34.1070 RW1.34 - Frepar GW1.34.1070 RW1.34 - Frepar GW1.34.1130 RW1.34 - Finalize GW1.34.1130 RW1.34 - Finalize GW1.34.1130 RW1.34 - Submit GW1.34.1150 RW1.34 - Submit GW1.34.1150 RW1.34 - Submit GW1.34.1150 RW1.34 - Submit GW1.34.1150 RW1.34 - Submit GW1.34.1160 RW1.34 - CDOT GW1.34.1170 RW1.34 - CDOT GW1.34.1190 RW1.34 - Submit GW1.34.1190 RW1.34 - Submit GW1.34.1190 RW1.34 - Submit GW1.34.1190 RW1.34 - Submit GW1.34.1190 RW1.34 - Submit GW1.34.1190 RW1.34 - Submit GW1.34.1190 RW1.34 - Submit GW1.34.1190 RW1.34 - Submit GW1.34.1190 RW1.34 - Submit GW1.34.1190 RW1.34 - Submit GW1.34.1200 RW1.34 - Submit GW1.34.1200 RW1.34 - Submit GW1.34.1200 RW1.34 - Submit GW1.34.1200 RW1.34 - Submit GW1.34.1200 RW1.34 - Submit GW1.34.1200 RW1.34 - Submit GW1.34.1200 RW1.35 - Finalize GW1.34.1200 RW1.35 - Finalize GW1.35.1000 RW1.35 - Finalize GW1.35.1000 RW1.35 - Finalize GW1.35.1000 RW1.35 - Finalize GW1.35.1000 RW1.35 - Frepar GW1.35.1000 RW1.35 - Frepar GW1.35.1000 RW1.35 - Frepar GW1.35.1000 RW1.35 - Frepar GW1.35.1000 RW1.35 - Frepar GW1.35.1000 RW1.35 - Frepar GW1.35.1000 RW1.35 - Frepar GW1.35.1000 RW1.35 - Finalize GW1.35.1100 RW1.35 - Submit GW1.35.1100 RW1.35 - Submit GW1.35.1100 RW1.35 - Submit GW1.35.1100 RW1.35 - Submit GW1.35.1100 RW1.35 - CJV DG GW1.35.1100 RW1.35 - CJV DG GW1.35.1100 RW1.35 - CJV DG GW1.35.1100 RW1.35 - CJV DG GW1.35.1100 RW1.35 - CJV DG GW1.35.1100 RW1.35 - CJV DG GW1.35.1100 RW1.35 - CJV DG GW1.35.1100 RW1.35 - CJV DG GW1.35.1100 RW1.35 - Addres	Draft Foundation Report to CDOT Review - Draft Fdn. Report ent Resolution Meeting (Optional) s CDOT Comments e Foundation Report JV / Interdiscipline Final Foundation Report to CJV comment Processing Final Foundation Report to CDOT Review / Acceptance th Fieldwork / Lab Analysis exploration sting s e Geotechnical Tech Memo ation Report e Preliminary Draft Foundation Report JV / Interdiscipline e Draft Foundation Report to CJV comment Processing Draft Foundation Report Draft Foundation Report Ent Resolution Meeting (Optional) s CDOT Comments e Foundation Report JV / Interdiscipline Final Foundation Report Draft Foundation Report ent Resolution Meeting (Optional) s CDOT Comments e Foundation Report foundation Report DV / Interdiscipline Final Foundation Report to CDOT Review - Draft Fdn. Report ent Resolution Meeting (Optional) s Foundation Report DV / Interdiscipline Final Foundation Report to CDOT Review / Acceptance The Fieldwork / Lab Analysis exploration sting S e Geotechnical Tech Memo ation Report e Preliminary Draft Foundation Report JV / Interdiscipline e Draft Foundation Report CJV	0 15 1 5 5 5 0 0 10 125 35 10 20 20 5 95 15 5	0 15 1 5 5 0 5 0 10 125 35 10 20 20 5	26-Feb-18 19-Mar-18 20-Mar-18 27-Mar-18 03-Apr-18 10-Apr-18 17-Apr-18 19-Feb-18 19-Feb-18 19-Feb-18 26-Feb-18	23-Feb-18 16-Mar-18 19-Mar-18 26-Mar-18 02-Apr-18 09-Apr-18 16-Apr-18 16-Apr-18 30-Apr-18 14-Aug-18 06-Apr-18 02-Mar-18	247 247 247 247 247 247 247 247 247 247	◆ RW1:19 - Submit Draft Foundation Report to CDOT □: RW1:19 - CDOT Review - Draft Fdn: Report I: RW1:19 - Comment Resolution Meeting (Optional) II: RW1:19 - Address CDOT Comments II: RW1:19 - Finalize Foundation Report II: RW1:19 - QC / CJV/ Interdiscipline II: RW1:19 - Submit Final Foundation Report to CJV II: RW1:19 - CJV Document Processing II: RW1:19 - Submit Final Foundation Report to CDOT II: RW1:19 - CDOT Review / Acceptance
GW1.19.1160 GW1.19.1170 RW1.19 - CDOT GW1.19.1180 RW1.19 - Commo GW1.19.1180 RW1.19 - Finalize GW1.19.1200 RW1.19 - COV / C GW1.19.1230 RW1.19 - COV / C GW1.19.1230 RW1.19 - CUV / C GW1.19.1240 RW1.19 - CUV / C GW1.19.1250 RW1.19 - CUV / C GW1.19.1260 RW1.19 - CDOT RW1.34 - West of Cook Street South - Drainage GW1.34.1000 RW1.34 - Field E GW1.34.1030 RW1.34 - Field E GW1.34.1050 RW1.34 - Field E GW1.34.1060 RW1.34 - Prepar GW1.34.1070 RW1.34 - Finalize GW1.34.1080 RW1.34 - Finalize GW1.34.1090 RW1.34 - Submit GW1.34.1140 RW1.34 - Submit GW1.34.1150 RW1.34 - SUbmit GW1.34.1150 RW1.34 - CDOT RW1.34 - CDOT GW1.34.1160 RW1.34 - CDOT GW1.34.1170 RW1.34 - COMMo GW1.34.1170 RW1.34 - COMMo GW1.34.1180 RW1.34 - CDOT RW1.34 - COMMo GW1.34.1190 RW1.34 - COMMo GW1.34.1190 RW1.34 - COMMo GW1.34.1190 RW1.34 - COMMo GW1.34.1190 RW1.34 - COMMo GW1.34.1190 RW1.34 - COMMo GW1.34.1190 RW1.34 - COMMo RW1.34 - COMMo GW1.34.1190 RW1.34 - COMMo RW1.35 - COMMo RW1.35 - Field E RW1.35 - Field	Review - Draft Fdn. Report ent Resolution Meeting (Optional) s CDOT Comments e Foundation Report JV / Interdiscipline Final Foundation Report to CJV comment Processing Final Foundation Report to CDOT Review / Acceptance th Fieldwork / Lab Analysis exploration sting se Geotechnical Tech Memo ation Report e Preliminary Draft Foundation Report JV / Interdiscipline e Draft Foundation Report to CJV comment Processing Draft Foundation Report to CDOT Review - Draft Fdn. Report ent Resolution Meeting (Optional) s CDOT Comments e Foundation Report to CJV comment Processing Trial Foundation Report to CJV comment Processing Final Foundation Report to CJV comment Processing Final Foundation Report to CJV comment Processing Final Foundation Report to CDOT Review / Acceptance th Fieldwork / Lab Analysis exploration sting se Geotechnical Tech Memo ation Report e Preliminary Draft Foundation Report DV / Interdiscipline e Draft Foundation Report DV / Interdiscipline e Draft Foundation Report DV / Interdiscipline e Draft Foundation Report DV / Interdiscipline e Draft Foundation Report DV / Interdiscipline e Draft Foundation Report DV / Interdiscipline e Draft Foundation Report DV / Interdiscipline e Draft Foundation Report DV / Interdiscipline e Draft Foundation Report DV / Interdiscipline e Draft Foundation Report DV / Interdiscipline e Draft Foundation Report DV / Interdiscipline e Draft Foundation Report DV / Interdiscipline e Draft Foundation Report DV / Interdiscipline e Draft Foundation Report DV / Interdiscipline e Draft Foundation Report DV / Interdiscipline e Draft Foundation Report DV / Interdiscipline e Draft Foundation Report DV / Interdiscipline	15 1 1 5 5 5 0 0 10 125 35 10 20 20 5 95 15 5	15 1 5 5 5 0 5 0 10 125 35 10 20 20 5 95	19-Mar-18 20-Mar-18 27-Mar-18 03-Apr-18 10-Apr-18 17-Apr-18 19-Feb-18 19-Feb-18 19-Feb-18 26-Feb-18	16-Mar-18 19-Mar-18 26-Mar-18 02-Apr-18 09-Apr-18 16-Apr-18 16-Apr-18 30-Apr-18 14-Aug-18 06-Apr-18	247 247 247 247 247 247 247 247 247 247	□: RW1:19 - CDOT Review - Draft Fdn; Report (I RW1:19 - Comment Resolution Meeting (Optional) I RW1:19 - Address CDOT Comments I RW1:19 - Finallze Foundation Report I RW1:19 - QC / CJV / Interdiscipline RW1:19 - Submit Final Foundation Report to CJV II RW1:19 - CJV Document Processing RW1:19 - Submit Final Foundation Report to CDOT I RW1:19 - CDOT Review / Acceptance
GW1.19.1170 GW1.19.1180 GW1.19.1180 GW1.19.1190 GW1.19.1200 GW1.19.1230 RW1.19 - Submit GW1.19.1240 RW1.19 - Submit GW1.19.1250 RW1.19 - Submit GW1.19.1260 RW1.19 - CDOT RW1.34 - West of Cook Street South - Drainage GW1.34.1030 RW1.34 - Field E GW1.34.1040 RW1.34 - Field E GW1.34.1050 RW1.34 - Field E GW1.34.1060 RW1.34 - Frepar GW1.34.1070 RW1.34 - Frepar GW1.34.1080 RW1.34 - Frepar GW1.34.1120 RW1.34 - Finalize GW1.34.1140 RW1.34 - Submit GW1.34.1150 RW1.34 - Submit GW1.34.1160 RW1.34 - Submit GW1.34.1170 RW1.34 - CJV Do GW1.34.1180 RW1.34 - Submit GW1.34.1180 RW1.34 - CDOT RW1.34 - Finalize GW1.34.1190 RW1.34 - Submit GW1.34.1190 RW1.34 - Submit GW1.34.1190 RW1.34 - Submit GW1.34.1190 RW1.34 - Submit GW1.34.1190 RW1.34 - Submit GW1.34.1200 RW1.34 - Submit GW1.34.1200 RW1.34 - Submit GW1.34.1200 RW1.34 - Submit GW1.34.1200 RW1.34 - Submit GW1.34.1200 RW1.34 - Submit GW1.34.1200 RW1.34 - Submit GW1.34.1200 RW1.34 - Submit GW1.34.1200 RW1.34 - Submit GW1.34.1200 RW1.34 - Submit GW1.34.1200 RW1.34 - Submit GW1.34.1200 RW1.34 - Submit GW1.34.1200 RW1.34 - Submit GW1.34.1200 RW1.35 - Field E GW1.35.1000 RW1.35 - Field E GW1.35.1000 RW1.35 - Field E GW1.35.1000 RW1.35 - Frepar GW1.35.1000 RW1.35 - Frepar GW1.35.1000 RW1.35 - Frepar GW1.35.1000 RW1.35 - Frepar GW1.35.1000 RW1.35 - Frepar GW1.35.1000 RW1.35 - Frepar GW1.35.1000 RW1.35 - Frepar GW1.35.1000 RW1.35 - Frepar GW1.35.1000 RW1.35 - Frepar GW1.35.1000 RW1.35 - Frepar GW1.35.1000 RW1.35 - Frepar GW1.35.1000 RW1.35 - Frepar	ent Resolution Meeting (Optional) s CDOT Comments e Foundation Report JV / Interdiscipline Final Foundation Report to CJV coument Processing Final Foundation Report to CDOT Review / Acceptance th Fieldwork / Lab Analysis exploration sting s e Geotechnical Tech Memo ation Report e Preliminary Draft Foundation Report JV / Interdiscipline e Draft Foundation Report to CJV coument Processing Draft Foundation Report to CDOT Review - Draft Fdn. Report ent Resolution Meeting (Optional) s CDOT Comments e Foundation Report to CJV coument Processing Final Foundation Report to CJV coument Processing Final Foundation Report to CDOT Review - Draft Fdn. Report ent Resolution Meeting (Optional) s CDOT Comments e Foundation Report to CJV coument Processing Final Foundation Report to CDOT Review / Acceptance th Fieldwork / Lab Analysis exploration sting s e Geotechnical Tech Memo ation Report e Preliminary Draft Foundation Report JV / Interdiscipline e Draft Foundation Report Draft Foundation Report Draft Foundation Report Draft Foundation Report Draft Foundation Report Draft Foundation Report Draft Foundation Report Draft Foundation Report Draft Foundation Report Draft Foundation Report Draft Foundation Report Draft Foundation Report Draft Foundation Report Draft Foundation Report Draft Foundation Report Draft Foundation Report Draft Foundation Report to CJV coument Processing	1 5 5 5 0 0 10 125 35 10 20 20 5 95 15 5	1 5 5 5 0 0 5 0 10 125 35 10 20 20 5 95	19-Mar-18 20-Mar-18 27-Mar-18 03-Apr-18 10-Apr-18 17-Apr-18 19-Feb-18 19-Feb-18 19-Feb-18 26-Feb-18	19-Mar-18 26-Mar-18 02-Apr-18 09-Apr-18 16-Apr-18 16-Apr-18 30-Apr-18 14-Aug-18 06-Apr-18	247 247 247 247 247 247 247 247 247 173 192	RW1.19 - Comment Resolution Meeting (Optional) RW1.19 - Address CDOT Comments RW1.19 - Finalize Foundation Report RW1.19 - QC / CJV / Interdiscipline RW1.19 - Submit Final Foundation Report to CJV RW1.19 - CJV Document Processing RW1.19 - Submit Final Foundation Report to CDOT RW1.19 - CDOT Review / Acceptance
GW1.19.1180 RW1.19 - Address GW1.19.1190 RW1.19 - Finalize GW1.19.1200 RW1.19 - CyC / C GW1.19.1230 RW1.19 - CyU D GW1.19.1240 RW1.19 - CyU D GW1.19.1250 RW1.19 - Submit GW1.19.1260 RW1.19 - CDOT RW1.34 - West of Cook Street South - Drainage GW1.34.1000 RW1.34 - Field E GW1.34.1030 RW1.34 - Field E GW1.34.1050 RW1.34 - Analysis GW1.34.1050 RW1.34 - Prepar GW1.34.1060 RW1.34 - Prepar GW1.34.1070 RW1.34 - Founda GW1.34.1070 RW1.34 - Finalize GW1.34.1090 RW1.34 - Finalize GW1.34.1100 RW1.34 - Submit GW1.34.1140 RW1.34 - CDOT GW1.34.1150 RW1.34 - CDOT GW1.34.1150 RW1.34 - CDOT GW1.34.1160 RW1.34 - CDOT GW1.34.1170 RW1.34 - COMM GW1.34.1180 RW1.34 - CDOT GW1.34.1190 RW1.34 - Submit GW1.34.1190 RW1.34 - Submit GW1.34.1100 RW1.34 - CDOT GW1.34.120 RW1.34 - Submit GW1.34.120 RW1.34 - Submit GW1.34.120 RW1.34 - Submit GW1.34.120 RW1.34 - CDOT GW1.34.120 RW1.34 - Submit GW1.34.120 RW1.34 - Submit GW1.34.120 RW1.34 - Submit GW1.34.120 RW1.35 - Finalize GW1.34.120 RW1.35 - Submit GW1.35.100 RW1.35 - Submit GW1.35.100 RW1.35 - Rubmit GW1.35.100 RW1.35 - Finalize GW1.35.100 RW1.35 - Prepar GW1.35.100 RW1.35 - Prepar GW1.35.100 RW1.35 - Prepar GW1.35.100 RW1.35 - Prepar GW1.35.100 RW1.35 - Prepar GW1.35.100 RW1.35 - Prepar GW1.35.100 RW1.35 - Prepar GW1.35.100 RW1.35 - Submit GW1.35.1100 RW1.35 - Submit	s CDOT Comments e Foundation Report JV / Interdiscipline Final Foundation Report to CJV comment Processing Final Foundation Report to CDOT Review / Acceptance th Fieldwork / Lab Analysis coloration string se Geotechnical Tech Memo ation Report the Preliminary Draft Foundation Report JV / Interdiscipline the Draft Foundation Report to CJV comment Processing Draft Foundation Report to CDOT Review - Draft Fdn. Report the Resolution Meeting (Optional) se CDOT Comments the Foundation Report to CJV comment Processing Final Foundation Report to CJV comment Processing Final Foundation Report to CDOT Review - Acceptance the Fieldwork / Lab Analysis comment Processing Final Foundation Report to CDOT Review / Acceptance the Fieldwork / Lab Analysis comment Processing Final Foundation Report to CDOT Review / Acceptance the Fieldwork / Lab Analysis comment Processing Final Foundation Report to CDOT Review / Acceptance the Fieldwork / Lab Analysis comment Processing Final Foundation Report to CDOT Review / Acceptance The Fieldwork / Lab Analysis comment Processing The Fieldwork / Lab Analysis comment Processing The Fieldwork / Lab Analysis comment Processing The Fieldwork / Lab Analysis comment Processing The Fieldwork / Lab Analysis comment Processing The Fieldwork / Lab Analysis comment Processing The Fieldwork / Lab Analysis comment Processing The Fieldwork / Lab Analysis comment Processing The Fieldwork / Lab Analysis comment Processing	5 5 5 0 0 10 125 35 10 20 20 5 95 15 5	5 5 5 0 5 0 10 125 35 10 20 20 5	20-Mar-18 27-Mar-18 03-Apr-18 10-Apr-18 17-Apr-18 19-Feb-18 19-Feb-18 19-Feb-18 26-Feb-18	26-Mar-18 02-Apr-18 09-Apr-18 09-Apr-18 16-Apr-18 16-Apr-18 30-Apr-18 14-Aug-18 06-Apr-18	247 247 247 247 247 247 247 247 173 192	I RW1.19:- Address CDOT Comments I RW1.19:- Finalize Foundation Report I RW1.19:- QC / CJV: / Interdiscipline FRW1.19:- Submit Final Foundation Report to CJV II RW1.19:- CJV Document Processing RW1.19:- Submit Final Foundation Report to CDOT II RW1.19:- CDOT Review / Acceptance
GW1.19.1190 RW1.19 - Finalize GW1.19.1200 RW1.19 - QC / C GW1.19.1230 RW1.19 - Submit GW1.19.1250 RW1.19 - Submit GW1.19.1250 RW1.19 - CDOT GW1.19.1260 RW1.19 - CDOT FW1.34 - West of Cook Street South - Drainage GW1.34.1000 RW1.34 - Geotec GW1.34.1030 RW1.34 - Field E GW1.34.1050 RW1.34 - Field E GW1.34.1060 RW1.34 - Prepar GW1.34.1060 RW1.34 - Prepar GW1.34.1070 RW1.34 - Founda GW1.34.1070 RW1.34 - Founda GW1.34.1090 RW1.34 - Founda GW1.34.1109 RW1.34 - Submit GW1.34.1120 RW1.34 - Submit GW1.34.1150 RW1.34 - Submit GW1.34.1150 RW1.34 - CDOT GW1.34.1160 RW1.34 - CDOT GW1.34.1190 RW1.34 - Submit GW1.34.1190 RW1.34 - Submit GW1.34.1190 RW1.34 - Submit GW1.34.1150 RW1.34 - Submit GW1.34.1150 RW1.34 - Submit GW1.34.1150 RW1.34 - Submit GW1.34.1150 RW1.34 - Submit GW1.34.1150 RW1.34 - Submit GW1.34.1150 RW1.34 - Submit GW1.34.1150 RW1.34 - Submit GW1.34.1150 RW1.34 - Submit GW1.34.1150 RW1.34 - Submit GW1.34.1200 RW1.34 - Submit GW1.34.1200 RW1.34 - Submit GW1.34.1200 RW1.34 - Submit GW1.34.1200 RW1.34 - Submit GW1.34.1200 RW1.35 - Submit GW1.35.1000 RW1.35 - Submit GW1.35.1000 RW1.35 - Field E GW1.35.1000 RW1.35 - Field E GW1.35.1000 RW1.35 - Prepar GW1.35.1000 RW1.35 - Prepar GW1.35.1000 RW1.35 - Prepar GW1.35.1000 RW1.35 - Prepar GW1.35.1000 RW1.35 - Prepar GW1.35.1000 RW1.35 - Submit GW1.35.1100 RW1.35 - Submit	Foundation Report JV / Interdiscipline Final Foundation Report to CJV comment Processing Final Foundation Report to CDOT Review / Acceptance th Fieldwork / Lab Analysis exploration sting se Geotechnical Tech Memo ation Report to Preliminary Draft Foundation Report JV / Interdiscipline to Draft Foundation Report to CJV comment Processing Draft Foundation Report the Resolution Meeting (Optional) se CDOT Comments to Foundation Report to CJV comment Processing Final Foundation Report Tyv / Interdiscipline Final Foundation Report to CJV comment Processing Final Foundation Report Tyv / Interdiscipline Final Foundation Report to CDOT Review / Acceptance th Fieldwork / Lab Analysis exploration sting se Geotechnical Tech Memo ation Report to Preliminary Draft Foundation Report JV / Interdiscipline to Preliminary Draft Foundation Report Tyv / Interdiscipline to Preliminary Draft Foundation Report Tyv / Interdiscipline to Preliminary Draft Foundation Report Tyv / Interdiscipline to Preliminary Draft Foundation Report Tyv / Interdiscipline to Praft Foundation Report Tyv / Interdiscipline to Praft Foundation Report Tyv / Interdiscipline	5 5 0 5 0 10 125 35 10 20 20 5 95 15 5	5 5 0 5 0 10 125 35 10 20 20 5 95	27-Mar-18 03-Apr-18 10-Apr-18 17-Apr-18 19-Feb-18 19-Feb-18 19-Feb-18 26-Feb-18	02-Apr-18 09-Apr-18 16-Apr-18 16-Apr-18 30-Apr-18 14-Aug-18 06-Apr-18 02-Mar-18	247 247 247 247 247 247 247 173 192	RW1.19 - Finalize Foundation Report RW1.19 - QC / CJV/ Interdiscipline RW1.19 - Submit Final Foundation Report to CJV RW1.19 - CJV Document Processing RW1.19 - Submit Final Foundation Report to CDOT RW1.19 - CDOT Review / Acceptance
GW1.19.1200 RW1.19 - QC / C GW1.19.1230 RW1.19 - Submit GW1.19.1250 RW1.19 - CJV DG GW1.19.1260 RW1.19 - CJV DG GW1.19.1260 RW1.19 - CDOT FW1.34 - West of Cook Street South - Drainage GW1.34.1000 RW1.34 - Geotec GW1.34.1030 RW1.34 - Field E GW1.34.1050 RW1.34 - Field E GW1.34.1050 RW1.34 - Prepar GW1.34.1060 RW1.34 - Prepar GW1.34.1070 RW1.34 - Founda GW1.34.1090 RW1.34 - Founda GW1.34.1090 RW1.34 - Submit GW1.34.1120 RW1.34 - Submit GW1.34.1130 RW1.34 - Submit GW1.34.1140 RW1.34 - CJV DG GW1.34.1150 RW1.34 - CDOT GW1.34.1160 RW1.34 - CDOT GW1.34.1190 RW1.34 - Submit GW1.34.1190 RW1.34 - Submit GW1.34.1190 RW1.34 - Submit GW1.34.1190 RW1.34 - Submit GW1.34.1190 RW1.34 - Submit GW1.34.1200 RW1.34 - Submit GW1.34.1200 RW1.34 - Submit GW1.34.1200 RW1.34 - Submit GW1.34.1200 RW1.34 - Submit GW1.34.1250 RW1.34 - Submit GW1.34.1260 RW1.34 - CDOT FW1.35 - Eastbound I-70 to Cook GW1.35.1000 RW1.35 - Geotec GW1.35.1000 RW1.35 - Field E GW1.35.1000 RW1.35 - Field E GW1.35.1000 RW1.35 - Frepar GW1.35.1000 RW1.35 - Frepar GW1.35.1000 RW1.35 - Frepar GW1.35.1000 RW1.35 - Frepar GW1.35.1000 RW1.35 - Frepar GW1.35.1000 RW1.35 - Frepar GW1.35.1000 RW1.35 - Submit GW1.35.1100 RW1.35 - COTM	JV / Interdiscipline Final Foundation Report to CJV comment Processing Final Foundation Report to CDOT Review / Acceptance th Fieldwork / Lab Analysis exploration sting s the Geotechnical Tech Memo tation Report the Preliminary Draft Foundation Report JV / Interdiscipline to Draft Foundation Report to CJV comment Processing Draft Foundation Report the Resolution Meeting (Optional) to CODT Tender Scholler Scholler Final Foundation Report to CJV comment Processing The Comments to Foundation Report To Comments to Foundation Report To CJV comment Processing Final Foundation Report to CJV comment Processing Final Foundation Report to CDOT Review / Acceptance the Fieldwork / Lab Analysis exploration sting to Geotechnical Tech Memo tation Report to Preliminary Draft Foundation Report JV / Interdiscipline to Preliminary Draft Foundation Report To Preliminary Draft Foundation Report To Praft Foundation Report To CJV To Document Processing	5 0 5 0 10 125 35 10 20 20 5 95 15 5	5 0 5 0 10 125 35 10 20 20 5 95	03-Apr-18 10-Apr-18 17-Apr-18 19-Feb-18 19-Feb-18 19-Feb-18 26-Feb-18	09-Apr-18 09-Apr-18 16-Apr-18 16-Apr-18 30-Apr-18 14-Aug-18 06-Apr-18 02-Mar-18	247 247 247 247 247 247 173 192	RW1.19 - QC / CJV / Interdiscipline → RW1.19 - Submit Final Foundation Report to CJV II RW1.19 - CJV Document Processing → RW1.19 - Submit Final/Foundation Report to CDOT RW1.19 - CDOT Review / Acceptance
GW1.19.1230 RW1.19 - Submit GW1.19.1240 RW1.19 - CJV Do GW1.19.1260 RW1.19 - CDOT RW1.34 - West of Cook Street South - Drainage GW1.34.1000 RW1.34 - Geotec GW1.34.1030 RW1.34 - Field E GW1.34.1040 RW1.34 - Lab Te GW1.34.1050 RW1.34 - Prepar GW1.34.1050 RW1.34 - Prepar GW1.34.1070 RW1.34 - Founda GW1.34.1080 RW1.34 - Prepar GW1.34.1090 RW1.34 - Finalize GW1.34.1120 RW1.34 - Finalize GW1.34.1130 RW1.34 - Submit GW1.34.1140 RW1.34 - Submit GW1.34.1150 RW1.34 - CO/T GW1.34.1150 RW1.34 - CO/T GW1.34.1170 RW1.34 - COOT GW1.34.1190 RW1.34 - COOT GW1.34.1190 RW1.34 - COOT GW1.34.1190 RW1.34 - COOT GW1.34.1190 RW1.34 - COOT GW1.34.1190 RW1.34 - Submit GW1.34.1200 RW1.34 - COOT GW1.34.1200 RW1.34 - COOT GW1.34.1200 RW1.34 - COOT GW1.34.1200 RW1.34 - COOT GW1.34.1250 RW1.34 - Submit GW1.34.1250 RW1.34 - Submit GW1.34.1260 RW1.35 - Field E GW1.35.1050 RW1.35 - Field E GW1.35.1050 RW1.35 - Field E GW1.35.1050 RW1.35 - Field E GW1.35.1050 RW1.35 - Field E GW1.35.1050 RW1.35 - Field E GW1.35.1050 RW1.35 - Founda GW1.35.1050 RW1.35 - Frepar GW1.35.1050 RW1.35 - Frepar GW1.35.1050 RW1.35 - Frepar GW1.35.1060 RW1.35 - Frepar GW1.35.1060 RW1.35 - Frepar GW1.35.1070 RW1.35 - Submit GW1.35.1100 RW1.35 - Submit GW1.35.1100 RW1.35 - Submit GW1.35.1100 RW1.35 - Submit GW1.35.1110 RW1.35 - Submit GW1.35.1150 RW1.35 - Submit GW1.35.1150 RW1.35 - Submit GW1.35.1150 RW1.35 - Submit GW1.35.1150 RW1.35 - Submit	Final Foundation Report to CJV coument Processing Final Foundation Report to CDOT Review / Acceptance th Fieldwork / Lab Analysis exploration sting see Geotechnical Tech Memo ation Report exploration Processing Draft Foundation Report Draft Foundation Report Draft Foundation Report to CJV coument Processing Draft Foundation Report exploration Report to CDOT Review - Draft Fdn. Report exploration Report to CDOT Review - Draft Fdn. Report exploration Report to CJV for Resolution Report exploration Report for Comments exploration Report for CJV for Comments exploration Report to CJV for Comment Processing Final Foundation Report to CDOT Review / Acceptance The Fieldwork / Lab Analysis exploration sting see Geotechnical Tech Memo ation Report exploration Report for Preliminary Draft Foundation Report for Preliminary Draft Foundation Report for Draft Foundation Report for Draft Foundation Report for Draft Foundation Report for Draft Foundation Report for Draft Foundation Report for Draft Foundation Report for Draft Foundation Report for Draft Foundation Report for Draft Foundation Report for Draft Foundation Report for Draft Foundation Report for Draft Foundation Report for Draft Foundation Report for Draft Foundation Report for CJV for for Draft Foundation Report for CJV for for Draft Foundation Report for CJV for for Braft Foundation Report for CJV	0 5 0 10 125 35 10 20 20 5 95 15 5	0 5 0 10 125 35 10 20 20 5 95	10-Apr-18 17-Apr-18 19-Feb-18 19-Feb-18 19-Feb-18 26-Feb-18	09-Apr-18 16-Apr-18 16-Apr-18 30-Apr-18 14-Aug-18 06-Apr-18 02-Mar-18	247 247 247 247 173 192	► RW1.19 - Submit Final Foundation Report to CJV □ RW1.19 - CJV Document Processing RW1.19 - Submit Final/Foundation Report to CDOT □ RW1.19 - CDOT Review / Acceptance
GW1.19.1240 GW1.19.1250 GW1.19.1250 RW1.19 - Submit GW1.19.1260 RW1.19 - CDOT RW1.34 - West of Cook Street South - Drainage GW1.34.1000 RW1.34 - Field E GW1.34.1030 RW1.34 - Field E GW1.34.1050 RW1.34 - Lab Te GW1.34.1060 RW1.34 - Founda GW1.34.1060 RW1.34 - Founda GW1.34.1070 RW1.34 - Founda GW1.34.1080 RW1.34 - Founda GW1.34.1090 RW1.34 - Finalize GW1.34.1120 RW1.34 - Submit GW1.34.1130 RW1.34 - Submit GW1.34.1140 RW1.34 - CJV Do GW1.34.1150 RW1.34 - CDOT GW1.34.1170 RW1.34 - CDOT GW1.34.1180 RW1.34 - Finalize GW1.34.1190 RW1.34 - Finalize GW1.34.1190 RW1.34 - Submit GW1.34.1190 RW1.34 - Submit GW1.34.1190 RW1.34 - Submit GW1.34.1190 RW1.34 - Submit GW1.34.1200 RW1.34 - Submit GW1.34.1200 RW1.34 - Submit GW1.34.1250 RW1.34 - CDOT RW1.35 - Finalize GW1.35.1000 RW1.35 - Finalize GW1.35.1030 RW1.35 - Finalize GW1.35.1090 RW1.35 - Frepar GW1.35.1090 RW1.35 - Frepar GW1.35.1100 RW1.35 - Frepar GW1.35.1100 RW1.35 - Frepar GW1.35.1100 RW1.35 - Frepar GW1.35.1100 RW1.35 - Frepar GW1.35.1100 RW1.35 - Frepar GW1.35.1100 RW1.35 - Frepar GW1.35.1100 RW1.35 - Frepar GW1.35.1100 RW1.35 - Frepar GW1.35.1100 RW1.35 - Submit GW1.35.1100 RW1.35 - Submit GW1.35.1100 RW1.35 - Submit GW1.35.1110 RW1.35 - CDOT RW1.35 - CDOT RW1.35 - CDOT RW1.35 - CDOT RW1.35 - CDOT RW1.35 - CDOT RW1.35 - CDOT	procument Processing Final Foundation Report to CDOT Review / Acceptance th Fieldwork / Lab Analysis proportion string see Geotechnical Tech Memo attion Report the Preliminary Draft Foundation Report JV / Interdiscipline the Draft Foundation Report Draft Foundation Report to CJV to the Comment Processing Draft Foundation Report the Resolution Meeting (Optional) see CDOT Comments the Foundation Report to CJV to the Comment Processing Final Foundation Report JV / Interdiscipline Final Foundation Report to CJV to the Comment Processing Final Foundation Report to CDOT Review / Acceptance the Fieldwork / Lab Analysis the Geotechnical Tech Memo attion Report the Preliminary Draft Foundation Report JV / Interdiscipline the Preliminary Draft Foundation Report JV / Interdiscipline the Preliminary Draft Foundation Report JV / Interdiscipline the Preliminary Draft Foundation Report Draft Foundation Report Draft Foundation Report Draft Foundation Report Draft Foundation Report Draft Foundation Report Draft Foundation Report to CJV to the CJV t	5 0 10 125 35 10 20 20 5 95 15 5	5 0 10 125 35 10 20 20 5 95	17-Apr-18 19-Feb-18 19-Feb-18 19-Feb-18 26-Feb-18	16-Apr-18 16-Apr-18 30-Apr-18 14-Aug-18 06-Apr-18 02-Mar-18	247 247 247 173 192	II: RW1.19 ÷ CJV Document Processing RW1.19 ÷ Submit Final Foundation Report to CDOT RW1.19 · CDOT Review / Acceptance
GW1.19.1250 GW1.19.1260 RW1.19 - CDOT RW1.34 - West of Cook Street South - Drainage GW1.34.1000 GW1.34.1030 GW1.34.1030 GW1.34.1050 GW1.34.1060 GW1.34.1060 GW1.34.1060 GW1.34.1070 GW1.34.1080 GW1.34.1080 GW1.34.1090 GW1.34.1120 GW1.34.1120 GW1.34.1130 GW1.34.1140 GW1.34.1150 GW1.34.1150 GW1.34.1150 GW1.34.1150 GW1.34.1150 GW1.34.1150 GW1.34.1150 GW1.34.1150 GW1.34.1160 GW1.34.1160 GW1.34.1170 GW1.34.1180 GW1.34.1180 GW1.34.1180 GW1.34.1180 GW1.34.1180 GW1.34.1180 GW1.34.1180 GW1.34.1200 GW1.34.1200 GW1.34.1200 GW1.34.1200 GW1.34.1200 GW1.34.1250 GW1.34.1250 GW1.34.1250 GW1.34.1250 GW1.34.1250 GW1.34.1250 GW1.34.1250 GW1.34.1250 GW1.34.1250 GW1.34.1250 GW1.34.1250 GW1.34.1250 GW1.34.1250 GW1.34.1250 GW1.35.1050 GW1.35.1060 GW1.35.1070 GW1.35.1080 GW1.35.1090 GW1.3	Final Foundation Report to CDOT Review / Acceptance th Fieldwork / Lab Analysis exploration sting see Geotechnical Tech Memo ation Report e Preliminary Draft Foundation Report JV / Interdiscipline e Draft Foundation Report to CJV coument Processing Draft Foundation Report ent Resolution Meeting (Optional) se CDOT Comments e Foundation Report JV / Interdiscipline Final Foundation Report to CJV coument Processing Final Foundation Report JV / Interdiscipline Final Foundation Report to CJV coument Processing Final Foundation Report to CDOT Review / Acceptance th Fieldwork / Lab Analysis exploration sting see Geotechnical Tech Memo ation Report e Preliminary Draft Foundation Report JV / Interdiscipline e Draft Foundation Report Draft Foundation Report Draft Foundation Report Draft Foundation Report Draft Foundation Report Draft Foundation Report Draft Foundation Report to CJV coument Processing	0 10 125 35 10 20 20 5 95 15 5	0 10 125 35 10 20 20 5 95	17-Apr-18 19-Feb-18 19-Feb-18 19-Feb-18 26-Feb-18	16-Apr-18 30-Apr-18 14-Aug-18 06-Apr-18 02-Mar-18	247 247 173 192	● RW1.19 - Submit Final Foundation Report to CDOT □ RW1.19 - CDOT Review / Acceptance
GW1.19.1260 RW1.19 - CDOT RW1.34 - West of Cook Street South - Drainage GW1.34.1000 RW1.34 - Geotec GW1.34.1030 RW1.34 - Field E GW1.34.1050 RW1.34 - Lab Ter GW1.34.1060 RW1.34 - Prepar GW1.34.1070 RW1.34 - Founda GW1.34.1080 RW1.34 - Prepar GW1.34.1090 RW1.34 - Prepar GW1.34.1120 RW1.34 - Submit GW1.34.1140 RW1.34 - CDOT GW1.34.1150 RW1.34 - CDOT GW1.34.1170 RW1.34 - CDOT GW1.34.1180 RW1.34 - CDOT GW1.34.1190 RW1.34 - Submit RW1.34 - CDOT GW1.34.1190 RW1.34 - Submit RW1.34 - CDOT RW1.34 - CDOT GW1.34.1190 RW1.34 - Submit RW1.34 - CDOT RW1.34 - CDOT RW1.34 - CDOT RW1.34 - CDOT RW1.34 - CDOT RW1.34 - CDOT RW1.34 - CDOT RW1.34 - CDOT RW1.34 - CDOT RW1.34 - CDOT RW1.34 - CDOT RW1.34 - CDOT RW1.35 - Field E GW1.34 - CDOT RW1.35 - CDOT RW1.35 - CDOT RW1.35 - Field E GW1.35 - CDOT RW1.35 - Submit RW1.35 - Submit RW1.35 - Submit RW1.35 - Submit RW1.35 - CDOT RW1.35 - CDOT RW1.35 - CDOT RW1.35 - CDOT RW1.35 - CDOT RW1.35 - CDOT RW1.35 - CDOT RW1.35 - CDOT RW1.35 - CDOT RW1.35 - CDOT	Review / Acceptance th Fieldwork / Lab Analysis exploration sting see Geotechnical Tech Memo ation Report e Preliminary Draft Foundation Report JV / Interdiscipline e Draft Foundation Report to CJV coument Processing Draft Foundation Report to CDOT Review - Draft Fdn. Report ent Resolution Meeting (Optional) se CDOT Comments Foundation Report JV / Interdiscipline Final Foundation Report to CJV coument Processing Final Foundation Report to CJV recument Processing Final Foundation Report to CDOT Review / Acceptance th Fieldwork / Lab Analysis exploration sting see Geotechnical Tech Memo ation Report e Preliminary Draft Foundation Report JV / Interdiscipline e Draft Foundation Report Draft Foundation Report Draft Foundation Report Draft Foundation Report Draft Foundation Report Draft Foundation Report Draft Foundation Report to CJV pocument Processing	10 125 35 10 20 20 5 95 15 5	10 125 35 10 20 20 5 95	19-Feb-18 19-Feb-18 19-Feb-18 26-Feb-18	30-Apr-18 14-Aug-18 06-Apr-18 02-Mar-18	247 173 192	□ RW1.19:-CDOT Review / Acceptance
RW1.34 - West of Cook Street South - Drainage GW1.34.1000 RW1.34 - Geotec GW1.34.1030 RW1.34 - Field E GW1.34.1050 RW1.34 - Analysis GW1.34.1060 RW1.34 - Prepar GW1.34.1070 RW1.34 - Founda GW1.34.1070 RW1.34 - Prepar GW1.34.1080 RW1.34 - Prepar GW1.34.1090 RW1.34 - Finalize GW1.34.1120 RW1.34 - Submit GW1.34.1130 RW1.34 - Submit GW1.34.1140 RW1.34 - CJV Dot GW1.34.1150 RW1.34 - CDOT GW1.34.1160 RW1.34 - CDOT GW1.34.1170 RW1.34 - COOT GW1.34.1170 RW1.34 - Finalize GW1.34.1170 RW1.34 - Finalize GW1.34.1170 RW1.34 - Submit GW1.34.1190 RW1.34 - Submit GW1.34.1200 RW1.34 - Submit GW1.34.1200 RW1.34 - Submit GW1.34.1200 RW1.34 - CJV Dot GW1.34.1250 RW1.34 - CDOT GW1.34.1260 RW1.34 - CDOT RW1.35 - Eastbound I-70 to Cook GW1.35.1030 RW1.35 - Field E GW1.35.1030 RW1.35 - Field E GW1.35.1050 RW1.35 - Frepar GW1.35.1050 RW1.35 - Prepar GW1.35.1050 RW1.35 - Finalize GW1.35.1050 RW1.35 - Prepar GW1.3	th Fieldwork / Lab Analysis exploration sting see Geotechnical Tech Memo ation Report ee Preliminary Draft Foundation Report JV / Interdiscipline ee Draft Foundation Report to CJV brownent Processing Draft Foundation Report to CDOT Review - Draft Fdn. Report ent Resolution Meeting (Optional) es CDOT Comments ee Foundation Report to CJV brownent Processing JV / Interdiscipline Final Foundation Report to CJV brownent Processing Final Foundation Report to CDOT Review / Acceptance the Fieldwork / Lab Analysis ee Geotechnical Tech Memo ation Report ee Preliminary Draft Foundation Report JV / Interdiscipline ee Draft Foundation Report Draft Foundation Report Draft Foundation Report Draft Foundation Report Draft Foundation Report Draft Foundation Report Draft Foundation Report Draft Foundation Report to CJV brownent Processing	125 35 10 20 20 5 95 15 5	125 35 10 20 20 5 95	19-Feb-18 19-Feb-18 19-Feb-18 26-Feb-18	14-Aug-18 06-Apr-18 02-Mar-18	173 192	
GW1.34.1000 GW1.34.1030 RW1.34 - Field E GW1.34.1040 RW1.34 - Lab Te GW1.34.1050 RW1.34 - Prepar GW1.34.1060 RW1.34 - Prepar GW1.34.1070 RW1.34 - Prepar GW1.34.1080 RW1.34 - Prepar GW1.34.1090 RW1.34 - RW1.34 - Prepar GW1.34.1120 RW1.34 - Finalize GW1.34.1130 RW1.34 - Submit GW1.34.1140 RW1.34 - CJV Do GW1.34.1160 RW1.34 - COOT GW1.34.1170 RW1.34 - COOT GW1.34.1190 RW1.34 - RW1.34 - Comm GW1.34.1190 RW1.34 - RW1.34 - COOT RW1.34.1200 RW1.34 - Finalize GW1.34.1200 RW1.34 - Submit GW1.34.1200 RW1.34 - Submit RW1.34 - COOT RW1.34 - COOT RW1.34 - COOT RW1.35 - Finalize RW1.35 - RW1.35 - RW1.35 - Repar RW1.35 - RW1.35 - RW1.35 - Repar RW1.35 - RW1.35 - RW1.35 - Repar RW1.35 - RW1.35 - RW1.35 - Repar RW1.35 - RW1.35 - RW1.35 - Repar RW1.35 - RW1.35 - RW1.35 - Repar RW1.35 - RW1.35 - RW1.35 - Repar RW1.35 - RW1.35 - RW1.35 - RW1.35 - Repar RW1.35 - RW1.	th Fieldwork / Lab Analysis exploration sting see Geotechnical Tech Memo ation Report exploration by / Interdiscipline exploration Report by Interdiscipline exploration Report to CJV bocument Processing Draft Foundation Report to CDOT Review - Draft Fdn. Report exploration Meeting (Optional) exploration Report by / Interdiscipline Final Foundation Report to CJV bocument Processing Final Foundation Report to CJV bocument Processing Final Foundation Report to CDOT Review / Acceptance th Fieldwork / Lab Analysis exploration sting exploration sting exploration sting exploration the Preliminary Draft Foundation Report by / Interdiscipline exploration Report exploration sting exploration stin	35 10 20 20 5 95 15 5	35 10 20 20 5 95	19-Feb-18 19-Feb-18 26-Feb-18	06-Apr-18 02-Mar-18	192	□ RW1.34 - Geotech Fieldwork / Lab Analysis
GW1.34.1000 GW1.34.1030 RW1.34 - Field E GW1.34.1040 RW1.34 - Lab Te GW1.34.1050 RW1.34 - Prepar GW1.34.1060 RW1.34 - Prepar GW1.34.1070 RW1.34 - Prepar GW1.34.1080 RW1.34 - Prepar GW1.34.1090 RW1.34 - RW1.34 - Prepar GW1.34.1120 RW1.34 - Finalize GW1.34.1130 RW1.34 - Submit GW1.34.1140 RW1.34 - CJV Do GW1.34.1160 RW1.34 - COOT GW1.34.1170 RW1.34 - COOT GW1.34.1190 RW1.34 - RW1.34 - Comm GW1.34.1190 RW1.34 - RW1.34 - COOT RW1.34.1200 RW1.34 - Finalize GW1.34.1200 RW1.34 - Submit GW1.34.1200 RW1.34 - Submit RW1.34 - COOT RW1.34 - COOT RW1.34 - COOT RW1.35 - Finalize RW1.35 - RW1.35 - RW1.35 - Repar RW1.35 - RW1.35 - RW1.35 - Repar RW1.35 - RW1.35 - RW1.35 - Repar RW1.35 - RW1.35 - RW1.35 - Repar RW1.35 - RW1.35 - RW1.35 - Repar RW1.35 - RW1.35 - RW1.35 - Repar RW1.35 - RW1.35 - RW1.35 - Repar RW1.35 - RW1.35 - RW1.35 - RW1.35 - Repar RW1.35 - RW1.	th Fieldwork / Lab Analysis exploration sting see Geotechnical Tech Memo ation Report exploration by / Interdiscipline exploration Report by Interdiscipline exploration Report to CJV bocument Processing Draft Foundation Report to CDOT Review - Draft Fdn. Report exploration Meeting (Optional) exploration Report by / Interdiscipline Final Foundation Report to CJV bocument Processing Final Foundation Report to CJV bocument Processing Final Foundation Report to CDOT Review / Acceptance th Fieldwork / Lab Analysis exploration sting exploration exploration sting exploration sting exploration sting exploration sting exploration sting exploration sting exploration sting exploration sting exploration sting exploration sting exp	35 10 20 20 5 95 15 5	10 20 20 5 95	19-Feb-18 26-Feb-18	06-Apr-18 02-Mar-18	11-1-1	■ RW1.34 - Geotech Fieldwork / Lab Analysis
GW1.34.1030 RW1.34 - Field E GW1.34.1040 RW1.34 - Lab Ter GW1.34.1050 RW1.34 - Prepar GW1.34.1060 RW1.34 - Prepar GW1.34.1080 RW1.34 - Prepar GW1.34.1090 RW1.34 - Prepar GW1.34.1120 RW1.34 - Finalize GW1.34.1130 RW1.34 - CJV Do GW1.34.1150 RW1.34 - CDOT GW1.34.1150 RW1.34 - CDOT GW1.34.1170 RW1.34 - Comm GW1.34.1180 RW1.34 - Chorm GW1.34.1190 RW1.34 - Comm GW1.34.1190 RW1.34 - Submit GW1.34.1190 RW1.34 - CDOT GW1.34.1190 RW1.34 - Submit GW1.34.1200 RW1.34 - Submit GW1.34.1200 RW1.34 - Submit GW1.34.1200 RW1.34 - Submit GW1.34.1230 RW1.34 - Submit GW1.34.1250 RW1.34 - CDOT FW1.35 - Eastbound I-70 to Cook GW1.35.1050 RW1.35 - Field E GW1.35.1050 RW1.35 - Field E GW1.35.1050 RW1.35 - Frepar GW1.35.1050 RW1.35 - Frepar GW1.35.1050 RW1.35 - Frepar GW1.35.1050 RW1.35 - Frepar GW1.35.1050 RW1.35 - Frepar GW1.35.1050 RW1.35 - Frepar GW1.35.1050 RW1.35 - Frepar GW1.35.1050 RW1.35 - Frepar GW1.35.1050 RW1.35 - Frepar GW1.35.1050 RW1.35 - Frepar GW1.35.1060 RW1.35 - Frepar GW1.35.1050 RW1.35 - Frepar GW1.35.1050 RW1.35 - Frepar GW1.35.1050 RW1.35 - Frepar GW1.35.1050 RW1.35 - Submit GW1.35.1120 RW1.35 - Submit GW1.35.1120 RW1.35 - Submit GW1.35.1150 RW1.35 - CDOT GW1.35.1160 RW1.35 - CDOT GW1.35.1170 RW1.35 - Addres	exploration sting geographic String geographic S	10 20 20 5 95 15 5	10 20 20 5 95	19-Feb-18 26-Feb-18	02-Mar-18	11-1-1	
GW1.34.1040 RW1.34 - Lab Tet GW1.34.1050 RW1.34 - Analysis GW1.34.1060 RW1.34 - Prepar GW1.34.1070 RW1.34 - Founda GW1.34.1080 RW1.34 - Prepar GW1.34.1090 RW1.34 - GC / C GW1.34.1120 RW1.34 - Finalize GW1.34.1130 RW1.34 - Submit GW1.34.1140 RW1.34 - CDOT GW1.34.1160 RW1.34 - CDOT GW1.34.1170 RW1.34 - COOT GW1.34.1180 RW1.34 - RW1.34 - COOT GW1.34.1190 RW1.34 - RW1.34 - COOT GW1.34.1190 RW1.34 - RW1.34 - Submit RW1.34 - Submit GW1.34.1200 RW1.34 - Submit RW1.34 - Submit RW1.34 - Submit RW1.34 - Submit RW1.35 - Finalize RW1.35 - Finalize RW1.35 - Finalize RW1.35 - Founda	sting Be Geotechnical Tech Memo ation Report Be Preliminary Draft Foundation Report JV / Interdiscipline Be Draft Foundation Report Draft Foundation Report to CJV Document Processing Draft Foundation Report to CDOT Review - Draft Fdn. Report Bethe Resolution Meeting (Optional) BE CDOT Comments BE Foundation Report JV / Interdiscipline Final Foundation Report to CJV Document Processing Final Foundation Report to CDOT Review / Acceptance The Fieldwork / Lab Analysis Report BE Geotechnical Tech Memo Sting BE Geotechnical Tech Memo Sting Report BE Preliminary Draft Foundation Report JV / Interdiscipline BE Draft Foundation Report Draft Foundation Report Draft Foundation Report Draft Foundation Report Draft Foundation Report Draft Foundation Report Draft Foundation Report to CJV Document Processing	20 20 5 95 15 5	20 20 5 95	26-Feb-18			□ RW1.34 - Field Exploration
GW1.34.1050 GW1.34.1060 RW1.34 - Prepar GW1.34.1070 RW1.34 - Founda GW1.34.1080 RW1.34 - Prepar GW1.34.1090 RW1.34 - Prepar GW1.34.1120 RW1.34 - Finalize GW1.34.1130 RW1.34 - Submit GW1.34.1140 RW1.34 - CDV D GW1.34.1150 RW1.34 - CDOT GW1.34.1170 RW1.34 - CDOT GW1.34.1180 RW1.34 - Finalize GW1.34.1190 RW1.34 - Finalize GW1.34.1190 RW1.34 - Submit GW1.34.1200 RW1.34 - Submit GW1.34.1200 RW1.34 - Submit GW1.34.1250 RW1.34 - CDOT RW1.34 - CDOT RW1.35 - Eastbound I-70 to Cook GW1.35.1030 RW1.35 - Field E GW1.35.1040 RW1.35 - Field E GW1.35.1050 RW1.35 - RW1.35 - Field E GW1.35.1060 RW1.35 - Prepar GW1.35.1070 RW1.35 - Prepar GW1.35.1080 RW1.35 - Prepar GW1.35.1120 RW1.35 - Submit GW1.35.1130 RW1.35 - Submit GW1.35.1140 RW1.35 - Submit GW1.35.1150 RW1.35 - Submit GW1.35.1150 RW1.35 - Submit GW1.35.1150 RW1.35 - CDOT GW1.35.1170 RW1.35 - CDOT GW1.35.1170 RW1.35 - CDOT RW1.35 - CDOT GW1.35.1170 RW1.35 - CDOT GW1.35.1170 RW1.35 - CDOT GW1.35.1170 RW1.35 - CDOT GW1.35.1170 RW1.35 - CDOT GW1.35.1170 RW1.35 - CDOT GW1.35.1170 RW1.35 - CDOT GW1.35.1170 RW1.35 - CDOT GW1.35.1170 RW1.35 - CDOT	e Geotechnical Tech Memo ation Report e Preliminary Draft Foundation Report JV / Interdiscipline e Draft Foundation Report to CJV bocument Processing Draft Foundation Report to CDOT Review - Draft Fdn. Report ent Resolution Meeting (Optional) s CDOT Comments e Foundation Report JV / Interdiscipline Final Foundation Report to CJV bocument Processing Final Foundation Report to CDOT Review / Acceptance th Fieldwork / Lab Analysis exploration string s e Geotechnical Tech Memo ation Report JV / Interdiscipline e Preliminary Draft Foundation Report JV / Interdiscipline e Draft Foundation Report Draft Foundation Report Draft Foundation Report Draft Foundation Report Draft Foundation Report Draft Foundation Report Draft Foundation Report Draft Foundation Report to CJV bocument Processing	20 5 95 15 5	20 5 95			192	□ RW1.34 - Lab/Testing
GW1.34.1060 GW1.34.1070 RW1.34 - Prepar GW1.34.1080 RW1.34 - Prepar GW1.34.1090 RW1.34 - QC / C GW1.34.1120 RW1.34 - Submit GW1.34.1130 RW1.34 - CDV D GW1.34.1150 RW1.34 - CDV D GW1.34.1160 RW1.34 - CDOT GW1.34.1170 RW1.34 - CDOT GW1.34.1180 RW1.34 - CDOT GW1.34.1190 RW1.34 - Finalize GW1.34.1190 RW1.34 - Submit GW1.34.1200 RW1.34 - Submit GW1.34.1200 RW1.34 - CDOT GW1.34.1250 RW1.34 - CDOT GW1.34.1250 RW1.34 - CDOT RW1.35 - Eastbound I-70 to Cook GW1.35.1000 RW1.35 - Field E GW1.35.1000 RW1.35 - Field E GW1.35.1050 RW1.35 - RW1.35 - Field E GW1.35.1060 RW1.35 - RW1.35 - Frepar GW1.35.1070 RW1.35 - Founda GW1.35.1090 RW1.35 - Prepar GW1.35.1090 RW1.35 - Prepar GW1.35.1120 RW1.35 - Submit GW1.35.1120 RW1.35 - Submit GW1.35.1150 RW1.35 - CDOT GW1.35.1150 RW1.35 - CDOT GW1.35.1160 RW1.35 - CDOT GW1.35.1170 RW1.35 - CDOT GW1.35.1170 RW1.35 - CDOT GW1.35.1170 RW1.35 - CDOT GW1.35.1170 RW1.35 - CDOT GW1.35.1170 RW1.35 - CDOT GW1.35.1170 RW1.35 - CDOT GW1.35.1170 RW1.35 - CDOT GW1.35.1170 RW1.35 - CDOT GW1.35.1170 RW1.35 - CDOT GW1.35.1170 RW1.35 - CDOT	e Geotechnical Tech Memo ation Report e Preliminary Draft Foundation Report JV / Interdiscipline e Draft Foundation Report Draft Foundation Report to CJV bocument Processing Draft Foundation Report to CDOT Review - Draft Fdn. Report ent Resolution Meeting (Optional) s c CDOT Comments e Foundation Report JV / Interdiscipline Final Foundation Report to CJV bocument Processing Final Foundation Report to CDOT Review / Acceptance th Fieldwork / Lab Analysis exploration string s e Geotechnical Tech Memo ation Report DV / Interdiscipline e Draft Foundation Report DV / Interdiscipline e Draft Foundation Report Draft Foundation Report Draft Foundation Report Draft Foundation Report Draft Foundation Report Draft Foundation Report Draft Foundation Report to CJV bocument Processing	5 95 15 5	5 95	12-IVIAI-10	06-Apr-18	192	RW1.34 - Analysis
GW1.34.1070 GW1.34.1080 GW1.34.1090 GW1.34.1090 RW1.34 - Prepart GW1.34.1120 RW1.34 - Finalize GW1.34.1130 RW1.34 - CJV Dot GW1.34.1140 RW1.34 - CDDT GW1.34.1160 RW1.34 - CDDT GW1.34.1180 RW1.34 - Finalize GW1.34.1190 RW1.34 - Finalize GW1.34.1190 RW1.34 - Finalize GW1.34.1190 RW1.34 - Submit RW1.34 - Common GW1.34.1200 RW1.34 - Submit RW1.34 - Submit RW1.34 - Submit RW1.34 - Submit RW1.34 - Submit RW1.34 - Submit RW1.34 - Submit RW1.35 - Finalize RW1.35 - Finalize RW1.35 - Finalize RW1.35 - Founda RW1.3	ation Report e Preliminary Draft Foundation Report JV / Interdiscipline e Draft Foundation Report Draft Foundation Report to CJV bocument Processing Draft Foundation Report to CDOT Review - Draft Fdn. Report ent Resolution Meeting (Optional) is CDOT Comments e Foundation Report JV / Interdiscipline Final Foundation Report to CJV bocument Processing Final Foundation Report to CDOT Review / Acceptance The Fieldwork / Lab Analysis exploration string se exploration Report exploration Re	95 15 5	95	19-Mar-18	23-Mar-18	208	I: RW1.34 - Prepare Geotechnical Tech Memo
GW1.34.1080 GW1.34.1090 RW1.34 - Prepar GW1.34.1120 RW1.34 - Finalize GW1.34.1130 RW1.34 - Submit GW1.34.1150 RW1.34 - Submit GW1.34.1150 RW1.34 - Submit GW1.34.1160 RW1.34 - CDOT GW1.34.1180 RW1.34 - Finalize GW1.34.1190 RW1.34 - Finalize GW1.34.1200 RW1.34 - Submit GW1.34.1230 RW1.34 - Submit GW1.34.1240 RW1.34 - CDOT RW1.34 - Submit GW1.34.1250 RW1.34 - Submit GW1.34.1260 RW1.35 - Eastbound I-70 to Cook GW1.35.1000 RW1.35 - Finalize GW1.35.1030 RW1.35 - Finalize RW1.35 - RW1.35 - Finalize RW1.35 - RW1.35 - RW1.35 - Finalize RW1.35 - RW1.35 - RW1.35 - Finalize RW1.35 - RW1.35 - RW1.35 - Finalize RW1.35 - RW1.35 - RW1.35 - Finalize RW1.35 - RW1.35 - RW1.35 - Finalize RW1.35 - RW1.35 - RW1.35 - Finalize RW1.35 - RW1.35 - RW1.35 - RW1.35 - Finalize RW1.35 - R	e Preliminary Draft Foundation Report JV / Interdiscipline e Draft Foundation Report Draft Foundation Report to CJV Document Processing Draft Foundation Report to CDOT Review - Draft Fdn. Report ent Resolution Meeting (Optional) is CDOT Comments e Foundation Report JV / Interdiscipline Final Foundation Report to CJV Document Processing Final Foundation Report to CDOT Review / Acceptance The Fieldwork / Lab Analysis exploration string se Geotechnical Tech Memo attion Report Draft Foundation Report to CJV Document Processing	15 5 5					
GW1.34.1090 GW1.34.1120 GW1.34.1130 GW1.34.1130 GW1.34.1140 GW1.34.1150 GW1.34.1150 GW1.34.1160 GW1.34.1160 GW1.34.1170 GW1.34.1180 GW1.34.1190 GW1.34.1190 GW1.34.1200 GW1.34.1200 GW1.34.1200 GW1.34.1250 GW1.34.1250 GW1.34.1250 GW1.34.1250 GW1.34.1260 GW1.35.1050 GW1.3	JV / Interdiscipline Paraft Foundation Report Draft Foundation Report to CJV Document Processing Draft Foundation Report to CDOT Review - Draft Fdn. Report ent Resolution Meeting (Optional) S CDOT Comments P Foundation Report JV / Interdiscipline Final Foundation Report to CJV Document Processing Final Foundation Report to CDOT Review / Acceptance The Fieldwork / Lab Analysis Exploration Sting Sele Geotechnical Tech Memo Station Report Draft Foundation Report to CJV Document Processing	5 5	15	02-Apr-18	14-Aug-18	173	RW1.34 - Foundation Report
GW1.34.1120 GW1.34.1130 RW1.34 - Submit GW1.34.1140 RW1.34 - CJV Do GW1.34.1150 RW1.34 - CDOT GW1.34.1160 RW1.34 - CDOT GW1.34.1170 RW1.34 - CDOT GW1.34.1180 RW1.34 - Addres GW1.34.1190 RW1.34 - Finalize GW1.34.1200 RW1.34 - Submit GW1.34.1230 RW1.34 - CJV Do GW1.34.1250 RW1.34 - CJV Do GW1.34.1250 RW1.34 - CDOT RW1.35 - Eastbound I-70 to Cook GW1.35.1000 RW1.35 - Field E GW1.35.1030 RW1.35 - Field E GW1.35.1050 RW1.35 - RW1.35 - Field E GW1.35.1050 RW1.35 - RW1.35 - Frepar GW1.35.1060 RW1.35 - Prepar GW1.35.1080 RW1.35 - Prepar GW1.35.1090 RW1.35 - Prepar GW1.35.1090 RW1.35 - Submit GW1.35.1120 RW1.35 - Submit GW1.35.1130 RW1.35 - Submit GW1.35.1140 RW1.35 - Submit GW1.35.1150 RW1.35 - Submit GW1.35.1150 RW1.35 - CDOT GW1.35.1160 RW1.35 - CDOT GW1.35.1170 RW1.35 - CDOT GW1.35.1170 RW1.35 - CDOT GW1.35.1170 RW1.35 - COOT GW1.35.1170 RW1.35 - COOTM	Part Foundation Report Draft Foundation Report to CJV Document Processing Draft Foundation Report to CDOT Review - Draft Fdn. Report ent Resolution Meeting (Optional) S CDOT Comments Proundation Report JV / Interdiscipline Final Foundation Report to CJV Document Processing Final Foundation Report to CDOT Review / Acceptance The Fieldwork / Lab Analysis Exploration Sting Sele Geotechnical Tech Memo Aution Report Draft Foundation Report to CJV Document Processing	5		02-Apr-18	20-Apr-18	192	□ RW1,34 - Prepare Preliminary Draft Foundation Report
GW1.34.1130 GW1.34.1140 GW1.34 - CJV Do GW1.34.1150 GW1.34.1150 GW1.34.1160 GW1.34.1170 GW1.34 - CDOT GW1.34.1180 GW1.34.1190 GW1.34.1190 GW1.34.1200 GW1.34.1230 GW1.34.1230 GW1.34.1250 GW1.34.1250 GW1.34.1250 GW1.34.1250 RW1.34 - CJV Do GW1.34.1260 RW1.34 - CDOT FW1.35 - Eastbound I-70 to Cook GW1.35.1000 GW1.35.1000 GW1.35.1030 GW1.35.1030 GW1.35.1030 GW1.35.1030 GW1.35.1030 GW1.35.1030 GW1.35.1030 GW1.35.1030 GW1.35.1030 GW1.35.1030 GW1.35.1030 GW1.35.1030 GW1.35.1030 GW1.35.1030 GW1.35.1030 GW1.35.1035 - Fipeld E GW1.35.1040 GW1.35.1050	Draft Foundation Report to CJV comment Processing Draft Foundation Report to CDOT Review - Draft Fdn. Report ent Resolution Meeting (Optional) is CDOT Comments is CDOT Comments is Foundation Report JV / Interdiscipline Final Foundation Report to CJV comment Processing Final Foundation Report to CDOT Review / Acceptance The Fieldwork / Lab Analysis exploration string se is Geotechnical Tech Memo attion Report is Preliminary Draft Foundation Report JV / Interdiscipline is Draft Foundation Report Draft Foundation Report Draft Foundation Report Draft Foundation Report to CJV comment Processing	-	5	23-Apr-18	27-Apr-18	192	It RW1:34:- QC://CJV / Interdiscipline
GW1.34.1140 GW1.34 - CJV Do GW1.34.1150 RW1.34 - Submit GW1.34.1170 RW1.34 - CDOT GW1.34.1180 RW1.34 - COOT GW1.34.1180 RW1.34 - Address GW1.34.1200 RW1.34 - Finalize GW1.34.1230 RW1.34 - Submit GW1.34.1250 RW1.34 - Submit GW1.34.1250 RW1.34 - CDOT RW1.35 - Eastbound I-70 to Cook GW1.35.1000 RW1.35 - Finalize GW1.35.1030 RW1.35 - Finalize GW1.35.1050 RW1.35 - RW1.35 - Founda GW1.35.1060 RW1.35 - RW1.35 - Prepar GW1.35.1080 RW1.35 - Prepar GW1.35.1090 RW1.35 - Finalize GW1.35.1120 RW1.35 - Submit GW1.35.1120 RW1.35 - Submit GW1.35.1140 RW1.35 - Submit GW1.35.1150 RW1.35 - Submit RW1.35 - Submit RW1.35 - CDOT RW1.35 - CDOT RW1.35 - CDOT RW1.35 - CDOT RW1.35 - CDOT RW1.35 - CDOT RW1.35 - CDOT RW1.35 - CDOT RW1.35 - CDOT RW1.35 - CDOT RW1.35 - CDOT RW1.35 - COOT RW1.35 - CDOT RW1.35 - COOT	Draft Foundation Report to CDOT Review - Draft Fdn. Report ent Resolution Meeting (Optional) s CDOT Comments e Foundation Report JV / Interdiscipline Final Foundation Report to CJV comment Processing Final Foundation Report to CDOT Review / Acceptance th Fieldwork / Lab Analysis exploration string s e Geotechnical Tech Memo attion Report e Preliminary Draft Foundation Report JV / Interdiscipline e Draft Foundation Report Draft Foundation Report Draft Foundation Report Draft Foundation Report Draft Foundation Report Draft Foundation Report to CJV comment Processing	0	5	30-Apr-18	04-May-18	192	RW1.34 - Finalize Draft Foundation Report
GW1.34.1150 GW1.34.1160 RW1.34 - CDOT GW1.34.1170 RW1.34 - CDOT GW1.34.1180 RW1.34 - Addres GW1.34.1190 RW1.34 - Finalize GW1.34.1200 RW1.34 - CJV DG GW1.34.1230 RW1.34 - CJV DG GW1.34.1250 RW1.34 - Submit GW1.34.1260 RW1.34 - CDOT RW1.35 - Eastbound I-70 to Cook GW1.35.1000 RW1.35 - Field E GW1.35.1030 RW1.35 - Field E GW1.35.1050 RW1.35 - RW1.35 - Prepar GW1.35.1060 RW1.35 - Prepar GW1.35.1080 RW1.35 - Prepar GW1.35.1090 RW1.35 - RW1.35 - Submit GW1.35.1120 RW1.35 - Submit GW1.35.1130 RW1.35 - Submit GW1.35.1140 RW1.35 - Submit GW1.35.1150 RW1.35 - Submit RW1.35 - CDOT	Draft Foundation Report to CDOT Review - Draft Fdn. Report ent Resolution Meeting (Optional) s CDOT Comments e Foundation Report JV / Interdiscipline Final Foundation Report to CJV ocument Processing Final Foundation Report to CDOT Review / Acceptance th Fieldwork / Lab Analysis exploration string s e Geotechnical Tech Memo ation Report e Preliminary Draft Foundation Report JV / Interdiscipline e Draft Foundation Report Draft Foundation Report Draft Foundation Report to CJV ocument Processing		0		04-May-18	192	→ RW1.34 - Submit Draft Foundation Report to CJV
GW1.34.1160 GW1.34 - CDOT GW1.34.1170 GW1.34 - Comm GW1.34.1180 GW1.34 - Finalize GW1.34.1200 GW1.34.1230 GW1.34.1230 GW1.34.1240 GW1.34.1250 GW1.34.1250 GW1.34.1260 RW1.34 - CDOT RW1.35 - Eastbound I-70 to Cook GW1.35.1030 GW1.35.1030 GW1.35.1030 RW1.35 - Field E GW1.35.1040 RW1.35 - RW1.35 - Field E GW1.35.1050 GW1.35.1060 RW1.35 - Founda GW1.35.1070 RW1.35 - Founda GW1.35.1080 RW1.35 - Founda GW1.35.1090 RW1.35 - Finalize GW1.35.1120 GW1.35.1130 RW1.35 - Submit GW1.35.1140 RW1.35 - Submit GW1.35.1150 RW1.35 - Submit GW1.35.1150 RW1.35 - CDOT GW1.35.1160 RW1.35 - CDOT GW1.35.1170 RW1.35 - CDOT GW1.35.1170 RW1.35 - CDOT GW1.35.1170 RW1.35 - CDOT GW1.35.1170 RW1.35 - CDOT GW1.35.1170 RW1.35 - COOTM	Review - Draft Fdn. Report ent Resolution Meeting (Optional) s CDOT Comments e Foundation Report JV / Interdiscipline Final Foundation Report to CJV ocument Processing Final Foundation Report to CDOT Review / Acceptance th Fieldwork / Lab Analysis exploration string s e Geotechnical Tech Memo attion Report e Preliminary Draft Foundation Report JV / Interdiscipline e Draft Foundation Report Draft Foundation Report to CJV ocument Processing	5	5	07-May-18	11-May-18	192	I RW1.84 - C.W Document Processing
GW1.34.1170 GW1.34 - Comming GW1.34 - Address GW1.34.1180 GW1.34 - Finalize GW1.34.1200 GW1.34.1230 GW1.34 - CJV Do GW1.34.1250 GW1.34.1250 GW1.34.1250 RW1.34 - CDOT RW1.35 - Eastbound I-70 to Cook GW1.35.1000 GW1.35.1000 GW1.35.1030 RW1.35 - Field E GW1.35.1050 RW1.35 - Analysis GW1.35.1050 RW1.35 - Founda GW1.35.1060 RW1.35 - Founda GW1.35.1080 RW1.35 - Founda GW1.35.1090 RW1.35 - Founda GW1.35.1090 RW1.35 - Submit GW1.35.1120 RW1.35 - Submit GW1.35.1140 RW1.35 - Submit GW1.35.1150 RW1.35 - Submit GW1.35.1150 RW1.35 - CDOT GW1.35.1160 RW1.35 - CDOT GW1.35.1170 RW1.35 - CDOT GW1.35.1170 RW1.35 - CDOT GW1.35.1170 RW1.35 - COOTMING RW1.35 - COOTMING GW1.35.1170 RW1.35 - COOTMING GW1.35.1170 RW1.35 - COOTMING GW1.35.1170 RW1.35 - COOTMING GW1.35.1170 RW1.35 - COOTMING GW1.35.1180	ent Resolution Meeting (Optional) s CDOT Comments e Foundation Report JV / Interdiscipline Final Foundation Report to CJV bocument Processing Final Foundation Report to CDOT Review / Acceptance th Fieldwork / Lab Analysis exploration string s e Geotechnical Tech Memo ation Report e Preliminary Draft Foundation Report JV / Interdiscipline e Draft Foundation Report Draft Foundation Report Draft Foundation Report to CJV bocument Processing	0	0		08-Jun-18	173	♦ RW1.84 - Submit Draft Foundation Report to CDOT
GW1.34.1180 GW1.34 - Address GW1.34.1190 GW1.34 - Finalize GW1.34.1200 GW1.34 - 1230 GW1.34 - 1240 GW1.34 - 1250 GW1.34 - 1250 GW1.34 - 1250 RW1.34 - CDOT GW1.35 - Eastbound I-70 to Cook GW1.35 - I000 GW1.35.1000 GW1.35.1030 GW1.35 - Field E GW1.35 - Lab Tes GW1.35 - 1050 GW1.35 - I050 GW1.35 -	s CDOT Comments e Foundation Report UV / Interdiscipline Final Foundation Report to CJV bocument Processing Final Foundation Report to CDOT Review / Acceptance th Fieldwork / Lab Analysis exploration string s e Geotechnical Tech Memo ation Report e Preliminary Draft Foundation Report UV / Interdiscipline e Draft Foundation Report Draft Foundation Report Draft Foundation Report to CJV bocument Processing	15	15	11-Jun-18	29-Jun-18	173	. B. RW1.34 - CDOT Review - Draft Fdn. Report
GW1.34.1190 GW1.34.1200 GW1.34.1230 GW1.34.1230 GW1.34.1240 GW1.34.1250 GW1.34.1250 GW1.34.1250 RW1.34 - CJV Do GW1.34.1260 RW1.34 - CDOT RW1.35 - Eastbound I-70 to Cook GW1.35.1000 GW1.35.1030 GW1.35.1040 GW1.35.1040 RW1.35 - Field E GW1.35.1050 RW1.35 - Raylsis GW1.35.1060 RW1.35 - RW1.35 - Prepar GW1.35.1070 RW1.35 - Prepar GW1.35.1080 RW1.35 - Prepar GW1.35.1090 RW1.35 - RW1.35 - Prepar GW1.35.1120 RW1.35 - Submit GW1.35.1140 RW1.35 - Submit GW1.35.1150 RW1.35 - Submit GW1.35.1150 RW1.35 - CDOT GW1.35.1170 RW1.35 - CDOT GW1.35.1170 RW1.35 - CDOT GW1.35.1170 RW1.35 - Comme	e Foundation Report JV / Interdiscipline Final Foundation Report to CJV bocument Processing Final Foundation Report to CDOT Review / Acceptance th Fieldwork / Lab Analysis coploration string See Geotechnical Tech Memo ation Report the Preliminary Draft Foundation Report JV / Interdiscipline the Draft Foundation Report Draft Foundation Report Draft Foundation Report to CJV bocument Processing	1	1	02-Jul-18	02-Jul-18	173	I RW1.34 - Comment Resolution Meeting (Optional)
GW1.34.1200 GW1.34.1230 RW1.34 - QC / C GW1.34.1230 RW1.34 - CJV Do GW1.34.1250 RW1.34 - Submit GW1.34.1260 RW1.34 - CDOT RW1.35 - Eastbound I-70 to Cook GW1.35.1000 RW1.35 - Field E GW1.35.1030 RW1.35 - Lab Te GW1.35.1050 RW1.35 - Analysis GW1.35.1060 RW1.35 - Founds GW1.35.1070 RW1.35 - Founds GW1.35.1080 RW1.35 - Prepar GW1.35.1090 RW1.35 - RW1.35 - Prepar GW1.35.1120 RW1.35 - RW1.35 - Submit GW1.35.1140 RW1.35 - Submit GW1.35.1150 RW1.35 - Submit GW1.35.1150 RW1.35 - CDOT GW1.35.1170 RW1.35 - CDOT GW1.35.1170 RW1.35 - CDOT GW1.35.1170 RW1.35 - Comme	JV / Interdiscipline Final Foundation Report to CJV Document Processing Final Foundation Report to CDOT Review / Acceptance The Fieldwork / Lab Analysis Exploration String Stri	5	5	03-Jul-18	10-Jul-18	173	■ RW1.34 -Address CDOT Comments
GW1.34.1230 RW1.34 - Submit GW1.34.1240 RW1.34 - CJV Do GW1.34.1250 RW1.34 - CDOT RW1.35 - Eastbound I-70 to Cook GW1.35.1000 RW1.35 - Geotec GW1.35.1030 RW1.35 - Field E GW1.35.1040 RW1.35 - Lab Te GW1.35.1050 RW1.35 - Analysic GW1.35.1060 RW1.35 - Prepar GW1.35.1070 RW1.35 - Founda GW1.35.1080 RW1.35 - Prepar GW1.35.1090 RW1.35 - Prepar GW1.35.1090 RW1.35 - Submit GW1.35.1120 RW1.35 - Submit GW1.35.1140 RW1.35 - Submit GW1.35.1150 RW1.35 - Submit GW1.35.1150 RW1.35 - CDOT GW1.35.1170 RW1.35 - CDOT GW1.35.1170 RW1.35 - CDOT GW1.35.1170 RW1.35 - Comme	Final Foundation Report to CJV comment Processing Final Foundation Report to CDOT Review / Acceptance th Fieldwork / Lab Analysis exploration sting Se e Geotechnical Tech Memo ation Report e Preliminary Draft Foundation Report UV / Interdiscipline e Draft Foundation Report Draft Foundation Report to CJV comment Processing	5	5	11-Jul-18	17-Jul-18	173	I RW1.34 - Finalize Foundation Report
GW1.34.1230 RW1.34 - Submit GW1.34.1240 RW1.34 - CJV Do GW1.34.1250 RW1.34 - CDOT RW1.35 - Eastbound I-70 to Cook GW1.35.1000 RW1.35 - Geotec GW1.35.1030 RW1.35 - Field E GW1.35.1050 RW1.35 - Analysic GW1.35.1050 RW1.35 - Prepar GW1.35.1060 RW1.35 - Prepar GW1.35.1070 RW1.35 - Founda GW1.35.1080 RW1.35 - Prepar GW1.35.1090 RW1.35 - Prepar GW1.35.1090 RW1.35 - Submit GW1.35.1120 RW1.35 - Submit GW1.35.1140 RW1.35 - Submit GW1.35.1150 RW1.35 - Submit GW1.35.1150 RW1.35 - CDOT GW1.35.1160 RW1.35 - CDOT GW1.35.1170 RW1.35 - CDOT GW1.35.1170 RW1.35 - Comme	Final Foundation Report to CJV comment Processing Final Foundation Report to CDOT Review / Acceptance th Fieldwork / Lab Analysis exploration sting Se e Geotechnical Tech Memo ation Report e Preliminary Draft Foundation Report UV / Interdiscipline e Draft Foundation Report Draft Foundation Report to CJV comment Processing	5	5	18-Jul-18	24-Jul-18	173	II RW1/34 - QC//CJV / Interdiscipline
GW1.34.1240 RW1.34 - CJV Do GW1.34.1250 RW1.34 - Submit GW1.34.1260 RW1.34 - CDOT RW1.35 - Eastbound I-70 to Cook GW1.35.1000 RW1.35 - Geotec GW1.35.1030 RW1.35 - Field E GW1.35.1050 RW1.35 - Lab Te GW1.35.1050 RW1.35 - Analysis GW1.35.1060 RW1.35 - Prepar GW1.35.1070 RW1.35 - Founda GW1.35.1080 RW1.35 - Prepar GW1.35.1090 RW1.35 - Prepar GW1.35.1090 RW1.35 - Submit GW1.35.1120 RW1.35 - Submit GW1.35.1140 RW1.35 - Submit GW1.35.1150 RW1.35 - Submit GW1.35.1150 RW1.35 - CDOT GW1.35.1170 RW1.35 - CDOT GW1.35.1170 RW1.35 - COOTM	Final Foundation Report to CDOT Review / Acceptance th Fieldwork / Lab Analysis exploration sting se Geotechnical Tech Memo ation Report e Preliminary Draft Foundation Report UV / Interdiscipline e Draft Foundation Report Draft Foundation Report to CJV boument Processing	0	0		24-Jul-18	173	RW1:34 - Submit Final Foundation Report to CJV
GW1.34.1250 RW1.34 - Submit GW1.34.1260 RW1.34 - CDOT ■ RW1.35 - Eastbound I-70 to Cook GW1.35.1000 RW1.35 - Geotec GW1.35.1030 RW1.35 - Field E GW1.35.1050 RW1.35 - Analysic GW1.35.1060 RW1.35 - Prepar GW1.35.1060 RW1.35 - Prepar GW1.35.1080 RW1.35 - Founda GW1.35.1080 RW1.35 - Prepar GW1.35.1090 RW1.35 - QC / C GW1.35.1120 RW1.35 - Submit GW1.35.1130 RW1.35 - Submit GW1.35.1140 RW1.35 - Submit GW1.35.1150 RW1.35 - Submit GW1.35.1160 RW1.35 - CDOT GW1.35.1170 RW1.35 - CDOT GW1.35.1170 RW1.35 - Comme	Final Foundation Report to CDOT Review / Acceptance th Fieldwork / Lab Analysis exploration sting s e Geotechnical Tech Memo ation Report e Preliminary Draft Foundation Report UV / Interdiscipline e Draft Foundation Report Draft Foundation Report to CJV boument Processing	5	5	25-Jul-18	31-Jul-18	173	RW1.34CJV Dodument Processing
GW1.34.1260 RW1.34 - CDOT ■ RW1.35 - Eastbound I-70 to Cook ■ GW1.35.1000 RW1.35 - Geotec ■ GW1.35.1030 RW1.35 - Field E ■ GW1.35.1040 RW1.35 - Lab Tes ■ GW1.35.1050 RW1.35 - Analysis ■ GW1.35.1060 RW1.35 - Prepar ■ GW1.35.1070 RW1.35 - Founda ■ GW1.35.1080 RW1.35 - Prepar ■ GW1.35.1080 RW1.35 - Prepar ■ GW1.35.1090 RW1.35 - GO / C ■ GW1.35.1120 RW1.35 - Submit ■ GW1.35.1140 RW1.35 - CJV Do ■ GW1.35.1150 RW1.35 - Submit ■ GW1.35.1150 RW1.35 - CDOT ■ GW1.35.1170 RW1.35 - CDOT ■ GW1.35.1170 RW1.35 - Commo	Review / Acceptance th Fieldwork / Lab Analysis exploration sting see Geotechnical Tech Memo ation Report te Preliminary Draft Foundation Report UV / Interdiscipline the Draft Foundation Report Draft Foundation Report Draft Foundation Report to CJV boument Processing	0	0	20 00. 10	31-Jul-18	173	♦ RW1.34 - Submit Final Foundation Report to CDOT
RW1.35 - Eastbound I-70 to Cook	th Fieldwork / Lab Analysis Exploration Sting See Geotechnical Tech Memo Stion Report Exploration Production Report Stion Report Exploration Report Stion Report Exploration Report Straft Foundation Report Draft Foundation Report to CJV Socument Processing	10	10	01-Aug-18		173	□ RW1.34 - CDOT Review / Acceptance
GW1.35.1000 RW1.35 - Geotec GW1.35.1030 RW1.35 - Field E GW1.35.1040 RW1.35 - Lab Te: GW1.35.1050 RW1.35 - Analysi: GW1.35.1060 RW1.35 - Prepar GW1.35.1080 RW1.35 - Founda GW1.35.1080 RW1.35 - Prepar GW1.35.1090 RW1.35 - GC / C GW1.35.1120 RW1.35 - Finalize GW1.35.1130 RW1.35 - Submit GW1.35.1140 RW1.35 - CJV Do GW1.35.1150 RW1.35 - Submit GW1.35.1160 RW1.35 - CDOT GW1.35.1170 RW1.35 - Coorme GW1.35.1180 RW1.35 - Addres	xploration sting see Geotechnical Tech Memo ation Report ee Preliminary Draft Foundation Report JV / Interdiscipline ee Draft Foundation Report Draft Foundation Report Draft Foundation Report to CJV boument Processing			_	_		■ nvvi 54 - Cp() neview/Acceptance
GW1.35.1030 RW1.35 - Field E GW1.35.1040 RW1.35 - Lab Te: GW1.35.1050 RW1.35 - Analysis GW1.35.1060 RW1.35 - Prepar GW1.35.1070 RW1.35 - Founda GW1.35.1080 RW1.35 - Prepar GW1.35.1090 RW1.35 - QC / C GW1.35.1120 RW1.35 - Finalize GW1.35.1130 RW1.35 - Submit GW1.35.1140 RW1.35 - CJV Do GW1.35.1150 RW1.35 - Submit GW1.35.1160 RW1.35 - CDOT GW1.35.1170 RW1.35 - CDOT GW1.35.1170 RW1.35 - Commo	xploration sting see Geotechnical Tech Memo ation Report ee Preliminary Draft Foundation Report JV / Interdiscipline ee Draft Foundation Report Draft Foundation Report Draft Foundation Report to CJV boument Processing	125	125	19-Feb-18	14-Aug-18	173	
GW1.35.1040 RW1.35 - Lab Tes GW1.35.1050 RW1.35 - Analysis GW1.35.1060 RW1.35 - Prepar GW1.35.1070 RW1.35 - Founda GW1.35.1080 RW1.35 - Prepar GW1.35.1090 RW1.35 - QC / C GW1.35.1120 RW1.35 - Finalize GW1.35.1130 RW1.35 - Submit GW1.35.1140 RW1.35 - CJV Do GW1.35.1150 RW1.35 - Submit GW1.35.1160 RW1.35 - CDOT GW1.35.1170 RW1.35 - CDOT GW1.35.1170 RW1.35 - Addres	sting see Geotechnical Tech Memo stion Report ee Preliminary Draft Foundation Report JV / Interdiscipline er Draft Foundation Report Draft Foundation Report Draft Foundation Report to CJV socument Processing	35	35	19-Feb-18	06-Apr-18	192	RW1.35 - Geotech Fieldwork / Lab Analysis
GW1.35.1050 RW1.35 - Analysis GW1.35.1060 RW1.35 - Prepar GW1.35.1070 RW1.35 - Founda GW1.35.1080 RW1.35 - Prepar GW1.35.1080 RW1.35 - QC / C GW1.35.1120 RW1.35 - Finalize GW1.35.1120 RW1.35 - Submit GW1.35.1130 RW1.35 - CJV Do GW1.35.1140 RW1.35 - CJV Do GW1.35.1150 RW1.35 - Submit GW1.35.1160 RW1.35 - CDOT GW1.35.1170 RW1.35 - Commo	e Geotechnical Tech Memo ation Report e Preliminary Draft Foundation Report JV / Interdiscipline e Draft Foundation Report Draft Foundation Report to CJV coument Processing	10	10	19-Feb-18	02-Mar-18	192	D RW1.35 - Field Exploration
GW1.35.1060 RW1.35 - Prepar GW1.35.1070 RW1.35 - Founda GW1.35.1080 RW1.35 - Prepar GW1.35.1090 RW1.35 - QC / C GW1.35.1120 RW1.35 - Finalize GW1.35.1130 RW1.35 - Submit GW1.35.1140 RW1.35 - CJV Do GW1.35.1150 RW1.35 - Submit GW1.35.1160 RW1.35 - CDOT GW1.35.1170 RW1.35 - Comme GW1.35.1180 RW1.35 - Addres	e Geotechnical Tech Memo ation Report e Preliminary Draft Foundation Report JV / Interdiscipline e Draft Foundation Report Draft Foundation Report to CJV coument Processing	20	20	26-Feb-18	23-Mar-18	192	□ RW1:35 - Lab Testing
GW1.35.1070 RW1.35 - Foundar GW1.35.1080 RW1.35 - Prepar GW1.35.1090 RW1.35 - QC / C GW1.35.1120 RW1.35 - Stabmit GW1.35.1130 RW1.35 - CJV Do GW1.35.1140 RW1.35 - CJV Do GW1.35.1150 RW1.35 - Submit GW1.35.1160 RW1.35 - CDOT GW1.35.1170 RW1.35 - Commo GW1.35.1180 RW1.35 - Address	ation Report e Preliminary Draft Foundation Report JV / Interdiscipline e Draft Foundation Report Draft Foundation Report to CJV coument Processing	20	20	12-Mar-18	06-Apr-18	192	□ RW1.35 - Análysis
GW1.35.1080 RW1.35 - Prepar GW1.35.1090 RW1.35 - QC / C GW1.35.1120 RW1.35 - Submit GW1.35.1130 RW1.35 - CJV Do GW1.35.1140 RW1.35 - CJV Do GW1.35.1150 RW1.35 - Submit GW1.35.1160 RW1.35 - CDOT GW1.35.1170 RW1.35 - Comme GW1.35.1180 RW1.35 - Addres	e Preliminary Draft Foundation Report JV / Interdiscipline Draft Foundation Report Draft Foundation Report to CJV Draft Processing	5	5	19-Mar-18	23-Mar-18	197	I: RW1:35 - Prepare Geotechnical Tech Memo
GW1.35.1090 RW1.35 - QC / C GW1.35.1120 RW1.35 - Finalize GW1.35.1130 RW1.35 - Submit GW1.35.1140 RW1.35 - CJV Do GW1.35.1150 RW1.35 - Submit GW1.35.1160 RW1.35 - CDOT GW1.35.1170 RW1.35 - Comme GW1.35.1180 RW1.35 - Addres	JV / Interdiscipline Draft Foundation Report Draft Foundation Report to CJV coument Processing	95	95	02-Apr-18	14-Aug-18	173	RW1.35 + Foundation Report
GW1.35.1120 RW1.35 - Finalize GW1.35.1130 RW1.35 - Submit GW1.35.1140 RW1.35 - CJV Do GW1.35.1150 RW1.35 - Submit GW1.35.1160 RW1.35 - CDOT GW1.35.1170 RW1.35 - Comme GW1.35.1180 RW1.35 - Addres	Praft Foundation Report Draft Foundation Report to CJV Dramment Processing	15	15	02-Apr-18	20-Apr-18	192	☐ RW1.35 - Prepare Preliminary Draft Foundation Report
GW1.35.1130 RW1.35 - Submit GW1.35.1140 RW1.35 - CJV Do GW1.35.1150 RW1.35 - Submit GW1.35.1160 RW1.35 - CDOT GW1.35.1170 RW1.35 - Commo	Draft Foundation Report to CJV coument Processing	5	5	23-Apr-18	27-Apr-18	192	I RW1.35 - QC / CJV / Interdiscipline
GW1.35.1130 RW1.35 - Submit GW1.35.1140 RW1.35 - CJV Do GW1.35.1150 RW1.35 - Submit GW1.35.1160 RW1.35 - CDOT GW1.35.1170 RW1.35 - Commo	Draft Foundation Report to CJV coument Processing	5	5	30-Apr-18	04-May-18	192	I RW1.35 - Finalize Draft Foundation Report
GW1.35.1140 RW1.35 - CJV Do GW1.35.1150 RW1.35 - Submit GW1.35.1160 RW1.35 - CDOT GW1.35.1170 RW1.35 - Comme GW1.35.1180 RW1.35 - Addres	ocument Processing	0	0		04-May-18	192	♦ RW1.35 - Submit Draft Foundation Report to CJV
GW1.35.1150 RW1.35 - Submit GW1.35.1160 RW1.35 - CDOT GW1.35.1170 RW1.35 - Comme GW1.35.1180 RW1.35 - Addres		5	5	07-May-18	11-May-18	192	II RW1.35 - CJV Document Processing
GW1.35.1160 RW1.35 - CDOT GW1.35.1170 RW1.35 - Comme GW1.35.1180 RW1.35 - Addres	Diant i dundation report to ODO i	0	0	or may ro	08-Jun-18	173	♦ RW1.35 - Submit Draft Foundation Report to CDQT
GW1.35.1170 RW1.35 - Commo	· · · · · · · · · · · · · · · · · · ·	15	15	11-Jun-18	29-Jun-18	173	□ RW1.35 - CDOT Review - Draft Fdn. Report
GW1.35.1180 RW1.35 - Addres		1 10					
	ent Resolution Meeting (Optional)		1 -	02-Jul-18	02-Jul-18	173	RW1,35;- Comment Resolution Meeting (Optional);
= (±1)(1 25 110() DW1 25 Finalize		1	5	03-Jul-18	10-Jul-18	173	II RW1.35 - Address CDOT Comments
	Foundation Report	1 5	5	11-Jul-18	17-Jul-18	173	RW1.35 + Finalize Foundation Report
■ GW1.35.1200 RW1.35 - QC / C		1 5 5	5	18-Jul-18	24-Jul-18	173	II: RW.1:35 - QC://CUV / Interdiscipline
■ GW1.35.1230 RW1.35 - Submit	Final Foundation Report to CJV	1 5 5 5	0		24-Jul-18	173	♦ RW1;35 - Submit Final Foundation Report to CJV
■ GW1.35.1240 RW1.35 - CJV Do	ocument Processing	1 5 5	-	25-Jul-18	31-Jul-18	173	I RW1.35-CJV Document Processing
■ GW1.35.1250 RW1.35 - Submit	Final Foundation Report to CDOT	1 5 5 5	5		31-Jul-18	173	♦ RW1:35:-Submit Final Foundation Report to CDOT:
	·	1 5 5 5 0	5 0	*		<u>LL : :</u>	•

Critical Remaining Work Milestone

Page 28 of 399 TASK filter: All Activities





	Activity Name		Rem Dur	r Start	Finish	Float 2017	2018 2019 2020 2021 2022 2023
GW1.35.1260	RW1.35 - CDOT Review / Acceptance	10	10	01-Aug-18	14-Aug-18	173	D RW1.35 + CDOT Review / Acceptance
RW1.36 - Westbound I-70	of Cook	121	121	19-Feb-18	08-Aug-18	177	
■ GW1.36.1000	RW1.36 - Geotech Fieldwork / Lab Analysis	35	35	19-Feb-18	06-Apr-18	197	RW1.36 - Geotech Fieldwork / Lab Arialysis
■ GW1.36.1030	RW1.36 - Field Exploration	10	10	19-Feb-18	02-Mar-18	197	0 RW1.36 - Field Exploration
■ GW1.36.1040	RW1.36 - Lab Testing	20	20	26-Feb-18	23-Mar-18	197	□ RW1;36- Lab Testing
■ GW1.36.1050	RW1.36 - Analysis	20	20	12-Mar-18	06-Apr-18	197	□ RW1.36 - Analysis
■ GW1.36.1060	RW1.36 - Prepare Geotechnical Tech Memo	5	5	19-Mar-18	23-Mar-18	202	II. RW1:36 - Prepare Geotechnical Tech Memo
■ GW1.36.1070	RW1.36 - Foundation Report	91	91	02-Apr-18	08-Aug-18	177	RW1.36 - Foundation Report
GW1.36.1080	RW1.36 - Prepare Preliminary Draft Foundation Report	15	15	02-Apr-18	20-Apr-18	197	RW1:36 - Prepare Preliminary Draft Foundation Report
GW1.36.1090	RW1.36 - QC / CJV / Interdiscipline	5	5	23-Apr-18	27-Apr-18	197	I RW1:36 - QC / CJV / Interdiscipline
GW1.36.1120	RW1.36 - Finalize Draft Foundation Report	5	5	30-Apr-18	04-May-18	197	I RW1.36 - Finalize Draft:Foundation Report
GW1.36.1130	RW1.36 - Submit Draft Foundation Report to CJV	0	0	30-Api-10	04-May-18	197	♦ RW1.36 - Submit Draft:Foundation Report to CJV
GW1.36.1140	RW1.36 - CJV Document Processing	5	5	07-May-18	-	197	I RW1.36 - CJV Document Processing
	9		0	07-Way-16	11-May-18		
GW1.36.1150	RW1.36 - Submit Draft Foundation Report to CDOT	0	-	10 him 10	11-Jun-18	177	♦ RW1.36 - Submit Draft Foundation Report to CDOT
GW1.36.1160	RW1.36 - CDOT Review - Draft Fdn. Report	15	15	12-Jun-18	02-Jul-18	177	□ RW1.36 - CDOT Review - Draft Fdn. Report
GW1.36.1170	RW1.36 - Comment Resolution Meeting (Optional)	1	1 -	03-Jul-18	03-Jul-18	177	I RW1.36 - Comment Resolution Meeting (Optional)
■ GW1.36.1180	RW1.36 - Address CDOT Comments	5	5	05-Jul-18	11-Jul-18	177	RW1.36 - Address CDOT Comments
■ GW1.36.1190	RW1.36 - Finalize Foundation Report	5	5	12-Jul-18	18-Jul-18	177	II RW1.36 - Finalize Foundation Report
■ GW1.36.1230	RW1.36 - Submit Final Foundation Report to CJV	0	0		18-Jul-18	177	→ RW1:36 - Submit Final Foundation Report to CJV
■ GW1.36.1240	RW1.36 - CJV Document Processing	5	5	19-Jul-18	25-Jul-18	177	I RW1:36:- CUV Document Processing
■ GW1.36.1250	RW1.36 - Submit Final Foundation Report to CDOT	0	0		25-Jul-18	177	♦ RW1,36:- Submit Final Foundation Report to CDOT
■ GW1.36.1260	RW1.36 - CDOT Review / Acceptance	10	10	26-Jul-18	08-Aug-18	177	II RW1.36 - CDOT Review / Acceptance
RW1.41 - Colorado (SW C	Quadrant)	125	125	19-Feb-18	14-Aug-18	173	
GW1.41.1000	RW1.41 - Geotech Fieldwork / Lab Analysis	35	35	19-Feb-18	06-Apr-18	192	RW1.41 ∹Geofech Fieldwork / Lab Analysis
■ GW1.41.1030	RW1.41 - Field Exploration	10	10	19-Feb-18	02-Mar-18	192	I RW1.41 Field Exploration
■ GW1.41.1040	RW1.41 - Lab Testing	20	20	26-Feb-18	23-Mar-18	192	□: RW1;41: Lab Testing
■ GW1.41.1050	RW1.41 - Analysis	20	20	12-Mar-18	06-Apr-18	192	□ RW1.41:-Analysis
■ GW1.41.1060	RW1.41 - Prepare Geotechnical Tech Memo	5	5	19-Mar-18	23-Mar-18	197	II RW1.41 - Prepare Geotechnical Tech Merno
GW1.41.1070	RW1.41 - Foundation Report	95	95	02-Apr-18	14-Aug-18	173	RW1.41 - Foundation Report
GW1.41.1080	RW1.41 - Prepare Preliminary Draft Foundation Report	15	15	02-Apr-18	20-Apr-18	192	□ RW1;41 - Prepare Preliminary Draft Foundation Report
GW1.41.1090	RW1.41 - QC / CJV / Interdiscipline	5	5	23-Apr-18	27-Apr-18	192	It RW1:41 - QC/QJV / Interdiscipline
GW1.41.1120	RW1.41 - Finalize Draft Foundation Report	5	5	30-Apr-18	04-May-18	192	RW1.41:-Finalize Draft:Foundation Report
GW1.41.1130	RW1.41 - Submit Draft Foundation Report to CJV	0	0	30-Api-10	-	192	♦ RW1.41 - Submit Draft Foundation Report to CJV
	·		-	07 May 10	04-May-18		
GW1.41.1140	RW1.41 - CJV Document Processing	5	5	07-May-18		192	I RW1.41 - CJV Document Processing
GW1.41.1150	RW1.41 - Submit Draft Foundation Report to CDOT	0	0	44 1 40	08-Jun-18	173	◆ RW1.41 - Submit Draft Foundation Report to CDOT
GW1.41.1160	RW1.41 - CDOT Review - Draft Fdn. Report	15	15	11-Jun-18	29-Jun-18	173	□ RW1:41:- CDOT:Review - Draft Fdn. Report:
GW1.41.1170	RW1.41 - Comment Resolution Meeting (Optional)	1	1 -	02-Jul-18	02-Jul-18	173	I RW 1.41:- Comment:Resolution Meeting (Optional)
■ GW1.41.1180	RW1.41 - Address CDOT Comments	5	5	03-Jul-18	10-Jul-18	173	RW1.41 - Address CDOT Comments
■ GW1.41.1190	RW1.41 - Finalize Foundation Report	5	5	11-Jul-18	17-Jul-18	173	RW1.41 - Finalize Foundation Report
■ GW1.41.1200	RW1.41 - QC / CJV / Interdiscipline	5	5	18-Jul-18	24-Jul-18	173	I, RW1,41 - QC/ CJV / Interdiscipline
■ GW1.41.1230	RW1.41 - Submit Final Foundation Report to CJV	0	0		24-Jul-18	173	♦ RW1:41 - Submit;Final;Foundation;Report to CJV
■ GW1.41.1240	RW1.41 - CJV Document Processing	5	5	25-Jul-18	31-Jul-18	173	I :RW1:41:-'CJV Document:Processing
GW1.41.1250	RW1.41 - Submit Final Foundation Report to CDOT	0	0		31-Jul-18	173	◆ RW1.41:-Submit Final Foundation Report to CDO.T:
■ GW1.41.1260	RW1.41 - CDOT Review / Acceptance	10	10	01-Aug-18	14-Aug-18	173	□ RW1.41 - CPOT Réview / Acceptance
RW1.42 - 46th Avenue So	outh (South Wall)	125	125	19-Feb-18	14-Aug-18	173	
■ GW1.42.1000	RW1.42 - Geotech Fieldwork / Lab Analysis	35	35	19-Feb-18	06-Apr-18	192	: ➡ :RW1.42 -;Geotech Fieldwork /;Lab Analysis
■ GW1.42.1030	RW1.42 - Field Exploration	10	10	19-Feb-18	02-Mar-18	192	. D ∶RW1.42 -;Fjeld;Exploration
■ GW1.42.1040	RW1.42 - Lab Testing	20	20	26-Feb-18	23-Mar-18	192	□ RW1\42 Lab Testing
■ GW1.42.1050	RW1.42 - Analysis	20	20	12-Mar-18	06-Apr-18	192	□ RW1.42 -Analysis
■ GW1.42.1060	RW1.42 - Prepare Geotechnical Tech Memo	5	5	19-Mar-18	23-Mar-18	212	I RW1:42 - Prepare Geotechnical Tech Memo
GW1.42.1070	RW1.42 - Foundation Report	95	95	02-Apr-18	14-Aug-18	173	RW1.42 - Foundation Report
■ GW1.42.1080	RW1.42 - Prepare Preliminary Draft Foundation Report	15	15	02-Apr-18	20-Apr-18	192	□: RW1:42 - Prepare Preliminary Draft Foundation Report
GW1.42.1090	RW1.42 - QC / CJV / Interdiscipline	5	5	23-Apr-18	27-Apr-18	192	RW1.42:- QC //CJV / Interdiscipline
GW1.42.1120	RW1.42 - Finalize Draft Foundation Report	5	5	30-Apr-18	04-May-18	192	I RW1.42 - Finalize Draft Foundation Report
	RW1.42 - Finalize Draft Foundation Report RW1.42 - Submit Draft Foundation Report to CJV		0	20-Abt-10	-	1): 5 - 5 - 5 -	
GW1.42.1130		0	-	07 Marri 40	04-May-18	192	◆ RW1.42 - Submit Draft-Foundation Report to CJV
GW1.42.1140	RW1.42 - CJV Document Processing	5	5	07-May-18	11-May-18	192	I RW1.42 - CJV Document Processing
GW1.42.1150	RW1.42 - Submit Draft Foundation Report to CDOT	0	0		08-Jun-18	173	◆ RW1.42 - Submit Draft Foundation Report to CDOT
GW1.42.1160	RW1.42 - CDOT Review - Draft Fdn. Report	15	15	11-Jun-18	29-Jun-18	173	□ RW1.42 - CDOT Review - Draft Fdn. Report
■ GW1.42.1170	RW1.42 - Comment Resolution Meeting (Optional)	1	1	02-Jul-18	02-Jul-18	173	RW1.42Comment Resolution Meeting (Optional)
GW1.42.1180	RW1.42 - Address CDOT Comments	5	5	03-Jul-18	10-Jul-18	173	II RW1.42 - Address CDOT Comments
■ GW1.42.1190	RW1.42 - Finalize Foundation Report	5	5	11-Jul-18	17-Jul-18	173	I RW1.42 - Finalize Foundation Report
GVV1.42.1190							

Actual Level of Effort Critical Remaining Work Actual Work Milestone

Page 29 of 399 TASK filter: All Activities





	Activity Name	Orgi Dur	Rem Dur	Start	Finish	Total Float 2017	2018 2019 2020 2021 2022 2023
■ GW1.42.1200	RW1.42 - QC / CJV / Interdiscipline	5	5	18-Jul-18	24-Jul-18	173	I. RW1:42 - QC:/ CJV / Interdiscipline
■ GW1.42.1230	RW1.42 - Submit Final Foundation Report to CJV	0	0		24-Jul-18	173	:♦ RW:1:42: Submit Final Foundation:Report to CJV
■ GW1.42.1240	RW1.42 - CJV Document Processing	5	5	25-Jul-18	31-Jul-18	173	I RW1.42 - CJV Dodument Processing
■ GW1.42.1250	RW1.42 - Submit Final Foundation Report to CDOT	0	0		31-Jul-18	173	♠ RW1.42: Submit Final Foundation Report to CDOT
■ GW1.42.1260	RW1.42 - CDOT Review / Acceptance	10	10	01-Aug-18	14-Aug-18	173	■ RW1.42 - CDOT Review / Acceptance
RW1.43 - 46th Avenue Sc	outh (North Wall)	125	125	19-Feb-18	14-Aug-18	173	
■ GW1.43.1000	RW1.43 - Geotech Fieldwork / Lab Analysis	35	35	19-Feb-18	06-Apr-18	192	■ RW1.43 - Gelotech Fieldwork / Lab Arlalysis
■ GW1.43.1030	RW1.43 - Field Exploration	10	10	19-Feb-18	02-Mar-18	192	D RW1.43 - Field Exploration
■ GW1.43.1040	RW1.43 - Lab Testing	20	20	26-Feb-18	23-Mar-18	192	☐ RW1;43 - Láb Testing
■ GW1.43.1050	RW1.43 - Analysis	20	20	12-Mar-18	06-Apr-18	192	☐ RW1.43 - Analysis
■ GW1.43.1060	RW1.43 - Prepare Geotechnical Tech Memo	5	5	19-Mar-18	23-Mar-18	197	I RW1,43 - Prepare Geotechnical Tech Memo
■ GW1.43.1070	RW1.43 - Foundation Report	95	95	02-Apr-18	14-Aug-18	173	RW1.43 - Foundation Report
■ GW1.43.1080	RW1.43 - Prepare Preliminary Draft Foundation Report	15	15	02-Apr-18	20-Apr-18	192	□ RW1:43 - Prepare Preliminary Draft Foundation Report
■ GW1.43.1090	RW1.43 - QC / CJV / Interdiscipline	5	5	23-Apr-18	27-Apr-18	192	I RW1.43 - QC / CJV / Interdiscipline
■ GW1.43.1120	RW1.43 - Finalize Draft Foundation Report	5	5	30-Apr-18	04-May-18	192	I RW1.43 - Finalize Draft Foundation Report
■ GW1.43.1130	RW1.43 - Submit Draft Foundation Report to CJV	0	0		04-May-18	192	♦ RW1.43 - Submit Draft Foundation Report to CJV
■ GW1.43.1140	RW1.43 - CJV Document Processing	5	5	07-May-18	11-May-18	192	II RW1.43 - CJV: Document Processing
■ GW1.43.1150	RW1.43 - Submit Draft Foundation Report to CDOT	0	0	- 0.1 may 10	08-Jun-18	173	◆ RW1.43 - Submit Draft Foundation Report to CDOT
■ GW1.43.1160	RW1.43 - CDOT Review - Draft Fdn. Report	15	15	11-Jun-18	29-Jun-18	173	□ RW1.43 - CDOT Review - Draft Fdn. Report
GW1.43.1170	RW1.43 - Comment Resolution Meeting (Optional)	1	1	02-Jul-18	02-Jul-18	173	I_RW1.43;-:Comment Resolution Meeting (Optional);
GW1.43.1180	RW1.43 - Address CDOT Comments	5	5	03-Jul-18	10-Jul-18	173	RW1.43 - Address CDOT Comments:
GW1.43.1190	RW1.43 - Finalize Foundation Report	5	5	11-Jul-18	17-Jul-18	173	I RW1.43 - Finalize Foundation Report
GW1.43.1200	RW1.43 - QC / CJV / Interdiscipline	5	5	18-Jul-18	24-Jul-18	173	RW1:43 - Q/C//CJV / Interdiscipline
GW1.43.1230	RW1.43 - Submit Final Foundation Report to CJV	0	0	10 001 10	24-Jul-18	173	→ RW1:43 - Submit Final Foundation Report to CJV
GW1.43.1240	RW1.43 - CJV Document Processing	5	5	25-Jul-18	31-Jul-18	173	I RW1.43 - CJV Document Processing
GW1.43.1250	RW1.43 - Submit Final Foundation Report to CDOT	0	0	25-501-10	31-Jul-18	173	◆ RW1.43;-Submit Final Foundation Report to CDOT
GW1.43.1260	RW1.43 - CDOT Review / Acceptance	10	10	01-Aug-18	14-Aug-18	173	■ RW1.43 - CDOT Review./Acceptance
RW1.44 - Eastbound I-70	·	125	125	19-Feb-18	14-Aug-18	173	B. W. H. G. G. G. Herrick, Acceptance
GW1.44.1000	RW1.44 - Geotech Fieldwork / Lab Analysis	35	35	19-Feb-18	06-Apr-18	192	RW1.44 - Geofech Fieldwork / Lab Analysis
GW1.44.1030	RW1.44 - Field Exploration	10	10	19-Feb-18	02-Mar-18	192	D RW1.44 - Field Exploration
GW1.44.1040	RW1.44 - Field Exploration	20	20	26-Feb-18	23-Mar-18	192	□ RW1.44 - Lab Testing
	-						
GW1.44.1050	RW1.44 - Analysis	20	20	12-Mar-18	06-Apr-18	192	□ RW1.44 - Analysis
GW1.44.1060	RW1.44 - Prepare Geotechnical Tech Memo	5	5	19-Mar-18	23-Mar-18	212	RW1.44 - Prepare Geotechnical Tech Memo
GW1.44.1070	RW1.44 - Foundation Report	95	95	02-Apr-18	14-Aug-18	173	RW1.44 - Foundation Report
GW1.44.1080	RW1.44 - Prepare Preliminary Draft Foundation Report	15	15	02-Apr-18	20-Apr-18	192	RW1.44 - Prepare Preliminary Draft Foundation Report
GW1.44.1090	RW1.44 - QC / CJV / Interdiscipline	5	5	23-Apr-18	27-Apr-18	192	L RW1:44- QC / GJV / Interdiscipline
GW1.44.1120	RW1.44 - Finalize Draft Foundation Report	5	5	30-Apr-18	04-May-18	192	RW1.44 - Finalize Draft Foundation Report
GW1.44.1130	RW1.44 - Submit Draft Foundation Report to CJV	0	0	07.14	04-May-18	192	◆ RW1.44 - Submit Draft Foundation Report to CJV
GW1.44.1140	RW1.44 - CJV Document Processing	5	5	07-May-18	11-May-18	192	II RW1.44 - Ç.V Document Processing
■ GW1.44.1150	RW1.44 - Submit Draft Foundation Report to CDOT	0	0		08-Jun-18	173	♦ RW1.44 - Submit Draft Foundation Report to CDOT
■ GW1.44.1160	RW1.44 - CDOT Review - Draft Fdn. Report	15	15	11-Jun-18	29-Jun-18	173	□ RW1:44;- CDOT Review - Draft Fdn. Report
■ GW1.44.1170	RW1.44 - Comment Resolution Meeting (Optional)	1	1	02-Jul-18	02-Jul-18	173	I :RW1.44:-:Comment:Resolution Meeting (Optional):
■ GW1.44.1180	RW1.44 - Address CDOT Comments	5	5	03-Jul-18	10-Jul-18	173	■ RW1.44 - Address CDOT Comments:
■ GW1.44.1190	RW1.44 - Finalize Foundation Report	5	5	11-Jul-18	17-Jul-18	173	II RW1.44 - Finalize Foundation Report
■ GW1.44.1200	RW1.44 - QC / CJV / Interdiscipline	5	5	18-Jul-18	24-Jul-18	173	I RW1,44 - QC / CUV / Interdiscipline
■ GW1.44.1230	RW1.44 - Submit Final Foundation Report to CJV	0	0		24-Jul-18	173	:♦ RW,1;44 : Submit; Final; Foundation; Report to CJV
■ GW1.44.1240	RW1.44 - CJV Document Processing	5	5	25-Jul-18	31-Jul-18	173	RW1:44:-:CJV Dodument Processing
■ GW1.44.1250	RW1.44 - Submit Final Foundation Report to CDOT	0	0		31-Jul-18	173	
■ GW1.44.1260	RW1.44 - CDOT Review / Acceptance	10	10	01-Aug-18	14-Aug-18	173	□ RW1.44 - CDOT Réview / Acceptance
RW1.44A - Eastbound I-7	70 to Colorado	125	125	19-Feb-18	14-Aug-18	173	
■ GW1.44A.1000	RW1.44A - Geotech Fieldwork / Lab Analysis	35	35	19-Feb-18	06-Apr-18	192	:::: RW1.44A-Geatech Fieldwork / Lab Analysis:
■ GW1.44A.1030	RW1.44A - Field Exploration	10	10	19-Feb-18	02-Mar-18	192	RW1.44A-Field Exploration
■ GW1.44A.1040	RW1.44A - Lab Testing	20	20	26-Feb-18	23-Mar-18	192	□ RW1,44A -Lab Testinig
■ GW1.44A.1050	RW1.44A - Analysis	20	20	12-Mar-18	06-Apr-18	192	□ RW1.44A-Analysis
■ GW1.44A.1060	RW1.44A - Prepare Geotechnical Tech Memo	5	5	19-Mar-18	23-Mar-18	197	I RW1;44A -Prepare Geotechnical Tech Memo
GW1.44A.1070	RW1.44A - Foundation Report	95	95	02-Apr-18	14-Aug-18	173	RW1.44A -Foundation Report
GW1.44A.1080	RW1.44A - Prepare Preliminary Draft Foundation Report	15	15	02-Apr-18	20-Apr-18	192	□ RW1:44A - Prepare : Preliminary Draft : Foundation Report
GW1.44A.1090	RW1.44A -QC / CJV / Interdiscipline	5	5	23-Apr-18	27-Apr-18	192	RW1.44A-QC / CJV/ Interdiscipline
GW1.44A.1120	RW1.44A - Finalize Draft Foundation Report	5	5	30-Apr-18	04-May-18	192	I RW1.44A-Finalize Draft Foundation Report
GW1.44A.1120	RW1.44A-Submit Draft Foundation Report to CJV	0	0	00 Apr-10	04-May-18	192	
WILLIAM INC.	RW1.44A-CJV Document Processing	5	5	07-May-18	-	192	I : RW1.44A -CJV Document Processing
■ GW1.44A.1140							

◆ Milestone

Page 30 of 399 TASK filter: All Activities





	Activity Name	Orgl Dur F	Rem Dur Start	Finish	Total								
					Float 201	17 2018 2019 2020 2021 2022 2023 20 JISH JIH JJAN	■ GW1.44A.1150	RW1.44A - Submit Draft Foundation Report to CDOT	0	0	08-Jun-18	173	◆ RW1.44A-Submit Draft Foundation Report to CDOT
GW1.44A.1160	RW1.44A - CDOT Review - Draft Fdn. Report	15	15 11-Jun-18	3 29-Jun-18	173	II RW1:44A - CDOT Review - Draft Fdn. Report							
GW1.44A.1170	RW1.44A - Comment Resolution Meeting (Optional)	1	1 02-Jul-18		173	I RW1.44A-Comment Resolution Meeting (Optional)							
GW1.44A.1180	RW1.44A -Address CDOT Comments	5	5 03-Jul-18		173	I RW1.44A-Address CDOT Comments							
GW1.44A.1190	RW1.44A-Finalize Foundation Report	5	5 11-Jul-18		173	I RW1.44A -Finalize Foundation Report							
GW1.44A.1200	RW1.44A -QC / CJV / Interdiscipline	5	5 18-Jul-18		173	I. RW1:44A-QC / CJV / Interdiscipline							
GW1.44A.1230	RW1.44A - Submit Final Foundation Report to CJV	0	0	24-Jul-18	173	RW1:44A+Submit Final Foundation Report to CJV							
	·	5	-		173	-+							
GW1.44A.1240	RW1.44A - CJV Document Processing					RW1.44A-CJV Document Processing							
GW1.44A.1250	RW1.44A - Submit Final Foundation Report to CDOT	0	0	31-Jul-18	173	♦ RW1.44A-Submit Final Foundation Report to CDOT							
GW1.44A.1260	RW1.44A - CDOT Review / Acceptance	10	10 01-Aug-18		173	□ RW1.44A - CDOT Review Acceptance							
RW1.45 - Westbound I-70		125	125 19-Feb-18		173								
■ GW1.45.1000	RW1.45 - Geotech Fieldwork / Lab Analysis	35	35 19-Feb-18	3 06-Apr-18	192	RW1.45 - Geotech Fieldwork / Lab Analysis							
■ GW1.45.1030	RW1.45 - Field Exploration	10	10 19-Feb-18	3 02-Mar-18	192	□ RW1.45 - Field Exploration							
■ GW1.45.1040	RW1.45 - Lab Testing	20	20 26-Feb-18	3 23-Mar-18	192	□ RW1;45- Lab Testing							
■ GW1.45.1050	RW1.45 - Analysis	20	20 12-Mar-18	3 06-Apr-18	192	□ RW1.45 - Analysjs							
■ GW1.45.1060	RW1.45 - Prepare Geotechnical Tech Memo	5	5 19-Mar-18	3 23-Mar-18	212	II: RW1:45: Prepare Geotechnical Tech Memo							
■ GW1.45.1070	RW1.45 - Foundation Report	95	95 02-Apr-18		173	RW1.45 : Foundation Report							
GW1.45.1080	RW1.45 - Prepare Preliminary Draft Foundation Report	15	15 02-Apr-18		192	□ RW1:45 - Prepare Preliminary Draft Foundation Report							
GW1.45.1090	RW1.45 - QC / CJV / Interdiscipline	5	5 23-Apr-18		192	F RW1:45 - QC / CJV / Interdiscipline							
GW1.45.1120	RW1.45 - Finalize Draft Foundation Report	5	5 30-Apr-18		192	I RW1.45 - Finalize Draft:Foundation Report							
	'	0		-									
GW1.45.1130	RW1.45 - Submit Draft Foundation Report to CJV	-	0	04-May-18	192	♦ RW1.45 - Submit Draft;Foundation Report to CJV							
■ GW1.45.1140	RW1.45 - CJV Document Processing	5	5 07-May-1		192	I RW1.45 - CJV Document Processing							
■ GW1.45.1150	RW1.45 - Submit Draft Foundation Report to CDOT	0	0	08-Jun-18	173	→ RW1.45 - Submit Draft Foundation Report to CDOT							
GW1.45.1160	RW1.45 - CDOT Review - Draft Fdn. Report	15	15 11-Jun-18	3 29-Jun-18	173	☐ RW1:45- CDOT Review - Draft Fdri. Report							
■ GW1.45.1170	RW1.45 - Comment Resolution Meeting (Optional)	1	1 02-Jul-18	02-Jul-18	173	RW 1.45:- Comment Resolution Meeting (Optional)							
■ GW1.45.1180	RW1.45 - Address CDOT Comments	5	5 03-Jul-18	10-Jul-18	173	I RW1.45 - Address CDOT, Comments							
■ GW1.45.1190	RW1.45 - Finalize Foundation Report	5	5 11-Jul-18	17-Jul-18	173	II. RW1.45 - Finalize Foundation Report							
■ GW1.45.1200	RW1.45 - QC / CJV / Interdiscipline	5	5 18-Jul-18	24-Jul-18	173	IFRW1:45 - QC:/CUV / Interdiscipline							
GW1.45.1230	RW1.45 - Submit Final Foundation Report to CJV	0	0	24-Jul-18	173	◆ RW1:45 - Submit Final Foundation Report to CJV							
GW1.45.1240	RW1.45 - CJV Document Processing	5	5 25-Jul-18		173	RW1.45:- CJV Document Processing							
	-				173	RW1.45:-Submit Final Foundation Report to CDOT: ■ RW1.45:-Submit Final Foundation Report to CDOT:							
GW1.45.1250	RW1.45 - Submit Final Foundation Report to CDOT	0	0	31-Jul-18	i								
GW1.45.1260	RW1.45 - CDOT Review / Acceptance	10	10 01-Aug-18		173	☐: RW1.45 + CDOT Réview./'Acceptance							
RW1.45A - Westbound I-		125	125 19-Feb-18		173								
■ GW1.45.2320	RW1.45A-Geotech Fieldwork / Lab Analysis	35	35 19-Feb-18		192	RW 1.45A-Geotech Fieldwork / Lab Analysis							
■ GW1.45.2100	RW1.45A - Field Exploration	10	10 19-Feb-18	3 02-Mar-18	192	RW1.45A: Field Exploration							
■ GW1.45.2110	RW1.45A - Lab Testing	20	20 26-Feb-18	3 23-Mar-18	192	□: RW1;45A-;Lab Testing:							
■ GW1.45.2310	RW1.45A - Analysis	20	20 12-Mar-18	3 06-Apr-18	192	□ RW1.45A:-Arialysis							
■ GW1.45.2340	RW1.45A - Prepare Geotechnical Tech Memo	5	5 19-Mar-18	3 23-Mar-18	197	II RW1.45A -Prepare Geotechnical Tech Memo							
■ GW1.45.2330	RW1.45A - Foundation Report	95	95 02-Apr-18	3 14-Aug-18	173	RW1.45A-Foundation Report							
■ GW1.45.2120	RW1.45A - Prepare Preliminary Draft Foundation Report	15	15 02-Apr-18		192	D RW1;45A -Prepare Preliminary Draft Foundation Report							
■ GW1.45.2150	RW1.45A -QC / CJV / Interdiscipline	5	5 23-Apr-18		192	It RW1:45A+QC / CJV:/ Interdiscipline							
GW1.45.2160	RW1.45A - Finalize Draft Foundation Report	5			192	RW1.45A-Finalize Draft Foundation Report							
	·					-+							
GW1.45.2170	RW1.45A - Submit Draft Foundation Report to CJV	0	0	04-May-18	192	♦ 'RW1.45A'-Submit 'Draft Foundation'Report to CUV							
■ GW1.45.2200	RW1.45A-CJV Document Processing	5	5 07-May-1		192	ILRW1.45A-CJV Document Processing							
■ GW1.45.2210	RW1.45A-Submit Draft Foundation Report to CDOT	0	0	08-Jun-18	173	♦ RW1.45A-Submit Draft Foundation Report to CDDT							
■ GW1.45.2180	RW1.45A - CDOT Review - Draft Fdn. Report	15	15 11-Jun-18	3 29-Jun-18	173	□ RW1,45A+ CDOT Review - Draft Fdn. Report							
■ GW1.45.2190	RW1.45A - Comment Resolution Meeting (Optional)	1	1 02-Jul-18	02-Jul-18	173	I RW 1.45A-Comment Resolution Meeting (Optional)							
■ GW1.45.2220	RW1.45A - Address CDOT Comments	5	5 03-Jul-18	10-Jul-18	173	RW1.45A-Address CDOT Comments							
■ GW1.45.2260	RW1.45A - Finalize Foundation Report	5	5 11-Jul-18	17-Jul-18	173	RW1.45A -Finalize Foundation Report							
GW1.45.2250	RW1.45A -QC / CJV / Interdiscipline	5	5 18-Jul-18		173	I. RW1:45A+QC / CJV / Interdiscipline							
■ GW1.45.2270	RW1.45A - Submit Final Foundation Report to CJV	0	0	24-Jul-18	173	◆ RW1:45A+Submit Final Foundation Report to QJV							
GW1.45.2290	RW1.45A - CJV Document Processing	5	5 25-Jul-18		173	RW1.45A-CJV:Document Processing							
						-+							
GW1.45.2300	RW1.45A - Submit Final Foundation Report to CDOT	0	0 01 Ava 19	31-Jul-18	173	♦ RW1.45A-Submit Final Foundation Report to CDOT							
GW1.45.2280	RW1.45A - CDOT Review / Acceptance	10	10 01-Aug-18		173	□ RW1.45A - CDOT Review / Acceptance							
RW1.46 - 46th Avenue No		125	125 19-Feb-18		173								
■ GW1.46.1000	RW1.46 - Geotech Fieldwork / Lab Analysis	35	35 19-Feb-18	3 06-Apr-18	192	: RW1.46 - Geotech Fieldwork / Lab Analysis							
■ GW1.46.1030	RW1.46 - Field Exploration	10	10 19-Feb-18	3 02-Mar-18	192	☐ RW1.46 - Field Exploration							
	RW1.46 - Lab Testing	20	20 26-Feb-18	3 23-Mar-18	192	□ RW1\46 - Lab Testing							
■ GW1.46.1040	DW4 40 A 1 :	20	20 12-Mar-18	3 06-Apr-18	192	□ RW1.46 - Analysis							
	RW1.46 - Analysis												
GW1.46.1040	RW1.46 - Analysis RW1.46 - Prepare Geotechnical Tech Memo	5	5 19-Mar-18	3 23-Mar-18	212	II. RW1;46 - Prepare Geotechnical Tech Memo							
GW1.46.1040 GW1.46.1050	•				212 173	I: RW1;46 - Prepare Geotechnical Tech Memo							

Critical Remaining Work Milestone

Page 31 of 399 TASK filter: All Activities





	Activity Name	Orgl Dur	Rem Dur	Start	Finish	Total Float	
						Float	t 2017 2018 2019 2020 2021 2022 2023
■ GW1.46.1080	RW1.46 - Prepare Preliminary Draft Foundation Report	15	15	02-Apr-18	20-Apr-18	192	
GW1.46.1090	RW1.46 - QC / CJV / Interdiscipline	5	5	23-Apr-18	27-Apr-18	192	1 RW1.46:-QC/;CJV / Interdiscipline
■ GW1.46.1120	RW1.46 - Finalize Draft Foundation Report	5	5	30-Apr-18	04-May-18	192	2 I RW1.46 - Finalize Draft Foundation Report
■ GW1.46.1130	RW1.46 - Submit Draft Foundation Report to CJV	0	0		04-May-18	192	Draft Foundation Report to CJV
GW1.46.1140	RW1.46 - CJV Document Processing	5	5	07-May-18	11-May-18	192	I RW1.46 - CUV Document Processing
GW1.46.1150	RW1.46 - Submit Draft Foundation Report to CDOT	0	0	,	08-Jun-18	173	
GW1.46.1160	RW1.46 - CDOT Review - Draft Fdn. Report	15	15	11-Jun-18	29-Jun-18	173	
GW1.46.1170	RW1.46 - Comment Resolution Meeting (Optional)	1	1	02-Jul-18	02-Jul-18	173	-
GW1.46.1180	RW1.46 - Address CDOT Comments	5	5	02 Jul-18	10-Jul-18	173	≒
GW1.46.1190	RW1.46 - Finalize Foundation Report	5	5	11-Jul-18	17-Jul-18	173	= : : : : : : : : : : : : : : : : : :
	·						=11:::::::::::::::::::::::::::::::::::
GW1.46.1200	RW1.46 - QC / CJV / Interdiscipline	5	5	18-Jul-18	24-Jul-18	173	
GW1.46.1230	RW1.46 - Submit Final Foundation Report to CJV	0	0	05 1140	24-Jul-18	173	-
GW1.46.1240	RW1.46 - CJV Document Processing	5	5	25-Jul-18	31-Jul-18	173	≒
GW1.46.1250	RW1.46 - Submit Final Foundation Report to CDOT	0	0		31-Jul-18	173	
■ GW1.46.1260	RW1.46 - CDOT Review / Acceptance	10	10	01-Aug-18	14-Aug-18	173	
RW1.47 - Colorado (I	NW Quadrant)	125	125	19-Feb-18	14-Aug-18	173	4
GW1.47.1000	RW1.47 - Geotech Fieldwork / Lab Analysis	35	35	19-Feb-18	06-Apr-18	192	2 RW1.47 - Geotech Fieldwork / Lab Analysis
■ GW1.47.1030	RW1.47 - Field Exploration	10	10	19-Feb-18	02-Mar-18	192	2 □ RW1.47Field Exploration
■ GW1.47.1040	RW1.47 - Lab Testing	20	20	26-Feb-18	23-Mar-18	192	2 □ RW1,47 - Lab Teşting
■ GW1.47.1050	RW1.47 - Analysis	20	20	12-Mar-18	06-Apr-18	192	2 □ RW1.47 - Analysis:
■ GW1.47.1060	RW1.47 - Prepare Geotechnical Tech Memo	5	5	19-Mar-18	23-Mar-18	212	■
■ GW1.47.1070	RW1.47 - Foundation Report	95	95	02-Apr-18	14-Aug-18	173	RW1.47 + Foundation Report
GW1.47.1080	RW1.47 - Prepare Preliminary Draft Foundation Report	15	15	02-Apr-18	20-Apr-18	192	-
GW1.47.1090	RW1.47 - QC / CJV / Interdiscipline	5	5	23-Apr-18	27-Apr-18	192	-
GW1.47.1120	RW1.47 - Finalize Draft Foundation Report	5	5	30-Apr-18	04-May-18	192	-
GW1.47.1130	RW1.47 - Submit Draft Foundation Report to CJV	0	0	00 / (pi 10	04-May-18	192	=1.:
	·	5	5	07 May 10	-		
GW1.47.1140	RW1.47 - CJV Document Processing		-	07-May-18	11-May-18	192	-
GW1.47.1150	RW1.47 - Submit Draft Foundation Report to CDOT	0	0	44 1 40	08-Jun-18	173	-
■ GW1.47.1160	RW1.47 - CDOT Review - Draft Fdn. Report	15	15	11-Jun-18	29-Jun-18	173	<u></u>
■ GW1.47.1170	RW1.47 - Comment Resolution Meeting (Optional)	1	1	02-Jul-18	02-Jul-18	173	
■ GW1.47.1180	RW1.47 - Address CDOT Comments	5	5	03-Jul-18	10-Jul-18	173	
GW1.47.1190	RW1.47 - Finalize Foundation Report	5	5	11-Jul-18	17-Jul-18	173	3 I. RW1.47 + Finalize: Poundation Report
■ GW1.47.1200	RW1.47 - QC / CJV / Interdiscipline	5	5	18-Jul-18	24-Jul-18	173	3 I. RW1;47 - QC://CJV / Interdiscipline
■ GW1.47.1230	RW1.47 - Submit Final Foundation Report to CJV	0	0		24-Jul-18	173	3
■ GW1.47.1240	RW1.47 - CJV Document Processing	5	5	25-Jul-18	31-Jul-18	173	3 RW1.47-CJV Dodument Processing
■ GW1.47.1250	RW1.47 - Submit Final Foundation Report to CDOT	0	0		31-Jul-18	173	3 ♦ RW 1.47 - Submit Final Foundation Report to CDOT
■ GW1.47.1260	RW1.47 - CDOT Review / Acceptance	10	10	01-Aug-18	14-Aug-18	173	3 RW1.47 + CDOT Review / Acceptance
RW1.03 - I70 WB Wes	st of Brighton Bridge	110	110	07-May-18	10-Oct-18	133	g
GW1.03.1000	RW1.03 - Geotech Fieldwork / Lab Analysis	35	35	07-May-18		137	<mark>- </mark>
GW1.03.1030	RW1.03 - Field Exploration	10	10	-	18-May-18	137	
GW1.03.1040	RW1.03 - Lab Testing	20	20	14-May-18	11-Jun-18	137	
GW1.03.1050			20	-		137	
	RW1.03 - Analysis	20		29-May-18	25-Jun-18		-
GW1.03.1060	RW1.03 - Prepare Geotechnical Tech Memo	5	5	05-Jun-18	11-Jun-18	142	-
GW1.03.1070	RW1.03 - Foundation Report	80	80	19-Jun-18	10-Oct-18	133	
GW1.03.1080	RW1.03 - Prepare Preliminary Draft Foundation Report	15	15	19-Jun-18	10-Jul-18	137	-1 1 : : : : : : : : : : : : : : : : : :
■ GW1.03.1090	RW1.03 - QC / CJV / Interdiscipline Review	5	5	11-Jul-18	17-Jul-18	137	
■ GW1.03.1120	RW1.03 - Finalize Draft Foundation Report	5	5	18-Jul-18	24-Jul-18	137	7 II. RW1:03:- Finalize Draft Foundation Report
GW1.03.1130	RW1.03 - Submit Draft Foundation Report to CJV	0	0		24-Jul-18	137	7
■ GW1.03.1140	RW1.03 - CJV Document Processing	5	5	25-Jul-18	31-Jul-18	137	7 RW1.03 - CJV Dodument Processing
■ GW1.03.1150	RW1.03 - Submit Draft Foundation Report to CDOT	0	0		06-Aug-18	133	3 ♦ RW1.03 - Submit Draft Foundation Report to CDOT
■ GW1.03.1160	RW1.03 - CDOT Review - Draft Fdn. Report	15	15	07-Aug-18	27-Aug-18	133	3 □ RW1:03;-CDOTReview - DraftFdn. Report
■ GW1.03.1170	RW1.03 - Comment Resolution Meeting (Optional)	1	1	28-Aug-18	28-Aug-18	133	3 RW1:03;-Comment Resolution Meeting (Optional)
GW1.03.1180	RW1.03 - Address CDOT Comments	5	5	29-Aug-18	05-Sep-18	133	-
GW1.03.1190	RW1.03 - Finalize Foundation Report	5	5	06-Sep-18	12-Sep-18	133	-
GW1.03.11200	RW1.03 - QC / CJV / Interdiscipline Review	5	5	13-Sep-18	19-Sep-18	133	=1 : : : : : : : : : : : : : : : : : : :
GW1.03.1230	RW1.03 - Submit Final Foundation Report to CJV	0	0	10-0eb-10	19-Sep-18	133	-1 1:::::::::::::::::::::::::::::::::::
			-	00.0 10	· · · · · · · · · · · · · · · · · · ·		
GW1.03.1240	RW1.03 - CJV Document Processing	5	5	20-Sep-18	26-Sep-18	133	-
■ GW1.03.1250	RW1.03 - Submit Final Foundation Report to CDOT	0	0		26-Sep-18	133	- · · · · · · · · · · · · · · · · · ·
GW1.03.1260	RW1.03 - CDOT Review / Acceptance	10	10	27-Sep-18	10-Oct-18	133	-
RW1.48 - Colorado (S		140	140	07-May-18	21-Nov-18	103	<mark>-</mark>
GW1.48.1000	RW1.48 - Geotech Fieldwork / Lab Analysis	35	35	07-May-18	25-Jun-18	137	7 🗀 : RW1;48 : Geotech; Fjeldwork: / Lab; Analysis;

Critical Remaining Work Milestone

Page 32 of 399 TASK filter: All Activities





		Activity Name	Orgl Dur	1.10 2 0	Start	Finish	Total	Float 2017 2018 2019 2020 2021 2022 2023 2
							Float	
	■ GW1.48.1030	RW1.48 - Field Exploration	10	10	07-May-18	18-May-18	137	
	■ GW1.48.1040	RW1.48 - Lab Testing	20	20	14-May-18	11-Jun-18	137	137 🔲 RWit 48 - Lab Testing
	■ GW1.48.1050	RW1.48 - Analysis	20	20	29-May-18	25-Jun-18	137	137 🔲 RW1:48 - Anallysis
	■ GW1.48.1060	RW1.48 - Prepare Geotechnical Tech Memo	5	5	05-Jun-18	11-Jun-18	142	142 1 RW1.48 - Prepare Geotechnical Tech Memo
	■ GW1.48.1070	RW1.48 - Foundation Report	110	110	19-Jun-18	21-Nov-18	103	103 RW1,48 - Foundation Report
	■ GW1.48.1080	RW1.48 - Prepare Preliminary Draft Foundation Report	15	15	19-Jun-18	10-Jul-18	137	137 D. RW1.48 - Prepare Preliminary Draft Foundation Report
	■ GW1.48.1090	RW1.48 - QC / CJV / Interdiscipline	5	5	11-Jul-18	17-Jul-18	137	
	GW1.48.1120	RW1.48 - Finalize Draft Foundation Report	5	5	18-Jul-18	24-Jul-18	137	
	GW1.48.1130	RW1.48 - Submit Draft Foundation Report to CJV	0	0	10 001 10	24-Jul-18	137	
		·	-	-	05 1.140			
	GW1.48.1140	RW1.48 - CJV Document Processing	5	5	25-Jul-18	31-Jul-18	137	
	■ GW1.48.1150	RW1.48 - Submit Draft Foundation Report to CDOT	0	0		18-Sep-18	103	——
	■ GW1.48.1160	RW1.48 - CDOT Review - Draft Fdn. Report	15	15	19-Sep-18	09-Oct-18	103	
	■ GW1.48.1170	RW1.48 - Comment Resolution Meeting (Optional)	1	1	10-Oct-18	10-Oct-18	103	103 I. R.W.1.48 - Çomment Resolution Meeting (Optional)
	■ GW1.48.1180	RW1.48 - Address CDOT Comments	5	5	11-Oct-18	17-Oct-18	103	103 RW148 Address CDOT Comments
	■ GW1.48.1190	RW1.48 - Finalize Foundation Report	5	5	18-Oct-18	24-Oct-18	103	103 II RW1.48 - Finalize Foundation Report
	■ GW1.48.1200	RW1.48 - QC / CJV / Interdiscipline	5	5	25-Oct-18	31-Oct-18	103	103 I RW1.48 - QC / QJV / Interdiscipline
	■ GW1.48.1230	RW1.48 - Submit Final Foundation Report to CJV	0	0		31-Oct-18	103	
	■ GW1.48.1240	RW1.48 - CJV Document Processing	5	5	01-Nov-18	07-Nov-18	103	—— <mark> </mark>
	GW1.48.1250	RW1.48 - Submit Final Foundation Report to CDOT	0	0	01110110	07-Nov-18	103	
		·		-	00 Nov. 10			
l l	GW1.48.1260	RW1.48 - CDOT Review / Acceptance	10	10	08-Nov-18	21-Nov-18	103	
	RW1.49 - I-70 EB from C		140	140	07-May-18	21-Nov-18	103	
	■ GW1.49.1000	RW1.49 - Geotech Fieldwork / Lab Analysis	35	35	07-May-18	25-Jun-18	137	
	■ GW1.49.1030	RW1.49 - Field Exploration	10	10	07-May-18	18-May-18	137	
	■ GW1.49.1040	RW1.49 - Lab Testing	20	20	14-May-18	11-Jun-18	137	137 📮 RW1.49 - Ļab Testing
	■ GW1.49.1050	RW1.49 - Analysis	20	20	29-May-18	25-Jun-18	137	137 □ RW1;49 - Analysis
	■ GW1.49.1060	RW1.49 - Prepare Geotechnical Tech Memo	5	5	05-Jun-18	11-Jun-18	142	142 1 RW1.49 - Prepare Geotechnical Tech Memo
	■ GW1.49.1070	RW1.49 - Foundation Report	110	110	19-Jun-18	21-Nov-18	103	103 RW1:49 - Foundation Report
	■ GW1.49.1080	RW1.49 - Prepare Preliminary Draft Foundation Report	15	15	19-Jun-18	10-Jul-18	137	137 B.W1.49 - Prepare Preliminary Draft Foundation Report
	GW1.49.1090	RW1.49 - QC / CJV / Interdiscipline	5	5	11-Jul-18	17-Jul-18	137	<u> </u>
	GW1.49.1120	RW1.49 - Finalize Draft Foundation Report	5	5	18-Jul-18	24-Jul-18	137	── ┃!!!!!!!!!!!!!!
-		•	-	-	10-Jul-10			
	GW1.49.1130	RW1.49 - Submit Draft Foundation Report to CJV	0	0		24-Jul-18	137	
	■ GW1.49.1140	RW1.49 - CJV Document Processing	5	5	25-Jul-18	31-Jul-18	137	 : : : : : : : : : : : : : : : : : :
	■ GW1.49.1150	RW1.49 - Submit Draft Foundation Report to CDOT	0	0		18-Sep-18	103	103 ★ RW1.49 - Submit Draft Foundation Report to CDOT
	■ GW1.49.1160	RW1.49 - CDOT Review - Draft Fdn. Report	15	15	19-Sep-18	09-Oct-18	103	103 🖟 RW1.49 - CDOT Réview - Dráft Fdh. Report
	■ GW1.49.1170	RW1.49 - Comment Resolution Meeting (Optional)	1	1	10-Oct-18	10-Oct-18	103	103 P.W.1.49 - Comment Resolution Meeting (Optional)
	■ GW1.49.1180	RW1.49 - Address CDOT Comments	5	5	11-Oct-18	17-Oct-18	103	103 II RW1:49 - Address CDOT Comments
	■ GW1.49.1190	RW1.49 - Finalize Foundation Report	5	5	18-Oct-18	24-Oct-18	103	103 II RW1.49 - Finalize Foundation Report
	■ GW1.49.1200	RW1.49 - QC / CJV / Interdiscipline	5	5	25-Oct-18	31-Oct-18	103	
	■ GW1.49.1230	RW1.49 - Submit Final Foundation Report to CJV	0	0	20 000 10	31-Oct-18	103	
		RW1.49 - CJV Document Processing	5	5	01 Nov 19	07-Nov-18	103	
	GW1.49.1240	<u> </u>	5	0	01-N0V-10			
	■ GW1.49.1250	RW1.49 - Submit Final Foundation Report to CDOT	0	0		07-Nov-18	103	——
	■ GW1.49.1260	RW1.49 - CDOT Review / Acceptance	10	10	08-Nov-18	21-Nov-18	103	
	RW1.50 - South of Stap		140	140	07-May-18	21-Nov-18	36	
	■ GW1.50.1000	RW1.50 - Geotech Fieldwork / Lab Analysis	35	35	07-May-18	25-Jun-18	63	63 RW1,50 - Geotech Fieldwork / Lab Analysis
	■ GW1.50.1030	RW1.50 - Field Exploration	10	10	07-May-18	18-May-18	63	63 BW150 Field Exploration
	■ GW1.50.1040	RW1.50 - Lab Testing	20	20	14-May-18	11-Jun-18	63	63 BW1.50 - Lab:Testing
	■ GW1.50.1050	RW1.50 - Analysis	20	20	29-May-18	25-Jun-18	63	
	■ GW1.50.1060	RW1.50 - Prepare Geotechnical Tech Memo	5	5	05-Jun-18	11-Jun-18	63	——
	GW1.50.1070	RW1.50 - Foundation Report	110	110	19-Jun-18	21-Nov-18	36	 · · · · · · · · · · · · · · · · · ·
		·					68	
-	GW1.50.1080	RW1.50 - Prepare Preliminary Draft Foundation Report	15	15	19-Jun-18	10-Jul-18		
	■ GW1.50.1090	RW1.50 - QC / CJV / Interdiscipline	5	5	11-Jul-18	17-Jul-18	68	
	■ GW1.50.1120	RW1.50 - Finalize Draft Foundation Report	5	5	18-Jul-18	24-Jul-18	68	
	■ GW1.50.1130	RW1.50 - Submit Draft Foundation Report to CJV	0	0		24-Jul-18	68	68
	■ GW1.50.1140	RW1.50 - CJV Document Processing	5	5	25-Jul-18	31-Jul-18	68	68 RW1.50-CJV Dodument Processing
	■ GW1.50.1150	RW1.50 - Submit Draft Foundation Report to CDOT	0	0		18-Sep-18	34	34 ★ RW1;50 - Submit Draft Foundation Report to CDOT
	■ GW1.50.1160	RW1.50 - CDOT Review - Draft Fdn. Report	15	15	19-Sep-18	09-Oct-18	36	36
	■ GW1.50.1170	RW1.50 - Comment Resolution Meeting (Optional)	1	1	10-Oct-18	10-Oct-18	36	
	GW1.50.1170	RW1.50 - Address CDOT Comments	5	5	11-Oct-18	17-Oct-18	36	——
				-				 !:::::::::::::::::::::::::::::::::
	GW1.50.1190	RW1.50 - Finalize Foundation Report	5	5	18-Oct-18	24-Oct-18	36	
	■ GW1.50.1200	RW1.50 - QC / CJV / Interdiscipline	5	5	25-Oct-18	31-Oct-18	36	
	GW1.50.1230	RW1.50 - Submit Final Foundation Report to CJV	0	0	1	31-Oct-18	36	

Critical Remaining Work Milestone

Page 33 of 399 TASK filter: All Activities





	Activity Name	Orgl Dur	Rem Dur	Start	Finish	Total Float 2017	2018 2019 2020 2021 2022 2023 2
■ GW1.50.1240	RW1.50 - CJV Document Processing	5	5	01-Nov-18	07-Nov-18	36	I RW1.50 - CJV Document Processing
■ GW1.50.1250	RW1.50 - Submit Final Foundation Report to CDOT	0	0		07-Nov-18	36	♦ RW1.50 - Submit Final Foundation Report to CDOT
■ GW1.50.1260	RW1.50 - CDOT Review / Acceptance	10	10	08-Nov-18	21-Nov-18	36	IB RW1150 - CDOT Review / Acceptance
RW1.50A - South of Stapl	eton Drive South	140	140	07-May-18	21-Nov-18	36	
■ GW1.50A.1000	RW1.50A - Geotech Fieldwork / Lab Analysis	35	35	07-May-18	25-Jun-18	63	RW1:50A : Geotech Fieldwork / Lab Analysis
GW1.50A.1030	RW1.50A - Field Exploration	10	10	07-May-18	18-May-18	63	□ RW:1:50A-Field Exploration
GW1.50A.1040	RW1.50A -Lab Testing	20	20	14-May-18	11-Jun-18	63	RW1.50A - Lab Testing
GW1.50A.1050	RW1.50A - Analysis	20	20	29-May-18	25-Jun-18	63	□ RW1:50A÷Analysis
GW1.50A.1060	RW1.50A - Prepare Geotechnical Tech Memo	5	5	05-Jun-18	11-Jun-18	63	RW1.50A - Prepare Geotechnical Tech Memo
GW1.50A.1000	RW1.50A-Frepare debtechnical recriments	110	110	19-Jun-18	21-Nov-18	36	RW1,50A+Foundation Report
	•						
GW1.50A.1080	RW1.50A - Prepare Preliminary Draft Foundation Report	15	15	19-Jun-18	10-Jul-18	68	□ RW1.50A-Prepare Preliminary Draft Foundation Report
GW1.50A.1090	RW1.50A -QC / CJV / Interdiscipline	5	5	11-Jul-18	17-Jul-18	68	II RW:1.50AQC://CJV / Interdiscipline
■ GW1.50A.1120	RW1.50A - Finalize Draft Foundation Report	5	5	18-Jul-18	24-Jul-18	68	I RW1.50A Finalize Draft Foundation Report
■ GW1.50A.1130	RW1.50A - Submit Draft Foundation Report to CJV	0	0		24-Jul-18	68	
■ GW1.50A.1140	RW1.50A-CJV Document Processing	5	5	25-Jul-18	31-Jul-18	68	I RW1.50A-ÇJV Document Processing
■ GW1.50A.1150	RW1.50A - Submit Draft Foundation Report to CDOT	0	0		17-Sep-18	35	➡ RW:1:50A -Submit Draft Foundation Report to;CDOT:
■ GW1.50A.1160	RW1.50A - CDOT Review - Draft Fdn. Report	15	15	18-Sep-18	08-Oct-18	36	🗎 RW1.50A- CDOT:Review ⊦ Draft Fdn. Report
■ GW1.50A.1170	RW1.50A - Comment Resolution Meeting (Optional)	1	1	09-Oct-18	09-Oct-18	36	I RW1.50A -Comment Resolution Meeting (Optional)
■ GW1.50A.1180	RW1.50A -Address CDOT Comments	5	5	10-Oct-18	16-Oct-18	36	II RW1:50A -Address CDOT Comments
■ GW1.50A.1190	RW1.50A - Finalize Foundation Report	5	5	17-Oct-18	23-Oct-18	36	I RW1,50A-Finalize Foundation Report
■ GW1.50A.1200	RW1.50A -QC / CJV / Interdiscipline	5	5	24-Oct-18	30-Oct-18	36	It :RW1:50A;-QC / CJV:/ Interdiscipline
GW1.50A.1230	RW1.50A - Submit Final Foundation Report to CJV	0	0	21 000 10	30-Oct-18	36	◆ RW1:50A-Submit Final Foundation Report to CJV
GW1.50A.1240	RW1.50A-CJV Document Processing	6	6	31-Oct-18	07-Nov-18	36	□ RW1.50A-CJV Document Processing
		-	-	31-001-16			
GW1.50A.1250	RW1.50A -Submit Final Foundation Report to CDOT	0	0	00.11 40	07-Nov-18	36	♦ RW1.50A-Submiti-Final Foundation Report to CDOT
■ GW1.50A.1260	RW1.50A - CDOT Review / Acceptance	10	10	08-Nov-18	21-Nov-18	36	II, RW1,50A - CDOT Review /Acceptance
RW1.51 - Eastbound on-r	•	140	140	07-May-18	21-Nov-18	103	
■ GW1.51.1000	RW1.51 - Geotech Fieldwork / Lab Analysis	35	35	07-May-18	25-Jun-18	137	: RW1:51 - Gieotech; Fieldwork: / Lab Analysis:
■ GW1.51.1030	RW1.51 - Field Exploration	10	10	07-May-18	18-May-18	137	: III. RW1:51 - Fièld Exploration
■ GW1.51.1040	RW1.51 - Lab Testing	20	20	14-May-18	11-Jun-18	137	. □ RW1.51 - Lab Testing
■ GW1.51.1050	RW1.51 - Analysis	20	20	29-May-18	25-Jun-18	137	□ RW1;51 - Analysis
■ GW1.51.1060	RW1.51 - Prepare Geotechnical Tech Memo	5	5	05-Jun-18	11-Jun-18	156	10 RW1.51 - Prepare Geotechnical Tech Memo
■ GW1.51.1070	RW1.51 - Foundation Report	110	110	19-Jun-18	21-Nov-18	103	RW1:51 - Foundation Report
■ GW1.51.1080	RW1.51 - Prepare Preliminary Draft Foundation Report	15	15	19-Jun-18	10-Jul-18	137	□ RW1.51 - Prepare Preliminary Draft Foundation Report
GW1.51.1090	RW1.51 - QC / CJV / Interdiscipline	5	5	11-Jul-18	17-Jul-18	137	II RW1.51 - QC / CJV / Interdiscipline
GW1.51.1120	RW1.51 - Finalize Draft Foundation Report	5	5	18-Jul-18	24-Jul-18	137	I RW1;51 - Finalize Draft Foundation Report
GW1.51.1120	RW1.51 - Submit Draft Foundation Report to CJV	0	0	10-001-10	24-Jul-18	137	• RW.1.5.1 - Submit Draft Foundation Report to CJV
	·	5	5	25-Jul-18	31-Jul-18	137	
GW1.51.1140	RW1.51 - CJV Document Processing	-	-	25-Jul- 16			RW1.51;-CJV Document Processing
GW1.51.1150	RW1.51 - Submit Draft Foundation Report to CDOT	0	0		18-Sep-18	103	₩ RW1.51 - Submit Draft Foundation Report to CDOT
■ GW1.51.1160	RW1.51 - CDOT Review - Draft Fdn. Report	15	15	19-Sep-18	09-Oct-18	103	□ RW1.51 - CDOT ReviewDraft Fdn. Report
GW1.51.1170	RW1.51 - Comment Resolution Meeting (Optional)	1	1	10-Oct-18	10-Oct-18	103	RW1.51 - Comment Resolution Meeting (Optional)
GW1.51.1180	RW1.51 - Address CDOT Comments	5	5	11-Oct-18	17-Oct-18	103	■ RW1:51 - Address CDOT Comments
■ GW1.51.1190	RW1.51 - Finalize Foundation Report	5	5	18-Oct-18	24-Oct-18	103	II: RW1.51:- Finalize Foundation Report
■ GW1.51.1200	RW1.51 - QC / CJV / Interdiscipline	5	5	25-Oct-18	31-Oct-18	103	RW1.51 - QC / CJV / Interdiscipline
■ GW1.51.1230	RW1.51 - Submit Final Foundation Report to CJV	0	0		31-Oct-18	103	◆ RW1.51 - Submit Final Foundation Report to CJV
■ GW1.51.1240	RW1.51 - CJV Document Processing	5	5	01-Nov-18	07-Nov-18	103	■ RW1.51 - CJV/Document Processing
GW1.51.1250	RW1.51 - Submit Final Foundation Report to CDOT	0	0		07-Nov-18	103	◆ RW1.51 - Submit Final Foundation Report to CDOT
GW1.51.1250	RW1.51 - CDOT Review / Acceptance	10	10	08-Nov-18	21-Nov-18	103	:II; RW.1:51 - CDOT Review / Acceptance
	·						ing tive hold over the control of th
RW1.52 - I-70 Westbound		140	140	07-May-18	21-Nov-18	103	
GW1.52.1000	RW1.52 - Geotech Fieldwork / Lab Analysis	35	35	07-May-18	25-Jun-18	137	RW1.52 - Geotech Fieldwork / Lab Analysis
■ GW1.52.1030	RW1.52 - Field Exploration	10	10	07-May-18	18-May-18	137	II. RW1;52 - Field Exploration
■ GW1.52.1040	RW1.52 - Lab Testing	20	20	14-May-18	11-Jun-18	137	. □ RW1.52 - Lab:Testing
■ GW1.52.1050	RW1.52 - Analysis	20	20	29-May-18	25-Jun-18	137	□: RW1:52 - Analysis
GW1.52.1060	RW1.52 - Prepare Geotechnical Tech Memo	5	5	05-Jun-18	11-Jun-18	156	1 RW1.52 - Prepare Geotechnical Tech Memo
GW1.52.1070	RW1.52 - Foundation Report	110	110	19-Jun-18	21-Nov-18	103	RW1.52 - Foundation Report
GW1.52.1080	RW1.52 - Prepare Preliminary Draft Foundation Report	15	15	19-Jun-18	10-Jul-18	137	🗓 RW1.52 - Prepare Preliminary Draft Foundation Report
■ GW1.52.1090	RW1.52 - QC / CJV / Interdiscipline	5	5	11-Jul-18	17-Jul-18	137	II. RW1.52 + QC / CJV / Interdiscipline;
■ GW1.52.1120	RW1.52 - Finalize Draft Foundation Report	5	5	18-Jul-18	24-Jul-18	137	I RW1:52 - Finalize Draft Foundation Report
GW1.52.1130	RW1.52 - Submit Draft Foundation Report to CJV	0	0	2 22	24-Jul-18	137	♦ RW1\52 - Submiti Draft Foundation Report to CJV
GW1.52.1140	RW1.52 - GJV Document Processing	5	5	25-Jul-18	31-Jul-18	137	I RW1.52 - CJV Dodument Processing
- GVV 1.32.1140	-			20-Jui-10		1-1-1	
□ C\N/1 EO 11EO	RW1.52 - Submit Draft Foundation Report to CDOT	0	0		18-Sep-18	103	★ RW1,52 - Submit Draft Foundation Report to CDOT
GW1.52.1150 GW1.52.1160	RW1.52 - CDOT Review - Draft Fdn. Report	15	15	19-Sep-18	09-Oct-18	103	□ : RW1.52 - CDOT Review;-:Draft Fdn.; Report

Critical Remaining Work Milestone

Page 34 of 399 TASK filter: All Activities





	Activity Name					Float 2017	2018 2019 2020 2021 2022 2023
■ GW1.52.1170	RW1.52 - Comment Resolution Meeting (Optional)	1	1	10-Oct-18	10-Oct-18	103	II RW1.52 - Comment Resolution Meeting (Optional)
■ GW1.52.1180	RW1.52 - Address CDOT Comments	5	5	11-Oct-18	17-Oct-18	103	■ RW:1:52 - Address CDOT Comments
■ GW1.52.1190	RW1.52 - Finalize Foundation Report	5	5	18-Oct-18	24-Oct-18	103	RW1.52:- Finalize Foundation Report
GW1.52.1200	RW1.52 - QC / CJV / Interdiscipline	5	5	25-Oct-18	31-Oct-18	103	I RW1.52 - QC /CJV / Interdiscipline
GW1.52.1230	RW1.52 - Submit Final Foundation Report to CJV	0	0	23 000 10	31-Oct-18	103	◆ RW1.52 - Submit Final Foundation Report to CJV
	·	-	-	01 Nov. 10			
GW1.52.1240	RW1.52 - CJV Document Processing	5	5	01-Nov-18		103	
■ GW1.52.1250	RW1.52 - Submit Final Foundation Report to CDOT	0	0		07-Nov-18	103	♦ RW1.52 - Submit Final Foundation Report to CDOT
■ GW1.52.1260	RW1.52 - CDOT Review / Acceptance	10	10	08-Nov-18		103	II RW1.52 - CDOT Review / Acceptance
RW1.52A - I-70 Westbound		140	140	07-May-18		103	
■ GW1.52A.1000	RW1.52A-Geotech Fieldwork / Lab Analysis	35	35	07-May-18		137	:
GW1.52A.1030	RW1.52A-Field Exploration	10	10	07-May-18	18-May-18	137	II RW1:52A-Field Exploration
■ GW1.52A.1040	RW1.52A - Lab Testing	20	20	14-May-18	11-Jun-18	137	RW1.52A-Lab Testing
■ GW1.52A.1050	RW1.52A - Analysis	20	20	29-May-18	25-Jun-18	137	☐ RW1,52A÷Analysis
■ GW1.52A.1060	RW1.52A - Prepare Geotechnical Tech Memo	5	5	05-Jun-18	11-Jun-18	156	II RW1.52A - Prepare Geótechnical Tech Memó
■ GW1.52A.1070	RW1.52A - Foundation Report	110	110	19-Jun-18	21-Nov-18	103	RW1;52A-Foundation Report
■ GW1.52A.1080	RW1.52A - Prepare Preliminary Draft Foundation Report	15	15	19-Jun-18	10-Jul-18	137	□ RW1.52A-Prepare Preliminary Draft Foundation Report
■ GW1.52A.1090	RW1.52A -QC / CJV / Interdiscipline	5	5	11-Jul-18	17-Jul-18	137	I RW1.52A -QC:/:CJV / Interdiscipline
■ GW1.52A.1120	RW1.52A - Finalize Draft Foundation Report	5	5	18-Jul-18	24-Jul-18	137	I RW1:52A Finalize Draft Foundation Report
	RW1.52A-Submit Draft Foundation Report to CJV		0	10-301-10			
GW1.52A.1130	·	0	-	0E 1.1.10	24-Jul-18	137	♦ RW1,52A-Submit Draft-Foundation Report to CJV
GW1.52A.1140	RW1.52A -CJV Document Processing	5	5	25-Jul-18	31-Jul-18	137	RW1.52A-CJV Document Processing
GW1.52A.1150	RW1.52A -Submit Draft Foundation Report to CDOT	0	0	10.5	18-Sep-18	103	♦ RW1:52A-Submit Draft Foundation Report to CDOT
GW1.52A.1160	RW1.52A - CDOT Review - Draft Fdn. Report	15	15	19-Sep-18	09-Oct-18	103	☐ : RW1.52A -: CDOT: Review - Draft: Fdh.: Report:
■ GW1.52A.1170	RW1.52A - Comment Resolution Meeting (Optional)	1	1	10-Oct-18	10-Oct-18	103	RW1.52A - Comment Resolution Meeting (Optional)
■ GW1.52A.1180	RW1.52A - Address CDOT Comments	5	5	11-Oct-18	17-Oct-18	103	II. RW:1;52A-Address:CDOT;Comments
GW1.52A.1190	RW1.52A - Finalize Foundation Report	5	5	18-Oct-18	24-Oct-18	103	■ RW1:52A-Finalize Foundation Report
■ GW1.52A.1200	RW1.52A -QC / CJV / Interdiscipline	5	5	25-Oct-18	31-Oct-18	103	II RW1.52A-QC / CJV./:Interdiscipline
■ GW1.52A.1230	RW1.52A - Submit Final Foundation Report to CJV	0	0		31-Oct-18	103	♦ RW1.52A-Submit Final Foundation Report to CJV
■ GW1.52A.1240	RW1.52A -CJV Document Processing	5	5	01-Nov-18	07-Nov-18	103	II RW1.52A-CJV Document Processing
■ GW1.52A.1250	RW1.52A - Submit Final Foundation Report to CDOT	0	0		07-Nov-18	103	♦ RW1.52A-Submit;Final/Foundation Report to CDOT
GW1.52A.1260	RW1.52A - CDOT Review / Acceptance	10	10	08-Nov-18		103	II RW1;52A - CDOT Review / Acceptance
RW1.53 - North of Stapleto	·	140	140	07-May-18		50	
GW1.53.1000	RW1.53 - Geotech Fieldwork / Lab Analysis	35	35	07-May-18		76	RW1.53 - Gleotech; Fieldwork: / Lab Analysis;
	·			-			
GW1.53.1030	RW1.53 - Field Exploration	10	10	07-May-18	18-May-18	76	II RW1:53 - Field Exploration
■ GW1.53.1040	RW1.53 - Lab Testing	20	20	14-May-18	11-Jun-18	76	□ RW1.53 - Lab Testing
■ GW1.53.1050	RW1.53 - Analysis	20	20	29-May-18		76	□ RW1;53 - Analysis
■ GW1.53.1060	RW1.53 - Prepare Geotechnical Tech Memo	5	5	05-Jun-18	11-Jun-18	76	1 RW1.53 - Prepare Geotechnical Tech Мето:
■ GW1.53.1070	RW1.53 - Foundation Report	110	110	19-Jun-18	21-Nov-18	50	RW1.53 - Foundation Report
■ GW1.53.1080	RW1.53 - Prepare Preliminary Draft Foundation Report	15	15	19-Jun-18	10-Jul-18	81	☐ RW1.53 - Prepare Préliminary Draft Foundation Report
■ GW1.53.1090	RW1.53 - QC / CJV / Interdiscipline	5	5	11-Jul-18	17-Jul-18	81	II RW1.53 - QC / CJV / Interdiscipline
■ GW1.53.1120	RW1.53 - Finalize Draft Foundation Report	5	5	18-Jul-18	24-Jul-18	81	II RW1:58 - Finalize Draft Foundation Report
■ GW1.53.1130	RW1.53 - Submit Draft Foundation Report to CJV	0	0		24-Jul-18	81	♦ RW1;53 - Submit; Draft Foundation Report to CJV
■ GW1.53.1140	RW1.53 - CJV Document Processing	5	5	25-Jul-18	31-Jul-18	81	I :RW1:53:-CJV Document Processing
GW1.53.1150	RW1.53 - Submit Draft Foundation Report to CDOT	0	0	20 001 10	18-Sep-18	47	RW1/53 - Submit Draft Foundation Report to CDOT
GW1.53.1160	RW1.53 - CDOT Review - Draft Fdn. Report	15	-	19-Sep-18	09-Oct-18	50	□ RW1.53 - CDOT Réview - Dráft Fdn. Report
	·		15	· · · · · ·		50	
GW1.53.1170	RW1.53 - Comment Resolution Meeting (Optional)	1 -	<u> </u>	10-Oct-18	10-Oct-18	50	I RW1.53 - Comment Resolution Meeting (Optional)
GW1.53.1180	RW1.53 - Address CDOT Comments	5	5	11-Oct-18	17-Oct-18	50	II RW:1:53 - Address CDOT Comments
■ GW1.53.1190	RW1.53 - Finalize Foundation Report	5	5	18-Oct-18	24-Oct-18	50	■ RW1:53:- Finalize Foundation Report
■ GW1.53.1200	RW1.53 - QC / CJV / Interdiscipline	5	5	25-Oct-18	31-Oct-18	50	
■ GW1.53.1230	RW1.53 - Submit Final Foundation Report to CJV	0	0		31-Oct-18	50	♦ RW1.53 - Submit Final Foundation Report to CJV
■ GW1.53.1240	RW1.53 - CJV Document Processing	5	5	01-Nov-18	07-Nov-18	50	II RW1.53 - CUV Document Processing
■ GW1.53.1250	RW1.53 - Submit Final Foundation Report to CDOT	0	0		07-Nov-18	50	: : : : : : : :
■ GW1.53.1260	RW1.53 - CDOT Review / Acceptance	10	10	08-Nov-18	21-Nov-18	50	::::::::::::::::::::::::::::::::::::::
RW1.54 - Westbound I-70 f	·	140	140	07-May-18		103	
■ GW1.54.1000	RW1.54 - Geotech Fieldwork / Lab Analysis	35	35	07-May-18		137	RW1:54 - Geotech Fieldwork / Lab Analysis
GW1.54.1030	RW1.54 - Field Exploration	10	10	07-May-18		137	RW:1:54 - Field Exploration
GW1.54.1040	RW1.54 - Lab Testing	20	20	14-May-18		137	□ RW1.54 - Lab Testing
				-			
GW1.54.1050	RW1.54 - Analysis	20	20	29-May-18	25-Jun-18	137	RW1.54 - Analysis
GW1.54.1060	RW1.54 - Prepare Geotechnical Tech Memo	5	5	05-Jun-18	11-Jun-18	156	1 RW1.54 - Prepare Geotechnical Tech Memo
■ GW1.54.1070	RW1.54 - Foundation Report	110	110	19-Jun-18	21-Nov-18	103	RW1,54 - Foundation Report
■ GW1.54.1080	RW1.54 - Prepare Preliminary Draft Foundation Report	15	15	19-Jun-18	10-Jul-18	137	□ RW1.54 - Prepare Preliminary Draft Foundation Report
GW1.54.1090	RW1.54 - QC / CJV / Interdiscipline	5	5	11-Jul-18	17-Jul-18	137	ILRW1.54 - QC / CJV / Interdiscipline;

Actual Level of Effort Critical Remaining Work Actual Work Milestone

Page 35 of 399 TASK filter: All Activities





		Activity Name	Orgl Dur	Rem Dur	Start	Finish	Total Float	2017 2018 2019 2020 2021 2022 2023
							Float	
■ GV	W1.54.1120	RW1.54 - Finalize Draft Foundation Report	5	5	18-Jul-18	24-Jul-18	137	I, RW1:54 - Finalize Draft Foundation Report
■ GV	W1.54.1130	RW1.54 - Submit Draft Foundation Report to CJV	0	0		24-Jul-18	137	♦ RW1.54 - Submit, Draft Foundation Report to CJV
■ GV	W1.54.1140	RW1.54 - CJV Document Processing	5	5	25-Jul-18	31-Jul-18	137	I RW1.54-CJV Dodument Processing
■ GV	W1.54.1150	RW1.54 - Submit Draft Foundation Report to CDOT	0	0		18-Sep-18	103	◆ RW1:54 - Submit Draft Foundation Report to CDOT
■ GV	W1.54.1160	RW1.54 - CDOT Review - Draft Fdn. Report	15	15	19-Sep-18	09-Oct-18	103	□ RW1.54 - CDOT Review - Draft Fdn; Report
	W1.54.1170	RW1.54 - Comment Resolution Meeting (Optional)	1	1	10-Oct-18	10-Oct-18	103	1 : : : : : : : : : : : : : : : : : : :
	W1.54.1180	RW1.54 - Address CDOT Comments	5	5	11-Oct-18	17-Oct-18	103	
	W1.54.1190	RW1.54 - Finalize Foundation Report	5	5	18-Oct-18	24-Oct-18	103	
		·	-	5			103	<u> </u>
	W1.54.1200	RW1.54 - QC / CJV / Interdiscipline	5	-	25-Oct-18	31-Oct-18		I RW1.54 - QC / CJV / Interdiscipline
	W1.54.1230	RW1.54 - Submit Final Foundation Report to CJV	0	0		31-Oct-18	103	♦ RW1.54 - Submit Final Foundation Report to CJV
	W1.54.1240	RW1.54 - CJV Document Processing	5	5	01-Nov-18	07-Nov-18	103	II : RW1.54 - CJV Document Processing
_ GV	W1.54.1250	RW1.54 - Submit Final Foundation Report to CDOT	0	0		07-Nov-18	103	◆ RW1.54 - Submit Final Foundation Report to CDOT
■ GV	W1.54.1260	RW1.54 - CDOT Review / Acceptance	10	10	08-Nov-18	21-Nov-18	103	III: RW1;54:- CDOT:Review / Acceptance:
- RW1.	.55 - Northeast Pond	d by Colorado Bridge	140	140	07-May-18	21-Nov-18	103	
■ GV	W1.55.1000	RW1.55 - Geotech Fieldwork / Lab Analysis	35	35	07-May-18	25-Jun-18	137	📛 RW1,55 - Geotech;Fieldwork:/ Lab Analysis;
■ GV	W1.55.1030	RW1.55 - Field Exploration	10	10	07-May-18	18-May-18	137	II RW:1:55 - Field Exploration
	W1.55.1040	RW1.55 - Lab Testing	20	20	14-May-18	11-Jun-18	137	□ RW1.55 - Lab:Testing
	W1.55.1050	RW1.55 - Analysis	20	20	29-May-18	25-Jun-18	137	□ RW1.55 - Ahalysis
	W1.55.1060	RW1.55 - Prepare Geotechnical Tech Memo	5	5	05-Jun-18	11-Jun-18	156	I RW1.55 - Prepare Geotechnical Tech Memo
		RW1.55 - Foundation Report	-	-				RW1:55 - Foundation Report
	W1.55.1070		110	110	19-Jun-18	21-Nov-18	103	1 · · · · · · · · · · · · · · · · · · ·
	W1.55.1080	RW1.55 - Prepare Preliminary Draft Foundation Report	15	15	19-Jun-18	10-Jul-18	137	□ RW1.55 - Prepare Preliminary Draft Foundation Report
	W1.55.1090	RW1.55 - QC / CJV / Interdiscipline	5	5	11-Jul-18	17-Jul-18	137	II RW:1.55 + QC / CJV / Interdiscipline:
GV	W1.55.1120	RW1.55 - Finalize Draft Foundation Report	5	5	18-Jul-18	24-Jul-18	137	I. RW1,55: Finalize Draft Foundation Report
■ GV	W1.55.1130	RW1.55 - Submit Draft Foundation Report to CJV	0	0		24-Jul-18	137	→ RW1,55- Submit Draft Foundation Report to CJV
■ GV	W1.55.1140	RW1.55 - CJV Document Processing	5	5	25-Jul-18	31-Jul-18	137	I RW 1.55; CJÝ Dodument Processing
■ GV	W1.55.1150	RW1.55 - Submit Draft Foundation Report to CDOT	0	0		18-Sep-18	103	★ RW1:55: Submit Draft Foundation Report to CDOT
■ GV	W1.55.1160	RW1.55 - CDOT Review - Draft Fdn. Report	15	15	19-Sep-18	09-Oct-18	103	□ RW1.55 - CDOT Review - Draft Fdh. Report
	W1.55.1170	RW1.55 - Comment Resolution Meeting (Optional)	1	1	10-Oct-18	10-Oct-18	103	II RW1.55 - Comment Resolution Meeting (Optional)
	W1.55.1180	RW1.55 - Address CDOT Comments	5	5	11-Oct-18	17-Oct-18	103	I RW1.55 - Address CDOT Comments
	W1.55.1190	RW1.55 - Finalize Foundation Report	5	5	18-Oct-18	24-Oct-18	103	RW1.55 - Finalize Foundation Report
		·	5	-			-	1 · · · · · · · · · · · · · · · · · · ·
	W1.55.1200	RW1.55 - QC / CJV / Interdiscipline		5	25-Oct-18	31-Oct-18	103	II :RW1.55 -:QC /:CJV / Interdiscipline
	W1.55.1230	RW1.55 - Submit Final Foundation Report to CJV	0	0		31-Oct-18	103	◆:RW1.55 - Submit Final Foundation Report to CJV
GV	W1.55.1240	RW1.55 - CJV Document Processing	5	5	01-Nov-18	07-Nov-18	103	II RW1.55 - CJV Document Processing
■ GV	W1.55.1250	RW1.55 - Submit Final Foundation Report to CDOT	0	0		07-Nov-18	103	→ RW1.55 - Şubmit Final Foundation Report to CDOT
■ GV	W1.55.1260	RW1.55 - CDOT Review / Acceptance	10	10	08-Nov-18	21-Nov-18	103	. III. RW1;55⊱ CDOT Review ∧Acceptance
➡ RW1.	.13 - Local Road We	est of UPRR	125	125	09-Jul-18	04-Jan-19	75	
■ GV	W1.13.1000	RW1.13 - Geotech Fieldwork / Lab Analysis	35	35	09-Jul-18	24-Aug-18	94	. RW1:13:- Geotech:Fieldwork:/ Lab Analysis:
■ GV	W1.13.1030	RW1.13 - Field Exploration	10	10	09-Jul-18	20-Jul-18	94	ID RW1113 - Field Exploration
	W1.13.1040	RW1.13 - Lab Testing	20	20	16-Jul-18	10-Aug-18	94	☐ RW1.13 - Lab Testing
	W1.13.1050	RW1.13 - Analysis	20	20	30-Jul-18	24-Aug-18	94	□ RW1:13- Analysis
			20				-	
	W1.13.1060	RW1.13 - Prepare Geotechnical Tech Memo	5	5	06-Aug-18	10-Aug-18	109	II : RW1.13 - Prepare Geotechnical Tech: Memo:
	W1.13.1070	RW1.13 - Foundation Report	95	95	20-Aug-18	04-Jan-19	75	RW1.13 - Foundation/Report
_ GV	W1.13.1080	RW1.13 - Prepare Preliminary Draft Foundation Report	15	15	20-Aug-18	10-Sep-18	94	RW1.13 + Prepare Preliminaty/Draft Foundation:Report
_ GV	W1.13.1090	RW1.13 - QC / CJV / Interdiscipline	5	5	11-Sep-18	17-Sep-18	94	
■ GV	W1.13.1120	RW1.13 - Finalize Draft Foundation Report	5	5	18-Sep-18	24-Sep-18	94	I. RW1;13: Fínálize Draft Foundation Report
■ GV	W1.13.1130	RW1.13 - Submit Draft Foundation Report to CJV	0	0		24-Sep-18	94	♦ RW1:13; Submit Draft Foundation Report to CJV
■ GV	W1.13.1140	RW1.13 - CJV Document Processing	5	5	25-Sep-18	01-Oct-18	94	I RW1.13 - CJV Document Processing
= GV	W1.13.1150	RW1.13 - Submit Draft Foundation Report to CDOT	0	0		26-Oct-18	75	RW1.13:- Submit Dráft Foundation Report to CDOT
	W1.13.1160	RW1.13 - CDOT Review - Draft Fdn. Report	15	15	29-Oct-18	16-Nov-18	75	□ RW1:13 - CDOT Review - Draft Fdn: Réport
		·	10				75	
	W1.13.1170	RW1.13 - Comment Resolution Meeting (Optional)		1 -	19-Nov-18	19-Nov-18	-	RW1:13 - Comment Resolution Meeting (Optional)
	W1.13.1180	RW1.13 - Address CDOT Comments	5	5	20-Nov-18	28-Nov-18	75	II RW1.13 - Address CDOT Comments
_ GV	W1.13.1190	RW1.13 - Finalize Foundation Report	5	5	29-Nov-18	05-Dec-18	75	I:RW1.13 - Rinalize Foundation Report:
■ GV	W1.13.1200	RW1.13 - QC / CJV / Interdiscipline	5	5	06-Dec-18	12-Dec-18	75	1 RW1.13 + QC / CJV./1ntérdiscipline:
■ GV	W1.13.1230	RW1.13 - Submit Final Foundation Report to CJV	0	0		12-Dec-18	75	→ RW1.13 - Şubmit Final Foundation Réport to GJV
■ GV	W1.13.1240	RW1.13 - CJV Document Processing	5	5	13-Dec-18	19-Dec-18	75	II: RW1;13 - CJV Document Processing;
	W1.13.1250	RW1.13 - Submit Final Foundation Report to CDOT	0	0		19-Dec-18	75	■ RW1:13 - Submit Final Foundation Report to CDOT
	W1.13.1260	RW1.13 - CDOT Review / Acceptance	10	10	20-Dec-18	04-Jan-19	75	□ RW1.13 - CDOT Review / Acceptance
	.06 - I-70 WB East of	·	125	125	09-Jul-18	04-Jan-19	75	
		RW1.06 - Geotech Fieldwork / Lab Analysis					94	DM106: Costoch Fieldwest // Leb Machier
	W1.06.1000	·	35	35	09-Jul-18	24-Aug-18		RW1:06 - Geotech Fieldwork / Lab Analysis
	W1.06.1030	RW1.06 - Field Exploration	10	10	09-Jul-18	20-Jul-18	94	II. RW:1;06 - Field Exploration
■ GV	W1.06.1040	RW1.06 - Lab Testing	20	20	16-Jul-18	10-Aug-18	94	□ RW1.06 - Lab Testing

Critical Remaining Work Milestone

Page 36 of 399 TASK filter: All Activities





	Activity Name	Orgl Dur	Rem Dur	Start	Finish	Total	0040 0040 0000 0000 0000
						Float 2017	2018
■ GW1.06.1050	RW1.06 - Analysis	20	20	30-Jul-18	24-Aug-18	94	□ RW1:06:- Analysis
■ GW1.06.1060	RW1.06 - Prepare Geotechnical Tech Memo	5	5	06-Aug-18	10-Aug-18	99	II : RW1.06 - Prepare Geotechnical Tech : Memo:
GW1.06.1070	RW1.06 - Foundation Report	95	95	20-Aug-18	04-Jan-19	75	RW1.06 - Foundation Report
GW1.06.1080	·	15	15	20-Aug-18	10-Sep-18	94	□ RW1.06 - Prepare Preliminary Draft Foundation Report
GW1.06.1090	, , ,	5	5	11-Sep-18	17-Sep-18	94	IB: RW1;06 - QC:/ CJV / Interdiscipline Review
GW1.06.1120	·	5	5	18-Sep-18	24-Sep-18	94	II. RW1:06:- Finalize Draft Foundation Report
	·	0	0	10-оер-10		94	→ RW.1:06:- Submit: Draft Foundation Report to CJV
GW1.06.1130	·	-	-	05.010	24-Sep-18		
GW1.06.1140	-	5	5	25-Sep-18	01-Oct-18	94	RW1.06 - CJV Dodument Processing
■ GW1.06.1150	·	0	0	-	26-Oct-18	75	◆ RW1.06:- Submit Draff Foundation Report to CDOT
GW1.06.1160		15	15	29-Oct-18	16-Nov-18	75	□ RW1:06 - CDOT Review - Draft Fdn; Report
■ GW1.06.1170	RW1.06 - Comment Resolution Meeting (Optional)	1	1	19-Nov-18	19-Nov-18	75	II. RW1:06 - Comment Resolution:Meeting (Optional)
■ GW1.06.1180	RW1.06 - Address CDOT Comments	5	5	20-Nov-18	28-Nov-18	75	II RW1:06:-Address CDOT Comments
■ GW1.06.1190	RW1.06 - Finalize Foundation Report	5	5	29-Nov-18	05-Dec-18	75	I RW1.06 - Finalize Foundation Report
■ GW1.06.1200	RW1.06 - QC / CJV / Interdiscipline Review	5	5	06-Dec-18	12-Dec-18	75	1 RW:1.06 - QC / CJV./ Interdiscipline Review
■ GW1.06.1230	RW1.06 - Submit Final Foundation Report to CJV	0	0		12-Dec-18	75	➤ RW1.06 - Submit Final Foundation Report to CJV
■ GW1.06.1240		5	5	13-Dec-18	19-Dec-18	75	II RW,1:06 - CJV Document Processing;
GW1.06.1250	5	0	0		19-Dec-18	75	RW1:06 - Submit Final/Foundation Report to CDOT
GW1.06.1260		10	10	20-Dec-18	04-Jan-19	75	□ RW1.06 - CDOT Review / Acceptance
_	·					75	ii nw i.vo - cdo i neview/ Acceptance
	B East of Brighton Bridge	125	125	09-Jul-18	04-Jan-19		
■ GW1.07.1000	·	35	35	09-Jul-18	24-Aug-18	94	RW1:07:- Geotech Fieldwork / Lab Analysis
GW1.07.1030	·	10	10	09-Jul-18	20-Jul-18	94	II. RW1:07 - Field Exploration
■ GW1.07.1040	RW1.07 - Lab Testing	20	20	16-Jul-18	10-Aug-18	94	□ : RW1.07 - Lab Testing:
■ GW1.07.1050	RW1.07 - Analysis	20	20	30-Jul-18	24-Aug-18	94	□ RW1:07:- Aḥalysis
■ GW1.07.1060	RW1.07 - Prepare Geotechnical Tech Memo	5	5	06-Aug-18	10-Aug-18	99	II RW1.07 - Prepare Geotechnical Tech Memo
■ GW1.07.1070	RW1.07 - Foundation Report	95	95	20-Aug-18	04-Jan-19	75	RW1.07 - Foundation Report
■ GW1.07.1080	RW1.07 - Prepare Preliminary Draft Foundation Report	15	15	20-Aug-18	10-Sep-18	94	📮 RW1.07 - Prepare Preliminary Draft Foundation Beport
■ GW1.07.1090	RW1.07 - QC / CJV / Interdiscipline	5	5	11-Sep-18	17-Sep-18	94	10 RW:1:07 - QC/ CJV / Interdiscipline
GW1.07.1120	·	5	5	18-Sep-18	24-Sep-18	94	I RW1:07:- Finalize Draft Foundation Report
GW1.07.1130	·	0	0	10 000	24-Sep-18	94	♦ RW1:07 - Submit Draft Foundation Report to CJV
GW1.07.1140	·	5	5	25-Sep-18	01-Oct-18	94	I RW1.07 - CJV Document Processing
		0		23-3ep-10	26-Oct-18	75	♦ RW1.07: Submit Draft Foundation Report to CDOT
GW1.07.1150	·	-	0	00 0 1 10			
■ GW1.07.1160		15	15	29-Oct-18	16-Nov-18	75	☐: RW1:07 - CDOT Review - Draft Fdn: Report:
GW1.07.1170		1	1	19-Nov-18	19-Nov-18	75	RW11.07 - Comment Resolution Meeting (Optional)
■ GW1.07.1180	RW1.07 - Address CDOT Comments	5	5	20-Nov-18	28-Nov-18	75	□ RW1.07:- Address CDOT Comments
■ GW1.07.1190	RW1.07 - Finalize Foundation Report	5	5	29-Nov-18	05-Dec-18	75	I RW1.07 - Finalize Foundation Report:
■ GW1.07.1200	RW1.07 - QC / CJV / Interdiscipline	5	5	06-Dec-18	12-Dec-18	75	11 RW1.07 - QC / CJV / Interdisciptine
■ GW1.07.1230	RW1.07 - Submit Final Foundation Report to CJV	0	0		12-Dec-18	75	◆ RW:1.07 - Submit Final Foundation Report to CJV
■ GW1.07.1240	RW1.07 - CJV Document Processing	5	5	13-Dec-18	19-Dec-18	75	I RW1:07 - CJV Document Processing
■ GW1.07.1250	-	0	0		19-Dec-18	75	◆ RW1:07 - Submit Final Foundation Report to CDOT
GW1.07.1260		10	10	20-Dec-18		75	□ RW1.07 - CDOT Review / Acceptance
	neast Drainage Area	125	125	09-Jul-18	04-Jan-19	75	4
GW1.08.1000		35	35	09-Jul-18	24-Aug-18	94	RW1:08:- Geotech:Fieldwork:/ Lab Analysis:
■ GW1.08.1030	·	10	10	09-Jul-18	20-Jul-18	94	III. RW:1:08 - Field Exploration
■ GW1.08.1040		20	20	16-Jul-18	10-Aug-18	94	. □ RW1.08 - Lab Testing
■ GW1.08.1050	0 RW1.08 - Analysis	20	20	30-Jul-18	24-Aug-18	94	□: RW1;08;- Aḥalysis
■ GW1.08.1060	RW1.08 - Prepare Geotechnical Tech Memo	5	5	06-Aug-18	10-Aug-18	109	II : RW1.08 - Prepare Geotechnical Tech: Memo:
■ GW1.08.1070	RW1.08 - Foundation Report	95	95	20-Aug-18	04-Jan-19	75	RW1.08 - Foundation Report
■ GW1.08.1080	RW1.08 - Prepare Preliminary Draft Foundation Report	15	15	20-Aug-18	10-Sep-18	94	□ RW1.08 - Prepare Preliminary Draft Foundation Report
■ GW1.08.1090	RW1.08 - QC / CJV / Interdiscipline	5	5	11-Sep-18	17-Sep-18	94	II RW1:08 - QC/ CJV / Interdiscipline
■ GW1.08.1120	·	5	5	18-Sep-18	24-Sep-18	94	I RW1:08 - Finalize Draft Foundation Report
GW1.08.1130	·	0	0		24-Sep-18	94	♦ RW1:08 - Submit, Draft Foundation Report to CJV
GW1.08.1140	·	5	5	25-Sep-18	01-Oct-18	94	I RW1:08 -: CJV Document Processing
		0		23-3ep-10		75	. , , , , , , , , , , , , , , , , , , ,
GW1.08.1150	·	-	0	00 0 1 10	26-Oct-18		◆ RW1.08: Submit Draft Foundation Report to CDOT
■ GW1.08.1160	·	15	15	29-Oct-18	16-Nov-18	75	□ RW1:08 - CDOT Review - Draft Fdn: Report
■ GW1.08.1170		1	1	19-Nov-18	19-Nov-18	75	ll RW1;08 - Comment Resolution Meeting (Optional)
GW1.08.1180		5	5	20-Nov-18	28-Nov-18	75	RW1.08 - Address CDOT Comments
■ GW1.08.1190	RW1.08 - Finalize Foundation Report	5	5	29-Nov-18	05-Dec-18	75	I RW1.08 - Finalize Foundation Report:
■ GW1.08.1200	RW1.08 - QC / CJV / Interdiscipline	5	5	06-Dec-18	12-Dec-18	75	1 RW1.08 + QC / CJV / Interdiscipline
■ GW1.08.1230	RW1.08 - Submit Final Foundation Report to CJV	0	0		12-Dec-18	75	♦ RW1.08 - Submit Final Foundation Report to CJV
■ GW1.08.1240	·	5	5	13-Dec-18	19-Dec-18	75	II RW1:08 - CJV Document Processing
	-	0	0		19-Dec-18	75	♠ RW1:08 - Submit Final Foundation Report to CDOT
■ GW1.08.1250	D DW 1.00 - SUDJIII FILIAI FUUHUAHUH DEUUH IO GOOTI	()	U			/ 3 11	: : : : : : : : : : : : : : : . ▼ RW L08 - Submit Finali-bundation Report to CDC1 : : : : : : : : : : : : : : : : : : :

Critical Remaining Work ◆ Milestone

Page 37 of 399 TASK filter: All Activities





						Float 2017	2018 2019 2020 2021 2022 2023
■ GW1.08.1260	RW1.08 - CDOT Review / Acceptance	10	10	20-Dec-18	04-Jan-19	75	☐ RW1.08 - CDOT Review:/ Acceptance
RW1.09 - Along Maintena		125	125	09-Jul-18	04-Jan-19	75	
■ GW1.09.1000	RW1.09 - Geotech Fieldwork / Lab Analysis	35	35	09-Jul-18	24-Aug-18	94	RW1,09:- Geotech:FieldWork:/ Lab/Analysis:
GW1.09.1030	RW1.09 - Field Exploration	10	10	09-Jul-18	20-Jul-18	94	II RW1 09 Field Exploration
■ GW1.09.1040	RW1.09 - Lab Testing	20	20	16-Jul-18	10-Aug-18	94	. □ RW1.09 - Цар Testing;
■ GW1.09.1050	RW1.09 - Analysis	20	20	30-Jul-18	24-Aug-18	94	□ RW1:09:- Analysis
■ GW1.09.1060	RW1.09 - Prepare Geotechnical Tech Memo	5	5	06-Aug-18	10-Aug-18	99	1 RW1.09 + Prepare Geotechnical Tech Memo
■ GW1.09.1070	RW1.09 - Foundation Report	95	95	20-Aug-18	04-Jan-19	75	RW1.09 - Foundation Report
GW1.09.1080	RW1.09 - Prepare Preliminary Draft Foundation Report	15	15	20-Aug-18	10-Sep-18	94	□ RW1.09 - Prepare Preliminary Draft Foundation Report
	· · · ·	5	5			04	
GW1.09.1090	RW1.09 - QC / CJV / Interdiscipline		-	11-Sep-18	17-Sep-18	94	II RW:1:09 - QC / CJV / Interdiscipline
■ GW1.09.1120	RW1.09 - Finalize Draft Foundation Report	5	5	18-Sep-18	24-Sep-18	94	II. RW1:09: Finalize Draft Foundation Report
■ GW1.09.1130	RW1.09 - Submit Draft Foundation Report to CJV	0	0		24-Sep-18	94	◆ RW1:09:- Submit: Draft Foundation Report to:CUV
■ GW1.09.1140	RW1.09 - CJV Document Processing	5	5	25-Sep-18	01-Oct-18	94	I RW1.09 - CJV Dodument Processing
GW1.09.1150	RW1.09 - Submit Draft Foundation Report to CDOT	0	0		26-Oct-18	75	♦ RW1:09:- Submit Draff Foundation Report to CDOT
■ GW1.09.1160	RW1.09 - CDOT Review - Draft Fdn. Report	15	15	29-Oct-18	16-Nov-18	75	□ RW1:09 - CDOT Review - Draft Fdn; Report
■ GW1.09.1170	RW1.09 - Comment Resolution Meeting (Optional)	1	1	19-Nov-18	19-Nov-18	75	RW1:09 - Comment Resolution Meeting (Optional)
■ GW1.09.1180	RW1.09 - Address CDOT Comments	5	5	20-Nov-18	28-Nov-18	75	I RW 1.09;-Address CDOT Comments
		5	5			75	
GW1.09.1190	RW1.09 - Finalize Foundation Report		5	29-Nov-18	05-Dec-18		RW1.09 - Finalize Foundation Report
■ GW1.09.1200	RW1.09 - QC / CJV / Interdiscipline	5	5	06-Dec-18	12-Dec-18	75	1 RW1.09 - QC / CJV / Interdiscipline
■ GW1.09.1230	RW1.09 - Submit Final Foundation Report to CJV	0	0		12-Dec-18	75	♠ RW1.09 - Submit Final Foundation Report to CJV:
GW1.09.1240	RW1.09 - CJV Document Processing	5	5	13-Dec-18	19-Dec-18	75	II RW1;09 - CJV Document Processing:
■ GW1.09.1250	RW1.09 - Submit Final Foundation Report to CDOT	0	0		19-Dec-18	75	◆ RW1:09 - Submit Final Foundation Report to CDOT
■ GW1.09.1260	RW1.09 - CDOT Review / Acceptance	10	10	20-Dec-18	04-Jan-19	75	☐ RW1.09 - CDOT Review / Acceptance
RW1.10 - 46th Avenue Sou	·	125	125	09-Jul-18	04-Jan-19	75	
GW1.10.1000	RW1.10 - Geotech Fieldwork / Lab Analysis	35	35	09-Jul-18	24-Aug-18	94	RW1:10- Geotech Fieldwork / Lab Analysis
	·				-	04	© RW1:10 - Field Exploration
GW1.10.1030	RW1.10 - Field Exploration	10	10	09-Jul-18	20-Jul-18	94	
■ GW1.10.1040	RW1.10 - Lab Testing	20	20	16-Jul-18	10-Aug-18	94	RW1.10 - Lab Testing
■ GW1.10.1050	RW1.10 - Analysis	20	20	30-Jul-18	24-Aug-18	94	☐ RW1:10:- Analysis
■ GW1.10.1060	RW1.10 - Prepare Geotechnical Tech Memo	5	5	06-Aug-18	10-Aug-18	109	I RW1.10 - Prepare Geotechnical Tech Memo
■ GW1.10.1070	RW1.10 - Foundation Report	95	95	20-Aug-18	04-Jan-19	75	RW1.10 - Foundation Report
■ GW1.10.1080	RW1.10 - Prepare Preliminary Draft Foundation Report	15	15	20-Aug-18	10-Sep-18	94	□ RW1.10 - Prepare Preliminary Draft Foundation Report
■ GW1.10.1090	RW1.10 - QC / CJV / Interdiscipline	5	5	11-Sep-18	17-Sep-18	94	II. RW:1:10 - QC:/ CJV / Interdiscipline
	·	5	5	· · · · · · · · · · · · · · · · · · ·		04	
GW1.10.1120	RW1.10 - Finalize Draft Foundation Report		5	18-Sep-18	24-Sep-18	94	RW1.10 - Finalize Draft Foundation Report
■ GW1.10.1130	RW1.10 - Submit Draft Foundation Report to CJV	0	0		24-Sep-18	94	→ RW1:10- Submit Draft Foundation Report to CJV
■ GW1.10.1140	RW1.10 - CJV Document Processing	5	5	25-Sep-18	01-Oct-18	94	I RW1.10 - CJV Document Processing
■ GW1.10.1150	RW1.10 - Submit Draft Foundation Report to CDOT	0	0		26-Oct-18	75	♦ RW1.10 - Submit Draft Foundation Report to CDOT
■ GW1.10.1160	RW1.10 - CDOT Review - Draft Fdn. Report	15	15	29-Oct-18	16-Nov-18	75	☐ RW:1:10 - CDOT Review - Draft #dn: Report
■ GW1.10.1170	RW1.10 - Comment Resolution Meeting (Optional)	1	1	19-Nov-18	19-Nov-18	75	RW1.10 - Comment Resolution Meeting (Optional)
GW1.10.1180	RW1.10 - Address CDOT Comments	5	5	20-Nov-18		75	■ RW 1.10 - Address CDOT Comments
GW1.10.1190	RW1.10 - Finalize Foundation Report	5	5	29-Nov-18		75	I RW1.10 - Finalize Foundation Report
	i i		5				
■ GW1.10.1200	RW1.10 - QC / CJV / Interdiscipline	5	5	06-Dec-18		75	1 RW1.10 + QC / CJV / Interdisciptine
■ GW1.10.1230	RW1.10 - Submit Final Foundation Report to CJV	0	0		12-Dec-18	75	♦: RW1.10 + Şubmit Final Foundation Report to CJV:
■ GW1.10.1240	RW1.10 - CJV Document Processing	5	5	13-Dec-18	19-Dec-18	75	III RW11:10 - CJV Document Processing
■ GW1.10.1250	RW1.10 - Submit Final Foundation Report to CDOT	0	0		19-Dec-18	75	● RW1.10 - Submit Final Foundation Report to CDOT
■ GW1.10.1260	RW1.10 - CDOT Review / Acceptance	10	10	20-Dec-18	04-Jan-19	75	□ RW1.10 - CDOT Review / Acceptance
RW1.12B - 47th Avenue N	orth (North Wall)	125	125	09-Jul-18	04-Jan-19	75	
■ GW1.12B.1000	RW1.12B - Geotech Fieldwork / Lab Analysis	35	35	09-Jul-18	24-Aug-18	94	RW1.12B - Geotech Fieldwork / Lab Analysis
GW1.12B.1030	RW1.12B - Field Exploration	10	10	09-Jul-18	20-Jul-18	04	© RW1.12B + Field Exploration
	·					- 34	
■ GW1.12B.1040	RW1.12B - Lab Testing	20	20	16-Jul-18	10-Aug-18	94	□ RW1.12B - Lab Testing
■ GW1.12B.1050	RW1.12B - Analysis	20	20	30-Jul-18	24-Aug-18	94	□ RW1:12B- Analysis
■ GW1.12B.1060	RW1.12B - Prepare Geotechnical Tech Memo	5	5	06-Aug-18	10-Aug-18	99	I RW1.12B - Prepare Geotechnical Tech Memo
■ GW1.12B.1070	RW1.12B - Foundation Report	95	95	20-Aug-18	04-Jan-19	75	RW1.12B - Foundation Report
■ GW1.12B.1080	RW1.12B - Prepare Preliminary Draft Foundation Report	15	15	20-Aug-18	10-Sep-18	94	RW1.12B - Prepare Preliminary Draft Foundation Report
GW1.12B.1090	RW1.12B - QC / CJV / Interdiscipline	5	5	11-Sep-18	17-Sep-18	94	I RW1.12B - QC / CJV / Interdiscipline
GW1.12B.1120	RW1.12B - Finalize Draft Foundation Report	5	5	18-Sep-18	24-Sep-18	94	I RW1;12B - Finalize Draft Foundation Report
	·		-	10-0eh-10		04	
GW1.12B.1130	RW1.12B - Submit Draft Foundation Report to CJV	0	0	05.0	24-Sep-18	94	◆ RW1:12B - Submit Draft Foundation Report to QJV
■ GW1.12B.1140	RW1.12B - CJV Document Processing	5	5	25-Sep-18		94	I RW1.12B: CJV Document Processing
■ GW1.12B.1150	RW1.12B - Submit Draft Foundation Report to CDOT	0	0		26-Oct-18	75	→ RW1.12B - Sübmit Drafti Foundation Report to CDOT
■ GW1.12B.1160	RW1.12B - CDOT Review - Draft Fdn. Report	15	15	29-Oct-18	16-Nov-18	75	□ RW1:12B+ CDOT Review - Draft Fdn. Report
■ GW1.12B.1170	RW1.12B - Comment Resolution Meeting (Optional)	1	1	19-Nov-18	19-Nov-18	75	II: RW1;12B - Comment Resolution Meeting (Optional)
■ GW1.12B.1180	RW1.12B - Address CDOT Comments	5	5	20-Nov-18		75	I RW1.12B:- Address CDOT Comments
		0				, , , , , , , , , , , ,	

Critical Remaining Work Milestone

Page 38 of 399 TASK filter: All Activities





	Activity Name	Orgi Dui	Rem Dui	ır Start	Finish	Float 2017	2018 2019 2020 2021 2022 2023 S
■ GW1.12B.1190	RW1.12B - Finalize Foundation Report	5	5	29-Nov-18	05-Dec-18	75	S
■ GW1.12B.1200	RW1.12B - QC / CJV / Interdiscipline	5	5	06-Dec-18	12-Dec-18	75	1 RW1.12B - QC / CJV/ Interdiscipline
GW1.12B.1230	RW1.12B - Submit Final Foundation Report to CJV	0	0	00 200 .0	12-Dec-18	75	♦ RW1.12B - Submit Final Foundation Report to CJV
GW1.12B.1240	RW1.12B - CJV Document Processing	5	5	13-Dec-18	19-Dec-18	75	RW1.12B - CJV Document Processing
	0		0	13-060-16		75	◆ RW1.12B - Submit Final Foundation Report to CDQT
GW1.12B.1250	RW1.12B - Submit Final Foundation Report to CDOT	0	-	00 D	19-Dec-18		
GW1.12B.1260	RW1.12B - CDOT Review / Acceptance	10	10	20-Dec-18	04-Jan-19	75	□ RW1.12B - CDOT Review / Acceptance
RW1.37 - Eastbound I-70 t		125	125	09-Jul-18	04-Jan-19	75	
■ GW1.37.1000	RW1.37 - Geotech Fieldwork / Lab Analysis	35	35	09-Jul-18	24-Aug-18	94	RW1:37:- 'Geotech:Fieldwork:/ Lab/Anallysis:
■ GW1.37.1030	RW1.37 - Field Exploration	10	10	09-Jul-18	20-Jul-18	94	□ RW137 - Field Exploration
■ GW1.37.1040	RW1.37 - Lab Testing	20	20	16-Jul-18	10-Aug-18	94	□ RW1.37 - Lab Testing
■ GW1.37.1050	RW1.37 - Analysis	20	20	30-Jul-18	24-Aug-18	94	□ RW1:37 - Analysis
■ GW1.37.1060	RW1.37 - Prepare Geotechnical Tech Memo	5	5	06-Aug-18	10-Aug-18	99	I RW1.37 - Prepare Geotechnical Tech Memo
GW1.37.1070	RW1.37 - Foundation Report	95	95	20-Aug-18	04-Jan-19	75	RW1.37 - Foundation Report
	·		_			73	
GW1.37.1080	RW1.37 - Prepare Preliminary Draft Foundation Report	15	15	20-Aug-18	10-Sep-18	94	□ RW1.37 - Prepare Preliminary Draft Foundation Report
■ GW1.37.1090	RW1.37 - QC / CJV / Interdiscipline	5	5	11-Sep-18	17-Sep-18	94	II ¹ RW1.37 - QC;/ CJV / Interdiscipline
■ GW1.37.1120	RW1.37 - Finalize Draft Foundation Report	5	5	18-Sep-18	24-Sep-18	94	I, RW1;37:- Finalize Draft Foundation Report
GW1.37.1130	RW1.37 - Submit Draft Foundation Report to CJV	0	0		24-Sep-18	94	◆ RW1.37 - Submit Draft Foundation Report to CJV
■ GW1.37.1140	RW1.37 - CJV Document Processing	5	5	25-Sep-18	01-Oct-18	94	I ∺RW1.37 - CJV Dodument Processing
■ GW1.37.1150	RW1.37 - Submit Draft Foundation Report to CDOT	0	0		26-Oct-18	75	◆ RW1.37 - Submit Draft Foundation Report to CDOT
GW1.37.1160	RW1.37 - CDOT Review - Draft Fdn. Report	15	15	29-Oct-18	16-Nov-18	75	□ RW1:37 - CDOT Review - Draft Fdn; Report
	·		10			75	RW1:37 - Comment Resolution:Meeting (Optional)
■ GW1.37.1170	RW1.37 - Comment Resolution Meeting (Optional)	1 -		19-Nov-18	19-Nov-18	11111	i i i i i i i i i i i i i i i i i i i
■ GW1.37.1180	RW1.37 - Address CDOT Comments	5	5	20-Nov-18	28-Nov-18	75	It RW1.37:-Address CDOT Comments
■ GW1.37.1190	RW1.37 - Finalize Foundation Report	5	5	29-Nov-18	05-Dec-18	75	I RW1.37Finalize Foundation Report:
■ GW1.37.1200	RW1.37 - QC / CJV / Interdiscipline	5	5	06-Dec-18	12-Dec-18	75	1 RW1.37 - QÇ / CJV / Intérdiscipline
■ GW1.37.1230	RW1.37 - Submit Final Foundation Report to CJV	0	0		12-Dec-18	75	◆ RW1.37 - Submit Final Foundation Report to CJV
■ GW1.37.1240	RW1.37 - CJV Document Processing	5	5	13-Dec-18	19-Dec-18	75	II RW1,37 - CJV, Document Processing
GW1.37.1250	RW1.37 - Submit Final Foundation Report to CDOT	0	0	10 200 10	19-Dec-18	75	♠ RW1:37 - Submit Final Foundation Report to CDOT
	·		-	00 D			
GW1.37.1260	RW1.37 - CDOT Review / Acceptance	10	10	20-Dec-18	04-Jan-19	75	RW1.37 - CDOT Review / Acceptance
RW1.38 - Westbound I-70		125	125	09-Jul-18	04-Jan-19	75	
■ GW1.38.1000	RW1.38 - Geotech Fieldwork / Lab Analysis	35	35	09-Jul-18	24-Aug-18	94	. □ RW1;38 - Geotech Fieldwork / Lab Analysis
■ GW1.38.1030	RW1.38 - Field Exploration	10	10	09-Jul-18	20-Jul-18	94	. □ RW:1:38 - Field Exploration
■ GW1.38.1040	RW1.38 - Lab Testing	20	20	16-Jul-18	10-Aug-18	94	□ RW1.38 - Lab Testing
■ GW1.38.1050	RW1.38 - Analysis	20	20	30-Jul-18	24-Aug-18	94	☐ RW1:38-Analysis
■ GW1.38.1060	RW1.38 - Prepare Geotechnical Tech Memo	5	5	06-Aug-18	10-Aug-18	99	RW1.38 - Prepare Geotechnical Tech Memo
■ GW1.38.1070	RW1.38 - Foundation Report	95	95			75	RW1.38 - Foundation Report
	·		_	20-Aug-18	04-Jan-19	75	:
■ GW1.38.1080	RW1.38 - Prepare Preliminary Draft Foundation Report	15	15	20-Aug-18	-	94	🗓 RW1.38 - Prepare Preliminary Draft Foundation Report
■ GW1.38.1090	RW1.38 - QC / CJV / Interdiscipline	5	5	11-Sep-18	17-Sep-18	94	II: RW1;38 - QC;/ CJV / Interdiscipline:
■ GW1.38.1120	RW1.38 - Finalize Draft Foundation Report	5	5	18-Sep-18	24-Sep-18	94	I RW1,38 - Finalize Draft Foundation Report
■ GW1.38.1130	RW1.38 - Submit Draft Foundation Report to CJV	0	0		24-Sep-18	94	♦ RW1,38 - Submit Draft Foundation Report to CJV
■ GW1.38.1140	RW1.38 - CJV Document Processing	5	5	25-Sep-18	01-Oct-18	94	I RW1.38 -CJV Document Processing
■ GW1.38.1150	RW1.38 - Submit Draft Foundation Report to CDOT	0	0		26-Oct-18	75	◆ RW1.38 - Submit Draft Foundation Report to CDOT
	·	-	15	00 0-4 10			. , , , , , , , , , , , , , , , , , , ,
■ GW1.38.1160	RW1.38 - CDOT Review - Draft Fdn. Report	15	15	29-Oct-18	16-Nov-18	75	☐: RW1:38 - CDOT Review - Draft Fdn. Report:
■ GW1.38.1170	RW1.38 - Comment Resolution Meeting (Optional)	1	1	19-Nov-18	19-Nov-18	75	া RW1:38 - Comment Resolution Meeting (Optional)
■ GW1.38.1180	RW1.38 - Address CDOT Comments	5	5	20-Nov-18	28-Nov-18	75	լ RW1.38⊱Addréss CDOT Comments
GW1.38.1190	RW1.38 - Finalize Foundation Report	5	5	29-Nov-18	05-Dec-18	75	I RW1.38 - Finalize Foundation Report
■ GW1.38.1200	RW1.38 - QC / CJV / Interdiscipline	5	5	06-Dec-18	12-Dec-18	75	11 RW1.38 - QC / CJV./Interdisciptine
GW1.38.1230	RW1.38 - Submit Final Foundation Report to CJV	0	0		12-Dec-18	75	♦: RW1.38 + Submit Final Foundation Report to CJV
GW1.38.1240	RW1.38 - CJV Document Processing	5	5	13-Dec-18	19-Dec-18	75	RW1/38 - CJV Document Processing
	3		0	13 500-10		75	RW1:38 - Submit Final Foundation Report to CDOT
GW1.38.1250	RW1.38 - Submit Final Foundation Report to CDOT	0	+ -	00.5	19-Dec-18	75 +++	
■ GW1.38.1260	RW1.38 - CDOT Review / Acceptance	10	10	20-Dec-18	04-Jan-19	75	□ RW1.38 - CDOT Review / Acceptance
RW1.39 - Eastbound I-70 t		125	125	09-Jul-18	04-Jan-19	75	
GW1.39.1000	RW1.39 - Geotech Fieldwork / Lab Analysis	35	35	09-Jul-18	24-Aug-18	94	RW1:39 - Geotech Fieldwork / Lab/Analysis
■ GW1.39.1030	RW1.39 - Field Exploration	10	10	09-Jul-18	20-Jul-18	94	II RW139 - Field Exploration
■ GW1.39.1040	RW1.39 - Lab Testing	20	20	16-Jul-18	10-Aug-18	94	☐ RW1.39 - Lab Testing
GW1.39.1050	RW1.39 - Analysis	20	20	30-Jul-18	24-Aug-18	94	□ RW1,39 - Analysis
GW1.39.1060	RW1.39 - Prepare Geotechnical Tech Memo	5	5		-	110	I RW1.39 - Prepare Geotechnical Tech; Memo;
	·		-	06-Aug-18	10-Aug-18	75	
■ GW1.39.1070	RW1.39 - Foundation Report	95	95	20-Aug-18	04-Jan-19	/5	RW1.39 - Foundation Report
■ GW1.39.1080	RW1.39 - Prepare Preliminary Draft Foundation Report	15	15	20-Aug-18	10-Sep-18	94	📮 RW1.39 - Prepare Preliminary Draft Foundation Report
GW1.39.1090	RW1.39 - QC / CJV / Interdiscipline	5	5	11-Sep-18	17-Sep-18	94	III RW1;39 - QC/ CJV / Interdiscipline
aw1.05.1050	RW1.39 - Finalize Draft Foundation Report	5	5	18-Sep-18	24-Sep-18	94	I RW1;39 - Finalize Draft Foundation Report
GW1.39.1120							
	RW1.39 - Submit Draft Foundation Report to CJV	0	0		24-Sep-18	94	◆ RW1;39 - Submit Draft Foundation Report to GJV

Actual Level of Effort Critical Remaining Work Actual Work Milestone

Page 39 of 399 TASK filter: All Activities





						Float 20	
■ GW1.39.1140	RW1.39 - CJV Document Processing	5	5	25-Sep-18	01-Oct-18	94	JJ S J J J J A J A J J A J A J J A J A J J A J A J J A J A J A J A J A J A J J A J
GW1.39.1150	RW1.39 - Submit Draft Foundation Report to CDOT	0	0	25-3ep-16	26-Oct-18	75	RW1.39 - G3V Decument Froundation Report to CDOT: RW1.39 - Submit Draft Foundation Report to CDOT:
GW1.39.1160	RW1.39 - CDOT Review - Draft Fdn. Report	15	15	29-Oct-18	16-Nov-18	75	□ RW1.39 - CDOT Review - Draft Fdn. Report
GW1.39.1170	RW1.39 - Comment Resolution Meeting (Optional)	1 1	1	19-Nov-18	19-Nov-18	75	RW1.39 - Comment Resolution Meeting (Optional)
GW1.39.1170	RW1.39 - Address CDOT Comments	5	5	20-Nov-18	28-Nov-18	75	RW1.39 - Address CDOT Comments
GW1.39.1190	RW1.39 - Finalize Foundation Report	5	5	29-Nov-18	05-Dec-18	75	I RW1.39 - Finalize Foundation Report
GW1.39.1190	·	5	5	06-Dec-18	12-Dec-18	75	1 RW1.39 - Cilitatae Pounidation Nepott
GW1.39.1230	RW1.39 - QC / CJV / Interdiscipline RW1.39 - Submit Final Foundation Report to CJV	0	0	00-Dec-10	12-Dec-18	75	RW1.39 - Submit Final Foundation Report to CJV
GW1.39.1240	RW1.39 - CJV Document Processing	5	5	13-Dec-18	19-Dec-18	75	■ RW1/39 - CJV Document Processing
	-	0	0	13-Dec-16		75	
GW1.39.1250	RW1.39 - Submit Final Foundation Report to CDOT RW1.39 - CDOT Review / Acceptance		10	20-Dec-18	19-Dec-18	75	♠ RW1;39 - Submit Final Foundation Report to CDQT □ RW1.39 - CDQT Review/ Acceptance
■ GW1.39.1260 ■ RW1.40 - Westbound I-7	· ·	10 125	125	09-Jul-18	04-Jan-19 04-Jan-19	75	□ nw1.39 - GDOT neview/ Acceptance
GW1.40.1000	RW1.40 - Geotech Fieldwork / Lab Analysis	35	35	09-Jul-18		94	DN4140 Cobtook Soldingt (1 b) Noblesia
					24-Aug-18	94	RW1.40 - Geotech Fieldwork / Lab Analysis
GW1.40.1030	RW1.40 - Field Exploration	10 20	10	09-Jul-18	20-Jul-18	94	© RW1:40 - Field Exploration □ RW1.40 - Lab Testing:
GW1.40.1040	RW1.40 - Lab Testing		20	16-Jul-18	10-Aug-18	94	□ RW1.40 - Analysis
GW1.40.1050	RW1.40 - Analysis	20	20	30-Jul-18	24-Aug-18	-	
GW1.40.1060	RW1.40 - Prepare Geotechnical Tech Memo	5	5	06-Aug-18	10-Aug-18	99	II RW1.40 - Prepare Geotechnical Tech Memo
GW1.40.1070	RW1.40 - Foundation Report	95	95	20-Aug-18	04-Jan-19	75	RW1.40 - Foundation Report
GW1.40.1080	RW1.40 - Prepare Preliminary Draft Foundation Report	15	15	20-Aug-18	10-Sep-18	94	RW1.40 - Prepare Preliminary Draft Foundation Report
GW1.40.1090	RW1.40 - QC / CJV / Interdiscipline	5	5	11-Sep-18	17-Sep-18	94	II RW1:40 - QC/ CJV / Interdiscipline
GW1.40.1120	RW1.40 - Finalize Draft Foundation Report	5	5	18-Sep-18	24-Sep-18	94	I RW1:40 - Finalize Draft Foundation Report
GW1.40.1130	RW1.40 - Submit Draft Foundation Report to CJV	0	0	05.0	24-Sep-18	94	RW1.40 - Submit: Draft Foundation Report to:CJV
■ GW1.40.1140	RW1.40 - CJV Document Processing	5	5	25-Sep-18	01-Oct-18	94	RW1.40 - CJV Dodument Processing
■ GW1.40.1150	RW1.40 - Submit Draft Foundation Report to CDOT	0	0		26-Oct-18	75	◆ RW1.40 - Submit Draft Foundation Report to CDOT
■ GW1.40.1160	RW1.40 - CDOT Review - Draft Fdn. Report	15	15	29-Oct-18	16-Nov-18	75	□ RW1,40 - CDOT Review - Draft Fdn, Report
■ GW1.40.1170	RW1.40 - Comment Resolution Meeting (Optional)	1 -	1	19-Nov-18	19-Nov-18	75	I RW1:40 - Comment Resolution Meeting (Optional)
■ GW1.40.1180	RW1.40 - Address CDOT Comments	5	5	20-Nov-18	28-Nov-18	75	RW1.40;-Address CDOT Comments
■ GW1.40.1190	RW1.40 - Finalize Foundation Report	5	5	29-Nov-18	05-Dec-18	75	RW1.40 - Finalize Foundation Report
■ GW1.40.1200	RW1.40 - QC / CJV / Interdiscipline	5	5	06-Dec-18	12-Dec-18	75	II RW1.40 + QC / CJV / Interdiscipline
■ GW1.40.1230	RW1.40 - Submit Final Foundation Report to CJV	0	0		12-Dec-18	75	♠ RW1.40 - Submit Final Foundation Report to CJV
■ GW1.40.1240	RW1.40 - CJV Document Processing	5	5	13-Dec-18	19-Dec-18	75	II. RW.1.40 - CJV, Dacument Processing;
■ GW1.40.1250	RW1.40 - Submit Final Foundation Report to CDOT	0	0		19-Dec-18	75	RW1:40 - Submit :Final:Foundation Report:to CDOT:
■ GW1.40.1260	RW1.40 - CDOT Review / Acceptance	10	10	20-Dec-18	04-Jan-19	75	□ RW1.40 - CDOT Réview/ Acceptance
WT1.CV - Cover - North		121	121	29-Aug-17	20-Feb-18	227	
■ GW1.22.2910	Cover - North and Center Walls - Geotech Fieldwork / Lab Analysis	45	45	29-Aug-17	31-Oct-17	197	Cover - North and Center Walls - Geotech Fieldwork / Lab Analysis
= CW1 00 0140	Causay Navide and Cantay Walle Litility Classica	10	10	00 A 17	10.0 17	107	Cover - North and Center Walls - Utility Clearance
■ GW1.22.3140 ■ GW1.22.3150	Cover - North and Center Walls - Utility Clearance Cover - North and Center Walls - Encroachment Permit	10	10	29-Aug-17	12-Sep-17	197	Cover - North and Center Walls - Encroachment Permit
		10	10	29-Aug-17	12-Sep-17	197	
GW1.22.3130	Cover - North and Center Walls - Field Exploration	10	10	13-Sep-17	26-Sep-17	197	Cover - North and Center Walls - Field Exploration:
GW1.22.3120	Cover - North and Center Walls - Lab Testing	20	20	20-Sep-17	17-Oct-17	197	Cover - North and Center Walls - Lab Testing
■ GW1.22.2920	Cover - North and Center Walls - Analysis	20	20	04-Oct-17	31-Oct-17	197	Cover - North and Center Walls - Analysis
■ GW1.22.2890	Cover - North and Center Walls - Prepare Geotechnical Tech Memo	5	5	11-Oct-17	17-Oct-17	197	Cover - North and Center Walls - Prepare Geotechnical Tech Memo
= CW1 22 2000	Cause North and Cantar Walls Foundation Danast	76	76	01 Nov 17	20-Feb-18	227	
GW1.22.2900	Cover - North and Center Walls - Foundation Report	76	76	01-Nov-17			Cover - North; and Center Walls - Foundation Report
■ GW1.22.3110	Cover - North and Center Walls - Prepare Preliminary Draft Foundation Report	15	15	01-Nov-17	21-Nov-17	208	□: Cover - North; and Center; Walls - Prepare Preliminary Draft; Foundation; Report
■ GW1.22.3080	Cover - North and Center Walls - QC / CJV / Interdiscipline	5	5	22-Nov-17	30-Nov-17	208	□ 'Qover - Nprth and Center Walls - QC / CJV / Interdiscipline:
GW1.22.3070	Cover - North and Center Walls - Finalize Draft Foundation Report	5	5	01-Dec-17	07-Dec-17	208	Cover: - North and Center Walls: Finalize Draft Foundation Report
WV 1.22.3070	OUVOI - INOITIT AIRO OETITET VVAIIS - I IIIAIIZE DI AIT I OUTIUATION NEPORT	J		01-060-17	01-060-17	200	u Saven i vortil dini ochiet wans i inqued didik i ominativi hidjolit
■ GW1.22.3060	Cover - North and Center Walls - Submit Draft Foundation Report to CJV	0	0		07-Dec-17	224	◆ Cover -: North and Center Walls - Submit; Draft Foundation Report to CJV
	223						
■ GW1.22.3030	Cover - North and Center Walls - CJV Document Processing	5	5	08-Dec-17	14-Dec-17	224	II. Cover - North and Center Walls: CJV Document Processing
GW1.22.3020	Cover - North and Center Walls - Submit Draft Foundation Report to CDOT	0	0		14-Dec-17	224	Cover - North and Center Walls - Submit Draft Foundation Report to CDOT
■ GW1.22.3050	Cover - North and Center Walls - CDOT Review - Draft Fdn. Report	15	15	15-Dec-17	08-Jan-18	227	🗖 Cover - North and Center Walls - CDOT Review - Draft Fdn. Report
■ GW1.22.3040	Cover - North and Center Walls - Comment Resolution Meeting (Optional)	1	1	09-Jan-18	09-Jan-18	227	I Cover - North and Center Walls - Comment Resolution Meeting (Optional)
■ GW1.22.3010	Cover - North and Center Walls - Address CDOT Comments	5	5	10-Jan-18	16-Jan-18	227	II Cover - North and Center Walls - Address CDOT Comments
■ GW1.22.2970	Cover - North and Center Walls - Finalize Foundation Report	5	5	17-Jan-18	23-Jan-18	227	II Cover - North and Center Walls - Finalize Foundation Report
■ GW1.22.2980	Cover - North and Center Walls - QC / CJV / Interdiscipline	5	5	24-Jan-18	30-Jan-18	227	I Cover:- North and Center Walls - QC / CJV / Interdiscipline:

◆ Milestone

Page 40 of 399 TASK filter: All Activities





	Activity Name	3.9.00	Rem Dur	Start	Finish	Float 201	
■ GW1.22.2960	Cover - North and Center Walls - Submit Final Foundation Report to CJV	0	0		30-Jan-18	227	J S J J J J A J J A J J A J J A J J A J J A J J B J J J J
■ GW1.22.2940	Cover - North and Center Walls - CJV Document Processing	5	5	31-Jan-18	06-Feb-18	227	D Cover - North and Center Walls - CJV Document Processing
■ GW1.22.2930	Cover - North and Center Walls - Submit Final Foundation Report to CDOT	0	0		06-Feb-18	227	◆ Cover - North and Center Walls - Submit Final Foundation Report to CDOT
■ GW1.22.2950	Cover - North and Center Walls - CDOT Review / Acceptance	10	10	07-Feb-18	20-Feb-18	227	□ Cover - North and Center Walls - CDOT Review / Acceptance
Box Culverts		106	106	03-Nov-17	05-Apr-18	1116	
G1.33.10-1000	Area 1 Box Culverts - Geotech Fieldwork / Lab Analysis	35	35	03-Nov-17	26-Dec-17	264	── 'Area 1 Box Culverts - Geotech Fieldwork / Lab Ahalysis
G1.33.10-1030	Area 1 Box Culverts - Geolegi Fleidwork / Eab Arlayss	10	10	03-Nov-17	16-Nov-17	264	Area 1 Box Culverts - Field Exploration
G1.33.10-1040	Area 1 Box Culverts - Lab Testing	20	20	10-Nov-17	11-Dec-17	264	□ Area 1 Box Quiverts: -: Lab Testing
G1.33.10-1050	Area 1 Box Culverts - Analysis	20	20	28-Nov-17	26-Dec-17	264	☐: Area:1:Box Culverts : Analysis
G1.33.10-1060	Area 1 Box Culverts - Prepare Geotechnical Tech Memo	5	5	05-Dec-17	11-Dec-17	1197	I Area 1 Box Culverts: - Prepare Geotechnical Tech Memb
G1.33.20-1000	Area 1 Box Culverts - Foundation Report	76	76	19-Dec-17	05-Apr-18	264	Area 1 Box Culverts - Foundation Report
G1.33.20-1010	Area 1 Box Culverts - Prepare Preliminary Draft Foundation Report	15	15	19-Dec-17	10-Jan-18	264	☐ Area 1 Box Gulverts - Prepare Preliminary Draft Foundation Report
■ G1.33.20-1040	Area 1 Box Culverts - QC / CJV / Interdiscipline	5	5	11-Jan-18	17-Jan-18	264	II. Area 1 Box Culverts - QC / CJV / Interdiscipline
G1.33.20-1050	Area 1 Box Culverts - Finalize Draft Foundation Report	5	5	18-Jan-18	24-Jan-18	264	I. Area 1 Box Culverts - Finalize Draft Foundation Report
G1.33.20-1060	Area 1 Box Culverts - Submit Draft Foundation Report to CJV	0	0		24-Jan-18	264	♦ Area 1 Box Culverts - Submit Draft Foundation Report to CUV
G1.33.20-1070	Area 1 Box Culverts - CJV Document Processing	5	5	25-Jan-18	31-Jan-18	264	I Area 1 Box Culverts - CJV Document Processing
G1.33.20-1080	Area 1 Box Culverts - Submit Draft Foundation Report to CDOT	0	0		31-Jan-18	264	♦ Area 1 Box Culverts - Submit Draft Foundation Report to CDOT
G1.33.20-1090	Area 1 Box Culverts - CDOT Review - Draft Fdn. Report	15	15	01-Feb-18	21-Feb-18	264	☐ Area 1 Box Culverts - CDOT Review - Draff Fdn. Report
G1.33.20-1100	Area 1 Box Culverts - Comment Resolution Meeting (Optional)	1	1	22-Feb-18	22-Feb-18	264	Il Area 1 Box Culverts - Comment Resolution Meeting (Optional)
G1.33.30-1000	Area 1 Box Culverts - Address CDOT Comments	5	5	23-Feb-18	01-Mar-18	264	:: Area:1; Box Culverts - Address CD OT Comments :
G1.33.30-1010	Area 1 Box Culverts - Finalize Foundation Report	5	5	02-Mar-18	08-Mar-18	264	1 Area 1 Box Culverts - Finalize Foundation Report
G1.33.30-1040	Area 1 Box Culverts - QC / CJV / Interdiscipline	5	5	09-Mar-18	15-Mar-18	264	11 Area 1 Bòx Culverts - QC / CJV / Interdiscipline
G1.33.30-1050	Area 1 Box Culverts - Submit Final Foundation Report to CJV	0	0		15-Mar-18	264	i Area 1 Box Culverts - Submit Final Foundation Report to CJV
G1.33.30-1060	Area 1 Box Culverts - CJV Document Processing	5	5	16-Mar-18	22-Mar-18	264	Area 1 Box Culverts - CJV Document Processing
G1.33.30-1070	Area 1 Box Culverts - Submit Final Foundation Report to CDOT	0	0		22-Mar-18	264	♦ Area 1 Box Culverts - Submit Final Foundation Report to CDOT
G1.33.30-1080	Area 1 Box Culverts - CDOT Review / Acceptance	10	10	23-Mar-18	05-Apr-18	264	
Drainage Pump Station		106	106	07-May-18	04-Oct-18	137	
G1.60.10-1000	Drainage Pump Station - Geotech Fieldwork / Lab Analysis	35	35	07-May-18	25-Jun-18	119	☐ Drainage Pump Station - Geotech Fieldwork / Lab Analysis
G1.60.10-1030	Drainage Pump Station - Field Exploration	10	10	07-May-18	18-May-18	119	□ Drainage Pump;Station - Field Exploration
G1.60.10-1040	Drainage Pump Station - Lab Testing	20	20	14-May-18	11-Jun-18	119	□ Drainage;Pump Station - Lab Testing
G1.60.10-1050	Drainage Pump Station - Analysis	20	20	29-May-18	25-Jun-18	119	☐: Drainage Pump:Station -Analysis:
G1.60.10-1060	Drainage Pump Station - Prepare Geotechnical Tech Memo	5	5	05-Jun-18	11-Jun-18	119	1 Drainage Pump Station - Prepare Geotechnical Tech Memo
G1.60.20-1000 G1.60.20-1010	Drainage Pump Station - Foundation Report Drainage Pump Station - Prepare Preliminary Draft Foundation Report	76 15	76 15	19-Jun-18 19-Jun-18	04-Oct-18 10-Jul-18	137 137	Dráinage Pump Station - Foundation Report D Dráinage Pump Station - Prepare Preliminary Draft Foundation Report
	, , , , , , , , , , , , , , , , , , , ,	15					
G1.60.20-1040	Drainage Pump Station - QC / CJV / Interdiscipline	5	5	11-Jul-18	17-Jul-18	137	I Drainage Pump Station - QC / CJV / Interdiscipline
G1.60.20-1050 G1.60.20-1060	Drainage Pump Station - Finalize Draft Foundation Report Drainage Pump Station - Submit Draft Foundation Report to CJV	5	5	18-Jul-18	24-Jul-18 24-Jul-18	137	II. Drainage Pump;Station - Finalize Draft;Foundation Report; ♦ Drainage Pump;Station - Submit Draft;Foundation Report;to CJV
G1.00.20-1000	Brainage i ump station - submit Brait i sundation rieport to sov				24-001-10	107	Training in the Catalon Cooling Drawn Drawn report to Cov.
G1.60.20-1070	Drainage Pump Station - CJV Document Processing	5	5	25-Jul-18	31-Jul-18	137	I Drainage Pump Station - CJV Document Processing
G1.60.20-1080	Drainage Pump Station - Submit Draft Foundation Report to CDOT	0	0		31-Jul-18	137	◆ Dráinage Púmp Státion - Submit Draft Foundation Report to CDΦT
G1.60.20-1090	Drainage Pump Station - CDOT Review - Draft Fdn. Report	15	15	01-Aug-18	21-Aug-18	137	□: Drainage Pump Station - CDOT Review - Draft Fdh. Report
G1.60.20-1100	Drainage Pump Station - Comment Resolution Meeting (Optional)	1	1	22-Aug-18	22-Aug-18	137	II. Drainage Pump Station ∹Comment Resolution Meeting (Optional)
■ G1.60.30-1000	Drainage Pump Station - Address CDOT Comments	5	5	23-Aug-18	29-Aug-18	137	I Drainage Pump Station - Address CDOT Comments
G1.60.30-1010	Drainage Pump Station - Finalize Foundation Report	5	5	30-Aug-18	06-Sep-18	137	□ Drainage Pump Station - Finalize Foundation Report
G1.60.30-1040	Drainage Pump Station - QC / CJV / Interdiscipline	5	5	07-Sep-18	13-Sep-18	137	::::::::::::::::::::::::::::::::::::::
G1.60.30-1050	Drainage Pump Station - Submit Final Foundation Report to CJV	0	0		13-Sep-18	137	◆ Drainage: Pump Station: Submit Final Foundation: Report to CJV
G1.60.30-1060	Drainage Pump Station - CJV Document Processing	5	5	14-Sep-18	20-Sep-18	137	II Drainage Pump Station - CJV Document Processing
G1.60.30-1070	Drainage Pump Station - Submit Final Foundation Report to CDOT	0	0		20-Sep-18	137	♦ Drainage Pump Station - Submit Final Foundation Report to CDOT
G1.60.30-1080	Drainage Pump Station - CDOT Review / Acceptance	10	10	21-Sep-18	04-Oct-18	137	🗓 Dráinage Pump Station - CDOT Review /Acceptance
Sound Walls		106	106	24-Sep-18	22-Feb-19	40	
G1.32.10-1000	Sound Walls - Geotech Fieldwork / Lab Analysis	35	35	24-Sep-18	09-Nov-18	40	🗀 Sound Walls - Geotech Fieldwork / Lab Analysis
G1.32.10-1030	Sound Walls - Field Exploration	10	10	24-Sep-18	05-Oct-18	40	Sound Walls - Field Exploration
G1.32.10-1040	Sound Walls - Lab Testing	20	20	01-Oct-18	26-Oct-18	40	□ Sound Walls - Lab Testing
G1.32.10-1050	Sound Walls - Analysis	20	20	15-Oct-18	09-Nov-18	40	□ Sound Walls - Analysis
							·

Critical Remaining Work Milestone

Page 41 of 399 TASK filter: All Activities





	Activity Name	J - 1 g - 2 - 1	Rem Dur	Start	Finish	Total Float 20	117	201	8 2019 2020 2021 2022 2023
■ G1.32.10-1060	Sound Walls - Prepare Geotechnical Tech Memo	5	5	22-Oct-18	26-Oct-18	45	 		I; Sound:Walls - Prepare, Geotechnical; Tech; Memo
G1.32.20-1000	Sound Walls - Foundation Report	76	76	05-Nov-18	22-Feb-19	40			Sound Walls - Foundation Report
G1.32.20-1010	Sound Walls - Prepare Preliminary Draft Foundation Report	15	15	05-Nov-18	27-Nov-18	40			Sound Walls - Prepare Preliminary Draft Foundation Report
G1.32.20-1040	Sound Walls - QC / CJV / Interdiscipline	5	5	28-Nov-18	04-Dec-18	40			Sound Walls - QC / CJV / Interdiscipline
G1.32.20-1050	Sound Walls - Finalize Draft Foundation Report	5	5	05-Dec-18	11-Dec-18	40			Sound Walls - Finalize Draft Foundation Report
G1.32.20-1060	Sound Walls - Whalle Braft Foundation Report to CJV	0	0	03-260-10	11-Dec-18	40			Sound Walls - Submit; Draft Foundation Report to CJV Sound Walls - Submit; Draft Foundation Report to CJV
	·	-		10 D 10					, , , , , , , , , , , , , , , , , , ,
G1.32.20-1070	Sound Walls - CJV Document Processing	5	5	12-Dec-18	18-Dec-18	40			Sound Walls:-CJV Document:Processing
G1.32.20-1080	Sound Walls - Submit Draft Foundation Report to CDOT	0	0		18-Dec-18	40			♦ Sound Walls:-Submit Draft Foundation Report to CDOT
G1.32.20-1090	Sound Walls - CDOT Review - Draft Fdn. Report	15	15	19-Dec-18	10-Jan-19	40			🔲 Sound Walls - CDOT Review - Draft Fdn. Report
G1.32.20-1100	Sound Walls - Comment Resolution Meeting (Optional)	1	1	11-Jan-19	11-Jan-19	40			I Sound Walls - Comment Resolution Meeting (Optional)
G1.32.30-1000	Sound Walls - Address CDOT Comments	5	5	14-Jan-19	18-Jan-19	40			I. Sound Walls: Address CDOT Comments
G1.32.30-1010	Sound Walls - Finalize Foundation Report	5	5	21-Jan-19	25-Jan-19	40			II: Sound Walls - Finalize Foundation Report:
G1.32.30-1040	Sound Walls - QC / CJV / Interdiscipline	5	5	28-Jan-19	01-Feb-19	40			I Sound Walls - QC / CJV / Interdiscipline
G1.32.30-1050	Sound Walls - Submit Final Foundation Report to CJV	0	0		01-Feb-19	40			♦ Sound Walls - Submit Final Foundation Report to CJV
G1.32.30-1060	Sound Walls - CJV Document Processing	5	5	04-Feb-19	08-Feb-19	40			J Sound Walls - CJV Document Processing
■ G1.32.30-1070	Sound Walls - Submit Final Foundation Report to CDOT	0	0		08-Feb-19	40			◆ Sound Walls - Submit;Final Foundation Report to CDOT
G1.32.30-1080	Sound Walls - CDOT Review / Acceptance	10	10	11-Feb-19	22-Feb-19	40			II: Sound Walls -: CDOT Review / Acceptance
Sign and VMS Structures	Country Traine CD CT Trotton / Trocopianies	106	106	24-Sep-18	22-Feb-19	40			
G1.35.20-1000	Area 1 Sign and VMS Structures - Geotech Fieldwork / Lab Analysis	35	35	24-Sep-18	09-Nov-18	40			Area 1 Sign and VMS Structures - Geotech Fieldwork / Lab Analysis
	,			·					
G1.35.20-1030	Area 1 Sign and VMS Structures - Field Exploration	10	10	24-Sep-18	05-Oct-18	40			🛭 Area 1 Sign and VMS Structures - Field Exploration
G1.35.20-1040	Area 1 Sign and VMS Structures - Lab Testing	20	20	01-Oct-18	26-Oct-18	40			☐ Area 1 Sign and VMS Structures Lab Testing
G1.35.20-1050	Area 1 Sign and VMS Structures - Analysis	20	20	15-Oct-18	09-Nov-18	40			☐ Area 1 Sign and VMS Structures - Analysis
G1.35.20-1060	Area 1 Sign and VMS Structures - Prepare Geotechnical Tech Memo	5	5	22-Oct-18	26-Oct-18	118			I: Area:1:Sign:and VMS Structures - Prepare Geotechnical Tech Memid
G1.35.20-1070	Area 1 Sign and VMS Structures - Foundation Report	76	76	05-Nov-18	22-Feb-19	40			: Area 1 Sign and VMS Structures - Foundation Report
G1.35.20-1080	Area 1 Sign and VMS Structures - Prepare Preliminary Draft Foundation Report	15	15	05-Nov-18	27-Nov-18	40			☐ 'Area 1:Sign and VM\$ Structures - Prepare Preliminary Draft Foundation Report
— 04 05 00 4440	A 4 O'			00 N - 10	04.0040	40			
G1.35.20-1110	Area 1 Sign and VMS Structures - QC / CJV / Interdiscipline	5	5	28-Nov-18	04-Dec-18	40			Area 1 Sign and VMS Structures - QC / CJV / Interdiscipline
G1.35.20-1120	Area 1 Sign and VMS Structures - Finalize Draft Foundation Report	5	5	05-Dec-18	11-Dec-18	40			II. Area 1 Sign and VMS Structures - Finalize Draft Foundation Report
G1.35.20-1130	Area 1 Sign and VMS Structures - Submit Draft Foundation Report to CJV	0	0		11-Dec-18	40			♦ Area 1 Sign and VMS Structures - Submit Draft Foundation Report to CJV
■ G1.35.20-1140	Area 1 Sign and VMS Structures - CJV Document Processing	5	5	12-Dec-18	18-Dec-18	40			Area 1 Sign and VMS Structures - CJV Document Processing
G1.35.20-1150	Area 1 Sign and VMS Structures - Submit Draft Foundation Report to CDOT	0	0		18-Dec-18	40			◆ Area 1 Sign and VMS Structures - Submit Draft Foundation Report to CDOT
G.1.55. <u></u> 5 1155	Thou i digitalla time di addition da da di calculation i deport to de d		· ·		10 200 10				
■ G1.35.20-1160	Area 1 Sign and VMS Structures - CDOT Review - Draft Fdn. Report	15	15	19-Dec-18	10-Jan-19	40			🗓 Area 1 Sign and VMS Structures - CDOT Review - Draft Fdn. Report
0.1.07.00.1170									
☐ G1.35.20-1170	Area 1 Sign and VMS Structures - Comment Resolution Meeting (Optional)	1	1	11-Jan-19	11-Jan-19	40			I Area 1 Sign and VMS Structures - Comment Resolution Meeting (Optional)
■ G1.35.30-1000	Area 1 Sign and VMS Structures - Address CD OT Comments	5	5	14-Jan-19	18-Jan-19	40			I : Area 1 Sign and VMS Structures - Address CD OT Comments
G1.35.30-1010	Area 1 Sign and VMS Structures - Finalize Foundation Report	5	5	21-Jan-19	25-Jan-19	40			I: Area 1 Sign and VMS Structures + Finalize Foundation Report
G1.35.30-1040	Area 1 Sign and VMS Structures - QC / CJV / Interdiscipline	5	5	28-Jan-19	01-Feb-19	40			Area 1 Sign and VMS Structures - QC:/ CJV / Interdiscipline
G1.35.30-1050	Area 1 Sign and VMS Structures - Submit Final Foundation Report to CJV	0	0	20 0411 10	01-Feb-19	40			◆ Area 1 Sign and VMS Structures - Submit Final Foundation Report to CJV
G1.35.30-1060	Area 1 Sign and VMS Structures - CJV Document Processing	5	5	04-Feb-19	08-Feb-19	40			Area 1 Sign and VMS Structures - CJV Document Processing
☐ G1.35.30-1070	Area 1 Sign and VMS Structures - Submit Final Foundation Report to CDOT	0	0		08-Feb-19	40			◆ Area 1 Sign and VMS Structures - Submit Final Foundation Report to CDOT
G1.35.30-1080	Area 1 Sign and VMS Structures - CDOT Review / Acceptance	10	10	11-Feb-19	22-Feb-19	40			☐ Area 1 Sign and VMS Structures - CDOT Review / Acceptance
Prainage Weire and Cates		106	100	24 Can 10	22 Eab 10	40			
Drainage Weirs and Gates	Avec 1 Weign and Cates Controls Fieldward: / Lab Arabaia	106	106	24-Sep-18	22-Feb-19	40			Aven 4 Waire and Cates Castach Fieldward (Link hints)
G1.40.20-1000	Area 1 Weirs and Gates - Geotech Fieldwork / Lab Analysis	35	35	24-Sep-18	09-Nov-18	40			Area 1 Weirs and Gates - Geotech Fieldwork / Lab Analysis
G1.40.20-1030	Area 1 Weirs and Gates - Field Exploration	10	10	24-Sep-18	05-Oct-18	40			0 Area 1 Weits and Gates - Field Exploration
■ G1.40.20-1040	Area 1 Weirs and Gates - Lab Testing	20	20	01-Oct-18	26-Oct-18	40			☐ Area:1:Weirs and Gates:- Lab Testing
G1.40.20-1050	Area 1 Weirs and Gates - Analysis	20	20	15-Oct-18	09-Nov-18	40			Area 1 Weirs and Gates - Analysis
G1.40.20-1060	Area 1 Weirs and Gates - Prepare Geotechnical Tech Memo	5	5	22-Oct-18	26-Oct-18	45			I Area 1 Weirs and Gates - Prepare Geotechnical Tech Memo
G1.40.30-1000	Area 1 Weirs and Gates - Foundation Report	76	76	05-Nov-18	22-Feb-19	40			Area 1 Weirs and Gates - Foundation Report
G1.40.30-1010	Area 1 Weirs and Gates - Prepare Preliminary Draft Foundation Report	15	15	05-Nov-18	27-Nov-18	40			☐ Area: 1. Weirs and Gates: -: Prepare: Preliminary Draft: Foundation Report:
■ G1.40.30-1040	Area 1 Weirs and Gates - QC / CJV / Interdiscipline	5	5	28-Nov-18	04-Dec-18	40			
G1.40.30-1050	Area 1 Weirs and Gates - GC7 G3V7 Interdiscipline Area 1 Weirs and Gates - Finalize Draft Foundation Report	5	5	05-Dec-18	11-Dec-18	40			Area 1 Weirs and Gates - Finalize Draft Foundation Report
G1.40.30-1060	Area 1 Weirs and Gates - Submit Draft Foundation Report to CJV	0	0	55 555 16	11-Dec-18	40			Area 1 Weirs and Glates - Submit Draft Foundation Report to CUV
G1.40.50-1000	71104 1 Wells and Gales - Submit Drait Foundation Report to Gov		U		11-060-10	40			THE PROPERTY OF THE PROPERTY
							<u> </u>		

◆ Milestone

Page 42 of 399 TASK filter: All Activities



	Activity Name	Orgl Dur	Rem Dur	Start	Finish	Total Float 20	
■ G1.40.30-1070	Area 1 Weirs and Gates - CJV Document Processing	5	5	12-Dec-18	18-Dec-18	40	: I. Area 1 Weirs and Gates : CJV Document Processing
G1.40.30-1080	Area 1 Weirs and Gates - Submit Draft Foundation Report to CDOT	0	0		18-Dec-18	40	★ Area 1 Weirs and Gates - Submit Draft Foundation Report to CDOT
■ G1.40.30-1090	Area 1 Weirs and Gates - CDOT Review - Draft Fdn. Report	15	15	19-Dec-18	10-Jan-19	40	Area 1 Weirs and Gates + CDOT Review:- Draft Fdn.: Report
G1.40.30-1100	Area 1 Weirs and Gates - Comment Resolution Meeting (Optional)	1	1	11-Jan-19	11-Jan-19	40	I Area 1 Weirs and Gates - Comment Resolution Meeting (Optional)
G1.40.30-1110	Area 1 Weirs and Gates - Address CDOT Comments	5	5	14-Jan-19	18-Jan-19	40	II. Area 1 Weirs and Gates - Address CDOT Comments
G1.40.30-1120	Area 1 Weirs and Gates - Finalize Foundation Report	5	5	21-Jan-19	25-Jan-19	40	I Area 1 Weirs and Gates - Finalize Foundation Report
G1.40.30-1150	Area 1 Weirs and Gates - QC / CJV / Interdiscipline	5	5	28-Jan-19	01-Feb-19	40	I Area 1 Weirs and Gates - QC / CJV / (Interdiscipline
G1.40.30-1160	Area 1 Weirs and Gates - Submit Final Foundation Report to CJV	0	0		01-Feb-19	40	♦ Area 1: Weirs and Gates - Submit Final Foundation Report to CJV
G1.40.30-1170	Area 1 Weirs and Gates - CJV Document Processing	5	5	04-Feb-19	08-Feb-19	40	Area 1 Weirs and Gates - CJV Document Processing
G1.40.30-1180	Area 1 Weirs and Gates - Submit Final Foundation Report to CDOT	0	0		08-Feb-19	40	♦ Area 1 Weirs and Gates - Submit Final Foundation Report to CDOT
G1.40.30-1190	Area 1 Weirs and Gates - CDOT Review / Acceptance	10	10	11-Feb-19	22-Feb-19	40	II: Area:11:Weirs and:Gates:-:CDOT:Review / Acceptance:
Non-Standard Drainage S	Structures	106	106	24-Sep-18	22-Feb-19	40	
G1.50.20-1000	Area 1 Non-Standard Drainage Structures - Geotech Fieldwork / Lab Analysis	35	35	24-Sep-18	09-Nov-18	40	Area 1 Non-Standard Drainage Structures - Geotech Fieldwork / Lab Analysis
G1.50.20-1030	Area 1 Non-Standard Drainage Structures - Field Exploration	10	10	24-Sep-18	05-Oct-18	40	Area 1 Non-Standard Drainage Structures - Field Exploration
G1.50.20-1040	Area 1 Non-Standard Drainage Structures - Lab Testing	20	20	01-Oct-18	26-Oct-18	40	☐: Area:1 Non-Standard Drainage; Structures - Lab Testing;
G1.50.20-1050	Area 1 Non-Standard Drainage Structures - Analysis	20	20	15-Oct-18	09-Nov-18	40	☐ Area 1 Non-Standard Drainage Structures - Analysis
G1.50.20-1060	Area 1 Non-Standard Drainage Structures - Arayss Area 1 Non-Standard Drainage Structures - Prepare Geotechnical Tech Memo	5	5	22-Oct-18	26-Oct-18	45	Area Non-Standard Drainage Structures - Prepare Geotechnical Tech Memb
G1.30.20-1000	Area Thorr-standard brainage structures - Trepare decreamical red initiano			22-00-10	20-001-10		FACE THOMOGRAPH BRINGS TERRITORS TERRITORS TO SECURITION OF THE PARTY
G1.50.30-1000	Area 1 Non-Standard Drainage Structures - Foundation Report	76	76	05-Nov-18	22-Feb-19	40	: Area:1:Non-Standard Drainage:Structures - Foundation Report
G1.50.30-1010	Area 1 Non-Standard Drainage Structures - Prepare Preliminary Draft Foundation Report	15	15	05-Nov-18	27-Nov-18	40	🗖 Area 1 Non-Standard Drainage Structures - Prépare Préliminary Draft Foundation Report
G1.50.30-1040	Area 1 Non-Standard Drainage Structures - QC / CJV / Interdiscipline	5	5	28-Nov-18	04-Dec-18	40	■ Aréa 1 Non-Standard Drainage Structures - QC / CJV / Interdiscipline
G1.50.30-1050	Area 1 Non-Standard Drainage Structures - Finalize Draft Foundation Report	5	5	05-Dec-18	11-Dec-18	40	1 Area 1 Non-Standard Dráinage Structures - Finálize Draft Foundation Report
G1.50.30-1060	Area 1 Non-Standard Drainage Structures - Submit Draft Foundation Report to CJV	0	0		11-Dec-18	40	♦ Area 1 Non-Standard Drainage Structures - Submit Draft Foundation Report to QJV
G1.50.30-1070	Area 1 Non-Standard Drainage Structures - CJV Document Processing	5	5	12-Dec-18	18-Dec-18	40	Area 1 Non-Standard Drainage Structures - CJV Document Processing
G1.50.30-1080	Area 1 Non-Standard Drainage Structures - Submit Draft Foundation Report to CDOT	0	0		18-Dec-18	40	♠ Area 1 Non-Standard Drainage Structures - Submit Draft Foundation Report to CDOT.
G1.50.30-1090	Area 1 Non-Standard Drainage Structures - CDOT Review - Draft Fdn. Report	15	15	19-Dec-18	10-Jan-19	40	🗎 Area 1 Non-Standard Dràinage Structures - CDOT Review - Draft Fdn. Report
☐ G1.50.30-1100	Area 1 Non-Standard Drainage Structures - Comment Resolution Meeting (Optional)	1	1	11-Jan-19	11-Jan-19	40	l Area 1 Non-Standard Drainage Structures - Comment Resolution Meeting (Optibnal)
G1.50.30-1110	Area 1 Non-Standard Drainage Structures - Address C DOT Comments	5	5	14-Jan-19	18-Jan-19	40	Area 1 Non-Standard Drainage Structures - Address CDOT Comments
G1.50.30-1120	Area 1 Non-Standard Drainage Structures - Finalize Foundation Report	5	5	21-Jan-19	25-Jan-19	40	II Area:1:Non-Standard Drainage:Structures - Finalize Foundation Report
G1.50.30-1150	Area 1 Non-Standard Drainage Structures - QC / CJV / Interdiscipline	5	5	28-Jan-19	01-Feb-19	40	Area 1 Non-Standard Drainage Structures - QC / CJV / Interdiscipline
G1.50.30-1160	Area 1 Non-Standard Drainage Structures - Submit Final Foundation Report to CJV	0	0		01-Feb-19	40	♦ Aréa 1 Non-Standard Drainage Structures - Submit Final Foundation Report to CJV
G1.50.30-1170	Area 1 Non-Standard Drainage Structures - CJV Document Processing	5	5	04-Feb-19	08-Feb-19	40	Area 1 Non-Standard Drainage Structures - CJV Document Processing
G1.50.30-1180	Area 1 Non-Standard Drainage Structures - Submit Final Foundation Report to CDOT	0	0		08-Feb-19	40	♦ Area 1 Non-Standard Drainage Structures - Submit Final Foundation Report to CDOT
☐ G1.50.30-1190	Area 1 Non-Standard Drainage Structures - CDOT Review / Acceptance	10	10	11-Feb-19	22-Feb-19	40	II: Afea:1 Non-Standard Drainage:Strudtures -CDOT Review / Acceptance
Geotextile Locations - CI	OOT Roadways	76	76	03-Nov-17	22-Feb-18	77	
G1.61.30-1000	Area 1 Supplemental Geotechnical Report on Locations Requiring Geotextile	76	76	03-Nov-17	22-Feb-18	77	Area 1 Supplemental Geofechnical Report on Locations Requiring Geotextile
G1.61.30-1010	Prepare Draft Report on Locations Requiring Geotextile - Area 1	15	15	03-Nov-17	27-Nov-17	77	🖪 Prepare Draft Report on Locations Requiring Geotextile - Area 1
G1.61.30-1040	Area 1 CDOT Locations Requiring Geotextile - QC / CJV / Interdiscipline	5	5	28-Nov-17	04-Dec-17	77	Il Area 1 CDOT Lecations Requiring Geotextile - QC / CJV/ Interdiscipline
G1.61.30-1050	Area 1 CDOT Locations Requiring Geotextile - Finalize Draft Geotextile Report	5	5	05-Dec-17	11-Dec-17	77	I Area 1 CDOT Locations Requiring Geotextile - Finalize Draft Geotextile Report
G1.61.30-1060	Area 1 CDOT Locations Requiring Geotextile - Submit Draft Geotextile Report to CJV	0	0		11-Dec-17	77	♦ Area 1 CDOT Locations Requiring Geotextile - Submit 'Draft' Geotextile Report to 'CJV
Remaining Level of Effort	Remaining Work	^	ıtr	A 1 - 70			6007
•		CEN	1 I K/	AL 70			© Central 70
Actual Level of Effort	Critical Remaining Work		age 43 o				Front Range
Actual Work	◆ Milestone		•				
		TASK	tilter: All	Activities			Mobility Group



	Activity Name	Orgl Dur	Rem Dur	Start	Finish	Total
		_				
G1.61.30-1070	Area 1 CDOT Locations Requiring Geotextile - CJV Document Processing	5	5	12-Dec-17	18-Dec-17	77 II. Area 1 CDOT Locations Requiring Geotextile - CJV Document Processing
G1.61.30-1080	Submit Draft Geotextile Report to CDOT - Area 1 CDOT	0	0		18-Dec-17	77
G1.61.30-1090	Area 1 CDOT Locations Requiring Geotextile - CDOT Review - Draft Fdn. Report	15	15	19-Dec-17	10-Jan-18	77
G1.61.30-1100	Area 1 CDOT Locations Requiring Geotextile - Comment Resolution Meeting (Optional)	1	1	11-Jan-18	11-Jan-18	77 II. Area 1 CDOT Locations Requiring Geotextile - Comment Resolution Meeting (Optional)
G1.61.30-1110	Area 1 CDOT Locations Requiring Geotextile - Address CDOT Comments	5	5	12-Jan-18	18-Jan-18	77 III. Area 1 CDOT Locations Requiring Geotextile - Address CDOT Comments:
G1.61.30-1120	Area 1 CDOT Locations Requiring Geotextile - Finalize Geotextile Report	5	5	19-Jan-18	25-Jan-18	77 IL Area 1 CDOT Locations Requiring Geotextile - Finalize Geotextile Report
G1.61.30-1150	Area 1 CDOT Locations Requiring Geotextile - QC / CJV / Interdiscipline	5	5	26-Jan-18	01-Feb-18	77 II : Area 1: CDOT Locations Requiring Geotextile - QC / CJV / Interdiscipline
- C1 61 20 1160	Submit Final Contactile Depart to CIV Area 1 CDOT	0	0		01-Feb-18	77
G1.61.30-1160 G1.61.30-1170	Submit Final Geotextile Report to CJV - Area 1 CDOT Area 1 CDOT Locations Requiring Geotextile - CJV Document Processing	5	5	02-Feb-18	08-Feb-18	77 77 1 Area 1 CDOT Locations Requiring Geotextile - CJV/Document Processing
<u> </u>	Area 1 ODO 1 Eccations frequiring decreating 5 Ook Document 1 rocessing	3	3	02-1 65-10	00-1 60-10	77
G1.61.30-1180	Submit Final Geotextile Report to CDOT - Area 1 CDOT	0	0		08-Feb-18	77 Submit Final Geotextile Report to CDOT - Area 1 CDOT
G1.61.30-1190	Area 1 CDOT Locations Requiring Geotextile - CDOT Review / Acceptance	10	10	09-Feb-18	22-Feb-18	77 II. Area 1 CDOT Locations Requiring Geotextile - CDOT Review / Acceptance
Geotextile Locations - Local		76	76	03-Nov-17	22-Feb-18	77
G1.62.30-1000	Supplemental Geotechnical Report on Locations Requiring Geotextile - Area 1 Local Rdwy	76	76	03-Nov-17	22-Feb-18	77 Supplemental Geotechnical Report on Locations Requiring Geotextile - Area 1 Local Rdwy
G1.62.30-1010	Prepare Draft Report on Locations Requiring Geotextile - Area 1 Local Rdwys	15	15	03-Nov-17	27-Nov-17	77 🔲 Prepare Draft Report on Locations Requiring Geotextile - Area 1 Local Rdwys
G1.62.30-1040	Area 1 Local Rdwy Locations Requiring Geotextile - QC / CJV / Interdiscipline	5	5	28-Nov-17	04-Dec-17	77 I Area 1 Local Rdwy Locations Requiring Geotextile - QC / CJV / Interdiscipline
G1.62.30-1050	Area 1 Local Rdwy Locations Requiring Geotextile - Finalize Draft Geotextile Report	5	5	05-Dec-17	11-Dec-17	77 Il Area 1 Local Rdwy Locations Requiring Geotextile: Finalize Draft Geotextile Report
G1.62.30-1060	Area 1 Local Rdwy Locations Requiring Geotextile - Submit Draft Geotextile Report to CJV	0	0		11-Dec-17	77 ♦ Area 1 Local Rowy Locations Requiring Geptextile: Submit Draft Geptextile Report to CJV
G1.62.30-1070	Area 1 Local Rdwy Locations Requiring Geotextile - CJV Document Processing	5	5	12-Dec-17	18-Dec-17	77 I Area 1 Local Rdwy Locations Requiring Geotextile - CJV Document Processing
G1.62.30-1080	Area 1 Local Rdwy Locations Requiring Geotextile - Submit Draft Geotextile Report to CDOT	0	0		18-Dec-17	77 ♦ Area 1 Local Rdwy Locations Requiring Geotextile - Submit Draft Geotextile Report to CDOT
G1.62.30-1090	Area 1 Local Rdwy Locations Requiring Geotextile - CDOT Review - Draft Fdn. Report	15	15	19-Dec-17	10-Jan-18	77 🔲 📮 Area 1 Local:Rdwy Locations Requiring:Geotextile - CDOT: Review - Draft Fdn: Report
G1.62.30-1100	Area 1 Local Rdwy Locations Requiring Geotextile - Comment Resolution Meeting (Optional)	1	1	11-Jan-18	11-Jan-18	77 I. Area 1 Local Rdwy Locations Requiring Geotextile - Comment Resolution Meeting (Optional)
G1.62.30-1110	Area 1 Local Rdwy Locations Requiring Geotextile - Address CDOT Comments	5	5	12-Jan-18	18-Jan-18	77 II. Area 1 Local Rowy Locations Requiring Geotextile - Address CDOT Comments
G1.62.30-1120	Area 1 Local Rdwy Locations Requiring Geotextile - Finalize Geotextile Report	5	5	19-Jan-18	25-Jan-18	77 . II. Area 1 Local Rowy Locations Requiring Geotextile - Finalize Geotextile Report
G1.62.30-1150	Area 1 Local Rdwy Locations Requiring Geotextile - QC / CJV / Interdiscipline	5	5	26-Jan-18	01-Feb-18	77 II Area 1 Local Rowy Locations Requiring Geotextile - QC//CJV / Interdiscipline
G1.62.30-1160	Submit Final Contactile Papert to C N/		0		01 Eab 19	77 ♦ Submit Final Geotextile Report to CJV
G1.62.30-1160 G1.62.30-1170	Submit Final Geotextile Report to CJV Area 1 Local Rdwy Locations Requiring Geotextile - CJV Document Processing	5	5	02-Feb-18	01-Feb-18 08-Feb-18	77 → Submit Final Geotextile Report to CJV: 77 JI Area 1 Local Rowy Locations Requiring;Geotextile;-;CJV Document Processing
G1.62.30-1180	Area 1 Local Rdwy Locations Requiring Geotextile - Submit Final Geotextile	0	0		08-Feb-18	77
■ G1.62.30-1190	Report to CDOT Area 1 Local Rdwy Locations Requiring Geotextile - CDOT Review / Acceptance	10	10	09-Feb-18	22-Feb-18	77 II. Area 1 Local Rowy Locations Requiring Geotextile - CDOT Review:/ Acceptance
Geotextile Locations - I-70 Ma	ainline	76	76	03-Nov-17	22-Feb-18	77
G1.63.30-1000	Area 1 I-70 Mainline - Supplemental Geotechnical Report on Locations Requiring	76	76	03-Nov-17	22-Feb-18	77 Area :1:1-70 Mainline - Supplemental Gedtechnical Report on Locations Requiring Gebtextile
	Geotextile					
G1.63.30-1010	Prepare Draft Report on Locations Requiring Geotextile - Area 1 I-70 Main lines	15	15	03-Nov-17	27-Nov-17	77 🖪 Prepare Draft:Report on Locations Requiring Geotextile - Area 11-70 Mainfines:
G1.63.30-1040	Area 1 I-70 Mainline Locations Requiring Geotextile - QC / CJV / Interdiscipline	5	5	28-Nov-17	04-Dec-17	77 I Area 1 I÷70:Mainline Locations Requiring Gedtextile ÷ QC / CJV./Interdiscipline:
G1.63.30-1050	Area 1 I-70 Mainline Locations Requiring Geotextile - Finalize Draft Geotextile Report	5	5	05-Dec-17	11-Dec-17	77 II. Area 1 I-70 Mainline Locations Requiring Geotextile - Finalize Draft Geotextile Report
G1.63.30-1060	Area 1 I-70 Mainline Locations Requiring Geotextile - Submit Draft Geotextile Report to CJV	0	0		11-Dec-17	77
G1.63.30-1070	Area 1 I-70 Mainline Locations Requiring Geotextile - CJV Document Processing	5	5	12-Dec-17	18-Dec-17	77 II. Area 1 I-70 Mainline Locations Requiring Geotextile: -: CJV Document Processing

Remaining Level of Effort

Actual Level of Effort

Actual Work

Activity ID

Remaining Work
Critical Remaining Work
Milestone

CENTRAL 70

Page 44 of 399 TASK filter: All Activities



Central 70

	Activity Name	Orgi Dui	Rem Dur	Start	Finish	Float 2017	
G1.63.30-1080	Area 1 I-70 Mainline Locations Requiring Geotextile - Submit Draft Geotextile	0	0		18-Dec-17	77	Area 1 1-70 Mainline Locations Requiring Geotextile: Submit Draft Geotextile Report to CDOT
	Report to CDOT		_				
G1.63.30-1090	Area 1 I-70 Mainline Locations Requiring Geotextile - CDOT Review - Draft Fdn. Report	15	15	19-Dec-17	10-Jan-18	77	🗖 : Area 1 I-70 Mainline Locations Requiring Geotextile - CDOT Review - Draft Fdn. Report
G1.63.30-1100	Area 1 I-70 Mainline Locations Requiring Geotextile - Comment Resolution Meeting (Optional)	1	1	11-Jan-18	11-Jan-18	77	II. Area 1 I-70 Mainline Locations Requiring Geotextile - Comment Resolution Meeting (Optional)
G1.63.30-1110	Area 1 I-70 Mainline Locations Requiring Geotextile - Address CD OT Comments	5	5	12-Jan-18	18-Jan-18	77	II Area 1 1-70 Mainline Locations Requiring Geotextile - Address CDOT Comments
G1.63.30-1120	Area 1 I-70 Mainline Locations Requiring Geotextile - Finalize Geotextile Report	5	5	19-Jan-18	25-Jan-18	77	II : Area:1,1-70 Mainline Locations Requiring Geotextile - Finalize Geotextile Report
G1.63.30-1150	Area 1 I-70 Mainline Locations Requiring Geotextile - QC / CJV / Interdiscipline	5	5	26-Jan-18	01-Feb-18	77	II : Area 1: I-70:Maintine Locations Requiring Geotextile - QC / CJV / Interdiscipline
G1.63.30-1160	Area 1 I-70 Mainline Locations Requiring Geotextile - Submit Final Geotextile	0	0		01-Feb-18	77	♦ Area 1 I-70 Maintine Locations Requiring Geotextile - Submit Final Geotextile Report to CJV
G1.63.30-1170	Report to CJV Area 1 I-70 Mainline Locations Requiring Geotextile - CJV Document Processing	5	5	02-Feb-18	08-Feb-18	77	1 Area 1 I-70 Mainline Locations Requiring Geotextile - CJV Document Processing
■ G1.63.30-1180	Area 1 I-70 Mainline Locations Requiring Geotextile - Submit Final Geotextile	0	0		08-Feb-18	77	♦ Area 1 I-70 Mainline Locations Requiring Geotextile - Submit Final Geotextile Report to CDOT
G1.63.30-1190	Report to CDOT Area 1 I-70 Mainline Locations Requiring Geotextile - CDOT Review /	10	10	09-Feb-18	22-Feb-18	77	Area 1:1-70 Mainline Locations Requiring Geotextile - CDOT Review / Acceptance
Drainage	Acceptance	383	383	25-Sep-17	28-Mar-19	114	
Area 1 - Drainage - Pump S	tation	227	227	07-May-18	28-Mar-19	114	
	Station Concept Plan Package	58	58	07-May-18	27-Jul-18	182	
D1.60.01-1000	Pump Station - Drainage Concept Report - 30% Corridor Wide	48	48	07-May-18	13-Jul-18	114	Pump Station - Drainage Concept Report - 30% Corridor Wide
■ D1.60.01-1010	Pump Station - Preliminary 30% Plan Package	20	20	07-May-18	04-Jun-18	114	☐ Pump Station - Préliminary 30% Plan Package
D1.60.01-1010	Pump Station - QC / CJV / Interdiscipline	5	5	07-May-16 05-Jun-18	11-Jun-18	114	I Pump Station - QC / CJV//Interdiscipline
D1.60.01-1050	Pump Station - Finalize	3	3	12-Jun-18	14-Jun-18	114	
D1.60.01-1060	Pump Station - Drainage Concept Report (30% Level) Plan Package Submittal	0	0	12-3011-10	14-Jun-18	114	Pump Station - Drainage Concept Report (30% Level) Plan Package Submittal Drainage Concept Report (30% Level) Plan Package Submittal
D1.60.01-1060	Fullip Station - Drainage Concept Neport (50% Level) Flan Fackage Submittal	0			14-Juli-10	114	▼ Funip dation - Drainage Concept neport (30 % Level) Plain Fackage Submittal
■ D1.60.01-1070	Pump Station - CJV Document Processing	5	5	15-Jun-18	21-Jun-18	114	II: Pump Station - CJV Document Processing
D1.60.01-1080	Pump Station - Submit Preliminary (30% Level) Plan Package to CDOT	0	0		21-Jun-18	114	◆ Pump Station - Submit Preliminary (30% Level) Plan Package to CDOT
D1.60.01-1090	Pump Station - CDOT Review - Concept	15	15	22-Jun-18	13-Jul-18	114	☐ Pump Station - CDOT Review - Concept
D1.60.01-1100	Pump Station - Comment Resolution Meeting (Optional)	1	1	13-Jul-18	13-Jul-18	114	I Pump Station - Comment Resolution Meeting (Optional)
D1.60.01-1110	Pump Station - Incorporate / Disposition CDOT Comments	10	10	16-Jul-18	27-Jul-18	182	Pump Station - Incorporate / Disposition CDOT Comments
	Station Preliminary (30% Level) Plan Package	53	53	16-Jul-18	27-Sep-18	114	
D1.60.10-1000	Pump Station - 30% Design	53	53	16-Jul-18	27-Sep-18	114	Pump Station:- 30% Design
■ D1.60.10-1010	Pump Station - Preliminary 30% Plan Package	15	15	16-Jul-18	03-Aug-18	114	☐ Pump Station: Preliminary 30% Plan Package
■ D1.60.10-1020	Pump Station - QC / CJV / Interdiscipline	5	5	06-Aug-18	10-Aug-18	114	Pump:Station - QC / CJV / Interdiscipline
■ D1.60.10-1050	Pump Station - Finalize	13	13	13-Aug-18	29-Aug-18	114	🗓 Pump Station - Finalize
D1.60.10-1060	Pump Station - Preliminary (30% Level)Plan Package Submittal	0	0	-	29-Aug-18	114	. Ф. Ритр Station:- Preliminary (30% Level) Plan Package Sübmittal
D1.60.10-1070	Pump Station - CJV Document Processing	5	5	30-Aug-18	06-Sep-18	114	Pump Station - CJV Document;Processing
D1.60.10-1080	Pump Station - Submit Preliminary (30% Level) Plan Package to CDOT	0	0		06-Sep-18	114	◆ Pump Station - Submit Preliminary (30% Level)Plan Package to CDOT
■ D1.60.10-1090	Pump Station - CDOT 30% Review	15	15	07-Sep-18	27-Sep-18	114	□ Pump Station:- CDO:T 30% Review
D1.60.10-1100	Pump Station - Comment Resolution Meeting (Optional)	1	1	27-Sep-18	27-Sep-18	114	I Pump Station - Comment Resolution Meeting (Optional)
Area 1 - Drainage - Pump	Station Final (100% Level) Plan Package	82	82	28-Sep-18	25-Jan-19	114	
■ D1.60.20-1000	Pump Station - 100% Design	82	82	28-Sep-18	25-Jan-19	114	Piump Station - 100% Design
■ D1.60.20-1010	Pump Station - Final Geotechnical Report	10	10	28-Sep-18	11-Oct-18	129	D: Pump: Station -: Final Geotechnical Report
D1.60.20-1020	Pump Station - Prepare 100 Design	25	25	28-Sep-18	01-Nov-18	114	Pump Station: - Prepare 100 Design
D1.60.20-1030	Pump Station - Drawing Production (CADD)	20	20	05-Oct-18	01-Nov-18	114	□ Pump Station - Drawing Production (CADD)
D1.60.20-1040	Pump Station - Internal 60% Design Package	0	0		01-Nov-18	114	. Pump Station - Internal 60% Design Package
D1.60.20-1050	Pump Station - Independent Design Check	15	15	02-Nov-18	26-Nov-18	114	☐ Pump Station - Independent Design Check
D1.60.20-1060	Pump Station - Design Revisions	15	15	12-Nov-18	04-Dec-18	114	.□ Pump Station: Design Revisions:
D1.60.20-1070	Pump Station - Drawing Revisions (CADD)	15	15	12-Nov-18	04-Dec-18	114	: Pump Station: Drawing Revisions (CADD)
D1.60.20-1080	Pump Station - Special Provisions	10	10	19-Nov-18	04-Dec-18	114	☐ Pump Station - Special Provisions
D1.60.20-1090	Pump Station - Comment Resolution Meeting	1 -	1 -	27-Nov-18	27-Nov-18	114	Pump Station - Comment Resolution Meeting
D1.60.20-1100	Pump Station - 100% Plan Package	5	5	05-Dec-18	11-Dec-18	114	I Pump Station - 100% Plan Package
D1.60.20-1110	Pump Station - Interdiscipline Review	5	5	12-Dec-18	18-Dec-18	114	:II: Pump \$tation - Interdiscipline Review:
D1.60.20-1140	Pump Station - Final Design	5	5	19-Dec-18	26-Dec-18	114	II: Pump Station - Final Design:

Actual Level of Effort Critical Remaining Work Actual Work Milestone

CENTRAL /U Page 45 of 399

TASK filter: All Activities





Display Disp			Activity Name	Orgl Dur	Rem Dur	Start	Finish	Total Float 2017	
Discription Providence Supering Control and United State Control State Security of the C		■ D1.60.20-1150	Pump Station - Submit Final (100% Level) Plan Package to CJV	0	0		26-Dec-18		
		■ D1 60 20-1160	Pump Station - C.IV Document Processing	5	5	27-Dec-18	03lan-19	114	Pump Station - C.IV Document Processing
District 100 Programme P			·		-	27 000 10			
Display Program Prog		■ D1 60 20 1180	Pump Station CDOT 1009/ Pavious	15	15	04 lan 19	24 lan 10	11.4	Pumo Station: CDOT 100% Pourous
Accidency Press Membrane Assemble Contraction (FIG)			·	1	1				
Disposition Programme Pr				49	49				<i>y,, y,, i>
0.100.00 100			•	49	49		28-Mar-19	114	Pump Station - Release for Construction (RFC)
U.000 Reg Pure State IN Concrete 0		■ D1.60.30-1010	Pump Station - Design/Drawings Revisions	10	10	21-Jan-19	01-Feb-19	114	Pump Station: - Design/Drawings Revisions
D. 10.00 Purp States Co. Cor Vinerance Process 5 5 0.7 red 9 15 1 1 1 1 1 1 1 1		■ D1.60.30-1020	Pump Station - Update Special Provisions	5	5	28-Jan-19	01-Feb-19	114	l 'Rump Station:-:Update Special Provisions
D 10,000 - 10			·		-				
Display Disp					-				
D10030 TBBE					-	14-Feb-19			
Display Pure States Reason for Continuing (RC) States to Continu		■ D1.60.30-1080	Pump Station - Release for Construction (RFC) Submittal to C3V	0	U		20-Feb-19	114	→ Pump Station : Release for Construction; (RFC); Submittal to; CJV
□ D183 30-110		■ D1.60.30-1090	Pump Station - CJV Document Processing	5	5	21-Feb-19	27-Feb-19	114	Pump Station: CJV Document Processing
Display Dis		D1.60.30-1100	Pump Station - Release for Construction (RFC) Submittal to CDOT	0	0		27-Feb-19	114	♦ :Pump Station - Release for Construction (RFC) Submittal to CDOT
Display Dis									
0.162.00 1160 Purp States From 0.5 0.5 22 Mar 19 114 14 15 14 14 15 14 15 14 15 14 15 14 15 14 15 14 15 14 15 14 15 14 15 14 15 15			·	15	15			11-1-1	
Discription Pump Straton Field 5 5 20 Abstr 10 164			·	1	1	21-Mar-19			· · · · · · · · · · · · · · · · · · ·
April Pump States Field Documents Field			·		-	22-Mar-10			· · · · · · · · · · · · · · · · · · ·
Amail 1-76 and CDOT Rodways Dalmage Final (10% Level) Plan Package 124 124 65-best 7 (7% Lycs) 8 266 125 1		— [—] ———	·		-	22-IVIAI-13			
Anst 1-Pro and CDDT Reviews Demange Final (100% Level) Plane Package 124 124 65 Dec 17 26 May 18 65			'	-	-	05-Dec-17			₹ is plain to Citation in the Citation in the Citation in Citatio
D 1.00.20-01/010 Area 1 -170 x CDOT Rebuys Distringer - Preparte 100% Distringer Designing Distringer Designing Distringer Designing Distringer Distringe			·	124	124	05-Dec-17			
□ 10.820-1000 Area 1.70 & CDOT Raysy Drainage Security Provisions 20 20 0.1 Feb 18 05 □ Area 1.70 & CDOT Raysy Drainage Security Provisions 20 20 0.1 Feb 18 05 □ Area 1.70 & CDOT Raysy Drainage Security Provisions 20 20 0.1 Feb 18 05 □ Area 1.70 & CDOT Raysy Drainage - 100% Pure Provisions 20 20 0.1 Feb 18 05 □ Area 1.70 & CDOT Raysy Drainage - 100% Pure Provisions 20 20 0.1 Feb 18 05 □ Area 1.70 & CDOT Raysy Drainage - 100% Pure Provisions 20 20 0.1 Feb 18 05 □ Area 1.70 & CDOT Raysy Drainage - 100% Pure Provisions 20 20 0.1 Feb 18 05 □ Area 1.70 & CDOT Raysy Drainage - 100% Pure Provisions 20 20 0.1 Feb 18 05 □ Area 1.70 & CDOT Raysy Drainage - 100% Pure Provisions 20 0.1 Feb 18 05 □ Area 1.70 & CDOT Raysy Drainage - 100% Pure Provisions 20 0.1 Feb 18 05 □ Area 1.70 & CDOT Raysy Drainage - 100% Pure Provisions 20 0.1 Feb 18 05 □ Area 1.70 & CDOT Raysy Drainage - 100% Pure Provisions 20 0.1 Feb 18 05 □ Area 1.70 & CDOT Raysy Drainage - 100% Pure Provisions 20 0.1 Feb 18 05 □ Area 1.70 & CDOT Raysy Drainage - 100% Pure Provisions 20 0.1 Feb 18 05 □ Area 1.70 & CDOT Raysy Drainage - 100% Pure Provisions 20 0.1 Feb 18 05 □ Area 1.70 & CDOT Raysy Drainage - 100% Pure Provisions 20 0.1 Feb 18 05 □ Area 1.70 & CDOT Raysy Drainage - 100% Pure Provisions 20 0.2 Feb 18 05 □ Area 1.70 & CDOT Raysy Drainage - 100% Pure Provisions 20 0.2 Feb 18 05 □ Area 1.70 & CDOT Raysy Drainage - 100% Pure Provisions 20 0.2 Feb 18 05 □ Area 1.70 & CDOT Raysy Drainage - 100% Pure Provisions 20 0.2 Feb 19 0.		D1.08.20-1000	Area 1 - I70 & CDOT Rdwys Drainage - 100% Design	124	124	05-Dec-17	30-May-18	65	Area 1:-170 & CDOT Rdwys Drainage -:100% Design
D 1.08.20-1030 Area 1-170 & CDOT Ridays Dranage - Special Provisions 20 20 01-Feb-18 53		D1.08.20-1010	Area 1 - I70 & CDOT Rdwys Drainage - Prepare 100% Drainage Design	60	60	05-Dec-17	28-Feb-18	53	: Area; 1: -:170; & CDOT Rowys Drainage: -: Prepare: 100% Drainage Design
D 1.08.20-1040 Area 1 - 70 & CDOT Rowys Drainage - 1000 - Flan Package D 1.08.20-1070 Area 1 - 70 & CDOT Rowys Drainage - 1000 - Flan Package D 1.08.20-1080 Area 1 - 70 & CDOT Rowys Drainage - Finalize 100% Design D 1.08.20-1080 Area 1 - 70 & CDOT Rowys Drainage - Finalize 100% Design D 1.08.20-1080 Area 1 - 70 & CDOT Rowys Drainage - Finalize 100% Design D 1.08.20-1080 Area 1 - 70 & CDOT Rowys Drainage - Finalize 100% Design D 1.08.20-1100 Area 1 - 70 & CDOT Rowys Drainage - Submit Final (100% Level Plan Package to CLN) D 1.08.20-1100 Area 1 - 70 & CDOT Rowys Drainage - Submit Final (100% Level Plan Package to CLN) D 1.08.20-1100 Area 1 - 70 & CDOT Rowys Drainage - Submit Final (100% Level Plan Package to CLN) D 1.08.20-1100 Area 1 - 70 & CDOT Rowys Drainage - DOT 100% Review D 1.08.20-1100 Area 1 - 70 & CDOT Rowys Drainage - DOT 100% Review D 1.08.20-1100 Area 1 - 70 & CDOT Rowys Drainage - Comment Resolution Meeting D 1.08.20-1100 Area 1 - 70 & CDOT Rowys Drainage - Comment Resolution Meeting D 1.08.20-1100 Area 1 - 70 & CDOT Rowys Drainage - Comment Resolution Meeting D 1.08.20-1100 Area 1 - 70 & CDOT Rowys Drainage - Comment Resolution Meeting D 1.08.20-1100 Area 1 - 70 & CDOT Rowys Drainage - Comment Resolution Meeting D 1.08.20-1100 Area 1 - 70 & CDOT Rowys Drainage - Comment Resolution Meeting D 1.08.20-1100 Area 1 - 70 & CDOT Rowys Drainage - Design/Drawings Revisions D 1.08.20-1100 Area 1 - 70 & CDOT Rowys Drainage - Design/Drawings Revisions D 1.08.20-1100 Area 1 - 70 & CDOT Rowys Drainage - Design/Drawings Revisions D 1.08.20-1100 Area 1 - 70 & CDOT Rowys Drainage - Design/Drawings Revisions D 1.08.20-1100 Area 1 - 70 & CDOT Rowys Drainage - Design/Drawings Revisions D 1.08.20-1100 Area 1 - 70 & CDOT Rowys Drainage - Design/Drawings Revisions D 1.08.20-1100 Area 1 - 70 & CDOT Rowys Drainage - Revision S 5 31-May-18 06-Jun-18 65 1 Area 1 - 70 & CDOT Rowys Drainage - Revision S 5 31-May-18 06-Jun-18 65 1 Area 1 - 70 & CDOT Rowys Drainage - Revision S 5 5 21-Jun-18 65 1 Area 1 - 70 & CDOT Rowys Draina		D1.08.20-1020	, , ,	60	60	05-Dec-17	28-Feb-18		
D 10.8 20 1070 Area 1 - 170 & CDDT Rowys Dranage - CD/ CD/ Interdiscipline 5 5 5 0.08 Mar 18 14 Mar 18 53 1 4 Area 1 170 & CDDT Rowys Dranage - Finalize 100% Design 5 5 5 2 + Apr 18 30 Apr 18 25 1 4 Area 1 - 170 & CDDT Rowys Dranage - Sharth Final (100% Level Plan 0 0 0 0 0 0 0 0 0 0 0 0 0 0 0 0 0 0 0					-				
D 1.08 20-1080 Area 1-170 & CDOT Rowys Drainage - Finsibre 100% Design 5 5 24-Apr-18 30-Apr-18 25			· · · ·		-				
D 1.88.20-1090									
D 1.08 20-1100 Area 1 - 170 & CDOT Ridwys Drainage - C./V Document Processing 5 5 0 1-May-18 05			Area 1 - I70 & CDOT Rdwys Drainage - Submit Final (100% Level) Plan	-	-	24-Apr-16			
Package to COOT Package to COOT Package to COOT 100% Review 15 15 08-May-18 29-May-18 65		■ D1.08.20-1100	Area 1 - I70 & CDOT Rdwys Drainage - CJV Document Processing	5	5	01-May-18	07-May-18	65	II Area 1 - I70 & CDOT Rdwys Drainage - CJV Document Processing
□ D1.08.20-1130		■ D1.08.20-1110		0	0		07-May-18	65	♦ Area 1 - I70 & CDOT Rdwys Drainage - Submit Final (100% Level) Plan Package to CDOT
Area 1 - 170 & CDOT Robuys Drainage - Release for Construction (RFC) 61 61 23-May-18 17-Aug-18 268		■ D1.08.20-1120	, ,	15	15	08-May-18	29-May-18		☐ 'Area'1'-'170'& CDOT Rdwys Drainage -'CDOT' 100% Review
Area 1 - 170 at CDOT Roadways Drainage Release for Construction (RFC) 61 61 23-May-18 17-Aug-18 268 D1.08.30-1000 Area 1 - 170 at CDOT Rdwys Drainage - Release for Construction (RFC) 61 61 23-May-18 17-Aug-18 268 D1.08.30-1010 Area 1 - 170 at CDOT Rdwys Drainage - Design/Drawings Revisions 10 10 23-May-18 06-Jun-18 65 D1.08.30-1020 Area 1 - 170 at CDOT Rdwys Drainage - Update Special Provisions 5 5 31-May-18 06-Jun-18 65 D1.08.30-1030 Area 1 - 170 at CDOT Rdwys Drainage - RFC Documents 10 10 07-Jun-18 20-Jun-18 65 D1.08.30-1030 Area 1 - 170 at CDOT Rdwys Drainage - RFC Documents 10 10 07-Jun-18 20-Jun-18 65 D1.08.30-1070 Area 1 - 170 at CDOT Rdwys Drainage - Finalize RFC Package 10 10 28-Jun-18 12-Jul-18 65 D1.08.30-1080 Area 1 - 170 at CDOT Rdwys Drainage - Release for Construction (RFC) 0 0 12-Jul-18 65 D1.08.30-1090 Area 1 - 170 at CDOT Rdwys Drainage - Release for Construction (RFC) 0 0 19-Jul-18 65 D1.08.30-1100 Area 1 - 170 at CDOT Rdwys Drainage - CJV Document Processing 5 5 13-Jul-18 19-Jul-18 65 D1.08.30-1100 Area 1 - 170 at CDOT Rdwys Drainage - CJV Document Processing 5 5 13-Jul-18 19-Jul-18 65 D1.08.30-1100 Area 1 - 170 at CDOT Rdwys Drainage - Release for Construction (RFC) Submittal to CJV 19-Jul-18		D1.08.20-1130		1	1	30-May-18	30-May-18	65	[Area 1:-170 & CDOT Rdwys Drainage - Comment Resolution Meeting (Mandatory)
D1.08.30-1000 Area 1 - 170 & CDOT Rdwys Drainage - Release for Construction (RFC) 61 61 23-May-18 17-Aug-18 268		Area 1 - I-70 and CDOT	·	61	61	23-May-18	17-Aug-18	268	
□ D1.08.30-1020 Area 1 - 170 & CDOT Rdwys Drainage - Update Special Provisions 5 5 31-May-18 06-Jun-18 65 □ D1.08.30-1030 Area 1 - 170 & CDOT Rdwys Drainage - RFC Documents 10 10 07-Jun-18 20-Jun-18 65 □ D1.08.30-1060 Area 1 - 170 & CDOT Rdwys Drainage - RFC Documents 5 5 21-Jun-18 27-Jun-18 65 □ D1.08.30-1070 Area 1 - 170 & CDOT Rdwys Drainage - Finalize RFC Package 10 10 28-Jun-18 12-Jul-18 65 □ D1.08.30-1080 Area 1 - 170 & CDOT Rdwys Drainage - Release for Construction (RFC) Submittal to CJV □ D1.08.30-1090 Area 1 - 170 & CDOT Rdwys Drainage - CJV Document Processing 5 5 13-Jul-18 65 □ D1.08.30-1100 Area 1 - 170 & CDOT Rdwys Drainage - Release for Construction (RFC) Submittal to CDV □ D1.08.30-1100 Area 1 - 170 & CDOT Rdwys Drainage - Release for Construction (RFC) Submittal to CDV □ D1.08.30-1100 Area 1 - 170 & CDOT Rdwys Drainage - Release for Construction (RFC) Submittal to CDV □ D1.08.30-1100 Area 1 - 170 & CDOT Rdwys Drainage - Release for Construction (RFC) Submittal to CDOT				61	61				Area 1 - I70 & CDOT Rdwys Drainage - Release for Construction (RFC)
□ D1.08.30-1030		■ D1.08.30-1010	Area 1 - I70 & CDOT Rdwys Drainage - Design/Drawings Revisions	10	10	23-May-18	06-Jun-18	65	🗓 Area 1 - 170 & CDOT Rowys Drainage - Design/Drawings Revisions
D1.08.30-1060 Area 1 - I70 & CDOT Rdwys Drainage - QC / CJV / Interdiscipline 5 5 21-Jun-18 27-Jun-18 65		■ D1.08.30-1020	Area 1 - I70 & CDOT Rdwys Drainage - Update Special Provisions	5	5	31-May-18	06-Jun-18	65	I Area 1 - I70 & CDOT Rowys Drainage - Update Special Provisions
D1.08.30-1060 Area 1 - I70 & CDOT Rdwys Drainage - QC / CJV / Interdiscipline 5 5 21-Jun-18 27-Jun-18 65		■ D1.08.30-1030	Area 1 - I70 & CDOT Rdwys Drainage - RFC Documents	10	10	07-Jun-18	20-Jun-18	65	📵 Area 1 - 170 & CDOT Rowys Drainage - RFC Documents
D1.08.30-1080 Area 1 - I70 & CDOT Rdwys Drainage - Release for Construction (RFC) 0 0 12-Jul-18 65		D1.08.30-1060	Area 1 - I70 & CDOT Rdwys Drainage - QC / CJV / Interdiscipline	5	5	21-Jun-18	27-Jun-18	65	
Submittal to CJV D1.08.30-1090 Area 1 - I70 & CDOT Rdwys Drainage - CJV Document Processing 5 5 13-Jul-18 19-Jul-18 65 D1.08.30-1100 Area 1 - I70 & CDOT Rdwys Drainage - Release for Construction (RFC) Submittal to CDOT The processing 5 5 13-Jul-18 19-Jul-18 65 Area 1 - I70 & CDOT Rdwys Drainage - Release for Construction (RFC) Submittal to CDOT The processing 5 5 13-Jul-18 65 The processing 5 5 13-Jul-18 65 The processing 5 5 13-Jul-18 65 The processing 5 5 13-Jul-18 65 The processing 5 5 13-Jul-18 65 The processing 6 5 13-Jul-18 65			, ,			28-Jun-18			
D1.08.30-1100 Area 1 - I70 & CDOT Rdwys Drainage - Release for Construction (RFC) 0 0 19-Jul-18 65 Area 1 - I70 & CDOT Rdwys Drainage - Release for Construction (RFC); Submittal to CDOT			Submittal to CJV		5	12 hd 10			
Submittal to CDOT			, ,		0	10-Jul-10			
			Submittal to CDOT		_	20-Jul-18			
	Actual Le	evel of Effort	Critical Remaining Work						
Actual Level of Effort Critical Remaining Work CENTRAL 70 Control 70 Control 70	Actual W	Vork •	◆ Milestone						Front Range Mobility Group
Actual Work Actual Work Page 46 of 399 Page 46 of 399			ſ	LVGK	TILTORY ALL	a oth ation		1	B // a la cluster / / 2 k a cura

	Activity Name	Orgi Dur	Rem Dur	Start	Finish	Total Float 20	017 2018 2019 2020 2021 2022 2023
D1.08.30-1120	Area 1 - I70 & CDOT Rdwys Drainage - Comment Resolution Meeting	1	1	10-Aug-18	10-Aug-18	268	I Area 1 - I70 & CDOT Rdwys;Drainage - Comment Resplution Meeting
D1.08.30-1130	Area 1 - I70 & CDOT Rdwys Drainage - Acceptance	0	0		10-Aug-18	268	◆: Area 1 - I70 & CDOT Rdwys; Drainage + Acceptance
D1.08.30-1140	Area 1 - I70 & CDOT Rdwys Drainage - Final	5	5	13-Aug-18		268	Area 1 - 170 & CDOT: Rdwys Drainage - Final
D1.08.30-1150	Area 1 - I70 & CDOT Rdwys Drainage - RFC Documents to Field	0	0	10 / tag 10	17-Aug-18	268	♦ Area 1 - I70 & CDOT Rdwys Drainage - RFC Documents to Field
Area 1 - Local Streets Drain	nago	180	180	05-Dec-17	17-Aug-18	65	
	rainage Final (100% Level) Plan Package	124	124	05-Dec-17	30-May-18	77	
D1.10.20-1000	Area 1 - Local Streets Drainage - 100% Design	124	124	05-Dec-17	30-May-18	77	Area; 1: -Local Streets Drainage - 100% Design
D1.10.20-1000	Area 1 - Local Streets Drainage - 100% Design Area 1 - Local Streets Drainage - Prepare 100% Drainage Design	60	60	05-Dec-17 05-Dec-17	28-Feb-18	53	Area; 1: -Local Streets Drainage - Prepare; 100% Drainage Design
D1.10.20-1020	Area 1 - Local Streets Drainage - Drawing Production (CADD)	60	60	05-Dec-17	28-Feb-18	63	:Area;1;-;Local Streets Drainage - Drawing Production (CADD)
■ D1.10.20-1030	Area 1 - Local Streets Drainage - Special Provisions	20	20	01-Feb-18	28-Feb-18	53	☐ :Area;1:-:Local Streets Drainage -: Special Provisions
D1.10.20-1040	Area 1 - Local Streets Drainage - 100% Plan Package	5	5	01-Mar-18	07-Mar-18	53	I Area 1 - Local Streets Drainage - 100% Plan Package
■ D1.10.20-1070	Area 1 - Local Streets Drainage - QC / CJV / Interdiscipline	5	5	08-Mar-18	14-Mar-18	53	: II Area 1 - Local Streets Drainage - QC / CJV / Interdiscipline
D1.10.20-1080	Area 1 - Local Streets Drainage - Finalize 100% Design	5	5	24-Apr-18	30-Apr-18	25	🚺 Area 1: Local Streets Drainage - Finalize 100% Design
D1.10.20-1090	Area 1 - Local Streets Drainage - Submit Final (100% Level) Plan Package to CJV	0	0		30-Apr-18	77	. ♦ Area 1 - Local Streets Drainage - Submit Final (100% Level) Plan Package to CJV
D1.10.20-1100	Area 1 - Local Streets Drainage - CJV Document Processing	5	5	01-May-18	07-May-18	77	II Area 1 - Local Streets Drainage - CJV Document Processing
D1.10.20-1110	Area 1 - Local Streets Drainage - Submit Final (100% Level) Plan Package to	0	0	or may ro	07-May-18	77	• Area 1 - Local Streets Drainage - Submit Final (100% Level) Plan Package to CDOT
B1.10.20 1110	CDOT				or way to	''	The state of the s
■ D1.10.20-1120	Area 1 - Local Streets Drainage - CDOT 100% Review	15	15	08-May-18	29-May-18	77	, ☐ ;Area;1;-;Local Streets Drainage -;CDOT; 100%;Review
D1.10.20-1130	Area 1 - Local Streets Drainage - Comment Resolution Meeting (Mandatory)	1	1	30-May-18		77	l Area; 1;-:Local Streets Drainage -: Comment; Resolution Meeting (Mandatory)
Aron 1 Local Streets D	rainage Release for Construction (RFC)	61	61	23-May-18	17-Aug-18	65	
D1.10.30-1000	Area 1 - Local Streets Drainage - Release for Construction (RFC)	61	61	23-May-18	-	65	Area 1 - Locali Streets Drainage - Release for Construction (RFC)
D1.10.30-1010	Area 1 - Local Streets Drainage - Design/Drawings Revisions	10	10	23-May-18	06-Jun-18	77	□ : Arėa 1 - Local Streets:Drainagė - Desigh/Drawings Revisions
				_			
D1.10.30-1020	Area 1 - Local Streets Drainage - Update Special Provisions	5	5	31-May-18	06-Jun-18	77	Area 1 - Local Streets Drainage - Update Special Provisions
D1.10.30-1030	Area 1 - Local Streets Drainage - RFC Documents	3	3	07-Jun-18	11-Jun-18	77	1 Area 1 - Local Streets Drainage - RFC Documents
■ D1.10.30-1060	Area 1 - Local Streets Drainage - QC / CJV / Interdiscipline	5	5	12-Jun-18	18-Jun-18	77	II. Area 1 - Local Streets Drainage - QC / СЛУ / Interdiscipline
□ D1.10.30-1070	Area 1 - Local Streets Drainage - Finalize RFC Package	5	5	19-Jun-18	25-Jun-18	77	: II: 'Area:1':- Local Streets Drainage;-:Finalize RFC Package;
D1.10.30-1080	Area 1 - Local Streets Drainage - Release for Construction (RFC) Submittal to CJV	0	0		25-Jun-18	77	: ♦ Area 1 - Local Streets Drainage:-:Release for Construction (RFC) Submittal to CJV
D1.10.30-1090	Area 1 - Local Streets Drainage - CJV Document Processing	5	5	26-Jun-18	02-Jul-18	77	l :Area:1:-:Local Streets Drainage -: CJV:Document Processing
D1.10.30-1100	Area 1 - Local Streets Drainage - Release for Construction (RFC) Submittal to CDOT	0	0		02-Jul-18	77	. ♦ Area 1Local Street's Drainage - Release for Construction (RFC) Submittal to CDOT
D1.10.30-1110	Area 1 - Local Streets Drainage - CDOT RFC Review	15	15	20-Jul-18	09-Aug-18	65	☐ Area 1 - Local Streets Drainage - CDOT RFC Review
D1.10.30-1120	Area 1 - Local Streets Drainage - Comment Resolution Meeting	1	1	10-Aug-18		65	Il Area 1 - Local Streets Drainage - Comment Resolution Meeting
■ D1.10.30-1130	Area 1 - Local Streets Drainage - Acceptance	0	0		10-Aug-18	65	♦ Area 1 - Local Streets Drainage - Acceptance
D1.10.30-1140	Area 1 - Local Streets Drainage - Final	5	5	13-Aug-18	17-Aug-18	65	I Area 1 - Local Streets Drainage - Final
D1.10.30-1150	Area 1 - Local Streets Drainage - RFC Documents to Field	0	0		17-Aug-18	65	◆ Area 1 - Local:Streets Drainage - RFC Documents to Field:
Area 1 - Interim Drainage F	Report	106	106	03-Nov-17	05-Apr-18	100	
Area 1 - Interim Drainag	e Report - 100% Submittal	106	106	03-Nov-17	05-Apr-18	100	
D1.01.20.1000	Area 1 - Interim Drainage Report - Area 1 - Interim Drainage Report 100%	106	106	03-Nov-17	05-Apr-18	100	Area 1 - Interim Drainage Report - Area 1 - Interim Drainage Report 1 00% Submittal
D1.01.20.1010	Submittal Area 1 - Interim Drainage Report - Prepare 100% Interim Drainage Report	20	20	03-Nov-17	04-Dec-17	100	🔲 Aréa 1 - Interim Drainage Report - Prepare 100% Interim Drainage Report
= D4 04 00 4000	Avoc 1. Interim Drainon- Depart. CO / O N// Live Part Pro-	-		05 Dec 47	44 Dec 47	100	
D1.01.20.1020	Area 1 - Interim Drainage Report - QC / CJV / Interdiscipline	5	5	05-Dec-17	11-Dec-17	100	I Area 1 - Interim Drainage Report - QC/CUV / Interdiscipline
D1.01.20.1050	Area 1 - Interim Drainage Report - Finalize	3	3	12-Dec-17	14-Dec-17	100	I. Area 1 - Interim Drainage Report - Finalize
D1.01.20.1060	Area 1 - Interim Drainage Report - Draft Drainage Report Submittal	0	0		14-Dec-17	100	♦ Area 1 - Interim Drainage Report - Draft Drainage Report Submittal
■ D1.01.20.1070	Area 1 - Interim Drainage Report - CJV Document Processing	5	5	15-Dec-17	21-Dec-17	100	■ Area :1 - Interim Drainage Report - CJV Document Processing
■ D1.01.20.1080	Area 1 - Interim Drainage Report - Submit Draft 100% Interim Drainage Report to CDOT / COD	0	0		21-Dec-17	100	♦ Area 1 - Interim Drainage Report - Submit Draft 100% Interim Drainage Report to CDOT:/ COD
■ D1.01.20.1090	Area 1 - Interim Drainage Report - CDOT / COD Review - 100%	15	15	22-Dec-17	15-Jan-18	100	□: Area 1 - Interim Drainage Report:-CDOT:/ COD Review - 100%
■ D1.01.20.1100	Area 1 - Interim Drainage Report - Comment Resolution Meeting (Optional)	1	1	15-Jan-18	15-Jan-18	100	I. Area 1 - Interim Drainage Report:-Comment:Resolution Meeting;(Optional);
	e Report - RFC Submittal	58	58	16-Jan-18	05-Apr-18	100	
Area 1 - Interim Drainag							
Area 1 - Interim Drainag	Remaining Work	^ -	ITO	A			A 5007 Countried 770
naining Level of Effort	<u> </u>	CEN	NTR	AL 70			Central 70
naining Level of Effort	Remaining Work Critical Remaining Work Milestone		NTR				Front Range Central 70



		Activity Name	Orgl Dur	Rem Dur	Start	Finish	Total Float 20	
	■ D1.01.30.1000	Area 1 - Interim Drainage Report - Incorporate Comments / Revise Interim Drainage Report	10	10	16-Jan-18	29-Jan-18	100	J S J J J J A J A J J J
	■ D1.01.30.1010	Area 1 - Interim Drainage Report - QC / CJV / Interdiscipline	5	5	30-Jan-18	05-Feb-18	100	II Area 1 - Interim Drainage Report - QC / CJV / Interdiscipline;
	D1.01.30.1040	Area 1 - Interim Drainage Report - Finalize	3	3	06-Feb-18	08-Feb-18	100	II. Area 1 + Interim Drainage Report:- Finalize
	D1.01.30.1050	Area 1 - Interim Drainage Report - Interim Drainage Report RFC Submittal	0	0		08-Feb-18	100	♦ Area 1 - Interim Dráinage Report - Interim Dráinage Report RFC Submittal
	D1.01.30.1060	Area 1 - Interim Drainage Report - CJV Document Processing	5	5	09-Feb-18	15-Feb-18	100	II. Area 1 - Interim Drainage-Report - CJV Document Processing
	D1.01.30.1070	Area 1 - Interim Drainage Report - Submit Draft Final Drainage Report to CDOT / COD	0	0		15-Feb-18	100	★ Area 1 - Interim Drainage Report - Submit Draft Final Drainage Report to CDOT/ COD
	■ D1.01.30.1080	Area 1 - Interim Drainage Report - CDOT / COD Review - RFC	15	15	16-Feb-18	08-Mar-18	100	☐ Aréa 1 - Interim Drainage Report - CDOT / COD Review - RFC
	D1.01.30.1090	Area 1 - Interim Drainage Report - Comment Resolution Meeting (Optional)	1	1	08-Mar-18	08-Mar-18	100	I Áréa 1 - Interim Dráinagé Réport - Comment Résolution Meeting (Optional)
	D1.01.30.1100	Area 1 - Interim Drainage Report - Incorporate Comments / Revise Interim Drainage Report (RFC)	5	5	09-Mar-18	15-Mar-18	100	ा Area 1 - Interim Drainage Report - Incorporate Comments / Revise Interim Drainage Report (RFC)
	D1.01.30.1110	Area 1 - Interim Drainage Report - Interim Drainage Report RFC Submittal	0	0		15-Mar-18	100	♦ Area 1 - Interim:Drainage Report - Interim Drainage Report:RFC Submittal • Area 1 - Interim:Drainage Report - Interim Drainage Report:RFC Submittal
	■ D1.01.30.1120	Area 1 - Interim Drainage Report - CJV Document Processing	5	5	16-Mar-18	22-Mar-18	100	II: Area 1 - Interim Drainage Report - CJV Document Processing
	D1.01.30.1130	Area 1 - Interim Drainage Report - Submit Interim Drainage Report (RFC) to CDOT / COD	0	0		22-Mar-18	100	◆ Area 1 - Interim Drainage:Report - Submit Interim Drainage Report (RFC) to CDOT / COD
	D1.01.30.1140	Area 1 - Interim Drainage Report - CDOT / COD Approval - Interim Drainage Report (RFC)	10	10	23-Mar-18	05-Apr-18	100	🔲 : Aréa 1 - Interim Drainage Report - CDOT / COD Approval - Interim Drainage Report (RFC)
	■ D1.01.30.1150	Area 1 - Interim Drainage Report - Interim Drainage Report (RFC) Approval	0	0		05-Apr-18	100	♦ Aréa 1 - Intefim Drainage Report - Intefim Drainage Report (RFC) Approval
	📥 Area 1 - Interim Water Qualit		113	113	25-Sep-17	06-Mar-18	112	
	Area 1 - Interim Water Qua		113	113	25-Sep-17	06-Mar-18	112	
	D1.02.20.1000	Area 1 - Interim Water Quality Report - Area 1 - Interim Water Quality Report 100% Submittal	113	113	25-Sep-17	06-Mar-18	112	Area 1 - Interim Water Quality Report - Area 1 - Interim Water Quality Report 100% Submittaf
	D1.02.20.1010	Area 1 - Interim Water Quality Report - Prepare 100% Interim Water Quality Report	20	20	25-Sep-17	20-Oct-17	54	□: Area 1 - Interim Water Quality Report - Prepare 100% Interim Water Quality Report:
	D1.02.20.1020	Area 1 - Interim Water Quality Report - QC / CJV / Interdiscipline	5	5	23-Oct-17	27-Oct-17	54	l Area;1:-: Interim Water Quality Report:-:QC /:QJV / Interdiscipline
	D1.02.20.1050 D1.02.20.1060	Area 1 - Interim Water Quality Report - Finalize Area 1 - Interim Water Quality Report - Draft Water Quality Report Submittal	0	0	30-Oct-17	01-Nov-17 01-Nov-17	54 54	l :Area 1:- Interim Water Quality:Report - Finalize ♦:Area 1:- Interim Water Quality:Report - Draft Water Quality Report Submittal
	D1.02.20.1070	Area 1 - Interim Water Quality Report - CJV Document Processing	5	5	02-Nov-17	08-Nov-17	112	II: Area 1 - Interim Water Quality Report - CJV Document Processing:
	D1.02.20.1080	Area 1 - Interim Water Quality Report - Submit Draft 100% Interim Water Quality Report to CDOT / COD	0	0		08-Nov-17	112	♦ Area 1 - Interim Water Quality Report - Submit Draft 100% Interim Water Quality Report to CDOT / COD
	■ D1.02.20.1090	Area 1 - Interim Water Quality Report - CDOT / COD Review - 100%	15	15	09-Nov-17	01-Dec-17	112	:□ Area 1 - Interim Water Quality:Report - CDQT://CQD Review:-1 00%
	D1.02.20.1100	Area 1 - Interim Water Quality Report - Comment Resolution Meeting (Optional)	1	1	01-Dec-17	01-Dec-17	112	I Area 1 - Interim Water Quality Report - Comment Resolution Meeting (Optional)
	Area 1 - Interim Water Qua	ality Report - RFC Submittal	65	65	04-Dec-17	06-Mar-18	112	
	■ D1.02.30.1000	Area 1 - Interim Water Quality Report - Incorporate Comments / Revise Interim Water Quality Report	10	10	04-Dec-17	15-Dec-17	112	1 Area 1 - Interim Water Quality Report - Incorporate Comments / Revise Interim Water Quality Report
	D1.02.30.1010	Area 1 - Interim Water Quality Report - QC / CJV / Interdiscipline	5	5	18-Dec-17	22-Dec-17	112	I. Area:1 - Interim Water Quality Report - QC:/CJV / Interdiscipline
	■ D1.02.30.1040	Area 1 - Interim Water Quality Report - Finalize	10	10	26-Dec-17	09-Jan-18	112	🗋 Area 1 - Interim Water Quality Report - Finalize
	D1.02.30.1050	Area 1 - Interim Water Quality Report - Interim Water Quality Report RFC Submittal	0	0		09-Jan-18	112	♦ Area 1 - Interim Water Quality Report - Interim Water Quality Report RFC Submittal
	D1.02.30.1060	Area 1 - Interim Water Quality Report - CJV Document Processing	5	5	10-Jan-18	16-Jan-18	112	Il Area 1 - Interim Water Quality Report - CJV Document Processing
	D1.02.30.1070	Area 1 - Interim Water Quality Report - Submit Draft Final Water Quality Report to CDOT / COD	0	0		16-Jan-18	112	Area 1 - Interim Water Quality Report - Submit Draft Final Water Quality Report to CDOT //COD
	D1.02.30.1080	Area 1 - Interim Water Quality Report - CDOT / COD Review - RFC	15	15	17-Jan-18	06-Feb-18	112	□ Area 1 - Interim Water Quality:Report - CDOT / COD Review - RFC
	D1.02.30.1090	Area 1 - Interim Water Quality Report - Comment Resolution Meeting (Optional)	1	1	06-Feb-18	06-Feb-18	112	ା Area 1 - Interim Water Quality Report - Comment Resolution Meeting (Optional)
	D1.02.30.1100	Area 1 - Interim Water Quality Report - Incorporate Comments / Revise Interim Water Quality Report (RFC)	5	5	07-Feb-18	13-Feb-18	112	II Area 1 - Interim Water Quality Report - Incorporate Comments/ Revise Interim Water Quality Report (RFC)
	D1.02.30.1110	Area 1 - Interim Water Quality Report - Interim Water Quality Report RFC Submittal	0	0		13-Feb-18	112	♦ Area 1 - Interim Water Quality Report - Interim Water Quality Report RFC Submittal
Rema	ining Level of Effort	Remaining Work		ITD	A			Central 70
Actual	Level of Effort	Critical Remaining Work	CEN	IIK	AL 70			
		Milestone		age 48 o				Front Range
	v		TASK	filter: All	Activities			Mobility Group



						Float 2		2018 2019 2020 2021 2022 2023
D1.02.30.1120	Area 1 - Interim Water Quality Report - CJV Document Processing	5	5	14-Feb-18	20-Feb-18	112		II: Area 1: Interim Water Quality Report: CJV Document Processing
D1.02.30.1130	Area 1 - Interim Water Quality Report - Submit Interim Water Quality Report	0	0		20-Feb-18	112		♦ Area 1 - Interim Water Quality Report - Submit; Interim Water Quality Report (RFC) to CDOT //CQD
■ D1.02.30.1140	(RFC) to CDOT / COD Area 1 - Interim Water Quality Report - CDOT / COD Approval - Interim Water	10	10	21-Feb-18	06-Mar-18	112		□ Area 1 - Interim Water Quality Report - CDQT / CQD Approval - Interim Water Quality Report (FFC)
	Quality Report (RFC)			2110010				
D1.02.30.1150	Area 1 - Interim Water Quality Report - Interim Water Quality Report (RFC) Approval	0	0		06-Mar-18	112		♦: Area 1 - Interim Water Quality:Report - Interim Water Quality Report;(RFC):Approval
rea 1 - Temporary Drainage		106	106	19-Feb-18	18-Jul-18	290	1-1-1-1-	
	ge Plans - Phase 1 - 100% Submittal	48	48	19-Feb-18	25-Apr-18	290		Area 11 - Temporary Drainade Plans - Phase 1. Stage 1. 100% Submittal
D1.11.20.1000	Area 1 - Temporary Drainage Plans - Phase 1, Stage 1 100% Submittal	48	20	19-Feb-18	25-Apr-18	290		
D1.11.20.1010	Area 1 - Temp Drainage Plans - Prepare 100% Temporary Drainage Plans - Phase 1, Stage 1	20	20	19-Feb-18	16-Mar-18	290		□ : Area 1 - Temp: Drainage Plans - Prépare 100% Temporary Drainage Plans - Phase 1; Stage 1:
■ D1.11.20.1020	Area 1 - Temp Drainage Plans - QC / CJV / Interdiscipline	5	5	19-Mar-18	23-Mar-18	290		II. Area 1 - Temp, Drainage Plans - QC / CJV / Interdiscipline
D1.11.20.1050	Area 1 - Temp Drainage Plans - Finalize	3	3	26-Mar-18	28-Mar-18	290		Il Area 1Temp Drainage Plans - Finatze
D 1.11.20.1060	Area 1 - Temp Drainage Plans - Temporary Drainage Plans - Phase 1, Stage 1 Submittal	0	0		28-Mar-18	290		♦ Area 1:-Temp Drainage Plans - Temporary Drainage Plans - Phase 1; Stage 1 Submittal
D1.11.20.1070	Area 1 - Temp Drainage Plans - CJV Document Processing	5	5	29-Mar-18	04-Apr-18	290		Il Area 1 Temp Drainage Plans - CJV Dooument Processing
D1.11.20.1080	Area 1 - Temp Drainage Plans - Submit Temporary Drainage Plans - Phase 1, Stage 1 to CDOT / COD	0	0		04-Apr-18	290		♦ Area 1 - Temp Drainage Plans - Submit Temporary Drainage Plans - Phase 1, Stage 1 to CDOT / COD
D1.11.20.1090	Area 1 - Phase 1 Temp Drainage Plans - CDOT / COD Review - 100%	15	15	05-Apr-18	25-Apr-18	290		☐ Area;1;-Phase:1 Temp Drainage:Plans;-; CDOT/; COD Review;-;100%
D 1.11.20.1100	Area 1 - Temp Drainage Plans - Comment Resolution Meeting (Optional)	1	1	25-Apr-18	25-Apr-18	290		t Area;1:-Temp Drainage:Plans - Comment Resolution Meeting (Optional)
Area 1 - Temporary Draina	ge Plans - Phase 1 - RFC Submittal	58	58	26-Apr-18	18-Jul-18	290		
D1.11.30.1010	Area 1 - Temp Drainage Plans - Area 1 - Temporary Drainage Plans - Phase 1, Stage 1 RFC Submittal	58	58	26-Apr-18	18-Jul-18	290		Arlea:1 - Temp: Drainage Plans -: Area:1: -: Temp drany Drainage: Plans -: Phase:1; Stage:1: RFC Submittal
D1.11.30.1000	Area 1 - Temp Drainage Plans - Incorporate Comments / Revise Temporary Drainage Plans - Phase 1, Stage 1	10	10	26-Apr-18	09-May-18	290		🗓 Area 1 - Temp Drainage Plans - Inborporate Comments://ReviseTemporary Drainage Plans - Phase 1, Stage 1
■ D1.11.30.1020	Area 1 - Temp Drainage Plans - QC / CJV / Interdiscipline	5	5	10-May-18	16-May-18	290		:II: Area 1 - Temp: Drainage Plans:-:QC /:CJV / Interdiscipline
D1.11.30.1050	Area 1 - Temp Drainage Plans - Finalize	3	3	17-May-18	21-May-18	290		
D1.11.30.1060	Area 1 - Temp Drainage Plans - Temporary Drainage Plans - Phase 1, Stage 1 RFC Submittal	0	0		21-May-18	290		◆ Area 1 - Temp Drainage Plans -Temporary Drainage Plans - Phase 1, Stage 1 RFC Submittal
■ D1.11.30.1070	Area 1 - Temp Drainage Plans - CJV Document Processing	5	5	22-May-18	29-May-18	290		IF Area 1-Temp Drainage Plans + CJVD ocument Processing
D1.11.30.1080	Area 1 - Temp Drainage Plans - Submit Temporary Drainage Plans - Phase 1, Stage 1 RFC to CDOT / COD	0	0		29-May-18	290		♦ Area 1:-Temp Drainage Plans - Submit Temporary Drainage Plans - Phase 1; Stage 1: RFC to CDOT / COD
■ D1.11.30.1090	Area 1 - Temp Drainage Plans - CDOT / COD Review - RFC	15	15	30-May-18	19-Jun-18	290		□: Area 1 - Temp Drainage Plans - GDOT: / COD Review - RFC
D1.11.30.1100	Area 1 - Temp Drainage Plans - Comment Resolution Meeting (Optional)	1	1	19-Jun-18	19-Jun-18	290		: : : : Il: Area 1 : Tempi Drainage Plans -: Comment; Resolution Meeting (Optional);
D 1.11.30.1110	Area 1 - Temp Drainage Plans - Incorporate Comments / Revise Temp Drainage Plans - Phase 1, Stage 1(RFC)	5	5	20-Jun-18	26-Jun-18	290		It Area:1:- Temp Drainage:Plans : Incorporate Comments / Revise Temp Drainage:Plans - Phase:1, Stage 1(RFC):
D1.11.30.1120	Area 1 - Temp Drainage Plans - Temporary Drainage Plans - Phase 1, Stage 1 RFC Submittal	0	0		26-Jun-18	290		♦ Area:1:- Temp Drainage:Plans - Temporary Drainage Plans - Phase 1, Stage:1:RFC Submittal
■ D1.11.30.1130	Area 1 - Temp Drainage Plans - CJV Document Processing	5	5	27-Jun-18	03-Jul-18	290		II Area 1:-:Temp Drainage Plans - CJV Dooument Processing:
D1.11.30.1140	Area 1 - Temp Drainage Plans - Submit Temporary Drainage Plans - Phase 1,	0	0	27 0011 10	03-Jul-18	290		◆: Area: 1: -: Temp Drainage Plans -: Submit: Temporary Drainage: Plans -: Phase: 1:, Stage: 1: (RFC) to CDOT: / COD:
	Stage 1 (RFC) to CDOT / COD	10	10	05.1.10				
D1.11.30.1150	Area 1 - Temp Drainage Plans - CDOT / COD Approval - Temporary Drainage Plans - Phase 1, Stage 1 (RFC)	10	10	05-Jul-18	18-Jul-18	290		1 Area 1 - Temp: Drainag e Plans - CDOT: / COD: Approval - Temporary: Drainage Plans: - Phase 1; Stage 1; (RFC)
D1.11.30.1160	Area 1 - Temp Drainage Plans - Area 1 Temporary Drainage Plans - Phase 1, Stage 1 (RFC) Approval	0	0		18-Jul-18	290		★ Area :1 - Temp: Drainage Plans -: Area:1: Temporary Drainage: Plans - Priase 1, :Stage :1 (RFC) Approval
rea 1 - Temporary Drainage		106	106	19-Feb-18	18-Jul-18	290		
Area 1 - Temporary Drainag D1.12.20-1000	ge Plans - Phase 2 - 100% Submittal Area 1 - Temp Drainage Plans - Area 1 - Temporary Drainage Plans - Phase 2 100% Submittal	48	48 48	19-Feb-18 19-Feb-18	25-Apr-18 25-Apr-18	290 290		Area 1 - Temp Drainage Plans - Area 1 - Temporary Drainage Plans - Phase 2 100% Submittal
D1.12.20-1010	Area 1 - Temp Drainage Plans - Prepare 100% Temporary Drainage Plans -	20	20	19-Feb-18	16-Mar-18	290		🔲 : Area 1 - Temp: Drainage Plans - Prepare 100% Temporary: Drainage Plans - Phase 2
— D1 10 00 1000	Phase 2	_	_	10 14 10	00.1410	000	 - - - -	
D1.12.20-1020	Area 1 - Temp Drainage Plans - QC / CJV / Interdiscipline	5	5	19-Mar-18	23-Mar-18	290		II: Area 1 - Temp Drainage Plans - QC / CJV / Interdiscipline
D1.12.20-1050	Area 1 - Temp Drainage Plans - Finalize Area 1 - Temp Drainage Plans - Temporary Drainage Plans - Phase 2 Submittal	0	0	26-Mar-18	28-Mar-18 28-Mar-18	290 290		li Area;1:-:Temp Drainage:Plans - Finatze; ♦ Area;1:-:Temp Drainage:Plans - Temporary Drainage Plans:- Phase 2 Submittal
D1.12.20-1060				00.8412				
D1.12.20-1070	Area 1 - Temp Drainage Plans - CJV Document Processing	5	5	29-Mar-18	04-Apr-18	290		Area 1: - Temp Drainage Plans - CJV Document Processing A Mad 1: Temp Drainage Plans - CJV Document Processing A Mad 1: Temp Drainage Plans - CJV Document Processing
D1.12.20-1080	Area 1 - Temp Drainage Plans - Submit Temporary Drainage Plans - Phase 2 to CDOT / COD	0	0		04-Apr-18	290		♦: Area 1: -: Temp Drainage Plans: - SubmitTemporary Drainage:Plans -: Phase 2 to CDOT:/ COD:

Orgl Dur Rem Dur Start Finish Total

Page 49 of 399 TASK filter: All Activities

Activity ID

Actual Work

◆ Milestone



	Activity Name	Orgi Dui	Rem Dur	Start	Finish	Float 2017	2018 2019 2020 2021 2022 2023
■ D1.12.20-1090	Area 1 - Phase 2 Temp Drainage Plans - CDOT / COD Review - 100%	15	15	05-Apr-18	25-Apr-18	290	G Area:1:-Phase 2:Temp Drainage:Plans + CDOT/:COD Review:-:100%
■ D1.12.20-1100	Area 1 - Temp Drainage Plans - Comment Resolution Meeting (Optional)	1	1	25-Apr-18	25-Apr-18	290	It: Area;1;-:Temp Drainage:Plans-; Comment Resolution Meeting (Optional)
	(3,7,7,7,7,7,7,7,7,7,7,7,7,7,7,7,7,7,7,7
	age Plans - Phase 2 - RFC Submittal	58	58	26-Apr-18	18-Jul-18	290	
■ D1.12.30-1000	Area 1 - Temp Drainage Plans - Area 1 - Temporary Drainage Plans - Phase 2 RFC Submittal	58	58	26-Apr-18	18-Jul-18	290	Area 1 - Tempi Drainage Plans -: Area: 1: -: Temporary Drainage: Plans + Phase 2 RFC Submittali
D1.12.30-1010	Area 1 - Temp Drainage Plans - Incorporate Comments / Revise Temporary Drainage Plans - Phase 2	10	10	26-Apr-18	09-May-18	290	II : Area 1 - Temp Drainage Plans - Incorporate Comments:/ Revise Temporary Drainage Plans - Phase 2
■ D1.12.30-1020	Area 1 - Temp Drainage Plans - QC / CJV / Interdiscipline	5	5	10-May-18	16-May-18	290	: II. Area 1 - Temp: Drainage Plans: - QC /: CJV / Interdiscipline
■ D1.12.30-1050	Area 1 - Temp Drainage Plans - Finalize	3	3	17-May-18	21-May-18	290	li Area 1 - Temp Drainage Plans - Finalize
D1.12.30-1060	Area 1 - Temp Drainage Plans - Temporary Drainage Plans - Phase 2 RFC Submittal	0	0		21-May-18	290	♦ Area 1 - Temp Drainage Plans - Temporary Drainage Plans - Phase 2 RFC Submittal
D1.12.30-1070	Area 1 - Temp Drainage Plans - CJV Document Processing	5	5	22-May-18	29-May-18	290	Il Area 1-Temp Drainage Plans - CJVD ocument Processing
■ D1.12.30-1080	Area 1 - Temp Drainage Plans - Submit Temporary Drainage Plans - Phase 2 RFC to CDOT / COD	0	0		29-May-18	290	♦ Area 1:- Temp Drainage Plans - Submit Temporary Drainage Plans - Phase 2:RFC to CDOT / COD
D1.12.30-1090	Area 1 - Temp Drainage Plans - CDOT / COD Review - RFC	15	15	30-May-18	19-Jun-18	290	🖫: Area 1 - Temp Drainage Plans -: CDOT: //COD: Review:- RFC
■ D1.12.30-1100	Area 1 - Temp Drainage Plans - Comment Resolution Meeting (Optional)	1	1	19-Jun-18	19-Jun-18	290	II: Area 1 : Temp Drainage Plans -: Comment Resolution Meeting (Optional):
D1.12.30-1110	Area 1 - Temp Drainage Plans - Incorporate Comments / Revise Temp Drainage Plans - Phase 2 (RFC)	5	5	20-Jun-18	26-Jun-18	290	Il: Area;1:- Temp Drainage;Plans - Incorporate Comments / Revise Temp Drainage;Plans - Phase;2 (RFC)
D1.12.30-1120	Area 1 - Temp Drainage Plans - Temporary Drainage Plans - Phase 2 RFC Submittal	0	0		26-Jun-18	290	♦ Area:1:- Temp Drainage:Plans - Temporary Drainage Plans - Phase 2 RFC Submittat
■ D1.12.30-1130	Area 1 - Temp Drainage Plans - CJV Document Processing	5	5	27-Jun-18	03-Jul-18	290	II Area 1; - Temp Drainage Plans - CJV Document Processing;
D1.12.30-1140	Area 1 - Temp Drainage Plans - Submit Temporary Drainage Plans - Phase 2 (RFC) to CDOT / COD	0	0	27 00.11 10	03-Jul-18	290	♦ Area 1 - Temp Drainage Plans - Submit Temporary Drainage Plans - Phase 2 (RFC) to CDDT / COD
D1.12.30-1150	Area 1 - Temp Drainage Plans - CDOT / COD Approval - Temporary Drainage Plans - Phase 2 (RFC)	10	10	05-Jul-18	18-Jul-18	290	1: Area :1 - Temp: Drainag e Plans -: CDOT: / COD: Approval - Temporaty: Drainage Plans: - Phase 2: (RFC):
D1.12.30-1160	Area 1 - Temp Drainage Plans - Area 1 Temporary Drainage Plans - Phase 2 (RFC) Approval	0	0		18-Jul-18	290	♦ Area 1 - Temp Drainage Plans - Aréa:1: Temporary Drainage Plans - Phase 2 (R FC) Approval
Roadway		274	274	28-Aug-17	26-Sep-18	155	
🔓 R1.10: Area 1, Roadway Plar	ns, I-70 and CDOT Roads	239	239	18-Oct-17	26-Sep-18	0	
R1.10: Area 1, I-70 and CD	OOT Roads - Final (100% Level) Plan	195	195	18-Oct-17	25-Jul-18	0	
R1.10.20-1000	Area 1, I-70 and CDOT Roads - 100% Design	195	195	18-Oct-17	25-Jul-18	0	Area:1; I-70; and CDOT Roads: 100% Design:
R1.10.20-1010	Area 1, I-70 and CDOT Roads - Typical Sections	60	60	18-Oct-17	15-Jan-18	25	Area 1, I-70 and CDOT Roads - Typical Sections
R1.10.20-1030	Area 1, I-70 and CDOT Roads - Drawing Production (CADD)	99	99	15-Nov-17	06-Apr-18	36	Area 1, 1-70 and CDOT Roads - Drawing Production (CADD)
R1.10.20-1020	Area 1, I-70 and CDOT Roads - Roadway Plans	60	60	01-Dec-17	26-Feb-18	25	Area:11, I-70:and CDOT Roads - Roadway Plans
R1.10.20-1060	Area 1, I-70 and CDOT Roads - Ramps and Intersections	60	60	16-Jan-18	09-Apr-18	25	Area 1, il-70 and CDOT Roads - Ramps and Intersections
R1.10.20-1070	Area 1, I-70 and CDOT Roads - Grading Plans	40	40	27-Feb-18	23-Apr-18	25	Area 1: 1-70 and CDOT Roads - Grading Plans
R1.10.20-1080	Area 1, I-70 and CDOT Roads - Special Provisions	20	20	27-Mar-18	23-Apr-18	25	☐; Area 1; I÷70 and CDOT Roads ÷ Special Provisions:
R1.10.20-1090	Area 1, I-70 and CDOT Roads - Wall Layout Plans	20	20	27-Mar-18	· ·	25	□ Area 1; I+70 and CDOT Roads + Wall Layout Plans
R1.10.20-1100	Area 1, I-70 and CDOT Roads - Details	20	20	27-Mar-18	23-Apr-18	25	□ Area 1; I-70 and CDOT Roads - Details
R1.10.20-1110	Area 1, I-70 and CDOT Roads - Specifications Area 1, I-70 and CDOT Roads - Testing and Inspection Program	20	20	27-Mar-18	23-Apr-18	25 25	□ Area 1: 1-70 and CDOT Roads - Specifications □ Area 1: 1-70 and CDOT Roads - Testles and legestion Breases
R1.10.20-1120	, , , , , , , , , , , , , , , , , , , ,	20	20	27-Mar-18	23-Apr-18		다. Area 1, I-70 and CDOT Roads - Testing and Inspection Program
R1.10.20-1130	Area 1, I-70 and CDOT Roads - Final Location of Guide Signs	0	0		09-Apr-18	35	♦ Area 1, 1-70 and CDOT Roads - Final Location of Guide Signs
R1.10.20-1140	Area 1, I-70 and CDOT Roads - Final Location of Retaininng Walls	0	0		23-Apr-18	25	:♦ Area :1; I:70 and CDOT Roads - Final Location of Retaininng Walls:
R1.10.20-1150	Area 1, I-70 and CDOT Roads - Final Location of Sound Walls	0	0		23-Apr-18	25	, Area 1, 1-70 and CΦΦT Roads - Final Location of Sound Walls
R1.10.20-1160	Area 1, I-70 and CDOT Roads - 100% Plan Package	5	5	24-Apr-18	30-Apr-18	25	l Area 1, F70 and CDOT Roads - 100% Plan Package
R1.10.20-1190	Area 1, I-70 and CDOT Roads - QC / CJV / Interdiscipline	5	5	01-May-18	07-May-18	25	II Area 1, I-70 and CDOT Roads - QQ / QJV / Interdiscipline
R1.10.20-1200	Area 1, I-70 and CDOT Roads - Finalize 100% Design	5	5	13-Jun-18	19-Jun-18	0	II: Area 1, I-70 and CDOT Roads - Finalize 100% Design:
R1.10.20-1210	Area 1, I-70 and CDOT Roads - Submit Final (100% Level) Plan Package to CJV	0	0		19-Jun-18	0	★ Area 1, I-70 and CDQT Roads - Submit Final (100% Level) Plan Package to CJV
R1.10.20-1220	Area 1, I-70 and CDOT Roads - CJV Document Processing	5	5	20-Jun-18	26-Jun-18	0	Il Area 1, I-70 and CDOT Roads - CJV Document Processing
R1.10.20-1230	Area 1, I-70 and CDOT Roads - Submit Final (100% Level) Plan Package to CDOT	0	0		02-Jul-18	0	♦ Aréa 1, I-70 and CDOT Roads - Submit Final (100% Level) Plan Package to CDOT
R1.10.20-1240	Area 1, I-70 and CDOT Roads - CDOT Review - 100%	15	15	03-Jul-18	24-Jul-18	0	☐ Area 1, I-70 and CDOT Roads - CDOT Review - 100%
R1.10.20-1250	Area 1, I-70 and CDOT Roads - Comment Resolution Meeting (Mandatory)	1	1	25-Jul-18	25-Jul-18	0	('Area:1, I-70: and CDOT Roads - Comment Resolution Meeting (Mandatory):
R1.10: Area 1, I-70 and CD	OOT Roads - Release for Construction (RFC)	49	49	19-Jul-18	26-Sep-18	0	

Actual Work ◆ Milestone

Page 50 of 399 TASK filter: All Activities





		Activity Name	Orgl Dur	Rem Dur	Start	Finish	Total Float 2017	2018 2019 2020 2021 2022 2023
	R1.10.30-1000	Area 1, I-70 and CDOT Roads - Release for Construction (RFC)	49	49	19-Jul-18	26-Sep-18	0	Area;1; i-70; and CDOT Roads - Release for Construction;(RFC);
	R1.10.30-1010	Area 1, I-70 and CDOT Roads - Design/Drawings Revisions	10	10	19-Jul-18	01 Aug 10		. ☐ Area 1, I-70 and CDOT:Roads:-Design/Drawings Revisions
	R1.10.30-1010	Area 1, 1-70 and CDOT Roads - Design/Drawings Revisions Area 1, 1-70 and CDOT Roads - Update Special Provisions	5	5	26-Jul-18	01-Aug-18 01-Aug-18	0	I Area 1, 1-70 and CDOT Roads Desgriph awings nevisions I Area 1, 1-70 and CDOT Roads Update Special Provisions
	R1.10.30-1020	Area 1, 1-70 and CDOT Roads - RFC Documents	3	3	02-Aug-18	06-Aug-18	0	Area 1, 1-70 and CDOT Roads: Special Rovisions
	R1.10.30-1030	Area 1, I-70 and CDOT Roads - Area Documents Area 1, I-70 and CDOT Roads - QC Support	5	5	02-Aug-18	13-Aug-18	0	I Area 1, I-70 and CDOT Roads - QC Support
	R1.10.30-1000	Area 1, 1-70 and CDOT Roads - GC Support Area 1, 1-70 and CDOT Roads - Finalize RFC Package	5	5	14-Aug-18	20-Aug-18		Area 1,1-70 and CDOT Roads - QC Support Area 1,1-70 and CDOT Roads - Finalize RFC Package
	R1.10.30-1070	Area 1, 1-70 and CDOT Roads - Finalize Arc Fackage Area 1, 1-70 and CDOT Roads - Release for Construction (RFC) Submittal to	0	0	14-Aug-16	20-Aug-18 20-Aug-18	0	Area 1, 1-70 and CDOT Roads - Finalize: Ar-O rackage ★ Area 1, 1-70 and CDOT Roads - Release for Construction (RFC) Submittal to CJV
	H1.10.30-1000	CJV	0	U		20-Aug-16	اااا	▼ Alea II, IT/D alid CDO I hoads thelease IDI Collistitation (http://pspbilitali.id.com
	R1.10.30-1090	Area 1, I-70 and CDOT Roads - CJV Document Processing	5	5	21-Aug-18	27-Aug-18	0	l Area:1. I-70 and CDOT Roads - CJV Document Processing
	R1.10.30-1100	Area 1, I-70 and CDOT Roads - Release for Construction (RFC) Submittal to	0	0	- 3	27-Aug-18	0	♦ Area:1, I-70 and CDOT Roads - Release for Construction (RFC); Submittal to CDOT
		CDOT				- 3		
	R1.10.30-1110	Area 1, I-70 and CDOT Roads - CDOT Review - RFC	15	15	28-Aug-18	18-Sep-18	0	☐: Area 1, 1, 1, 70 and CDOT Roads - CDOT Review: - RFC
	R1.10.30-1120	Area 1, I-70 and CDOT Roads - Comment Resolution Meeting	1	1	19-Sep-18	19-Sep-18	0	II Area 1, I-70 and CDOT Roads - Comment Resolution Meeting
	■ R1.10.30-1130	Area 1, I-70 and CDOT Roads - Acceptance	0	0		19-Sep-18	0	♦ Area 1,1-70 and CDOT Reads - Acceptance
	■ R1.10.30-1140	Area 1, I-70 and CDOT Roads - Final RFC Package	5	5	20-Sep-18	26-Sep-18	0	ll Area 1, 년제 and CDOT Roads - Final RFC Package
	■ R1.10.30-1150	Area 1, I-70 and CDOT Roads - RFC Documents to Field	0	0		26-Sep-18	0	♦ Area 1. I-70 and CDOT Roads - RFC Documents to Field
₽ R1	1.20: Area 1, Roadway Plans,	, Local Streets	239	239	18-Oct-17	26-Sep-18	155	
	R1.20: Area 1, Local Streets	s - Final (100% Level) Plan Package	195	195	18-Oct-17	25-Jul-18	199	
	R1.20.20-1000	Area 1, Local Streets - 100% Design	195	195	18-Oct-17	25-Jul-18	0	'Area'1, Local Streets'-100% Design
	R1.20.20-1010	Area 1, Local Streets - Typical Sections	60	60	18-Oct-17	15-Jan-18	25	Area 1,: Local Streets - Typical Sections
	■ R1.20.20-1020	Area 1, Local Streets - Drawing Production (CADD)	130	130	18-Oct-17	23-Apr-18	25	: Area:1, Local Streets:-:Drawing:Production (CADD)
	■ R1.20.20-1030	Area 1, Local Streets - Roadway Plans	60	60	01-Dec-17	26-Feb-18	25	Area:1, Local Streets - Roadway Plans
	■ R1.20.20-1040	Area 1, Local Streets - Ramps and Intersections	60	60	16-Jan-18	09-Apr-18	25	Area 1, Local Streets - Ramps and Intersections
	■ R1.20.20-1050	Area 1, Local Streets - Grading Plans	40	40	27-Feb-18	23-Apr-18	25	☐ Area 1, Local Streets - Grading Plans
	R1.20.20-1060	Area 1, Local Streets - Special Provisions	20	20	27-Mar-18	23-Apr-18	25	☐ Area 1, Local Streets:- Special Provisions
	R1.20.20-1070	Area 1, Local Streets - Wall Layout Plans	20	20	27-Mar-18	23-Apr-18	25	🔲 Area it Local Streets:- Wall Layput Plans
	R1.20.20-1080	Area 1, Local Streets - Details	20	20	27-Mar-18	23-Apr-18	25	□: Area:1, Local Streets:-:Details:
	R1.20.20-1090	Area 1, Local Streets - Specifications	20	20	27-Mar-18	23-Apr-18	25	☐ Area 1, Local Streets - Specifications
	R1.20.20-1100	Area 1, Local Streets - Testing and Inspection Program	20	20	27-Mar-18	23-Apr-18	25	🔲 Area 1, Local Streets - Testing and Inspection Program
	R1.20.20-1110	Area 1, Local Streets - Final Location of Guide Signs	0	0		09-Apr-18	274	◆ Area 1, Local Streets - Final Location of Guide Signs
	R1.20.20-1120	Area 1, Local Streets - Final Location of Retaining Walls	0	0		23-Apr-18	25	Area 1, Local Streets, Final Location of Retaining Walls
	R1.20.20-1130	Area 1, Local Streets - Final Location of Sound Walls	0	0		23-Apr-18	25	♦ 'Area 1. Local Streets:-:Final:Location:of Sound Walls:
	R1.20.20-1140	Area 1, Local Streets - 100% Plan Package	5	5	24-Apr-18	30-Apr-18	25	Area; 1, Local Streets - 100% Plan Package
	R1.20.20-1170	Area 1, Local Streets - QC / CJV / Interdiscipline	5	5	01-May-18	07-May-18	25	■ Area 1, Local Streets - QC / CJV / Interdiscipline
	R1.20.20-1180	Area 1, Local Streets - Finalize 100% Design	5	5	13-Jun-18	19-Jun-18	0	Area 1, Local Streets - Finalize 100% Design
	R1.20.20-1190	Area 1, Local Streets - Submit Final (100% Level) Plan Package to CJV	0	0		19-Jun-18	0	♦ Area 1, Local Streets - Submit Final (100% Level) Plan Package to CJV
	R 1.20.20-1200	Area 1, Local Streets - CJV Document Processing	5	5	20-Jun-18	26-Jun-18	0	II Area 1, Local Streets - CJV Document Processing
	R1.20.20-1210	Area 1, Local Streets - Submit Final (100% Level) Plan Package to CDOT	0	0		02-Jul-18	0	
	R1.20.20-1220	Area 1, Local Streets - CDOT Review - 100%	15	15	03-Jul-18	24-Jul-18	0	□: Area:1; Local Streets:- CDOT; Review + 100%
	R1.20.20-1230	Area 1, Local Streets - Comment Resolution Meeting (Mandatory)	1	1	25-Jul-18	25-Jul-18	0	l 'Area:1; Local Streets:-Comment Resolution Meeting (Mandatory)
	5400 4 4 4 400		10	40	40.1.40	00.0 40		
	<u> </u>	- Release for Construction (RFC)	49	49	19-Jul-18	26-Sep-18	0	
	R1.20.30-1000	Area 1, Local Streets - Release for Construction (RFC)	49	49	19-Jul-18	26-Sep-18	0	Area 1, Local Streets - Release for Construction (RFC)
	R1.20.30-1010	Area 1, Local Streets - Design/Drawings Revisions	10	10	19-Jul-18	01-Aug-18	0	Area 1, Local Streets - Design/Drawings Revisions
	R1.20.30-1020	Area 1, Local Streets - Update Special Provisions	5	5	26-Jul-18	01-Aug-18	0	Area 1, Local Streets - Update Special Provisions
	R1.20.30-1030	Area 1, Local Streets - RFC Documents	3	3	02-Aug-18	06-Aug-18	0	1 Area 1, Local Streets - RFC Documents
	R1.20.30-1060	Area 1, Local Streets - QC Support	5	5	07-Aug-18	13-Aug-18	0	·II Area 1, Local Streets - QC Support
	R1.20.30-1070	Area 1, Local Streets - Finalize RFC Package	5	5	14-Aug-18	20-Aug-18	0	II. Area 1, Local Streets - Finalize RFC Package
	R1.20.30-1080	Area 1, Local Streets - Release for Construction (RFC) Submittal to CJV	0	0		20-Aug-18	0	♦ Area 1, Local Streets - Release for Construction (RFC) Submittal to CJV
	■ R1.20.30-1090	Area 1, Local Streets - CJV Document Processing	5	5	21-Aug-18	27-Aug-18		Area:1, Local Streets - CJV Document Processing
	R1.20.30-1090	Area 1, Local Streets - CJV Document Processing Area 1, Local Streets - Release for Construction (RFC) Submittal to CDOT	0	0	21-Muy-10	27-Aug-18 27-Aug-18	0	tri Area : r. Łocal Streets - Gov Document, Processing : ♦ 'Area : 1; Local Streets - Release; for :Construction (RFC) Submittal; to CDOT
	111.20.30-1100	Area 1, Local Streets - nelease for Construction (NFC) Submitted to CDOT		U		21-Aug-10	ااا	Talease in Colonia (Colonia Colonia C
	R1.20.30-1110	Area 1, Local Streets - CDOT Review - RFC	15	15	28-Aug-18	18-Sep-18		□; Area 1, Local Streets:- CDOT:Review - RFC
	R1.20.30-1110	Area 1, Local Streets - Comment Resolution Meeting	1	1	19-Sep-18	19-Sep-18	0	Area 1, Local Streets: Comment Resolution Meeting
	R1.20.30-1120	Area 1, Local Streets - Comment Resolution Meeting Area 1, Local Streets - Acceptance	0	0	10 0ep-10	19-Sep-18		Area 1, Local Streets - Comment Resolution Meeting Area 1, Local Streets - Acceptance
	R1.20.30-1130	Area 1, Local Streets - Acceptance Area 1, Local Streets - Final RFC Package	5	5	20-Sep-18	26-Sep-18	0	Area 1, Local Streets - Final RFC Package Area 1, Local Streets - Final RFC Package
	R1.20.30-1140	Area 1, Local Streets - RFC Documents to Field	0	0	20-06p-10	26-Sep-18		Area 1, Local Streets - RFC Documents to Field Area 1, Local Streets - RFC Documents to Field
		46th Avenue North - Vasquez to Dahlia	170	170	28-Aug-17	30-Apr-18	110	▼ / you, i, cooping proper in S. Doodine in
- 11	1.50. Aleal, Hoduway Fidils,	Total Avenue North - Vasquez to Daillia	170	170	20-Aug-17	30-Apr-10	110	<u> </u>

◆ Milestone

Page 51 of 399 TASK filter: All Activities





						Float 2	017 2018 2019 2020 2021 2022 2023 JJ 5 J J 4 J 4 J 4 J J
R1.30: Area 1, 46th Ave North	- Preliminary (30% Level) Plan	72	72	28-Aug-17	11-Dec-17	133	49 3
	Area 1, 46th Ave North - Receipt of New Survey Data	0	0	J	28-Aug-17	56	♦ Area 1, 46th Ave North - Receipt of New Survey Data
	Area 1, 46th Ave North - 30% Design	67	67	29-Aug-17	04-Dec-17	133	Area 1, 46th Ave North 30% Design
R1.30.10-1010	Area 1, 46th Ave North - Horizontal & Vertical Geometry (GAD)	20	20	29-Aug-17	26-Sep-17	56	□ Area:1, 46th Ave North - Horizontal & Vertical Geometry (GAD):
■ R1.30.10-1030	Area 1, 46th Ave North - Preliminary 30% Plan Package	20	20	29-Aug-17	26-Sep-17	56	☐ Area 1, 46th Ave North - Preliminary 30% Plan Package
R1.30.10-1040	Area 1, 46th Ave North - Proposed Finish Grade Surface	20	20	29-Aug-17	26-Sep-17	56	□ Area 1, 46th Ave North - Proposed Finish Grade Surface
	Area 1, 46th Ave North - Cross Sections	20	20	29-Aug-17	26-Sep-17	56	☐ Area 1. 46th Ave North - Cross Sections
	Area 1, 46th Ave North - QC / CJV / Interdiscipline	5	5	27-Sep-17	03-Oct-17	56	I Area 1, 46th Ave:North - QC / CJV /:Interdiscipline
	Area 1, 46th Ave North - Finalize	10	10	04-Oct-17	17-Oct-17	56	1 Area 1. 46th Ave North - Finalize
	Area 1, 46th Ave North - Preliminary (30% Level) Plan Package Submittal	0	0	01 000 17	17-Oct-17	56	◆ Area 1, 46th Ave North - Preliminary (30% Leve)) Plan Package Submittal
■ R1.30.10-1110	Area 1, 46th Ave North - CJV Document Processing	5	5	18-Oct-17	24-Oct-17	145	Area 1, 46th Ave North - CJV Document Processing
	Area 1, 46th Ave North - Submit Preliminary (30% Level) Plan Package to CDOT	0	0	18-06-17	09-Nov-17	133	★ Area 1, 46th Ave North - Submit Preliminary (30% Level) Plan Package to CDOT
R1.30.10-1130	Area 1, 46th Ave North - CDOT Review - 30%	15	15	10-Nov-17	04-Dec-17	133	☐ Area 1, 46th Ave:North - CDOT Review - 30%
	Area 1, 46th Ave North - Comment Resolution Meeting (Optional)	1	1	04-Dec-17	04-Dec-17	133	J. Area 1, 46th Ave North - Comment Resolution Meeting (Optional)
R1.30.10-1150	Area 1, 46th Ave North - Comment Incorporation / Dispostion	5	5	05-Dec-17	11-Dec-17	133	I Area 1. 46th Ave North - Comment Incorporation / Dispostion
R1.30: Area 1, 46th Ave North		91	91	18-Oct-17	27-Feb-18	110	, , , , , , , , , , , , , , , , , , ,
	Area 1, 46th Ave North - 100% Design	91	91	18-Oct-17	27-Feb-18	110	'Area: 1, 46th Ave North - 100% Design
	Area 1, 46th Ave North - Drawing Production (CADD)	60	60	18-Oct-17	15-Jan-18		Ariea 1, 46th Ave North - IDd76 Design
	, ,	20	20		15-Jan-18 14-Nov-17	110	Area 1,46th Ave North - Typical Sections
	Area 1, 46th Ave North - Typical Sections			18-Oct-17		110	
	Area 1, 46th Ave North - Roadway Plans	20	20	01-Nov-17	30-Nov-17	110	Area:1, 46th Ave North - Roadway:Plans
	Area 1, 46th Ave North - Ramps and Intersections	15	15	15-Nov-17	07-Dec-17	110	☐ Area 1, 46th Ave: North - Ramps;and Intersections
	Area 1, 46th Ave North - Grading Plans	15	15	01-Dec-17	21-Dec-17	110	☐ Area 1, 46th Ave North - Grading Plans
	Area 1, 46th Ave North - Final Location of Guide Signs	0	0		07-Dec-17	125	♦ Area 1, 46th Ave North - Final Location of Guide Signs
R1.30.20-1070	Area 1, 46th Ave North - Special Provisions	10	10	08-Dec-17	21-Dec-17	115	□ Area 1, 46th Ave North - Special Provisions
R1.30.20-1080	Area 1, 46th Ave North - Wall Layout Plans	5	5	22-Dec-17	29-Dec-17	110	IL Area;1, 46th Ave North - Walt Layout Plans
R1.30.20-1090	Area 1, 46th Ave North - Details	5	5	22-Dec-17	29-Dec-17	110	II Area:1, 46th Ave North - Details
R1.30.20-1100	Area 1, 46th Ave North - Specifications	5	5	22-Dec-17	29-Dec-17	110	II Area 1, 46th Ave North - Specifications
R1.30.20-1110	Area 1, 46th Ave North - Testing and Inspection Program	5	5	22-Dec-17	29-Dec-17	110	■ 'Area' 1, 46th Ave North - Testing and Inspection Program
R1.30.20-1120	Area 1, 46th Ave North - Final Location of Retaining Walls	0	0		29-Dec-17	110	♦ Area 1, 46th Ave North - Final Location of Retaining Walls
	Area 1, 46th Ave North - Final Location of Sound Walls	0	0		29-Dec-17	110	♦ Area: 1: 46th Ave North - Final Location of Sound Walls
	Area 1, 46th Ave North - 100% Plan Package	10	10	02-Jan-18	15-Jan-18	110	D: Area 1,:46th:Ave North:-100% Plan Package
	Area 1, 46th Ave North - QC / CJV / Interdiscipline	5	5	16-Jan-18	22-Jan-18	110	II. 'Area 1, 46th' Ave North - QC / CJV / Interdiscipline
	Area 1, 46th Ave North - Finalize 100% Design	5	5	23-Jan-18	29-Jan-18	110	Area 1, 46th Ave North - Finalize 100% Design
	Area 1, 46th Ave North - Submit Final (100% Level) Plan Package to CJV	0	0	20 0011 10	29-Jan-18	110	♦ Area 1, 46th Ave North - Submit Final (100% Level) Plan Package to CJV
R1.30.20-1200	Area 1, 46th Ave North - CJV Document Processing	5	5	30-Jan-18	05-Feb-18	110	I Area 1, 46th Ave North - CJV Document Processing
	Area 1, 46th Ave North - Submit Final (100% Level) Plan Package to CDOT	0	0	00 0011 10	05-Feb-18	110	♦ Area 1, 46th Ave North - Submit Final (100% Level) Plan Package to CDOT
R1.30.20-1220	Area 1, 46th Ave North - CDOT Review - 100%	15	15	06-Feb-18	26-Feb-18	110	□ 'Area;1', 46th Ave North - CDOT Review;-1100%
	Area 1, 46th Ave North - Comment Resolution Meeting (Mandatory)	1	1	27-Feb-18	27-Feb-18	110	l Area: 1, 46th Ave North - Comment Resolution Meeting (Mandatory)
R1.30: Area 1, 46th Ave North	· · · · · · · · · · · · · · · · · · ·	49	49	21-Feb-18	30-Apr-18	110	
	Area 1, 46th Ave North - Release for Construction (RFC)	49	49	21-Feb-18	30-Apr-18	110	: Area; 1, 46th Ave: North - Release for Construction (RFC):
	Area 1, 46th Ave North - Design/Drawings Revisions	10	10	21-Feb-18	06-Mar-18	110	🗓 Area 1, 46th Ave North - Design/Drawings Revisions
R1.30.30-1020	Area 1, 46th Ave North - Update Special Provisions	5	5	28-Feb-18	06-Mar-18	110	II : Area 1, 46th Ave North - Update Special Provisions
R1.30.30-1030	Area 1, 46th Ave North - RFC Documents	3	3	07-Mar-18	09-Mar-18	110	II : Area 1, :46th Ave North - RFC Documents
R1.30.30-1060	Area 1, 46th Ave North - QC Support	5	5	12-Mar-18	16-Mar-18	110	. II. Area 1,:46th:Ave North:- QC Support:
R1.30.30-1070	Area 1, 46th Ave North - Finalize RFC Package	5	5	19-Mar-18	23-Mar-18	110	I Area 1, 46th Ave North - Finalize RFC Package
■ R1.30.30-1080	Area 1, 46th Ave North - Release for Construction (RFC) Submittal to CJV	0	0		23-Mar-18	110	→ Area 1, 46th Ave North - Release for Construction (RFC) Submittal to CJV
■ R1.30.30-1090	Area 1, 46th Ave North - CJV Document Processing	5	5	26-Mar-18	30-Mar-18	110	I Area 1, 46th Ave North - CJV Document Processing
	Area 1, 46th Ave North - Release for Construction (RFC) Submittal to CDOT	0	0		30-Mar-18	110	♦ Area 1; 46th Ave North - Release for Construction (RFC) Submittal to CDOT
R1.30.30-1110	Area 1, 46th Ave North - CDOT Review - RFC	15	15	02-Apr-18	20-Apr-18	110	☐ Area 1, 46th Ave North - CDOT Review - RFC
	Area 1, 46th Ave North - Comment Resolution Meeting	1	1	23-Apr-18	20-Apr-18	110	Area 1; 46th Ave North - Comment;Resolution Meeting
	Area 1, 46th Ave North - Acceptance	0	0	20-Api-10	23-Apr-18	110	Area 1; 46th Ave North - Acceptance;
	·	-	-	24 A== 10		-	
	Area 1, 46th Ave North - Final RFC Package	5	5	24-Apr-18	30-Apr-18	110	I Area 1, 46th Ave North - Final RFC Package
R1.30.30-1150	Area 1, 46th Ave North - RFC Documents to Field	0	0		30-Apr-18	110	. ♦ Area 1, 46th Ave North - RFC Documents to Field

Critical Remaining Work Milestone

CENTRAL 70

Page 52 of 399 TASK filter: All Activities





	Activity Name	Orgl Dur				Float		2018 2019 2020 2021 2022 2023 2 S J J J J J J J
oads		222	222	03-Nov-17	19-Sep-18	246		3
PRR York Street Crossing		208	208	03-Nov-17	29-Aug-18	191		
<u> </u>	g - Permitting / Applications	164	164	03-Jan-18	22-Aug-18	191		
UPRR York Street Cross	ing - Drainage Modifications Permit	88	88	15-Mar-18	18-Jul-18	216		
S1.05A6450	UPRR York Street Crossing - Drainage Modification Permit	88	88	15-Mar-18	18-Jul-18	216		UPRR York Street Crossing - Drainage Modification Permit
S1.05A6530	UPRR York Street Crossing - Prepare Draft Drainage Modification Permit	20	20	15-Mar-18	11-Apr-18	216		미 UPRR York Street Crossing - Prepare Draft Drainage Modification Permit
S1.05A6520	UPRR York Street Crossing - QC / CJV / Interdiscipline	5	5	12-Apr-18	18-Apr-18	216		II: UPRR York Street Crossing - QC:/ CJV / Intendiscipline
S1.05A6480	UPRR York Street Crossing - Finalize	3	3	19-Apr-18	23-Apr-18	216		II. UPRRYork Street Crossing - Finalize
S1.05A6510	UPRR York Street Crossing - Draft Drainage Modification Permit Submittal	0	0		23-Apr-18	216		♦ UPRR York Street Crossing - Draft:Drainage Modification Permit Submittal
S1.05A6470	UPRR York Street Crossing - CJV Document Processing	5	5	24-Apr-18	30-Apr-18	216		UPRR York Street (Crossing - CJV Document Processing
S1.05A6460	UPRR York Street Crossing - Submit Draft Drainage Modification Permit to Railroad	0	0		30-Apr-18	216		♦ UPRR: York Street Crossing - Submit Draft Draft Drainage Modification Permit to Railroad
S1.05A6550	UPRR York Street Crossing - Railroad Review	20	20	01-May-18	29-May-18	216		☐ UPRR York Street Crossing - Railroad Review
S1.05A6540	UPRR York Street Crossing - Comment Resolution Meeting (Optional)	1	1	29-May-18	29-May-18	216		(:UPRR:York:Street:Crassing -:Comment:Resolution Meeting (Optional);
S1.05A6560	UPRR York Street Crossing - Incorporate Railroad Comments	5	5	30-May-18	05-Jun-18	216		ੀ ੫ੇਸਜਿਲ York Strieet Grössing - Incorporate Railroad Comments
S1.05A6570	UPRR York Street Crossing - Prepare Final Drainage Modification Permit	5	5	06-Jun-18	12-Jun-18	216		II. UPRR York Street Crossing - Prepare Final Drainage Modification Permit
S1.05A6600	UPRR York Street Crossing - Final Drainage Modification Permit Submittal	0	0		12-Jun-18	216		ಈ UPRR York Street Crossing - Final Drainage Modification Permit Submittal
S1.05A6590	UPRR York Street Crossing - CJV Document Processing	5	5	13-Jun-18	19-Jun-18	216		II: UPRR York Street Crossing - CJV Þocument Processing
S1.05A6580	UPRR York Street Crossing - Submit Final Drainage Modification Permit to Railroad	0	0		19-Jun-18	216		♦ UPRR York Street Crossing - Submit Final Drainage Modification Permit to Railroad
S1.05A6610	UPRR York Street Crossing - Railroad Approval - Drainage Modification Permit	20	20	20-Jun-18	18-Jul-18	216		ロ: UPRR York Street Crossing - Railroad Approval - Drainage Modification Permit
S1.05A6620	UPRR York Street Crossing - Drainage Modification Permit Approved	0	0		18-Jul-18	216		■ UPRR York Street Crossing - Drainage Modification Permit Approved
	ing - Utility Modifications Permit	88	88	15-Mar-18	18-Jul-18	216	9 () ()	
S1.05A6630	UPRR York Street Crossing - Utility Modification Permit	88	88	15-Mar-18	18-Jul-18	216	1 1 1 1	UPRR York Street Crossing - Utility Modification Permit:
S1.05A6710	UPRR York Street Crossing - Prepare Draft Utility Modification Permit	20	20	15-Mar-18	11-Apr-18	216		□ UPRR York Street Crossing - Prepare Draft Utility Modification Permit
S1.05A6700	UPRR York Street Crossing - QC / CJV / Interdiscipline	5	5	12-Apr-18	18-Apr-18	216	+	III UPRR York Street Crossing - QC/CJV / Interdiscipline
S1.05A6660 S1.05A6690	UPRR York Street Crossing - Finalize UPRR York Street Crossing - Draft Utility Modification Permit Submittal	0	0	19-Apr-18	23-Apr-18 23-Apr-18	216 216	41 1 1 1	UPRR York Street Crossing - Finalize ◆ UPRR York Street Crossing - Draft Utility Modification Permit Submittal
S1.05A6650	UPRR York Street Crossing - CJV Document Processing	5	5	24-Apr-18	30-Apr-18	216		I UPRR; York Street Crossing -; CJV Document; Processing
S1.05A6640	UPRR York Street Crossing - Submit Draft Utility Modification Permit to Railroad	0	0	24710	30-Apr-18	216	41 1 1 1	♦ UPRR: York:Street Crossing - Submit Draft Utility Modification:Permit to Railroad
S1.05A6730	UPRR York Street Crossing - Railroad Review	20	20	01-May-18	29-May-18	216		□ :UPRR:York:Street Crassing -: Railroad Review
S1.05A6720	UPRR York Street Crossing - Comment Resolution Meeting (Optional)	1	1	29-May-18	29-May-18	216	tie de treie e	f: UPRR:York:Street Crassing - Comment:Resolution Meeting (Optional):
S1.05A6740	UPRR York Street Crossing - Incorporate Railroad Comments	5	5	30-May-18	05-Jun-18	216		II UPRR York: Street:Crossing ⊰ Incorporate Railroad Comments
S1.05A6750	UPRR York Street Crossing - Prepare Final Utility Modification Permit	5	5	06-Jun-18	12-Jun-18	216		1. UPRR York Street Crossing - Prepare Final Utility Modification Permit
S1.05A6780	UPRR York Street Crossing - Final Utility Modification Permit Submittal	0	0		12-Jun-18	216		UPRR York Street Crossing - Final Utility:Modification Permit:Submittal
S1.05A6770	UPRR York Street Crossing - CJV Document Processing	5	5	13-Jun-18	19-Jun-18	216		II: UPRR York Street Crossing - CJV Document Probessing
S1.05A6760	UPRR York Street Crossing - Submit Final Utility Modification Permit to Railroad	0	0		19-Jun-18	216		♥ UPRR York Street Crossing - Submit Final Utility Modification Permit to Railroad
S1.05A6790	UPRR York Street Crossing - Railroad Approval - Utility Modification Permit	20	20	20-Jun-18	18-Jul-18	216		🔲: UPRR Yórk Stréet Crossing - Railróad Appróval - Utility Módification Permit
S1.05A6800	UPRR York Street Crossing - Utility Modification Permit Approved	0	0		18-Jul-18	216		♥ UPRR York Street Crossing - Utility Modification Permit Approved:
	ing - Public Utilities Commission (PUC) Applications	164	164	03-Jan-18	22-Aug-18	191		
	UPRR York Street Crossing - PUC Application #1	164	164	03-Jan-18	22-Aug-18	191	* - -	UPRR York Street Crossing - PUC Application #1
S1.05A6290	UPRR York Street Crossing - Prepare Draft PUC Application	20	20	03-Jan-18	30-Jan-18	191		☐ UPRR: York: Street Crossing - Prepare: Draft PUC Application
S1.05A6280			_				11 : : :	
	UPRR York Street Crossing - QC / CJV / Interdiscipline UPRR York Street Crossing - Finalize	5	5	31-Jan-18 07-Feb-18	06-Feb-18 09-Feb-18	191 191	11 1 1 1	II. UPRR York Street Crossing - QC / CJV:/ Interdiscipline II. UPRR York Street Crossing - Finalize:

Activity ID

Critical Remaining Work Milestone

Page 53 of 399 TASK filter: All Activities



Activity ID Activity Name	Orgl Dur	Rem Dur	Start	Finish	Total	
					Float 201	117 2018 2019 2020 2021 2022 2023 2024 J S J J J J J J J
S1.05A6260 UPRR York Street Crossing - Draft PUC Application Submittal	0	0		09-Feb-18	191	● UPBR York Street Crossing - Draft PUC Application Submittal
S1.05A6200 UPRR York Street Crossing - CJV Document Processing	5	5	12-Feb-18	16-Feb-18	191	I, UPRR York Street Crossing - CJV Document Processing
S1.05A6190 UPRR York Street Crossing - Submit Draft PUC Application to CDOT	0	0		16-Feb-18	191	♦ UPRR York Street Crossing - Submit:Draft PUC Application to CDOT
S1.05A6360 UPRR York Street Crossing - CDOT Review	15	15	19-Feb-18	09-Mar-18	191	UPRR York Street Crossing - CDOT Review
S1.05A6350 UPRR York Street Crossing - Comment Resolution Meeting (Optional)	1	1	09-Mar-18	09-Mar-18	191	II. UPRR York Street Crossing - Comment Resolution Meeting (Optional)
S1.05A6370 UPRR York Street Crossing - Incorporate CDOT Comments	5	5	12-Mar-18	16-Mar-18	191	UPRR York Street Crossing - Incorporate CDOT Comments
S1.05A6380 UPRR York Street Crossing - Prepare Final PUC Application	5	5	19-Mar-18	23-Mar-18	191	I UPRR York Street Crossing - Prepare Final PUC Application
S1.05A6410 UPRR York Street Crossing - Final PUC Application Submittal	0	0		23-Mar-18	191	◆ UPRR York Street Crossing - Final PUC Application Submittal
S1.05A6400 UPRR York Street Crossing - CJV Document Processing	5	5	26-Mar-18	30-Mar-18	191	I UPRR York Street Crossing: QJV Document Processing
S1.05A6390 UPRR York Street Crossing - Submit Final PUC Application to CDOT	0	0		30-Mar-18	191	◆ UPRR York Street Crassing:-Submit Final PUC Application to CDOT
S1.05A6250 UPRR York Street Crossing - CDOT Document Processing	5	5	02-Apr-18	06-Apr-18	191	I UPRR York Street Crossing - CDOT Document Processing
S1.05A6300 UPRR York Street Crossing - CDOT Submit Final PUC Application to PUC	0	0		06-Apr-18	191	♦ UPRR York Street Crossing - CDOT Submit Final PUC Application to PUC
S1.05A6440 UPRR York Street Crossing - PUC Meetings / Hearings Support	96	96	09-Apr-18	22-Aug-18	191	UPRR York Street Crossing - PUC Meetings / Hearings Support
S1.05A6240 UPRR York Street Crossing - PUC Processing / Send Notice of Application File	ed 15	15	09-Apr-18	27-Apr-18	191	🗓 UPRR:York Street Crassing: -PUC Processing / Send Notice of Application Filed
S1.05A6430 UPRR York Street Crossing - Notice of Application Filed	0	0		27-Apr-18	191	♦ :UPRR:York Street Crossing:-:Notice of Application Filed
S1.05A6310 UPRR York Street Crossing - PUC Application Notification Period	22	22	30-Apr-18	30-May-18	191	☐ UPRR:York Street Crossing - PUC:Application Notification:Period
S1.05A6320 UPRR York Street Crossing - PUC Deems Application Complete	15	15	31-May-18	20-Jun-18	191	☐ UPRR York Street Crossing - PUC Deems Application Complete
S1.05A6420 UPRR York Street Crossing - PUC Application Deemed Complete	0	0		20-Jun-18	191	◆ UPRR York Street Crossing - PUC Application Deemed Complete
S1.05A6330 UPRR York Street Crossing - PUC Issue Order	44	44	21-Jun-18	22-Aug-18	191	UPRR York Street Crossing - PUC lissue Order
S1.05A6340 UPRR York Street Crossing - PUC Application Approved	0	0		22-Aug-18	191	◆ UPRR York Street Crossing - PUC Application Approved
UPRR York Street Crossing - (60% Level) Plan Package	90	90	03-Nov-17	14-Mar-18	216	
WPRR York Street Crossing - 60% Design	90	90	03-Nov-17	14-Mar-18	216	UPRR Yark Street Crossing : 60% Design
X1.30.15.1020 UPRR York Street Crossing - Roadway Geometry Check	3	3	03-Nov-17	07-Nov-17	191	UPRR York Street: Crossing - Roadway: Geometry Check
X1.30.15.1030 UPRR York Street Crossing - Prepare 60% Design	30	30	03-Nov-17	18-Dec-17	191	UPRR York Street Crossing - Prepare 60% Design
T1.30.15.1040 UPRR York Street Crossing - Drawing Production (CADD)	30	30	10-Nov-17	26-Dec-17	191	UPRR York Street Crossing - Drawing Production (CADD)
X1.30.15.1050 UPRR York Street Crossing - 60% Design Package X1.30.15.1055 UPRR York Street Crossing - 60% Traffic - UPRR York Street Crossing	10	10	27-Dec-17	26-Dec-17 10-Jan-18	191 195	♦ UPRR York Street Crossing:-60% Design:Package □ UPRR York Street Crossing : 60% Traffic -; UPRR York:Street Crossing
X1.30.15.1080 UPRR York Street Crossing - QC / CJV / Interdiscipline	5	5	27-Dec-17	03-Jan-18	191	I UPRR York Street: Crossing - QC / CJV/ Interdiscipline
□ X1.30.15.1090 UPRR York Street Crossing - Finalize 60% Design Package	5	5	04-Jan-18	10-Jan-18	191	1 UPRR York Street Crossing - Finalize 60% Design Package
☐ X1.30.15.1100 UPRR York Street Crossing - Submit (60% Level) Plan Package to CJV	0	0		10-Jan-18	191	♥ UPRR York Street Crossing - Submit (60% Level) Plan Package to CUV
■ X1.30.15.1110 UPRR York Street Crossing - CJV Document Processing	4	4	11-Jan-18	16-Jan-18	191	UPRR York Street Crossing - CJV Document Processing
The street Crossing - Submit (60% Level) Plan Package to UPRR / CDOT	0	0		16-Jan-18	191	◆ UPRR Yórk Street Crossing - Súbmit (60% Level) Plan Package to UPRR / CDOT
☐ X1.30.15.1130 UPRR York Street Crossing - UPRR Review 60% Package (4 weeks)	20	20	17-Jan-18	13-Feb-18	207	□ UPRR York Street ¢rossing : UPRR Réview 60% Package (4 weeks)
X1.30.15.1140 UPRR York Street Crossing - CDOT Review	15	15	31-Jan-18	20-Feb-18	207	□ UPRR York Street Crossing - CDOT Review
■ X1.30.15.1150 UPRR York Street Crossing - Comment Resolution Meeting (UPRR / CDOT)	1	1	21-Feb-18	21-Feb-18	207	II UPRR Yörk Stréet Crossing:- Comment Resolution Meeting (UPRR / CDOT)
■ X1.30.15.1160 UPRR York Street Crossing - Incorporate UPRR / CDOT Comments	10	10	22-Feb-18	07-Mar-18	216	Ф UPRR York Street Gréssing - Incorporate UPRR / CDOT Comme nts
☐ X1.30.15.1170 UPRR York Street Crossing - Submit Final (60% Level) Plan Package to CJV	0	0		07-Mar-18	216	♦ ÜPRIR York Street Grossing - Submit Final (60% Level) Plan Package to CJV
■ X1.30.15.1180 UPRR York Street Crossing - CJV Document Processing	5	5	08-Mar-18	14-Mar-18	216	□ UPRR York Street Crossing - CJV Document Processing
☐ X1.30.15.1190 UPRR York Street Crossing - Submit Final (60% Level) Plan Package to UPR	R 0	0		14-Mar-18	216	♦ UPRR York Street Crossing : Submit Final;(60% Level) Plan Papkage to UPRR
UPRR York Street Crossing - Final (100% Level) Plan Package	81	81	01-Feb-18	24-May-18	222	
X1.30.20.1000 UPRR York Street Crossing - 100% Design	81	81	01-Feb-18	24-May-18	222	UPRR York Street Crossing: 100% Design
■ X1.30.20.1010 UPRR York Street Crossing - Design Revisions	15	15	01-Feb-18	21-Feb-18	217	☐ UPRR York Street Crossing - Design Revisions
■ X1.30.20.1020 UPRR York Street Crossing - Drawing Revisions (CADD)	15	15	01-Feb-18	21-Feb-18	217	UPRR York Street Crossing - Drawing Revisions (CADD)
X1.30.20.1030 UPRR York Street Crossing - Special Provisions	10	10	22-Feb-18	07-Mar-18	207	Û ÜPRR York Street Grøssing - Special Provisions
X1.30.20.1040 UPRR York Street Crossing - Final Drainage Memo	3	3	08-Mar-18		209	II. UPRR York Street Crossing - Final Drainage: Memo:
Remaining Level of Effort Actual Level of Effort Actual Work Actual Work Milestone	Р	age 54 o	AL 70 f 399 Activities			Front Range
	IAON	mier. All	, touvilles			Mobility Group

	Activity Name	Orgi Dur	Rem Dui	r Start	Finish	Float 201	
■ X1.30.20.1050	UPRR York Street Crossing - 100% Plan Package	5	5	08-Mar-18	14-Mar-18	207	』 S
X1.30.20.1080	UPRR York Street Crossing - QC / CJV / Interdiscipline	5	5	15-Mar-18	21-Mar-18	207	II: JPRR York Street Crossing - QiCi/iCUV / Interdiscipline
X1.30.20.1090	UPRR York Street Crossing - Final Design	5	5	22-Mar-18	28-Mar-18	207	UPRR'York Street Crossing - Final Design
X1.30.20.1100	UPRR York Street Crossing - Submit Final (100% Level) Plan Package to CJV	0	0	LE Mai 10	28-Mar-18	207	♦ UPRR York Street Crossing - Submit Final (100% Level) Plan Package to CJV
= V1 20 20 1110	LIDDD Varie Street Creesing C.IV Decument Processing			20 May 19	04 Apr 10	207	
X1.30.20.1110	UPRR York Street Crossing - CJV Document Processing	5	5	29-Mar-18	04-Apr-18	207	UPRR York Street Grossing - CJV Document Processing
X1.30.20.1120	UPRR York Street Crossing - Submit Final (100% Level) Plan Package to UPRR / CDOT	0	0		04-Apr-18	207	♦ UPRR York Street Orossing - Submit Final (100% Level) Plan Package to UPRR / СПОТ
X1.30.20.1130	UPRR York Street Crossing - UPRR Review (4 weeks)	20	20	05-Apr-18	02-May-18	207	☐ UPRR York Street Crossing - UPRR Review (4 weeks)
X1.30.20.1140	UPRR York Street Crossing - CDOT Review	15	15	19-Apr-18	09-May-18	207	UPRR York Street Crossing - CDOT Review:
X1.30.20.1150	UPRR York Street Crossing - Comment Resolution Meeting (BNSF)	1	1	10-May-18	10-May-18	207	II UPRR York Street Crossing + Comment Resolution Meeting (BNSF)
X1.30.20.1160	UPRR York Street Crossing - Incorporate UPRR / CDOT Comments	5	5	11-May-18	17-May-18	222	II: UPRR York Street Crossing - Incorporate UPRR / CDOT Comments:
X1.30.20.1170	UPRR York Street Crossing - Submit Final (100% Level) Plan Package to CJV	0	0		17-May-18	222	◆ UPRR York Street Crossing - Submit Final (100% Level) Plan Package to CJV
X1.30.20.1180	UPRR York Street Crossing - CJV Document Processing	5	5	18-May-18	24-May-18	222	UPRR York Street Crossing:- CJV Document Processing
X1.30.20.1190	UPRR York Street Crossing - Submit Final (100% Level) Plan Package to UPRR	0	0	10-iviay-10	24-May-18	222	◆ UPRR York Street Crossing - Submit Final (100% Level) Plan Package to UPRR
X1.50.20.1190	OTTHE TOTA Street Crossing - Submit Final (100 % Level) Frant ackage to OTTHE	0			24-1VIay-10	222	▼ OF INTROLEST CIOSSING - Submittinial (100% Level) high rackage to or this
	g - Release for Construction (RFC)	77	77	11-May-18	29-Aug-18	191	
X1.30.30.1010	UPRR York Street Crossing - Release for Construction (RFC)	77	77	11-May-18	29-Aug-18	191	UPRR York Street Crossing - Release for Construction (RFC)
X1.30.30.1000	UPRR York Street Crossing - Design/Drawings Revisions	10	10	11-May-18	24-May-18	207	□ UPRR York Street Crossing - Design/Drawings Revisions
X1.30.30.1020	UPRR York Street Crossing - Update Special Provisions	5	5	18-May-18	-	212	UPRR York Street Crossing - Update Special Provisions
X1.30.30.1030	UPRR York Street Crossing - RFC Documents	5	5	25-May-18	01-Jun-18	207	UPRR; York; Street; Crossing -: RFC; Dacuments;
X1.30.30.1060	UPRR York Street Crossing - QC / CJV / Interdiscipline	5	5	04-Jun-18	08-Jun-18	207	UPRR York Street Crossing - QC / CJV / Interdiscipline:
X1.30.30.1070 X1.30.30.1080	UPRR York Street Crossing - Finalize RFC Package UPRR York Street Crossing - Release for Construction (RFC) Submittal to CJV	5	5	11-Jun-18	15-Jun-18 15-Jun-18	207	 UPRR York Street Crossing - Finalize RFC Package UPRR York Street Crossing - Release for Construction (RFC) Submittal to CJV
= V4 00 00 4000	UPPD V. J. Olympia O. W. Downson J. Downson			40 1 40	00 1 40		
X1.30.30.1090	UPRR York Street Crossing - CJV Document Processing	5	5	18-Jun-18	22-Jun-18	207	■ UPRR York Street Crossing - CuV Document Processing
X1.30.30.1100	UPRR York Street Crossing - Release for Construction (RFC) Submittal to CDOT / UPRR	0	0		22-Jun-18	207	♦ UPRR York Street Crossing - Release for Construction (RFC) Submittal to CDOT / UPRR
X1.30.30.1110	UPRR York Street Crossing - BNSF Review	20	20	25-Jun-18	23-Jul-18	207	☐: UPRR York Street Crossing - BNSF Review
X1.30.30.1120	UPRR York Street Crossing - CDOT Review	15	15	10-Jul-18	30-Jul-18	207	☐ UPRR York Street Crassing - CDOT Review
X1.30.30.1130	UPRR York Street Crossing - Comment Resolution Meeting	1	1	31-Jul-18	31-Jul-18	207	I 'UPRR'York' Street Crossing - Comment Resolution Meeting
X1.30.30.1140	UPRR York Street Crossing - Acceptance	0	0		22-Aug-18	191	◆ UPRR York Street Crossing - Acceptance
X1.30.30.1150	UPRR York Street Crossing - Final RFC	5	5	23-Aug-18	29-Aug-18	191	UPRR'York Street Crossing - Final RFC
X1.30.30.1160	UPRR York Street Crossing - RFC Documents to Field	0	0		29-Aug-18	191	◆ UPRR York Street Crassing - RFC Dopuments to Field
UPRR Pepsi Lead Crossing		222	222	03-Nov-17	19-Sep-18	246	
UPRR Pepsi Lead Crossing	g - Permitting / Applications	164	164	23-Jan-18	12-Sep-18	246	
UPRR Pepsi Lead Cross	sing - Drainage Modifications Permit	88	88	21-Mar-18	24-Jul-18	281	
S1.05A7640	UPRR Pepsi Lead Crossing - Drainage Modification Permit	88	88	21-Mar-18	24-Jul-18	281	UPRR Pepsi Lead Crossing - Drainage Modification Permit
■ S1.05A7720	UPRR Pepsi Lead Crossing - Prepare Draft Drainage Modification Permit	20	20	21-Mar-18	17-Apr-18	281	☐: UPRR Pepsi;Lead Crossing - Prepare Draft Drainage Modification Permit
S1.05A7710	UPRR Pepsi Lead Crossing - QC / CJV / Interdiscipline	5	5	18-Apr-18	24-Apr-18	281	II: UPRR Pepsi Lead Crossing - QC:/ CUV / Intendiscipline;
■ S1.05A7670	UPRR Pepsi Lead Crossing - Finalize	3	3	25-Apr-18	27-Apr-18	281	I UPRR:Pepsi Lead Crossing - Finalize
S1.05A7700	UPRR Pepsi Lead Crossing - Draft Drainage Modification Permit Submittal	0	0		27-Apr-18	281	♦ UPRR Pepsi Lead Crossing - Draft Drainage Modification Permit Submittal
■ S1.05A7660	UPRR Pepsi Lead Crossing - CJV Document Processing	5	5	30-Apr-18	04-May-18	281	I UPRR Pepsi Léad Cróssing - CJV Document Processing
S1.05A7650	UPRR Pepsi Lead Crossing - Submit Draft Drainage Modification Permit to Railroad	0	0		04-May-18	281	♦ UPRR Pepsi Léad Crossing - Submit Draft Drainage Modification Permit to Railroad
■ S1.05A7740	UPRR Pepsi Lead Crossing - Railroad Review	20	20	07-May-18	04-Jun-18	281	☐ UPRR Pepsi Lead Crossing - Railroad Review
S1.05A7740	UPRR Pepsi Lead Crossing - Comment Resolution Meeting (Optional)	1	1	07-May-18	04-Jun-18	281	UPRR Pepsi Lead Crossing - Comment Resolution Meeting (Optional)
		'		0-7-00H-10	OT OUT TO	201	
S1.05A7750	UPRR Pepsi Lead Crossing - Incorporate Railroad Comments	5	5	05-Jun-18	11-Jun-18	281	II UPRR Pepsi;Lead Crossing - Incorporate Railroad Comments
S1.05A7760	UPRR Pepsi Lead Crossing - Prepare Final Drainage Modification Permit	5	5	12-Jun-18	18-Jun-18	281	I : UPRR Pepsi Lead Crossing : Prepare Final Drainage: Modification Permit
■ S1.05A7790	UPRR Pepsi Lead Crossing - Final Drainage Modification Permit Submittal	0	0		18-Jun-18	281	♦ UPRR Pepsi Lead Crossing - Final Drainage Modification Permit Submittal
	UPRR Pepsi Lead Crossing - CJV Document Processing	5	5	19-Jun-18	25-Jun-18	281	I. UPRR Pepsi Lead Crossing - CJV Document Processing
■ S1.05A7780	UPRR Pepsi Lead Crossing - Submit Final Drainage Modification Permit to	0	0		25-Jun-18	281	◆ UPRR Pepsi Lead Crossing - Submit Final Drainage Modification Permit to Railroad

Actual Level of Effort Critical Remaining Work Actual Work Milestone

Page 55 of 399 TASK filter: All Activities



		Activity name	Orgi Dur		Start	Finish	Float	2017 2018 2019 2020 2021 2022 2023
ST (65/29)								
Company Comp	■ S1.05A7800	UPRR Pepsi Lead Crossing - Railroad Approval - Drainage Modification Permit	20	20	26-Jun-18	24-Jul-18	281	☐ UPRR Pepsi Lead Crossing - Railroad Approval - Drainage Modification Permit
20 S-9-Wilder	S1.05A7810	UPRR Pepsi Lead Crossing - Drainage Modification Permit Approved	0	0		24-Jul-18	281	→ UPRR Pepsi Lead Crossing - Drainage Modification Permit Approved
St. 355/789	UPRR Pepsi Lead Cross	ing - Utility Modifications Permit	88	88	21-Mar-18	24-Jul-18	281	
S. 105,07500		· · · · · · · · · · · · · · · · · · ·						UPRR Pepsi Lead Crossing - Utility Modification Permit:
S. 100-MINO UPRR Print Lact Coronary Finalize 3 3 20 Apr 10 201 1 UPRR Print Lact Coronary Finalize 1 UPRR Print Lact Coronary Control Tutty Machinery Print Resemble 5 5 50 Apr 10 201 1 UPRR Print Lact Coronary Control Tutty Machinery Print Resemble 5 5 50 Apr 10 201 1 UPRR Print Lact Coronary Control Tutty Machinery Print Resemble 5 5 50 Apr 10 201 1 UPRR Print Lact Coronary Control Tutty Machinery Print Resemble 5 10 Apr 10 201 1 UPRR Print Lact Coronary Control Tutty Machinery Print Resemble 5 10 Apr 10 201 1 UPRR Print Lact Coronary Control Tutty Machinery Print Resemble 5 10 Apr 10 201 1 UPRR Print Lact Coronary Control Tutty Machinery Print Resemble 5 5 5 20 Apr 10 201 1 UPRR Print Lact Coronary Control Tutty Machinery Print Resemble 5 5 5 20 Apr 10 201 1 UPRR Print Lact Coronary Control Tutty Machinery Print Resemble 5 5 5 20 Apr 10 201 1 UPRR Print Lact Coronary Print Tutty Machinery Print Resemble 5 5 5 20 Apr 10 201 1 UPRR Print Lact Coronary Print Tutty Machinery Print Tutty	S1.05A7900		20	20	21-Mar-18	17-Apr-18	281	□ UPRR Pepsi Lead Crossing - Prepare Draft Utility Modification Permit
S. 10 AMAND UHRR Propt Lace Cornery Frantace S. 1 20	S1.05Δ7890	LIPBR Pensi Lead Crossing - OC / C.IV / Interdiscipline	5	5	18-Anr-18	24-Δnr-18	281	IL TIPBR Pensi Lead Crossing - OC/ C.IV / Interdistinline
SI 50A7930			-		•	· · · · · · · · · · · · · · · · · · ·		- 3 - 1 - 1 - 1 - 1 - 1 - 1 - 1 - 1 - 1
S. 15.65/190			-		20 7 Ip. 10	· ·		
S. 16A730	- 04.0547040	LIDDE B			00.440	04.1440	004	
ST 05AP700			0	-	30-Apr- 18	-		
ST.05AF710 UPPIT Press Lead Coosing - Comment Revolution Meeting Optional 1 1 0-Aux 10 0-Aux 10 231 1 UPPIT Press Lead Coosing - Incurporate Revolution Meeting Optional 2 1 0-Aux 10 1 0-Aux 10 1 0-Aux 10 1 0-Aux 10			-					
S1.05A7930 UPRIT Pepa Lead Crossing - Incorprate Rainvad Comments 5 5 5 05-Jun-18 11-Jun-18 261 1 UPRIT Pepa Lead Crossing - Incorprate Rainvad Comments S1.05A7940 UPRIT Pepa Lead Crossing - Prepare Prail URIN Modification Permit 5 5 5 12-Jun-18 15-Jun-18 261 1 UPRIT Pepa Lead Crossing - Frail URIN Modification Permit 5 5 5 12-Jun-18 15-Jun-18 261 1 UPRIT Pepa Lead Crossing - Frail URIN Modification Permit 5 UPRIT Pepa Lead Crossing - Frail URIN Modification Permit 5 UPRIT Pepa Lead Crossing - Frail URIN Modification Permit 6 UPRIT Pepa L			20	20				
S 106A7910 UPRR Peps Lead Crossrp - Proces Final Utility Modification Permit Submitted S 106A7970 UPRR Peps Lead Crossrp - Final Utility Modification Permit Submitted S 106A7970 UPRR Peps Lead Crossrp - CVD Document Processing S 106A7970 UPRR Peps Lead Crossrp - CVD Document Processing S 106A7970 UPRR Peps Lead Crossrp - Submit Plant Utility Modification Permit Submitted S 106A7970 UPRR Peps Lead Crossrp - CVD Document Processing S 106A7970 UPRR Peps Lead Crossrp - Submit Plant Utility Modification Permit to Flating S 106A7970 UPRR Peps Lead Crossrp - Submit Plant Utility Modification Permit Defended S 106A7970 UPRR Peps Lead Crossrp - Utility Modification Permit Defended S 106A7970 UPRR Peps Lead Crossrp - Utility Modification Permit Defended S 106A7970 UPRR Peps Lead Crossrp - Utility Modification Permit Approved UPRR Peps	S1.05A7910	UPRR Pepsi Lead Crossing - Comment Resolution Meeting (Optional)	1	1	04-Jun-18	04-Jun-18	281	I : UPRR Pepsi Lead: Crossing -: Comment: Resolution Meeting (Optional)
S 106A7970 UPRR Pope Lead Crossing - Final Utility Modification Permit Submitted S 106A7980 UPRR Pope Lead Crossing - CAV Document Processing S 106A7980 UPRR Pope Lead Crossing - Submit Intellutily Modification Permit to Ratioaca O O C 25-Jun-18 281 S 106A7980 UPRR Pope Lead Crossing - Submit Intellutily Modification Permit to Ratioaca O O C 25-Jun-18 281 S 106A7980 UPRR Pope Lead Crossing - Submit Intellutily Modification Permit D Ratioaca O O C 25-Jun-18 281 S 106A7980 UPRR Pope Lead Crossing - Utility Modification Permit D Ratioaca O O C 24-Jun-18 281 S 106A7980 UPRR Pope Lead Crossing - Utility Modification Permit Approved O O C 24-Jun-18 281 S 106A7980 UPRR Pope Lead Crossing - Pull Applications I M	S1.05A7930	UPRR Pepsi Lead Crossing - Incorporate Railroad Comments	5	5	05-Jun-18	11-Jun-18	281	1 UPRR Pepsi:Lead Crossing - Incorporate Railroad Comments:
S 105A7970 UPRR Page Lead Crossing - Final Utility Modification Permit Submitted S 105A7980 UPRR Page Lead Crossing - CAV Document Processing S 105A7980 UPRR Page Lead Crossing - Submit Page Lead Crossing - Submit Page Lead Crossing - Submit Page Lead Crossing - Submit Page Lead Crossing - Submit Page Lead Crossing - Submit Page Lead Crossing - Submit Page Lead Crossing - Submit Page Lead Crossing - Submit Page Lead Crossing - Submit Page Lead Crossing - Submit Page Lead Crossing - Submit Page Lead Crossing - Utility Modification Permit Approved O	S1.05A7940	UPRR Pepsi Lead Crossing - Prepare Final Utility Modification Permit	5	5	12-Jun-18	18-Jun-18	281	II. UPRR Pepsi Lead Crossing + Prepare Final Utility Modification Permit
S 1.05A7950 UPRR Pepal Lead Crossing - CAV Dozument Processing S 1.05A7950 UPRR Pepal Lead Crossing - Submit Final Unity Modification Permit to Ratifold S 1.05A7950 UPRR Pepal Lead Crossing - Unity Modification Permit to Ratifold S 1.05A7950 UPRR Pepal Lead Crossing - Unity Modification Permit D 20 20 28-Jun 16 24-Jul 18 281 S 1.05A7950 UPRR Pepal Lead Crossing - Unity Modification Permit D 20 20 28-Jun 16 28-Jun 18 281 S 1.05A7950 UPRR Pepal Lead Crossing - Unity Modification Permit D 20 20 29-Jun 18 281 S 1.05A7950 UPRR Pepal Lead Crossing - Unity Modification Permit D 20 20 29-Jun 18 281 S 1.05A7950 UPRR Pepal Lead Crossing - Unity Modification Permit D 20 20 29-Jun 18 28-Jun 18 12-Sps 18 281 S 1.05A7950 UPRR Pepal Lead Crossing - Unity Modification Permit D 20 20 29-Jun 18 28-Jun 18 12-Sps 18 281 S 1.05A7950 UPRR Pepal Lead Crossing - Unity Modification Permit D 20 20 29-Jun 18 28-Jun 18								
St 0.5A7350 UPRR Peps Lead Crossing - Salorid Frant July Modification Permit to Rahand St 1.05A7350 UPRR Peps Lead Crossing - Rahand Approved UPRR Peps Lead Crossing - Unity Modification Permit Captured St 1.05A7350 UPRR Peps Lead Crossing - Unity Modification Permit Captured St 1.05A7350 UPRR Peps Lead Crossing - Unity Modification Permit Captured St 1.05A7350 UPRR Peps Lead Crossing - Unity Modification Permit Captured St 1.05A7350 UPRR Peps Lead Crossing - Unity Modification Permit Captured St 1.05A7350 UPRR Peps Lead Crossing - Unity Modification Permit Captured St 1.05A7350 UPRR Peps Lead Crossing - Unity Modification Permit Captured St 1.05A7350 UPRR Peps Lead Crossing - Unity Modification Permit Captured St 1.05A7350 UPRR Peps Lead Crossing - Unity Modification Permit Captured St 1.05A7350 UPRR Peps Lead Crossing - Unity Modification Permit Captured St 1.05A7350 UPRR Peps Lead Crossing - Unity Modification Permit Captured St 1.05A7350 UPRR Peps Lead Crossing - Unity Modification Permit Captured St 1.05A7350 UPRR Peps Lead Crossing - Unity Modification Permit Captured St 1.05A7350 UPRR Peps Lead Crossing - Unity Modification Permit Captured St 1.05A7350 UPRR Peps Lead Crossing - Unity Modification Permit Captured St 1.05A7350 UPRR Peps Lead Crossing - Unity Modification Permit Captured St 1.05A7350 UPRR Peps Lead Crossing - Unity Modification Permit Captured St 1.05A7350 UPRR Peps Lead Crossing - Unity Modification Permit Captured St 1.05A7350 UPRR Peps Lead Crossing - Unity Modification Permit Captured St 1.05A7350 UPRR Peps Lead Crossing - Unity Modification Permit Captured St 1.05A7350 UPRR Peps Lead Crossing - Unity Modification Permit Captured St 1.05A7350 UPRR Peps Lead Crossing - Unity Modification Permit Captured St 1.05A7350 UPRR Peps Lead Crossing - Peps Lead Crossing - Unity Modification Permit Captured St 1.05A7350 UPRR Peps Lead Crossing - Peps Lead Crossing - Unity Modification Permit Peps Lead Crossing - Unity Modification Permit Captured St 1.05A7350 UPRR Peps Lea	S1.05A7970	UPRR Pepsi Lead Crossing - Final Utility Modification Permit Submittal	0	0		18-Jun-18	281	♦ UPRR Pepsi Lead Crossing + Final Utility:Modification Permit:Submittal
S1.06A7880 UPRR Papis Land Crossing - Railroad Approval - Uility Modification Permit 20 20 25 Jun 18 24-Jul 18 281 ■ UPRR Papis Land Crossing - Uility Modification Permit Approved 0 0 0 24-Jul 18 281 ■ UPRR Papis Land Crossing - Uility Modification Permit Approved 0 0 0 24-Jul 18 281 ■ UPRR Papis Land Crossing - Public Utilities Commission (PUC) Applications 1 164 164 23-Jun 18 12-Stop-18 245 ■ S1.06A7890 UPRR Papis Land Crossing - Public Utilities Commission (PUC) Application 2 20 20 23-Jun 18 19-Fub 18 246 ■ S1.06A7490 UPRR Papis Land Crossing - Co. CAV Interdiscipling 1 20 20 20 23-Jun 18 19-Fub 18 246 ■ S1.06A7490 UPRR Papis Land Crossing - Co. CAV Interdiscipling 1 245-Jun 18 246 ■ S1.06A7490 UPRR Papis Land Crossing - Public Utilities Commission (PUC) Application 2 20 20 23-Jun 18 19-Fub 18 246 ■ S1.06A7490 UPRR Papis Land Crossing - Co. CAV Interdiscipling 1 245-Jun 18 246 ■ S1.06A7490 UPRR Papis Land Crossing - Co. CAV Interdiscipling 1 245-Jun 18 246 ■ S1.06A7490 UPRR Papis Land Crossing - Co. Document Processing 1 245-Jun 18 246 ■ S1.06A7590 UPRR Papis Land Crossing - Co. Document Processing 1 245-Jun 18 246 ■ S1.06A7590 UPRR Papis Land Crossing - Co. Document Processing 2 245-Jun 18 246 ■ S1.06A7590 UPRR Papis Land Crossing - CO. Terview 15 15 15 09-Mar-18 29-Mar-18 246 ■ S1.06A7590 UPRR Papis Land Crossing - CO. Terview 15 15 15 09-Mar-18 29-Mar-18 246 ■ S1.06A7590 UPRR Papis Land Crossing - Interprote CO. CO. Comment Resolution Meeting (Optional) 1 1 23-Mar-18 29-Mar-18 246 ■ S1.06A7590 UPRR Papis Land Crossing - Interprote CO. CO. Comment Resolution Meeting (Optional) 1 1 23-Mar-18 246 ■ S1.06A7590 UPRR Papis Land Crossing - Interprote CO. CO. Comment Processing 1 1 1 1 1 1 1 1 1 1 1 1 1 1 1 1 1 1 1	■ S1.05A7960	UPRR Pepsi Lead Crossing - CJV Document Processing	5	5	19-Jun-18	25-Jun-18	281	II: UPRR Pepsi Lead Crossing - CJV Document Probassing
S1.05A7390 UPRR Peps Lead Crossing - Usity Modification Fermit Approved □ UPRR Peps Lead Crossing - Did Applead Did Did Did Did Did Did Did Did Did Di	S1.05A7950		0	0		25-Jun-18	281	→ UPRR Pepsi Lead Crossing - Submit Final Utility Modification Permit to Railroad
UPRR Pepsi Lead Crossing - Public Utilities Commission (PUC) Applications S.10.5A7450 UPRR Pepsi Lead Crossing - Public Utilities Commission (PUC) Applications S.10.5A7450 UPRR Pepsi Lead Crossing - Public Utilities Commission (PUC) Application S.10.5A7470 UPRR Pepsi Lead Crossing - Public Utilities Commission (PUC) Application S.10.5A7470 UPRR Pepsi Lead Crossing - Public Utilities Commission (PUC) Application S.10.5A7470 UPRR Pepsi Lead Crossing - Public Utilities Commission (PUC) Application S.10.5A7470 UPRR Pepsi Lead Crossing - Public Utilities Commission (PUC) Application S.10.5A7470 UPRR Pepsi Lead Crossing - Public Uprice Public Application (PUC) Application S.10.5A7470 UPRR Pepsi Lead Crossing - Public Uprice Public Application (PUC) Application S.10.5A7470 UPRR Pepsi Lead Crossing - CAV Document Processing S.10.5A7470 UPRR Pepsi Lead Crossing - Submit Draft PUC Application to CDOT S.10.5A7590 UPRR Pepsi Lead Crossing - COTT Review S.10.5A7590 UPRR Pepsi Lead Crossing - CDOT Review S.10.5A7590 UPRR Pepsi Lead Crossing - Incorporate CDOT Comments S.10.5A7590 UPRR Pepsi Lead Crossing - Incorporate CDOT Comments S.10.5A7590 UPRR Pepsi Lead Crossing - COTT Review S.10.5A7590 UPRR Pepsi Lead Crossing - COTT Review S.10.5A7590 UPRR Pepsi Lead Crossing - COTT Review S.10.5A7590 UPRR Pepsi Lead Crossing - COTT Review S.10.5A7590 UPRR Pepsi Lead Crossing - Submit Draft PUC Application S.10.5A7590 UPRR Pepsi Lead Crossing - COTT Submit Processing S.10.5A7590 UPRR Pepsi Lead Crossing - COTT Submit Processing S.10.5A7590 UPRR Pepsi Lead Crossing - COTT Submit Price Application to CDOT S.10.5A7590 UPRR Pepsi Lead Crossing - COTT Submit Price Application to CDOT S.10.5A7590 UPRR Pepsi Lead Crossing - COTT Submit Price Application to CDOT S.10.5A7590 UPRR Pepsi Lead Crossing - COTT Submit Price Publication to CDOT S.10.5A7590 UPRR Pepsi Lead Crossing - COTT Submit Price Publication to CDOT S.10.5A7590 UPRR Pepsi Lead Crossing - COTT Submit Price Publication to CDOT S.10.5A7590 UPRR Pepsi	S1.05A7980	UPRR Pepsi Lead Crossing - Railroad Approval - Utility Modification Permit	20	20	26-Jun-18	24-Jul-18	281	☐: UPRR Pepsi Lead Crossing - Railroad Approval - Utility Modification Permit
S 1.05A7400 UPRR Page Lead Crossing - PUC Application # 1	■ S1.05A7990	UPRR Pepsi Lead Crossing - Utility Modification Permit Approved	0	0		24-Jul-18	281	→ UPRR Pepsi Lead Crossing - Utility Modification Permit Approved
SI 05A7470	UDDD Dawid and Owner	Date in the little of the control of	104	104	00 lan 10	10 Can 10	040	
St.05A7470 UPRR Popis Lead Crossing - Propare Draft PUC Application 20 20 20 3-Un-18 19-Fb-18 246 St.05A7460 UPRR Popis Lead Crossing - Colf / Interdiscipline 5 5 20-Fb-18 26-Fb-18 246 St.05A7400 UPRR Popis Lead Crossing - Finalze 3 3 3 27-Feb-18 01-Mar-18 246 UPRR Popis Lead Crossing - Finalze 3 3 3 27-Feb-18 01-Mar-18 246 UPRR Popis Lead Crossing - Draft PUC Application Submittal 0 0 0 10-Mar-18 246 UPRR Popis Lead Crossing - Draft PUC Application Submittal 0 0 0 10-Mar-18 246 UPRR Popis Lead Crossing - Cyl Document Processing 5 5 02-Mar-18 246 St.05A7390 UPRR Popis Lead Crossing - Cyl Document Processing 5 5 00-Mar-18 246 UPRR Popis Lead Crossing - Cyl Document Processing 5 00-Mar-18 246 St.05A7590 UPRR Popis Lead Crossing - Cyl Document Processing 5 09-Mar-18 29-Mar-18 246 St.05A7540 UPRR Popis Lead Crossing - Common Resolution Meeting (Optional) 1 1 29-Mar-18 246 St.05A7590 UPRR Popis Lead Crossing - Common Resolution Meeting (Optional) 1 1 29-Mar-18 246 St.05A7590 UPRR Popis Lead Crossing - Common Resolution Meeting (Optional) 1 2-Mar-18 246 St.05A7590 UPRR Popis Lead Crossing - Common Resolution Meeting (Optional) 1 2-Mar-18 246 St.05A7590 UPRR Popis Lead Crossing - Final PUC Application 5 5 5 00-Mar-18 246 St.05A7590 UPRR Popis Lead Crossing - Final PUC Application 5 5 5 00-Mar-18 246 St.05A7590 UPRR Popis Lead Crossing - Final PUC Application 10 0 0 12-Apr-18 246 St.05A7440 UPRR Popis Lead Crossing - CONT Document Processing - Submit Insial PUC Application to DOT 0 2-Apr-18 246 St.05A7490 UPRR Popis Lead Crossing - CONT Document Processing - Submit Insial PUC Application to PUC 0 2-Apr-18 246 St.05A7490 UPRR Popis Lead Crossing - CONT Journet Final PUC Application to PUC 0 2-Apr-18 246 St.05A7490 UPRR Popis Lead Crossing - CONT Journet Final PUC Application to PUC 0 2-Apr-18 246 St.05A7490 UPRR Popis Lead Crossing - CONT Journet Final PUC Application to PUC 0 2-Apr-18 246 St.05A7490 UPRR Popis Lead Crossing - CONT Journet Final PUC Application to PUC 0 2-Apr								· · · · · · · · · · · · · · · · · · ·
SI.05A7480 UPRR Pepsi Lead Crossing - CO. CAV. Interdiscipline SI.05A7400 UPRR Pepsi Lead Crossing - Co. CAV. Interdiscipline SI.05A7400 UPRR Pepsi Lead Crossing - Co. CAV. Interdiscipline SI.05A7400 UPRR Pepsi Lead Crossing - Draft PUC Application Submittal SI.05A7450 UPRR Pepsi Lead Crossing - Draft PUC Application Submittal SI.05A7450 UPRR Pepsi Lead Crossing - CAV Document Processing SI.05A7450 UPRR Pepsi Lead Crossing - CAV Document Processing SI.05A7450 UPRR Pepsi Lead Crossing - CAV Document Processing SI.05A7450 UPRR Pepsi Lead Crossing - CAV Document Processing SI.05A7450 UPRR Pepsi Lead Crossing - CAV Document Processing SI.05A7450 UPRR Pepsi Lead Crossing - COV Teview SI.05A7500 UPRR Pepsi Lead Crossing - COV Teview SI.05A7500 UPRR Pepsi Lead Crossing - Cover the Solution Meeting (Optional) SI.05A7500 UPRR Pepsi Lead Crossing - Cover the Solution Meeting (Optional) SI.05A7500 UPRR Pepsi Lead Crossing - Cover the Solution Meeting (Optional) SI.05A7500 UPRR Pepsi Lead Crossing - Cover the Solution Meeting (Optional) SI.05A7500 UPRR Pepsi Lead Crossing - Propare Final PUC Application SI.05A7500 UPRR Pepsi Lead Crossing - Propare Final PUC Application SI.05A7500 UPRR Pepsi Lead Crossing - Propare Final PUC Application SI.05A7500 UPRR Pepsi Lead Crossing - Cover the Solution Meeting (Optional) SI.05A7500 UPRR Pepsi Lead Crossing - CAV Document Processing SI.05A7500 UPRR Pepsi Lead Crossing - CAV Document Processing SI.05A7500 UPRR Pepsi Lead Crossing - CAV Document Processing SI.05A7500 UPRR Pepsi Lead Crossing - CAV Document Processing SI.05A7500 UPRR Pepsi Lead Crossing - CAV Document Processing SI.05A7500 UPRR Pepsi Lead Crossing - CAV Document Processing SI.05A7500 UPRR Pepsi Lead Crossing - CAV Document Processing SI.05A7500 UPRR Pepsi Lead Crossing - CAV Document Processing SI.05A7500 UPRR Pepsi Lead Crossing - CAV Document Processing SI.05A7500 UPRR Pepsi Lead Crossing - COOT Submit Final PUC Application to PUC SI.05A7500 UPRR Pepsi Lead Crossing - COOT Submit Final P		1 11				· · · · · · · · · · · · · · · · · · ·		
St.05A7400 UPRR Pepsi Lead Crossing - Finalize St.05A7400 UPRR Pepsi Lead Crossing - Draft PUC Application Submittal □ St.05A7500 UPRR Pepsi Lead Crossing - CyV Document Processing St.05A7500 UPRR Pepsi Lead Crossing - Submit Draft PUC Application to CDDT □ St.05A7500 UPRR Pepsi Lead Crossing - CDDT Review St.05A7500 UPRR Pepsi Lead Crossing - CDDT Review St.05A7500 UPRR Pepsi Lead Crossing - CDDT Comments St.05A7500 UPRR Pepsi Lead Crossing - CDDT Comments St.05A7500 UPRR Pepsi Lead Crossing - CDDT Comments St.05A7500 UPRR Pepsi Lead Crossing - CDDT Comments St.05A7500 UPRR Pepsi Lead Crossing - CDDT Comments St.05A7500 UPRR Pepsi Lead Crossing - CDDT Comments St.05A7500 UPRR Pepsi Lead Crossing - CDDT Comments St.05A7500 UPRR Pepsi Lead Crossing - Propare Final PUC Application St.05A7500 UPRR Pepsi Lead Crossing - CDDT Comments St.05A7500 UPRR Pepsi Lead Crossing - CDDT Comments St.05A7500 UPRR Pepsi Lead Crossing - CDDT Comments St.05A7500 UPRR Pepsi Lead Crossing - CDDT Comment Processing St.05A7500 UPRR Pepsi Lead Crossing - CDDT Comment Processing St.05A7500 UPRR Pepsi Lead Crossing - CDDT Comment Processing St.05A7500 UPRR Pepsi Lead Crossing - CDDT Comment Processing St.05A7500 UPRR Pepsi Lead Crossing - CDDT Comment Processing St.05A7500 UPRR Pepsi Lead Crossing - CDDT Comment Processing St.05A7500 UPRR Pepsi Lead Crossing - CDDT Comment Processing St.05A7500 UPRR Pepsi Lead Crossing - CDDT Comment Processing St.05A7500 UPRR Pepsi Lead Crossing - CDDT Comment Processing St.05A7500 UPRR Pepsi Lead Crossing - CDDT Comment Processing St.05A7500 UPRR Pepsi Lead Crossing - CDDT Comment Processing St.05A7500 UPRR Pepsi Lead Crossing - CDDT Comment Processing St.05A7500 UPRR Pepsi Lead Crossing - CDDT Comment Processing St.05A7500 UPRR Pepsi Lead Crossing - CDDT Comment Processing St.05A7500 UPRR Pepsi Lead Crossing - CDDT Comment Processing St.05A7500 UPRR Pepsi Lead Crossing - CDDT Comment Processing St.05A7500 UPRR Pepsi Lead Crossing - CDDT Submit Final PUC Application to PUC St.05A7500 UPRR Pepsi Lead								
S1.05A7450 UPRR Peps Lead Crossing - Draft PUC Application Submitted S1.05A7390 UPRR Peps Lead Crossing - CAV Document Processing S1.05A7390 UPRR Peps Lead Crossing - CAV Document Processing S1.05A7390 UPRR Peps Lead Crossing - CAV Document Processing S1.05A7590 UPRR Peps Lead Crossing - Submit Draft PUC Application to CDOT S1.05A7590 UPRR Peps Lead Crossing - Submit Draft PUC Application to CDOT S1.05A7590 UPRR Peps Lead Crossing - Incorporate CDOT Comments S1.05A7590 UPRR Peps Lead Crossing - Propare Final PUC Application S1.05A7590 UPRR Peps Lead Crossing - Propare Final PUC Application S1.05A7590 UPRR Peps Lead Crossing - Final PUC Application S1.05A7590 UPRR Peps Lead Crossing - Final PUC Application S1.05A7590 UPRR Peps Lead Crossing - Final PUC Application S1.05A7590 UPRR Peps Lead Crossing - Final PUC Application S1.05A7590 UPRR Peps Lead Crossing - Final PUC Application S1.05A7590 UPRR Peps Lead Crossing - Submit Final PUC Application S1.05A7590 UPRR Peps Lead Crossing - Submit Final PUC Application S1.05A7590 UPRR Peps Lead Crossing - Submit Final PUC Application to CDOT S1.05A7590 UPRR Peps Lead Crossing - Submit Final PUC Application to CDOT S1.05A7590 UPRR Peps Lead Crossing - Submit Final PUC Application to CDOT S1.05A7590 UPRR Peps Lead Crossing - Submit Final PUC Application to CDOT S1.05A7590 UPRR Peps Lead Crossing - Submit Final PUC Application to CDOT S1.05A7590 UPRR Peps Lead Crossing - Submit Final PUC Application to CDOT S1.05A7590 UPRR Peps Lead Crossing - CDOT Submit Final PUC Application to CDOT S1.05A7590 UPRR Peps Lead Crossing - CDOT Submit Final PUC Application to CDOT S1.05A7590 UPRR Peps Lead Crossing - CDOT Submit Final PUC Application to CDOT S1.05A7590 UPRR Peps Lead Crossing - CDOT Submit Final PUC Application to CDOT S1.05A7590 UPRR Peps Lead Crossing - CDOT Submit Final PUC Application to CDOT S1.05A7590 UPRR Peps Lead Crossing - CDOT Submit Final PUC Application to CDOT S1.05A7590 UPRR Peps Lead Crossing - CDOT Submit Final PUC Application to CDOT S1.05A7590 UPRR Peps L		·	+					I
S1.05A7580 UPRR Pepsi Lead Crossing - Submit Draft PUC Application to CDOT 0 0 08-Mar-18 246 S1.05A7550 UPRR Pepsi Lead Crossing - CDOT Review 15 15 09-Mar-18 29-Mar-18 246 S1.05A7560 UPRR Pepsi Lead Crossing - Comment Resolution Meeting (Optional) 1 1 29-Mar-18 29-Mar-18 246 S1.05A7560 UPRR Pepsi Lead Crossing - Incorporate CDOT Comments 5 5 5 30-Mar-18 05-Apr-18 246 S1.05A7570 UPRR Pepsi Lead Crossing - Incorporate CDOT Comments 5 5 5 30-Mar-18 05-Apr-18 246 S1.05A7570 UPRR Pepsi Lead Crossing - Final PUC Application 5 10-Apr-18 12-Apr-18 246 S1.05A7590 UPRR Pepsi Lead Crossing - Final PUC Application Submittal S1.05A7580 UPRR Pepsi Lead Crossing - Submit Final PUC Application to CDOT S1.05A7580 UPRR Pepsi Lead Crossing - Submit Final PUC Application to CDOT S1.05A7580 UPRR Pepsi Lead Crossing - Submit Final PUC Application to CDOT S1.05A7590 UPRR Pepsi Lead Crossing - Submit Final PUC Application to CDOT S1.05A7580 UPRR Pepsi Lead Crossing - Submit Final PUC Application to CDOT S1.05A7590 UPRR Pepsi Lead Crossing - Submit Final PUC Application to CDOT S1.05A7590 UPRR Pepsi Lead Crossing - Submit Final PUC Application to CDOT S1.05A7590 UPRR Pepsi Lead Crossing - Submit Final PUC Application to CDOT S1.05A7590 UPRR Pepsi Lead Crossing - Submit Final PUC Application to CDOT S1.05A7440 UPRR Pepsi Lead Crossing - CDOT Document Processing S1.05A7490 UPRR Pepsi Lead Crossing - CDOT Submit Final PUC Application to PUC S1.05A7490 UPRR Pepsi Lead Crossing - CDOT Submit Final PUC Application to PUC S1.05A7430 UPRR Pepsi Lead Crossing - PUC Meetings / Hearings Support S1.05A7430 UPRR Pepsi Lead Crossing - PUC Meetings / Hearings Support S1.05A7620 UPRR Pepsi Lead Crossing - PUC Processing / Send Notice of Application Filed S1.05A7620 UPRR Pepsi Lead Crossing - Notice of Application Filed UPRR Pepsi Lead Crossing - Notice of Application Filed S1.05A7620 UPRR Pepsi Lead Crossing - Notice of Application Filed UPRR Pepsi Lead Crossing - Notice of Application Filed			0					
S1.05A7380 UPRR Pepsi Lead Crossing - Submit Draft PUC Application to CDOT 0 0 08-Mar-18 246	S1.05A7300	LIDDR Page Load Crossing C IV Document Processing	5	- 5	02 Mar 19	09 Mar 19	246	1 UDDD Pooki Look Cracking C M Dod mont Prachesing
S1.05A7550 UPRR Pepsi Lead Crossing - CDOT Review S1.05A7560 UPRR Pepsi Lead Crossing - CDOT Review S1.05A7560 UPRR Pepsi Lead Crossing - Incorporate CDOT Comments S1.05A7560 UPRR Pepsi Lead Crossing - Incorporate CDOT Comments S1.05A7570 UPRR Pepsi Lead Crossing - Incorporate CDOT Comments S1.05A7570 UPRR Pepsi Lead Crossing - Prepare Final PUC Application S1.05A7570 UPRR Pepsi Lead Crossing - Prepare Final PUC Application S1.05A7570 UPRR Pepsi Lead Crossing - Prepare Final PUC Application S1.05A7570 UPRR Pepsi Lead Crossing - Prepare Final PUC Application S1.05A7590 UPRR Pepsi Lead Crossing - Final PUC Application Submittal S1.05A7590 UPRR Pepsi Lead Crossing - Submit Final PUC Application to CDOT S1.05A7580 UPRR Pepsi Lead Crossing - Submit Final PUC Application to CDOT S1.05A7580 UPRR Pepsi Lead Crossing - CDOT Document Processing S1.05A7440 UPRR Pepsi Lead Crossing - CDOT Document Processing S1.05A7490 UPRR Pepsi Lead Crossing - CDOT Submit Final PUC Application to PUC S1.05A7590 UPRR Pepsi Lead Crossing - CDOT Submit Final PUC Application to PUC S1.05A7590 UPRR Pepsi Lead Crossing - CDOT Submit Final PUC Application to CDOT S1.05A7490 UPRR Pepsi Lead Crossing - CDOT Submit Final PUC Application to PUC S1.05A7590 UPRR Pepsi Lead Crossing - PUC Meetings / Hearings Support S1.05A7590 UPRR Pepsi Lead Crossing - PUC Meetings / Hearings Support S1.05A7590 UPRR Pepsi Lead Crossing - PUC Processing / Send Notice of Application Filed S1.05A7590 UPRR Pepsi Lead Crossing - PUC Processing / Send Notice of Application Filed S1.05A7590 UPRR Pepsi Lead Crossing - Notice of Application Filed S1.05A7590 UPRR Pepsi Lead Crossing - Notice of Application Filed S1.05A7590 UPRR Pepsi Lead Crossing - Notice of Application Filed S1.05A7590 UPRR Pepsi Lead Crossing - Notice of Application Filed S1.05A7590 UPRR Pepsi Lead Crossing - Notice of Application Filed			0	-	02-Wai-10			
S1.05A7540 UPRR Pepsi Lead Crossing - Comment Resolution Meeting (Optional) 1 1 29-Mar-18 246								
S1.05A7560 UPRR Pepsi Lead Crossing - Incorporate CDOT Comments 5 5 30-Mar-18 246 UPRR Pepsi Lead Crossing - Incorporate CDOT Comments 5 5 06-Apr-18 246 UPRR Pepsi Lead Crossing - Prepare Final PUC Application 5 5 06-Apr-18 246 UPRR Pepsi Lead Crossing - Final PUC Application 5 5 06-Apr-18 246 UPRR Pepsi Lead Crossing - Final PUC Application Submittal 0 0 0 12-Apr-18 246 UPRR Pepsi Lead Crossing - Final PUC Application Submittal 0 0 0 12-Apr-18 246 UPRR Pepsi Lead Crossing - CJV Document Processing 5 5 13-Apr-18 246 UPRR Pepsi Lead Crossing - CJV Document Processing 5 5 20-Apr-18 246 UPRR Pepsi Lead Crossing - Submit Final PUC Application to CDOT 0 19-Apr-18 246 UPRR Pepsi Lead Crossing - Submit Final PUC Application to CDOT 0 19-Apr-18 246 UPRR Pepsi Lead Crossing - Submit Final PUC Application to CDOT 0 0 19-Apr-18 246 UPRR Pepsi Lead Crossing - Submit Final PUC Application to CDOT 0 0 26-Apr-18 246 UPRR Pepsi Lead Crossing - CDOT Document Processing Submit Final PUC Application to PUC 0 0 26-Apr-18 246 UPRR Pepsi Lead Crossing - CDOT Submit Final PUC Application to PUC 0 0 26-Apr-18 246 UPRR Pepsi Lead Crossing - CDOT Submit Final PUC Application to PUC 0 0 26-Apr-18 246 UPRR Pepsi Lead Crossing - PUC Meetings / Hearings Support 96 27-Apr-18 12-Sep-18 246 UPRR Pepsi Lead Crossing - PUC Meetings / Hearings Support UPRR Pepsi Lead Crossing - PUC Processing / Send Notice of Application Filed UPRR Pepsi Lead Crossing - Notice of Application Filed UPRR Pepsi Lead Crossing - Notice of Application Filed UPRR Pepsi Lead Crossing - Notice of Application Filed UPRR Pepsi Lead Crossing - Notice of Application Filed UPRR Pepsi Lead Crossing - Notice of Application Filed UPRR Pepsi Lead Crossing - Notice of Application Filed UPRR Pepsi Lead Crossing - Notice of Application Filed UPRR Pepsi Lead Crossing - Notice of Application Filed UPRR Pepsi Lead Crossing - Notice of Application Filed UPRR Pepsi Lead Crossing - Notice of Application Filed UPRR Pepsi Lead Crossing - Notice of Application Filed UPRR Pepsi Lead Crossing			15	15				
■ \$1.05A7570 UPRR Pepsi Lead Crossing - Prepare Final PUC Application 5 5 06-Apr-18 12-Apr-18 246 UPRR Pepsi Lead Crossing - Final PUC Application Submittal 0 0 0 12-Apr-18 246 UPRR Pepsi Lead Crossing - Final PUC Application Submittal 0 0 0 12-Apr-18 246 UPRR Pepsi Lead Crossing - Final PUC Application Submittal 1 0 0 0 12-Apr-18 246 UPRR Pepsi Lead Crossing - CJV Document Processing 5 5 13-Apr-18 19-Apr-18 246 UPRR Pepsi Lead Crossing - CJV Document Processing 5 5 13-Apr-18 246 UPRR Pepsi Lead Crossing - Submit Final PUC Application to CDOT 0 0 19-Apr-18 246 UPRR Pepsi Lead Crossing - Submit Final PUC Application to CDOT 0 0 0 19-Apr-18 246 UPRR Pepsi Lead Crossing - CDOT Document Processing 5 5 20-Apr-18 246 UPRR Pepsi Lead Crossing - CDOT Document Processing 5 5 20-Apr-18 246 UPRR Pepsi Lead Crossing - CDOT Submit Final PUC Application to PUC 0 0 0 26-Apr-18 246 UPRR Pepsi Lead Crossing - CDOT Submit Final PUC Application to PUC 0 0 0 26-Apr-18 246 UPRR Pepsi Lead Crossing - CDOT Submit Final PUC Application to PUC 0 0 0 27-Apr-18 12-Sep-18 246 UPRR Pepsi Lead Crossing - PUC Meetings / Hearings Support 96 96 27-Apr-18 12-Sep-18 246 UPRR Pepsi Lead Crossing - PUC Meetings / Hearings Support UPRR Pepsi Lead Crossing - PUC Processing / Send Notice of Application Filed 0 0 0 17-May-18 246 UPRR Pepsi Lead Crossing - Notice of Application Filed 0 0 0 17-May-18 246 UPRR Pepsi Lead Crossing - Notice of Application Filed 0 0 0 17-May-18 246 UPRR Pepsi Lead Crossing - Notice of Application Filed 0 0 0 17-May-18 246 UPRR Pepsi Lead Crossing - Notice of Application Filed 0 0 0 17-May-18 246 UPRR Pepsi Lead Crossing - Notice of Application Filed 0 0 0 17-May-18 246 UPRR Pepsi Lead Crossing - Notice of Application Filed 0 0 0 17-May-18 246 UPRR Pepsi Lead Crossing - Notice of Application Filed 0 0 0 17-May-18 246 UPRR Pepsi Lead Crossing - Notice of Application Filed 0 0 17-May-18 246 UPRR Pepsi Lead Crossing - Notice of Application Filed 0 0 17-May-18 246 UPRR Pepsi Lead Crossing - Notice of Application Filed 0 0 17-Ma	S1.05A7540	UPRR Pepsi Lead Crossing - Comment Resolution Meeting (Optional)	1	1	29-Mar-18	29-Mar-18	246	t 'UPRR Pepsi Lead Crossing - Comment Resolution Meeting (Optional):
□ S1.05A7600 UPRR Pepsi Lead Crossing - Final PUC Application Submittal 0 0 0 12-Apr-18 246	■ S1.05A7560	UPRR Pepsi Lead Crossing - Incorporate CDOT Comments	5	5	30-Mar-18	05-Apr-18	246	UPRR Pepsi Lead Crossing - Incorporate CDOT Comments
S1.05A7590 UPRR Pepsi Lead Crossing - CJV Document Processing			5	5	06-Apr-18	12-Apr-18	246	
S1.05A7580 UPRR Pepsi Lead Crossing - Submit Final PUC Application to CDOT 0 0 19-Apr-18 246 UPRR Pepsi Lead Crossing - Submit Final PUC Application to CDOT 0 0 19-Apr-18 246 UPRR Pepsi Lead Crossing - CDOT Document Processing 5 5 20-Apr-18 26-Apr-18 246 UPRR Pepsi Lead Crossing - CDOT Document Processing 0 0 0 26-Apr-18 246 UPRR Pepsi Lead Crossing - CDOT Submit Final PUC Application to PUC 0 0 0 26-Apr-18 246 UPRR Pepsi Lead Crossing - CDOT Submit Final PUC Application to PUC 0 0 0 26-Apr-18 246 UPRR Pepsi Lead Crossing - CDOT Submit Final PUC Application to PUC 0 0 0 27-Apr-18 12-Sep-18 246 UPRR Pepsi Lead Crossing - PUC Meetings / Hearings Support 96 96 27-Apr-18 12-Sep-18 246 UPRR Pepsi Lead Crossing - PUC Processing / Send Notice of Application Filed 15 15 27-Apr-18 17-May-18 246 UPRR Pepsi Lead Crossing - PUC Processing / Send Notice of Application Filed 0 0 0 17-May-18 246 UPRR Pepsi Lead Crossing - Notice of Application Filed ● UPRR Pepsi	■ S1.05A7600	UPRR Pepsi Lead Crossing - Final PUC Application Submittal	0	0		12-Apr-18	246	UPRR Pepsi Lead Crossing - Final PUC Application Submittal
S1.05A7580 UPRR Pepsi Lead Crossing - Submit Final PUC Application to CDOT 0 0 19-Apr-18 246 UPRR Pepsi Lead Crossing - Submit Final PUC Application to CDOT 0 0 19-Apr-18 246 UPRR Pepsi Lead Crossing - CDOT Document Processing 5 5 20-Apr-18 26-Apr-18 246 UPRR Pepsi Lead Crossing - CDOT Document Processing 0 0 0 26-Apr-18 246 UPRR Pepsi Lead Crossing - CDOT Submit Final PUC Application to PUC 0 0 0 26-Apr-18 246 UPRR Pepsi Lead Crossing - CDOT Submit Final PUC Application to PUC 0 0 0 26-Apr-18 246 UPRR Pepsi Lead Crossing - CDOT Submit Final PUC Application to PUC 0 0 0 27-Apr-18 12-Sep-18 246 UPRR Pepsi Lead Crossing - PUC Meetings / Hearings Support 96 96 27-Apr-18 12-Sep-18 246 UPRR Pepsi Lead Crossing - PUC Processing / Send Notice of Application Filed 15 15 27-Apr-18 17-May-18 246 UPRR Pepsi Lead Crossing - PUC Processing / Send Notice of Application Filed 0 0 0 17-May-18 246 UPRR Pepsi Lead Crossing - Notice of Application Filed ● UPRR Pepsi	■ S1.05A7590	UPRR Pepsi Lead Crossing - CJV Document Processing	5	5	13-Apr-18	19-Apr-18	246	UPRR Pepsi; Lead Crossing - CJV Document Processing
S1.05A7490 UPRR Pepsi Lead Crossing - CDOT Submit Final PUC Application to PUC □ S1.05A7630 UPRR Pepsi Lead Crossing - PUC Meetings / Hearings Support 96 96 27-Apr-18 12-Sep-18 246 □ S1.05A7430 UPRR Pepsi Lead Crossing - PUC Processing / Send Notice of Application Filed 15 15 27-Apr-18 17-May-18 246 □ UPRR Pepsi Lead Crossing - PUC Processing / Send Notice of Application Filed □ S1.05A7620 UPRR Pepsi Lead Crossing - Notice of Application Filed 0 0 17-May-18 246 □ UPRR Pepsi Lead Crossing - Notice of Application Filed • UPRR Pepsi Lead Crossing - Notice of Application Filed			0	0		· · · · · · · · · · · · · · · · · · ·		
S1.05A7490 UPRR Pepsi Lead Crossing - CDOT Submit Final PUC Application to PUC □ S1.05A7630 UPRR Pepsi Lead Crossing - PUC Meetings / Hearings Support 96 96 27-Apr-18 12-Sep-18 246 □ S1.05A7430 UPRR Pepsi Lead Crossing - PUC Processing / Send Notice of Application Filed 15 15 27-Apr-18 17-May-18 246 □ UPRR Pepsi Lead Crossing - PUC Processing / Send Notice of Application Filed □ S1.05A7620 UPRR Pepsi Lead Crossing - Notice of Application Filed 0 0 17-May-18 246 □ UPRR Pepsi Lead Crossing - Notice of Application Filed • UPRR Pepsi Lead Crossing - Notice of Application Filed	C1.05A7440	LIDDD Page Load Crassing CDOT Pagement Processing	F		20 Apr 10	26 10	040	I I IDDD David Cooding CDDT Deburdent Branching
S1.05A7630 UPRR Pepsi Lead Crossing - PUC Meetings / Hearings Support 96 96 27-Apr-18 12-Sep-18 246 UPRR Pepsi Lead Crossing - PUC Meetings / Hearings Support 96 96 27-Apr-18 17-May-18 246 UPRR Pepsi Lead Crossing - PUC Processing / Send Notice of Application Filed 15 15 27-Apr-18 17-May-18 246 UPRR Pepsi Lead Crossing - Notice of Application Filed 0 0 0 17-May-18 246 UPRR Pepsi Lead Crossing - Notice of Application Filed 0 0 17-May-18 246			0		20-Apr-18	· ·		<u>.</u>
S1.05A7430 UPRR Pepsi Lead Crossing - PUC Processing / Send Notice of Application Filed 15 15 27-Apr-18 17-May-18 246 UPRR Pepsi Lead Crossing - PUC Processing / Send Notice of Application Filed 5 15 27-Apr-18 17-May-18 246 UPRR Pepsi Lead Crossing - Notice of Application Filed 5 17-May-18 246 UPRR Pepsi Lead Crossing - Notice of Application Filed 5 17-May-18 246 UPRR Pepsi Lead Crossing - Notice of Application Filed 5 17-May-18 246 UPRR Pepsi Lead Crossing - Notice of Application Filed 5 17-May-18 246 UPRR Pepsi Lead Crossing - Notice of Application Filed 5 17-May-18 246 UPRR Pepsi Lead Crossing - Notice of Application Filed 5 17-May-18 246 UPRR Pepsi Lead Crossing - Notice of Application Filed 5 17-May-18 246 UPRR Pepsi Lead Crossing - Notice of Application Filed 5 17-May-18 246 UPRR Pepsi Lead Crossing - Notice of Application Filed 5 17-May-18 246 UPRR Pepsi Lead Crossing - Notice of Application Filed 5 17-May-18 246 UPRR Pepsi Lead Crossing - Notice of Application Filed 5 17-May-18 246 UPRR Pepsi Lead Crossing - Notice of Application Filed 5 17-May-18 246 UPRR Pepsi Lead Crossing - Notice of Application Filed 5 17-May-18 246 UPRR Pepsi Lead Crossing - Notice of Application Filed 5 17-May-18 246 UPRR Pepsi Lead Crossing - Notice of Application Filed 5 17-May-18 246 UPRR Pepsi Lead Crossing - Notice of Application Filed 5 17-May-18 246 UPRR Pepsi Lead Crossing - Notice of Application Filed 5 17-May-18 246 UPRR Pepsi Lead Crossing - Notice of Application Filed 5 17-May-18 246 UPRR Pepsi Lead Crossing - Notice of Application Filed 5 17-May-18 246 UPRR Pepsi Lead Crossing - Notice of Application Filed 5 17-May-18 246 UPRR Pepsi Lead Crossing - Notice OPRR Pepsi Lead Crossing - N	_	· · · · · · · · · · · · · · · · · · ·		-				
■ S1.05A7620 UPRR Pepsi Lead Crossing - Notice of Application Filed 0 0 17-May-18 246	S1.05A7630	UPRR Pepsi Lead Crossing - PUC Meetings / Hearings Support	96	96	27-Apr-18	12-Sep-18	246	ÜPRR Pépsi Lead Cròssing - РÜС Méetings/ Héarings Support
	S1.05A7430	UPRR Pepsi Lead Crossing - PUC Processing / Send Notice of Application Filed	15	15	27-Apr-18	17-May-18	246	🔲 UPRR Pépsi Lead Crossing - РФС Processing / Send Notice of Application Filed
🔳 🝙 S1.05A7500 UPRR Pepsi Lead Crossing - PUC Application Notification Period 22 2 18-May-18 19-Jun-18 246	S1.05A7620	UPRR Pepsi Lead Crossing - Notice of Application Filed	0	0		17-May-18	246	
	S1.05A7500	UPRR Pepsi Lead Crossing - PUC Application Notification Period	22	22	18-May-18	19-Jun-18	246	📮 UPRR Pepsi Lead Crossing - PUC Application Notification Períod
S1.05A7510 UPRR Pepsi Lead Crossing - PUC Deems Application Complete 15 15 20-Jun-18 11-Jul-18 246 🗓 UPRR Pepsi Lead Crossing - PUC Deems Application Complete	S1.05A7510	UPRR Pepsi Lead Crossing - PUC Deems Application Complete	15	15	20-Jun-18	11-Jul-18	246	📮 ÜPRR Pepsi;Lead Grössing - PUC Deems Application Complete:

Orgl Dur Rem Dur Start Finish

Actual Work ◆ Milestone

Page 56 of 399 TASK filter: All Activities



	Activity Name	Orgi Dui	Rem Dur	Start	Finish	Float 20	17 2018 2019 2020 2021 2022 2023 J S J J J J J J J
S1.05A7610	UPRR Pepsi Lead Crossing - PUC Application Deemed Complete	0	0		11-Jul-18	246	◆ UPRR Pepsi;Lead Crossing - PUC Application Deemed Complete:
C1 05 47500	LIDDD Danai Load Creasing DUC Java Order	44	44	10 1.110	10 Con 10	046	LUDDD Despit and Orogens - DUC hour Order
S1.05A7520	UPRR Pepsi Lead Crossing - PUC Issue Order	44	44	12-Jul-18	12-Sep-18	246	UPRR Pepsi Lead Crossing - PUC Issue Order ◆ UPRR Pepsi Lead Crossing - PUC Application Approved
S1.05A7530	UPRR Pepsi Lead Crossing - PUC Application Approved	0	0	00 N - 47	12-Sep-18	246	₩ UPHH Pepsitead Crossing - PUC Application Approved
<u> </u>	(60% Level) Plan Package	94	94	03-Nov-17	20-Mar-18	281	
X1.20.15.1010	UPRR Pepsi Lead Crossing - 60% Design	94	94	03-Nov-17	20-Mar-18	281	UPRR Pepsi Lead Crossing - 60% Design
X1.20.15.1020	UPRR Pepsi Lead Crossing - Roadway Geometry Check	3	3	03-Nov-17	07-Nov-17	246	I : UPRR Pepsi Lead Orossing - Roadway Geometry Oheck
X1.20.15.1030	UPRR Pepsi Lead Crossing - Prepare 60% Design	30	30	08-Nov-17	21-Dec-17	246	: UPRR Pepsi Lead Crossing - Prepare 60% Design:
X1.20.15.1040	UPRR Pepsi Lead Crossing - Drawing Production (CADD)	30	30	15-Nov-17	29-Dec-17	246	UPRR:Pepsi Lead Crossing:-:Drawing:Production (CADD)
X1.20.15.1050	UPRR Pepsi Lead Crossing - 60% Design Package	0	0		29-Dec-17	246	♦ UPRR Pepsi Lead Crossing - 60% Design Package
X1.20.15.1055	UPRR Pepsi Lead Crossing - 60% Traffic - UPRR Pepsi Lead Crossing	10	10	02-Jan-18	15-Jan-18	251	D UPRR Pepsi Lead Crossing - 60% Traffic - UPRR Pepsi Lead Crossing
X1.20.15.1080	UPRR Pepsi Lead Crossing - QC / CJV / Interdiscipline	5	5	02-Jan-18	08-Jan-18	246	II ÜPRR Pepsi Lead Crossing - QC / CJV / Interdiscipline
X1.20.15.1090	UPRR Pepsi Lead Crossing - Finalize 60% Design Package	5	5	09-Jan-18	15-Jan-18	246	IL UPRR Pepsi Lead Crossing - Finalize 60% Design Package
X1.20.15.1100	UPRR Pepsi Lead Crossing - Submit (60% Level) Plan Package to CJV	0	0		15-Jan-18	246	● UPRR Pepsi; Lead Crossing - Submit (60% Level); Plan Package to CJV
X1.20.15.1110	UPRR Pepsi Lead Crossing - CJV Document Processing	5	5	16-Jan-18	22-Jan-18	246	II, UPRR Pepsi Lead Crossing;- CJV Document Processing
X1.20.15.1120	UPRR Pepsi Lead Crossing - Submit (60% Level) Plan Package to UPRR / CDOT	0	0		22-Jan-18	246	♦ UPRR Pepsi Lead Crossing:- Submit.(60% Level) Plan Package to UPRR:/ CDOT
X1.20.15.1130	UPRR Pepsi Lead Crossing - UPRR Review 60% Package (4 weeks)	20	20	23-Jan-18	19-Feb-18	272	☐: UPRR Pepsì Lead Crossing - UPRR Review 60% Package (4 weeks)
■ X1.20.15.1140	UPRR Pepsi Lead Crossing - CDOT Review	15	15	06-Feb-18	26-Feb-18	272	□ :UPRR: Pepsi Lead Crossing: - CDOT: Review
X1.20.15.1150	UPRR Pepsi Lead Crossing - Comment Resolution Meeting (UPRR / CDOT)	1	1	27-Feb-18	27-Feb-18	272	UPRR Pepsi Lead Crossing: Comment Resolution Meeting (UPRR / CDQT)
X1.20.10.1100	,	<u>'</u>	'				
X1.20.15.1160	UPRR Pepsi Lead Crossing - Incorporate UPRR / CDOT Comments	10	10	28-Feb-18	13-Mar-18	281	☐ UPRR Pepsi:Lead Crossing - Incorporate UPRR /:CDOT: Comments:
X1.20.15.1170	UPRR Pepsi Lead Crossing - Submit Final (60% Level) Plan Package to CJV	0	0		13-Mar-18	281	♥ UPRR Pepsi Lead Crossing - Submit Final (60% Level) Plan Package to CJV
X1.20.15.1180	UPRR Pepsi Lead Crossing - CJV Document Processing	5	5	14-Mar-18	20-Mar-18	281	II: UPRR Pepsi Lead Crossing - CJV Document Processing
X1.20.15.1190	UPRR Pepsi Lead Crossing - Submit Final (60% Level) Plan Package to UPRR	0	0		20-Mar-18	281	◆ UPRR Pepsi Lead Crossing - Submit Final (60% Level) Plan Package to UPRR
UPRR Pepsi Lead Crossing -	Final (100% Level) Plan Package	81	81	07-Feb-18	31-May-18	287	
X1.20.20.1000	UPRR Pepsi Lead Crossing - 100% Design	81	81	07-Feb-18	31-May-18	287	UPRR Pepsi Lead Crossing: 100% Design
X1.20.20.1010	UPRR Pepsi Lead Crossing - Design Revisions	15	15	07-Feb-18	27-Feb-18	282	:□ :UPRR: Pepsi Lead Crossing;- Design: Revisions;
X1.20.20.1020	UPRR Pepsi Lead Crossing - Drawing Revisions (CADD)	15	15	07-Feb-18	27-Feb-18	282	:☐ :UPRR: Pepsi Lead Crossing: - Drawling: Revisions (CADD)
X1.20.20.1030	UPRR Pepsi Lead Crossing - Special Provisions	10	10	28-Feb-18	13-Mar-18	272	UPRR Pepsi Lead Crossing - Special Provisions
X1.20.20.1040	UPRR Pepsi Lead Crossing - Final Drainage Memo	3	3	14-Mar-18	16-Mar-18	274	I UPRR Pepsi Lead Crossing - Final Drainage Memo
X1.20.20.1050	UPRR Pepsi Lead Crossing - 100% Plan Package	5	5	14-Mar-18	20-Mar-18	272	II UPRR Pensi Lead Crossing - 100% Plan Package
X1.20.20.1080	UPRR Pepsi Lead Crossing - QC / CJV / Interdiscipline	5	5	21-Mar-18	27-Mar-18	272	It: UPRR: Pepsi Lead Crossing: - QC: / CJV / Interdiscipline
X1.20.20.1090	UPRR Pepsi Lead Crossing - Final Design	5	5	28-Mar-18	03-Apr-18	272	I UPRR Pepsi Lead Crossing: Final Design
X1.20.20.1100	UPRR Pepsi Lead Crossing - Submit Final (100% Level) Plan Package to CJV	0	0	20 Mai 10	03-Apr-18	272	◆ UPRR Pepsi Lead Crossing - Submit Final (100% Level) Plan Package to CJV
■ X1.20.20.1110	UPRR Pepsi Lead Crossing - CJV Document Processing	5	5	04-Apr-18	10-Apr-18	272	1 UPRR Pepsi Léad Cróssing - CJV Document Processing
X1.20.20.1120	UPRR Pepsi Lead Crossing - Submit Final (100% Level) Plan Package to UPRR	0	0		10-Apr-18	272	♦ UPRR Pepsi Léad Créssing - Submit Final (100% Lével) Plan Package to UPRR / CDOT
X1.20.20.1120	/ CDOT				10710110		
X1.20.20.1130	UPRR Pepsi Lead Crossing - UPRR Review (4 weeks)	20	20	11-Apr-18	08-May-18	272	☐ UPRR Pepsi Lead Crossing - UPRR Review (4 weeks)
X1.20.20.1140	UPRR Pepsi Lead Crossing - CDOT Review	15	15	25-Apr-18	15-May-18	272	☐ UPRR Pepsi Lead Crossing - CDOT Review
X1.20.20.1150	UPRR Pepsi Lead Crossing - Comment Resolution Meeting (UPRR)	1	1	16-May-18	16-May-18	272	UPRR Pepsi;Lead Crossing - Comment Resolution Meeting (UPRR)
X1.20.20.1160	UPRR Pepsi Lead Crossing - Incorporate UPRR / CDOT Comments	5	5	17-May-18	23-May-18	287	I: UPRR Pepsi Lead Crossing - Incorporate UPRR / CDOT Comments:
X1.20.20.1170	UPRR Pepsi Lead Crossing - Submit Final (100% Level) Plan Package to CJV	0	0		23-May-18	287	♦ UPRR Pegsi Lead Crossing - Submit:Final (100% Level) Plan Package to CJV
— V1 00 00 1100	LIDDD Daniel and Constitute C. IV/ Decompate Dispersion			04 May 10	04 May 10	007	
X1.20.20.1180 X1.20.20.1190	UPRR Pepsi Lead Crossing - CJV Document Processing UPRR Pepsi Lead Crossing - Submit Final (100% Level) Plan Package to UPRR	5 0	0	24-May-18	31-May-18 31-May-18	287 287	It :UPRR Pepsi Lead Crossing: - CJV Document Processing ◆: UPRR Pepsi Lead Crossing: - Submit Final (100% Level) Plan Package to: UPRR:
UPRR Pepsi Lead Crossing -	Release for Construction (RFC)	87	87	17-May-18	19-Sep-18	246	
X1.20.30.1010	UPRR Pepsi Lead Crossing - Release for Construction (RFC)	87	87	17-May-18	19-Sep-18	246	UPRR Pepsi Lead Crossing - Release for Construction (RFC)
X1.20.30.1000	UPRR Pepsi Lead Crossing - Design/Drawings Revisions	10	10	17-May-18	31-May-18	272	UPRR Pepsi Lead Crossing - Design/Drawings Revisions
X1.20.30.1020	UPRR Pepsi Lead Crossing - Update Special Provisions	5	5	24-May-18	31-May-18	272	UPRR Pepsi Lead Crossing - Update Special Provisions
X1.20.30.1030	UPRR Pepsi Lead Crossing - RFC Documents	5	5	01-Jun-18	07-Jun-18	272	UPRR Pepsi Lead Crossing - RFC Documents
X1.20.30.1060	UPRR Pepsi Lead Crossing - QC / CJV / Interdiscipline	5	5	08-Jun-18	14-Jun-18	272	I UPRR Pepsi Lead Crossing - QC / CJV / Interdiscipline
X1.20.30.1000 X1.20.30.1070	UPRR Pepsi Lead Crossing - QC / CSV / Interdiscipline UPRR Pepsi Lead Crossing - Finalize RFC Package	5	5	15-Jun-18	21-Jun-18	272	I UPRR Pepsi Lead Crossing - Finalize RFC Package
	·						

◆ Milestone

Actual Work

Page 57 of 399 TASK filter: All Activities





	Activity Name	Orgl Dur	Rem Dur	Start	Finish	Total Float		2019 2020 2021 2022 2023
X1.20.30.1080	UPRR Pepsi Lead Crossing - Release for Construction (RFC) Submittal to CJV	0	0		21-Jun-18	272		Repsi Lead Crossing: Release for Construction (RFC): Submittal to CJV
X1.20.30.1090	UPRR Pepsi Lead Crossing - CJV Document Processing	5	5	22-Jun-18	28-Jun-18	272		RiPepsi Lead Crossing: - CJV Document Processing
X1.20.30.1100	UPRR Pepsi Lead Crossing - Release for Construction (RFC) Submittal to CDOT / UPRR	0	0		28-Jun-18	272		R:Pepsi Lead Crossing:- Release for Construction (RFC) Submittal to CDOT / UPRR
X1.20.30.1110	UPRR Pepsi Lead Crossing - UPRR Review	20	20	29-Jun-18	27-Jul-18	272	□ UP	RR Pepsi Lead Crossing - UPRR Review
X1.20.30.1120	UPRR Pepsi Lead Crossing - CDOT Review	15	15	16-Jul-18	03-Aug-18	272		RR Pepsi Léad Crossing - CDOT Review
X1.20.30.1130	UPRR Pepsi Lead Crossing - Comment Resolution Meeting	1	1	06-Aug-18	06-Aug-18	272		RR Pepsi Lead Crossing - Comment Resolution Meeting
X1.20.30.1140	UPRR Pepsi Lead Crossing - Acceptance	0	0		12-Sep-18	246		JPRR Pepsi Lead Crossing - Acceptance
X1.20.30.1150	UPRR Pepsi Lead Crossing - Final RFC	5	5	13-Sep-18	19-Sep-18	246		UPRR Pepsi Lead Crossing + Final RFC
X1.20.30.1160	UPRR Pepsi Lead Crossing - RFC Documents to Field	0	0	·	19-Sep-18	246		UPRR Pepsi Lead Crossing - RFC Documents to Field
📥 Area 1 - Pavement Markings, Si	ignalization and Lighting	116	116	27-Sep-18	13-Mar-19	125		
Area 1 - Pavement Markings	, Signalization and Lighting - Final (100% Level) Plan Package	71	71	27-Sep-18	09-Jan-19	125		
T1.20.20.1030	Area 1 Markings, Signalization - 100% Design	71	71	27-Sep-18	09-Jan-19	125		Area 1 Markings, Signalization - 100% Design
T1.20.20.1020	Area 1 Markings, Signalization - 46th Ave North Marking /Signing / Lighting / Signalization	10	10	27-Sep-18	10-Oct-18	145		Area 1 Markings, Signalization:- 46th Ave North Marking (Signing / Lighting:/ Signalization:
T1.20.20.1040	Area 1 Markings, Signalization - Interdiscipline Coordination	35	35	27-Sep-18	14-Nov-18	125		1 : Area 1 Markings, Signalization :- Interdiscipline Coordination
T1.20.20.1050	Area 1 Markings, Signalization - Permanent Lighting Plans	30	30	27-Sep-18	07-Nov-18	125		I Area 1 Markings, Signalization - Permanent Lighting Plans
T1.20.20.1060	Area 1 Markings, Signalization - Signing	30	30	27-Sep-18	07-Nov-18	125		I Area 1 Markings, Signalization - Signing
T1.20.20.1070	Area 1 Markings, Signalization - Pavement Marking Plans	30	30	27-Sep-18	07-Nov-18	125		Area 1 Markings, Signalization - Pavement Marking Plans
T1.20.20.1080	Area 1 Markings, Signalization - Permanent Ramp Meter Plans	30	30	27-Sep-18	07-Nov-18	130		1 Area 1 Markings; Signalization - Permanent Ramp Meter Plans
T1.20.20.1090	Area 1 Markings, Signalization - Permanent Ramp Metering Timing Plans	30	30	27-Sep-18	07-Nov-18	125		1 Area 1 Markings; Signalization - Permanent Ramp Metering Timing Plans:
T1.20.20.1100	Area 1 Markings, Signalization - Permanent Traffic Signal Timing Plans	30	30	27-Sep-18	07-Nov-18	130] Area 1 Markings, Signalization - Permanent Traffic Signal Timing Plans
T1.20.20.1110	Area 1 Markings, Signalization - Lighting Design, Materials, Elec Calcs	30	30	27-Sep-18	07-Nov-18	130] Area 1 Markings, Signalization - Lighting Design, Materials, Elec Calcs
T1.20.20.1120	Area 1 Markings, Signalization - Permanent Traffic Signalization Plans	30	30	27-Sep-18	07-Nov-18	125		1 Area 1 Markings, Signalization - Permanent Traffic Signalization Plans
T1.20.20.1130	Area 1 Markings, Signalization - 100% Plan Package	5	5	08-Nov-18	14-Nov-18	125		II: Area 1 Markings, Signalization:-100% Plan Package
T1.20.20.1160	Area 1 Markings, Signalization - QC / CJV / Interdiscipline	5	5	15-Nov-18	21-Nov-18	125		II. Area it Markings, Signalization - QC / CJN / Interdiscipline
T1.20.20.1170	Area 1 Markings, Signalization - Final Design	5	5	26-Nov-18	30-Nov-18	125		I Area 1 Markings, Signalization - Final Design
T1.20.20.1180	Area 1 Markings, Signalization - Submit Final (100% Level) Plan Package to CJV	0	0		30-Nov-18	125		→ Area 1 Markings, Signalization - Submit Final (100% Level) Plan Package to CJV
T1.20.20.1190	Area 1 Markings, Signalization - CJV Document Processing	5	5	03-Dec-18	07-Dec-18	125		I Area 1 Markings, Signalization - CJV Document Processing
T1.20.20.1200	Area 1 Markings, Signalization - Submit Final (100% Level) Plan Package to CDOT	0	0		07-Dec-18	125		♦ Area 1 Markings; \$ignalization - \$ubmit;Final (100% Level);Plan;Package to CDOT
T1.20.20.1210	Area 1 Markings, Signalization - CDOT Review	15	15	10-Dec-18	31-Dec-18	125		□ Aręa;1: Markings, Signalízation - CDOT Review
T1.20.20.1220	Area 1 Markings, Signalization - Comment Resolution Meeting (Mandatory)	1	1	02-Jan-19	02-Jan-19	125		I⊹Area 1 Markings, Signalization - Comment Resolution Meeting (Mandatory)
■ T1.20.20.1230	Area 1 Markings, Signalization - CDOT Comment Incorporation / Disposition	5	5	03-Jan-19	09-Jan-19	125		II : Area 1 Markings; Signalization - CDOT Comment Incorporation / Disposition
	, Signalization and Lighting - Release for Construction (RFC)	52	52	31-Dec-18	13-Mar-19	125		
T1.20.30.1010	Area 1 Markings, Signalization - Release for Construction (RFC)	52	52	31-Dec-18	13-Mar-19	125		Area 1 Markings, Signalization - Release for Construction (RFC)
= T1 00 00 1000	Avec 4 Maultions Circultation Design/Duranismo Designs	10	10	01 Dec 10	14 lan 10	105		Distriction Destriction
T1.20.30.1000	Area 1 Markings, Signalization - Design/Drawings Revisions	10	10	31-Dec-18	14-Jan-19	125		Area 1 Markings, Signalization - Design/Drawings Revisions
T1.20.30.1020 T1.20.30.1030	Area 1 Markings, Signalization - Update Special Provisions Area 1 Markings, Signalization - RFC Documents	5 3	5 3	08-Jan-19 15-Jan-19	14-Jan-19 17-Jan-19	125 125		II. Area 1 Markings, Signalization - Update Special Provisions II. Area 1 Markings, Signalization - RFC Documents
T1.20.30.1030	Area 1 Markings, Signalization - Arc Documents Area 1 Markings, Signalization - QC / CJV / Interdiscipline	5	5	18-Jan-19	24-Jan-19	125		I Area i Markings, Signalization - QC / CJV/ Interdiscipline
T1.20.30.1070	Area 1 Markings, Signalization - QC / COV / Interdiscipline Area 1 Markings, Signalization - Finalize RFC Package	5	5	25-Jan-19	31-Jan-19	125		ा , श्राच्या । Markings, Signalization - Finalize RFC Package
T1.20.30.1070	Area 1 Markings, Signalization - Release for Construction (RFC) Submittal to CJV	0	0	25 0011-19	31-Jan-19	125		Area 1: Markings, Signalization - Release for Construction (RFC):Submittal to OJV
T1.20.30.1090	Area 1 Markings, Signalization - CJV Document Processing	5	5	01-Feb-19	07-Feb-19	125		Area 1 Markings, Signalization - CJV Document Processing
T1.20.30.1100	Area 1 Markings, Signalization - Release for Construction (RFC) Submittal to CDOT	0	0	555 15	07-Feb-19	125		◆ Area 1 Markings, Signalization - Release for Construction (RFC) Submittal to CDOT
T1.20.30.1110	Area 1 Markings, Signalization - CDOT Review	15	15	08-Feb-19	28-Feb-19	125		□ Aréa 1 Markings, Signalization - CDOT Réview
T1.20.30.1120	Area 1 Markings, Signalization - Comment Resolution Meeting	1	1	01-Mar-19	01-Mar-19	125		I Area 1 Markings, Signalization - Comment Resolution Meeting
T1.20.30.1130	Area 1 Markings, Signalization - Acceptance	0	0		01-Mar-19	128		♦ Area 1 Markings, Signalization - Acceptance
T1.20.30.1140	Area 1 Markings, Signalization - CDOT Comment Incorporation / Disposition	5	5	04-Mar-19	08-Mar-19	125		I Area 1 Markings; Signalization - CDOT Comment Incorporation / Disposition
T1.20.30.1150	Area 1 Markings, Signalization - Final RFC Package	5	5	07-Mar-19	13-Mar-19	125		II. Area 1 Markings, Signalization - Final RFC Package
T1.20.30.1160	Area 1 Markings, Signalization - RFC Documents to Field	0	0		13-Mar-19	125		♦ Area 1 Markings, Signalization - RFC Documents to Field:
		365	365	29-Aug-17	02-Jul-19	666	+ - - + - - + - - + - - + - -	4 - P - IP - 4 - P - IP 1 1 1 1

Page 58 of 399
TASK filter: All Activities

Actual Work

◆ Milestone



Activity	ID	Activity Name	Orgl Dur	Rem Dur	Start	Finish	Total Float 201	
							J,	
	Area 1 Bridges	D : B:L B : 0 L #4	325	325	29-Aug-17	29-Apr-19	706	
	BRC1	Begin Bridge Review Cycle #1	0	0		10-Nov-17	3	Begin Bridge Review Cycle #1 Begin Bridge Review Cycle #1
	BRC2	Begin Bridge Review Cycle #2	0	0		17-Nov-17	3	♦ Begin Bridge Review Cycle #2
	BRC3	Begin Bridge Review Cycle #3	0	0		01-Dec-17	3	♦ Begin Bridge Review Cycle #3
	BRC4	Begin Bridge Review Cycle #4	-	0		08-Dec-17	3	♦ Begin Bridge Review Cycle #4
	BRC5	Begin Bridge Review Cycle #5	0	0		22-Dec-17 29-Dec-17	3	♦ Begin Bridge Review Cycle #5
	BRC6 BRC7	Begin Bridge Review Cycle #6 Begin Bridge Review Cycle #7	0	0		12-Jan-18	3	♦ Begin Bridge Review Cycle #6 Begin Bridge Review Cycle #7:
	BRC8	Begin Bridge Review Cycle #8	0	0		19-Jan-18	3	
	DS2	Begin Design Stage 2	0	0		16-Feb-18	27	
	DS2	Begin Design Stage 3	0	0		06-May-18	39	
	BRC9	Begin Bridge Review Cycle #9	0	0		15-Jun-18	39	Begin Besign Stage S Begin Bridge Review Cycle #9:
	BRC10	Begin Bridge Review Cycle #10	0	0		22-Jun-18	3	♦ Begiri Bridge Review Cycle #10
	BRC11	Begin Bridge Review Cycle #11	0	0		06-Jul-18	3	◆ Begin Bridge Review Cycle #11
	DS4	Begin Design Stage 4	0	0		07-Jul-18	50	Begin Design Stage 4 Begin Design Stage 4
	BRC12	Begin Bridge Review Cycle #12	0	0		10-Aug-18	3	Begin Bridge Review Cycle;#12 Begin Bridge Review Cycle;#12
	DS5	Begin Design Stage 5	0	0		21-Sep-18	3	◆ Begirl Design Stage 5
	S1.05.A - E-17-AEW UPRR	0 0	261	261	20-Sep-17	28-Sep-18	106	₩ Degin besgin bage 5
		- Permitting / Applications	164	164	10-Jan-18		122	
		170 - Public Utilities Commission (PUC) Applications	164	164	10-Jan-18	29-Aug-18	122	
	■ S1.05A1380	S1.05.A - UPRR - PUC Application #1	164	164	10-Jan-18	29-Aug-18	122	S1.05.A - UPRR - PUC Application;#1
	S1.05A1430	S1.05.A - UPRR - Prepare Draft PUC Application	20	20	10-Jan-18	06-Feb-18	122	S1:.05:A-:UPRR- Prepare Draft:PUC Application
	S1.05A1480	S1.05.A - UPRR - QC / CJV / Interdiscipline	5	5	07-Feb-18	13-Feb-18	122	II S1.05.A - UPRR - QC //CJV / Interdiscipline
	S1.05A1530	S1.05.A - UPRR - Finalize	3	3	14-Feb-18	16-Feb-18	122	I S1.05.A - UPRR - Finalize
	S1.05A1540	S1.05.A - UPRR - Draft PUC Application Submittal	0	0		16-Feb-18	122	♦ \$1.05.A - UPRR - Draft PUC Application Submittal
	S1.05A1550	S1.05.A - UPRR - CJV Document Processing	5	5	19-Feb-18	23-Feb-18	122	I S1.05.A - UPRR - CJV Document Processing
	S1.05A1560	S1.05.A - UPRR - Submit Draft PUC Application to CDOT	0	0		23-Feb-18	122	♦ St. 0.5.A - UPR B - Submit Draft PUC Application to CDOT
	S1.05A1570	S1.05.A - UPRR - CDOT Review - PUC	15	15	26-Feb-18	16-Mar-18	122	S1.05.A-UPRR-CDOT Review - PUC
	■ S1.05A1590	S1.05.A - UPRR - Comment Resolution Meeting (Optional)	1	1	16-Mar-18	16-Mar-18	122	I S1.05.A - UPR:R - Comment:Resolution Meeting (Optional)
	■ S1.05A1600	S1.05.A - UPRR - Incorporate CDOT Comments	5	5	19-Mar-18	23-Mar-18	122	II: S1.05.A-UPRR-Incorporate CDOT Comments
	S1.05A1610	S1.05.A - UPRR - Prepare Final PUC Application	5	5	26-Mar-18	30-Mar-18	122	I S1.05.A+ UPRR+ Prepare Final PUC Application
	■ S1.05A1620	S1.05.A - UPRR - Final PUC Application Submittal	0	0		30-Mar-18	122	♦ Sti.05.A - UPRR + Final PUC Application Submittal
	S1.05A1630	S1.05.A - UPRR - CJV Document Processing	5	5	02-Apr-18	06-Apr-18	122	S1\05.A-UPRR-CW Document Processing
	S1.05A1640	S1.05.A - UPRR - Submit Final PUC Application to CDOT	0	0		06-Apr-18	122	♦ S1:05.A- UPRR- Submit Final PUC Application to CDOT
	■ S1.05A1650	S1.05.A - UPRR - CDOT Document Processing	5	5	09-Apr-18	13-Apr-18	122	IL\$1.05;A-:UPRR-CDOT:Document Processing
	■ S1.05A1710	S1.05.A - UPRR - CDOT Submit Final PUC Application to PUC	0	0		13-Apr-18	122	♦: \$1.05;A-:UPRR-CDOT;Submit Final PUC Application;to PUC
	■ S1.05A1720	S1.05.A - UPRR - PUC Mee tings / Hearings Support	96	96	16-Apr-18	29-Aug-18	122	S1.05.A+ UPRR+ PUC Meetings:/ Hearings Support:
	■ S1.05A1730	S1.05.A - UPRR - PUC Processing / Send Notice of Application Filed	15	15	16-Apr-18	04-May-18	122	S1:05:A- UPRR- PUC Processing / Send Notice of Application Filed
	- 04 051 4000	04.05.4 HDDD N.S. (A.S. S. 57.1				04.14	100	A 0.00 A UDDD MATERIAL TO THE TOTAL THE TOTAL TO THE TOTA
	S1.05A1830	S1.05.A - UPRR - Notice of Application Filed	0	0	07.1440	04-May-18	122	♦ S1:05:A- UPRR- Notice of Application Filed
	S1.05A1840	S1.05.A - UPRR - PUC Application Notification Period	22	22	07-May-18	06-Jun-18	122	□ S1.05.A- UPRR- PUC Application Notification Period
	S1.05A2030	S1.05.A - UPRR - PUC Deems Application Complete	15	15	07-Jun-18	27-Jun-18	122	☐ S1.05.A · UPRR · PUC Deems Application Complete
	S1.05A2110	S1.05.A - UPRR - PUC Application Deemed Complete	0	0	00 him 10	27-Jun-18	122	♦ S1.05.A - UPRR - PUC Application Deemed Complete:
	S1.05A2120	S1.05.A - UPRR - PUC Issue Order	44	44	28-Jun-18	29-Aug-18	122	S1.05.A+ UPRR+PUC IssueOrder
	S1.05A2460	S1.05.A - UPRR - PUC Application Approved 170 - Drainage Modifications Permit	88	88	19-Apr-18	29-Aug-18 22-Aug-18	122	S1.05.A+ UPRR+ PUC Application Approved
	\$1.05.A - UPRR over1	S1.05.A - UPRR - Drainage Modification Permit	88	88	19-Apr-18	22-Aug-18 22-Aug-18	127	S1.05.A - UPRR - Drainage Modification Permit
	S1.05A1780 S1.05A1790	S1.05.A- UPRR- Drainage Modification Permit S1.05.A- UPRR- Prepare Draft Drainage Modification Permit	20	20	19-Apr-18	16-May-18	127	S1.05.A - UPRR - Dranage Woolication Permit
	31.03A1790	01.00.7 - OF THE FEED AR DIAR DIARRAGE WOUND GROWN	20	20	19-Apr-10	10-iviay-10	12/	+
	■ S1.05A1950	S1.05.A - UPRR - QC / CJV / Interdiscipline	5	5	17-May-18	23-May-18	127	II, S1.05.A-UPRR-, QC / ÇJV;/ Interdiscipline
	S1.05A1990	S1.05.A - UPRR - Finalize	3	3	24-May-18	29-May-18	127	It S1.05.A; UPRR; Finalize;
	S1.05A2010	S1.05.A- UPRR - Draft Drainage Modification Permit Submittal	0	0		29-May-18	127	♦ S1.05.A+ UPRR+ Draft Drainage Modification Permit Submittal
				-				
	■ S1.05A2040	S1.05.A - UPRR - CJV Document Processing	5	5	30-May-18	05-Jun-18	127	II S1:05:A:- UPRR:- CJN Document Processing
	■ S1.05A2060	S1.05.A - UPRR - Submit Draft Drainage Modification Permit to Railroad	0	0		05-Jun-18	127	♦ S1:05:A- UPRR- Submit Draft Drainage Mobification Permit to Railroad
		·						
	■ S1.05A2080	S1.05.A - UPRR - Railroad Review	20	20	06-Jun-18	03-Jul-18	127	☐ S1:05:A- UPRR- Railroad Review
	■ S1.05A2180	S1.05.A - UPRR - Comment Resolution Meeting (Optional)	1	1	03-Jul-18	03-Jul-18	127	J S1:05:A- UPRR- Comment Resolution Meeting (Optional))
	■ S1.05A2200	S1.05.A - UPRR - Incorporate Railroad Comments	5	5	05-Jul-18	11-Jul-18	127	II \$1.05;A-JUPRR-Incorporate Railroad Comments
	■ S1.05A2250	S1.05.A - UPRR - Prepare Final Drainage Modification Permit	5	5	12-Jul-18	18-Jul-18	127	. III, S1.05.A - UPRR - Prepare, Final Drainage Modification Permit
	Developed 1 / F// : Total	Demoid of West					1	
	·	Remaining Work	CEN	JTR	AL 70			co ♥ Central 70
	Actual Level of Effort	Critical Remaining Work						
	Actual Work ♦ ♦ N	Milestone		age 59 o				Front Range
			TASK	. iliter: All	Activities			Mobility Group





	Activity Name	Orgl Dur	Rem Dur	Start	Finish	Total Float 201	7 2018 2019 2020 2021 2022 2023 2
■ S1.05A2270	S1.05.A - UPRR - Final Drainage Modification Permit Submittal	0	0		18-Jul-18	127	♦ S1.05.A - UPRR - Final Drainage Modification Permit/Submittal
= C1 0540000	C1 OF A LIDDD C M Desurrent Description			40 hil 40	0F 1-140	107	I CO OF A LIDDO O NO Description
S1.05A2290	S1.05.A - UPRR - C.V Document Processing	5	5	19-Jul-18	25-Jul-18	127	[I S1.05.A+ UPRR+CJV Document Processing
S1.05A2310	S1.05.A - UPRR - Submit Final Drainage Modification Permit to Railroad	0	0		25-Jul-18	127	◆ S1.05.A - UPRR - Submit Final Drainage Modification Permit to Railroad
S1.05A2330	S1.05.A - UPRR - Railroad Approval - Drainage Modification Permit	20	20	26-Jul-18	22-Aug-18	127	☐: S1.05.A + UPRR - Railroad Approval - Drainage Modification Permit
G1.03A2330	O1.00.A- Of titt- Italioad Approval - Drainage Modification Femilic	20	20	20-001-10	22-Aug-10	127	B 51.00.34 of the Hambard Approval Palalage Modification (entitle
S1.05A2400	S1.05.A - UPRR - Drainage Modification Per mit Approved	0	0		22-Aug-18	127	♦ S1.05.A - UPRR - Drainage Modification Permit Approved
	er I70 - Utility Modifications Permit	88	88	19-Apr-18	22-Aug-18	127	
S1.05A1000	S1.05.A - UPRR - Utility Modification Permit	88	88	19-Apr-18	22-Aug-18	127	S1.05.A - UPRR - Utility Modification Permit
S1.05A1800	S1.05.A - UPRR - Prepare Draft Utility Modification Permit	20	20	19-Apr-18	16-May-18	127	D S1.05.A - UPRR - Prepare Draft Utility Modification Permit
S1.05A1980	S1.05.A - UPRR - QC / CJV / Interdiscipline	5	5	17-May-18	-	127	I; S1.05.A - UPRR - QC / CJV / Interdiscipline
■ S1.05A2000	S1.05.A - UPRR - Finalize	3	3	24-May-18	29-May-18	127	I S1.05.A- UPRR-Finalize
S1.05A2020	S1.05.A - UPRR - Draft Utility Modification Permit Submittal	0	0		29-May-18	127	♦ S1.05.A- UPRR+ Draft Utility/Modification/Permit/Submittal
	,,,,,,,, .						
■ S1.05A2050	S1.05.A - UPRR - CJV Document Processing	5	5	30-May-18	05-Jun-18	127	II S1:05:A-UPRR-CJV Document Processing
S1.05A2070	S1.05.A - UPRR - Submit Draft Utility Modification Permit to Railroad	0	0	,	05-Jun-18	127	♦ S1:05.A- UPRR- Submit Draft Utility Modification Permit to Railroad
■ S1.05A2090	S1.05.A - UPRR - Railroad Review	20	20	06-Jun-18	03-Jul-18	127	□ S1:05.A- UPRR- Railroad Review
S1.05A2190	S1.05.A - UPRR - Comment Resolution Meeting (Optional)	1	1	03-Jul-18	03-Jul-18	127	I S1:05:A- UPRR- Comment Resolution Meeting (Optional)
S1.05A2210	S1.05.A - UPRR - Incorporate Railro ad Comments	5	5	05-Jul-18	11-Jul-18	127	1 \$1:05;A-:UPR:R-:Incorporate Railroad; Comments
S1.05A2260	S1.05.A - UPRR - Prepare Final Utility Modification Permit	5	5	12-Jul-18	18-Jul-18	127	II S1.05.A - UPRR - Prepare Final Utility Modification Permit
S1.05A2280	S1.05.A- UPRR - Final Utility Modification Permit Submittal	0	0	12 00. 10	18-Jul-18	127	♦ S1.05.A - UPRR - Final Utility Modification Permit Submittal
01.007 LE200	OTTOO TO THE THIRD SHITY MOST HOUSE CONTINUE COSTINUES.				10 001 10		· · · · · · · · · · · · · · · · · · ·
■ S1.05A2300	S1.05.A - UPRR - CJV Document Processing	5	5	19-Jul-18	25-Jul-18	127	I S1.05.A+ UPRR+ CJV Document Processing
S1.05A2320	S1.05.A - UPRR - Submit Final Utility Modification Permit to Railroad	0	0		25-Jul-18	127	♦ S1.05.A+ UPRR+ Submit Final Utifty Modification Permit to Railroad
S1.05A2340	S1.05.A - UPRR - Railroad Approval - Utility Modification Permit	20	20	26-Jul-18	22-Aug-18	127	☐ S1.05.A - UPRR - Railroad Approval - Utility Modification Permit
					g		
■ S1.05A2410	S1.05.A - UPRR - Utility Modification Permit Approved	0	0		22-Aug-18	127	◆ S1.05.A - UPRR - Utility Modification Permit Approved
51.05.A - UPRR over 17	70 - Structural Concept Reports / Plans	63	63	20-Sep-17	19-Dec-17	28	
S1.05A-1000	S1.05.A - UPRR - Structural Concept Reports / Plans	63	63	20-Sep-17	19-Dec-17	28	S1.05.A - UPRR - Structural Concept Reports/Plans
S1.05A-1010	S1.05.A - UPRR - Conceptual Design / Layout	15	15	20-Sep-17	10-Oct-17	15	□ S1:.05:.A -: UPRR:- Conceptual Design/ Layout
S1.05A-1030	S1.05.A - UPRR - Roadway Alignment / Profile	2	2	27-Sep-17	28-Sep-17	21	I S1.05.A- UPRR - Roadway Alignment/Profile
S1.05A-1020	S1.05.A - UPRR - Preliminary Geotechnical Report	5	5	04-Oct-17	10-Oct-17	15	I \$1.05.A - UPRR - Preliminary Geotechnical Report
S1.05A-1040	S1.05.A - UPRR - Concept Report	3	3	11-Oct-17	13-Oct-17	15	I S1.05.A - UPRR - Concept Report
S1.05A-1050	S1.05.A - UPRR - Concept Plans	3	3	11-Oct-17	13-Oct-17	15	ILS1.05.A - UPRR: - Concept; Plans
S1.05A-1060	S1.05.A - UPRR - Prepare Concept Package	2	2	16-Oct-17	17-Oct-17	15	S1.05.A-UPRR-Prepare:Concept Package
S1.05A-1000	S1.05.A- UPRR-QC/CJV / Interdiscipline	5	5	18-Oct-17	24-Oct-17	15	II S1.05.A UPRR - QC / CJM / Interdiscipline
S1.05A-1090	S1.05.A - UPRR - Finalize Structural Concept Reports / Plans	3	3	25-Oct-17	27-Oct-17	15	I St. 05.A- UPRR - Finalize Structural Concept Reports/ Plans
31.03A-1100	31.03.A- Of this-1 mailze Structural Concept neports/ Fians	3	3	25-06-17	27-001-17	13	r Silvana Grant III manze Grantania Concepti tepats/ rians
S1.05A-1110	S1.05.A - UPRR - Submit Structural Concept Reports and Plans to CJV	0	0		27-Oct-17	15	♦ S1.05.A- UPRR - Submit Structural Concept Reports and Plans to CJV
G1.05/(1110	O1.00.71 O1 1111 Oubline Caldellard O010-opt 11-opolis and 11-ans to 000				27 001 17	10	¥ 5.75.7.
S1.05A-1120	S1.05.A - UPRR - CJV Document Processing	5	5	30-Oct-17	03-Nov-17	33	I S1:05:A- UPRR- CW Document Processing
S1.05A-1130	S1.05.A- UPRR - Submit Structural Concept Reports and Plans to UPRR /	0	0	00 00: 17	10-Nov-17	28	◆ \$1.05;A - UPRR- Submit Structural Concept; Reports; and Plans; to UPRR / CDOT;
G1.05A-1130	CDOT	0	0		10-1400-17	20	• 01.007 01.111 Opping Graphing Graphing Graphing Opping Graphing
S1.05A-1140	S1.05.A - UPRR - UPRR Review - Structural Concept	20	20	13-Nov-17	12-Dec-17	28	□ \$1.05,A-UPRR-UPRR Review - Structural Concept
S1.05A-1150	S1.05.A - UPRR - C DOT Review - Structural Concept	15	15	29-Nov-17	19-Dec-17	28	□ S1.05.A - UPRR - CDOT Review - Structural Concept:
S1.05A-1160	S1.05.A- UPRR- Comment Resolution Meeting	1	1	19-Dec-17	19-Dec-17	28	IS 1.05.A - URRR - Comment Resolution Meeting
	70 - Preliminary (30% Level) Plan Package	53	53	04-Oct-17	19-Dec-17	28	II UI.OUA UITII Outilielli iteoutioi meetag
S1.05A-2000	S1.05.A - UPRR - 30% Design		53	04-Oct-17	19-Dec-17	28	STAGA L'IDDD (MA) Desira
	-	53					S1.05.A-UPRR-30% Design
S1.05A-2010	S1.05.A - UPRR - Preliminary 30% Plan Package	10	10	04-Oct-17	17-Oct-17	33	ID S1.05.A - UPRR - Preliminary 30% Plan Package
S1.05A-2020	S1.05.A - UPRR - QC / CJV / Interdiscipline	5	5	18-Oct-17	24-Oct-17	33	II S1.05.A+ UPRR+ QC / CJV / Interdiscipline
S1.05A-2050	S1.05.A - UPRR - Finalize	3	3	25-Oct-17	27-Oct-17	33	I ST.05.A- UPRR-Finalize
S1.05A-2060	S1.05.A - UPRR - Preliminary (30% Level)Plan Package Submittal	0	0		27-Oct-17	33	♦ St.05.A - UPRR - Preliminary (30% Level) Plan Package Submittal
= 01.05A.0070	C1 OF A LIDDD C N/ Designment Dissessing	-	-	20 0-4 17	00 No. 47		1.C4/0F/A/ UDD DI C/M Polarished Doblokia
S1.05A-2070	S1.05.A - UPRR - C.W Document Processing	5	5	30-Oct-17	03-Nov-17	33	S1.05.A- UPRR- C.W Document Processing
■ S1.05A-2080	S1.05.A - UPRR - Submit Preliminary (30% Level) Plan Package to UPRR / CDOT	0	0		10-Nov-17	28	♦ \$1.05.A - UPRR - Submit Preliminary (30% Level) Plan Pack age to UPRR / CDOT
= 01.05A.0000	17.7	- 00	00	10 No. 17	10 Dec 17	00	
S1.05A-2090	S1.05.A - UPRR - UPRR Review - 30%	20	20	13-Nov-17	12-Dec-17	28	S1.05.A - UPRR- UPRR Review - 30%
S1.05A-2100	S1.05.A - UPRR - CDOT Review - 30%	15	15	29-Nov-17	19-Dec-17	28	□ S1.05.A - UPRR - CDOT Review - 30%
S1.05A-2110	S1.05.A - UPRR - Comment Resolution Meeting	1	1	19-Dec-17	19-Dec-17	28	I S1.05.A - UPRR - Comment Resolution Meeting
S1.05.A - UPRR over I7	70 - (60% Level) Plan Package	132	132	11-Oct-17	18-Apr-18	34	
sining Lovel of Effect	Demoining World						
· ·	Remaining Work	CEN	JTR	AL 70			Ĉ ♥ Central 70
Level of Effort	Critical Remaining Work						
Work ◆ ◆	Milestone		Page 60 o				Front Range
		TASK	filter: All	Activities			Mobility Group



ity ID		Activity Name	Orgl Dur	Rem Dur	Start	Finish	Total Float 20	17 2018 2019 2020 2021 2022 2023 2026 2021 2022 2023 2026 2027 2028 20
	■ S1.05A-3060	S1.05.A - UPRR - Receive Draft Ge atechnical Report	1	1	11-Oct-17	11-Oct-17	70	II \$1.05.A -; UPRR -; Receive: Draft Geotechnical; Report
	S1.05A-3000	S1.05.A - UPRR - 60% Design	119	119	30-Oct-17	18-Apr-18	34	S1.05.A - UPRR - 60% Design
	S1.05A-3010	S1.05.A - UPRR - Roadway Geometry Check	3	3	30-Oct-17	01-Nov-17	15	I S1:05.A- UPRR-Roadway Geometry Check
	S1.05A-3020	S1.05.A - UPRR - Superstructure Design	45	45	02-Nov-17	09-Jan-18	15	\$1:05:A:-:UPRR:- Superstructure Design:
	S1.05A-3030	S1.05.A - UPRR - Substructure Design	35	35	02-Nov-17	22-Dec-17	25	🚞 Sil.05.A-; ÜPRR-Substructure Design
	S1.05A-3040	S1.05.A - UPRR - Foundation Design	35	35	02-Nov-17	22-Dec-17	25	ा S1.05.A - UPRR - Foundation Design
	S1.05A-3050	S1.05.A - UPRR - Drawing Production (CADD)	30	30	09-Nov-17	22-Dec-17	25	S1.05.A - UPRR - Drawing Production (CADD):
	S1.05A-3070	S1.05.A - UPRR - 60% Design Package	0	0		09-Jan-18	15	♦ \$1:05:AUPRR- 60% Design Package
	S1.05A-3100	S1.05.A - UPRR - QC / CJV / Interdiscipline	5	5	10-Jan-18	16-Jan-18	21	ILS1.05.A∃UPRR-G-QG / GW//Interdisciplinė
	S1.05A-3110	S1.05.A - UPRR - Independent Design Check	10	10	10-Jan-18	23-Jan-18	15	, II, S1.05.A.+ UPRR-Independent Design; Check
	S1.05A-3120	S1.05.A - UPRR - Comment Resolution Meeting (IDC)	1	1	24-Jan-18	24-Jan-18	15	IIS1.05.A - 빈뿌RR - Comment Resolution Meeting (IDC)
	S1.05A-3130	S1.05.A - UPRR - Finalize 60% Design Package	5	5	25-Jan-18	31-Jan-18	15	I S1:05.A- UPRR+ Finalize 60% Design Package:
	S1.05A-3140	S1.05.A - UPRR - Submit (60% Level) Plan Package to CJV	0	0		31-Jan-18	15	
	S1.05A-3150	S1.05.A - UPRR - CJV Document Processing	4	4	01-Feb-18	06-Feb-18	15	II \$1;05;A; ·UPRR; CJV Dooument Processing
	S1.05A-3160	S1.05.A - UPRR - Submit (60% Level) Plan Package to UPRR / CDOT	0	0		06-Feb-18	15	♦ \$1:05;A - UPRR - Submit (60% Level) Plan Package to UPRR / CDOT
	S1.05A-3170	S1.05.A - UPRR - UPRR Review 60% Package (6 weeks)	30	30	07-Feb-18	20-Mar-18	15	∷⊑∷ S1.05.A-UPRR-UPRR Review 60% Package (6 weeks):
	S1.05A-3180	S1.05.A - UPRR - C DOT Review - 60%	15	15	07-Mar-18	27-Mar-18	15	□ S1.05.A; UPRR; CDOT Review; -; 60%;
	S1.05A-3190	S1.05.A - UPRR - Comment Resolution Meeting (UPRR / CDOT)	1	1	28-Mar-18	28-Mar-18	15	I St. 05.A : UPRR + Comment Resolution Meeting (UPRR://CDOT)
	S1.05A-3200	S1.05.A - UPR R - Incorporate UPRR / CDOT Comments	10	10	29-Mar-18	11-Apr-18	20	St.05.A - UPRR - Incorporate UPRR / CDOT Comments
	S1.05A-3210	S1.05.A - UPRR - Submit Final (60% Level) Plan Package to CJV	U	0		11-Apr-18	34	♦ \$1.05.A - UPR:R - Submit Final (60% Level) Plan Package to CJV
	S1.05A-3220	S1.05.A - UPRR - CJV Document Processing	5	5	12-Apr-18	18-Apr-18	34	III S1.05.A - UPRR - CJV Document Processing
	S1.05A-3230	S1.05.A - UPRR - Submit Final (60% Level) Plan Package to UPRR	0	0		18-Apr-18	34	♦ S1.05.A-UPRR-Submit Final (60% Level) Plan Package to UPRR
	S1 05 A - LIDDR O	ver I70 - Final (100% Level) Plan Package	70	70	29-Mar-18	06-Jul-18	15	
	S1.05A-4000	S1.05.A - UPRR - 100% Design	70	70	29-Mar-18	06-Jul-18	15	S1:05:A- UPRR- 100% Design
	S1.05A-4010	S1.05.A - UPRR - Design Revisions	15	15	29-Mar-18	18-Apr-18	15	□ S1.05.A - UPRR - Design Revisions
	S1.05A-4020	S1.05.A - UPRR - Drawing Revisions (CADD)	15	15	29-Mar-18	18-Apr-18	15	□: S1.05.A -: UPRR -: Drawing Revisions (CADD):
	S1.05A-4030	S1.05.A - UPRR - Special Provisions	10	10	05-Apr-18	18-Apr-18	15	DI S1.05.A - UPRR - Special Provisions
	S1.05A-4040	S1.05.A - UPRR - Final Bridge Drainage Memo	3	3	19-Apr-18	23-Apr-18	17	I St.05.A - UPRR - Final Bridge Drain age Memo
	S1.05A-4050	S1.05.A - UPRR - 100% Plan Package	5	5	19-Apr-18	25-Apr-18	15	I St.05.A-UPRR-100% Plan Package
	S1.05A-4080	S1.05.A - UPRR - QC / CJV / Interdiscipline	5	5	26-Apr-18	02-May-18	15	I S1:05:A+ UPRR+QC/CW/Interdiscipline
	S1.05A-4090	S1.05.A - UPRR - Final Design	5	5	03-May-18	09-May-18	15	1 S1:.05:A:- UPRR:- Final Design:
	S1.05A-4100	S1.05.A - UPRR - Submit Final (100% Level) Plan Package to CJV	0	0		09-May-18	15	♦ S1:05:A:- UPRR:- Submit Frial (100% Level) Plan Package to CUV
	S1.05A-4110	S1.05.A - UPRR - CJV Document Processing	4	4	10-May-18	15-May-18	15	II S1.05.A-:UPR:R-:CJV Dodument Processing
	S1.05A-4120	S1.05.A - UPRR - Submit Final (100% Level) Plan Package to UPRR / CDO		0	10 May 10	15-May-18	15	♦ S1.05.A - UPRR - Submit Final (100% Level) Plan Package to UPRR / CDOT
						_		
	S1.05A-4130	S1.05.A - UPRR - UPRR Review (4 weeks) - 100%	20	20		13-Jun-18	15	□ \$1.05;A-;UPRR:-UPRR;Review (4 weeks) - 100%
	S1.05A-4140	S1.05.A - UPRR - CDOT Review - 100%	15	15	31-May-18	20-Jun-18	15	D S1.05.A-UPRR-CDOTReview-100%
	S1.05A-4150	S1.05.A - UPRR - Comment Resolution Meeting (UPRR)	1	1 -	21-Jun-18	21-Jun-18	15	I S1.05.A-UPRR-Comment Resolution Meeting (UPRR)
	S1.05A-4160	S1.05.A - UPRR - Incorporate UPRR / CDOT Comments	5	5	22-Jun-18	28-Jun-18	15	I S1.05.A+ UPRR+ Incorporate UPRR /:CDOT. Comments
	S1.05A-4170	S1.05.A - UPRR - Submit Final (100% Level) Plan Package to CJV	0	0		28-Jun-18	15	♦ S1.05.A - UPRR - Submit Final (100%:Level) Plan Package to CJV
	S1.05A-4180	S1.05.A - UPRR - CJV Document Processing	5	5	29-Jun-18	06-Jul-18	15	I S1:05:A- UPRR- C.W Document Processing
	S1.05A-4190	S1.05.A - UPRR - Submit Final (100% Level) Plan Package to UPRR	0	0		06-Jul-18	15	♦ S1:05.A- UPRR- Submiti Final (100% Level) Plan Package to UPRR
	S1 05 A LIDER O	ver I70 - Release for Construction (RFC)	60	60	22-Jun-18	28-Sep-18	106	
	S1.05.A - UPRR 60	S1.05.A - UPRR - Release for Construction (RFC)	69 69	69 69	22-Jun-18	28-Sep-18	106 106	S1.05.A- UPRR - Release for Construction (RFC)
	S1.05A-5010	S1.05.A - UPRR - Design/Drawings Revisions	20	20	22-Jun-18	20-Jul-18	106	S1.05.A - UPRR - Design/Drawings Revisions
	S1.05A-5010	S1.05.A - UPRR - Update Special Provisions	10	10	22-Jun-18	06-Jul-18	116	S1:05:A- UPRR- Update Special Provisions
	S1.05A-5020	S1.05.A - UPRR - RFC Documents	5	5	23-Jul-18	27-Jul-18	106	S1.05.A+ UPRR+ RFC Documents
	S1.05A-5060	S1.05.A - UPRR - QC / CJV / Interdiscipline	5	5	30-Jul-18	03-Aug-18	106	S1:05.A- UPRR- QC/ CJV / Interdiscipline
	S1.05A-5000	S1.05.A - UPRR - Finalize RFC Package	5	5	06-Aug-18	10-Aug-18	106	I \$1.05.A-UPRR-Finalize RFC Package
	S1.05A-5080	S1.05.A - UPRR - Release for Construction (RFC) Submittal to CJV	0	0		10-Aug-18	106	◆ \$1,05.A - UPRR: - Release for Construction (RFC); Submittal;tq CJV.
		C4 OF A LIDDD O M December 2			40.4	45 4 10	400	04 65 8 310000 30 64 30 30 30 30 30 30 30 30 30 30 30 30 30
	S1.05A-5090 S1.05A-5100	S1.05.A - UPRR - C.JV Document Processing S1.05.A - UPRR - Release for Construction (RFC) Submittal to CDOT / UPR	3 IR 0	0	13-Aug-18	15-Aug-18 15-Aug-18	106 106	I \$1.05;A - UPRR - CUV Document; Processing ★ \$1.05;A - UPRR - Release for Construction (RFC) \$ubmittal to CDOT / UPRR
	51.05A-5100	ST.US.A - UPTIN - Needse for Constituction (RPC) Submittal to CDOT / UPH	ur U	U		15-Aug-18	106	▼ 31.00A-, UFAR-, Needase IN (WISHINGION (AFC) SWIIII(MIN GDUT (UPRR)
	S1.05A-5110	S1.05.A - UPRR - UPRR Review - RFC	20	20	16-Aug-18	13-Sep-18	106	□ S1.05:A-;UPRR-UPRR:Review : RFC
	S1.05A-5120	S1.05.A - UPRR - CDOT Review - RFC	15	15	30-Aug-18	20-Sep-18	106	S1.05.A - UPRR - CDOT Review - RFC
		Remaining Work	0=1	ıTD				
Remainin	ng Level of Effort	riomaning work			AI 7N			Central 70
	evel of Effort	Critical Remaining Work	CEI	NIK	AL 70			© Central 70
	evel of Effort		F	Page 61 o				Front Range

	Activity Name	Orgi Dur	Rem Di	ur Start	Finish	Float 2	
S1.05A-5130	S1.05.A- UPRR - Comment Resolution Meeting	1	1	21-Sep-18	21-Sep-18	106	JJ S J J J J J A J J A J J A J J J J J J
S1.05A-5140	S1.05.A - UPRR - Acceptance	0	0		21-Sep-18	106	♦ S1.05.A+ UPRR - Acceptance
S1.05A-5150	S1.05.A - UPRR - Final RFC	5	5	24-Sep-18	28-Sep-18	106	S1.05.A- UPRR+ Final RFC
S1.05A-5160	S1.05.A - UPRR - RFC Documents to Field	0	0		28-Sep-18	106	♦ S1.05.A- UPRR+RFC Documents to Field
S1.13.A - E-17-AE0 Steele	e Street over I70	160	160	27-Sep-17	14-May-18	308	
	over I70 - Structural Concept Reports / Plans	53	53			262	
S1.13A-1000	S1.13.A - Steele - Structural Concept Reports / Plans	53	53	27-Sep-17		262	S1.13.A - Steele - Structural Concept Reports / Plans
S1.13A-1010	S1.13.A - Steele - Roadway Alignment / Profile	2	2	27-Sep-17	· · · · · · · · · · · · · · · · · · ·	275	S1.13.A- Steele - Roadway Alignment / Profile
S1.13A-1030	S1.13.A - Steele - Conceptual Design / Layout	10	10	<u> </u>	10-Oct-17	262	🗓 Ş1,13,A - Steele - Conceptual Design / Layout
S1.13A-1020	S1.13.A - Steele - Preliminary Geotechnical Report	5	5	11-Oct-17	17-Oct-17	257	II S1.13.A - Steele - Preliminary Geotechnical Report
S1.13A-1040	S1.13.A - Steele - Concept Report	5	5	11-Oct-17	17-Oct-17	262	II S1.13.A - Steele: - Concept Report
S1.13A-1050	S1.13.A - Steele - Concept Plans	5	5	18-Oct-17	24-Oct-17	257	II: S1.13.A - Steele - Concept Plans
S1.13A-1060	S1.13.A - Steele - Prepare Concept Package	2	2	25-Oct-17	26-Oct-17	257	I St.1.13.A-Steele - Prepare Concept Package
S1.13A-1090	S1.13.A - Steele - QC / CJV / Interdiscipline	5	5	27-Oct-17	02-Nov-17	257	II S1,13,A-Steele - QC/ CJV / Interdiscipline
S1.13A-1100	S1.13.A - Steele - Finalize Structural Concept Reports / Plans	3	3	03-Nov-17	07-Nov-17	257	II S1;13;A;-Steele - Finalize Structural;Concept Reports / Plans
S1.13A-1110	S1.13.A - Steele - Submit Structural Concept Reports and Plans to CJV	0	0		07-Nov-17	257	♦ \$1:13;A-Steele - Submit Structural Concept Reportsand Plans to CJV
S1.13A-1120	S1.13.A - Steele - CJV Document Processing	5	5	08-Nov-17	14-Nov-17	265	II S1.13.A - Steele - CUV Document Processing
S1.13A-1130	S1.13.A - Steele - Submit Structural Concept Reports and Plans to CDOT	0	0	00 1404 17	17-Nov-17	262	♦ S1.13.A - Steele - Submit Structural Concept Replorts and Plans to CDOT
31.10/11100	or. 10.71 Occide Cashin of activities of Copy (10.70)				17 1404 17	202	
S1.13A-1140	S1.13.A - Steele - CDOT Review - Structural Concept	15	15	20-Nov-17	12-Dec-17	262	□ S1.13.A-;Steele:-CDOT;Review - Structural Concept
S1.13A-1150	S1.13.A - Steele - Comment Resolution Meeting (Optional)	1	1	12-Dec-17	12-Dec-17	262	II S1.13.A-Steele:-Comment Resolution Meeting (Optional)
S1.13.A - Steele Street	over I70 - Preliminary (30% Level) Plan Package	46	46	04-Oct-17	08-Dec-17	280	
S1.13A-2000	S1.13.A - Steele - 30% Design	46	46	04-Oct-17	08-Dec-17	280	\$1.13,A-Steele - 30% Design
S1.13A-2010	S1.13.A - Steele - Preliminary 30% Plan Package	17	17	04-Oct-17	26-Oct-17	283	☐ St.13.A. Steele - Preliminary/30% Plan Package
S1.13A-2020	S1.13.A - Steele - QC / CJV / Interdiscipline	5	5	27-Oct-17	02-Nov-17	283	Ü S1:13.A-Steele - QC/ CÜV/thterdiscipline
S1.13A-2050	S1.13.A - Steele - Finalize	3	3	03-Nov-17	07-Nov-17	283	1 S1.13.A-Steele - Finalize
S1.13A-2060	S1.13.A - Steele - Preliminary (30% Level) Plan Package Submittal	0	0		07-Nov-17	283	♦ S1:13:A-Steele - Preliminary (30% Level) Plan Package Submittat
S1.13A-2070	S1.13.A - Steele - CJV Document Processing	5	5	08-Nov-17	14-Nov-17	283	III S1.13.A - Steele - CUV Do ou ment Processing
S1.13A-2080	S1.13.A - Steele - Submit Preliminary (30% Lev el)Plan Package to CDOT	0	0		17-Nov-17	280	♦ S1.13.A - Steele - Submit Preliminary (30% Level) Plan Package to CDOT
S1.13A-2090	S1.13.A - Steele - CDOT Review - 30%	13	13	20-Nov-17	08-Dec-17	280	□ \$1.13.A-Steele - CDOT Review - 30%
S1.13A-2100	S1.13.A - Steele - Comment Resolution Meeting (Optional)	1	1	08-Dec-17	08-Dec-17	280	II \$1, 13;A-Steele - Comment Resolution Meeting (Optional)
S1.13.A - Steele Street	over I70 - Final (100% Level) Plan Package	80	80	08-Nov-17	05-Mar-18	308	
S1.13A-3000	S1.13.A - Steele - 100% Design	80	80	08-Nov-17	05-Mar-18	308	S1.13.A- Steele + 100% Design
S1.13A-3010	S1.13.A - Steele - Roadway Geometry Check	3	3	08-Nov-17	10-Nov-17	257	II \$1.13.A - Steele - Roadway Geometry Check
S1.13A-3020	S1.13.A - Steele - Final Geotechnical Report	10	10	08-Nov-17	21-Nov-17	270	□ S1.13.A-Steele-Final Geotechnical Report
S1.13A-3030	S1.13.A - Steele - Superstructure Design	25	25	13-Nov-17	19-Dec-17	257	. □ S1.13.A. Steele - Superstructure Design
S1.13A-3040	S1.13.A - Steele - Substructure Design	20	20	13-Nov-17	12-Dec-17	262	🗅 \$1.13.A - Steele - Substructure Design
S1.13A-3050	S1.13.A - Steele - Foundation Design	20	20	13-Nov-17	12-Dec-17	262	🔲 \$1.13.A - Steele - Foundation Design
S1.13A-3060	S1.13.A - Steele - Drawing Production (CADD)	20	20	20-Nov-17	19-Dec-17	257	☐ S1.13.A - Şteele - Drawing Production (CADD)
S1.13A-3070	S1.13.A - Steele - Internal 60% Design Package	0	0		19-Dec-17	257	♦ S†.13.A. Şteele - Internal 60% Design Facklage
S1.13A-3080	S1.13.A - Steele - Independent Design Check	10	10	20-Dec-17	04-Jan-18	257	🗓 \$1,13.A-Steele - Independent Design Check
S1.13A-3090	Cd dO A Charles Drawing Davisiana (CADD)	4.5	4.5	04 D 47			
- 01.10/10000	S1.13.A - Steele - Drawing Revisions (CADD)	15	15	21-Dec-17	12-Jan-18	257	🗅 \$1. t3;A - Steele - Drawing Revisions (CADD)
S1.13A-3100	S1.13.A - Steele - Drawing Revisions (CADD) S1.13.A - Steele - Design Revisions	15	15	21-Dec-17 21-Dec-17	12-Jan-18 12-Jan-18	257 257	□ \$1. t3;A - Steele - Drawing;Revisions (¢ADD) □ \$1. t3;A - Steele - Design;Revisions
			_				l , , , , , , , , , , , , , , , , , , ,
S1.13A-3100	S1.13.A - Steele - Design Revisions	15	15	21-Dec-17	12-Jan-18	257	🔲 : \$1.13:A - Steele :- Design Revisions:
S1.13A-3100 S1.13A-3110	S1.13.A - Steele - Design Revisions S1.13.A - Steele - Special Provisions S1.13.A - Steele - Comment Resolution Meeting	15 10	15	21-Dec-17 29-Dec-17	12-Jan-18 12-Jan-18	257 257	□ S1.13.A - Steele - Design Revisions: □ S1.13.A - Steele - Special Provisions I S1.13.A - Steele - Comment Resolution Meeting
S1.13A-3100 S1.13A-3110 S1.13A-3120	S1.13.A - Steele - Design Revisions S1.13.A - Steele - Special Provisions	15 10 1	15 10 1	21-Dec-17 29-Dec-17 05-Jan-18	12-Jan-18 12-Jan-18 05-Jan-18	257 257 257	St. 13:A - Steele - Design Revisions St. 13:A - Steele - Special Provisions St. 13:A - Steele - Comment Resolution Meeting St. 13:A - Steele - Final Bridge Drainage Memo
S1.13A-3100 S1.13A-3110 S1.13A-3120 S1.13A-3130	S1.13.A - Steele - Design Revisions S1.13.A - Steele - Special Provisions S1.13.A - Steele - Comment Resolution Meeting S1.13.A - Steele - Final Bridge Drainage Memo	15 10 1 3	15 10 1 3	21-Dec-17 29-Dec-17 05-Jan-18 10-Jan-18	12-Jan-18 12-Jan-18 05-Jan-18 12-Jan-18	257 257 257 262	S1:13:A - Steele - Design Revisions S1:13:A - Steele - Special Provisions I S1:13:A- Steele - Comment Resolution Meeting
S1.13A-3100 S1.13A-3110 S1.13A-3120 S1.13A-3130 S1.13A-3140 S1.13A-3170	S1.13.A - Steele - Design Revisions S1.13.A - Steele - Special Provisions S1.13.A - Steele - Comment Resolution Meeting S1.13.A - Steele - Final Bridge Drainage Memo S1.13.A - Steele - 100% Plan Package S1.13.A - Steele - QC / CJV / Interdiscipline	15 10 1 3 5	15 10 1 3 5	21-Dec-17 29-Dec-17 05-Jan-18 10-Jan-18 15-Jan-18 22-Jan-18	12-Jan-18 12-Jan-18 05-Jan-18 12-Jan-18 19-Jan-18 26-Jan-18	257 257 257 262 257 257	St. 13:A - Steele - Design Revisions: St. 13:A - Steele - Special Provisions I St. 13:A - Steele - Comment Resolution Meeting I St. 13:A - Steele - Comment Resolution Meeting I St. 13:A - Steele - Final Bridge Drainage Memo II St. 13.A - Steele - 100% Plan Package II St. 13.A - Steele - QC / CJV / Interdiscipline
S1.13A-3100 S1.13A-3110 S1.13A-3120 S1.13A-3130 S1.13A-3140	S1.13.A - Steele - Design Revisions S1.13.A - Steele - Special Provisions S1.13.A - Steele - Comment Resolution Meeting S1.13.A - Steele - Final Bridge Drainage Memo S1.13.A - Steele - 100% Plan Package	15 10 1 3 5 5	15 10 1 3 5	21-Dec-17 29-Dec-17 05-Jan-18 10-Jan-18 15-Jan-18	12-Jan-18 12-Jan-18 05-Jan-18 12-Jan-18 19-Jan-18	257 257 257 257 262 257	St. 13:A - Steele - Design Revisions: St. 13:A - Steele - Special Provisions St. 13:A - Steele - Comment Resolution Meeting St. 13:A - Steele - Final Bridge Drainage Memo II: St. 13:A - Steele - Final Bridge Drainage Memo II: St. 13.A - Steele - 100% Plan Package
S1.13A-3100 S1.13A-3110 S1.13A-3120 S1.13A-3130 S1.13A-3140 S1.13A-3170 S1.13A-3180 S1.13A-3190	S1.13.A - Steele - Design Revisions S1.13.A - Steele - Special Provisions S1.13.A - Steele - Comment Resolution Meeting S1.13.A - Steele - Final Bridge Drainage Memo S1.13.A - Steele - 100% Plan Package S1.13.A - Steele - QC / CJV / Interdiscipline S1.13.A - Steele - Final Design S1.13.A - Steele - Submit Final (100% Level) Plan Package to CJV	15 10 1 3 5 5 5	15 10 1 3 5 5	21-Dec-17 29-Dec-17 05-Jan-18 10-Jan-18 15-Jan-18 22-Jan-18 29-Jan-18	12-Jan-18 12-Jan-18 05-Jan-18 12-Jan-18 19-Jan-18 26-Jan-18 02-Feb-18	257 257 257 262 257 257 257 257	□ S1: 13:A - Steele - Design Revisions □ S1: 13:A - Steele - Special Provisions I S1: 13:A - Steele - Comment Resolution Meeting I S1: 13:A - Steele - Final Bridge Drainage Memo II S1: 13.A - Steele - 100% Plan Package I S1: 13.A - Steele - QC / CJV / Interdiscipline I S1: 13.A - Steele - Final Design S1: 13:A - Steele - Submit Final (100% Level) Plan Package to CJV
S1.13A-3100 S1.13A-3110 S1.13A-3120 S1.13A-3130 S1.13A-3140 S1.13A-3170 S1.13A-3180	S1.13.A - Steele - Design Revisions S1.13.A - Steele - Special Provisions S1.13.A - Steele - Comment Resolution Meeting S1.13.A - Steele - Final Bridge Drainage Memo S1.13.A - Steele - 100% Plan Package S1.13.A - Steele - QC / CJV / Interdiscipline S1.13.A - Steele - Final Design	15 10 1 3 5 5 5	15 10 1 3 5 5 5	21-Dec-17 29-Dec-17 05-Jan-18 10-Jan-18 15-Jan-18 22-Jan-18	12-Jan-18 12-Jan-18 05-Jan-18 12-Jan-18 19-Jan-18 26-Jan-18 02-Feb-18	257 257 257 262 257 257 257	□ S1.13.A - Steele - Design Revisions □ S1.13.A - Steele - Special Provisions I S1.13.A - Steele - Special Provision Meeting I S1.13.A - Steele - Final Bridge Drainage Memo II S1.13.A - Steele - 100% Plan Package II S1.13.A - Steele - QC / CJV / Interdiscipline II S1.13.A - Steele - Final Design
\$1.13A-3100 \$1.13A-3110 \$1.13A-3120 \$1.13A-3130 \$1.13A-3140 \$1.13A-3170 \$1.13A-3180 \$1.13A-3190 \$1.13A-3200 \$1.13A-3210	S1.13.A - Steele - Design Revisions S1.13.A - Steele - Special Provisions S1.13.A - Steele - Comment Resolution Meeting S1.13.A - Steele - Final Bridge Drainage Memo S1.13.A - Steele - 100% Plan Package S1.13.A - Steele - QC / CJV / Interdiscipline S1.13.A - Steele - Final Design S1.13.A - Steele - Submit Final (100% Level) Plan Package to CJV S1.13.A - Steele - CJV Document Processing S1.13.A - Steele - Submit Final (100% Level) Plan Package to CDOT	15 10 1 3 5 5 5 0	15 10 1 3 5 5 5 0	21-Dec-17 29-Dec-17 05-Jan-18 10-Jan-18 15-Jan-18 22-Jan-18 29-Jan-18	12-Jan-18 12-Jan-18 05-Jan-18 12-Jan-18 19-Jan-18 26-Jan-18 02-Feb-18 02-Feb-18	257 257 257 262 257 257 257 257 257 257	□ S1:13:A - Steele - Design Revisions □ S1:13:A - Steele - Special Provisions I S1:13:A - Steele - Comment Resolution Meeting I S1:13:A - Steele - Final Bridge Drainage Memo II S1:13.A - Steele - Ino% Plan Package: I S1:13.A - Steele - QC / CUV / Interdiscipline: I S1:13.A - Steele - Final Design S1:13:A - Steele - Submit Final (100% Level) Plan Package to CJV II S1:13:A - Steele - Submit Final (100% Level) Plan Package to CJV
\$1.13A-3100 \$1.13A-3110 \$1.13A-3120 \$1.13A-3130 \$1.13A-3140 \$1.13A-3170 \$1.13A-3180 \$1.13A-3190 \$1.13A-3200	S1.13.A - Steele - Design Revisions S1.13.A - Steele - Special Provisions S1.13.A - Steele - Comment Resolution Meeting S1.13.A - Steele - Final Bridge Drainage Memo S1.13.A - Steele - 100% Plan Package S1.13.A - Steele - QC / CJV / Interdiscipline S1.13.A - Steele - Final Design S1.13.A - Steele - Submit Final (100% Level) Plan Package to CJV S1.13.A - Steele - CJV Document Processing	15 10 1 3 5 5 5 0	15 10 1 3 5 5 5 0	21-Dec-17 29-Dec-17 05-Jan-18 10-Jan-18 15-Jan-18 22-Jan-18 29-Jan-18	12-Jan-18 12-Jan-18 05-Jan-18 12-Jan-18 19-Jan-18 26-Jan-18 02-Feb-18 02-Feb-18	257 257 257 262 257 257 257 257 257	□ S1:13:A - Steele - Design Revisions □ S1:13:A - Steele - Special Provisions I S1:13:A - Steele - Special Provisions I S1:13:A - Steele - Final Bridge Drainage Memo II S1:13.A - Steele - Final Bridge Drainage Memo II S1:13.A - Steele - 100% Plan Package I S1:13.A - Steele - QC / CUV / Interdiscipline I S1:13.A - Steele - Final Design S1:13:A - Steele - Submit Final (100% Level) Plan Package to CJV
\$1.13A-3100 \$1.13A-3110 \$1.13A-3120 \$1.13A-3130 \$1.13A-3140 \$1.13A-3170 \$1.13A-3180 \$1.13A-3190 \$1.13A-3200 \$1.13A-3210 \$1.13A-3220 \$1.13A-3220 \$1.13A-3230	S1.13.A - Steele - Design Revisions S1.13.A - Steele - Special Provisions S1.13.A - Steele - Comment Resolution Meeting S1.13.A - Steele - Final Bridge Drainage Memo S1.13.A - Steele - 100% Plan Package S1.13.A - Steele - QC / CJV / Interdiscipline S1.13.A - Steele - Final Design S1.13.A - Steele - Submit Final (100% Level) Plan Package to CJV S1.13.A - Steele - CJV Document Processing S1.13.A - Steele - Submit Final (100% Level) Plan Package to CDOT S1.13.A - Steele - CDOT Review - 100%	15 10 1 3 5 5 5 0 5 0	15 10 1 3 5 5 5 0	21-Dec-17 29-Dec-17 05-Jan-18 10-Jan-18 15-Jan-18 22-Jan-18 29-Jan-18	12-Jan-18 12-Jan-18 05-Jan-18 12-Jan-18 19-Jan-18 26-Jan-18 02-Feb-18 02-Feb-18 09-Feb-18 09-Feb-18	257 257 257 262 257 257 257 257 257 257 308	□ S1.13.A - Steele - Design Revisions □ S1.13.A - Steele - Special Provisions I S1.13.A - Steele - Comment Resolution Meeting I S1.13.A - Steele - Comment Resolution Meeting I S1.13.A - Steele - Final Bridge Drainage Memo II S1.13.A - Steele - 100% Plan Package II S1.13.A - Steele - QC / CJV / Interdiscipline II S1.13.A - Steele - Rinal Design S1.13.A - Steele - Submit Final (100% Level) Plan Package to CJV II S1.13.A - Steele - CJV Do ou ment Processing S1.13.A - Steele - Submit Final (100% Level) Plan Package to CDOT □ S1.13.A - Steele - CDOT Review - 100% I S1.13.A - Steele - CDOT Review - 100% I S1.13.A - Steele - CDOT Review - 100%
S1.13A-3100 S1.13A-3110 S1.13A-3120 S1.13A-3130 S1.13A-3140 S1.13A-3170 S1.13A-3180 S1.13A-3190 S1.13A-3200 S1.13A-3210 S1.13A-3220 S1.13A-3230 S1.13A-3230 S1.13A-3230 S1.13A-3230	S1.13.A - Steele - Design Revisions S1.13.A - Steele - Special Provisions S1.13.A - Steele - Comment Resolution Meeting S1.13.A - Steele - Final Bridge Drainage Memo S1.13.A - Steele - 100% Plan Package S1.13.A - Steele - QC / CJV / Interdiscipline S1.13.A - Steele - Final Design S1.13.A - Steele - Submit Final (100% Level) Plan Package to CJV S1.13.A - Steele - CJV Document Processing S1.13.A - Steele - Submit Final (100% Level) Plan Package to CDOT S1.13.A - Steele - Submit Final (100% Level) Plan Package to CDOT S1.13.A - Steele - CDOT Review - 100% S1.13.A - Steele - Comment Resolution Meeting (Mandatory)	15 10 1 3 5 5 5 0 0 15 1	15 10 1 3 5 5 5 0 5 0	21-Dec-17 29-Dec-17 05-Jan-18 10-Jan-18 15-Jan-18 22-Jan-18 29-Jan-18 05-Feb-18 12-Feb-18 05-Mar-18	12-Jan-18 12-Jan-18 05-Jan-18 12-Jan-18 19-Jan-18 26-Jan-18 02-Feb-18 02-Feb-18 09-Feb-18 09-Feb-18	257 257 257 262 257 257 257 257 257 257 308 308	□ S1.13.A - Steele - Design Revisions □ S1.13.A - Steele - Special Provisions I S1.13.A - Steele - Comment Resolution Meeting I S1.13.A - Steele - Final Bridge Drainage Memo I S1.13.A - Steele - Final Bridge Drainage Memo I S1.13.A - Steele - CD CJV / Interdiscipline I S1.13.A - Steele - CD CJV / Interdiscipline I S1.13.A - Steele - Submit Final (1 00% Lev el) Plan Package to CJV I S1.13.A - Steele - Submit Final (1 00% Lev el) Plan Package to CJV I S1.13.A - Steele - CJV Dodu ment Processing S1.13.A - Steele - Submit Final (1 00% Lev el) Plan Package to CDOT □ S1.13.A - Steele - Submit Final (1 00% Lev el) Plan Package to CDOT
S1.13A-3100 S1.13A-3110 S1.13A-3120 S1.13A-3130 S1.13A-3140 S1.13A-3170 S1.13A-3180 S1.13A-3200 S1.13A-3220 S1.13A-3220 S1.13A-3230 S1.13A-3230 S1.13A-3230 S1.13A-3230 S1.13A-3230 Level of Effort	S1.13.A - Steele - Design Revisions S1.13.A - Steele - Special Provisions S1.13.A - Steele - Comment Resolution Meeting S1.13.A - Steele - Final Bridge Drainage Memo S1.13.A - Steele - 100% Plan Package S1.13.A - Steele - QC / CJV / Interdiscipline S1.13.A - Steele - Final Design S1.13.A - Steele - Submit Final (100% Level) Plan Package to CJV S1.13.A - Steele - CJV Document Processing S1.13.A - Steele - Submit Final (100% Level) Plan Package to CDOT S1.13.A - Steele - Submit Final (100% Level) Plan Package to CDOT S1.13.A - Steele - CDOT Review - 100% S1.13.A - Steele - Comment Resolution Meeting (Mandatory) over I70 - Release for Construction (RFC)	15 10 1 3 5 5 5 0 0 15 1	15 10 1 3 5 5 5 0 5 0	21-Dec-17 29-Dec-17 05-Jan-18 10-Jan-18 15-Jan-18 22-Jan-18 29-Jan-18 05-Feb-18	12-Jan-18 12-Jan-18 05-Jan-18 12-Jan-18 19-Jan-18 26-Jan-18 02-Feb-18 02-Feb-18 09-Feb-18 09-Feb-18	257 257 257 262 257 257 257 257 257 257 308 308	□ S1.13.A - Steele - Design Revisions □ S1.13.A - Steele - Special Provisions I S1.13.A - Steele - Comment Resolution Meeting I S1.13.A - Steele - Comment Resolution Meeting I S1.13.A - Steele - Final Bridge Drainage Memo II S1.13.A - Steele - 100% Plan Package II S1.13.A - Steele - QC / CJV / Interdiscipline II S1.13.A - Steele - Rinal Design S1.13.A - Steele - Submit Final (100% Level) Plan Package to CJV II S1.13.A - Steele - CJV Do ou ment Processing S1.13.A - Steele - Submit Final (100% Level) Plan Package to CDOT □ S1.13.A - Steele - CDOT Review - 100% I S1.13.A - Steele - CDOT Review - 100% I S1.13.A - Steele - CDOT Review - 100%
S1.13A-3100 S1.13A-3110 S1.13A-3120 S1.13A-3130 S1.13A-3140 S1.13A-3170 S1.13A-3180 S1.13A-3190 S1.13A-3200 S1.13A-3210 S1.13A-3220 S1.13A-3230 S1.13A-3230 S1.13A-3250 S1.13A-3250 S1.13A-3250 S1.13A-3250 S1.13A-3250 S1.13A-3250 S1.13A-3250 S1.13A-3250	S1.13.A - Steele - Design Revisions S1.13.A - Steele - Special Provisions S1.13.A - Steele - Comment Resolution Meeting S1.13.A - Steele - Final Bridge Drainage Memo S1.13.A - Steele - 100% Plan Package S1.13.A - Steele - QC / CJV / Interdiscipline S1.13.A - Steele - Final Design S1.13.A - Steele - Submit Final (100% Level) Plan Package to CJV S1.13.A - Steele - CJV Document Processing S1.13.A - Steele - Submit Final (100% Level) Plan Package to CDOT S1.13.A - Steele - Submit Final (100% Level) Plan Package to CDOT S1.13.A - Steele - CDOT Review - 100% S1.13.A - Steele - Comment Resolution Meeting (Mandatory)	15 10 1 3 5 5 5 0 5 0	15 10 1 3 5 5 5 0 5 0	21-Dec-17 29-Dec-17 05-Jan-18 10-Jan-18 15-Jan-18 22-Jan-18 29-Jan-18 05-Feb-18 05-Mar-18	12-Jan-18 12-Jan-18 05-Jan-18 12-Jan-18 19-Jan-18 26-Jan-18 02-Feb-18 02-Feb-18 09-Feb-18 09-Feb-18	257 257 257 262 257 257 257 257 257 257 308 308	□ S1.13.A - Steele - Design Revisions: □ S1.13.A - Steele - Special Provisions I S1.13.A - Steele - Comment Resolution Meeting I S1.13.A - Steele - Final Bridge Drainage Memo I S1.13.A - Steele - Inow Plan Package I S1.13.A - Steele - QC / CJV / Interdiscipline I S1.13.A - Steele - Final Design S1.13.A - Steele - Final Design S1.13.A - Steele - Submit Final (100% Lev ell) Plan Package to CJV I S1.13.A - Steele - CJV Dodu ment Processing S1.13.A - Steele - CJV Dodu ment Processing S1.13.A - Steele - Submit Final (100% Lev ell) Plan Package to CDOT □ S1.13.A - Steele - CDOT Review - 100% I S1.13.A - Steele - CDOT Review - 100%

	Activity Name	Orgi Dur	Rem Dur	Start	Finish	Float 201	7 2018 2019 2020 2021 2022 2023
S1.13A-4000	S1.13.A - Steele - Release for Construction (RFC)	55	55	27-Feb-18	14-May-18	308	S1.13.A - Steele - Rete ase for Construction (RFC)
S1.13A-4010	S1.13.A - Steele - Design/Dr awings Re visions	10	10	27-Feb-18	12-Mar-18	308	□ \$1:13:A'-:Steele - Design/Drawings Revisions
S1.13A-4020	S1.13.A - Steele - Update Special Provisions	5	5	06-Mar-18	12-Mar-18	308	II S1:13:A-Steele - Upda'te Special Provisions
S1.13A-4030	S1.13.A - Steele - RFC Documents	3	3	13-Mar-18	15-Mar-18	308	II \$1.13.A - Steele - RFC Documents
S1.13A-4060	S1.13.A - Steele - QC / CJV / Interdiscipline	5	5	16-Mar-18	22-Mar-18	308	: □ S1.13.A-; Steele - Ϙ¢ / Φ∪V/ (Interdiscipline
S1.13A-4070	S1.13.A - Steele - Finalize RFC Package	11	11	23-Mar-18	06-Apr-18	308	. 🗓 S1:13-A: Steele ⊦ Finalize; RFC Pack age
S1.13A-4080	S1.13.A - Steele - Release for Construction (RFC) Submittal to CJV	0	0		06-Apr-18	308	♦ S1:13:A: Steele - Réléase for Construction (RFC) Submittal to CJV
■ S1.13A-4090	S1.13.A - Steele - CJV Do aument Processing	5	5	09-Apr-18	13-Apr-18	308	II S1:.13:A -: St eele: -: CUV Document Processing
S1.13A-4100	S1.13.A - Steele - Release for Construction (RFC) Submittal to CDOT	0	0	00 7 p . 10	13-Apr-18	308	♦ \$1.13.A - Steele - Release for Construction (RFC) Submittal to CDOT
S1.13A-4110	S1.13.A- Steele - CDOT Review - RFC	15	15	16-Apr-18	04-May-18	308	□ S1.13.A- Steele - CDOT Review -: RFC
S1.13A-4120	S1.13.A - Steele - Comment Resolution Meeting	1	1	07-May-18	07-May-18	308	Il S1.13;A;-Steele - Comment Résolution Mee ting
S1.13A-4130	S1.13.A - Steele - Acceptance	0	0		07-May-18	308	♦ \$1.13;A;- Steele - Acceptance
S1.13A-4140	S1.13.A - Steele - Final	5	5	08-May-18	14-May-18	308	:∎ \$1.13.A∹Steele:-Final:
S1.13A-4150	S1.13.A - Steele - RFC Documents to Field	0	0		14-May-18	308	♦ \$1.13.A - Steele - RFC Documents to Field
S1.14.A - E-17-AEY Cook	Street over I70	160	160	27-Sep-17	14-May-18	335	
S1.14.A - Cook Street of	over I70 - Structural Concept Reports / Plans	53	53	27-Sep-17	12-Dec-17	262	
S1.14A-1000	S1.14.A - Cook - Structural Concept Reports / Plans	53	53	27-Sep-17	12-Dec-17	262	S1.14.A - Cook - Structural Concept Reports / Plans
S1.14A-1010	S1.14.A - Cook - Roadway Alignment / Profile	2	2	27-Sep-17	28-Sep-17	262	L S1:14.A- Cook - Roadway Alignment / Profile
S1.14A-1030	S1.14.A - Cook - Conceptual Design / Layout	10	10	27-Sep-17	10-Oct-17	262	□ S1: 1/4:A - Cook - Conceptual Design /:Layout
S1.14A-1020	S1.14.A - Cook - Pre liminary Geotechnical Report	5	5	11-Oct-17	17-Oct-17	257	II S1.14.A - Colok - Pre iminary G eotechnical Report
S1.14A-1040	S1.14.A - Cook - Concept Report	5	5	11-Oct-17	17-Oct-17	262	S1.14.A Colok - Concept Report
S1.14A-1050	S1.14.A - Cook - Concept Plans	5	5	18-Oct-17	24-Oct-17	257	II S1.14.A - Cook - Concept Plans
S1.14A-1060	S1.14.A - Cook - Concept Hairs S1.14.A - Cook - Prepare Concept Package	2	2	25-Oct-17	26-Oct-17	257	I S1.14.A - Cook - Prepare Concept Package
S1.14A-1090	S1.14.A - Cook - Trepare Cultept rackage	5	5	27-Oct-17	02-Nov-17	257	I S1:14:A:- Cook:-: (CDV) Interdiscipline
S1.14A-1090	S1.14.A - Cook - Finalize Structural Concept Reports / Plans	3	3	03-Nov-17	07-Nov-17	257	1 S1:14.A - Cook - Finalize Structural Concept Reports / Plans
S1.14A-1110	S1.14.A - Cook - Submit Structural Concept Reports and Plans to CJV	0	0		07-Nov-17	257	♦ S1:14.A-Cook - Submit Structural Concept Reports and Plans to CJV
= C1 14A 1100	C4.4.4.A. Cardy, CIV/Decorpts of Discounting	-	-	00 Nav. 17	44 Nov. 47	005	
S1.14A-1120	S1.14.A - Cook - CJV Document Processing	5	5	08-Nov-17	14-Nov-17	265	II S1.14.A - Cook - CJV. Document Processing
S1.14A-1130	S1.14.A - Cook - Submit Structural Concept Reports and Plans to CDOT	0	0		17-Nov-17	262	♦ \$1.14.A - Cook - SubmitStructural Concept Reports and Plans to CDOT
— O1 144 1140	04.44.4. O. d. ODOT D. day Oberdend Occased	45	45	00 No. 47	40 D 47		
S1.14A-1140	S1.14.A - Cook - CDOT Review - Structural Concept	15	15	20-Nov-17	12-Dec-17	262	S1.14.A - Gook - CDOT Review - Structural Concept
S1.14A-1150	S1.14.A - Cook - Comment Resolution Meeting (Optional)	1	1	12-Dec-17	12-Dec-17	262	II \$1.14,A-Cook - Comment Resolution Meeting (Optional)
	over I70 - Preliminary (30% Level) Plan Package	46	46	04-Oct-17		280	+
S1.14A-2000	S1.14.A - Cook - 30% Design	46	46	04-Oct-17	08-Dec-17	280	S1.14.A Cook - 30% De sign
	S1.14.A - Cook - Preliminary 30% Plan Package	17	17	04-Oct-17	26-Oct-17	283	🖪 S1.14.A- Cook- Preliminary 30% Plan Package
S1.14A-2010	04444 0 1 00 (00)(1)	_	-	07.0	00 11 47		
S1.14A-2020	S1.14.A - Cook - QC / CJV / Interdiscipline	5	5	27-Oct-17	02-Nov-17	283	ਹਿ S1.14.A⊢ Cook - QC / CJV/ Interdiscipline
S1.14A-2020 S1.14A-2050	S1.14.A - Cook - Finalize	3	3	27-Oct-17 03-Nov-17	07-Nov-17	283	Il S1:14;A-Cook-Finalize
S1.14A-2020	·		-			'	J S1,1,4,A-Copk - Finalize ◆ S1,1,4,A-Copk - Preliminary (30% Level):Plan Package Submittal
\$1.14A-2020 \$1.14A-2050 \$1.14A-2060 \$1.14A-2070	S1.14.A - Cook - Finalize S1.14.A - Cook - Preliminary (30% Level) Plan Package Submittal S1.14.A - Cook - CJV Document Processing	3	3		07-Nov-17	283	Il S1:14;A-Cook-Finalize
S1.14A-2020 S1.14A-2050 S1.14A-2060	S1.14.A - Cook - Finalize S1.14.A - Cook - Preliminary (30% Level) Plan Package Submittal	3 0	3	03-Nov-17	07-Nov-17 07-Nov-17	283 283	I S1:14;A-Copk - Finalize: ◆ S1:14;A-Copk - Preliminary (30% Level) Plan Package; Submittal
\$1.14A-2020 \$1.14A-2050 \$1.14A-2060 \$1.14A-2070	S1.14.A - Cook - Finalize S1.14.A - Cook - Preliminary (30% Level) Plan Package Submittal S1.14.A - Cook - CJV Document Processing	3 0	3 0	03-Nov-17	07-Nov-17 07-Nov-17 14-Nov-17	283 283 283	IS1.14.A-Cook-Finalize: ◆: \$1.14.A-Cook-Pretiminary (30% Level) Plan Package; Submittal IS1.14.A-Cook-Cook-CJV Document Processing
\$1.14A-2020 \$1.14A-2050 \$1.14A-2060 \$1.14A-2070 \$1.14A-2080	S1.14.A - Cook - Finalize S1.14.A - Cook - Preliminary (30% Level) Plan Package Submittal S1.14.A - Cook - CJV Document Processing S1.14.A - Cook - Submit Preliminary (30% Level) Plan Package to CDOT S1.14.A - Cook - CDOT Review - 30%	3 0 5 0	3 0 5 0	03-Nov-17 08-Nov-17 20-Nov-17	07-Nov-17 07-Nov-17 14-Nov-17 17-Nov-17	283 283 283 280	J S1.14;A-Copk - Finalize: S1.14;A-Copk - Pretiminary (30% Level) Plan Package; Submittal II S1.14;A-Cook - CJV Document Processing S1.14;A-Cook - Submit Preliminary (30% Level) Plan Package to CDOT
\$1.14A-2020 \$1.14A-2050 \$1.14A-2060 \$1.14A-2070 \$1.14A-2080 \$1.14A-2090 \$1.14A-2100	S1.14.A - Cook - Finalize S1.14.A - Cook - Preliminary (30% Level) Plan Package Submittal S1.14.A - Cook - CJV Document Processing S1.14.A - Cook - Submit Preliminary (30% Level) Plan Package to CDOT S1.14.A - Cook - CDOT Review - 30% S1.14.A - Cook - Comment Resolution Meeting (Optional)	3 0 5 0	3 0 5 0	03-Nov-17 08-Nov-17 20-Nov-17 08-Dec-17	07-Nov-17 07-Nov-17 14-Nov-17 17-Nov-17 08-Dec-17 08-Dec-17	283 283 283 280 280 280	J S1.14;A-Copk - Finalize; ★ S1.14;A-Copk - Pretiminary (30% Level) Plan Package; Submittal II S1.14;A-Cook - CJV Document Processing ★ S1.14;A-Cook - Submit Preliminary (30% Level) Plan Package to CDOT □ S1.14;A-Cook - CDOT Review - 30%
\$1.14A-2020 \$1.14A-2050 \$1.14A-2060 \$1.14A-2070 \$1.14A-2080 \$1.14A-2090 \$1.14A-2100 \$1.14A-2000	S1.14.A - Cook - Finalize S1.14.A - Cook - Preliminary (30% Level) Plan Package Submittal S1.14.A - Cook - CJV Document Processing S1.14.A - Cook - Submit Preliminary (30% Level) Plan Package to CDOT S1.14.A - Cook - CDOT Review - 30% S1.14.A - Cook - Comment Resolution Meeting (Optional) over 170 - Final (100% Level) Plan Package	3 0 5 0 13 1 80	3 0 5 0	03-Nov-17 08-Nov-17 20-Nov-17 08-Dec-17 08-Nov-17	07-Nov-17 07-Nov-17 14-Nov-17 17-Nov-17 08-Dec-17 08-Dec-17 05-Mar-18	283 283 283 280 280 280 280 335	J. \$1.14;A-Copk - Finalize: S1.14;A-Copk - Preliminary (30% Level) Plan Package; Submittal II. \$1.14;A-Cook - CJV Document Processing S1.14;A-Cook - Submit Preliminary (30% Level) Plan Package to CDOT □ \$1.14;A-Cook - CDOT Review - 30% II. \$1.14;A-Cook - Comment Resolution Meeting (Optional)
S1.14A-2020 S1.14A-2050 S1.14A-2060 S1.14A-2070 S1.14A-2080 S1.14A-2090 S1.14A-2100 S1.14A-2000 S1.14A-3000	S1.14.A - Cook - Finalize S1.14.A - Cook - Preliminary (30% Level) Plan Package Submittal S1.14.A - Cook - CJV Document Processing S1.14.A - Cook - Submit Preliminary (30% Level) Plan Package to CDOT S1.14.A - Cook - CDOT Review - 30% S1.14.A - Cook - Comment Resolution Meeting (Optional) Diver 170 - Final (100% Level) Plan Package S1.14.A - Cook - 100% Design	3 0 5 0 13 1 80 80	3 0 5 0 13 1 80 80	03-Nov-17 08-Nov-17 20-Nov-17 08-Dec-17 08-Nov-17	07-Nov-17 07-Nov-17 14-Nov-17 17-Nov-17 08-Dec-17 08-Dec-17 05-Mar-18 05-Mar-18	283 283 283 280 280 280 280 335 335	J. \$1.14;A-Copk - Finalize; ◆ \$1.14;A-Copk - Pretiminary (30% Level) Plan Package; Submittal J. \$1.14;A-Copk - CJV: Document Processing ◆ \$1.14;A-Copk - Submit: Preliminary (30% Level) Plan Package to: CDOT S1.14;A-Copk - CDOT Review: - 30% J. \$1.14;A-Copk - Comment Resolution Meeting (Optional) \$1;14;A-Copk - Copk: - 100% Design
S1.14A-2020 S1.14A-2050 S1.14A-2060 S1.14A-2070 S1.14A-2080 S1.14A-2090 S1.14A-2100 S1.14A-2100 S1.14A-3000 S1.14A-3010	S1.14.A - Cook - Finalize S1.14.A - Cook - Preliminary (30% Level) Plan Package Submittal S1.14.A - Cook - CJV Document Processing S1.14.A - Cook - Submit Preliminary (30% Level) Plan Package to CDOT S1.14.A - Cook - CDOT Review - 30% S1.14.A - Cook - Comment Resolution Meeting (Optional) Over 170 - Final (100% Level) Plan Package S1.14.A - Cook - 100% Design S1.14.A - Cook - Roadway Geometry Check	3 0 5 0 13 1 80 80	3 0 5 0 13 1 80 80 3	03-Nov-17 08-Nov-17 20-Nov-17 08-Dec-17 08-Nov-17 08-Nov-17	07-Nov-17 07-Nov-17 14-Nov-17 17-Nov-17 08-Dec-17 08-Dec-17 05-Mar-18 05-Mar-18 10-Nov-17	283 283 283 280 280 280 280 335 335 257	J. \$1.14;A-Copk - Finalize; ♦ \$1.14;A-Copk - Pretiminary (30% Level) Plan Package; Submittal II. \$1.14;A-Copk - CJV Document Processing ♦ \$1.14;A-Copk - Submit Preliminary (30% Level) Plan Package to CDOT II. \$1.14;A-Copk - CDOT Review: - 30% II. \$1.14;A-Copk - Comment Resolution Meeting (Optional) \$1;14;A-Copk - Cook: - 100% Design II. \$1;14;A-Copk - Roadway; Geometry Check
S1.14A-2020 S1.14A-2050 S1.14A-2060 S1.14A-2070 S1.14A-2080 S1.14A-2090 S1.14A-2100 S1.14A-3000 S1.14A-3010 S1.14A-3020	S1.14.A - Cook - Finalize S1.14.A - Cook - Preliminary (30% Level) Plan Package Submittal S1.14.A - Cook - CJV Document Processing S1.14.A - Cook - Submit Preliminary (30% Level) Plan Package to CDOT S1.14.A - Cook - CDOT Review - 30% S1.14.A - Cook - Comment Resolution Meeting (Optional) DVer 170 - Final (100% Level) Plan Package S1.14.A - Cook - 100% Design S1.14.A - Cook - Roadway Geometry Check S1.14.A - Cook - Final Geotechnical Report	3 0 5 0 13 1 80 80 3	3 0 5 0 13 1 80 80 3	03-Nov-17 08-Nov-17 20-Nov-17 08-Dec-17 08-Nov-17 08-Nov-17 08-Nov-17	07-Nov-17 07-Nov-17 14-Nov-17 17-Nov-17 08-Dec-17 08-Dec-17 05-Mar-18 05-Mar-18 10-Nov-17 21-Nov-17	283 283 283 280 280 280 280 335 335 257 270	S1.14.A-Cook - Finalize S1.14.A-Cook - Freliminary (30% Level) Plan Package; Submittal S1.14.A-Cook - CJV, Document Processing; S1.14.A-Cook - Submit Preliminary (30% Level) Plan Package to CDOT S1.14.A-Cook - CDOT Review: 30% S1.14.A-Cook - Comment Resolution Meeting (Optional) S1.14.A-Cook - Roadway Gerometry Check; S1.14.A-Cook - Roadway Gerometry Check; S1.14.A-Cook - Final Geotechnical Report
S1.14A-2020 S1.14A-2050 S1.14A-2060 S1.14A-2070 S1.14A-2080 S1.14A-2090 S1.14A-2100 S1.14A-3000 S1.14A-3010 S1.14A-3020 S1.14A-3030	S1.14.A - Cook - Finalize S1.14.A - Cook - Preliminary (30% Level) Plan Package Submittal S1.14.A - Cook - CJV Document Processing S1.14.A - Cook - Submit Preliminary (30% Level) Plan Package to CDOT S1.14.A - Cook - CDOT Review - 30% S1.14.A - Cook - Comment Resolution Meeting (Optional) DVer 170 - Final (100% Level) Plan Package S1.14.A - Cook - 100% Design S1.14.A - Cook - Roadway Geometry Check S1.14.A - Cook - Final Geotechnical Report S1.14.A - Cook - Superstructure Design	3 0 5 0 13 1 80 80 3 10 25	3 0 5 0 13 1 80 80 3 10 25	03-Nov-17 08-Nov-17 08-Dec-17 08-Nov-17 08-Nov-17 08-Nov-17 08-Nov-17 13-Nov-17	07-Nov-17 07-Nov-17 14-Nov-17 17-Nov-17 08-Dec-17 08-Dec-17 05-Mar-18 05-Mar-18 10-Nov-17 21-Nov-17 19-Dec-17	283 283 280 280 280 280 335 335 257 270 257	S1.14.A - Cook - Finalize S1.14.A - Cook - Fire liminary (30% Level) Plan Package; Submittal S1.14.A - Cook - CJV, Document Processing S1.14.A - Cook - Submit Preliminary (30% Level) Plan Package to CDOT S1.14.A - Cook - Submit Preliminary (30% Level) Plan Package to CDOT S1.14.A - Cook - COMMent Resolution Meeting (Optional) S1.14.A - Cook - Comment Resolution Meeting (Optional) S1.14.A - Cook - Roadway Gerometry Check S1.14.A - Cook - Final Geotechnical Report S1.14.A - Cook - Superstructure Design
S1.14A-2020 S1.14A-2050 S1.14A-2060 S1.14A-2070 S1.14A-2080 S1.14A-2090 S1.14A-2100 S1.14A-3000 S1.14A-3010 S1.14A-3020 S1.14A-3030 S1.14A-3040	S1.14.A - Cook - Finalize S1.14.A - Cook - Preliminary (30% Level) Plan Package Submittal S1.14.A - Cook - CJV Document Processing S1.14.A - Cook - Submit Preliminary (30% Level) Plan Package to CDOT S1.14.A - Cook - CDOT Review - 30% S1.14.A - Cook - Comment Resolution Meeting (Optional) over 170 - Final (100% Level) Plan Package S1.14.A - Cook - 100% Design S1.14.A - Cook - Roadway Geometry Check S1.14.A - Cook - Final Geotechnical Report S1.14.A - Cook - Superstructure Design S1.14.A - Cook - Substructure Design	3 0 5 0 13 1 80 80 3 10 25 20	3 0 5 0 13 1 80 80 3 10 25 20	03-Nov-17 08-Nov-17 08-Dec-17 08-Nov-17 08-Nov-17 08-Nov-17 13-Nov-17 13-Nov-17	07-Nov-17 07-Nov-17 14-Nov-17 17-Nov-17 08-Dec-17 08-Dec-17 05-Mar-18 05-Mar-18 10-Nov-17 21-Nov-17 19-Dec-17 12-Dec-17	283 283 280 280 280 280 335 335 257 270 257 262	S1.14.A - Cook - Finalize S1.14.A - Cook - Preliminary (30% Level) Plan Package; Submittal S1.14.A - Cook - CJV, Document Processing; S1.14.A - Cook - Submit Preliminary (30% Level) Plan Package to CDOT S1.14.A - Cook - CDOT Review: -30% S1.14.A - Cook - Comment Resolution Meeting (Optional) S1.14.A - Cook - Roadway Geometry Check; S1.14.A - Cook - Final Geotechnical Report S1.14.A - Cook - Superstructure Design
S1.14A-2020 S1.14A-2050 S1.14A-2060 S1.14A-2070 S1.14A-2080 S1.14A-2090 S1.14A-2100 S1.14A-3000 S1.14A-3010 S1.14A-3020 S1.14A-3030 S1.14A-3040 S1.14A-3050	S1.14.A - Cook - Finalize S1.14.A - Cook - Preliminary (30% Level) Plan Package Submittal S1.14.A - Cook - CJV Document Processing S1.14.A - Cook - Submit Preliminary (30% Level) Plan Package to CDOT S1.14.A - Cook - CDOT Review - 30% S1.14.A - Cook - Comment Resolution Meeting (Optional) over 170 - Final (100% Level) Plan Package S1.14.A - Cook - 100% Design S1.14.A - Cook - Roadway Geometry Check S1.14.A - Cook - Final Geotechnical Report S1.14.A - Cook - Superstructure Design S1.14.A - Cook - Substructure Design S1.14.A - Cook - Foundation Design	3 0 5 0 13 1 80 80 3 10 25 20 20	3 0 5 0 13 1 80 80 3 10 25 20 20	03-Nov-17 08-Nov-17 08-Dec-17 08-Nov-17 08-Nov-17 08-Nov-17 13-Nov-17 13-Nov-17 13-Nov-17	07-Nov-17 07-Nov-17 14-Nov-17 17-Nov-17 08-Dec-17 08-Dec-17 05-Mar-18 05-Mar-18 10-Nov-17 21-Nov-17 19-Dec-17 12-Dec-17 12-Dec-17	283 283 280 280 280 335 335 257 270 257 262 262	S1.14.A-Cook - Finalize S1.14.A-Cook - Fire liminary (30% Level) Plan Package; Submittal S1.14.A-Cook - CJV, Document Processing S1.14.A-Cook - Submit Preliminary (30% Level) Plan Package to CDOT S1.14.A-Cook - Submit Preliminary (30% Level) Plan Package to CDOT S1.14.A-Cook - CDOT Review - 30% S1.14.A-Cook - Comment Resolution Meeting (Optional) S1.14.A-Cook - Cook - Comment Resolution Meeting (Optional) S1.14.A-Cook - Roadway Geometry Check S1.14.A-Cook - Final Geotechnical Report S1.14.A-Cook - Suberstructure Design S1.14.A-Cook - Substructure Design S1.14.A-Cook - Substructure Design
S1.14A-2020 S1.14A-2050 S1.14A-2060 S1.14A-2070 S1.14A-2080 S1.14A-2090 S1.14A-2100 S1.14A-3000 S1.14A-3000 S1.14A-3000 S1.14A-3000 S1.14A-3000 S1.14A-3050 S1.14A-3060	S1.14.A - Cook - Finalize S1.14.A - Cook - Preliminary (30% Level) Plan Package Submittal S1.14.A - Cook - CJV Document Processing S1.14.A - Cook - Submit Preliminary (30% Level) Plan Package to CDOT S1.14.A - Cook - CDOT Review - 30% S1.14.A - Cook - Comment Resolution Meeting (Optional) over 170 - Final (100% Level) Plan Package S1.14.A - Cook - 100% Design S1.14.A - Cook - Final Geotechnical Report S1.14.A - Cook - Final Geotechnical Report S1.14.A - Cook - Superstructure Design S1.14.A - Cook - Substructure Design S1.14.A - Cook - Foundation Design S1.14.A - Cook - Drawing Production (CADD)	3 0 5 0 13 1 80 80 3 10 25 20 20	3 0 5 0 13 1 80 80 3 10 25 20 20	03-Nov-17 08-Nov-17 08-Dec-17 08-Nov-17 08-Nov-17 08-Nov-17 13-Nov-17 13-Nov-17	07-Nov-17 07-Nov-17 14-Nov-17 17-Nov-17 08-Dec-17 08-Dec-17 05-Mar-18 05-Mar-18 10-Nov-17 21-Nov-17 19-Dec-17 12-Dec-17 19-Dec-17 19-Dec-17	283 283 280 280 280 280 335 335 257 270 257 262 262 257	S1.14.A-Cook - Finalize S1.14.A-Cook - Finalize S1.14.A-Cook - Finalize S1.14.A-Cook - Finalize S1.14.A-Cook - CJV Document Processing S1.14.A-Cook - Submit Preliminary (30% Level) Plan Package to CDOT S1.14.A-Cook - Submit Preliminary (30% Level) Plan Package to CDOT S1.14.A-Cook - Comment Resolution Meeting (Optional) S1.14.A-Cook - Coomment Resolution Meeting (Optional) S1.14.A-Cook - Roadway Geometry Check S1.14.A-Cook - Final Geotechnical Report S1.14.A-Cook - Superstructure Design S1.14.A-Cook - Superstructure Design S1.14.A-Cook - Foundation Design S1.14.A-Cook - Foundation Design S1.14.A-Cook - Prawing Production (CADD)
S1.14A-2020 S1.14A-2050 S1.14A-2060 S1.14A-2070 S1.14A-2080 S1.14A-2090 S1.14A-2100 S1.14A-3000 S1.14A-3010 S1.14A-3020 S1.14A-3030 S1.14A-3040 S1.14A-3050 S1.14A-3060 S1.14A-3070	S1.14.A - Cook - Finalize S1.14.A - Cook - Preliminary (30% Level) Plan Package Submittal S1.14.A - Cook - CJV Document Processing S1.14.A - Cook - Submit Preliminary (30% Level) Plan Package to CDOT S1.14.A - Cook - CDOT Review - 30% S1.14.A - Cook - Comment Resolution Meeting (Optional) Diver 170 - Final (100% Level) Plan Package S1.14.A - Cook - 100% Design S1.14.A - Cook - Final Geotechnical Report S1.14.A - Cook - Final Geotechnical Report S1.14.A - Cook - Superstructure Design S1.14.A - Cook - Substructure Design S1.14.A - Cook - Foundation Design S1.14.A - Cook - Drawing Production (CADD) S1.14.A - Cook - Internal 60% Design Package	3 0 5 0 13 1 80 80 3 10 25 20 20 20	3 0 5 0 13 1 80 80 3 10 25 20 20 20	03-Nov-17 08-Nov-17 08-Dec-17 08-Nov-17 08-Nov-17 08-Nov-17 13-Nov-17 13-Nov-17 13-Nov-17 20-Nov-17	07-Nov-17 07-Nov-17 14-Nov-17 17-Nov-17 08-Dec-17 08-Dec-17 05-Mar-18 05-Mar-18 10-Nov-17 21-Nov-17 19-Dec-17 12-Dec-17 12-Dec-17 19-Dec-17 19-Dec-17	283 283 280 280 280 280 335 335 257 270 257 262 262 257 257	J. \$1.14;A-Copk - Finalize; ♦ \$1.14;A-Copk - Preliminary (30% Level) Plan Package; Submittal II. \$1.14;A-Cook - CJV Document Processing ♦ \$1.14;A-Cook - Submit Preliminary (30% Level) Plan Package to CDOT II. \$1.14;A-Cook - CDOT Review - 30% II. \$1.14;A-Cook - Comment Resolution Meeting (Optional) \$1;14;A-Cook - Comment Resolution Meeting (Optional) II. \$1.14;A-Cook - Roadway; Geometry Check II. \$1.14;A-Cook - Final Geotechnical Report II. \$1.14;A-Cook - Superstructure Design II. \$1.14;A-Cook - Substructure Design III. \$1.14;A-Cook - Internal 60% Design Package
S1.14A-2020 S1.14A-2050 S1.14A-2060 S1.14A-2070 S1.14A-2080 S1.14A-2090 S1.14A-2100 S1.14A-3000 S1.14A-3000 S1.14A-3000 S1.14A-3000 S1.14A-3000 S1.14A-3050 S1.14A-3060	S1.14.A - Cook - Finalize S1.14.A - Cook - Preliminary (30% Level) Plan Package Submittal S1.14.A - Cook - CJV Document Processing S1.14.A - Cook - Submit Preliminary (30% Level) Plan Package to CDOT S1.14.A - Cook - CDOT Review - 30% S1.14.A - Cook - Comment Resolution Meeting (Optional) Diver 170 - Final (100% Level) Plan Package S1.14.A - Cook - 100% Design S1.14.A - Cook - Foadway Geometry Check S1.14.A - Cook - Final Geotechnical Report S1.14.A - Cook - Superstructure Design S1.14.A - Cook - Substructure Design S1.14.A - Cook - Foundation Design S1.14.A - Cook - Drawing Production (CADD) S1.14.A - Cook - Internal 60% Design Package S1.14.A - Cook - Independent Design Check	3 0 5 0 13 1 80 80 3 10 25 20 20	3 0 5 0 13 1 80 80 3 10 25 20 20	03-Nov-17 08-Nov-17 08-Dec-17 08-Nov-17 08-Nov-17 08-Nov-17 13-Nov-17 13-Nov-17 13-Nov-17	07-Nov-17 07-Nov-17 14-Nov-17 17-Nov-17 08-Dec-17 08-Dec-17 05-Mar-18 05-Mar-18 10-Nov-17 21-Nov-17 19-Dec-17 12-Dec-17 19-Dec-17 19-Dec-17	283 283 280 280 280 280 335 335 257 270 257 262 262 257 257 257	S1:14:A - Cook - Finalize S1:14:A - Cook - Preliminary (30% Level) Plan Package; Submittal S1:14:A - Cook - CJV Document Processing S1:14:A - Cook - Submit Preliminary (30% Level) Plan Package to CDOT S1:14:A - Cook - Submit Preliminary (30% Level) Plan Package to CDOT S1:14:A - Cook - CDOT Review - 30% S1:14:A - Cook - Comment Resolution Meeting (Optional) S1:14:A - Cook - Roadway Geometry Check: S1:14:A - Cook - Roadway Geometry Check: S1:14:A - Cook - Final Geotechnical Report S1:14:A - Cook - Superstructure Design S1:14:A - Cook - Substructure Design S1:14:A - Cook - Foundation Design S1:14:A - Cook - Foundation Design S1:14:A - Cook - Internal 60% Design Package S1:14:A - Cook - Internal 60% Design Package S1:14:A - Cook - Internal 60% Design Package S1:14:A - Cook - Internal 60% Design Check
S1.14A-2020 S1.14A-2050 S1.14A-2060 S1.14A-2070 S1.14A-2080 S1.14A-2090 S1.14A-2100 S1.14A-3000 S1.14A-3010 S1.14A-3020 S1.14A-3030 S1.14A-3040 S1.14A-3050 S1.14A-3060 S1.14A-3070	S1.14.A - Cook - Finalize S1.14.A - Cook - Preliminary (30% Level) Plan Package Submittal S1.14.A - Cook - CJV Document Processing S1.14.A - Cook - Submit Preliminary (30% Level) Plan Package to CDOT S1.14.A - Cook - CDOT Review - 30% S1.14.A - Cook - Comment Resolution Meeting (Optional) Diver 170 - Final (100% Level) Plan Package S1.14.A - Cook - 100% Design S1.14.A - Cook - Final Geotechnical Report S1.14.A - Cook - Final Geotechnical Report S1.14.A - Cook - Superstructure Design S1.14.A - Cook - Substructure Design S1.14.A - Cook - Foundation Design S1.14.A - Cook - Drawing Production (CADD) S1.14.A - Cook - Internal 60% Design Package	3 0 5 0 13 1 80 80 3 10 25 20 20 20	3 0 5 0 13 1 80 80 3 10 25 20 20 20	03-Nov-17 08-Nov-17 08-Dec-17 08-Nov-17 08-Nov-17 08-Nov-17 13-Nov-17 13-Nov-17 13-Nov-17 20-Nov-17	07-Nov-17 07-Nov-17 14-Nov-17 17-Nov-17 08-Dec-17 08-Dec-17 05-Mar-18 05-Mar-18 10-Nov-17 21-Nov-17 19-Dec-17 12-Dec-17 12-Dec-17 19-Dec-17 19-Dec-17	283 283 280 280 280 280 335 335 257 270 257 262 262 257 257	J. \$1.14;A-Copk - Finalize: S1.14;A-Copk - Preliminary (30% Level) Plan Package; Submittal II. \$1.14;A-Cook - CJV Document Processing S1.14;A-Cook - Submit Preliminary (30% Level) Plan Package to CDOT S1.14;A-Cook - CDOT Review - 30% II. \$1.14;A-Cook - COmment Resolution Meeting (Optional) \$1;14;A-Cook - Comment Resolution Meeting (Optional) \$1;14;A-Cook - Roadway; Geometry Check II. \$1.14;A-Cook - Final Geotechnical Report \$1:14;A-Cook - Superstructure Design II. \$1.14;A-Cook - Substructure Design II. \$1.14;A-Cook - Final Geotechnical Report \$1:14;A-Cook - Substructure Design II. \$1.14;A-Cook - Substructure Design II. \$1.14;A-Cook - Final Geotechnical Report \$1:14;A-Cook - Substructure Design II. \$1.14;A-Cook - Substructure Design II. \$1.14;A-Cook - Internal 60% Design Package
S1.14A-2020 S1.14A-2050 S1.14A-2060 S1.14A-2070 S1.14A-2080 S1.14A-2090 S1.14A-2100 S1.14A-3000 S1.14A-3010 S1.14A-3020 S1.14A-3030 S1.14A-3050 S1.14A-3060 S1.14A-3070 S1.14A-3080	S1.14.A - Cook - Finalize S1.14.A - Cook - Preliminary (30% Level) Plan Package Submittal S1.14.A - Cook - CJV Document Processing S1.14.A - Cook - Submit Preliminary (30% Level) Plan Package to CDOT S1.14.A - Cook - CDOT Review - 30% S1.14.A - Cook - Comment Resolution Meeting (Optional) Diver 170 - Final (100% Level) Plan Package S1.14.A - Cook - 100% Design S1.14.A - Cook - Foadway Geometry Check S1.14.A - Cook - Final Geotechnical Report S1.14.A - Cook - Superstructure Design S1.14.A - Cook - Substructure Design S1.14.A - Cook - Foundation Design S1.14.A - Cook - Drawing Production (CADD) S1.14.A - Cook - Internal 60% Design Package S1.14.A - Cook - Independent Design Check	3 0 5 0 13 1 80 80 3 10 25 20 20 20 0	3 0 5 0 13 1 80 80 3 10 25 20 20 20 0	03-Nov-17 08-Nov-17 08-Dec-17 08-Nov-17 08-Nov-17 08-Nov-17 13-Nov-17 13-Nov-17 13-Nov-17 20-Nov-17	07-Nov-17 07-Nov-17 14-Nov-17 17-Nov-17 08-Dec-17 08-Dec-17 05-Mar-18 05-Mar-18 10-Nov-17 21-Nov-17 19-Dec-17 12-Dec-17 12-Dec-17 19-Dec-17 19-Dec-17 04-Jan-18	283 283 280 280 280 280 335 335 257 270 257 262 262 257 257 257	S1:14:A - Cook - Finalize S1:14:A - Cook - Preliminary (30% Level) Plan Package; Submittal S1:14:A - Cook - CJV Document Processing S1:14:A - Cook - Submit Preliminary (30% Level) Plan Package to CDOT S1:14:A - Cook - Submit Preliminary (30% Level) Plan Package to CDOT S1:14:A - Cook - CDOT Review - 30% S1:14:A - Cook - Comment Resolution Meeting (Optional) S1:14:A - Cook - Roadway Geometry Check: S1:14:A - Cook - Roadway Geometry Check: S1:14:A - Cook - Final Geotechnical Report S1:14:A - Cook - Superstructure Design S1:14:A - Cook - Substructure Design S1:14:A - Cook - Foundation Design S1:14:A - Cook - Foundation Design S1:14:A - Cook - Internal 60% Design Package S1:14:A - Cook - Internal 60% Design Package S1:14:A - Cook - Internal 60% Design Package S1:14:A - Cook - Internal 60% Design Check
S1.14A-2020 S1.14A-2050 S1.14A-2060 S1.14A-2070 S1.14A-2080 S1.14A-2090 S1.14A-2100 S1.14A-3000 S1.14A-3010 S1.14A-3020 S1.14A-3030 S1.14A-3050 S1.14A-3050 S1.14A-3060 S1.14A-3070 S1.14A-3080 S1.14A-3090	S1.14.A - Cook - Finalize S1.14.A - Cook - Preliminary (30% Level) Plan Package Submittal S1.14.A - Cook - CJV Document Processing S1.14.A - Cook - Submit Preliminary (30% Level) Plan Package to CDOT S1.14.A - Cook - CDOT Review - 30% S1.14.A - Cook - Comment Resolution Meeting (Optional) Diver 170 - Final (100% Level) Plan Package S1.14.A - Cook - 100% Design S1.14.A - Cook - Final Geotechnical Report S1.14.A - Cook - Superstructure Design S1.14.A - Cook - Substructure Design S1.14.A - Cook - Foundation Design S1.14.A - Cook - Drawing Production (CADD) S1.14.A - Cook - Internal 60% Design Package S1.14.A - Cook - Independent Design Check S1.14.A - Cook - Independent Design Check S1.14.A - Cook - Drawing Revisions (CADD)	3 0 5 0 13 1 80 80 3 10 25 20 20 20 0 10 15	3 0 5 0 13 1 80 80 3 10 25 20 20 0 10 15	03-Nov-17 08-Nov-17 08-Dec-17 08-Nov-17 08-Nov-17 08-Nov-17 13-Nov-17 13-Nov-17 13-Nov-17 20-Nov-17 20-Dec-17 21-Dec-17	07-Nov-17 07-Nov-17 14-Nov-17 17-Nov-17 08-Dec-17 08-Dec-17 05-Mar-18 05-Mar-18 10-Nov-17 21-Nov-17 19-Dec-17 12-Dec-17 12-Dec-17 19-Dec-17 19-Dec-17 04-Jan-18 12-Jan-18	283 283 280 280 280 280 280 335 335 257 270 257 262 262 257 257 257 257	I S1.14.A- Cook - Finalize S1.14.A- Cook - Pretiminary (30% Level)Plan Package Submittal II S1.14.A- Cook - CJV.Document Processing S1.14.A- Cook - Submit Preliminary (30% Level)Plan Package to CDOT S1.14.A- Cook - CDOT Review - 30% I S1.14.A- Cook - Comment Resolution Meeting (Optional) S1.14.A- Cook - T00% Design I S1.14.A- Cook - Roadway Geometry Check II S1.14.A- Cook - Final Geotechnical Report S1.14.A- Cook - Superstructure Design S1.14.A- Cook - Substructure Design S1.14.A- Cook - Foundation Design S1.14.A- Cook - Foundation Design S1.14.A- Cook - Internal 60% Design Package I S1.14.A- Cook - Internal 60% Design Package I S1.14.A- Cook - Internal 60% Design Package I S1.14.A- Cook - Independent Design Check II S1.14.A- Cook - Independent Design Check II S1.14.A- Cook - Independent Design Check
S1.14A-2020 S1.14A-2050 S1.14A-2060 S1.14A-2070 S1.14A-2080 S1.14A-2090 S1.14A-2100 S1.14A-3000 S1.14A-3010 S1.14A-3020 S1.14A-3030 S1.14A-3050 S1.14A-3050 S1.14A-3060 S1.14A-3070 S1.14A-3080 S1.14A-3090 S1.14A-3090 S1.14A-3090 S1.14A-3100	S1.14.A - Cook - Finalize S1.14.A - Cook - Preliminary (30% Level) Plan Package Submittal S1.14.A - Cook - CJV Document Processing S1.14.A - Cook - Submit Preliminary (30% Level) Plan Package to CDOT S1.14.A - Cook - CDOT Review - 30% S1.14.A - Cook - Comment Resolution Meeting (Optional) Diver 170 - Final (100% Level) Plan Package S1.14.A - Cook - 100% Design S1.14.A - Cook - Final Geotechnical Report S1.14.A - Cook - Superstructure Design S1.14.A - Cook - Substructure Design S1.14.A - Cook - Foundation Design S1.14.A - Cook - Drawing Production (CADD) S1.14.A - Cook - Internal 60% Design Package S1.14.A - Cook - Independent Design Check S1.14.A - Cook - Drawing Revisions (CADD) S1.14.A - Cook - Drawing Revisions (CADD)	3 0 5 0 13 1 80 80 3 10 25 20 20 20 0 10 15 15	3 0 5 0 13 1 80 80 3 10 25 20 20 20 0 10 15	03-Nov-17 08-Nov-17 08-Dec-17 08-Nov-17 08-Nov-17 08-Nov-17 13-Nov-17 13-Nov-17 20-Nov-17 20-Dec-17 21-Dec-17 21-Dec-17	07-Nov-17 07-Nov-17 14-Nov-17 17-Nov-17 08-Dec-17 08-Dec-17 05-Mar-18 05-Mar-18 10-Nov-17 21-Nov-17 19-Dec-17 12-Dec-17 12-Dec-17 19-Dec-17 19-Dec-17 04-Jan-18 12-Jan-18	283 283 283 280 280 280 280 335 335 257 270 257 262 262 257 257 257 257 257	I S1.14.A - Cook - Finalize S1.14.A - Cook - Preliminary (30% Level) Plan Package Submittal II S1.14.A - Cook - CJV Document Processing S1.14.A - Cook - Submit Preliminary (30% Level) Plan Package to CDOT S1.14.A - Cook - Submit Preliminary (30% Level) Plan Package to CDOT S1.14.A - Cook - CDOT Review - 30% I S1.14.A - Cook - Comment Resolution Meeting (Optional) S1.14.A - Cook - Cook - Readway Geometry Check II S1.14.A - Cook - Final Geotechnical Report S1.14.A - Cook - Superstructure Design S1.14.A - Cook - Substructure Design S1.14.A - Cook - Foundation Design S1.14.A - Cook - Foundation Design S1.14.A - Cook - Drawing Production (CADD) S1.14.A - Cook - Independent Design Check S1.51.14.A - Cook - Drawing Revisions (CADD) S1.14.A - Cook - Drawing Revisions (CADD)
S1.14A-2020 S1.14A-2050 S1.14A-2060 S1.14A-2070 S1.14A-2080 S1.14A-2090 S1.14A-2100 S1.14A-3000 S1.14A-3010 S1.14A-3020 S1.14A-3030 S1.14A-3050 S1.14A-3060 S1.14A-3070 S1.14A-3090 S1.14A-3090 S1.14A-3090 S1.14A-3100 S1.14A-3110	S1.14.A - Cook - Finalize S1.14.A - Cook - Preliminary (30% Level) Plan Package Submittal S1.14.A - Cook - CJV Document Processing S1.14.A - Cook - Submit Preliminary (30% Level) Plan Package to CDOT S1.14.A - Cook - CDOT Review - 30% S1.14.A - Cook - Comment Resolution Meeting (Optional) Diver 170 - Final (100% Level) Plan Package S1.14.A - Cook - 100% Design S1.14.A - Cook - Final Geotechnical Report S1.14.A - Cook - Superstructure Design S1.14.A - Cook - Substructure Design S1.14.A - Cook - Foundation Design S1.14.A - Cook - Drawing Production (CADD) S1.14.A - Cook - Internal 60% Design Package S1.14.A - Cook - Independent Design Check S1.14.A - Cook - Drawing Revisions (CADD) S1.14.A - Cook - Drawing Revisions (CADD) S1.14.A - Cook - Design Revisions S1.14.A - Cook - Special Provisions	3 0 5 0 13 1 80 80 3 10 25 20 20 20 0 10 15 15	3 0 5 0 13 1 80 80 3 10 25 20 20 20 0 10 15	03-Nov-17 08-Nov-17 08-Dec-17 08-Nov-17 08-Nov-17 08-Nov-17 13-Nov-17 13-Nov-17 20-Nov-17 20-Dec-17 21-Dec-17 29-Dec-17	07-Nov-17 07-Nov-17 14-Nov-17 17-Nov-17 08-Dec-17 08-Dec-17 05-Mar-18 05-Mar-18 10-Nov-17 21-Nov-17 19-Dec-17 12-Dec-17 12-Dec-17 19-Dec-17 19-Dec-17 04-Jan-18 12-Jan-18 12-Jan-18	283 283 280 280 280 280 280 335 335 257 270 257 262 262 257 257 257 257 257	I S1.14.A - Cook - Finalize: S1.14.A - Cook - Preliminary (30% Level) Plan Package; Submittal II S1.14.A - Cook - CJV Document Processing S1.14.A - Cook - Submit Preliminary (30% Level) Plan Package to CDOT S1.14.A - Cook - Submit Preliminary (30% Level) Plan Package to CDOT S1.14.A - Cook - Comment Resolution Meeting (Optional) S1.14.A - Cook - Comment Resolution Meeting (Optional) S1.14.A - Cook - Raadway, Geometry, Check S1.14.A - Cook - Final Geotechnical Report S1.14.A - Cook - Suberstructure Design S1.14.A - Cook - Substructure Design S1.14.A - Cook - Substructure Design S1.14.A - Cook - Foundation Design S1.14.A - Cook - Drawing Production (CADD) S1.14.A - Cook - Internal 60% Design Package S1.14.A - Cook - Drawing Revisions (CADD) S1.14.A - Cook - Drawing Revisions (CADD) S1.14.A - Cook - Drawing Revisions (CADD) S1.14.A - Cook - Drawing Revisions (CADD)

◆ Milestone

Page 63 of 399 TASK filter: All Activities





S1.14.A - Cook - 100% Plan Package	5	5	15-Jan-18	19-Jan-18	257	I S1.14.A - Cgok - 100% Plan Package
9	5	5	22-Jan-18	26-Jan-18		I S1.14.A+ Cook - QC / CJV / Interdiscipline
·	5	-				I S1.14.A- Cook - Final Design
S1.14.A - Cook - Submit Final (100% Level) Plan Package to CJV	0	0	20 0011 10	02-Feb-18	257	♦ S1,14,A-Cook-Submit Final (100% Level) Plan Package to CAV
S1.14 A Cook CIV Document Processing	5		05 Eab 19	00 Ech 19	257	II S1.14.A - Cook - CJV Document Processing
3	0		05-Feb-18			St. 14:A - Cook - Covidocument Processing St. 14:A - Cook - Submit Final (100% Level) Plan Package to CDOT
ST.14.A - COOK - COMMENT MAIN (100% Levila) Harri aux age to ODO		0		03-1 65-10	257	▼ 01.147,4 100k 1 Cutilit III (100/6 E64,6) 1 (a) 1 a0tage (d 000 t
S1.14.A - Cook - CDOT Review - 100%	15	15	12-Feb-18	02-Mar-18	335	□ S1;14;A- Co¢k;-;CDOT;Review-100%
51	1	1				J :S1:14.A- Cook:-:Comment:Resolution Meeting (Mandatory)
						S1.14.A - Cook - Release for Construction (RFC)
,				-		I S1.14.ACook - Design/Drawings Revisions
5 5	5	5	06-Mar-18			I S1:14;A - Copk - Update Special Provisions
S1.14.A - Cook - RFC Documents	3	3	13-Mar-18	15-Mar-18	335	II S1.14.A - Cook - RF C Documents
S1.14.A - Cook - QC / CJV / Interdiscipline	5	5	16-Mar-18	22-Mar-18	335	II. S1.14.A - Cook - QC:/ CUV / Interdiscipline
S1.14.A - Cook - Finalize RFC Package	11	11	23-Mar-18	06-Apr-18	335	🔲 S1.14.A- Cook - Finalize RFC Package
S1.14.A - Cook - Release for Construction (RFC) Submittal to CJV	0	0		06-Apr-18	335	♦ S1:14:A- Cook - Release for Construction (RFC) Submittal to CJV
S1.14.A - Cook - CJV Document Processing	5	5	09-Apr-18	13-Apr-18	335	II S1.14.A - Cook - CJV.Document Processing
S1.14.A - Cook - Release for Construction (RFC) Submittal to CDOT	0	0		13-Apr-18	335	♦ \$1.14.A - Cook - Release for Construction (RFC) Submittal to CDOT
S1.14.A - Cook - CDOT Review - RFC	15	15	16-Apr-18	04-May-18	335	□ S1;14;A-Cook;-CDOT Review-RFC
S1.14.A - Cook - Comment Resolution Meeting	1	1	07-May-18	-	335	II S1:14:A: Cook - Comment Resolution Meeting
S1.14.A - Cook - Acceptance	0	0	_	07-May-18	335	
S1.14.A - Cook - Final	5	5	08-May-18	14-May-18	335	II S1.14.A - Cook + Final
S1.14.A - Cook - RFC Documents to Field	0	0		14-May-18	335	S1.14.A'Cook - RFC Documents to Field:
						S1.16.A - Mont de :- Conceptual Design / Layout
· ·	-		· ·	· ·		I S1.16.A - Monroe - Concept Report
·	-		· · · · · ·			I S1.16.A - Monroe - Concept Plans
· ·	-	-				S1.16.A - Monroe - Structural Concept Reports / Plans
, ,			· · · · · ·	· · ·		t S1:16.A- Monroe - Roadway:Alignment / Profile
, ,	-					I S1.16.A - Monride - Prefirhinary Geotechnical Report
						II S1.16.A - Monroe - Prepare Concept Package II S1.16.A - Monroe - QC / CJV/ Interdiscipline
S1.16.A - Monroe - Finalize Structural Concept Reports / Plans	2	2	20-Oct-17 27-Oct-17		30	I S1,16.A- Monroe - Finalize Structural Concept Reports / Plans
<u>'</u> '						
S1.16.A- Monroe - Submit Structural Concept Reports and Plans to CJV	0	0		30-Oct-17	30	♦ S1,16.A- Μρήτρε - Submit Structura) Concept Reports and Plans to C/V
S1.16.A - Monroe - CJV Document Processing	5	5	31-Oct-17	06-Nov-17	38	II S1,16,A- Monroe - CJV Document Processing
S1.16.A - Monroe - Submit Structural Concept Reports and Plans to CDOT	0	0		01-Dec-17	21	♦:S1:16:A:- Monrice + Submit Structural Concept Reports and Plans to CDOT:
S1.16.A - Monroe - CDOT Review - Structural Concept	15	15	04-Dec-17	22-Dec-17	21	☐: S1.16.A - Monrœ; - CDOT Review - Structural Concept
S1.16.A - Monroe - Comment Resolution Meeting (Optional)	1	1	22-Dec-17	22-Dec-17	21	II: S1.16.A - Monroe: - Comment Resolution Meeting: (Optional):
t over I70 - Preliminary (30% Level) Plan Package	79	79	08-Sep-17	02-Jan-18	32	
S1.16.A - Monroe - 30% Design	79	79	08-Sep-17	02-Jan-18	32	S1:16.A- Monroe -30% Design
S1.16.A - Monroe - Preliminary 30% Plan Package	30	30	08-Sep-17	19-Oct-17	54	. □ S1.16.A - Monroe - Preliminary 30% Plan Package
·	5	5			54	[I S1.16.A- Monroe - QC / CJV/ Interdiscipline
	2		27-Oct-17			I S1.16.A- Monroe - Finalize:
S1.16.A - Monroe - Preliminary (30% Level) Plan Package Submittal	0	0		30-Oct-17	54	♦ S1:16:A- Monroe - Préliminary (30% Level)Plan Padkage Submittal
S1.16.A - Monroe - CJV Document Processing	5	5	31-Oct-17	06-Nov-17	54	II S1.16;A- Mohroe - CJV Document Processing
S1.16.A - Monroe - Submit Preliminary (30% Level) Plan Package to CDOT	0	0		08-Dec-17	32	♦ S1.16.A - Monroe - Şubmit Preliminary (30% Level) Plan Package to CDOT
S1.16.A - Monrœ - CDOT Review - 30%	15	15	11-Dec-17	02-Jan-18	32	☐ S1.16.A- Mohroe - CDOT Réview-30%
S1.16.A - Monroe - Comment Resolution Meeting (Optional)	1	1	02-Jan-18	02-Jan-18	32	S1:16.A- Monroe - Comment Resolution Meeting (Optional)
t over I70 - Final (100% Level) Plan Package	101	101	31-Oct-17	26-Mar-18	21	
S1.16.A - Monroe - 100% Design	101	101	31-Oct-17	26-Mar-18	21	S1.16.A + Monroe - 100% Design
S1.16.A - Monrœ - Roadway Geometry Check	3	3	31-Oct-17	02-Nov-17	30	I S1:16:A- Mohroe - Roadway Geometry Check
S1.16.A - Monroe - Final Geotechnical Report	10	10	31-Oct-17	13-Nov-17	43	🔲 \$1.16.A - Monroe - Final Geotechnical Report
	S1.14.A - Cook - CJV Document Processing S1.14.A - Cook - Submit Final (100% Level) Plan Package to CDOT S1.14.A - Cook - CDOT Review - 100% S1.14.A - Cook - Comment Resolution Meeting (Mandatory) Over 170 - Release for Construction (RFC) S1.14.A - Cook - Design/Drawings Revisions S1.14.A - Cook - Design/Drawings Revisions S1.14.A - Cook - Design/Drawings Revisions S1.14.A - Cook - FFC Documents S1.14.A - Cook - FFC Documents S1.14.A - Cook - FFC Documents S1.14.A - Cook - Release for Construction (RFC) Submittal to CJV S1.14.A - Cook - Release for Construction (RFC) Submittal to CJV S1.14.A - Cook - Release for Construction (RFC) Submittal to CJV S1.14.A - Cook - Release for Construction (RFC) Submittal to CDOT S1.14.A - Cook - CJV Document Processing S1.14.A - Cook - CDOT Review - RFC S1.14.A - Cook - Comment Resolution Meeting S1.14.A - Cook - Comment Resolution Meeting S1.14.A - Cook - RFC Documents to Field Oes Street over 170 Int over 170 - Structural Concept Reports / Plans S1.16.A - Monroe - Concept Plans S1.16.A - Monroe - Concept Reports / Plans S1.16.A - Monroe - Concept Reports / Plans S1.16.A - Monroe - Concept Reports / Plans S1.16.A - Monroe - Prepare Concept Reports / Plans S1.16.A - Monroe - Prepare Concept Reports / Plans S1.16.A - Monroe - Prepare Concept Package S1.16.A - Monroe - Prepare Concept Reports / Plans S1.16.A - Monroe - Prepare Concept Reports / Plans S1.16.A - Monroe - Prepare Concept Reports / Plans S1.16.A - Monroe - Submit Structural Concept Reports / Plans S1.16.A - Monroe - Prepare Concept Reports / Plans S1.16.A - Monroe - Prepare Concept Reports / Plans S1.16.A - Monroe - Submit Structural Concept Reports / Plans S1.16.A - Monroe - Finalize Structural Concept Reports and Plans to CJV S1.16.A - Monroe - Submit Structural Concept Reports and Plans to CJV S1.16.A - Monroe - Submit Structural Concept Reports and Plans to CJV S1.16.A - Monroe - Submit Structural Concept Reports and Plans to CJV S1.16.A - Monroe - COOT Review - Structural Concept S1.16.A - Monroe - COOT Review -	S1.14.A - Cook - Final Design S1.14.A - Cook - Submit Final (100% Lev el) Ran Package to C.JV O	S1.14.A - Cook - Gubma Frial (100% Level) Ran Package to CJV O O O	S1.14.A. Cook - Find Design 5 5 29-Jan-18	S114A - Cock - CuV Decument Processing 5 5 29-Jan-18 02-Feb-18	S114A.Cox - First Design

Actual Level of Effort

Actual Work

Critical Remaining Work

Milestone

Page 64 of 399 TASK filter: All Activities





	Activity Name	Orgi Dur	Rem Dur	Start	Finish	Float 20	2017 2018 2019 2020 2021 2022 2023
■ S1.16A-3030	S1.16.A - Monroe - Superstructure Design	25	25	03-Nov-17	11-Dec-17	30	S1: 1:6;A - Monroe - Superstructur e Design
■ S1.16A-3040	S1.16.A - Monroe - Substructure Design	20	20	03-Nov-17	04-Dec-17	35	☐ S1:16:A-Montroe + Substructure:Design
S1.16A-3050	S1.16.A - Monroe - Foundation Design	20	20	03-Nov-17	04-Dec-17	35	☐ S1:16:A- Mohrloe - Floundation Design
S1.16A-3060	S1.16.A - Monroe - Drawing Production (CADD)	20	20	10-Nov-17	11-Dec-17	30	S1.16.A-Monroe - Drawing Production (CADD)
S1.16A-3070	S1.16.A - Monroe - Internal 60% Design Package	0	0		11-Dec-17	30	♦ \$1.16.A-Monroe - Internal 60% Design Package
■ S1.16A-3080	S1.16.A - Monroe - Independent Design Check	10	10	26-Dec-17	09-Jan-18	21	🗓 \$1,16.A-:Monnoe - Independent Design Check
S1.16A-3090	S1.16.A - Monroe - Drawing Revisions (CADD)	15	15	27-Dec-17	17-Jan-18	21	□ S1.16.A - Monrœl - Drawing: Revisions (CADD)
■ S1.16A-3120	S1.16.A - Monroe - Design Revisions	15	15	27-Dec-17	17-Jan-18	21	□ S1.16.A-Monrœi-Design Revisions
S1.16A-3130	S1.16.A - Monroe - Special Provisions	10	10	04-Jan-18	17-Jan-18	21	☐ S1.16.A - Monrœ - Spedal Provisions
S1.16A-3100	S1.16.A - Monroe - Comment Resolution Meeting	1	1	10-Jan-18	10-Jan-18	21	I St. 16.A - Monroe - Comment Resolution Meeting
S1.16A-3110	S1.16.A - Monroe - Final Bridge Drainage Memo	3	3	15-Jan-18	17-Jan-18	26	I, S1.16.A - Monroe - Final Bridge Drainage Memo
S1.16A-3140	S1.16.A - Monroe - 100% Plan Package	5	5	18-Jan-18	24-Jan-18	21	II S1.16.A+ Monroe: -1100% Plan Package:
S1.16A-3170	S1.16.A - Monroe - QC / CJV / Interdiscipline	5	5	25-Jan-18	31-Jan-18	21	S1.16.A- Monroe - QC / CJV/ Interdiscipline
S1.16A-3180	S1.16.A - Monroe - Final Design	7	7	01-Feb-18	09-Feb-18	21	1 S1.16.A - Monroe - Final Design
S1.16A-3190	S1.16.A - Monroe - Submit Final (100% Level) Plan Package to CJV	0	0	01-Feb-16	09-Feb-18	21	S1: 16:A - Monroe - Submit, Final (100%; Level); Plan; Package to C∪V S1: 16:A - Monroe - Submit, Final (100%; Level); Plan; Package to C∪V
■ S1.16A-3190	51.16.A- Monroe - Submit Final (100% Level) Man Package to CJV	U	0		09-Feb-18	21	▼ \$1.16;A-imonroe - \$tiornit;Final(100%;Leve);Fian;Fackage to Cov
■ S1.16A-3200	S1.16.A - Monroe - CJV Document Processing	5	5	12-Feb-18	16-Feb-18	- 01	I S1.16.A - Monroe - CJV Document Processing
	3		-	12-Feb-16		21	S1:16.A- Monroe - Submit Final (100% Leve) Plan Package to CDOT
S1.16A-3210	S1.16.A - Monroe - Submit Final (100% Level) Plan Package to CDOT	0	0		02-Mar-18	21	▼ S1:1b.A- Miprinoe - Submit Final (1/00% Leve)) Hain Package to CDU1
■ S1.16A-3220	S1.16.A- Monrœ - CDOT Review - 100%	45	4.5	05 May 10	00 May 10	0.1	☐: S1.16.A- Monroe:-CDOT:Review - 100%
		15	15	05-Mar-18	23-Mar-18	21	Ju. S1.16.A÷ Wonroe: -CDD1: Review - 100% I: S1.16.A÷ Monroe: -Comment Resolution Meeting (Mandatory)
■ S1.16A-3230	S1.16.A - Monroe - Comment Resolution Meeting (Mandatory)	'	l I	26-Mar-18	26-Mar-18	21	i St. ie.A - Work œ - Comment Hesolution Meeting (Mandatory)
	Language Palacas (and Caraches dian (DEC)	55		00 May 10	05 hus 40	01	, , , , , , , , , , , , , , , , , , , ,
	et over I70 - Release for Construction (RFC)	55	55	20-Mar-18	,	21	
S1.16A-4000	S1.16.A - Monroe - Release for Construction (RFC)	55	55	20-Mar-18	05-Jun-18	21	S1.16.A- Monroe - Release for Construction (RFC)
S1.16A-4010	S1.16.A - Monroe - Design/Drawings Revisions	10	10	20-Mar-18	02-Apr-18	21	S1:16.A- Monroe - Design/Drawings Revisions
S1.16A-4020	S1.16.A - Monroe - Update Special Provisions	5	5	27-Mar-18	02-Apr-18	21	S1,16.A- Monroe - Update Special Provisions
S1.16A-4030	S1.16.A - Monrœ - RFC Documents	3	3	03-Apr-18	05-Apr-18	21	I S1;16.A- Monroe - RFC Documents
S1.16A-4060	S1.16.A - Monroe - QC / CJV / Interdiscipline	5	5	06-Apr-18	12-Apr-18	21	1 S1.16:A - Monroe - QC:/ CJV / Interdiscipline
S1.16A-4070	S1.16.A - Monroe - Finalize RFC Package	11	11	13-Apr-18	27-Apr-18	21	II S1∴16.A-Monroel-Finalize RFC Package
S1.16A-4080	S1.16.A - Monrœ - Release for Construction (RFC) Submittal to CJV	0	0		27-Apr-18	21	♦ S1:16.A - Monroe - Release for Construction (RFC) Submittal to CJV
S1.16A-4090	S1.16.A - Monroe - CJV Document Processing	5	5	30-Apr-18	04-May-18	21	I S1:16.A- Monroe + CJV Document Processing
S1.16A-4100	S1.16.A - Monroe - Release for Construction (RFC) Submittal to CDOT	0	0		04-May-18	21	♦ S1;16:A- Montroe - Release for Construction (RFC) Submittal to CDOT
S1.16A-4110	S1.16.A - Monroe - CDOT Review - RFC	15	15	07-May-18	25-May-18	21	□, S1.16.A÷Monrœ,∹CDOT,Review÷RFC
S1.16A-4120	S1.16.A - Monroe - Comment Resolution Meeting	1	1	29-May-18	29-May-18	21	t S1:16.A - Monroe - Comment Resolution Meeting
S1.16A-4130	S1.16.A - Monroe - Acceptance	0	0		29-May-18	21	◆ S1.16.A - Monrbe - Acceptance
S1.16A-4140	S1.16.A - Monroe - Final	5	5	30-May-18	05-Jun-18	21	II S1.16.A- Mohro∳-Final
S1.16A-4150	S1.16.A - Monroe - RFC Documents to Field	0	0		05-Jun-18	21	♦ S1.16.A- Monroe - RFC Documents to Field
S1.15.A - E-17-AFA BNSF	Market Lead over I70	339	339	25-Sep-17	25-Jan-19	158	,
S1.15.A - BNSF Market	Lead over I70 - Permitting / Applications	260	260	25-Sep-17	02-Oct-18	232	,
	ket Lead over I70 - Drainage Modifications Permit	88	88	={	02-Oct-18	232	,
S1.05A5200	S1.15.A - BNSF Market Lead - Drainage Modification Permit	88	88	30-May-18	02-Oct-18	232	S1:15.A'- BNSF Market Lead - Drainage Modification Permit
	- · · · · · · · · · · · · · · · · · · ·			00			
S1.05A5280	S1.15.A - BNSF Market Lead - Prepare Draft Drainage Modification Permit	20	20	30-May-18	26-Jun-18	232	S1.15.A - BNSF Market Lead - Prepare Draft/Drainage Modification Permit
	4 1 1 1 1 1 1 1 1 1 1 1 1 1 1 1 1 1 1 1						
■ S1.05A5270	S1.15.A - BNSF Market Lead - QC / CJV / Interdiscipline	5	5	27-Jun-18	03-Jul-18	232	II S1:15:A-BNSF Market:Lead - QC / CUV/ Interdiscipline
S1.05A5230	S1.15.A - BNSF Market Lead - Finalize	3	3	05-Jul-18	09-Jul-18	232	I S1:15:A- BNSF Market Lead - Finalize
S1.05A5260	S1.15.A - BNSF Market Lead - Draft Drainage Modification Permit Submittal	0	0	1	09-Jul-18	232	S1:15:A-BNSF Market Lead - Draft Drainage Modification Permit Submittal
3 3 3 3					11 00. 10		
S1.05A5220	S1.15.A - BNSF Market Lead - CJV Do cument Processing	5	5	10-Jul-18	16-Jul-18	232	II S1.15.A - BNSF Market Lead - CJV Dooument Processing
0.1007.0225	5 5				10 00. 10		,
S1.05A5210	S1.15.A - BNSF Market Lead - Submit Draft Drainage Modification Permit to	0	0		16-Jul-18	232	♦ S1.15.A - BNSF Market Lead - Submit Draft Drainage Modification Permit to Bailroad
G1.03/13210	Railroad				10 001 10	202	
S1.05A5300	S1.15.A - BNSF Market Lead - Railroad Review	20	20	17-Jul-18	13-Aug-18	232	□ S1.15:A - BNSF Market Lead - Railroad Review
S1.05A5290	S1.15.A - BNSF Market Lead - Comment Resolution Meeting (Optional)	1	1	13-Aug-18	13-Aug-18	232	I \$1.15.A - BNSF Market Lead - Comment Resolution Meeting (Optional)
J1.03A3230	STATES AND MICHAELECTIC COMMITTERS LICENSING (OP IOTICS)	'	'	10 / lug-10	10 / lug-10	202	1. O 1. (O1. 10.) intal lot case . Contribution tidesolution liberal (Abhotan)
	S1.15.A - BNSF Market Lead - Incorporate Railroad Comments	5	5	14-Aug-18	20-Aug-18	232	II: S1.15.A - BNSF Market Lead - Incorporate Railroad Comments
= \$1.05A5310	OT. 13.4 - DINOT INIATACE LEAU - IITWI PUTALE MAIITUAU COTTITIETIIS	٥	٥	14-Aug-10	20-Aug-10	232	יון, און אין אין אין אין אין אין אין אין אין אי
S1.05A5310			5	21-Aug-18	27-Aug-18	232	IL S1:15.A-BNSF Market Lead;-Prepare Final Drainage Modification Permit
	S1 15 A - RNSF Market Lead - Prenare Final Drains on Modification Pormit	L L			21-Aug-10	232	i Oi-i-i
S1.05A5310 S1.05A5320	S1.15.A - BNSF Market Lead - Prepare Final Drainage Modification Permit	5	_				,,,,,,,,,,,,,,,,,,,,,,,,,,,,,,,,,,,,,,
S1.05A5320	·		0		27-Διια. 1Ω	222	S1 15 ΔL RNSE Market Loads Final Drain and Medificating Desmit Submitted
_	S1.15.A - BNSF Market Lead - Prepare Final Drainage Modification Permit S1.15.A - BNSF Market Lead - Final Drainage Modification Permit Submittal	0	0		27-Aug-18	232	♦ S1:15.A+ BNSF Market Lead:-Final; Drainage Modification Permit Submittal
S1.05A5320	·		0		27-Aug-18	232	. ♦ S1.15.A BNSF Market Lead - Final Drainage Modification Permit Submittal
S1.05A5320 S1.05A5350	S1.15.A - BNSF Market Lead - Final Drainage Modification Permit Submittal	0			27-Aug-18	232	
\$1.05A5320 \$1.05A5350 S1.05A5350	S1.15.A - BNSF Market Lead - Final Drainage Modification Permit Submittal Remaining Work	0		AL 70	27-Aug-18	232	♦ S1.15.A: BNSF Market Lead: Final Drainage Modification Permit Submittal Control Central 70
S1.05A5320 S1.05A5350 S1.05A5350 S1.05A5350 S1.05A5350	S1.15.A - BNSF Market Lead - Final Drainage Modification Permit Submittal	° CEN		AL 70	27-Aug-18	232	



	Activity Name					Float 201			2018			2019			2020		202			2022			2023	202
							JS	J											H	A JJ	AIII	J	JJ.	
■ S1.05A5340	S1.15.A - BNSF Market Lead - CJV Do a ment Processing	5	5	28-Aug-18	04-Sep-18	232				I S	1.15.A - E	SNSF M	larket Le	ad - CJ	V Do a	ment Pr	ocessing							
S1.05A5330	S1.15.A - BNSF Market Lead - Submit Final Drainage Modification Permit to Railroad	0	0		04-Sep-18	232				♦ S	1.15.A - E	BNSF M	larket Le	ad - Su	bmit Fin	al Drair	nag e Mo	dification	Permi	it to Rail	oad			
■ S1.05A5360	S1.15.A - BNSF Market Lead - Railroad Approval - Drainage Modification Permit	20	20	05-Sep-18	02-Oct-18	232					S1.15.A-	BNSF	Market L	ead - F	Railroad	Approv	al - Drai	nage Mo	odificati	on Perm	ıit			
S1.05A5370	S1.15.A - BNSF Market Lead - Drainage Modification Permit Approved	0	0		02-Oct-18	232				•	S1.15.A-	BNSF	Market L	ead - C	Drain age	• Modific	ation Pe	rmit App	oroved					
S1.15.A - BNSF Mark	et Lead over I70 - Utility Modifications Permit	88	88	30-May-18	02-Oct-18	232	-		- + +	1-1-1-1		1-1-1-1-	1-1-1-1-1		† - - -		+	1-1-1-1-		+++++		(
S1.05A5380	S1.15.A - BNSF Market Lead - Utility Modification Permit	88	88	30-May-18	02-Oct-18	232					S1.15.A-	BNSF	Market L	.ead - L	Jtility Mo	dificatio	n Permit							
S1.05A5460	S1.15.A - BNSF Market Lead - Prepare Draft Utility Modification Permit	20	20	30-May-18		232				1 1 1 1	.A - BNSI	1 1 1 1	TOTAL CONTRACTOR	1 1 1 1		1 1 1 1 1	1 1 1 1 1	1 1 1 1	it					
■ S1.05A5450	S1.15.A - BNSF Market Lead - QC / CJV / Interdisciplin e	5	5	27-Jun-18	03-Jul-18	232				S1.15	5.A-BNS	F Mark	et Lead -	QC/C	ເມ່V/ Int	terdiscip	line							
S1.05A5410	S1.15.A - BNSF Market Lead - Finalize	3	3	05-Jul-18	09-Jul-18	232			1	S1.1	5 A - BNS	F Mark	et Lead	Finaliz	e									
S1.05A5440	S1.15.A - BNSF Market Lead - Draft Utility Modification Permit Submittal	0	0		09-Jul-18	232	-		-1-1-1	1-1-1-1	5 A - BNS	1-1-1-1-	1-1-1-1-1-		1-1-1-1-1-1	od ificatio	on Permi	t Submit	ttal		·			
S1.05A5400	S1.15.A - BNSF Market Lead - CJV Document Processing	5	5	10-Jul-18	16-Jul-18	232			0	\$1.1	5.A - BNS	SF Mar	cet Lead	ωvε	oame	nt Proce	essing							
■ S1.05A5390	S1.15.A - BNSF Market Lead - Submit Draft Utility Modification Permit to Railroad	0	0		16-Jul-18	232			•	\$1.1	5.A - BNS	SF Mar	et Lead	- Şubm	it Draft	Utility M	odificatio	n Permi	it to Ra	ilroad				
S1.05A5480	S1.15.A - BNSF Market Lead - Railroad Review	20	20	17-Jul-18	12 Aug 10	232				1 61	.15.A - BN	JCE Ma	rkot Loo	d bail	rood Do	l i i i i								
S1.05A5480 S1.05A5470	S1.15.A - BNSF Market Lead - Raill Gad neview S1.15.A - BNSF Market Lead - Comment Resolution Meeting (Optional)	1	1	17-Jul-16 13-Aug-18	13-Aug-18 13-Aug-18	232				- 1 - 1	. (5, A - B) . 15, A - B)	1-1 1 1-	. 1 - 1 - 1 - 1 -	7 1 1 7	1 - 1 - 1 - 1	1 1 -1 1 1	n Meetir	ng (Optio	onal)					
S1.05A5490	S1.15.A - BNSF Market Lead - Incorporate Railroad Comments	5	5	14-Aug-18	20-Aug-18	232	-		- + +		.15.A - BI	1-1-1-1	1 1 1 1 1 1		1 - 1 - 1 - 1 - 1			1 1 1 1 4-4-1-1-						
	<u> </u>																							
S1.05A5500	S1.15.A - BNSF Market Lead - Prepare Final Utility Modification Permit	5	5	21-Aug-18	27-Aug-18	232				II 3	I.15.A - B	INSF IVI	arket Lea	au - Pre	apare Fi	maiojiin	y wodin	ation Pe	griffilt					
■ S1.05A5530	S1.15.A - BNSF Market Lead - Final Utility Modification Permit Submittal	0	0		27-Aug-18	232				♦ Si	1.15.A - B	NSF M	arket Le	ad-Fin	al Utility	Modific	ation Pe	mit\$ubi	mittal					
■ S1.05A5520	S1.15.A - BNSF Market Lead - CJV Do a ment Processing	5	5	28-Aug-18	04-Sep-18	232				I S	1.15.A - E	NSF M	lar ket Le	ad - CJ	VDoα	ment Pr	ocessing							
■ S1.05A5510	S1.15.A - BNSF Market Lead - Submit Final Utility Modification Permit to Railroad	0	0		04-Sep-18	232				♦ \$	1.15.A - E	BNSF M	lar ket Le	ad-Su	bmit Fin	al Utility	/ Modifica	tion Per	rmit ta	Railroad				
■ S1.05A5540	S1.15.A - BNSF Market Lead - Railroad Approval - Utility Modification Permit	20	20	05-Sep-18	02-Oct-18	232	-				S1,15.A-	BNSF	Market L	ead - F	Railroad	Approv	al - Utility	/ Modific	ation F	Permit		:		
■ S1.05A5550	S1.15.A - BNSF Market Lead - Utility Modification Permit Approved	0	0		02-Oct-18	232				•	S1,15.A-	BNSF	Market L	ead - L	tility Mo	odificatio	n Permit	Approv	ed					
S1 15 A - BNSE Mark	et Lead over 170 - Public Utilities Commission (PUC) Applications	165	165	25-Sep-17	17-May-18	327	11111										11111	1111		11111	, 1111 ['			-111
S1.05A5020	S1.15.A - BNSF Market Lead - PUC Application #1	165	165	25-Sep-17	17-May-18	327		1111	S1	1 15 A	BNSF	Market	l:ead - P	LIC App	dication	#1								
S1.05A5010	S1.15.A - BNSF Mar ket Lead - Prepare Draft PUC Application	20	20	25-Sep-17	20-Oct-17	328	<u> </u>	1 1 1 1		1 1 1 1	ket Lead	1 1 1 1	1 1 1 1 1	1 1 1 1 1 1	1 1 1 1 1						. ! ! ! []			
■ S1.05A5000	S1.15.A - BNSF Market Lead - QC / CJV / Interdisciplin e	5	5	23-Oct-17	27-Oct-17	328		S1 15 A	A - BNS	SE Ma	rket Lead	1- OC/	CIV/In	terdiscir	dline									
S1.05A4940	S1.15.A - BNSF Market Lead - Finalize	3	3	30-Oct-17	01-Nov-17	328		1 1 1 1			rket Lead	1 1 1 1	1 1 1 1 1											
S1.05A4990	S1.15.A - BNSF Market Lead - Draft PUC Application Submittal	0	0	30 30 11	01-Nov-17	328		1 1 1 1			rket Lead			plicatio	n Subm	ittal								
S1.05A4930	S1.15.A - BNSF Market Lead - CJV Do cument Processing	5	5	02-Nov-17	08-Nov-17	328	þ	S1 15	A - BN	SF Ma	arket Lea	d - CJ/	Docume	nt Proc	essing						1 1 1 1			
■ S1.05A4920	S1.15.A - BNSF Market Lead - Submit Draft PUC Application to CDOT	0	0		09-Nov-17	327	•	\$1.15	A - BN	ISF Ma	arketLea	d-Sub	mit Draft	PUC A	pplication	on to CE	ОТ							
■ S1.05A5090	S1.15.A - BNSF Market Lead - CDOT Review - PUC	15	15	10-Nov-17	04-Dec-17	327		011	5 A B	VICE V	/larket Le	20 0	OT Box	iow Di				++++		++++		<u> </u>		
S1.05A5090 S1.05A5080	S1.15.A - BNSF Market Lead - CDOT Review - PUC S1.15.A - BNSF Market Lead - Comment Resolution Meeting (Optional)	1	1	04-Dec-17	04-Dec-17 04-Dec-17	327					//arket∟e ∕/arket∟e					ting (Op	tional)							
S1.05A5100	S1.15.A - BNSF Market Lead - Incorporate CDOT Comments	5	5	05-Dec-17	11-Dec-17	327		I \$1.1	5.A - B	NSF N	√larket Le	ead - In	corporate	СДОТ	Comm	ients								
S1.05A5110	S1.15.A - BNSF Market Lead - Prepare Final PUC Application	5	5	12-Dec-17	18-Dec-17	327		I \$1.1	15.A - B	BNSF	Market L	ead - P	repare Fi	nalPU	¢ Applic	ation								
S1.05A5140	S1.15.A - BNSF Market Lead - Final PUC Application Submittal	0	0		18-Dec-17	327					Market L													
	· ·			10 Dec 17													+	 						
S1.05A5130	S1.15.A - BNSF Market Lead - CJV Do current Processing	5	5	19-Dec-17	26-Dec-17	327					Market L													
S1.05A5120	S1.15.A - BNSF Market Lead - Submit Final PUC Application to CDOT	0	0		26-Dec-17	327					Market L						UDOT							
■ S1.05A4980	S1.15.A - BNSF Market Lead - CDOT Document Processing	5	5	27-Dec-17	03-Jan-18	327		I S1.	15.A-	BNSF	Market L	_ead - (CDOT Do	ocumen	t Proce	ssing					.			

Actual Level of Effort Actual Work

Critical Remaining Work Milestone

Page 66 of 399 TASK filter: All Activities



	Activity Name	Orgl Dur	Rem Dur	Start	Finish	Total Float 201	17 2018 2019 2020 2021 2022 2023 20 J S J J J
■ S1.05A5030	S1.15.A - BNSF Market Lead - CDOT Submit Final PUC Application to PUC	0	0		03-Jan-18	327	◆ S1:15:A: BNSF Market:Lead -: CDQT: Submit Final PUC Application to PUC
S1.05A5170	S1.15.A - BNSF Market Lead - PUC Meetings / Hearings Support	96	96	04-Jan-18	17-May-18	327	S1.15.A - BNSF; Market Lead - PUC Meetings; / Hearings Support
■ S1.05A4970	S1.15.A - BNSF Market Lead - PUC Processing / Send Notice of Application Filed	15	15	04-Jan-18	24-Jan-18	327	III: S1.15.A - BNSF Market Lead - PUC Processing / Send Notice of Application Filed
■ S1.05A5160	S1.15.A - BNSF Market Lead - Notice of Application Filed	0	0		24-Jan-18	327	. ♦ S1.15.A+ BNSF Market Lead - Notice of Application Filed
S1.05A5040	S1.15.A - BNSF Market Lead - PUC Application Notification Period	22	22	25-Jan-18	23-Feb-18	327	□ S1.15.A+ BNSF Market Lead - PUC Application Notification Period
S1.05A5050	S1.15.A - BNSF Market Lead - PUC Deems Application Complete	15	15	26-Feb-18	16-Mar-18	327	S1.15.A-: BNSF:Market Lead - PUC Deems:Application Complete
S1.05A5150	S1.15.A - BNSF Market Lead - PUC Application Deemed Complete	0	0		16-Mar-18	327	♦ S1.15.A - BNSF:Market Lead - PUC Application Deemed Complete
	· · · · · · · · · · · · · · · · · · ·						
S1.05A5060	S1.15.A - BNSF Market Lead - PUC Issue Order	44	44	19-Mar-18	17-May-18	327	S1.15.A - BNSF: Market Lead + PUC Issue: Order
S1.05A5070	S1.15.A - BNSF Market Lead - PUC Application Approved	0	0		17-May-18	327	♦ S1.15.A - BNSF Market Lead - PUC Application Approved
	ead over I70 - (60% Level) Plan Package	170	170		29-May-18	232	
S1.15A-3020	S1.15.A - BNSF Market Lead - Roadway Alignment / Profile	2	2	27-Sep-17	28-Sep-17	171	(S1.15.A. BNSF Market Lead: Roadway Alignment / Profile
S1.15A-3000	S1.15.A - BNSF Market Lead - 60% Design	168	168	29-Sep-17	29-May-18	232	S1.15.A: BNSF Market Lead: :60% Design
S1.15A-3030	S1.15.A - BNSF Market Lead - Roadway Geometry Check	3	3	29-Sep-17	03-Oct-17	171	I S1:15:A- BNSF Market Lead - Roadway Geometry Check
S1.15A-3010	S1.15.A - BNSF Market Lead - Preliminary Geotechnical Report	5	5	11-Oct-17	17-Oct-17	171	:∥: S1.15.A - BNSF:Market Lead - Preliminary Geotechnical Report
S1.15A-3040	S1.15.A - BNSF Market Lead - Superstructure Design	45	45	11-Oct-17	14-Dec-17	166	S1.15.A-BNSF Market Lead - Superstructure Design
S1.15A-3070	S1.15.A - BNSF Market Lead - Drawing Production (CAD D)	30	30	18-Oct-17	30-Nov-17	176	S1:15.A - BNSF Market Lead - Drawing Production (CADD)
S1.15A-3050	S1.15.A - BNSF Market Lead - Substructure Design	35	35	25-Oct-17	14-Dec-17	166	\$1.15.A - BNSF Market Lead + Substructure Design
S1.15A-3060	S1.15.A - BNSF Market Lead - Foundation Design	35	35	25-Oct-17	14-Dec-17	166	S1.15.A - BNSF Market Lead + Foundation Design
S1.15A-3080	S1.15.A - BNSF Market Lead - Poundation Design S1.15.A - BNSF Market Lead - Receive Draft Geotechnical Report	1	1	07-Dec-17	07-Dec-17	166	I S1:15:A-BNSF Market Lead - Receive Draft Geotechnical Report
S1.15A-3090	S1.15.A - BNSF Market Lead - 60% Design Package	0	0		14-Dec-17	166	♦ \$1.15.A-;BNSF Market Lead + 60% Design Package:
S1.15A-3120	S1.15.A - BNSF Market Lead - QC / CJV / Interdiscipline	5	5	15-Dec-17	21-Dec-17	172	I S1.15.A - BNSF Market Lead - QC/ CJV / Interdiscipline
S1.15A-3130	S1.15.A - BNSF Market Lead - Independent Design Check	10	10	15-Dec-17	29-Dec-17	166	□ S1.15.A-BNSF Market Lead-Independent Design Check
S1.15A-3140	S1.15.A - BNSF Market Lead - Comment Resolution Meeting (IDC)	1	1	02-Jan-18	02-Jan-18	166	S1,15.A- BNSF Market Lead - Comment Resolution Meeting (IDC)
S1.15A-3150	S1.15.A - BNSF Market Lead - Finalize 60% Design Package	5	5	03-Jan-18	09-Jan-18	166	I \$1:15;A-BNSF Market Lead - Finalize 60% Design Package
S1.15A-3160	S1.15.A - BNSF Market Lead - Submit (60% Level) Plan Package to CJV	0	0		19-Jan-18	158	→ S1.15.A BNSF:Market Lead - Submit (60% Level) Plan Package to CUV
S1.15A-3170	S1.15.A - BNSF Market Lead - CJV Do cument Processing	5		22-Jan-18	26-Jan-18	450	II. Sti∴t5.A. BNSF Market Lead CJV Decument Processing
S1.15A-3170	S1.15.A - BNSF Market Lead - Submit (60% Level) Plan Package to CDOT	0	5	22-Jan-16	26-Jan-18	158 158	(S):15.A-BNSF Market Lead:- Submit; (60% Level) Plan Package to; CDOT
- 01 154 0100	OLAFA DNOFMALALIA ODOT DA SAN 2007	45	4.5	00 1 10	40 5 1 40	450	□ S1.15.A-BNSF.Market Lead - CDOT Review - 60%;
S1.15A-3190 S1.15A-3200	S1.15.A - BNSF Market Lead - CDOT Review - 60% S1.15.A - BNSF Market Lead - Incorporate CDOT Comments	15 13	15 13	29-Jan-18 19-Feb-18	16-Feb-18 07-Mar-18	158 158	□ S1.15.A-BNSF Market Lead - CDOT Review - 60%. □ S1.15.A-BNSF Market Lead - Incorporate CDOT Comments:
S1.15A-3210	S1.15.A - BNSF Market Lead - Submit Revised Final (60% Level) Plan Package		0		07-Mar-18	158	♦ S1:15:A:-BNSF Market;Llead -: Submit Revised Final (60% Llevel) Plan Package to CJV
31.13A-3210	to CJV		0		07-IVIAI-10	136	STIDA-DIVDI Wantet-Eau-Subrill he vised in hid (ob to Level) harmade to cov
S1.15A-3220	S1.15.A - BNSF Market Lead - CJV Do cument Processing	5	5	08-Mar-18	14-Mar-18	158	II S1:15.A - BNSF Market Lead - CJV Doou meint Processing
S1.15A-3230	S1.15.A - BNSF Market Lead - CDOT Submittal to BNSF	2	2	15-Mar-18	16-Mar-18	158	II. S1.15.A - BNSF Mar ket Leadi - CDOT Sùbmittal tò BNSF
■ S1.15A-3240	S1.15.A - BNSF Market Lead - BNSF Review 60% Package (6 weeks)	30	30	19-Mar-18	27-Apr-18	158	□□ S1:15.A - BNSF Market Lead - BNSF Review 60% Package (6 weeks)
S1.15A-3250	S1.15.A - BNSF Market Lead - CDOT Review - 60%	15	15	16-Apr-18	04-May-18	158	S1:15:A- BNSF Market Lead - CDOT Review - 60%
S1.15A-3260	S1.15.A - BNSF Market Lead - Comment Resolution Meeting (BNSF / CDOT)	1	1	07-May-18	07-May-18	158	I \$1:15;A- BNSF Market Lead - Comment Resolution Meeting (BNSF / CDOT)
_	orner, pro-marker base comment resolution messaring (pro-	·	·		07 may 10		
■ S1.15A-3270	S1.15.A - BNSF Market Lead - Incorporate BNSF / CDOT Comments	10	10	08-May-18	21-May-18	232	II. S1.15.A - BNSF Market Lead - Incorporate BNSF / CDOT Comments
■ S1.15A-3280	S1.15.A - BNSF Market Lead - Submit Final (60% Level) Plan Package to CJV	0	0		21-May-18	232	♦ S1.15.A - BNSF Market Lead - Submit Final (60% Level) Plan Package to CJV
S1.15A-3290	S1.15.A - BNSF Market Lead - CJV Do cument Processing	5	5	22-May-18	29-May-18	232	IL S1:15.A- BNSF Market Lead - CJV Do cument Processing
S1.15A-3300	S1.15.A - BNSF Market Lead - Submit Final (60% Level) Plan Package to BNSF	-	0	ZZ Way 10	29-May-18	232	♦ S1:15.A: BNSF Market Lead: Submit Final (60% Leve) Plan Package to BNSF
S1.15.A - BNSF Market L	ead over I70 - Final (100% Level) Plan Package	108	108	17-Apr-18	18-Sep-18	191	
S1.15A-4000	S1.15.A - BNSF Market Lead - 100% Design	108	108	17-Apr-18	18-Sep-18	191	S1.15.A + BNSF; Market Lead + 100% Design
S1.15A-4010	S1.15.A - BNSF Market Lead - Design Revisions	15	15	17-Apr-18	07-May-18	168	S1.15:A- BNSF Market Lead - Design Revisions
S1.15A-4010	S1.15.A - BNSF Market Lead - Drawing Revisions (CADD)	15	15	17-Apr-18	07-May-18	168	S1:15:A-BNSF Market Lead - Drawing Revisions (CADD)
S1.15A-4020 S1.15A-4030	S1.15.A - BNSF Market Lead - Special Provisions			08-May-18	21-May-18	158	D St. 15.A - BNSF Market Lead - Brawing Nevisions
S1.15A-4030 S1.15A-4040	S1.15.A - BNSF Market Lead - Special Provisions S1.15.A - BNSF Market Lead - Final Bridge Drainage Memo	10	10	08-May-18 22-May-18	21-May-18 24-May-18	160	, ш; 51.15.А; BNSF Market Lead - Special; Hrovisjons I: S1.15.А; BNSF Market Lead - Final Bridge Drainage Memo
31.13A-4040		<u> </u>	3	LL-IVIAY-10	27 IVIay-10	100	
emaining Level of Effort	Remaining Work		ITD 4	\I 70			A Gar Control 70
		CEN	NTR/	AL 70			€ Central 70
ctual Level of Effort	Remaining Work Critical Remaining Work Milestone		NTRA Page 67 of				Front Range

B. 0.004-000 111-0-110-110-110-110-110-110-110-110-1	S1.15.A - BNSF Market Lead - QC / CJV / Interdiscipline S1.15.A - BNSF Market Lead - Final Design S1.15.A - BNSF Market Lead - Submit Final (100% Level) Plan Package to CJV S1.15.A - BNSF Market Lead - CJV Document Processing S1.15.A - BNSF Market Lead - Submit Final (100% Level) Plan Package to CDOT S1.15.A - BNSF Market Lead - CDOT Review - 100% S1.15.A - BNSF Market Lead - Incorporate CD OT Comments S1.15.A - BNSF Market Lead - Submit Revised Final (100% Level) Plan Package to CJV S1.15.A - BNSF Market Lead - CJV Document Processing S1.15.A - BNSF Market Lead - CDOT Submittal to BNSF S1.15.A - BNSF Market Lead - BNSF Review (4 weeks) S1.15.A - BNSF Market Lead - CDOT Review - 100%	5 6 0 5 0 15 5 0 4 2 20	5 6 0 5 0 15 5 0	30-May-18 06-Jun-18 14-Jun-18 21-Jun-18 13-Jul-18	05-Jun-18 13-Jun-18 13-Jun-18 20-Jun-18 20-Jun-18 12-Jul-18 19-Jul-18	158 158 158 158 158 158 158 158	IL S1.15.A: BNSF Market Lead: 100% Plan Package IL S1.15.A: BNSF Market Lead: QC / CJ// Interdiscipline IL S1.15.A: BNSF Market Lead: Final Design IL S1.15.A: BNSF Market Lead: Final Design S1.15.A: BNSF Market Lead: Submit Final (100% Level) Plan Package to CJV IL S1.15.A: BNSF Market Lead: CJV Document Processing S1.15.A: BNSF Market Lead: Submit Final (100% Level) Plan Package to CDOT
20 14-1-10 10 10 10 10 10 10 10	S1.15.A - BNSF Market Lead - QC / CJV / Interdiscipline S1.15.A - BNSF Market Lead - Final Design S1.15.A - BNSF Market Lead - Submit Final (100% Level) Plan Package to CJV S1.15.A - BNSF Market Lead - CJV Document Processing S1.15.A - BNSF Market Lead - Submit Final (100% Level) Plan Package to CDOT S1.15.A - BNSF Market Lead - CDOT Review - 100% S1.15.A - BNSF Market Lead - Incorporate CD OT Comments S1.15.A - BNSF Market Lead - Submit Revised Final (100% Level) Plan Package to CJV S1.15.A - BNSF Market Lead - CJV Document Processing S1.15.A - BNSF Market Lead - CDOT Submittal to BNSF S1.15.A - BNSF Market Lead - BNSF Review (4 weeks) S1.15.A - BNSF Market Lead - CDOT Review - 100%	5 6 0 5 0 15 5 0 4 2 20	5 6 0 5 0 15 5 0	30-May-18 06-Jun-18 14-Jun-18 21-Jun-18 13-Jul-18	05-Jun-18 13-Jun-18 13-Jun-18 20-Jun-18 20-Jun-18 12-Jul-18 19-Jul-18	158 158 158 158 158 158 158 158	II S1:15:A:- BNSF Market:Lead - QC / CJV / Interdiscipline II S1:15:A:- BNSF Market Lead - Final Design S1: 15:A:- BNSF Market Lead - Submit Final (1:00% Level) Plan Pack age to CJV II S1:15:A:- BNSF Market Lead - CJV Document Processing S1:15:A:- BNSF Market Lead - Submit Final (1:00% Level) Plan Pack age to CDOT II S1:15:A:- BNSF Market Lead - CDOT Review - 100%
St. St. April 10 St. April 10	S1.15.A - BNSF Market Lead - Final Design S1.15.A - BNSF Market Lead - Submit Final (100% Level) Plan Package to CJV S1.15.A - BNSF Market Lead - CJV Document Processing S1.15.A - BNSF Market Lead - Submit Final (100% Level) Plan Package to CDOT S1.15.A - BNSF Market Lead - CDOT Review - 100% S1.15.A - BNSF Market Lead - Incorporate CD OT Comments S1.15.A - BNSF Market Lead - Submit Revised Final (100% Level) Plan Package to CJV S1.15.A - BNSF Market Lead - CJV Document Processing S1.15.A - BNSF Market Lead - CDOT Submittal to BNSF S1.15.A - BNSF Market Lead - BNSF Review (4 weeks) S1.15.A - BNSF Market Lead - CDOT Review - 100%	6 0 5 0 15 5 0 4 2 20	6 0 5 0 15 5 0	06-Jun-18 14-Jun-18 21-Jun-18 13-Jul-18	13-Jun-18 13-Jun-18 20-Jun-18 20-Jun-18 12-Jul-18 19-Jul-18	158 158 158 158 158 158	II S1.15:A - BNSF Market Lead - Final Design ♦ S1.15:A - BNSF Market Lead - Submit Final (1:00% Level) Plan Pack age to CJV II S1.15.A - BNSF Market Lead - CJV Document Processing ♦ S1.15.A - BNSF Market Lead - Submit Final (1:00% Level) Plan Pack age to CDOT □ S1.15:A - BNSF Market Lead - CDOT Review - 100%
\$11.44.400 \$11.54.100 New Least - Children Fragrant Control \$0 0 0 0 0 0 0 0 0	S1.15.A - BNSF Market Lead - Submit Final (100% Level) Plan Package to CJV S1.15.A - BNSF Market Lead - CJV Document Processing S1.15.A - BNSF Market Lead - Submit Final (100% Level) Plan Package to CDOT S1.15.A - BNSF Market Lead - CDOT Review - 100% S1.15.A - BNSF Market Lead - Incorporate CD OT Comments S1.15.A - BNSF Market Lead - Submit Revised Final (100% Level) Plan Package to CJV S1.15.A - BNSF Market Lead - CJV Document Processing S1.15.A - BNSF Market Lead - CDOT Submittal to BNSF S1.15.A - BNSF Market Lead - BNSF Review (4 weeks) S1.15.A - BNSF Market Lead - CDOT Review - 100%	0 5 0 15 5 0 4 2 20	5 0 15 5	14-Jun-18 21-Jun-18 13-Jul-18	13-Jun-18 20-Jun-18 20-Jun-18 12-Jul-18 19-Jul-18	158 158 158 158 158	S1.15:A - BNSF Market Lead - Submit Final (1'00% Level) Plan Pack age to CJV II S1.15.A - BNSF Market Lead - CJV Document Processing S1.15.A - BNSF Market Lead - Submit Final (1'00% Level) Plan Pack age to CDOT S1.15:A - BNSF Market Lead - CDOT Review - 100%
\$15,45-250 \$1	S1.15.A - BNSF Market Lead - Submit Final (100% Level) Plan Package to CDOT S1.15.A - BNSF Market Lead - CDOT Review - 100% S1.15.A - BNSF Market Lead - Incorporate CD OT Comments S1.15.A - BNSF Market Lead - Submit Revised Final (100% Level) Plan Package to CJV S1.15.A - BNSF Market Lead - CJV Document Processing S1.15.A - BNSF Market Lead - CDOT Submittal to BNSF S1.15.A - BNSF Market Lead - BNSF Review (4 weeks) S1.15.A - BNSF Market Lead - CDOT Review - 100%	0 15 5 0 4 2 20	0 15 5 0	21-Jun-18 13-Jul-18	20-Jun-18 12-Jul-18 19-Jul-18	158 158 158	♦ S1.15.A-BNSF Market Lead - Submit Final (100% Level) Plan Package to CDOT
St. 54-5400 St. 54-5000	S1.15.A - BNSF Market Lead - Submit Final (100% Level) Plan Package to CDOT S1.15.A - BNSF Market Lead - CDOT Review - 100% S1.15.A - BNSF Market Lead - Incorporate CD OT Comments S1.15.A - BNSF Market Lead - Submit Revised Final (100% Level) Plan Package to CJV S1.15.A - BNSF Market Lead - CJV Document Processing S1.15.A - BNSF Market Lead - CDOT Submittal to BNSF S1.15.A - BNSF Market Lead - BNSF Review (4 weeks) S1.15.A - BNSF Market Lead - CDOT Review - 100%	0 15 5 0 4 2 20	0 15 5 0	21-Jun-18 13-Jul-18	20-Jun-18 12-Jul-18 19-Jul-18	158 158 158	♦ S1.15.A-BNSF Market Lead - Submit Final (100% Level) Plan Package to CDOT
March Millar Millar March Millar Mil	S1.15.A - BNSF Market Lead - CDOT Review - 100% S1.15.A - BNSF Market Lead - Incorporate CDOT Comments S1.15.A - BNSF Market Lead - Submit Revised Final (100% Level) Plan Package to CJV S1.15.A - BNSF Market Lead - CJV Document Processing S1.15.A - BNSF Market Lead - CDOT Submittal to BNSF S1.15.A - BNSF Market Lead - BNSF Review (4 weeks) S1.15.A - BNSF Market Lead - CDOT Review - 100%	5 0 4 2 20	5 0 4	13-Jul-18	19-Jul-18	158	
B. 154-419	S1.15.A - BNSF Market Lead - Incorporate CDOT Comments S1.15.A - BNSF Market Lead - Submit Revised Final (100% Level) Plan Package to CJV S1.15.A - BNSF Market Lead - CJV Document Processing S1.15.A - BNSF Market Lead - CDOT Submittal to BNSF S1.15.A - BNSF Market Lead - BNSF Review (4 weeks) S1.15.A - BNSF Market Lead - CDOT Review - 100%	5 0 4 2 20	5 0 4	13-Jul-18	19-Jul-18	158	
St. 554-546 St. 54. St. 54 State March Control	S1.15.A - BNSF Market Lead - Submit Revised Final (100% Level) Plan Package to CJV S1.15.A - BNSF Market Lead - CJV Document Processing S1.15.A - BNSF Market Lead - CDOT Submittal to BNSF S1.15.A - BNSF Market Lead - BNSF Review (4 we eks) S1.15.A - BNSF Market Lead - CDOT Review - 100%	4 2 20	4				I S1.15.A - BNSF Market Lead + Incorporate CDOT Comments
Standard Standard	S1.15.A - BNSF Market Lead - CJV Document Processing S1.15.A - BNSF Market Lead - CDOT Submittal to BNSF S1.15.A - BNSF Market Lead - BNSF Review (4 we eks) S1.15.A - BNSF Market Lead - CDOT Review - 100%	2 20		20lul-18		158	
St. 15.4 A-170 St.	S1.15.A - BNSF Market Lead - CDOT Submittal to BNSF S1.15.A - BNSF Market Lead - BNSF Review (4 weeks) S1.15.A - BNSF Market Lead - CDOT Review - 100%	2 20			25lul-18	158	ILS1 15 A - BNSE Market Lead - C.IV Dogument Processing
■ 51 54-415	S1.15.A - BNSF Market Lead - BNSF Review (4 weeks) S1.15.A - BNSF Market Lead - CDOT Review - 100%	20					, , , , , , , , , , , , , , , , , , ,
3.154-4010 3.154-6-105 Market Land- COOT Review 1005 1 1 0.454-61	S1.15.A - BNSF Market Lead - CDOT Review - 100%		20				
S. 15.4-A201		15			-		*
## 5.154-420	S1.15.A - BINSF Market Lead - Comment Resolution Meeting (BINSF)	4	15	-	-		,,,,,,,,,,,,,,,,,,,,,,,,,,,,,,,,,,,,,,
\$115.4 4200 \$1.5.4 BISS Morket Load - Different (100% Love) Per Parkagnet CVV 0 0 0 0 15-ben 10 19		1	1	·	·		
S1.15.4-PRSF Market Lead - CVV Document Processing S S 12-Sep-10 19	S1.15.A - BNSF Market Lead - Incorporate BNSF / CDOT Comments	5	5	05-Sep-18	11-Sep-18	191	II \$1.15;A-:BNSF Market Lead - Incorporate BNSF:/CDOT:Comments
S.115.A. BNSF Market Lead - Submit Fried I LON, Lavely Plain Package to Dis Sept 18 S.115.A. SNSF Market Lead - Submit Fried I LON, Lavely Plain Package to College Sept 19 S.115.A. SNSF Market Lead - Submit Fried I LON, Lavely Plain Package to College Sept 19 S.115.A. SNSF Market Lead - English Market L	S1.15.A - BNSF Market Lead - Submit Final (100% Level) Plan Package to CJV	0	0		11-Sep-18	191	♦ \$1.15,A-BNSF Market Lead - Submit Final (1:00% Level) Plan Pack age to CJV
## \$1.15.4- BNSF Market Lead - Submit Freq (10% Leve) Plan Plackage to 0	S1.15.A - BNSF Market Lead - CJV Dogument Processing	5	5	12-Sep-18	18-Sep-18	191	II S1.15.A - BNSF Market Lead - CJV Document Processing
S115A-5010 S115A-5085 Mireful Load - Design For Construction (RFC) 90 90 65 Sep 14 25 Sep 15 150 1	S1.15.A - BNSF Market Lead - Submit Final (100% Level) Plan Pack age to		-	1	· ·		
S 115A-5000 S 115A- BNSF Market Lead - Pelace for Controllary (PFC) S 115A-5010 S 115A- BNSF Market Lead - Design Prantys Revisions 15 15 15 00 559-18 25 599-18 159 S 115A-5020 S 115A- BNSF Market Lead - Design Prantys Revisions 15 15 15 00 559-18 25 599-18 159 S 115A-5020 S 115A- BNSF Market Lead - Design Prantys Revisions 15 15 15 00 559-18 159 159-199-18 159 S 115A-5020 S 115A- BNSF Market Lead - Design Prantys Revisions 15 15 15 00 559-18 159 159-199-19 159 S 115A-5020 S 115A- BNSF Market Lead - Design Prantys Revisions 15 159-199-19 159 159-199-199 159-199-199-199-199-199-199-199-199-199-		00	00	05 Can 10	05 Jan 10	150	
S115A-5010 S115A-BNSF Market Lead - Deign/Drawings Revisions 15 15 15 15 15 15 15 1							
S 515-5-5200 S1.5-A - BNSF Market Lead - Update Special Provisions 5 5 28-59-18 159 S155-5500 S1.5-A - BNSF Market Lead - CVC / Vinderdepine 5 5 6 28-59-18 159 S155-5500 S1.5-A - BNSF Market Lead - CVC / Vinderdepine 5 5 6 28-59-18 159 S1.5-A 5000 S1.5-A - BNSF Market Lead - CVC / Vinderdepine 5 5 6 28-59-18 159 S1.5-A 5000 S1.5-A - BNSF Market Lead - CVC / Vinderdepine 12 12 10-0-0-18 159 S1.5-A 5000 S1.5-A - BNSF Market Lead - CVC / Vinderdepine 12 12 10-0-0-18 159 S1.5-A 5000 S1.5-A - BNSF Market Lead - Flanzis BFC Coupering 12 12 10-0-0-18 159 S1.5-A 5000 S1.5-A - BNSF Market Lead - CVC / Vinderdepine 12 12 10-0-0-18 159 S1.5-A 5000 S1.5-A - BNSF Market Lead - CVC / Vinderdepine 12 12 10-0-0-18 159 S1.5-A 5000 S1.5-A - BNSF Market Lead - CVC / Vinderdepine 12 12 10-0-0-18 159 S1.5-A 5000 S1.5-A - BNSF Market Lead - CVC / Vinderdepine 12 12 10-0-0-18 159 S1.5-A 5000 S1.5-A - BNSF Market Lead - CVC / Vinderdepine 12 12 12 10-0-0-18 159 S1.5-A 5000 S1.5-A - BNSF Market Lead - CVC / Vinderdepine 12 12 12 10-0-0-18 159 S1.5-A 5000 S1.5-A - BNSF Market Lead - CVC / Vinderdepine 12 12 12 12 12 12 12 12 12 12 12 12 12	S1.15.A - BNSF Market Lead - Release for Construction (RFC)	99	99	05-Sep-18	25-Jan-19	158	S1.15.A - BNSF Market Lead - Hele ase for Construction (RFC):
S \$15.6.5000 S \$15.6.4 RNSF fearly and GO COV Interdisciptine S \$15.6.5000 S \$15.6.4 RNSF fearly and GO COV Interdisciptine S \$15.6.5000 S \$15.6.4 RNSF fearly and GO COV Interdisciptine S \$15.6.5000 S \$15.6.4 RNSF fearly and GO COV Interdisciptine S \$15.6.5000 S \$15.6.4 RNSF fearly and GO COV Interdisciptine S \$15.6.5000 S \$15.6.4 RNSF fearly and GO COV Interdisciptine S \$15.6.5000 S \$15.6.4 RNSF fearly and GO COV Interdisciptine S \$15.6.5000 S \$15.6.4 RNSF fearly and GO Peakage S \$15.6.4 RNSF fearly and GO COV Interdisciptine S \$15.6.5000 S \$15.6.4 R	S1.15.A - BNSF Market Lead - Design/Drawings Revisions	15	15	05-Sep-18	25-Sep-18	158	
S. S. S. S. Market Lead - COC QVV Interdiscipline S. S. S. Market Lead - Floratone Processing S. S. S. Market Lead - Reviews Processing S. S. S. Market Lead - Reviews Processing S. S. S. Market Lead - Reviews Processing S. S. S. Market Lead - Reviews Processing S. S. S. Market Lead - Reviews Processing S. S. S. Market Lead - Reviews Processing S. S. S. Market Lead - Reviews Processing S. S. S. Market Lead - Reviews Processing S. S. S. Market Lead - Reviews Processing S. S. S. Market Lead - Reviews Processing S. S. S. Market Lead - Reviews Processing S. S. S. Market Lead - Reviews Processing S. S. S. Market Lead - Reviews Processing S. S. S. Market Lead - Reviews Processing S. S. S. Market Lead - Reviews Processing S. S. S. Market Lead - Reviews Processing S. S. S. Market Lead - Reviews Processing S. S. S. Market Lead - Reviews Processing S. S. S. Market Lead - Reviews Processing S. S. S. Market Lead - Submitted S. S. S. S. S. S. S. S. Market Lead - Reviews Processing S. S. S. S. S. S. Market Lead - Submitted S. S. S. S. S. S. S. S. S. S. S. S. S.	S1.15.A - BNSF Market Lead - Update Special Provisions	10	10	12-Sep-18	25-Sep-18	158	I S1.15.A-BNSF Market Léad - Updahé Special Provisións
S 11.5A-5070 S 1.15A- BNSF Market Lead - Findle RFC Package 12 12 10-Oct-18 158 S 1.5B-5080 S 1.15A- BNSF Market Lead - Release for Construction (RFC) Submittal to CAV 0 0 0 0 0 0 0 0 0 0 0 0 0 0 0 0 0 0 0	S1.15.A - BNSF Market Lead - RFC Documents	5	5	26-Sep-18	02-Oct-18	158	I S1:15,A-BNSF Market;Lead - RFC Documents
S1.15A-5899 S1.15A- BNSF Market Lead - Fele see for Construction (RFC) Submittal to CUV 0.0	S1.15.A - BNSF Market Lead - QC / CJV / Interdiscipline	5	5	03-Oct-18	09-Oct-18	158	1 \$1:15:A BNSF Market Lead - QC / QV / Interdiscipline
S1.15A-5000 S1.15A- BNSF Market Lead - CUV Document Processing S1.15A-5100 S1.15A- BNSF Market Lead - COV Document Processing S1.15A-5100 S1.15A- BNSF Market Lead - COV Document Processing S1.15A-5100 S1.15A- BNSF Market Lead - COV Teview - FFC S1.15A-5	S1.15.A - BNSF Market Lead - Finalize RFC Pack age	12	12	10-Oct-18	25-Oct-18	158	. D. St.15.A + BNSF, Market Lead - Finalize RFC Pack age
S1.15A-5100 S1.15A- BNSF Market Lead - Release for Construction (RFC) Submittal to 0 0 0 0 0 0 0 0 0 0 0 0 0 0 0 0 0 0	S1.15.A - BNSF Market Lead - Release for Construction (RFC) Submittal to CJV	0	0		25-Oct-18	158	
S1.15A-5100 S1.15A- BNSF Market Lead - CDOT Review - RFC S1.15A-5120 S1.15A- BNSF Market Lead - DOT Review - RFC S1.15A-5120 S1.15A- BNSF Market Lead - DOT Review - RFC S1.15A-5130 S1.15A- BNSF Market Lead - Submit Revised RFC Package to CIV S1.15A-5130 S1.15A- BNSF Market Lead - CDOT Review - RFC S1.15A-5130 S1.15A- BNSF Market Lead - CDOT Submitate to BNSF S1.15A-5140 S1.15A- BNSF Market Lead - CDOT Submitate to BNSF S1.15A-5150 S1.15A- BNSF Market Lead - CDOT Submitate to BNSF S1.15A-5150 S1.15A- BNSF Market Lead - CDOT Review - RFC S1.15A-5150 S1.15A- BNSF Market Lead - CDOT Review - RFC S1.15A-5150 S1.15A- BNSF Market Lead - CDOT Review - RFC S1.15A-5150 S1.15A- BNSF Market Lead - CDOT Review - RFC S1.15A-5150 S1.15A- BNSF Market Lead - CDOT Review - RFC S1.15A-5150 S1.15A- BNSF Market Lead - CDOT Review - RFC S1.15A-5150 S1.15A- BNSF Market Lead - CDOT Review - RFC S1.15A-5150 S1.15A- BNSF Market Lead - CDOT Review - RFC S1.15A-5150 S1.15A- BNSF Market Lead - CDOT Review - RFC S1.15A-5150 S1.15A- BNSF Market Lead - CDOT Review - RFC S1.15A-5150 S1.15A- BNSF Market Lead - CDOT Review - RFC S1.15A-5150 S1.15A- BNSF Market Lead - CDOT Review - RFC S1.15A-5150 S1.15A- BNSF Market Lead - CDOT Review - RFC S1.15A-5150 S1.15A- BNSF Market Lead - CDOT Review - RFC S1.15A-5150 S1.15A- BNSF Market Lead - CDOT Review - RFC S1.15A-5150 S1.15A- BNSF Market Lead - CDOT Review - RFC S1.15A-5150 S1.15A- BNSF Market Lead - Review - RFC S1.15A-5150 S1.15A- BNSF Market Lead - Review - RFC S1.15A-5150 S1.15A- BNSF Market Lead - Review - RFC S1.15A-5150 S1.15A- BNSF Market Lead - Review - RFC S1.15A-5150 S1.15A- BNSF Market Lead - Review - RFC S1.15A-5150 S1.15A- BNSF Market Lead - Review - RFC S1.15A-5150 S1.15A- BNSF Market Lead - Review - RFC S1.15A-5150 S1.15A- BNSF Market Lead - Review - RFC S1.15A-5150 S1.15A- BNSF Market Lead - Review - RFC S1.15A-5150 S1.15A- BNSF Market Lead - Review - RFC S1.15A-5150 S1.15A-5150 S1.15A-5150 S1.15A-5150 S1.15A-5150 S1.15A-5150 S1.15A-5150 S1.15A-5150 S1.15A-5150 S1.15A-5150 S1.15A-5	S1.15.A - BNSF Market Lead - CJV Do cument Processing	5	5	29-Oct-18	02-Nov-18	158	I :S1:15:A⊱ BNSF Market Lead -: CJV Document:Processing
S1:15A-5100 S1:5A- BNSF Market Lead - CDOT Review - RFC S1:15A-5200 S1:5A- BNSF Market Lead - CDOT Comments S1:15A-5100 S1:5A- BNSF Market Lead - Submit Revised RFC Package to CJV 0 0 0 90-Nov-18 158 S1:15A-5100 S1:5A- BNSF Market Lead - CJV Dournert Processing S1:15A-5100 S1:5A- BNSF Market Lead - CJV Dourn		0	0		02-Nov-18	158	♦ S1.15.A- BNSF Market Lead - Release for Construction (RFC) Submittal to CDOT
S1.15A-5120 S1.15A- BNSF Market Lead - Incorporate CDOT Comments 5 5 5 26-Nov-18 30-Nov-18 158							
S1.15A-5130 S1.15A- BNSF Market Lead - Submit Revised RFC Pack age to CJV 0 0 0 0 30-Nov-18 158			-				ana ana ana ana ana 60 kmbana ana ahan kinakiniki kinaka kana ana ana ana ana ana ana bahara ana ana ana ana a
S1.15A-5140 S1.15A- BNSF Market Lead - CJV Document Processing 5 5 03-Dec-18 07-Dec-18 158 1 S1.54. BNSF Market Lead - CJV Document Processing S1.15A-5150 S1.15A - BNSF Market Lead - CDOT Submittal to BNSF 2 2 10-Dec-18 11-Dec-18 158 1 S1.15A-15NSF Market Lead - CDOT Submittal to BNSF 2 2 10-Dec-18 11-Dec-18 158 1 S1.15A-15NSF Market Lead - BNSF Review 20 20 12-Dec-18 10-Jan-19 158 1 S1.15A-15NSF Market Lead - CDOT Review - RFC 14 14 28-Dec-18 17-Jan-19 158 1 S1.15A-15NSF Market Lead - CDOT Review - RFC 14 14 28-Dec-18 17-Jan-19 158 1 S1.15A-15NSF Market Lead - CDOT Review - RFC 14 14 28-Dec-18 17-Jan-19 158 1 S1.15A-15NSF Market Lead - CDOT Review - RFC 14 14 14 28-Dec-18 17-Jan-19 158 1 S1.15A-15NSF Market Lead - CDOT Review - RFC 15 15A-15NSF Market Lead - CDOT Review - RFC 15 15A-15NSF Market Lead - CDOT Review - RFC 15 15A-15NSF Market Lead - CDOT Review - RFC 15 15A-15NSF Market Lead - CDOT Review - RFC 15 15A-15NSF Market Lead - CDOT Review - RFC 15 15A-15NSF Market Lead - CDOT Review - RFC 15 15A-15NSF Market Lead - CDOT Review - RFC 15 15A-15NSF Market Lead - CDOT Review - RFC 15 15A-15NSF Market Lead - CDOT Review - RFC 15 15A-15NSF Market Lead - CDOT Review - RFC 15 15A-15NSF Market Lead - CDOT Review - RFC 15 15A-15NSF Market Lead - CDOT Review - RFC 15 15A-15NSF Market Lead - CDOT Review - RFC 15 15A-15NSF Market Lead - CDOT Review - RFC 15 15A-15NSF Market Lead - CDOT Review - RFC 15 15A-15NSF Market Lead - CDOT Review - RFC 15 15A-15NSF Market Lead - CDOT Review - RFC 15 15A-15NSF Market Lead - RFC 15 15A-15NSF Market Lead - RFC 15 15A-15NSF Market Lead - RFC 15 15A-15NSF Market Lead - RFC 15 15A-15NSF Market Lead - RFC 15 15A-15NSF Market Lead - RFC 15 15A-15NSF Market Lead - RFC 15 15A-15NSF Market Lead - RFC 15 15A-15NSF Market Lead - RFC 15 15A-15NSF Market Lead - RFC 15 15A-15NSF Market Lead - RFC 15 15A-15NSF Market Lead - RFC 15 15A-15NSF Market Lead - RFC 15 15A-15NSF Market Lead - RFC 15 15A-15NSF Market Lead - RFC 15 15A-15NSF Market Lead - RFC 15 15A-15NSF Market Lead - RFC 15 15A-15N	S1.15.A - BNSF Market Lead - Incorporate CD OT Comments	5	5	26-Nov-18	30-Nov-18	158	I S1:15.A⊢ BNSF Market Lead - In corporate CDOT Comments
S1.15A-5150 S1.15A- BNSF Market Lead - CDOT Submittal to BNSF 2 2 10-Dec-18 115e 15.8	S1.15.A - BNSF Market Lead - Submit Revised RFC Package to CJV	0	0		30-Nov-18	158	♦ S1:15.A- BN\$F Market Lead- Submit Revised RFC Package to CJV
S1.15A-5160 S1.15A- BNSF Market Lead - BNSF Review 20 20 12-Dec-18 10-Jan-19 158	S1.15.A - BNSF Market Lead - CJV Document Processing	5	5	03-Dec-18	07-Dec-18	158	I S1.15.A-BNSF Market Lead - CJV Do cument Processing
S1.15A-5170 S1.15A- BNSF Market Lead - CDOT Review - RFC 14 14 28-Dec-18 17-Jan-19 158 S1.15A-5180 S1.15A- BNSF Market Lead - Comment Resolution Meeting 1 1 18-Jan-19 158 S1.15A-5190 S1.15A- BNSF Market Lead - Acceptance 0 0 0 18-Jan-19 158 S1.15A-5200 S1.15A- BNSF Market Lead - Final RFC S1.15A-5200 S1.15A- BNSF Market Lead - Final RFC S1.15A-5210 S1.15A- BNSF Market Lead - Final RFC S1.15A-5210 S1.15A- BNSF Market Lead - Final RFC S1.15A-5210 S1.15A- BNSF Market Lead - RFC Documents to Field S1.15A-5210 S1.15A- BNSF Market Lead - RFC Documents to Field S1.15A-5210 S1.15A- BNSF Market Lead - RFC Documents to Field S1.15A-Fillmore Street over I70 S1.12A-Fillmore Street over I70 S1.12A-Fillmore - Structural Concept Reports / Plans S1.12A-1000 S1.12A- Fillmore - Roadway Alignment / Profile S1.12A-Fillmore - Roadway Alignment / Profile S1.12A-Fillmore - Concept Report S1.15A- BNSV-17 S1.12A- Fillmore - Concept Report S1.15A- Fillmore - Concept Report S1.15A- Fillmore - Concept Report S1.15A- Fillmore - Prepare Concept Package S1.12A-Fillmore - Prepare Concept Package	S1.15.A - BNSF Market Lead - CDOT Submittal to BNSF	2	2	10-Dec-18	11-Dec-18	158	I \$1.15,A-BNSF Market Lead - CDOT Submittal to BNSF
S1.15A-5180 S1.15A- BNSF Market Lead - Comment Resolution Meeting 1 1 1 18-Jan-19 158 S1.15A-5190 S1.15A- BNSF Market Lead - Acceptance 0 0 0 18-Jan-19 158 S1.15A-5200 S1.15A- BNSF Market Lead - Final RFC 5 5 21-Jan-19 25-Jan-19 158 S1.15A-5210 S1.15A- BNSF Market Lead - Final RFC 5 5 21-Jan-19 158 S1.15A- BNSF Market Lead - RFC Documents to Field 0 0 25-Jan-19 158 S1.15A- BNSF Market Lead - RFC Documents to Field 1 1 1 18-Jan-19 158 S1.15A- BNSF Market Lead - Final RFC S1.15A- BNSF Market Lead - RFC Documents to Field 0 0 25-Jan-19 158 S1.12A- Fillmore Street over I70 S1.12A- Fillmore Stre	S1.15.A - BNSF Market Lead - BNSF Review	20	20	12-Dec-18	10-Jan-19	158	. □ \$1.15,A - BNSF Market Lead - BNSF, Review
S1.15A-5190 S1.15A-BNSF Market Lead - Acceptance 0 0 0 18-Jan-19 158	S1.15.A - BNSF Market Lead - CDOT Review - RFC	14	14	28-Dec-18	17-Jan-19	158	□ S1.15.ABNSF:Market Lead + CDOT Review - RFC
S1.15A-5200 S1.15A- BNSF Market Lead - Final RFC 5 5 21-Jan-19 25-Jan-19 158 S1.15A-5210 S1.15A- BNSF Market Lead - RFC Documents to Field 0 0 0 25-Jan-19 158 S1.15A-5210 S1.15A- BNSF Market Lead - RFC Documents to Field 1 158 S1.15A- BNSF Market Lead - RFC Documents to Field 1 158 S1.15A- BNSF Market Lead - RFC Documents to Field 1 158 S1.12A-Fillmore Street over I70 175 175 17-Oct-17 25-Jun-18 1060 S1.12A-Fillmore Street over I70 S1.12A-Fillmore Structural Concept Reports / Plans 53 03-Nov-17 22-Jan-18 1060 S1.12A-Fillmore - Structural Concept Reports / Plans 53 03-Nov-17 22-Jan-18 234 S1.12A-Fillmore - Structural Concept Reports / Plans 53 03-Nov-17 1220 S1.12A-Fillmore - Roadway Alignment / Profile 2 2 03-Nov-17 06-Nov-17 1220 S1.12A-Fillmore - Preliminary Geotechnical Report 5 5 03-Nov-17 09-Nov-17 239 S1.12A-Fillmore - Conceptual Design / Layout 10 03-Nov-17 1234 S1.12A-Fillmore - Concept Plans 5 1.12A-1030 S1.12A-Fillmore - Concept Report 5 5 17-Nov-17 27-Nov-17 234 S1.12A-Fillmore - Concept Report 5 5 17-Nov-17 27-Nov-17 27-Nov-17 234 S1.12A-Fillmore - Concept Report 5 5 17-Nov-17 27-Nov-17 27-Nov-17 234 S1.12A-Fillmore - Concept Report 5 5 17-Nov-17 27-Nov-17 234 S1.12A-Fillmore - Concept Report 5 5 17-Nov-17 27-Nov-17 234 S1.12A-Fillmore - Concept Report 5 5 17-Nov-17 27-Nov-17 234 S1.12A-Fillmore - Concept Report 5 5 17-Nov-17 27-Nov-17 234 S1.12A-Fillmore - Concept Report 5 5 17-Nov-17 27-Nov-17 234 S1.12A-Fillmore - Concept Report 5 5 17-Nov-17 27-Nov-17 234 S1.12A-Fillmore - Concept Report 5 5 17-Nov-17 27-Nov-17 234 S1.12A-Fillmore - Concept Report 5 5 5 17-Nov-17 27-Nov-17 234 S1.12A-Fillmore - Concept Report 5 5 5 17-Nov-17 27-Nov-17 234 S1.12A-Fillmore - Concept Report 5 5 5 17-Nov-17 27-Nov-17 234 S1.12A-Fillmore - Concept Report 5 5 5 17-Nov-17 27-Nov-17 234 S1.12A-Fillmore - Concept Report 5 5 5 17-Nov-17 27-Nov-17 234 S1.12A-Fillmore - Concept Plans 5 5 17-Nov-17 27-Nov-17 234 S1.12A-Fillmore - Concept Plans 5 5 17-Nov-17 27-Nov-17 29-Nov-17 234 S1.12A-Fillmore - Concept Plans 5 17-Nov-17	S1.15.A - BNSF Market Lead - Comment Resolution Meeting	1	1	18-Jan-19	18-Jan-19	158	II S1.15.A - BNSF Market Lead - Comment Resolution Meeting
S1.15A-5210 S1.15A- BNSF Market Lead - RFC Documents to Field 0 0 0 25-Jan-19 158 151.12A - E-17-AEN Fillmore Street over I70 175 175 17-Oct-17 25-Jun-18 1060 175 175 17-Oct-17 22-Jan-18 1169 1169 1169 1169 1169 1169 1169 11	S1.15.A - BNSF Market Lead - Acceptance	0	0		18-Jan-19	158	♦ S1.15.A - BNSF Market Lead - Acceptance
S1.15A-5210 S1.15A- BNSF Market Lead - RFC Documents to Field 0 0 0 25-Jan-19 158 151.12A - E-17-AEN Fillmore Street over I70 175 175 17-Oct-17 25-Jun-18 1060 175 112A - Fillmore Street over I70 - Structural Concept Reports / Plans 1169 1169 1169 1169 1169 1169 1169 116	·	5	5	21-Jan-19	25-Jan-19		II Sti.15.A - BNSF Market Lead - Final RFC
S1.12.A - E-17-AEN Fillmore Street over I70 Structural Concept Reports / Plans 53 53 03-Nov-17 22-Jan-18 1169	S1.15.A - BNSF Market Lead - RFC Documents to Field	0	0				
S1.12A-1000 S1.12.A - Fillmore - Structural Concept Reports / Plans 53 53 03-Nov-17 22-Jan-18 234 S1.12.A - Fillmore - Structural Concept Reports / Plans S1.12A-1010 S1.12.A - Fillmore - Roadway Alignment / Profile 2 2 03-Nov-17 1220 S1.12.A - Fillmore - Roadway Alignment / Profile 2 2 03-Nov-17 1220 S1.12A-1020 S1.12.A - Fillmore - Preliminary Geotechnical Report 5 5 03-Nov-17 09-Nov-17 239 S1.12A-1030 S1.12.A - Fillmore - Conceptual Design / Layout 10 10 03-Nov-17 16-Nov-17 234 S1.12.A - Fillmore - Conceptual Design / Layout 10 S1.12A-1040 S1.12.A - Fillmore - Concept Report 5 5 17-Nov-17 27-Nov-17 234 S1.12.A - Fillmore - Concept Report 10 S1.12A - Fillmore - Concept	Street over I70	175	175	17-Oct-17	25-Jun-18	1060	
S1.12A-1000 S1.12.A- Fillmore - Structural Concept Reports / Plans 53 53 03-Nov-17 22-Jan-18 234 S1.12.A- Fillmore - Structural Concept Reports / Plans S1.12.A- Fillmore - Structural Concept Reports / Plans S1.12.A-Fillmore - Structural Concept Reports / Plans S1.12.A-Fillmore - Roadway Alignment / Profile 2 2 03-Nov-17 06-Nov-17 1220	over I70 - Structural Concept Reports / Plans	53	53	03-Nov-17	22-Jan-18	1169	
■ S1.12A-1020 S1.12.A - Fillmore - Preliminary Geo technical Report 5 5 03-Nov-17 09-Nov-17 239 1 \$1.12.A - Fillmore - Preliminary Geo technical Report ■ S1.12A-1030 S1.12.A - Fillmore - Conceptual Design / Layout 10 10 03-Nov-17 16-Nov-17 234 1 \$1.12.A - Fillmore - Conceptual Design / Layout ■ S1.12A-1040 S1.12.A - Fillmore - Concept Report 5 5 17-Nov-17 27-Nov-17 234 1 \$1.12.A - Fillmore - Concept Report ■ S1.12A-1050 S1.12.A - Fillmore - Concept Plans 5 5 17-Nov-17 27-Nov-17 234 1 \$1.12.A - Fillmore - Concept Plans ■ S1.12A-1060 S1.12.A - Fillmore - Prepare Concept Package 2 2 28-Nov-17 29-Nov-17 234 1 \$1.12.A - Fillmore - Concept Package							S1.12.A + Fillmore - Structural Concept Reports / Plans
S1.12A-1020 S1.12.A - Fillmore - Preliminary Geotechnical Report 5 5 03-Nov-17 09-Nov-17 239 I \$1.12.A - Fillmore - Preliminary Geotechnical Report 10 10 03-Nov-17 16-Nov-17 234 I \$1.12.A - Fillmore - Conceptual Design / Layout 10 S1.12A-1040 S1.12A - Fillmore - Concept Report 5 5 17-Nov-17 27-Nov-17 234 I \$1.12.A - Fillmore - Concept Report 5 5 17-Nov-17 27-Nov-17 234 I \$1.12.A - Fillmore - Concept Report 5 5 17-Nov-17 27-Nov-17 234 I \$1.12.A - Fillmore - Concept Plans 5 11.12A - Fillmore - C	S1.12.A - Fillmore - Roadway Alignment / Profile		2	03-Nov-17	06-Nov-17	1220	I S1: 1/2:A- Fillmore - Roadway Alignment / Profile
S1.12A-1030 S1.12.A - Fillmore - Conceptual Design / Layout 10 10 03-Nov-17 16-Nov-17 234 1 S1.12.A - Fillmore - Conceptual Design / Layout S1.12A-1040 S1.12.A - Fillmore - Concept Report 5 5 17-Nov-17 27-Nov-17 234 1 S1.12.A + Fillmore - Concept Report S1.12A-1050 S1.12.A - Fillmore - Concept Plans 5 5 17-Nov-17 27-Nov-17 234 1 S1.12.A - Fillmore - Concept Plans S1.12A-1060 S1.12.A - Fillmore - Prepare Concept Package 2 2 28-Nov-17 29-Nov-17 234 1 S1.12.A - Fillmore - Prepare Concept Package			5				· · · · · · · · · · · · · · · · · · ·
■ S1.12A-1040 S1.12.A - Fillmore - Concept Report 5 5 17-Nov-17 27-Nov-17 234 Is S1.12.A + Fillmore - Concept Report ■ S1.12A-1050 S1.12.A - Fillmore - Concept Plans 5 5 17-Nov-17 27-Nov-17 234 Is S1.12.A + Fillmore - Concept Plans ■ S1.12A-1060 S1.12.A - Fillmore - Prepare Concept Package 2 2 28-Nov-17 29-Nov-17 234 Is S1.12.A - Fillmore - Prepare Concept Package	·						
S1.12A-1050 S1.12.A- Fillmore - Concept Plans 5 5 17-Nov-17 27-Nov-17 234 I S1.12.A+ Fillmore - Concept Plans S1.12A-1060 S1.12.A- Fillmore - Prepare Concept Package 2 2 28-Nov-17 29-Nov-17 234 I S1.12.A+ Fillmore - Prepare Concept Package	1 0 7		_				
S1.12A-1060 S1.12.A - Fillmore - Prepare Concept Package 2 2 28-Nov-17 29-Nov-17 234 S1.12.A - Fillmore - Prepare Concept Package	·		-				
	·						4 - L - J - 1 - L - L - L - L - L - L - L - L - L
g Level of Effort Re	• • • • • • • • • • • • • • • • • • •	S1.15.A- BNSF Market Lead - CJV Document Processing S1.15.A- BNSF Market Lead - Submit Final (100% Level) Plan Pack age to BNSF ad over I70 - Release for Construction (RFC) S1.15.A- BNSF Market Lead - Release for Construction (RFC) S1.15.A- BNSF Market Lead - Design/Drawings Revisions S1.15.A- BNSF Market Lead - Update Special Provisions S1.15.A- BNSF Market Lead - RFC Documents S1.15.A- BNSF Market Lead - RFC Documents S1.15.A- BNSF Market Lead - RFC Documents S1.15.A- BNSF Market Lead - Finalize RFC Pack age S1.15.A- BNSF Market Lead - Release for Construction (RFC) Submittal to CJV S1.15.A- BNSF Market Lead - Release for Construction (RFC) Submittal to CDOT S1.15.A- BNSF Market Lead - Release for Construction (RFC) Submittal to CDOT S1.15.A- BNSF Market Lead - Incorporate CDOT Comments S1.15.A- BNSF Market Lead - Submit Revised RFC Pack age to CJV S1.15.A- BNSF Market Lead - CJV Document Processing S1.15.A- BNSF Market Lead - CDOT Submittal to BNSF S1.15.A- BNSF Market Lead - CDOT Submittal to BNSF S1.15.A- BNSF Market Lead - CDOT Submittal to BNSF S1.15.A- BNSF Market Lead - CDOT Submittal to BNSF S1.15.A- BNSF Market Lead - CDOT Review - RFC S1.15.A- BNSF Market Lead - CDOT Review - RFC S1.15.A- BNSF Market Lead - CDOT Review - RFC S1.15.A- BNSF Market Lead - CDOT Review - RFC S1.15.A- BNSF Market Lead - CDOT Review - RFC S1.15.A- BNSF Market Lead - CDOT Review - RFC S1.15.A- BNSF Market Lead - RFC Documents to Field Street over I70 Ver I70 - Structural Concept Reports / Plans S1.12.A- Fillmore - Structural Concept Reports / Plans S1.12.A- Fillmore - Preliminary Geotechnical Report S1.12.A- Fillmore - Concept Report S1.12.A- Fillmore - Concept Report S1.12.A- Fillmore - Concept Plans S1.12.A- Fillmore - Concept Plans	S1.15.A- BNSF Market Lead - CJV Document Processing S1.15.A- BNSF Market Lead - Submit Final (1 00% Level) Plan Pack age to BNSF ad over I70 - Release for Construction (RFC) S1.15.A- BNSF Market Lead - Release for Construction (RFC) 99 S1.15.A- BNSF Market Lead - Design/Drawing's Revisions 15 S1.15.A- BNSF Market Lead - Update Special Provisions 10 S1.15.A- BNSF Market Lead - RFC Documents 51.15.A- BNSF Market Lead - QC/ CJV/ Interdissipline 55 S1.15.A- BNSF Market Lead - GC/ CJV/ Interdissipline 55 S1.15.A- BNSF Market Lead - Release for Construction (RFC) Submittal to CJV 0 S1.15.A- BNSF Market Lead - Release for Construction (RFC) Submittal to CJV 0 S1.15.A- BNSF Market Lead - CJV Document Processing 51.15.A- BNSF Market Lead - Release for Construction (RFC) Submittal to CJV 0 S1.15.A- BNSF Market Lead - CDOT Review - RFC 13 S1.15.A- BNSF Market Lead - CDOT Review - RFC 13 S1.15.A- BNSF Market Lead - CDOT Review - RFC S1.15.A- BNSF Market Lead - CDOT Submittal to BNSF S1.15.A- BNSF Market Lead - CDOT Submittal to BNSF 2 S1.15.A- BNSF Market Lead - CDOT Submittal to BNSF 2 S1.15.A- BNSF Market Lead - CDOT Review - RFC 11.15.A- BNSF Market Lead - CDOT Review - RFC 11.15.A- BNSF Market Lead - CDOT Review - RFC 11.15.A- BNSF Market Lead - CDOT Review - RFC 11.15.A- BNSF Market Lead - CDOT Review - RFC 11.15.A- BNSF Market Lead - CDOT Review - RFC 11.15.A- BNSF Market Lead - CDOT Review - RFC 11.15.A- BNSF Market Lead - CDOT Review - RFC 11.15.A- BNSF Market Lead - CDOT Review - RFC 11.15.A- BNSF Market Lead - CDOT Review - RFC 11.15.A- BNSF Market Lead - Release BNSF Review 20 S1.15.A- BNSF Market Lead - Release BNSF Review 20 S1.15.A- BNSF Market Lead - CDOT Review - RFC 11.4 S1.15.A- BNSF Market Lead - Release BNSF Review 21.15.A- BNSF Market Lead - Release BNSF Review 22 S1.15.A- BNSF Market Lead - Release BNSF Review 25 S1.15.A- BNSF Market Lead - Release BNSF Review 26 S1.15.A- BNSF Market Lead - Release BNSF Review 27 S1.15.A- BNSF Market Lead - Release BNSF Review 28 S1.15.A- BNSF Market Lead - Release BN	S1.15.A - BNSF Market Lead - CJV Document Processing 5 5 5 5 5 5 5 5 5	\$1.15.A - BNSF Market Lead - CJV Document Processing \$1.15.A - BNSF Market Lead - Submit Final (1 00% Level) Plan Package to \$1.15.A - BNSF Market Lead - Submit Final (1 00% Level) Plan Package to \$1.15.A - BNSF Market Lead - Release for Construction (RFC) \$1.15.A - BNSF Market Lead - Design/Drawings Revisions \$1.15.A - BNSF Market Lead - Update Special Provisions \$1.15.A - BNSF Market Lead - Update Special Provisions \$1.15.A - BNSF Market Lead - Update Special Provisions \$1.15.A - BNSF Market Lead - COC (JV / Interdiscipline \$1.15.A - BNSF Market Lead - RFC Documents \$1.15.A - BNSF Market Lead - RFC Documents \$1.15.A - BNSF Market Lead - RFC Package \$1.15.A - BNSF Market Lead - Release for Construction (RFC) Submittal to CJV \$1.15.A - BNSF Market Lead - Release for Construction (RFC) Submittal to CJV \$1.15.A - BNSF Market Lead - Release for Construction (RFC) Submittal to CJV \$1.15.A - BNSF Market Lead - Release for Construction (RFC) Submittal to CJV \$1.15.A - BNSF Market Lead - CDOT Review - RFC \$1.15.A - BNSF Market Lead - CDOT Review - RFC \$1.15.A - BNSF Market Lead - CDOT Review - RFC \$1.15.A - BNSF Market Lead - CDOT Review - RFC \$1.15.A - BNSF Market Lead - CDOT Submittal to BNSF \$1.15.A - BNSF Market Lead - CDOT Submittal to BNSF \$1.15.A - BNSF Market Lead - CDOT Submittal to BNSF \$1.15.A - BNSF Market Lead - CDOT Submittal to BNSF \$1.15.A - BNSF Market Lead - CDOT Review - RFC \$1.15.A - BNSF Market Lead - CDOT Review - RFC \$1.15.A - BNSF Market Lead - CDOT Review - RFC \$1.15.A - BNSF Market Lead - CDOT Review - RFC \$1.15.A - BNSF Market Lead - CDOT Review - RFC \$1.15.A - BNSF Market Lead - CDOT Review - RFC \$1.15.A - BNSF Market Lead - CDOT Review - RFC \$1.15.A - BNSF Market Lead - CDOT Review - RFC \$1.15.A - BNSF Market Lead - CDOT Review - RFC \$1.15.A - BNSF Market Lead - CDOT Review - RFC \$1.15.A - BNSF Market Lead - CDOT Review - RFC \$1.15.A - BNSF Market Lead - CDOT Review - RFC \$1.15.A - BNSF Market Lead - CDOT Review - RFC \$1.15.A - BNSF Market Lead - CDOT Review - RFC \$1.15.A - BNSF Market Lea	\$1.15.A- BNSF Market Lead - CJV Document Processing \$1.15.A- BNSF Market Lead - Submit Final (1 00% Level) Plan Package to 0 0 18-Sep-18 18-Sep-18 S1.15.A- BNSF Market Lead - Release for Construction (RFC) \$1.15.A- BNSF Market Lead - Release for Construction (RFC) \$1.15.A- BNSF Market Lead - Design/Drawing s Revisions \$1.15.A- BNSF Market Lead - Design/Drawing s Revisions \$1.15.A- BNSF Market Lead - Design/Drawing s Revisions \$1.15.A- BNSF Market Lead - CPC Documents \$1.15.A- BNSF Market Lead - Release for Construction (RFC) Submittal to CJV \$1.15.A- BNSF Market Lead - Release for Construction (RFC) Submittal to CJV \$1.15.A- BNSF Market Lead - Release for Construction (RFC) Submittal to CJV \$1.15.A- BNSF Market Lead - Release for Construction (RFC) Submittal to CJV \$1.15.A- BNSF Market Lead - Release for Construction (RFC) Submittal to CJV \$1.15.A- BNSF Market Lead - Release for Construction (RFC) Submittal to CJV \$1.15.A- BNSF Market Lead - Release for Construction (RFC) Submittal to CJV \$1.15.A- BNSF Market Lead - Release for Construction (RFC) Submittal to CJV \$1.15.A- BNSF Market Lead - Release for Construction (RFC) Submittal to CJV \$1.15.A- BNSF Market Lead - Release for Construction (RFC) Submittal to CJV \$1.15.A- BNSF Market Lead - Release for Construction (RFC) Submittal to CJV \$1.15.A- BNSF Market Lead - Release for Construction (RFC) Submittal to CJV \$1.15.A- BNSF Market Lead - Release for Construction (RFC) Submittal to CJV \$1.15.A- BNSF Market Lead - Release for Construction (RFC) Submittal to CJV \$1.15.A- BNSF Market Lead - Release for Construction (RFC) Submittal to CJV \$1.15.A- BNSF Market Lead - CJV Document Processing \$1.15.A- BNSF Market Lead - CJV Document Processing \$1.15.	\$1.15.A. BNSF Mar ket Lead - CJV Document Processing \$1.15.A. BNSF Mar ket Lead - Submit Final (100% Level) Plan Pack age to 0 \$1.15.A. BNSF Mar ket Lead - Submit Final (100% Level) Plan Pack age to 0 \$1.15.A. BNSF Mar ket Lead - Release for Construction (RFC) \$1.15.A. BNSF Mar ket Lead - Design/Drawings Revisions \$1.15.A. BNSF Mar ket Lead - Update Spacial Provisions \$1.15.A. BNSF Mar ket Lead - Update Spacial Provisions \$1.15.A. BNSF Mar ket Lead - Update Spacial Provisions \$1.15.A. BNSF Mar ket Lead - PRC Documents \$1.15.A. BNSF Mar ket Lead - PRC Documents \$1.15.A. BNSF Mar ket Lead - PRC Document Processing \$1.15.A. BNSF Mar ket Lead - Finalize RFC Pack age \$1.15.A. BNSF Mar ket Lead - Release for Construction (RFC) Submittal to CJV \$1.15.A. BNSF Mar ket Lead - Release for Construction (RFC) Submittal to CJV \$1.15.A. BNSF Mar ket Lead - Release for Construction (RFC) Submittal to CJV \$1.15.A. BNSF Mar ket Lead - Release for Construction (RFC) Submittal to CJV \$1.15.A. BNSF Mar ket Lead - CJV Document Processing \$1.15.A. BNSF Mar ket Lead - CDV Tocument Processing \$1.15.A. BNSF Mar ket Lead - CDV Tocument Processing \$1.15.A. BNSF Mar ket Lead - CDV Tocument Processing \$1.15.A. BNSF Mar ket Lead - CDV Tocument Processing \$1.15.A. BNSF Mar ket Lead - CDV Document Processing \$1.15.A. BNSF Mar ket Lead - CDV Document Processing \$1.15.A. BNSF Mar ket Lead - CDV Document Processing \$1.15.A. BNSF Mar ket Lead - CDV Document Processing \$1.15.A. BNSF Mar ket Lead - CDV Document Processing \$1.15.A. BNSF Mar ket Lead - CDV Document Processing \$1.15.A. BNSF Mar ket Lead - CDV Document Processing \$1.15.A. BNSF Mar ket Lead - CDV Document Brocessing \$1.15.A. BNSF Mar ket Lead - CDV Document Brocessing \$1.15.A. BNSF Mar ket Lead - CDV Document Brocessing \$1.15.A. BNSF Mar ket Lead - CDV Document Brocessing \$1.15.A. BNSF Mar ket Lead - CDV Document Brocessing \$1.15.A. BNSF Mar ket Lead - CDV Document Brocessing \$1.15.A. BNSF Mar ket Lead - CDV Brocessing \$1.15.A. BNSF Mar ket Lead - CDV Brocessing \$1.15.A. BNSF Mar ket Lea

◆ Milestone

Actual Work

Page 68 of 399 TASK filter: All Activities



Activity ID			Activity Name		Orgl Dur	Rem Dur	Start	Finish	Total Float 20	
		S1.12A-1100	S1.12.A - Fillmore - Finalize Structural Concept Rep	orts / Plans	3	3	07-Dec-17	11-Dec-17	234	
		S1.12A-1110	S1.12.A - Fillmore - Submit Structural Concept Rep	orts and Plans to CJV	0	0		11-Dec-17	234	4 ♦: \$1:1:2;A-:Fillmore - Submit:Structural,Com œ pt:Re ports and Plans to; CUV:
		01.104.1100	04.40.4 F.		-		10 D - 17	10.017	040	
			S1.12.A - Fillmore - CJV Document Processing	anta an d Diama ta CDOT	5	5	12-Dec-17	18-Dec-17	242	
		S1.12A-1130	S1.12.A - Fillmore - Submit Structural Concept Rep	orts and Pians to CDO I	0	0		29-Dec-17	234	4
		■ S1.12A-1140	S1.12.A - Fillmore - CDOT Review - Structural Con	cent	15	15	02-Jan-18	22-Jan-18	234	4 D: S1.12.A+ Fillmore - CDOT Review- Structural Concept
			S1.12.A - Fillmore - Comment Resolution Meeting (_ '	1	1	22-Jan-18	22-Jan-18	234	-
			ver I70 - Preliminary (30% Level) Plan Package	- p	66	66	17-Oct-17		250	_
			S1.12.A - Fillmore - 30% Design		66	66	17-Oct-17	22-Jan-18	250	D
		S1.12A-2010	S1.12.A - Fillmore - Preliminary 30% Plan Package		30	30	17-Oct-17	29-Nov-17	258	B S1;12.A; Fillmore : Preliminary;30%;Plan;Package
		S1.12A-2020	S1.12.A - Fillmore - QC / CJV / Interdiscipline		5	5	30-Nov-17	06-Dec-17	258	-∥
		S1.12A-2050	S1.12.A - Fillmore - Finalize		3	3	07-Dec-17	11-Dec-17	258	-
		S1.12A-2060	S1.12.A - Fillmore - Preliminary (30% Lev el)Plan Pa	ckage Submittal	0	0		11-Dec-17	258	B ♦ \$1.12.A-Fillmore - Prelimin ary (3 0% Leviel) Plan Package Submittal
		- C1 10A 0070	C1 10 A Fillman C IV December Dross series		-		10 D 17	10 D 17	050	1 04 4d 4 1 day 1
			S1.12.A - Fillmore - CJV Document Processing S1.12.A - Fillmore - Submit Preliminary (30% Level)	Plan Packago to CDOT	5	5 0	12-Dec-17	18-Dec-17 29-Dec-17	258 250	
		S1.12A-2080	51.12.A-1 IIIIIOIE - SUDIIII FIEIIIIIIIII (30% LEVE)	I Iall I auna ye IU UDU I	0	U		29-D60-17	230	D ♦ S1:12-A: Fillmore - Submit Preliminary (30% Level)Plan Package to CDOT
		■ S1.12A-2090	S1.12.A - Fillmore - CDOT Review - 30%		15	15	02-Jan-18	22-Jan-18	250	D
		S1.12A-2100	S1.12.A - Fillmore - Comment Resolution Meeting (Optional)	1	1	22-Jan-18	22-Jan-18	250	■ : : : : : : : : : : : : : : : : : :
		S1.12.A - Fillmore Street ov	ver I70 - Final (100% Level) Plan Package		81	81	12-Dec-17		306	■
			S1.12.A - Fillmore - 100% Design		81	81	12-Dec-17	05-Apr-18	306	S1.12.A- Fillmore - 100% Design
		S1.12A-3010	S1.12.A - Fillmore - Roadway Geometry Check		3	3	12-Dec-17	14-Dec-17	234	4 I \$1.12.A-Fillmore - Roadway Geometry Check
			S1.12.A - Fillmore - Final Geotechnical Report		10	10	12-Dec-17	26-Dec-17	247	= : : : : : : : : : : : : : : : : : :
			S1.12.A - Fillmore - Superstructure Design		25	25	15-Dec-17	22-Jan-18	234	=
			S1.12.A - Fillmore - Substructure Design		20	20	15-Dec-17	15-Jan-18	239	╡ ╸
			S1.12.A - Fillmore - Foundation Design		20	20	15-Dec-17	15-Jan-18	239	_
			S1.12.A - Fillmore - Drawing Production (CADD)		20	20	22-Dec-17	22-Jan-18	234	
			S1.12.A - Fillmore - Internal 60% Design Package S1.12.A - Fillmore - Independent Design Check		0	0	23-Jan-18	22-Jan-18 05-Feb-18	234 234	-11::::::::::::::::::::::::::::::::::::
			S1.12.A - Fillmore - Traependent Design Check S1.12.A - Fillmore - Drawing Revisions (CADD)		10 15	10 15	23-Jan-18	13-Feb-18	234	-
			S1.12.A - Fillmore - Drawing Revisions (CADD)		15	15	24-Jan-18	13-Feb-18	234	┩ ╸╸╸╸╸╸╸╸╸╸╸╸╸╸╸╸╸╸╸╸ [*] ╸╸╸╸╸╸ [*]
			S1.12.A - Fillmore - Special Provisions		10	10	31-Jan-18	13-Feb-18	234	
			S1.12.A - Fillmore - Comment Resolution Meeting		1	1	06-Feb-18	06-Feb-18	234	■
			S1.12.A - Fillmore - Final Bridge Drainage Memo		3	3	09-Feb-18	13-Feb-18	239	
			S1.12.A - Fillmore - 100% Plan Package		5	5	14-Feb-18	20-Feb-18	234	⊣, , , , , , , , , , , , , , , , , , ,
		S1.12A-3170	S1.12.A - Fillmore - QC / CJV / Interdiscipline		5	5	21-Feb-18	27-Feb-18	234	
		S1.12A-3180	S1.12.A - Fillmore - Final Design		6	6	28-Feb-18	07-Mar-18	234	4 D S1.12.A- Fillmore - Final Design
		S1.12A-3190	S1.12.A - Fillmore - Submit Final (100% Level) Plan	Package to CJV	0	0		07-Mar-18	234	4
		S1.12A-3200	S1.12.A - Fillmore - CJV Document Processing	D 1	5	5	08-Mar-18	14-Mar-18	234	
		S1.12A-3210	S1.12.A - Fillmore - Submit Final (100% Level) Plar	Package to CDO I	0	0		14-Mar-18	234	4
		■ S1.12A-3220	S1.12.A - Fillmore - CDOT Review - 100%		15	15	15-Mar-18	04-Apr-18	306	6
		S1.12A-3230	S1.12.A - Fillmore - Comment Resolution Meeting (Manda tor v)	1	1	05-Apr-18	05-Apr-18	306	
								·		
			ver I70 - Release for Construction (RFC)		61	61	30-Mar-18	25-Jun-18	306	3
			S1.12.A - Fillmore - Release for Construction (RFC		61	61	30-Mar-18	25-Jun-18	306	-
			S1.12.A - Fillmore - Design/Drawings Revisions		10	10	30-Mar-18	12-Apr-18	306	
		S1.12A-4020	S1.12.A - Fillmore - Update Special Provisions		5	5	06-Apr-18	12-Apr-18	306	- National de de la contra della
		S1.12A-4030	S1.12.A - Fillmore - RFC Documents		3	3	13-Apr-18	17-Apr-18	306	= : : : : : : : : : : : : : : : : : :
		S1.12A-4060	S1.12.A - Fillmore - QC / CJV / Interdiscipline		5	5	18-Apr-18	24-Apr-18	306	-
		S1.12A-4070 S1.12A-4080	S1.12.A - Fillmore - Finalize RFC Package S1.12.A - Fillmore - Release for Construction (RFC	Submittal to C IV	18	18	25-Apr-18	18-May-18 18-May-18	306 306	┩ ┍┍┍┍┍┍┍┍┍┍┍┍┍┍┍┍┍┍┍┍┍┍┍┍┍┍┍┍┍┍
		31.12A-4000	31.12.A-1 milliore - rielease for Constituction (Til C	Submittal to Cov		U		10-iviay-10	300	5 31.12.A 1 milliote intelease for construction (int. o) submittant 65v
		S1.12A-4090	S1.12.A - Fillmore - CJV Document Processing		5	5	21-May-18	25-May-18	306	I St.12.A - Fillmore - CJV Diocument Processing
		S1.12A-4100	S1.12.A - Fillmore - Release for Construction (RFC	Submittal to CDOT	0	0		25-May-18	306	6 S1.12.A - Fillmore - Release for Construction (RFO) Submittal to CDOT
			· ·							
		S1.12A-4110	S1.12.A - Fillmore - CDOT Review - RFC		14	14	29-May-18	15-Jun-18	306	■ : : : : : : : : : : : : : : : : : :
			S1.12.A - Fillmore - Comment Resolution Meeting		1	1	18-Jun-18	18-Jun-18	306	⊣¦ , , , , , , , , , , , , , , , , , , ,
		S1.12A-4130	S1.12.A - Fillmore - Acceptance		0	0	40 1 15	18-Jun-18	306	⊣
		S1.12A-4140	S1.12.A - Fillmore - Final		5	5	19-Jun-18	25-Jun-18	306	6 I S1.12.A - Fillmtore - Final
Re	emainin	g Level of Effort Rei	maining Work		CEN	ITD /	AL 70			© Central 70
Act	tual Lev	vel of Effort Crit	itical Remaining Work							
Act	tual Wo	ork $lack$ Mile	estone			age 69 of				Front Range
					TASK	filter: All A	activities			Mobility Group

Company Comp					Total Float	Finish	Start	Rem Dur	Orgi Dur	Activity Name	
MAX - 15-14 Are Yes Based on 67 Co. Dec. 15-15 Are Yes Dec. Co. Dec. D	A			11 8 1 2	222	25 1 42				04.40.4 5"	
St.Ach Visit Section (Pre-Students Contest Repost Street) 1.5 (Ach Visit - School		d	: ; ; ; ; ; • ; S.1.12.A - Fillmore - RFC; Do; cuments; to Field ; ; ; ; ; ; ; ; ; ;								
Columb C											
STACK-1909 STACK-Nove-Control Design Linear Stack Person	-::: :::::::::::::::::::::::::::::::::	: : : <u>: :</u> : : : : : : : : : : : : : :								<u>: </u>	
3.5 SA-100 SLEAR, Post, Preparing Standard Agency (Tribute)						-					
STORA-NOO STORA-Year - Providence Approved Profile 2 2 0.0 during 1 1 1 1 1 1 1 1 1 1								-		, , ,	
MARIA ISIN SILEAN PARK Compare Septem 1 5 5 20 unit 3 24 11 5 5 25 24 11 5 5 25 24 11 5 5 5 5 5 5 5 5		· · · · · · · · · · · · · · · · · · ·						-		·	
3.1 Am 1000 S. 10.6 A. Yes. Concept Prises 0 5 22 Am 19 20 Am 19 10 1 5 5 5 5 5 5 5 5 5		3								, 0	
S. C. C. A. 1935 S. C. C. A. 1941 - Project Control Phadage P. 2 20 Jun 10 C. O. Jun 10 E.								-		·	
0.0.0.4-1039 0.1.0.6.4-104 0.1.0.6.104 1.0.0.6.104							22-Jun-18	5		S1.08.A - York - Concept Plans	S1.08A-1050
S. 100.4 - Year - Freather Structural Conseque Reports and Plants to CM			I S1,08.A - York - Prepare Concept Package		85	02-Jul-18	29-Jun-18	2	2	S1.08.A - York - Prepare Concept Package	■ S1.08A-1060
S.108A-1110 S.108A-14n4			S1:08;A-York - QC;/CUV / Interdiscipline		85	10-Jul-18	03-Jul-18	5	5	S1.08.A - York - QC / CJV / Interdiscipline	S1.08A-1090
51 AbA 1120 S1 AbA 120		ot Réplorits / Plains	II \$1:08:A-York:-Finalize Structural Concept Reports / Plans		85	13-Jul-18	11-Jul-18	3	ts / Plans 3	S1.08.A - York - Finalize Structural Concept Report	S1.08A-1100
STORA-1100 STORA- Year - Submit Brothum Concent Reports and Plane to CPDT 0 2 - 2 - 2 - 2 - 2 - 2 - 2 - 2 - 2 - 2		t Reports and Plans to CJV	● \$1.08.A - York - Submit Structural Concept Reports and Plans		85	13-Jul-18		0	s and Plans to CJV 0	S1.08.A - York - Submit Structural Concept Reports	S1.08A-1110
S. 100A-1100 S. 100A - Var - South Blockard Concept (popular) 1 1 10 - May 1 10 10 10 10 10 10 10	 	<u>,</u>	S1 08 A - Vork' - 'C IV Document Procedeina		100	20- Jul-18	16- Jul-18	- 5	5	S1.08 A - Vork - C IV Document Processing	■ S1 08∆-1120
STORA-1160 STORA-1-COOT Review - Structural Connection 15 15 25 July 18 100 100 15 STORA-1-COOT Review - Structural Connection 1 10 - 10 - 10 100		Y					10-301-10	-			
S. 108 A. **Polity Contract Resolution Meeting (Octooral) 1		it nepolits and Flains to CDO1	Tails		109	20-Jul- 10		0	s and Fights to CDO1	31.06.A- fork - Subitili Structural Concept Reports	31.00A-1130
St ISBA 2006 St ISBA 2007 St I		ral Concept	S1'08'A'-'Vork'- YDOT'Roviów - Structural Concept		100	10-Δμα-18	23. lul-18	15	ant 15	S1 08 A - Vork - CDOT Review - Structural Conce	S1 08Δ-11/0
									·	•	
STURA-200 STURA- Valor - 2005 Delay Valor -		-cm g (Υβιοιται)	1 91.00:7-1014 - Opininienii nesolutioni intesting (Opitoliai)						,	0 1	
STORA-2020 STORA- Year Co-CV / Ministrating 200: Flam Package STORA-2020 STORA- Year Co-CV / Ministrating 200: Flam Package STORA-2020 STORA- Year Co-CV / Ministrating 200: Flam Package Submittal STORA-2020 STORA- Year Co-CV / Ministrating 200: Flam Package Submittal STORA-2020 STORA- Year Co-Precision (STORA- Year Co-Precision (STORA- Year Co-Precision (STORA-Year Co-Preci		;;;;;;;;;;;;;;;;;;;;;;;;;;;;;;;;;;;;;;	S1 08 A Vork 300/ Decian								
ST 08A-2020 ST 08A - Verix - Col CVV / Interdiscipline ST 08A-2020 ST 08A - Verix - Franking Color Parkage Submitted ST 08A-2020 ST 08A - Verix - Franking (2076) Level/Plan Package Submitted O						-				-	
ST 08A-2050 ST 08A - Volv Ferniture ST 08A - Volv CAV Document Processing ST 08A - Volv COD T Preview - 300		Nayer									
St.08A-2070 St.08A-York - CutV Document Processing St.08A-York - CutV Processing St.08A-York - CutV Processing St.08A-York - CutV Processing St.08A-York - CutV Processing St.08A-York - CutV Processing St.08A-York - CutV Processing St.08A-York - CutV Processing St.08A-York - CutV Processing St.08A-York - CutV Processing St.08A-York - CutV P		::::::::::::::::::::::::::::::::::::::								·	
\$1 084 2070 \$1 08.4 York - CAV Document Processing							11-Jul-18	-			
\$1.08.A.2090 \$1.08.A. York \$4.000 \$1.		lan Package Submittal	◆ \$1.08;AYork:- Preliminary (30%;Level)Plan Package Submitt		109	13-Jul-18		0	.age Submittal 0	S1.08.A - York - Preliminary (30% Level)Plan Pack	S1.08A-2060
\$1.08A.200 \$1.08A. York CDDT Review 30% 15 15 23 Jul 18 10 Aug 18 109 I \$1.08A.210 \$1.08A York CDDT Review 30% I \$1.08A.210 \$1.08A York Commerce Resolution Meeting (Optional) 1 1 10 Aug 18 109 I \$1.08A.210 \$1.08A York Commerce Resolution Meeting (Optional) I 1 10 Aug 18 109 I \$1.08A.210 \$1.08A York Commerce Resolution Meeting (Optional) I 1 10 Aug 18 109 I \$1.08A.210 \$1.08A York Commerce Resolution Meeting (Optional) I \$1.08A.200 \$1.08A York Commerce Resolution Meeting (Optional) I \$1.08A.200 \$1.08A York Commerce Resolution Meeting (Optional) I \$1.08A.200 \$1.08A York Commerce Resolution Meeting (Optional) I \$1.08A.200 \$1.08A York Commerce Resolution Meeting (Optional) I \$1.08A.200 \$1.08A York Commerce Resolution Meeting (Optional) I \$1.08A.200 \$1.08A York Commerce Resolution Meeting (Optional) I \$1.08A.200 \$1.08A York Commerce Resolution Meeting (Optional) I \$1.08A.200 \$1.08A York Commerce Resolution Meeting (Optional) I \$1.08A.200 \$1.08A York Commerce Resolution Meeting (Optional) I \$1.08A.200 \$1.08A York Commerce Resolution Meeting (Optional) I \$1.08A.200 \$1.08A York Commerce Resolution Meeting (Optional) I \$1.08A.200 \$1.08A York Commerce Resolution Meeting (Optional) I \$1.08A.200 \$1.08A York Commerce Resolution Meeting (Optional) I \$1.08A.200 \$1.08A York Commerce Resolution Meeting (Optional) I \$1.08A.200 \$1.08A York Commerce Resolution Meeting (Optional) I \$1.08A.200 \$1.08A York Commerce Resolution Meeting (Optional) I \$1.08A.200 \$1.08A York Commerce Resolution Meeting (Optional) I \$1.08A.200 \$1.08A York Commerce Resolution Meeting (Optional) I \$1.08A.200 \$1.08A York Commerce Resolution Meeting (Optional) I \$1.08A.200 \$1.08A York Commerce Resolution Meeting (Optional) I \$1.08A.200 \$1.08A York Commerce Resolution Meeting (Optional) I \$1.08A.200 \$1.08A York Commerce Resolution Meeting (Optional) I \$1.08A.200 \$1.08A York Commerce Resolution Meeting (Optional) I \$1.08A.200 \$1.08A York Commerce Resolution Meeting (Optional) I \$1.08A.200 \$1.08A York		g : : : : : : : : : : : : : : : : :			109	20-Jul-18	16-Jul-18	5	5	S1.08.A - York - CJV Document Processing	S1.08A-2070
St. 108.A - Vort. Comment Resolution Meeting (Optional) 1 1 10 Aug. 18 10		Level)Plan Package to CDOT	♦ \$1.08.A - York - Submit Preliminary (30% Level) Plan Package		109	20-Jul-18		0	an Package to CDOT 0	S1.08.A - York - Submit Preliminary (30% Level)Pla	S1.08A-2080
Storage Stor		+	□ \$1:08:A-Yprk:-CDOT:Review+30%		109	10-Aug-18	23-Jul-18	15	15	S1.08.A - York - CDOT Review - 30%	■ S1.08A-2090
St. 08A-300 St. 08A - York - 100% Design St. 08A - York - Floating Contempt Check 3 3 16.44 18 05.40 18 16.5 18 18 18 18 18 18 18 1	-::: :::::::::::::::::::::::::::::::::	eeting (Optional)	I \$1.08.A - York - Comment Resolution Meeting (Optional)		109	10-Aug-18	10-Aug-18	1	otional) 1	S1.08.A - York - Comment Resolution Meeting (Op	S1.08A-2100
St 108A-3010 St 108A- York - Flacedway Geometry Check 3 3 16-Jul-18 15-Jul-18 85 15 56.8A- York - Flaced Geometry Check 51 16-Jul-18 27-Jul-18 85 15 56.8A- York - Flaced Geometry Check 51 50.8A- 3000 St 108A- York - Superstructure Design 25 25 19-Jul-18 25-Jul-18 85 15 56.8A- York - Flaced Geometry Check 51 50.8A- 3000 St 108A- York - Superstructure Design 25 25 19-Jul-18 15-Jul-18 15-Jul-18 55 15 51.08A- York - Superstructure Design 25 25 19-Jul-18 15-Jul-18	-::: :::::::::::::::::::::::::::::::::				167	05-Nov-18	16-Jul-18	80	80	over I70 - Final (100% Level) Plan Package	S1.08.A - York Street
SI 08A-3020 SI 08A - York - Final Geotechnical Report 10 10 16-Jul-18 27-Jul-18 39 18 SI 08A - York - Special Provisions SI 08A - York - Special Provisions 25 25 19-Jul-18 55 19-Jul-18 19-Jul-1			S1,08,A- York - 100% Design		167	05-Nov-18	16-Jul-18	80	80	S1.08.A - York - 100% Design	S1.08A-3000
ST 108A-3090 S1 08A - York - Substructure Design 25 25 19-Jul-18 15-Aug-18 85 □ S1 08A - York - Substructure Design 20 20 19-Jul-18 15-Aug-18 90 □ S1 08A - York - Substructure Design 20 20 19-Jul-18 15-Aug-18 90 □ S1 08A - York - Power Design 20 20 20 20 20 20 20 2		aki i i i i i i i i i i i i i i i i i i	S1.08.A York - Roadway Geometry Check		85	18-Jul-18	16-Jul-18	3	3	S1.08.A - York - Roadway Geometry Check	S1.08A-3010
Singla-3040 Singla-1 york - Substructure Design 20		T	🗓 S1.08.A + York - Final Geotechnical Report		98	27-Jul-18	16-Jul-18	10	10	S1.08.A - York - Final Geotechnical Report	S1.08A-3020
Singla-3040 Singla-1 york - Substructure Design 20			:::::::::::::::::::::::::::::::::::::		85	22-Aug-18	19-Jul-18	25	25	S1.08.A - York - Superstructure Design	S1.08A-3030
\$1.08.A - York - Drawing Production (CADD) 20 20 26 - Jul-18 22 - Aug-18 85					90	15-Aug-18	19-Jul-18	20	20	S1.08.A - York - Substructure Design	S1.08A-3040
S1.08A-3070 S1.08.A - York - Internal 60% Design Package 0 0 22-Aug-18 85 S1.08A-3080 S1.08.A - York - Independent Design Check 10 10 23-Aug-18 05-Sep-18 85 S1.08.A - York - Independent Design Check 15 15 24-Aug-18 14-Sep-18 85 S1.08.A - York - Design Revisions (CADD) 15 15 24-Aug-18 14-Sep-18 85 S1.08.A - York - Special Provisions 10 10 31-Aug-18 14-Sep-18 85 S1.08.A - York - Special Provisions 10 10 31-Aug-18 14-Sep-18 85 S1.08.A - York - Special Provisions 10 10 31-Aug-18 14-Sep-18 85 S1.08.A - York - Special Provisions 10 10 31-Aug-18 14-Sep-18 85 S1.08.A - York - Special Provisions 10 10 31-Aug-18 14-Sep-18 85 S1.08.A - York - Special Provisions 10 10 31-Aug-18 14-Sep-18 85 S1.08.A - York - Special Provisions 10 10 31-Aug-18 14-Sep-18 85 S1.08.A - York - York - Comment Resolution Meeting 1 10 7-Sep-18 14-Sep-18 90 S1.08.A - York - Final Bridge Drainage Memo 3 3 12-Sep-18 14-Sep-18 85 S1.08.A - York - York - CO-O-O-O-O-O-O-O-O-O-O-O-O-O-O-O-O-O-			S1.08.A - York - Foundation Design		90	15-Aug-18	19-Jul-18	20	20	S1.08.A - York - Foundation Design	S1.08A-3050
S1.08A-3070 S1.08.A - York - Internal 60% Design Package 0 0 22-Aug-18 85 S1.08A-3080 S1.08.A - York - Independent Design Check 10 10 23-Aug-18 05-Sep-18 35 S1.08.A - York - Design Revisions 15 15 24-Aug-18 14-Sep-18 85 S1.08.A - York - Design Revisions S1.08.A - York - Design Revisions S1.08.A - York - Drawing Revisions (CADD) 15 15 24-Aug-18 14-Sep-18 85 S1.08.A - York - Drawing Revisions (CADD) S1.08.A - York - Special Provisions S1.08.A - York - Comment Resolution Meeting S1.08.A - York - Special Provisions S1.08.A - York - Final Bridge Drainage Memo S1.08.A - York - Final Bridge Drainage Memo S1.08.A - York - Final Bridge Drainage Memo S1.08.A - York - Ord - CJ. J. Interdiscipline S1.08.A - York - Ord - CJ. J. Interdiscipline S1.08.A - York - Ord - CJ. J. Interdiscipline S1.08.A - York - Ord - CJ. J. Interdiscipline S1.08.A - York - Submit Final (100% Level) Plan Package to CJV O O O O O O O O O		4(D'D)	☐ S1.08.A - York - Drawing Production (CADD)		85	22-Aug-18	26-Jul-18	20	20	S1.08.A - York - Drawing Production (CADD)	S1.08A-3060
S1.08A-3090 S1.08A- York - Independent Design Check 10 10 23-Aug-18 06-Sep-18 85 S1.08A-3090 S1.08A - York - Design Revisions 15 15 24-Aug-18 14-Sep-18 85 S1.08A-3100 S1.08A - York - Design Revisions 15 15 24-Aug-18 14-Sep-18 85 S1.08A-3100 S1.08A - York - Special Provisions 10 10 31-Aug-18 14-Sep-18 85 S1.08A-3100 S1.08A - York - Special Provisions 10 10 31-Aug-18 14-Sep-18 85 S1.08A-3100 S1.08A - York - Special Provisions 10 10 31-Aug-18 14-Sep-18 85 S1.08A-3100 S1.08A - York - Final Bridge Drainage Memo 3 3 12-Sep-18 07-Sep-18 07-Sep-		;;;;;;;;;;;;;;;;;;;;;;;;;;;;;;;;;;;;;;	◆ S1.08.A - York - Internal 60% Design: Package		85						
S1.08A-3090 S1.08A- York - Design Revisions 15 15 24-Aug-18 14-Sep-18 85 S1.08A-York - Drawing Revisions (CADD) 15 15 24-Aug-18 14-Sep-18 85 S1.08A-York - Drawing Revisions (CADD) 15 15 24-Aug-18 14-Sep-18 85 S1.08A-York - Special Provisions 10 10 31-Aug-18 14-Sep-18 85 S1.08A-York - Special Provisions 10 10 31-Aug-18 14-Sep-18 85 S1.08A-York - Special Provisions 10 10 31-Aug-18 14-Sep-18 85 S1.08A-York - Special Provisions 10 10 31-Aug-18 14-Sep-18 85 S1.08A-York - Special Provisions 10 10 31-Aug-18 14-Sep-18 85 S1.08A-York - Comment Resolution Meeting 1 1 07-Sep-18 07-Sep-18 85 S1.08A-York - Comment Resolution Meeting 1 1 07-Sep-18 14-Sep-18 90 S1.08A-York - 100% Plan Package 5 5 17-Sep-18 21-Sep-18 85 I S1.08A-York - 100% Plan Package 5 5 17-Sep-18 21-Sep-18 85 I S1.08A-York - 100% Plan Package 1 S1.08A-York - 100% Plan Package 1 S1.08A-York - 100% Plan Package 1 S1.08A-York - Submit Final (100% Level) Plan Package to CJV 0 0 0 0 0 0 0 0 0	-::: :::::::::::::::::::::::::::::::::	1 1 T 1 1 1 1 1 1 1 1 1 1 1 1 1 1 1 1 1					23-Aug-18	10	10	<u> </u>	
\$1.08.A - York - Drawing Revisions (CADD) \$1.08.A - York - Special Provisions \$1.0	- ; ; ; ; ; ; ; ; ; ; ; ; ; ; ; ; ; ; ; ; ; ;									·	
S1.08.A - York - Special Provisions 10 10 31.Aug-18 14.Sep-18 85 1.St.08.A - York - Special Provisions 1 0.7.Sep-18 07.Sep-18 07		ADD)								-	
S1.08A-3120 S1.08.A - York - Comment Resolution Meeting 1 1 07-Sep-18 07-Sep-18 85 1 S1.08.A - York - Comment Resolution Meeting 1 1 07-Sep-18 07-S											
\$1.08A-3130 \$1.08.A · York · Final Bridge Drainage Memo 3 3 3 12·Sep-18 14·Sep-18 90		terneterior						1		·	
S1.08A-3140 S1.08.A - York - 100% Plan Package 5 5 17-Sep-18 21-Sep-18 85 S1.08.A - York - 100% Plan Package S1.08.A - York - QC / CJV / Interdiscipline S1.08.A - York - QC / CJV / Interdiscipline S1.08.A - York - QC / CJV / Interdiscipline S1.08.A - York - Final Design S1.08.A - York - Submit Final (100% Level) Plan Package to CJV O O O O O O O O O		.					-	1			
S1.08A-3170 S1.08A-York - QC / CJV / Interdiscipline 5 5 24-Sep-18 28-Sep-18 85 I S1.08A-3180 S1.08A- York - Final Design 5 5 01-Oct-18 05-Oct-18 85 I S1.08A-3190 S1.08A- York - Submit Final (100% Level) Plan Package to CJV 0 0 0 0 05-Oct-18 85 I S1.08A-3190 S1.08A- York - Submit Final (100% Level) Plan Package to CJV 0 0 0 0 05-Oct-18 85 I S1.08A- York - Submit Final (100% Level) Plan Package to CJV 0 0 0 0 05-Oct-18 85 I S1.08A- York - Submit Final (100% Level) Plan Package to CJV 0 0 0 0 05-Oct-18 85 I S1.08A- York - Submit Final (100% Level) Plan Package to CJV 0 0 0 12-Oct-18 85 I S1.08A- York - Submit Final (100% Level) Plan Package to CJV 0 0 0 12-Oct-18 85 I S1.08A- York - Submit Final (100% Level) Plan Package to CDOT 0 0 12-Oct-18 85 I S1.08A- York - Submit Final (100% Level) Plan Package to CDOT 0 0 12-Oct-18 85 I S1.08A- York - Submit Final (100% Level) Plan Package to CDOT 0 0 12-Oct-18 85 I S1.08A- York - Submit Final (100% Level) Plan Package to CDOT 0 0 12-Oct-18 85 I S1.08A- York - Submit Final (100% Level) Plan Package to CDOT 0 0 12-Oct-18 85 I S1.08A- York - Submit Final (100% Level) Plan Package to CDOT 0 0 12-Oct-18 167 I S1.08A- York - CDOT Review - 100% I S1.08A- York - CDOT	 	IVICATION AND AND AND AND AND AND AND AND AND AN					· ·	-			
S1.08A-3180 S1.08.A - York - Final Design 5 5 01-Oct-18 05-Oct-18 85		Jino					-			Ţ.	
S1.08A-3190 S1.08A- York - Submit Final (100% Level) Plan Package to CJV 0 0 0 05-Oct-18 85		JIII C					-	-		·	
S1.08A-3200 S1.08.A - York - CJV Document Processing S1.08A-3210 S1.08.A - York - Submit Final (100% Level) Plan Package to CDOT 0 0 12-Oct-18 85 S1.08A-3220 S1.08.A - York - CDOT Review - 100% S1.08.A - York - CDOT Review - 100% S1.08.A - York - Comment Resolution Meeting (Mandatory) 1 1 05-Nov-18 167 S1.08.A - York Street over I70 - Release for Construction (RFC) S1.08.A - York - Release for Construction (RFC) S1.08.A - York - Design/Drawings Revisions 1 1 1 0 30-Oct-18 12-Oct-18 85 I \$1.08.A - York - CJV Document Processing I \$1.08.A - York - CDOT Review - 100% I \$1.08.A - York - CDOT Review - 100% I \$1.08.A - York - CDOT Review - 100% I \$1.08.A - York - CD	. 						U1-Oct-18	-		-	
S1.08A-3210 S1.08.A - York - Submit Final (100% Level) Plan Package to CDOT 0 0 12-Oct-18 85 ♦ S1.08.A - York - Submit Final (100% Level) Plan Package to CDOT 0 0 12-Oct-18 85 ♦ S1.08.A - York - Submit Final (100% Level) Plan Package to CDOT 0 0 0 12-Oct-18 85 ♦ S1.08.A - York - Submit Final (100% Level) Plan Package to CDOT 1 0 0 0 12-Oct-18 167		_even; Han; Package to CJV	. → S1:UB:A:- York + Submit Final (100%; Level) Plan Package		85	05-Oct-18		0	ackage to CJV 0	S1.08.A - York - Submit Final (100% Level) Plan Pa	S1.08A-3190
■ S1.08A-3220 S1.08.A - York - CDOT Review - 100% S1.08A-3220 S1.08.A - York - CDOT Review - 100% S1.08A-3230 S1.08.A - York - Comment Resolution Meeting (Mandatory) S1.08.A - York Street over I70 - Release for Construction (RFC) S1.08A-4000 S1.08.A - York - Release for Construction (RFC) S1.08A-4010 S1.08.A - York - Design/Drawings Revisions S1.08A - York - DOT Review - 100% S1.08A-100 S1.08A - York - Comment Resolution Meeting (Mandatory) S1.08A - York - Release for Construction (RFC) S1.08A - York - Release for Construction (RFC) S1.08A - York - Design/Drawings Revisions		essing			85	12-Oct-18	08-Oct-18	5	5	S1.08.A - York - CJV Document Processing	S1.08A-3200
S1.08A-3230 S1.08.A - York - Comment Resolution Meeting (Mandatory) S1.08A - York Street over I70 - Release for Construction (RFC) S1.08A - York - Release for Construction (RFC) S1.08A - 4000 S1.08.A - York - Release for Construction (RFC) S1.08A - 4010 S1.08.A - York - Design/Drawings Revisions 1 1 05-Nov-18 05-Nov-18 167 1 1 S1.08A - 167 1 1 S1.08A - York - Comment Resolution Meeting (Mandatory) 1 3 05-Nov-18 167 1 1 S1.08A - York - Comment Resolution Meeting (Mandatory) 1 1 1 05-Nov-18 167 1 1 S1.08A - York - Release for Construction (RFC) 1 1 S1.08A - York - Release for Construction (RFC) 1 2 1 S1.08A - York - Release for Construction (RFC) 1 30-Oct-18 14-Jan-19 167 1 1 S1.08A - York - Release for Construction (RFC) 1 30-Oct-18 12-Nov-18 167 1 30-Oct-18 12-Nov-18 167		Level): Plan Package to CDOT:	♦ \$1.08.A - York - Submit Final (100% Level) Plan Package		85	12-Oct-18		0	ackage to CDOT 0	S1.08.A - York - Submit Final (100% Level) Plan Pa	S1.08A-3210
S1.08.A - York Street over I70 - Release for Construction (RFC) 51 51 30-Oct-18 14-Jan-19 167 S1.08.A - 4000 S1.08.A - York - Release for Construction (RFC) 51 30-Oct-18 14-Jan-19 167 S1.08.A - York - Design/Drawings Revisions 10 10 30-Oct-18 12-Nov-18 167								15			
S1.08A-4000 S1.08.A - York - Release for Construction (RFC) 51 51 30-Oct-18 14-Jan-19 167 S1.08.A - York - Design/Drawings Revisions 10 10 30-Oct-18 12-Nov-18 167 Design/Drawings Revisions		on Meeting (Mandatory)	1 S1:08;A-York - Comment Resolution Meeting (Mandato				05-Nov-18	1	andatory) 1	3 (
■ S1.08A-4010 S1.08.A - York - Design/Drawings Revisions 10 10 30-Oct-18 12-Nov-18 167 🗓 \$1.08.A - York - Design/Drawings Revisions		<u> </u>			167	14-Jan-19	30-Oct-18	51	51	over I70 - Release for Construction (RFC)	S1.08.A - York Street
		nstruction (RFC)	\$1.08.A - York - Release for Construction (RFC)		167	14-Jan-19	30-Oct-18	51	51	S1.08.A - York - Release for Construction (RFC)	S1.08A-4000
		Revisions	🔲 \$1:08.A - York - Design/Drawings Revisions		167	12-Nov-18	30-Oct-18	10	10	S1.08.A - York - Design/Drawings Revisions	S1.08A-4010
■ S1.08A-4020 S1.08.A- York - Update Special Provisions 5 5 06-Nov-18 12-Nov-18 167 15-Nov-18		ovisions	1 S1:.08.A - York - Update Special Provisions:		167	12-Nov-18	06-Nov-18	5	5	S1.08.A - York - Update Special Provisions	S1.08A-4020
S1.08A-4030 S1.08.A - York - RFC Documents 3 3 13-Nov-18 15-Nov-18 167 I \$1.08.A - York - RFC Documents			I \$1.08.A - York - RFC Documents		167	15-Nov-18	13-Nov-18	3	3	S1.08.A - York - RFC Documents	S1.08A-4030

Rem Actual Level of Effort Actual Work

Activity ID

♦ Milestone

Page 70 of 399 TASK filter: All Activities





	Activity Name	Orgl Dur	Rem Dur	Start	Finish	Total _ Float 2	017 JJ S J J	2018		2019			2020 JJ S		2021		202			2023	
S1.08A-4060	S1.08.A - York - QC / CJV / Interdiscipline	5	5	16-Nov-18	26-Nov-18	167	99 19 11 19 1	1119911					nterdiscipline		199111	11191	11199	******		1 199 1	1111911
■ S1.08A-4070	S1.08.A - York - Finalize RFC Package	10	10	27-Nov-18	10-Dec-18	167			1 \$	08.A - Y	ork - Fina	lize RF	C Package								
S1.08A-4080	S1.08.A - York - Release for Construction (RFC) Submittal to CJV	0	0		10-Dec-18	167			♦ \$	08.A - Y	ork - Rele	ease for	Construction	(RFC) S	Submittal t	to CJV		- i i i i i			
S1.08A-4090	S1.08.A - York - CJV Document Processing	4	4	11-Dec-18	14-Dec-18	167			1 1 1 1			1 1 1 1	ent Processi					11111			
S1.08A-4100	S1.08.A - York - Release for Construction (RFC) Submittal to CDOT	0	0		14-Dec-18	167			• \$.08.A - Y	ork;-¦Rek	ease for	Construction	(RFC) S	submittal i	to CDO	21 : : :				
S1.08A-4110	S1.08.A - York - CDOT Review - RFC	13	13	17-Dec-18	04-Jan-19	167		j_i_i_i_i_i		1 08 A	York - CF	OT Be	view - RFC								
S1.08A-4120	S1.08.A - York - Comment Resolution Meeting	1	1	07-Jan-19	07-Jan-19	167						1 1 1 1	Resolution M	leetina							
S1.08A-4130	S1.08.A - York - Acceptance	0	0		07-Jan-19	167					York - Ac							-			
S1.08A-4140	S1.08.A - York - Final	5	5	08-Jan-19	14-Jan-19	167			1 1 1 1	1 1 1 1 1	York - Fi	1 1 1 1									
S1.08A-4150	S1.08.A - York - RFC Documents to Field	0	0		14-Jan-19	167			•	S1.08.A -	York - Ri	CDoc	iments to Fie	lď							
S1.10.A - E-17-AEZ Jose		153	153	19-Jul-18	25-Feb-19	137															
S1.10.A - Josephine St	treet over I70 - Structural Concept Reports / Plans	44	44	24-Jul-18	24-Sep-18	66															
S1.10A-1000	S1.08.A - Josephine - Structural Concept Reports / Plans	44	44	24-Jul-18	24-Sep-18	66			1 1 1 1		1 1 1 1 1	1 1 1 1	concept Repo		is : : :			-			
S1.10A-1010	S1.08.A - Josephine - Roadway Alignment / Profile	2	2	24-Jul-18	25-Jul-18	70			1 1 1 1	1 1 1 1 1	1 1 1 1 1	F 1 171	ment / Profile								
S1.10A-1020	S1.08.A - Josephine - Preliminary Geotechnical Report	5	5	24-Jul-18	30-Jul-18	67					_ 1 _ _ 1 _ 1 _ 1 _ 1		otechnical Re								
S1.10A-1030	S1.08.A - Josephine - Conceptual Design / Layout	10	10	24-Jul-18	06-Aug-18	57							esign / Layou								
S1.10A-1040	S1.08.A - Josephine - Concept Report	5	5	07-Aug-18	13-Aug-18	57					Conce	7 1 1 1 1	111111								
S1.10A-1050	S1.08.A - Josephine - Concept Plans	5	5	07-Aug-18	13-Aug-18	57 57			1 1 1 1		e - Conce		1 1 1 1 1 1 1 1					-			
S1.10A-1060 S1.10A-1090	S1.08.A - Josephine - Prepare Concept Package S1.08.A - Josephine - QC / CJV / Interdiscipline	5	2 5	14-Aug-18 16-Aug-18	15-Aug-18 22-Aug-18	57			1 1 1 1	1 1 1 1 1		1 1 1 1	ept Package terdiscipline								
S1.10A-1090	S1.08.A - Josephine - GC / GSV / Interdiscipline S1.08.A - Josephine - Finalize Structural Concept Reports / Plans	3	3	23-Aug-18	27-Aug-18	57					_ 1 _ _ 1 _ 1 _ 1 _ 1		dural Concep	t Reports	s/Plans			-11- 1-1-			1
G1.10/(1100	O1.00.77 WSeptime 1 mailed of daditate discipline points / hard		Ü	20 / tag 10	27 /tag 10	3,			01.00.7	O SCP III		20 0 0		i i i i i i	37114115						
S1.10A-1110	S1.08.A - Josephine - Submit Structural Concept Reports and Plans to CJV	0	0		27-Aug-18	57			S1.08.A	Josephir	e-Subm	nit Struc	tural Concep	t Reports	and Plan	stoCJ	JV				
																		-			
S1.10A-1120	S1.08.A - Josephine - CJV Document Processing	4	4	28-Aug-18	31-Aug-18	66		111111	S1 08.A	Josephi	ne - CJV I	Docum	ent Processin	g							
S1.10A-1130	S1.08.A - Josephine - Submit Structural Concept Reports and Plans to CDOT	0	0		31-Aug-18	66		•	S1,08.A	Josephii	ne - Subn	nit Struc	tural Concep	t Reports	and Plan	ns to CI	DOT				
																		-	Hilli		
S1.10A-1140	S1.08.A - Josephine - CDOT Review - Structural Concept	15	15	04-Sep-18	24-Sep-18	66						'	iew - Structui								
S1.10A-1150	S1.08.A - Josephine - Comment Resolution Meeting (Optional)	1	1	24-Sep-18	24-Sep-18	66			51.08.	\-Josepr	ine:-:Con	nment¦	Resolution Me	eing (Or	ptional)			-			
S1.10.A - Josephine St	treet over I70 - Preliminary (30% Level) Plan Package	46	46	19-Jul-18	21-Sep-18	83															
S1.10A-2000	S1.08.A - Josephine - 30% Design	46	46	19-Jul-18	21-Sep-18	83			S1.08.	\-Joseph	ine:-:30%	biDiesig	1								
■ S1.10A-2010	S1.08.A - Josephine - Preliminary 30% Plan Package	20	20	19-Jul-18	15-Aug-18	83		<u> </u>	1.08.A	Josephin	e - Prelim	ina ry 30)% Plan Pack	age							
S1.10A-2020	S1.08.A - Josephine - QC / CJV / Interdiscipline	5	5	16-Aug-18	22-Aug-18	83			A.80.16	Josephin	e - QC/	CJV / In	terdiscipline					-			
51.10A-2020	C1.CC. C COOPTING C C / CCC / Interclates plants								-1. (- 1 L	. hsen hir	e-Finali	ze									
S1.10A-2050	S1.08.A - Josephine - Finalize	3	3	23-Aug-18	27-Aug-18	83			S1.08.A	dodop i iii		-r : : :				1 1 1 1 1		. () () .		11111	
	·		3	23-Aug-18	27-Aug-18 27-Aug-18	83 83				1 1 7 1 1		1 1 1 1	30% Level)P	lan Packa	age Subm	nittal				11111	
S1.10A-2050 S1.10A-2060	S1.08.A - Josephine - Finalize S1.08.A - Josephine - Preliminary (30% Level)Plan Package Submittal	3	0		27-Aug-18	83		* :	S1.08.A	Josep hir	ie - Prelin	ninary (age Subm	nittal					
S1.10A-2050 S1.10A-2060 S1.10A-2070	S1.08.A - Josephine - Finalize S1.08.A - Josephine - Preliminary (30% Level)Plan Package Submittal S1.08.A - Josephine - CJV Document Processing	3 0	0	23-Aug-18 28-Aug-18	27-Aug-18 31-Aug-18	83 83		* :	S1.08.A S1.08.A	Josephir Josephi	ie - Prelin ne - CJV	ninary (Docum	ent Processin	g			DOT				
S1.10A-2050 S1.10A-2060	S1.08.A - Josephine - Finalize S1.08.A - Josephine - Preliminary (30% Level)Plan Package Submittal	3	0		27-Aug-18	83		* :	S1.08.A S1.08.A	Josephir Josephi	ie - Prelin ne - CJV	ninary (Docum		g			D:OT				
S1.10A-2050 S1.10A-2060 S1.10A-2070 S1.10A-2080	S1.08.A - Josephine - Finalize S1.08.A - Josephine - Preliminary (30% Level)Plan Package Submittal S1.08.A - Josephine - CJV Document Processing S1.08.A - Josephine - Submit Preliminary (30% Level)Plan Package to CDOT	3 0 4 0	0 4 0	28-Aug-18	27-Aug-18 31-Aug-18 31-Aug-18	83 83 83		+ ;	S1.08.A S1.08.A S1.08.A	Josephir Josephi Josephi	ie - Prelin ne - CJV ne - Subn	ninary (Docum nit Prelin	ent Processin minary (30% l	g			D:OT				
\$1.10A-2050 \$1.10A-2060 \$1.10A-2070 \$1.10A-2080 \$1.10A-2090	S1.08.A - Josephine - Finalize S1.08.A - Josephine - Preliminary (30% Level)Plan Package Submittal S1.08.A - Josephine - CJV Document Processing	3 0	0		27-Aug-18 31-Aug-18	83 83		• · · · · · · · · · · · · · · · · · · ·	S1.08.A S1.08.A S1.08.A S1.08.	Josephir Josephi Josephi	ne - CJV ne - CJV ne - Subm	ninary (Documo nit Prelii OT Rev	ent Processin minary (30% l iew - 30%	g Level) Pla	in Packaç		DOT				
S1.10A-2050 S1.10A-2060 S1.10A-2070 S1.10A-2080	S1.08.A - Josephine - Finalize S1.08.A - Josephine - Preliminary (30% Level)Plan Package Submittal S1.08.A - Josephine - CJV Document Processing S1.08.A - Josephine - Submit Preliminary (30% Level)Plan Package to CDOT S1.08.A - Josephine - CDOT Review - 30%	3 0 4 0	0 4 0	28-Aug-18 04-Sep-18	27-Aug-18 31-Aug-18 31-Aug-18 21-Sep-18	83 83 83 83		• · · · · · · · · · · · · · · · · · · ·	S1.08.A S1.08.A S1.08.A S1.08.	Josephir Josephi Josephi	ne - CJV ne - CJV ne - Subm	ninary (Documo nit Prelii OT Rev	ent Processin minary (30% l	g Level) Pla	in Packaç		D:OT				
\$1.10A-2050 \$1.10A-2060 \$1.10A-2070 \$1.10A-2080 \$1.10A-2090 \$1.10A-2100	S1.08.A - Josephine - Finalize S1.08.A - Josephine - Preliminary (30% Level)Plan Package Submittal S1.08.A - Josephine - CJV Document Processing S1.08.A - Josephine - Submit Preliminary (30% Level)Plan Package to CDOT S1.08.A - Josephine - CDOT Review - 30%	3 0 4 0	0 4 0	28-Aug-18 04-Sep-18	27-Aug-18 31-Aug-18 31-Aug-18 21-Sep-18	83 83 83 83 83		• · · · · · · · · · · · · · · · · · · ·	S1.08.A S1.08.A S1.08.A S1.08.	Josephir Josephi Josephi	ne - CJV ne - CJV ne - Subm	ninary (Documo nit Prelii OT Rev	ent Processin minary (30% l iew - 30%	g Level) Pla	in Packaç		DOT				
\$1.10A-2050 \$1.10A-2060 \$1.10A-2070 \$1.10A-2080 \$1.10A-2090 \$1.10A-2100 \$1.10A-3000	S1.08.A - Josephine - Finalize S1.08.A - Josephine - Preliminary (30% Level)Plan Package Submittal S1.08.A - Josephine - CJV Document Processing S1.08.A - Josephine - Submit Preliminary (30% Level)Plan Package to CDOT S1.08.A - Josephine - CDOT Review - 30% S1.08.A - Josephine - Comment Resolution Meeting (Optional) treet over I70 - Final (100% Level) Plan Package S1.08.A - Josephine - 100% Design	3 0 4 0 14 1 77 77	0 4 0 14 1 77 77	28-Aug-18 04-Sep-18 21-Sep-18 28-Aug-18 28-Aug-18	27-Aug-18 31-Aug-18 31-Aug-18 21-Sep-18 21-Sep-18 17-Dec-18 17-Dec-18	83 83 83 83 83 137		+	S1.08.A S1.08.A S1.08.A S1.08.	Josephir Josephi Josephi Joseph Joseph Joseph Joseph Joseph	e - Prelin ne - CJV ne - Subn ine - Con ine - Con	ninary (Docum nit Preli DT Rev nment F	ent Processing hinary (30% I lew - 30% Resolution Me	g Letvel) Pla seting (Op	in Packaç		DOT				
\$1.10A-2050 \$1.10A-2060 \$1.10A-2070 \$1.10A-2080 \$1.10A-2090 \$1.10A-2100 \$1.10A-3000 \$1.10A-3000 \$1.10A-3010	S1.08.A - Josephine - Finalize S1.08.A - Josephine - Preliminary (30% Level)Plan Package Submittal S1.08.A - Josephine - CJV Document Processing S1.08.A - Josephine - Submit Preliminary (30% Level)Plan Package to CDOT S1.08.A - Josephine - CDOT Review - 30% S1.08.A - Josephine - Comment Resolution Meeting (Optional) treet over I70 - Final (100% Level) Plan Package S1.08.A - Josephine - 100% Design S1.08.A - Josephine - Roadway Geometry Check	3 0 4 0 14 1 77 77 3	0 4 0 14 1 77 77 3	28-Aug-18 04-Sep-18 21-Sep-18 28-Aug-18 28-Aug-18 28-Aug-18	27-Aug-18 31-Aug-18 31-Aug-18 21-Sep-18 21-Sep-18 17-Dec-18 17-Dec-18 30-Aug-18	83 83 83 83 83 137 137		• • • • • • • • • • • • • • • • • • •	S1.08.A S1.08.A S1.08.A S1.08.	Josephin Josephin Josephin Josephin Josephin Josephin	e - Prelin ne - CJV ne - Subm irle - CDM irle - Con sephine ne - Roac	ninary (Docum nit Preli DT Rev nment F 100% - 100%	ent Processin minary (30% l iew - 30% Resolution Me Design pomet ry Chec	g Level)Pla Seting(Op	in Packaç		D.OT				
\$1.10A-2050 \$1.10A-2060 \$1.10A-2060 \$1.10A-2070 \$1.10A-2080 \$1.10A-2090 \$1.10A-2100 \$1.10A-3000 \$1.10A-3000 \$1.10A-3010 \$1.10A-3020	S1.08.A - Josephine - Finalize S1.08.A - Josephine - Preliminary (30% Level)Plan Package Submittal S1.08.A - Josephine - CJV Document Processing S1.08.A - Josephine - Submit Preliminary (30% Level)Plan Package to CDOT S1.08.A - Josephine - CDOT Review - 30% S1.08.A - Josephine - Comment Resolution Meeting (Optional) treet over I70 - Final (100% Level) Plan Package S1.08.A - Josephine - 100% Design S1.08.A - Josephine - Roadway Geometry Check S1.08.A - Josephine - Final Geotechnical Report	3 0 4 0 14 1 77 77 3 10	0 4 0 14 1 77 77 3 10	28-Aug-18 04-Sep-18 21-Sep-18 28-Aug-18 28-Aug-18 28-Aug-18 28-Aug-18	27-Aug-18 31-Aug-18 31-Aug-18 21-Sep-18 21-Sep-18 17-Dec-18 17-Dec-18 30-Aug-18 11-Sep-18	83 83 83 83 83 137 137 57		• • • • • • • • • • • • • • • • • • •	S1.08.A S1.08.A S1.08.A S1.08. S1.08.A S1.08.A	Josephi Josephi Aduseph Aduseph Aduseph Josephi Josephi	e - Prelin ne - CUV ine - Subm irre - COM irre ninary (Docum DT Rev nment F 100% Way G	ent Processin minary (30% l iew - 30% Resolution Me Design Design chnical Repor	g Level)Pla Seting(Op	in Packaç		DOT:					
\$1.10A-2050 \$1.10A-2060 \$1.10A-2060 \$1.10A-2070 \$1.10A-2080 \$1.10A-2090 \$1.10A-2100 \$1.10A-3000 \$1.10A-3000 \$1.10A-3020 \$1.10A-3030	S1.08.A - Josephine - Finalize S1.08.A - Josephine - Preliminary (30% Level)Plan Package Submittal S1.08.A - Josephine - CJV Document Processing S1.08.A - Josephine - Submit Preliminary (30% Level)Plan Package to CDOT S1.08.A - Josephine - CDOT Review - 30% S1.08.A - Josephine - Comment Resolution Meeting (Optional) Irreet over I70 - Final (100% Level) Plan Package S1.08.A - Josephine - 100% Design S1.08.A - Josephine - Roadway Geometry Check S1.08.A - Josephine - Final Geotechnical Report S1.08.A - Josephine - Superstructure Design	3 0 4 0 14 1 77 77 3 10 25	0 4 0 14 1 77 77 3 10 25	28-Aug-18 04-Sep-18 21-Sep-18 28-Aug-18 28-Aug-18 28-Aug-18 31-Aug-18	27-Aug-18 31-Aug-18 31-Aug-18 21-Sep-18 21-Sep-18 17-Dec-18 17-Dec-18 30-Aug-18 11-Sep-18 05-Oct-18	83 83 83 83 83 137 137 57 70 57			S1.08.A S1.08.A S1.08. S1.08. S1.08.A S1.08.A S1.08.A	Josephin Josephin Josephin Josephin Josephin Josephin Josephin Josephin	e - Prelin ne - CUV ine - Subm irre - COM irre Documit Preliment F 100% Way G I Geote Derstruc	ent Processin nin ary (30% l iew - 30% Resolution Me Design Design chnical Reporture Design	g Level)Pla Seting(Op	in Packaç		DOT.					
\$1.10A-2050 \$1.10A-2060 \$1.10A-2060 \$1.10A-2070 \$1.10A-2080 \$1.10A-2090 \$1.10A-2100 \$1.10A-3000 \$1.10A-3000 \$1.10A-3020 \$1.10A-3030 \$1.10A-3040	S1.08.A - Josephine - Finalize S1.08.A - Josephine - Preliminary (30% Level)Plan Package Submittal S1.08.A - Josephine - CJV Document Processing S1.08.A - Josephine - Submit Preliminary (30% Level)Plan Package to CDOT S1.08.A - Josephine - CDOT Review - 30% S1.08.A - Josephine - Comment Resolution Meeting (Optional) Irreet over I70 - Final (100% Level) Plan Package S1.08.A - Josephine - 100% Design S1.08.A - Josephine - Roadway Geometry Check S1.08.A - Josephine - Final Geotechnical Report S1.08.A - Josephine - Superstructure Design S1.08.A - Josephine - Substructure Design	3 0 4 0 14 1 77 77 3 10 25 20	0 4 0 14 1 77 77 3 10 25 20	28-Aug-18 04-Sep-18 21-Sep-18 28-Aug-18 28-Aug-18 28-Aug-18 31-Aug-18 31-Aug-18	27-Aug-18 31-Aug-18 31-Aug-18 21-Sep-18 21-Sep-18 17-Dec-18 17-Dec-18 30-Aug-18 11-Sep-18 05-Oct-18 28-Sep-18	83 83 83 83 83 137 137 57 70 57 62			S1.08.A S1.08.A S1.08.A S1.08. S1.08. S1.08.A S1.08.A S1.08.A S1.08.A	Josephin Josephin Josephin Josephin Josephin Joseph A-Joseph	e - Prelin ne - CJV ne - Subm irle - Con irle - Con ne - Roac ne - Fina ne - Sut nine - Sut	Documit Preliment F 100% Way Go I Geote Structu	ent Processin ninary (30% l iew - 30% Resolution Me Design Design ture Design te Design	g Level)Pla Seting(Op	in Packaç		DOT				
\$1.10A-2050 \$1.10A-2060 \$1.10A-2060 \$1.10A-2070 \$1.10A-2080 \$1.10A-2090 \$1.10A-2100 \$1.10A-3000 \$1.10A-3000 \$1.10A-3020 \$1.10A-3030 \$1.10A-3040 \$1.10A-3050	S1.08.A - Josephine - Finalize S1.08.A - Josephine - Preliminary (30% Level)Plan Package Submittal S1.08.A - Josephine - CJV Document Processing S1.08.A - Josephine - Submit Preliminary (30% Level)Plan Package to CDOT S1.08.A - Josephine - CDOT Review - 30% S1.08.A - Josephine - Comment Resolution Meeting (Optional) Irreet over I70 - Final (100% Level) Plan Package S1.08.A - Josephine - 100% Design S1.08.A - Josephine - Roadway Geometry Check S1.08.A - Josephine - Final Geotechnical Report S1.08.A - Josephine - Superstructure Design S1.08.A - Josephine - Substructure Design S1.08.A - Josephine - Foundation Design	3 0 4 0 14 1 77 77 3 10 25 20	0 4 0 14 1 77 77 3 10 25 20 20	28-Aug-18 21-Sep-18 28-Aug-18 28-Aug-18 28-Aug-18 28-Aug-18 31-Aug-18 31-Aug-18	27-Aug-18 31-Aug-18 31-Aug-18 21-Sep-18 21-Sep-18 17-Dec-18 17-Dec-18 30-Aug-18 11-Sep-18 05-Oct-18 28-Sep-18 28-Sep-18	83 83 83 83 83 137 137 57 70 57 62 62			S1.08.A S1.08.A S1.08.A S1.08. S1.08.A S1.08.A S1.08.A S1.08.A S1.08.A S1.08.A	Josephin Josephin Josephin Josephin Josephin Josephin Josepha Josephin Josephin Josephin Josephin Josephin Josephin Josephin	e - Prelin ne - CJV ne - Subm irle - Con irle - Con ne - Roac ne - Fina nine - Sut nine - Sut	ninary (Docum nit Preli DT Rev niment F 100% way G I Geote perstructu indation	ent Processin ninary (30% l iew - 30% Resolution Me Design Design ture Design Design	g Leivel) Pla eting (Op eting to	in Packaç		DOT.				
\$1.10A-2050 \$1.10A-2060 \$1.10A-2070 \$1.10A-2080 \$1.10A-2090 \$1.10A-2100 \$1.10A-3000 \$1.10A-3010 \$1.10A-3020 \$1.10A-3030 \$1.10A-3040 \$1.10A-3050 \$1.10A-3060	S1.08.A - Josephine - Finalize S1.08.A - Josephine - Preliminary (30% Level)Plan Package Submittal S1.08.A - Josephine - CJV Document Processing S1.08.A - Josephine - Submit Preliminary (30% Level)Plan Package to CDOT S1.08.A - Josephine - CDOT Review - 30% S1.08.A - Josephine - Comment Resolution Meeting (Optional) Irreet over I70 - Final (100% Level) Plan Package S1.08.A - Josephine - 100% Design S1.08.A - Josephine - Roadway Geometry Check S1.08.A - Josephine - Final Geotechnical Report S1.08.A - Josephine - Superstructure Design S1.08.A - Josephine - Substructure Design S1.08.A - Josephine - Foundation Design S1.08.A - Josephine - Drawing Production (CADD)	3 0 4 0 14 1 77 77 3 10 25 20 20	0 4 0 14 1 77 77 3 10 25 20 20	28-Aug-18 04-Sep-18 21-Sep-18 28-Aug-18 28-Aug-18 28-Aug-18 31-Aug-18 31-Aug-18	27-Aug-18 31-Aug-18 31-Aug-18 21-Sep-18 21-Sep-18 17-Dec-18 17-Dec-18 30-Aug-18 11-Sep-18 05-Oct-18 28-Sep-18 05-Oct-18	83 83 83 83 83 83 137 137 57 70 57 62 62 62			S1 08.A S1 08.A S1 08. S1 08. S1 08. S1 08. S1 08. S1 08. S1 08. S1 08. S1 08. S1 08.	Josephin Josephin Josephin Josephin Josephin Josephin Josephin Josephin Josephin Josephin Josephin Josephin Josephin Josephin	e - Prelin ne - CJV ne - Subm irle - COM irle - Con ne - Roac ne - Fina nine - Sub irle - Sub irle - Fo irle - Dre	Documinit Prelicont Prelic	ent Processing invary (30% Invary (30% Resolution Me Design ture Design Design (CA)	g Level) Pla Jeting (Op sk: tt	in Packaç		;D.OT				
\$1.10A-2050 \$1.10A-2060 \$1.10A-2070 \$1.10A-2080 \$1.10A-2090 \$1.10A-2100 \$1.10A-3000 \$1.10A-3010 \$1.10A-3020 \$1.10A-3030 \$1.10A-3040 \$1.10A-3050 \$1.10A-3060 \$1.10A-3070	S1.08.A - Josephine - Finalize S1.08.A - Josephine - Preliminary (30% Level)Plan Package Submittal S1.08.A - Josephine - CJV Document Processing S1.08.A - Josephine - Submit Preliminary (30% Level)Plan Package to CDOT S1.08.A - Josephine - CDOT Review - 30% S1.08.A - Josephine - Comment Resolution Meeting (Optional) Irrect over I70 - Final (100% Level) Plan Package S1.08.A - Josephine - 100% Design S1.08.A - Josephine - Roadway Geometry Check S1.08.A - Josephine - Final Geotechnical Report S1.08.A - Josephine - Superstructure Design S1.08.A - Josephine - Substructure Design S1.08.A - Josephine - Foundation Design S1.08.A - Josephine - Drawing Production (CADD) S1.08.A - Josephine - Internal 60% Design Package	3 0 4 0 14 1 77 77 3 10 25 20 20 0	0 4 0 14 1 77 77 3 10 25 20 20 20	28-Aug-18 21-Sep-18 28-Aug-18 28-Aug-18 28-Aug-18 31-Aug-18 31-Aug-18 31-Aug-18 10-Sep-18	27-Aug-18 31-Aug-18 31-Aug-18 21-Sep-18 21-Sep-18 17-Dec-18 17-Dec-18 30-Aug-18 11-Sep-18 05-Oct-18 28-Sep-18 05-Oct-18 05-Oct-18	83 83 83 83 83 83 137 137 57 70 57 62 62 62 57			S1.08.A S1.08.A S1.08.S S1.08.S S1.08.A S1.08.A S1.08.S S1.08.A S1.08.S S1.08.S S1.08.S S1.08.S S1.08.S S1.08.S	Josephin Josephin	e - Prelin ne - CJV ne - Subm irle - COM irle - Com ne - Roar ne - Fina nine - Sub nine - Fol nine - Dre nine - Inte	Documnit Preliment F 100% Way G I Geote Derstructundation wing P ernal 60	ent Processing invary (30% liew - 30% Resolution Me Design ture Design Design (C/) Design Ramon (C/) Design Ramon (C/) Design Ramon Ramon Ramon (C/) Design Ramon	g Level) Pla Jeting (Of Jeting (O	in Packaç		DOT.				
\$1.10A-2050 \$1.10A-2060 \$1.10A-2070 \$1.10A-2080 \$1.10A-2090 \$1.10A-2100 \$1.10A-3000 \$1.10A-3010 \$1.10A-3020 \$1.10A-3030 \$1.10A-3040 \$1.10A-3050 \$1.10A-3060 \$1.10A-3070 \$1.10A-3080	S1.08.A - Josephine - Finalize S1.08.A - Josephine - Preliminary (30% Level)Plan Package Submittal S1.08.A - Josephine - CJV Document Processing S1.08.A - Josephine - Submit Preliminary (30% Level)Plan Package to CDOT S1.08.A - Josephine - CDOT Review - 30% S1.08.A - Josephine - Comment Resolution Meeting (Optional) Irrect over I70 - Final (100% Level) Plan Package S1.08.A - Josephine - 100% Design S1.08.A - Josephine - Roadway Geometry Check S1.08.A - Josephine - Final Geotechnical Report S1.08.A - Josephine - Superstructure Design S1.08.A - Josephine - Substructure Design S1.08.A - Josephine - Foundation Design S1.08.A - Josephine - Drawing Production (CADD) S1.08.A - Josephine - Internal 60% Design Package S1.08.A - Josephine - Internal 60% Design Package	3 0 4 0 14 1 77 77 3 10 25 20 20 20 0	0 4 0 14 1 77 77 3 10 25 20 20 0 10	28-Aug-18 21-Sep-18 28-Aug-18 28-Aug-18 28-Aug-18 31-Aug-18 31-Aug-18 31-Aug-18 10-Sep-18	27-Aug-18 31-Aug-18 31-Aug-18 21-Sep-18 21-Sep-18 17-Dec-18 17-Dec-18 30-Aug-18 11-Sep-18 05-Oct-18 28-Sep-18 05-Oct-18 05-Oct-18 19-Oct-18	83 83 83 83 83 83 137 137 57 70 57 62 62 57 57			S1.08.A S1.08.A S1.08.S S1.08.S S1.08.A S1.08.S S1.08.A S1.08.B S1.08.	Josephin Jos	e - Prelin ne - CJV ne - Subm irle - Con irle - Con ne - Roar ne - Fina nine - Sub irle - Fol nine - In irle - In	Documit Preliment F 100% Way G Geote Derstructundation wing P rnal 60 depend	ent Processing invariant (30% linew - 30% Resolution Me Design ture Design Design (C/% Design Raent Design Cl	g Letvel) Pla Jeting (Of Jeting (in Packaç		IDIOTT				
\$1.10A-2050 \$1.10A-2060 \$1.10A-2070 \$1.10A-2080 \$1.10A-2090 \$1.10A-2100 \$1.10A-3000 \$1.10A-3010 \$1.10A-3020 \$1.10A-3030 \$1.10A-3050 \$1.10A-3050 \$1.10A-3070 \$1.10A-3080 \$1.10A-3090	S1.08.A - Josephine - Finalize S1.08.A - Josephine - Preliminary (30% Level)Plan Package Submittal S1.08.A - Josephine - CJV Document Processing S1.08.A - Josephine - Submit Preliminary (30% Level)Plan Package to CDOT S1.08.A - Josephine - CDOT Review - 30% S1.08.A - Josephine - Comment Resolution Meeting (Optional) Irrect over I70 - Final (100% Level) Plan Package S1.08.A - Josephine - 100% Design S1.08.A - Josephine - Roadway Geometry Check S1.08.A - Josephine - Final Geotechnical Report S1.08.A - Josephine - Superstructure Design S1.08.A - Josephine - Substructure Design S1.08.A - Josephine - Foundation Design S1.08.A - Josephine - Foundation Design S1.08.A - Josephine - Internal 60% Design Package S1.08.A - Josephine - Internal 60% Design Package S1.08.A - Josephine - Independent Design Check S1.08.A - Josephine - Drawing Revisions (CADD)	3 0 4 0 14 1 77 77 3 10 25 20 20 20 0 10 15	0 4 0 14 1 77 77 3 10 25 20 20 20 0 10 15	28-Aug-18 21-Sep-18 28-Aug-18 28-Aug-18 28-Aug-18 31-Aug-18 31-Aug-18 31-Aug-18 08-Oct-18 09-Oct-18	27-Aug-18 31-Aug-18 31-Aug-18 21-Sep-18 21-Sep-18 17-Dec-18 17-Dec-18 30-Aug-18 11-Sep-18 05-Oct-18 28-Sep-18 05-Oct-18 05-Oct-18 19-Oct-18 19-Oct-18	83 83 83 83 83 83 137 137 57 70 57 62 62 62 57			S1.08.A S1.08.A S1.08.A S1.08.S S1.08.A S1.08.B S1.08.	Josephin Jos	e - Prelin ne - CJV ne - Subm irle - Con irle - Con ne - Roac ne - Fra nine - Sub nine - Sub nine - Inte nine - Inte	Documit Preliment F 100% Way G Geote Derstructund atjournal (60 depender a wing P rawing P	ent Processing in any (30% I allow 130% Resolution Me Design To Design To Design To Design To Design To Design To Design To Revisions (CARE visions (CARE vi	g Letvel) Pla Jeting (Of Jeting (in Packaç		DOT.				
S1.10A-2050 S1.10A-2060 S1.10A-2070 S1.10A-2080 S1.10A-2090 S1.10A-2100 S1.10A-3000 S1.10A-3010 S1.10A-3030 S1.10A-3040 S1.10A-3050 S1.10A-3060 S1.10A-3070 S1.10A-3080 S1.10A-3090 S1.10A-3090 S1.10A-3100	S1.08.A - Josephine - Finalize S1.08.A - Josephine - Preliminary (30% Level)Plan Package Submittal S1.08.A - Josephine - CJV Document Processing S1.08.A - Josephine - Submit Preliminary (30% Level)Plan Package to CDOT S1.08.A - Josephine - CDOT Review - 30% S1.08.A - Josephine - Comment Resolution Meeting (Optional) Irreet over I70 - Final (100% Level) Plan Package S1.08.A - Josephine - 100% Design S1.08.A - Josephine - Roadway Geometry Check S1.08.A - Josephine - Final Geotechnical Report S1.08.A - Josephine - Superstructure Design S1.08.A - Josephine - Substructure Design S1.08.A - Josephine - Foundation Design S1.08.A - Josephine - Drawing Production (CADD) S1.08.A - Josephine - Internal 60% Design Package S1.08.A - Josephine - Independent Design Check S1.08.A - Josephine - Drawing Revisions (CADD) S1.08.A - Josephine - Drawing Revisions (CADD)	3 0 4 0 14 1 77 77 3 10 25 20 20 20 0 10 15 15	0 4 0 14 1 77 77 3 10 25 20 20 0 10 15 15	28-Aug-18 21-Sep-18 28-Aug-18 28-Aug-18 28-Aug-18 31-Aug-18 31-Aug-18 31-Aug-18 10-Sep-18 08-Oct-18 09-Oct-18	27-Aug-18 31-Aug-18 31-Aug-18 21-Sep-18 21-Sep-18 17-Dec-18 17-Dec-18 30-Aug-18 11-Sep-18 05-Oct-18 28-Sep-18 05-Oct-18 05-Oct-18 19-Oct-18	83 83 83 83 83 83 137 137 57 70 57 62 62 62 57 57			S1.08.A S1.08.A S1.08.A S1.08.S S1.08.A S1.08.B S1.08.	Josephin Jos	e - Prelin ne - CJV ne - Subm irle - Con irle - Con ne - Roac ne - Frina nine - Sub nine - Sub nine - Inte obine - Do	ninary (Documnit Preliment F 100% Way G I Geote Dernal 60 Depend rawing P esign R	ent Processing in any (30% liew - 30% Resolution Me Design ture Design Design Control Procession (C/% Design Control Procession	g Letvel) Pla Jeting (Of Jeting (in Packaç		DOT				
\$1.10A-2050 \$1.10A-2060 \$1.10A-2070 \$1.10A-2080 \$1.10A-2090 \$1.10A-2100 \$1.10A-3000 \$1.10A-3010 \$1.10A-3020 \$1.10A-3030 \$1.10A-3050 \$1.10A-3050 \$1.10A-3070 \$1.10A-3080 \$1.10A-3090	S1.08.A - Josephine - Finalize S1.08.A - Josephine - Preliminary (30% Level)Plan Package Submittal S1.08.A - Josephine - CJV Document Processing S1.08.A - Josephine - Submit Preliminary (30% Level)Plan Package to CDOT S1.08.A - Josephine - CDOT Review - 30% S1.08.A - Josephine - Comment Resolution Meeting (Optional) Irrect over I70 - Final (100% Level) Plan Package S1.08.A - Josephine - 100% Design S1.08.A - Josephine - Roadway Geometry Check S1.08.A - Josephine - Final Geotechnical Report S1.08.A - Josephine - Superstructure Design S1.08.A - Josephine - Substructure Design S1.08.A - Josephine - Foundation Design S1.08.A - Josephine - Foundation Design S1.08.A - Josephine - Internal 60% Design Package S1.08.A - Josephine - Internal 60% Design Package S1.08.A - Josephine - Independent Design Check S1.08.A - Josephine - Drawing Revisions (CADD)	3 0 4 0 14 1 77 77 3 10 25 20 20 20 0 10 15	0 4 0 14 1 77 77 3 10 25 20 20 20 0 10 15	28-Aug-18 21-Sep-18 28-Aug-18 28-Aug-18 28-Aug-18 31-Aug-18 31-Aug-18 31-Aug-18 08-Oct-18 09-Oct-18	27-Aug-18 31-Aug-18 31-Aug-18 21-Sep-18 21-Sep-18 17-Dec-18 17-Dec-18 30-Aug-18 11-Sep-18 05-Oct-18 28-Sep-18 05-Oct-18 29-Oct-18 29-Oct-18	83 83 83 83 83 83 137 137 57 70 57 62 62 57 57 57			S1.08.A S1.08.A S1.08.A S1.08.S S1.08.A S1.08.B S1.08.	Josephin Jos	e - Prelin ne - CJV: ne - Subm irle - Con irle - Con ne - Roac ne - Frina nine - Sub nine - Sub nine - Inte obline - Do obline - Sub	Documinit Prelimit Pr	ent Processing in any (30% I allow 130% Resolution Me Design To Design To Design To Design To Design To Design To Design To Revisions (CARE visions (CARE vi	g Letvel) Pla Jeting (Op Jeting (Op Jeting Jeting Jeting Jeting	in Packaç		DOT				
\$1.10A-2050 \$1.10A-2060 \$1.10A-2070 \$1.10A-2080 \$1.10A-2080 \$1.10A-2100 \$1.10A-3000 \$1.10A-3010 \$1.10A-3020 \$1.10A-3030 \$1.10A-3050 \$1.10A-3060 \$1.10A-3070 \$1.10A-3080 \$1.10A-3090 \$1.10A-3100 \$1.10A-3100 \$1.10A-3110	S1.08.A - Josephine - Finalize S1.08.A - Josephine - Preliminary (30% Level)Plan Package Submittal S1.08.A - Josephine - CJV Document Processing S1.08.A - Josephine - Submit Preliminary (30% Level)Plan Package to CDOT S1.08.A - Josephine - CDOT Review - 30% S1.08.A - Josephine - Comment Resolution Meeting (Optional) Irrect over I70 - Final (100% Level) Plan Package S1.08.A - Josephine - 100% Design S1.08.A - Josephine - Roadway Geometry Check S1.08.A - Josephine - Final Geotechnical Report S1.08.A - Josephine - Superstructure Design S1.08.A - Josephine - Substructure Design S1.08.A - Josephine - Foundation Design S1.08.A - Josephine - Drawing Production (CADD) S1.08.A - Josephine - Internal 60% Design Package S1.08.A - Josephine - Independent Design Check S1.08.A - Josephine - Drawing Revisions (CADD) S1.08.A - Josephine - Drawing Revisions (CADD) S1.08.A - Josephine - Design Revisions	3 0 4 0 14 1 77 77 3 10 25 20 20 20 0 10 15 15	0 4 0 14 1 77 77 3 10 25 20 20 0 10 15 15	28-Aug-18 21-Sep-18 21-Sep-18 28-Aug-18 28-Aug-18 28-Aug-18 31-Aug-18 31-Aug-18 31-Aug-18 08-Oct-18 09-Oct-18 16-Oct-18	27-Aug-18 31-Aug-18 31-Aug-18 21-Sep-18 21-Sep-18 17-Dec-18 17-Dec-18 30-Aug-18 11-Sep-18 05-Oct-18 28-Sep-18 05-Oct-18 29-Oct-18 29-Oct-18 29-Oct-18 29-Oct-18	83 83 83 83 83 83 83 137 137 57 70 57 62 62 62 57 57 57 57 57			S1.08.A S1.08.A S1.08.A S1.08.S S1.08.A S1.08.S S1.08.A S1.08.A S1.08.B S1.08.	Josephin Jos	e - Prelinine - CJV ne - Submirle - CDX irle - Con sephine - Roac ne - Fina nine - Fo, nine - Fo, nine - Inte ni	Documinit Preliment F 100% Way G 100% Way G 10 sette of the control of the con	ent Processing in any (30% liew - 30% Resolution Me Design re Design re Design re Design re Design Re visions (C/evisions rovisions Resolution N	g Letvel) Pla leting (Of kk kt tt ADD) dkage acck ADD)	in Packaç		DOT				
\$1.10A-2050 \$1.10A-2060 \$1.10A-2070 \$1.10A-2080 \$1.10A-2080 \$1.10A-2100 \$1.10A-3100 \$1.10A-3000 \$1.10A-3020 \$1.10A-3030 \$1.10A-3040 \$1.10A-3050 \$1.10A-3060 \$1.10A-3080 \$1.10A-3090 \$1.10A-3100 \$1.10A-3110 \$1.10A-3120	S1.08.A - Josephine - Finalize S1.08.A - Josephine - Preliminary (30% Level)Plan Package Submittal S1.08.A - Josephine - CJV Document Processing S1.08.A - Josephine - Submit Preliminary (30% Level)Plan Package to CDOT S1.08.A - Josephine - CDOT Review - 30% S1.08.A - Josephine - Comment Resolution Meeting (Optional) Irrect over I70 - Final (100% Level) Plan Package S1.08.A - Josephine - 100% Design S1.08.A - Josephine - Roadway Geometry Check S1.08.A - Josephine - Final Geotechnical Report S1.08.A - Josephine - Superstructure Design S1.08.A - Josephine - Substructure Design S1.08.A - Josephine - Foundation Design S1.08.A - Josephine - Drawing Production (CADD) S1.08.A - Josephine - Internal 60% Design Package S1.08.A - Josephine - Independent Design Check S1.08.A - Josephine - Drawing Revisions (CADD) S1.08.A - Josephine - Drawing Revisions (CADD) S1.08.A - Josephine - Design Revisions S1.08.A - Josephine - Special Provisions S1.08.A - Josephine - Comment Resolution Meeting	3 0 4 0 14 1 1 77 77 3 10 25 20 20 20 10 15 15 10 1	0 4 0 14 1 77 77 3 10 25 20 20 20 0 10 15 15 10	28-Aug-18 21-Sep-18 21-Sep-18 28-Aug-18 28-Aug-18 28-Aug-18 31-Aug-18 31-Aug-18 31-Aug-18 08-Oct-18 09-Oct-18 09-Oct-18 16-Oct-18 22-Oct-18	27-Aug-18 31-Aug-18 31-Aug-18 21-Sep-18 21-Sep-18 17-Dec-18 17-Dec-18 30-Aug-18 11-Sep-18 05-Oct-18 28-Sep-18 05-Oct-18 29-Oct-18 29-Oct-18 29-Oct-18 29-Oct-18 29-Oct-18	83 83 83 83 83 83 83 137 137 57 70 57 62 62 62 57 57 57 57 57 57			S1.08.A S1.08.B S1.08.	Josephin Jos	e - Preline - CJV: le - Subm irle - CDX irle - Con sephine - Con ne - Foac ne - Fra nine - Subm irine - Fo nine - Int orine - Int orine - Int orine - Co orine - Co orine - Co	Documinit Preliment Preliment F 100% 100% 100% 100% 100cte 10cte 1	ent Processing in any (30% I allow in any (30% I allow in any (30% I allow in any in a	g Letvel) Pla leting (Of kk kt tt ADD) dkage acck ADD)	in Packaç		DOT				
\$1.10A-2050 \$1.10A-2060 \$1.10A-2060 \$1.10A-2070 \$1.10A-2080 \$1.10A-2090 \$1.10A-2100 \$1.10A-3000 \$1.10A-3000 \$1.10A-3020 \$1.10A-3030 \$1.10A-3040 \$1.10A-3050 \$1.10A-3050 \$1.10A-3060 \$1.10A-3070 \$1.10A-3080 \$1.10A-3090 \$1.10A-3100 \$1.10A-3110 \$1.10A-3120 \$1.10A-3130	S1.08.A - Josephine - Finalize S1.08.A - Josephine - Preliminary (30% Level)Plan Package Submittal S1.08.A - Josephine - CJV Document Processing S1.08.A - Josephine - Submit Preliminary (30% Level)Plan Package to CDOT S1.08.A - Josephine - CDOT Review - 30% S1.08.A - Josephine - Comment Resolution Meeting (Optional) Irrect over I70 - Final (100% Level) Plan Package S1.08.A - Josephine - 100% Design S1.08.A - Josephine - Roadway Geometry Check S1.08.A - Josephine - Final Geotechnical Report S1.08.A - Josephine - Superstructure Design S1.08.A - Josephine - Substructure Design S1.08.A - Josephine - Foundation Design S1.08.A - Josephine - Drawing Production (CADD) S1.08.A - Josephine - Internal 60% Design Package S1.08.A - Josephine - Independent Design Check S1.08.A - Josephine - Drawing Revisions (CADD) S1.08.A - Josephine - Drawing Revisions (CADD) S1.08.A - Josephine - Design Revisions S1.08.A - Josephine - Special Provisions S1.08.A - Josephine - Comment Resolution Meeting S1.08.A - Josephine - Final Bridge Drainage Memo	3 0 4 0 14 1 1 77 77 3 10 25 20 20 20 10 15 15 10 1 3	0 4 0 14 1 77 77 3 10 25 20 20 0 10 15 15 10 1 3	28-Aug-18 21-Sep-18 21-Sep-18 28-Aug-18 28-Aug-18 28-Aug-18 31-Aug-18 31-Aug-18 31-Aug-18 08-Oct-18 09-Oct-18 09-Oct-18 16-Oct-18 22-Oct-18 25-Oct-18	27-Aug-18 31-Aug-18 31-Aug-18 21-Sep-18 21-Sep-18 17-Dec-18 17-Dec-18 30-Aug-18 11-Sep-18 05-Oct-18 28-Sep-18 05-Oct-18 29-Oct-18 29-Oct-18 29-Oct-18 29-Oct-18 29-Oct-18 29-Oct-18 29-Oct-18	83 83 83 83 83 83 83 137 137 57 70 57 62 62 57 57 57 57 57 57 57 57			S1.08.A S1.08.B S1.08.	Josephin Jos	e - Prelinie - CJV: ne - Subm irle - COM irle - Com sephine - Roac ne - Fra nine - Subm irine - Fot nine - Int ohine - Do hine - Subm ohine - Subm ohine - Co ohine - C	Documinit Preliment Preliment F 100% Way G 1 G sote oerstructund afor wing Pernal 60 depender wing Pernal 60 depender awing ent Processing inwary (30% I allow is 30% Resolution Me Design in Design in Design in Design in Design in Design in Design in Revisions (Crevisions in Resolution Me Drainage	g Letvel) Pla Jeting (Of Jeting (Of Jeck ADD): Jecting Memo:	in Packaç		DOT					

Actual Work

◆ Milestone

Page 71 of 399 TASK filter: All Activities





	Activity Name	Orgl Dur	Rem Dur	Start	Finish	Total Float 2017		2018 2019 2020 2021 2022 2023
S1.10A-3180	S1.08.A - Josephine - Final Design	4	4	13-Nov-18	16-Nov-18	57		I \$1.08.A Jusephine Final Design
S1.10A-3190	S1.08.A - Josephine - Submit Final (100% Level) Plan Package to CJV	0	0		16-Nov-18	57		♦ \$1.08.A - Josephine - Submit Final (100% Level) Plan Package to CJV
_								
■ S1.10A-3200	S1.08.A - Josephine - CJV Document Processing	3	3	19-Nov-18	21-Nov-18	57		S1.08.A - Josephine: - CJV Document Processing
S1.10A-3210	S1.08.A - Josephine - Submit Final (100% Level) Plan Package to CDOT	0	0		21-Nov-18	57		♦ S1.08.A -Josephirie - Submit Final (100% Level) Plan Package to CDOT
■ S1.10A-3220	S1.08.A - Josephine - CDOT Review - 100%	15	15	26-Nov-18	14-Dec-18	137		S1.08.A - Josephine - CDOT Review - 100%
S1.10A-3230	S1.08.A - Josephine - Comment Resolution Meeting (Mandatory)	1	1	17-Dec-18	17-Dec-18	137		I S1.08.A - Josephine - Comment Resolution Meeting (Mandatory)
31.10A-3230	31.00.A-wseptime - Comment nesolution weeting (wartdatory)	'	'	17-060-10	17-Dec-18	137		1. 3. O.A Assprine - Comment nesolution weeting (Mandatory)
S1 10 A - Josephine	e Street over I70 - Release for Construction (RFC)	53	53	11-Dec-18	25-Feb-19	137		
■ S1.10A-4000	S1.08.A - Josephine - Release for Construction (RFC)	53	53	11-Dec-18	25-Feb-19	137		S1.08.A-Josephine - Release for Construction (RFC)
S1.10A-4010	S1.08.A - Josephine - Design / Drawings Revisions	10	10	11-Dec-18	24-Dec-18	137		□ S1.08.A-Josephine; - Design/D rawings Revisions
						137		
S1.10A-4020	S1.08.A - Josephine - Update Speda I Provisions	5	5	18-Dec-18	24-Dec-18			III St 08.A-Josephine - Update Special Provisions
S1.10A-4030	S1.08.A - Josephine - RFC Documents	3	3	26-Dec-18	28-Dec-18	137		S1:08:A-JosephineRFC Documents
S1.10A-4060	S1.08.A - Josephine - QC / CJV / Interdiscipline	5	5	31-Dec-18	07-Jan-19	137		1 S1:08:A-Josephine - QC//CJV/Interdiscipline
S1.10A-4070	S1.08.A - Josephine - Finalize RFC Package	9	9	08-Jan-19	18-Jan-19	137		III S1.08.A ∹Josephine - Finalize RFC Package
S1.10A-4080	S1.08.A - Josephine - Release for Construction (RFC) Submittal to CJV	0	0		18-Jan-19	137		♦ S1.08.A-Josephine: Release for Construction (RFC) Submittal to CJV
S1.10A-4090	S1.08.A - Josephine - CJV Document Processing	5	5	21-Jan-19	25-Jan-19	137		I S1.08.A Josephine: CJV Document Processing
S1.10A-4100	S1.08.A - Josephine - Release for Construction (RFC) Submittal to CDOT	0	0		25-Jan-19	137		♦ Sti.08.A÷Josephine: Release for Construction (RFC) Submittal to CDOT
	, ,							
■ S1.10A-4110	S1.08.A - Josephine - CDOT Review - RFC	15	15	28-Jan-19	15-Feb-19	137		☐ S1.08.A - Josephine - CDOT Review - RFC
S1.10A-4120	S1.08.A - Josephine - Comment Resolution Meeting	1	1	18-Feb-19	18-Feb-19	137		S1.08.A - Josep Hine - Comment Resolution Meeting
S1.10A-4130	S1.08.A - Josephine - Acceptance	0	0	10 1 00 10	18-Feb-19	137		♦ S1.08.A - Josephine - Acceptance
S1.10A-4140	S1.08.A - Josephine - Final	5	5	19-Feb-19	25-Feb-19	137		It S1.08.A - Josephine - Final
	·	0		19-1 60-19				
S1.10A-4150	S1.08.A - Josephine - RFC Documents to Field	-	0	10.1.10	25-Feb-19	137		
S1.17.A - E-17-AFD Co		174	174	18-Apr-18	24-Dec-18	153		
	Blvd over I70 - Structural Concept Reports / Plans	44	44	07-May-18		109		
S1.17A-1000	S1.17.A - Cobrado - Structural Concept Reports / Plans	44	44	07-May-18	09-Jul-18	109		S1:17:A-Cobrado-Structural Concept Reports/Plans
S1.17A-1010	S1.17.A - Colorado - Roadway Alignment / Profile	2	2	07-May-18	08-May-18	100		\$1,17,A- Colorado - Roadway:Alignment/ Profile
S1.17A-1020	S1.17.A - Colorado - Preliminary Ge otechnical Report	5	5	07-May-18	11-May-18	110		I S1.17.A-Cobrado + Preliminary Geotechnical Report
S1.17A-1030	S1.17.A - Colorado - Conceptual De sign / Layout	10	10	07-May-18	18-May-18	100		II S1.17.A - Colorado - Coriceptual Design / Layout
■ S1.17A-1040	S1.17.A - Colorado - Concept Report	5	5	21-May-18	25-May-18	100		I S1.17.A-Coʻbrado -Concept:Report
S1.17A-1050	S1.17.A - Colorado - Concept Plans	5	5	-	25-May-18	100		I S1.17.A+ Colbrado - Concept Plans
S1.17A-1060	S1.17.A - Cobrado - Prepare Concept Package	2	2	29-May-18		100		(S1.17.A - Colorado - Prepare Concept Package
S1.17A-1000	S1.17.A - Cobrado - Trepare Concept rackage	5	5	31-May-18	06-Jun-18	100		S1,17.A-Cobrado - QC/CJV/Interdiscipline
	·		_	-				
S1.17A-1100	S1.17.A - Colorado - Finalize Structural Concept Reports / Plans	3	3	07-Jun-18	11-Jun-18	100		11: S1.17:A -: Colorado - Finalize: Structural: Concept Reports: / Plans
S1.17A-1110	S1.17.A - Colorado - Submit Structural Concept Reports and Plans to CJV	0	0		11-Jun-18	100	++++++	◆ S1.17.A - Colorado - Submit Structural Concept Reports and Plans to CJV
3 3, 1113	on the contract canada and consequent of the contract of the c				11 0011 10			
S1.17A-1120	S1.17.A - Colorado - CJV Document Processing	4	4	12-Jun-18	15-Jun-18	109		II: S1.17.A - Coloradio - C.J.V. Document Processing
S1.17A-1130	S1.17.A - Colorado - Submit Structural Concept Reports and Plans to CDOT	,	0	12 0011 10	15-Jun-18	109		
31.17A-1130	51.17.A - Cobiado - Subiliil Structural Cortegit reports and Trans to ODO I	0	0		13-3011-16	109		◆ ST.17.A - Goldrado - Submit Structural Concept Heports and Mans to GUOT
■ S1.17A-1140	S1.17.A - Colorado - C DOT Review - Structural Concept	15	15	10 lun 10	09-Jul-18	100		S1/.17/A'- Colorado - CDOT Réview - Structural Concept
	·			18-Jun-18		109		
S1.17A-1150	S1.17.A - Colorado - Comment Resolution Meeting (Optional)	1	1	09-Jul-18	09-Jul-18	109		I S1, 17, A-Cobrado-Comment Resolution Meeting (Optional)
C1 17 A - Coloredo	Plyd cycr 170 Proliminory (200/ Loyal) Plan Bookers	61	-61	19 Apr 19	12 14 10	191		
	Blvd over I70 - Preliminary (30% Level) Plan Package	61	61	18-Apr-18	13-Jul-18	121		04.47.8 (0-1
S1.17A-2000	S1.17.A - Colorado - 30% Design	61	61	18-Apr-18	13-Jul-18	121		\$1.17;A-Colorado - 30% Design
S1.17A-2010	S1.17.A - Cobrado - Preliminary 30% Plan Package	30	30	18-Apr-18	30-May-18	126		S1:17.A- Colorado - Preliminary 30% Plan Package:
S1.17A-2020	S1.17.A - Colorado - QC / CJV / Interdiscipline	5	5	31-May-18	06-Jun-18	126		II S1:17:A:- Cobrado - QC / CJV:/Interdiscipline
S1.17A-2050	S1.17.A - Cobrado - Finalize	3	3	07-Jun-18	11-Jun-18	126		1 S1.17,A - Colorado - Finalize
S1.17A-2060	S1.17.A - Colorado - Preliminary (30% Level)Plan Package Submittal	0	0		11-Jun-18	126		🔷 \$1.17,4 - Colorado - Preliminary (30% Level) Plan Packlage Submittal
S1.17A-2070	S1.17.A - Colorado - CJV Document Processing	4	4	12-Jun-18	15-Jun-18	126		II S1.17.A - Colorado - C.M Document Processing
S1.17A-2080	S1.17.A - Cobrado - Submit Preliminary (30% Level) Plan Package to CDOT	0	0		22-Jun-18	121		🔷 S1.17.Α- Colbrado- Submit Pretiminary (30% Level) Plan Package to CDOT
_								
■ S1.17A-2090	S1.17.A - Cobrado - CDOT Review - 30%	14	14	25-Jun-18	13-Jul-18	121		□ S1,17,A-,Qolorado + CDOT Review -30%
S1.17A-2100	S1.17.A - Colorado - Comment Resolution Meeting (Optional)	1	1	13-Jul-18	13-Jul-18	121		S1.17;A-Colorado + Comment Resplution Meeting (Optional)
	35							
S1.17.A - Colorado	Blvd over I70 - Final (100% Level) Plan Package	88	88	12-Jun-18	15-Oct-18	153		
S1.17A-3000	S1.17.A - Cobrado - 100% Design	88	88	12-Jun-18	15-Oct-18	153		: S1:.17.A - Colbrad b ⊦ 100% Design
S1.17A-3010	S1.17.A - Colorado - Roadway Geometry Check	3	3	12-Jun-18	14-Jun-18	100		I S1.17.A - Colorado - Roadway Geometry Check
S1.17A-3010	·	10						
31.1/A-3020	S1.17.A - Colorado - Final Geotechnical Report	10	10	12-Jun-18	25-Jun-18	113	<u>::::::::</u>	II. S1.17.A - Çolorado - Final Geotechnical Report
ining Level of Effort	Remaining Work							
•	· ·	CEN	NTR/	AL 70				& ♥ Central 70
Level of Effort	Critical Remaining Work							
Work ◆	◆ Milestone		age 72 of			1		Front Range
		IACK	THEAT: All	ACTIVITION				

TASK filter: All Activities



	Activity Name	Orgl Dur	Rem Dur	Start	Finish	Total Float	2017		2018	8 2019 2020 2021 2022 2023 20
								11 11		<u> </u>
S1.17A-3030	·	25	25	15-Jun-18	20-Jul-18	100				S1.17.A Cobrado- Superstructure Design
S1.17A-3040		20	20	15-Jun-18	13-Jul-18	105				\$1.17:A'-:Colorado + \$ubstructure: Design
■ S1.17A-3050		20	20	15-Jun-18	13-Jul-18	105				S1.17.A-Colorado+Foundation Design
■ S1.17A-3060		20	20	22-Jun-18	20-Jul-18	100				S1.17.A - Çolorado - Drawing Production (CADD)
<u></u> S1.17A-3070	0 S1.17.A - Colorado - Interna 160% Design Package	0	0		20-Jul-18	100				▶ S1.17.A - Colorado - Internal 60% Design Package
S1.17A-3080	S1.17.A - Colorado - Inde pendent Design Check	10	10	23-Jul-18	03-Aug-18	100		<u> </u>	<u> </u>	🗓 S1:17.A-Colorado-Inde pendent Design Check
■ S1.17A-3090	0 S1.17.A - Cobrado - Drawing Revisions (CADD)	15	15	24-Jul-18	13-Aug-18	100				🗎 \$1.17.A-Colorado - Drawing Revisions (CADD)
■ S1.17A-3100	0 S1.17.A - Colorado - Design Revisions	15	15	24-Jul-18	13-Aug-18	100				S1.17.A - Colorado - Design Revisions
■ S1.17A-3110	S1.17.A - Colorado - Special Provisions	10	10	31-Jul-18	13-Aug-18	100			11111	S1.17.A - Colorado - Special Provisions
■ S1.17A-3120	S1.17.A - Colorado - Comment Resolution Meeting	1	1	06-Aug-18	06-Aug-18	100			: : : : :	I S1:17:A-Cobrado-Comment Resolution Meeting
■ S1.17A-3130		3	3	09-Aug-18	13-Aug-18	105			1 1 1 1 1	II. \$1.17; A -: Colorado -: Final Bridge Drainage Memo:
S1.17A-3140		5	5	14-Aug-18	20-Aug-18	100		+	7 - T - F 7 - 1	II: S1.17.A - Colbrado - 100% Plan Package
S1.17A-3140		5	5			100				
	'	-		21-Aug-18	27-Aug-18					□ Sti.17.A-CobradoQC/CJV/Interdiscipline
S1.17A-3180	ŭ .	5	5	28-Aug-18	· · · · · · · · · · · · · · · · · · ·	100				□ S1.17.A-Cobrado-Final Design
■ S1.17A-3190	S1.17.A - Colorado - Submit Final (100% Level) Plan Package to CJV	0	0		04-Sep-18	100				. ♦ S1;17:A:-Colorado-Submit Final (100% Level) Plan Package;to CUV:
S1.17A-3200	9	5	5	05-Sep-18	11-Sep-18	100				1 \$1.17;A - Colorado - C.W. Document Processing
■ S1.17A-3210	S1.17.A - Colorado - Submit Final (100% Level) Plan Package to CDOT	0	0		21-Sep-18	100				♦ S1.17.A+Çobradol- Submit, Final (100% Level) Plan Papkage to:CDOT
■ S1.17A-3220	S1.17.A - Colorado - CDOT Review - 100%	15	15	24-Sep-18	12-Oct-18	153				□ \$1.17,A - Colorado - CDOT Review - 100%
S1.17A-3230	0 S1.17.A - Colorado - Comment Resolution Meeting (Mandatory)	1	1	15-Oct-18	15-Oct-18	153				II. S1.17.A - Colorad b - Comment Resolution Meeting (Mand atory):
							1111	11111	1111	: : : : : : : : : : : : : : : : : : :
S1.17.A - Colo	orado Blvd over I70 - Release for Construction (RFC)	53	53	09-Oct-18	24-Dec-18	153				
S1.17A-4000		53	53	09-Oct-18	24-Dec-18	153				S1.17.A- Cobrado - Release for Construction (RFC)
S1.17A-4010	,	10	10	09-Oct-18	22-Oct-18	153				□ S1.17.A - Cobrado- Design/Drawings Revisions
		5	_			153				: : : : : : : : : : : : : : : : : : :
S1.17A-4020		-	5	16-Oct-18	22-Oct-18					II. S1.17.A - Colorado - Update Special Provisions
■ S1.17A-4030		3	3	23-Oct-18	25-Oct-18	153				I S1.17.A + Colorado - RFC Documents
■ S1.17A-4060	0 S1.17.A - Colorado - QC / CJV / Interdiscipline	5	5	26-Oct-18	01-Nov-18	153				I :S1:17:A- Colorado - QC / CJV:/Interdiscipline
■ S1.17A-4070	0 S1.17.A - Colorado - Finalize RFC Package	9	9	02-Nov-18	14-Nov-18	153				🛮 S1.17.A - Colorado - Finalize RFC Package
■ S1.17A-4080	0 S1.17.A - Colorado - Release for Construction (RFC) Submittal to CJV	0	0		14-Nov-18	153	1111		11111	◆ \$1.17.4 - Colorado - Release for Construction (RFC) Submittal to CJV
							1111	11111		
■ S1.17A-4090	0 S1.17.A - Colorado - CJV Document Processing	5	5	15-Nov-18	21-Nov-18	153				I S1.17.A - Colorado - CJV Document Processing
S1.17A-4100	S1.17.A - Colorado - Release for Construction (RFC) Submittal to CDOT	0	0		21-Nov-18	153				◆ S1.17.A - Colorado - Release for Construction (RFC), Submittal to CDOT
■ S1.17A-4110	S1.17.A - Colorado - CDOT Review - RFC	15	15	26-Nov-18	14-Dec-18	153	111			□ S1.17.A - Colorado - CDO T Review - RFC
S1.17A-4120		1	1	17-Dec-18	17-Dec-18	153				I: S1.17.A - Colorado - Comment Resolution Meeting
	Ţ.	-	-	17-060-10				-		
S1.17A-4130	· ·	0	0	10.5	17-Dec-18	153				♦ S1.17.A - Colorado - Acceptánice
■ S1.17A-4140		5	5	18-Dec-18	24-Dec-18	153				II S1.17.A- Cobrado-Final
■ S1.17A-4150	0 S1.17.A - Colorado - RFC Documents to Field	0	0		24-Dec-18	153				♦ S1.17.A - Colorado - RFC Documents to Field
S1.01.A - E-17-AE	EU 170 WB over Brighton Blvd	152	152	24-Sep-18	29-Apr-19	92				
S1.01.A - I70 W	VB over Brighton Blvd - Structural Concept Reports / Plans	45	45	24-Sep-18	27-Nov-18	110				
S1.01A-1000	0 S1.01.A - Brighton WB - Structural Concept Reports / Plans	45	45	24-Sep-18	27-Nov-18	110				S1.01.A; Brighton WB; -Structural Concept Reports / Plans;
							1 1 1		1111	
■ S1.01A-1010	0 S1.01.A - Brighton WB - Roadway Alignment / Profile	2	2	24-Sep-18	25-Sep-18	92				I Sit.01.A - Brighton WB: -Roadway Alignment / Profile
S1.01A-1020	, ,	1	1	24-Sep-18	24-Sep-18	101				S1.01.A- Brighton WBGeotechnical Tech Memo
				24-Sep-18	05-Oct-18	92				
S1.01A-1030		10	10	· ·						S1:01 A- Brighton WB - Conceptual Design / Layout
S1.01A-1040	· ' '	5	5	08-Oct-18	12-Oct-18	92				I \$1.01,A - Brighton WB - Concept Report
■ S1.01A-1050		5	5	08-Oct-18	12-Oct-18	92				II S1,01,A-Brighton;WB+Concept Plans;
<u></u> S1.01A-1060	S1.01.A - Brighton WB - Pre pare Concept Package	2	2	15-Oct-18	16-Oct-18	92				:: I: S1.01.A - Brighton WB:- Prepare Concept Package
S1.01A-1090	0 S1.01.A - Brighton WB - QC / CJV / Interdiscipline	5	5	17-Oct-18	23-Oct-18	92				II S1.01.A - Brighton WB - QC / CUV / I'nterdiscipline
S1.01A-1100	S1.01.A - Brighton WB - Finalize Structural Concept Reports / Plans	3	3	24-Oct-18	26-Oct-18	92				Il S1.01.A - Brighton WB - Finalize Structural Concept Reports / Plans
S1.01A-1110	S1.01.A - Brighton WB - Submit Structural Concept Reports and Plans to CJV	0	0		26-Oct-18	92				◆ S1.01.A+ Brighton WB - Sub mit Structural Concept Reports and Plans to CJV
_ 5.15.11.110	2 2 2 2 2 2 2 2 2 2 2 2 2 2 2 2 2 2 2		_							
■ S1.01A-1120	S1.01.A - Brighton WB - CJV Document Processing	5	5	29-Oct-18	02-Nov-18	110	- 4 - 4 - 1-			I S1:01:A- Brighton WB -C.JV Document Processing
S1.01A-1120		0	0	25 00:10	02-Nov-18	110				◆ S1:01.A- Brighton WB -Submit Structural Concept Reports and Plans to CDOT
51.01A-1130	5 - 51.01.A- Dirigition was - Submit Structural Concept Reports and Plans to CDOT	0	0		02-INUV-10	110				. ▲ 'o'ro'r∨'- Þúðurbir λίτα - 'dorbinir artidarhigi Adribeht Liehni'g drih E kilg (β ΔΠΔ);
_ 04.048.4440	C4 04 A Brighton IMP ODOT Berieve Charles and Constant	45	45	0E N 10	07 No. 10	110				E C4 O4 A Describes MD ODOT Describes Observed Constant
■ S1.01A-1140	S1.01.A - Brighton WB - CDOT Review - Structural Concept	15	15	05-Nov-18	27-Nov-18	110				☐ S1.01.A - Brighton WB:-CDOT; Review - Structural Concept
		-	ļ .							
■ S1.01A-1150	S1.01.A - Brighton WB - Comment Resolution Meeting (Optional)	1	1	27-Nov-18	27-Nov-18	110				(S1.01.A - Brighton WB: -Comment Resolution Meeting (Optional);
	VB over Brighton Blvd - Preliminary (30% Level) Plan Package	43			21-Nov-18	102			; ; ; ; ; ; 	
S1.01A-2000	S1.01.A - Brighton WB - 30% Design	43	43	24-Sep-18	21-Nov-18	102		<u> </u>	<u> </u>	S1.01.A - Brighton WB:-30% Design;
							1			AA.
Remaining Level of Effort	Remaining Work	CEN	ITD/	AL 70						Ĉ ♥ Central 70
Actual Level of Effort	Critical Remaining Work	UEI'	4 I L	1L / U						
	Š	F	Page 73 of	399					Fro	ont Range
Actual Work •	◆ Milestone		(filter: All							obility Group
		17101		1011111100					IVIO	somy Group

Activity ID		Activity Name	Orgl Dur	Rem Dur	Start	Finish	Total Float 2017	2018	3 2019 2020 2021 2022 2023 2024
									;
	S1.01A-2010	S1.01.A - Brighton WB - Pre liminary 30% Plan Package	17	17	24-Sep-18	16-Oct-18	102		□ S1.01.A - Brighton WB - Prefiminary 30% Plan Package
	S1.01A-2020	S1.01.A - Brighton WB - QC / CJV / Interdiscipline	5	5	17-Oct-18	23-Oct-18	102		II S1.01.A ; Brighton WB;- QC /:CJV / Interdiscipline
	S1.01A-2050	S1.01.A - Brighton WB - Finalize	3	3	24-Oct-18	26-Oct-18	102		I S1.01.A+ Brighton WB-Finalize
	S1.01A-2060	S1.01.A - Brighton WB - Pre liminary (30% Level) Plan Package Submittal	0	0		26-Oct-18	102		♦ S1.01.A - Brìghton WB - Preliminary (30% Level) Plan Package Submittal
	■ S1.01A-2070	S1.01.A - Brighton WB - CJV Document Processing	5	5	29-Oct-18	02-Nov-18	102		IS1,01.A-Brighton WB-G√Document Procesang
	S1.01A-2080	S1.01.A - Brighton WB - Submit Preliminary (30% Level)Plan Package to CDOT	0	0		02-Nov-18	102		♦ S1,01.A- Brighton WB - Submit Preliminary (30% Level) Plan Package to ODOT
	■ S1.01A-2090	S1.01.A - Brighton WB - CDOT Review - 30%	13	13	05-Nov-18	21-Nov-18	102		☐ S1.01.A - Brighton WB - CDOT Review - 30%
	S1.01A-2100	S1.01.A - Brighton WB - Comment Resolution Meeting (Optional)	1	1	21-Nov-18	21-Nov-18	102		II. S1.01.A - Brighton WB - Comment Resolution Meeting (Optional)
	S1.01.A - I70 WB over	Brighton Blvd - Final (100% Level) Plan Package	77	77	29-Oct-18	18-Feb-19	97		
	S1.01A-3000	S1.01.A - Brighton WB - 100% Design	77	77	29-Oct-18	18-Feb-19	97		S1.01.A - Brighton WB:-100% Design
	S1.01A-3010	S1.01.A - Brighton WB - Roadway Geometry Check	3	3	29-Oct-18	31-Oct-18	92		S1:01.A- Brighton WB -R dadway Geo metry Check
	S1.01A-3020	S1.01.A - Brighton WB - Superstructure Design	25	25	01-Nov-18	07-Dec-18	92		S1:.01:A- Brighton WB - Superstructure Design
	S1.01A-3020	S1.01.A - Brighton WB - Substructure Design	20	20	01-Nov-18	30-Nov-18	97		S1:01.A- Brighton WB -Substructure Design
	S1.01A-3040	S1.01.A - Brighton WB - Substitutive Design	20	20	01-Nov-18	30-Nov-18	97		S1:01.A- Brighton WB - Foundation Design
	S1.01A-3050	S1.01.A - Brighton WB - Drawing Production (CADD)	20	20	08-Nov-18	07-Dec-18	92		□ S1.01:A-:Brighton:WB + Drawing Production:(CADD):
	S1.01A-3060	S1.01.A - Brighton WB - Internal 60% Design Package	0	0		07-Dec-18	92		♦ S1.01;A-Brighton:WB + Internal 60% Design Package
	S1.01A-3070	S1.01.A - Brighton WB - Independent Design Check	10	10	10-Dec-18	21-Dec-18	92		□ S1.01.A+ Brighton WB-Independent Design Check
	S1.01A-3080	S1.01.A - Brighton WB - Drawing Revisions (CADD)	15	15	11-Dec-18	02-Jan-19	92		□ S1:01.A-Brighton WB-Drawing Revisions (CADD)
	S1.01A-3090	S1.01.A - Brighton WB - Design Revisions	15	15	11-Dec-18	02-Jan-19	92		☐ S1:01-A- Brighton WB - Design Revisions
	S1.01A-3100	S1.01.A - Brighton WB - Special Provisions	10	10	18-Dec-18	02-Jan-19	92		S1.01.4A-Briightion WB-Special Provisions
	S1.01A-3110	S1.01.A - Brighton WB - Comment Resolution Meeting	1	1	24-Dec-18	24-Dec-18	92		Il Sil 01.A- Brighton WB - Comment Resolution Meeting
	S1.01A-3120	S1.01.A - Brighton WB - Final Bridge Drainage Memo	3	3	28-Dec-18	02-Jan-19	97		IS1.01 A-Brighton WB-Final Bridge Drainage Memo
	■ S1.01A-3130	S1.01.A - Brighton WB - 100% Plan Package	5	5	03-Jan-19	09-Jan-19	92		II S1.01,A - Brighton WB - 100% Plan Package
	S1.01A-3160	S1.01.A - Brighton WB - QC / CJV / Interdiscipline	5	5	10-Jan-19	16-Jan-19	92		:0; S1.01; A - Brighton WB; QC; / CJV / Interdiscipline;
	S1.01A-3170	S1.01.A - Brighton WB - Final Design	4	4	17-Jan-19	22-Jan-19	92		: I. S1.01.A+ Brighton WB:-Final Design
	S1.01A-3180	S1.01.A - Brighton WB - Submit Final (100% Level) Plan Package to CJV	0	0		22-Jan-19	92		♦ S1.01.A - Brighton WB - Submit Final (100% Level) Plan Package to CJV
	■ S1.01A-3190	S1.01.A - Brighton WB - CJV Document Processing	3	3	23-Jan-19	25-Jan-19	92		Si1.01.A+ Brighton WB:-CJV Document Processing
	S1.01A-3200	S1.01.A - Brighton WB - Submit Final (100% Level) Plan Package to CDOT	0	0	23-3411-19	25-Jan-19	92		♦ S1.01.A - Brighton WB: -Submit Final (100% Level) Plan Package to CDOT
	= 04 04 A 0040	Od Od A. Bishley W.B. ODOT By issue 4000/	45	4.5	00 1 10	45 5-1-40			
	S1.01A-3210 S1.01A-3220	S1.01.A - Brighton WB - CDOT Review - 100% S1.01.A - Brighton WB - Comment Resolution Meeting (Mandatory)	15 1	15 1	28-Jan-19 18-Feb-19	15-Feb-19 18-Feb-19	97 97		S1.01.A - Brighton WB - CDOT Review - 100% I S1.01.A - Brighton WB - Comment Resolution Meeting (Mandatory)
					40 F.h. 40	00 4	00		
		Brighton Blvd - Release for Construction (RFC)	55	55	12-Feb-19	29-Apr-19	92		
	S1.01A-4000	S1.01.A - Brighton WB - Release for Construction (RFC)	55	55	12-Feb-19	29-Apr-19	92		S1.01.A- Brighton WB -: Release for Construction (RFC)
	S1.01A-4010	S1.01.A - Brighton WB - Design/Drawings Revisions	10	10	12-Feb-19	25-Feb-19	97		☐ S1.01.A+ Brighton WB-Design/Drawings Revisions
	S1.01A-4020	S1.01.A - Brighton WB - Update Special Provisions	5	5		25-Feb-19	97		[I S1.01 A - Brighton WB - Update Special Provisions
	S1.01A-4030	S1.01.A - Brighton WB - RFC Documents	3	3	26-Feb-19	28-Feb-19	97		IS1;01.A-Briighton WB⊸RFC Documents
	S1.01A-4060	S1.01.A - Brighton WB - QC / CJV / Interdiscipline	5	5	01-Mar-19	07-Mar-19	97		II S1:Q1,A:Brighton WB - Q¢ / ¢JV./ Interdiscipline
	S1.01A-4070	S1.01.A - Brighton WB - Finalize RFC Package	6	6	08-Mar-19	15-Mar-19	97		II: \$1.01.A - Brighton WB - Finalize RFC Package
	S1.01A-4080	S1.01.A - Brighton WB - Release for Construction (RFC) Submittal to CJV	0	0		15-Mar-19	97		● \$1.01.A ∹Brighton WB - Release for Construction (RFC) Submittal to CJV
	S1.01A-4090	S1.01.A - Brighton WB - CJV Document Processing	5	5	18-Mar-19	22-Mar-19	97		II S1.01.A - Brighton WB:-CJV Document Processing
	S1.01A-4100	S1.01.A - Brighton WB - Release for Construction (RFC) Submittal to CDOT	0	0		29-Mar-19	92		♦ S1.01.A- Brighton WB - Release for Construction (RFC) Submittal to CDO
	S1.01A-4110	S1.01.A - Brighton WB - CDOT Review - RFC	15	15	01-Apr-19	19-Apr-19	92		S1.01.A - Brighton WB - CDOT Review - RFC
	S1.01A-4120	S1.01.A - Brighton WB - Comment Resolution Meeting	1	1	22-Apr-19	22-Apr-19	92		I S1.01.A - Brighton WB - Comment Resolution Meeting
	S1.01A-4130	S1.01.A - Brighton WB - Acceptance	0	0		22-Apr-19	92		♦ S1.01.A - Brighton WB; - Acceptance
	S1.01A-4140	S1.01.A- Brighton WB - Final	5	5	23-Apr-19	29-Apr-19	92		S1.01.A : Brighton W.B Final
	S1.01A-4150	S1.01.A - Brighton WB - RFC Documents to Field	0	0	20 / (pi - 19	29-Apr-19 29-Apr-19	92		◆ IS1.01.A+ Brighton W.BRFC Documents to Field
			_		24-Sep-18		95		
	S1.02.A - E-17-AEV 170 E		149	149		24-Apr-19	95		
		Brighton Blvd - Structural Concept Reports / Plans	45	45		27-Nov-18	19		
	S1.02A-1000	S1.02.A - Brighton EB - Structural Concept Reports / Plans	45	45	24-Sep-18	27-Nov-18	19		S1.02.A- Brighton EB - Structural Concept Reports / Plans
	S1.02A-1010	S1.02.A - Brighton EB - Roadway Alignment / Profile	2	2	24-Sep-18	25-Sep-18	1		I S1.02.A - Brighton EB - Roadway Alignment / Profile
	S1.02A-1020	S1.02.A - Brighton EB - Preliminary Geotechnical Report	5	5	24-Sep-18	28-Sep-18	6		I S1.02.A: Brighton EB: Preliminary Geotechnical Report
	S1.02A-1030	S1.02.A - Brighton EB - Conceptual Design / Layout	10	10	24-Sep-18	05-Oct-18	1		□ S1/02.A- Brighton EB - Conceptual Design / Layout
	S1.02A-1040	S1.02.A - Brighton EB - Concept Report	5	5	08-Oct-18	12-Oct-18	1		I \$1.02:A-Brighton EB-Concept Report
	S1.02A-1050	S1.02.A - Brighton EB - Concept Plans	5	5	08-Oct-18	12-Oct-18	1		I \$1,02;A-Brighton;EB;-Concept;Plans
	S1.02A-1060	S1.02.A - Brighton EB - Prepare Concept Package	2	2	15-Oct-18	16-Oct-18	1		II: S1.02.A - Brighton EB - Prepare; Concept Package
Remain	•	Remaining Work Critical Remaining Work	CEN	ITR/	AL 70			4	Central 70

Actual Level of Effort Actual Work

Critical Remaining Work Milestone

Page 74 of 399 TASK filter: All Activities





Activity ID		Activity Name	1,	Oral Dur	Rem Dur	Start	Finich	Total													
Activity ID		Activity Name		Orgl Dur	rteili Dür	Start	Finish	Total Float	2017	201			019	2020		2021	202		2023		2024
	S1.02A-1090	S1.02.A - Brighton EB - QC / CJV / Interdiscipline		5	5	17-Oct-18	23-Oct-18	1						- QC / C.W. / II			11414	JAIII	11111		4 1 1 1 1 1 1 1 1 1
	S1.02A-1090	S1.02.A - Brighton EB - Go / Go / The discipline	Plans	3	3	24-Oct-18	26-Oct-18	1				1 1 1 1 1 1		+ Finalize Stru		1 1 1 1 1 1 1 1	Plans	-			
	S1.02A-1110	S1.02.A - Brighton EB - Submit Structural Concept Reports ar	d Plans to CJV	0	0		26-Oct-18	1			♦ s	1.02.A - B	righton EE	- Submit Struc	tural Conce	pt Reports an	d Plans to CJV	/			
		04.004 P.11. FP. 04/P.				00 0 1 10	00.11 40														
	S1.02A-1120	S1.02.A - Brighton EB - CJV Document Processing	d Plans to CDOT	5	5	29-Oct-18	02-Nov-18	19						S-CJV Docum			nd Dildoolo to CD	,			
	S1.02A-1130	S1.02.A - Brighton EB - Submit Structural Concept Reports ar	id Plans to CDOT	0	0		02-Nov-18	19)1.0∠.A - E	rignion Ei	- Submit Stru	dural Conce	pi Reports ar	d Plans to CD	01			
	S1.02A-1140	S1.02.A - Brighton EB - CDOT Review - Structural Concept		15	15	05-Nov-18	27-Nov-18	19				S1 02 A	Brighton I	B - CDOT Re	iew - Struc	ural Concept		·			
	S1.02A-1150	S1.02.A - Brighton EB - Comment Resolution Meeting (Option	al)	1	1	27-Nov-18	27-Nov-18	19					1 1-1 1 1	B - Comment			nal)				
			<u> </u>															-			
	S1.02.A - I70 EB over Bri	ighton Blvd - Preliminary (30% Level) Plan Package		45	45	24-Sep-18	27-Nov-18	25													
	S1.02A-2000	S1.02.A - Brighton EB - 30% Design		45	45	24-Sep-18	27-Nov-18	25				1 1 1 1 1 1	1 1 1 1 1	B - 30% Desig				-			
	S1.02A-2010	S1.02.A - Brighton EB - Preliminary 30% Plan Package		17	17	24-Sep-18	16-Oct-18	25						- Preliminary 3							
	S1.02A-2020	S1.02.A - Brighton EB - QC / CJV / Interdiscipline		5	5	17-Oct-18	23-Oct-18	25 25				1 1 1 1 1 1		- QC / CJV / II	ite rdiscipline			-			
	S1.02A-2050 S1.02A-2060	S1.02.A - Brighton EB - Finalize S1.02.A - Brighton EB - Preliminary (30% Level)Plan Package	Cubmittal	0	0	24-Oct-18	26-Oct-18 26-Oct-18	25						- Finalize - Preliminary (1 /ohd	Plan Padkaga	Cubmi#al				
	31.02A-2000	31.02.A - Brighton EB - Freilithary (30% Level)Flatt Fackage	Submillar	0	U		20-00-16	25				1.UZ.A+ D	INGITION EE	+ Freininal y	50 % Levely	riairirackaye	Submillar	-			
	S1.02A-2070	S1.02.A - Brighton EB - CJV Document Processing		5	5	29-Oct-18	02-Nov-18	25			i i s	1.02.A - E	righton El	- CJV Docum	ent Process	ng					
	S1.02A-2080	S1.02.A - Brighton EB - Submit Preliminary (30% Level) Plan F	Package to CDOT	0	0		02-Nov-18	25			♦ s	1.02.A - E	righton El	- Submit Preli	ninary (30%	Level)Plan	ackage to CD	рφт			
	_	, ,								<u> </u>							أذأ أبارا أباليابا.	.,,,,,,,,,,,,,,,,,,,,,,,,,,,,,,,,,,,,,,			
	S1.02A-2090	S1.02.A - Brighton EB - C DOT Review - 30%		15	15	05-Nov-18	27-Nov-18	25						B-CDOT Re							
	S1.02A-2100	S1.02.A - Brighton EB - Comment Resolution Meeting (Option	al)	1	1	27-Nov-18	27-Nov-18	25			1111	S1.02.A-	Brighton I	B + Comment	Resolution IN	Reeting (Optic	nal)				
	S1 02 A - 170 FR over Bri	ighton Blvd - Final (100% Level) Plan Package		80	80	29-Oct-18	21-Feb-19	95													
	S1.02.A - 170 EB OVER BIT	S1.02.A - Brighton EB - 100% Design		80	80	29-Oct-18	21-Feb-19 21-Feb-19	95			<u> </u>	 S1 (2 Δ - Briah	ton EB + 100%	Design						
	S1.02A-3010	S1.02.A - Brighton EB - Roadway Geometry Check		3	3	29-Oct-18	31-Oct-18	1				1 1 1 1 1 1		- Roadway G		eck					
	S1.02A-3020	S1.02.A - Brighton EB - Final Geotechnical Report		10	10	29-Oct-18	09-Nov-18	14					-12-1-1-1-1	3 - Final Geote	1 - 6 -1 - 1 - 6 - 1 - 1 .						
	S1.02A-3030	S1.02.A - Brighton EB - Superstructure Design		25	25	01-Nov-18	07-Dec-18	1					1 7 1 1 1 1	B - Superstru	1 1 1 1 1 1 1						
	■ S1.02A-3040	S1.02.A - Brighton EB - Substructure Design		20	20	01-Nov-18	30-Nov-18	6					1 1 7 1 1 1	B-Substructu							
	S1.02A-3050	S1.02.A - Brighton EB - Foundation Design		20	20	01-Nov-18	30-Nov-18	6				S1.02.A	Brighton I	B - Foundation	Design						
	S1.02A-3060	S1.02.A - Brighton EB - Drawing Production (CADD)		20	20	08-Nov-18	07-Dec-18	1				\$1.02.A	Brighton	B-Drawing F	roduction ((CADD)					
	S1.02A-3070	S1.02.A - Brighton EB - Internal 60% Design Package		0	0		07-Dec-18	1				: : : : : :	1 1 7 1 1 1	∃B - Internal6		1 1 1 7 1 1 1 1					
	S1.02A-3080	S1.02.A - Brighton EB - Independent Design Check		10	10	10-Dec-18	21-Dec-18	1					1 1 7 1 1 1	EB - Independ							
	S1.02A-3090	S1.02.A - Brighton EB - Drawing Revisions (CADD)		15	15	11-Dec-18	02-Jan-19	1						EB-Drawing		CADD)					
	S1.02A-3100 S1.02A-3110	S1.02.A - Brighton EB - Design Revisions S1.02.A - Brighton EB - Special Provisions		15	15	11-Dec-18	02-Jan-19	1					1 1 1 7 1 1	ı EB - Design F ı EB - Specal F							
	S1.02A-3110 S1.02A-3120	S1.02.A - Brighton EB - Comment Resolution Meeting		10	10	18-Dec-18 24-Dec-18	02-Jan-19 24-Dec-18	1						EB - Commen		Meeting	. 4 - 4 - 1 - 1 - 1 - 1 - 1				
	S1.02A-3120	S1.02.A - Brighton EB - Guilliant Headition Meeting		3	3	28-Dec-18	02-Jan-19	6				: : : : : :	1 1-1 1	EB - Final Bri		1 1 1 1 7 1 1 1					
	S1.02A-3140	S1.02.A - Brighton EB - 100% Plan Package		5	5	03-Jan-19	09-Jan-19	1			: : : : :	: : : : : :	: : : -: : :	1 EB - 100% P	: : : : : -						
	S1.02A-3170	S1.02.A - Brighton EB - QC / CJV / Interdiscipline		5	5	10-Jan-19	16-Jan-19	1						n ÉB - QC / C							
	S1.02A-3180	S1.02.A - Brighton EB - Final Design		5	5	17-Jan-19	23-Jan-19	1					1 1 1 1 1 1	n EB - Final D							
	S1.02A-3190	S1.02.A - Brighton EB - Submit Final (100% Level) Plan Pack	age to CJV	0	0		23-Jan-19	1				♦ S1.02	A - Bright	n EB - Submit	Final (100%	Level) Plan I	aokage to CJ	JV.			
	S1.02A-3200	S1.02.A - Brighton EB - CJV Document Processing	I- OD OT	5	5	24-Jan-19	30-Jan-19	1						on EB - CJV D							
	S1.02A-3210	S1.02.A - Brighton EB - Submit Final (100% Level) Plan Pack	age to CDO1	0	0		30-Jan-19	1				♥ 31.02	A- Brigni	on EB - Sub mit	Final (100%	4 Level) Plan	Package to CL				
	■ S1.02A-3220	S1.02.A - Brighton EB - CDOT Review - 100%		15	15	31-Jan-19	20-Feb-19	95				■ S10	2 A - Briat	ton EB - CDO	Review -	100%					
	S1.02A-3230	S1.02.A - Brighton EB - Comment Resolution Meeting (Manda	tory)	1	1	21-Feb-19	21-Feb-19	95						ton EB - Com		1 1 1 1 1 1 1 1 1	Mandatory)				
	_		,,																		
		ghton Blvd - Release for Construction (RFC)		49	49	15-Feb-19	24-Apr-19	95													
	S1.02A-4000	S1.02.A - Brighton EB - Release for Construction (RFC)		49	49	15-Feb-19	24-Apr-19	95						righton EB + R			FC)				
	S1.02A-4010	S1.02.A - Brighton EB - Design/Drawings Revisions		10	10	15-Feb-19	28-Feb-19	95					1 1 1 1 1 7	nton EB - Desi	1 1 1 1 1 1-1			- 			
	S1.02A-4020	S1.02.A - Brighton EB - Update Special Provisions		5	5	22-Feb-19	28-Feb-19	95					1 1 1 1 -1	iton EB - Upda							
	S1.02A-4030	S1.02.A - Brighton EB - RFC Documents		3	3	01-Mar-19	05-Mar-19	95				(-::::	nton EB - RFC		- 6 - 6 - 6 - 6 - 6 - 6 - 7		·			
	S1.02A-4060 S1.02A-4070	S1.02.A - Brighton EB - QC / CJV / Interdiscipline S1.02.A - Brighton EB - Finalize RFC Package		5	5	06-Mar-19 13-Mar-19	12-Mar-19 19-Mar-19	95						hton EB - QC / Inton EB - Fina							
	S1.02A-4070	S1.02.A - Brighton EB - Finalize NFC Package S1.02.A - Brighton EB - Release for Construction (RFC) Subn	nittalto CIV	0	0	10-ivial-19	19-Mar-19	95						inton EB-Rele			C) Submittatto	CIV I			
	- 01.32/\ +000	55E Signalize Holocolo Constitution (III O) Subil			J		10 IVIGI-19	33						,			o, casimilario				
	S1.02A-4090	S1.02.A - Brighton EB - CJV Document Processing		5	5	20-Mar-19	26-Mar-19	95				I S1	.02.A - Bri	hton EB - CJ	Document	Processing		-			
	S1.02A-4100	S1.02.A - Brighton EB - Release for Construction (RFC) Subn	nittaIto CDOT	0	0		26-Mar-19	95						hton EB - Rel		1 1 1 1 1 1-1 1	C) Submitta I to	o CDOT			
																		. [] [] [] [
	S1.02A-4110	S1.02.A - Brighton EB - C DOT Review - RFC		15	15	27-Mar-19	16-Apr-19	95				 	1.02.A - B	ighton EB - CI	OT Review	/RFC	<u> </u>		<u> </u>	<u> </u>	
Remaining	Level of Effort F	Remaining Work				A . — ^					~~~					DOT					
_				CEN	ITR/	AL 70					""	~			co	Centra	al 70				
Actual Leve		Critical Remaining Work			age 75 of					Fro	nt Ra	ange			—				7		
Actual Wor	rk ♦ ♦ N	Milestone				Activities						Grou									



activity ID	Activity Name	Orgl Dur	Rem Dur	Start	Finish	Total	Al
		4				Float 20	at 2017 2018 2019 2020 2021 2022 2023 2024
S1.02A-4120	S1.02.A - Brighton EB - Comment Resolution Meeting	1	1	17-Apr-19	17-Apr-19	95	
S1.02A-4130	S1.02.A - Brighton EB - Acceptance	0	0	17 701 13	17-Apr-19	95	■
	C I	-		10.1			—∥
■ S1.02A-4140	S1.02.A - Brighton EB - Final	5	5	18-Apr-19	· ·	95	─I
■ S1.02A-4150	S1.02.A - Brighton EB - RFC Documents to Field	0	0		24-Apr-19	95	5 S1.02.A - Brighton EB - RFC Documents to Field
S1.06.A - E-17-AEX 170	UPRR Service Road over I70	204	204	12-Jun-18	01-Apr-19	112	<u>2</u>
	Service Road over I70 - Structural Concept Reports / Plans	45	45	29-Jun-18	31-Aug-18	71	<u> </u>
S1.06A-1000	S1.06.A - UPRR Service Road - Structural Concept Reports / Plans	45	45	29-Jun-18	31-Aug-18	71	S1:06.A- UPRR Service Road - Structural Concept Reports / Plans
S1.06A-1010	S1.06.A - UPRR Service Road - Preliminary Geotechnical Report	5	5	29-Jun-18	06-Jul-18	68	8 I S1:06:A- UPRR Service Road - Preliminary Geotechnical Report
□ S1.06A-1020	S1.06.A - UPRR Service Road - Roadway Alignment / Profile	2	2	29-Jun-18	02-Jul-18	63	3I:S1:06:A+ UPRR Service Road + Roadway Alignment /: Profile
5 1105/1 1025	ontonic of this obtained housing his grind his his housing	_	_	20 00 10	02 00. 10		
S1.06A-1030	S1.06.A - UPRR Service Road - Conceptual Design / Layout	10	10	29-Jun-18	13-Jul-18	63	3
31.50A-1030	O1.00.A- Of Titt Oel vice fload - Oolice platal besign / Layout	10	10	23-0011-10	13-001-10	03	J a di. 30.7 di i i i i Gel vice i cadi - Goi i cata Designi E ayotti
■ S1.06A-1040	S1.06.A - UPRR Service Road - Concept Report	5	5	16-Jul-18	20-Jul-18	63	3
							—
S1.06A-1050	S1.06.A - UPRR Service Road - Concept Plans	5	5	16-Jul-18	20-Jul-18	63	─ ┃
■ S1.06A-1060	S1.06.A - UPRR Service Road - Prepare Concept Package	2	2	23-Jul-18	24-Jul-18	63	
■ S1.06A-1090	S1.06.A - UPRR Service Road - QC / CJV / Interdiscipline	5	5	25-Jul-18	31-Jul-18	63	3 S1 06.A- UPRR Sérvice Road - QC / CJV / Interdiscipline
■ S1.06A-1100	S1.06.A - UPRR Service Road - Finalize Structural Concept Reports / Plans	3	3	01-Aug-18	03-Aug-18	63	3 I S1:06:A: UPR R Service Road - Finalize Structural Concept Reports / Plans
S1.06A-1110	S1.06.A - UPRR Service Road - Submit Structural Concept Reports and Plans to	0	0		03-Aug-18	63	3 Congept: Reports and Plans to CUV:
	CJV						-
■ S1.06A-1120	S1.06.A - UPRR Service Road - CJV Document Processing	5	5	06-Aug-18	10-Aug-18	71	1 IL \$1:06:A-; UPR:R; Service Road; - CJV Document Processing
S1.06A-1130	S1.06.A - UPR R Ser vice Road - Submit Structural Concept Reports and Plans to	-	0	007.09.0	10-Aug-18	71	—II
51.00A-1130	CDOT	0	U		10-Aug-10	/ ·	• 31.33.A - 41 11 1251 Vice 10401 - 3431111 Shabital Albert Republishan Charles (12.14)
S1.06A-1140	S1.06.A - UPR R Service Road - CDOT Review - Structural Concept	15	15	13-Aug-18	31-Aug-18	71	1 S1:06.A- UPRR Service Road - CDOT Review - Structural Concept
31.00A-1140	31.00.A- OF his Set vice hoad - ODOT heview - Structural Concept	15	15	13-Aug-16	31-Aug-16	/ '	a di Johan Dervice nudur CDD i neview - Stilubulat Cullegit
04 000 4450	Od OO A LIBBER On the Board On the Library (Outline)			04 4 40	04.440		
■ S1.06A-1150	S1.06.A - UPRR Service Road - Comment Resolution Meeting (Optional)	1 1	1	31-Aug-18	31-Aug-18	71	1 I S1:06.A- UPRR Service Road - Comment Resolution:Meleting:(Optional):
							_
	ervice Road over I70 - Preliminary (30% Level) Plan Package	58	58		31-Aug-18	87	■ 1 1 1 1 1 1 1 1 1
■ S1.06A-2000	S1.06.A - UPRR Ser vice Road - 30% Design	58	58	12-Jun-18	31-Aug-18	87	7 S1:06.A- UPRR Service Road - 30% Design
■ S1.06A-2010	S1.06.A - UPRR Service Road - Preliminary 30% Plan Package	30	30	12-Jun-18	24-Jul-18	87	7 District Profession of the
■ S1.06A-2020	S1.06.A - UPRR Service Road - QC / CJV / Interdiscipline	5	5	25-Jul-18	31-Jul-18	87	7 I S1.06.A-UPR R Service Road - QC/CJV / Interdiscipline
S1.06A-2050	S1.06.A - UPRR Service Road - Finalize	3	3	01-Aug-18	03-Aug-18	87	
S1.06A-2060	S1.06.A - UPRR Service Road - Preliminary (30% Level)Plan Package Submittal		0	0.7.09.0	03-Aug-18	87	■ ` ` ` ` ` ` ` ` ` ` ` ` ` ` ` ` ` `
31.00A-2000	31.00.A- Of this del vice fload - Fleiinilliary (30% Level) Fair Fackage Submillia	0	U		03-Aug-10	87	/ V. J. JULA, D. Itti Service indept i felitinary (30% Level), kitti ackage Submitta
= C1 00A 2070	C1 0C A LIDD D Corving Dood C IV Decument Drawcing	-	E	06 Aug 10	10 Aug 10	07	7
S1.06A-2070	S1.06.A- UPRR Service Road - CJV Document Processing	5	5	06-Aug-18	10-Aug-18	87	
■ S1.06A-2080	S1.06.A - UPRR Service Road - Submit Preliminary (30% Level) Plan Package to	0	0		10-Aug-18	87	7 : : : : : : : : : : . :
	CDOT						_
■ S1.06A-2090	S1.06.A - UPRR Service Road - CDOT Review - 30%	15	15	13-Aug-18	31-Aug-18	87	7 S1:06:A: UPRR Service Road - CDOT Review - 30%
■ S1.06A-2100	S1.06.A - UPRR Service Road - Comment Resolution Meeting (Optional)	1	1	31-Aug-18	31-Aug-18	87	7 S1.06.A- UPRR Service Road - Comment Resolution Meeting (Optional)
S1.06.A - I70 UPRR S	ervice Road over I70 - Final (100% Level) Plan Package	87	87	24-Sep-18	28-Jan-19	112	2
\$1.06A-3000	S1.06.A - UPRR Service Road - 100% Design	87	87	24-Sep-18	28-Jan-19	112	S1.06.A - UPR R Service Road - 100% Design
S1.06A-3010	S1.06.A - UPR R Ser vice Road - Roadway G eometry Check	3	3	24-Sep-18	26-Sep-18	29	
31.00A-3010	O1.00.A- Of Titt Get vice fload - floadway Geometry Official	3	3	24-0ep-10	20-0ep-10	23	Silver of this earner to the silver of the s
= C1 06A 2020	S1.06.A - UPRR Service Road - Final Geotechnical Report	10	10	27-Sep-18	10-Oct-18	39	9 D \$1:06:A-UPRR Service Road - Final Geotechnical Report
S1.06A-3020	·	10	10	· · ·			
S1.06A-3030	S1.06.A- UPRR Service Road - Superstructure Design	25	25	27-Sep-18	31-Oct-18	29	
<u></u> S1.06A-3040	S1.06.A - UPRR Service Road - Substructure Design	20	20	27-Sep-18	24-Oct-18	34	─
■ S1.06A-3050	S1.06.A - UPRR Service Road - Foundation Design	20	20	27-Sep-18	24-Oct-18	34	4 S1.06.A-UPRR Service Road - Found ation Design
■ S1.06A-3060	S1.06.A - UPRR Service Road - Drawing Production (CADD)	20	20	04-Oct-18	31-Oct-18	29	9 🔲 S1:06:A- UPRR Service Road - Drawing Production (C'ADD):
	_ ` ` ,						
□ S1.06A-3070	S1.06.A - UPRR Service Road - Internal 60% Design Package	0	0	ĺ	31-Oct-18	29	9 ♦ S1:06:A- UPRR Service Road - Internal 60% Design Package
01.00/1 00/10	2 2						ייני ווייני אין אין אין אין אין אין אין אין אין אי
■ S1.06A-3080	S1.06.A - UPRR Service Road - Independent Design Check	10	10	01-Nov-18	14-Nov-18	29	9 I S1.06.A - UPRR Service Road - Independent Design Check
S1.06A-3080 S1.06A-3090	S1.06.A - UPRR Service Road - Design Revisions	15	15	02-Nov-18	26-Nov-18	29	
	· ·						
■ S1.06A-3100	S1.06.A - UPRR Service Road - Drawing Revisions (CADD)	15	15	02-Nov-18	26-Nov-18	29	9 Di St.06.A+ UPRR Service Road - Drawing Revisions (CADD)
_ 0.000000	O4 00 A LIDDD O D	10	4.0	00.11	00.11		
■ S1.06A-3110	S1.06.A- UPRR Service Road - Special Provisions	10	10	09-Nov-18	26-Nov-18	29	
■ S1.06A-3120	S1.06.A - UPRR Service Road - Comment Resolution Meeting	1	1	15-Nov-18	15-Nov-18	29	9 : Il St.06.A - UPRR Service Road - Comment Resolution Meeting
							_
■ S1.06A-3130	S1.06.A - UPRR Service Road - Final Bridge Drainage Memo	3	3	20-Nov-18	26-Nov-18	34	4 I. Sti. 06.Ar UPRR Service Road - Final Bridge Drainage Memo
							_
						4	· · · · · · · · · · · · · · · · · · ·
Remaining Level of Effort	Remaining Work		ITD	AL 70			co → Central 70
Actual Level of Effort	Critical Remaining Work		אחוו	HL /U			
	·	P	age 76 of	f 399			Front Range
Actual Work ◆	◆ Milestone			Activities			Mobility Group
							Woomity Group

ctivity ID		Activity Name	Orgl Dur	Rem Dur	Start	Finish	Total	2017	2018 2019 2020 2021 2022 2023 2024
									
	■ S1.06A-3140	S1.06.A - UPRR Service Road - 100% Plan Package	5	5	27-Nov-18	03-Dec-18	29		S1:06:A- UPRR Service Road - 100% Plan Pack age
	S1.06A-3170	S1.06.A - UPRR Service Road - QC / CJV / Interdiscipline	5	5	04-Dec-18	10-Dec-18	29		1 S1.06:A - UPRR Service Road - QC /CJV / Interdisciptine
	S1.06A-3180	S1.06.A - UPRR Service Road - Final Design	5	5	11-Dec-18	17-Dec-18	29		S1.06.A - UPRR Service Road - Frial Design
	S1.06A-3190	S1.06.A - UPRR Service Road - Submit Final (100% Level) Plan Package to CJV	0	0		17-Dec-18	29		→ S1.06.A - UPRR Şervicle Road - Şubmit Final (100% Level) Plan Package to CJV
	■ S1.06A-3200	S1.06.A - UPRR Service Road - CJV Document Processing	5	5	28-Dec-18	04-Jan-19	29		I S1.06,A-UPRR Service Road-CUV Document Processing
	S1.06A-3210	S1.06.A- UPR R Service Road - Submit Final (100% Level) Plan Package to	0	0	26-Dec-16	04-Jan-19	29		♦ S1.06;A- UPRR Service Road - Submit Final (100% Level) Plan Package to CDOT
	31.00A-3210	CDOT	0	0		04-0aii-19	23		▼ 31.00,A O (11.56; Net 10du - Statiliti, iliai (100% tevel), ilait, askage (0.042)
	S1.06A-3220	S1.06.A - UPR R Service Road - CDOT Review - 100%	15	15	07-Jan-19	25-Jan-19	112		□ S1.06.A- UPRR Service Road - CDOT Review - 100%
	S1.06A-3230	S1.06.A - UPR R Ser vice Road - Comment Resolution Meeting (Manda tory)	1	1	28-Jan-19	28-Jan-19	112		L S1.06.A - UPR R Service Road - Comment Resplution Meeting (Mandatory)
	-	,							5
	S1.06.A - I70 UPRR Se	ervice Road over I70 - Release for Construction (RFC)	50	50	22-Jan-19	01-Apr-19	112		
	S1.06A-4000	S1.06.A - UPRR Service Road - Release for Construction (RFC)	50	50	22-Jan-19	01-Apr-19	112		S1.06.A: UPRR Service Road: Release for Construction (RFC)
	S1.06A-4010	S1.06.A - UPRR Service Road - Design/D rawings Revisions	10	10	22-Jan-19	04-Feb-19	112		
	— 04 00A 4000	O4 00 A LIDD D Oxy in Doxel Hodge Oxy in Day in in		_	00 1 10	04 5 1 40	440		
	S1.06A-4020	S1.06.A - UPR R Service Road - Update Spedal Provisions	5	5	29-Jan-19	04-Feb-19	112		1 S1:06:A: UPRRService Road: Update Special Provisions:
	S1.06A-4030	S1.06.A - UPR R Service Road - RFC Documents	3	3	05-Feb-19	07-Feb-19	112		1 \$1:06:A'- UPRR'Service Road'- 'RFC' Docume'nts
	S1.06A-4060	S1.06.A - UPRR Service Road - QC / CJV / Interdiscipline	5	5	08-Feb-19	14-Feb-19	112		□ S1.06.A - UPR'R Service Road - QC / CJV / Interdiscipline
	S1.06A-4070	S1.06.A - UPRR Service Road - Finalize RFC Package	6	6	15-Feb-19	22-Feb-19	112		II. S1.06.A - UPRR Service Road - Finalize RFC Package
	S1.06A-4080	S1.06.A - UPRR Service Road - Release for Construction (RFC) Submittal to CJV	0	0		22-Feb-19	112		→ S1.06.A-; UPRR Service Road - Release for Construction (RFC) Submittal to CJV
	■ S1.06A-4090	S1.06.A - UPRR Service Road - CJV Document Processing	5	5	25-Feb-19	01-Mar-19	112		I :S1:06.A - UPRR Service Road - CJV. Document Processing:
	S1.06A-4100	S1.06.A - UPRR Service Road - CJV Document Processing S1.06.A - UPRR Service Road - Release for Construction (RFC) Submittal to	0	0	20-560-19	01-Mar-19 01-Mar-19	112		♦ S1:06.A; UPRR Service Road; CJV Document Processing: ♦ S1:06.A; UPRR Service Road; Release for Construction; (RFC); Submittal to CDOT.
	31.00A-4100	CDOT	0			UI-IVIAI-19	112		V. ST. VID. AT OF INTEGRALIZARY FIREBASE IN CHISTRAUNI (AFC), SUMIIII IN CLOTI.
	S1.06A-4110	S1.06.A - UPR R Service Road - CDOT Review - RFC	15	15	04-Mar-19	22-Mar-19	112		□ S1.06.A-UPRR Service Road - CDOT Review - RFC
	S1.06A-4120	S1.06.A - UPR R Ser vice Road - Comment Resolution Meeting	1	1	25-Mar-19	25-Mar-19	112		I St .06.A - UPR R Ser Vice Road - Comment Resolution Meeting
	S1.06A-4130	S1.06.A - UPRR Service Road - Acceptance	0	0		25-Mar-19	112		♦ Sti.06.A - UPRR Service Road - Acceptance
	S1.06A-4140	S1.06.A - UPRR Service Road - Final	5	5	26-Mar-19	01-Apr-19	112		II S1,06.A- UPRR Service Road - Final
	S1.06A-4150	S1.06.A - UPRR Service Road - RFC Documents to Field	0	0		01-Apr-19	112		♦ S1,06.A- UPRR Service Road - RFC Documents to Field
	Area 1 Retaining Walls		382	382	11-Oct-17	12-Apr-19	857		
	RW1.03 - I70 WB West of	f Brighton Bridge	157	157	05-Jul-18	15-Feb-19	897		
	RW1.03 - I70 WB West	t of Brighton Bridge - Structural Concept Reports / Plans	38	38	05-Jul-18	27-Aug-18	1016		
	W1.03.1000	RW1.03 - Structural Concept Reports / Plans	38	38	05-Jul-18	27-Aug-18	164		RW 1.03:- Structural Concept Reports / Plans
	W1.03.1020	RW1.03 - Preliminary Geotechnical Report	5	5	05-Jul-18	11-Jul-18	1049		10 RW1.03 - Preliminary Geotechnical Report:
									】 RW1.03,Canceptual;Design /;Layout
	W1.03.1030	RW1.03 - Conceptual Design / Layout	3	3	05-Jul-18	09-Jul-18	133	1 1 1 1 1 1 1	, , , , , , , , , , , , , , , , , , ,
	W1.03.1030 W1.03.1010	RW1.03 - Conceptual Design / Layout RW1.03 - Roadway Alignment / Profile	3 2	3	05-Jul-18 06-Jul-18	09-Jul-18 09-Jul-18	133 133		I RW1.03 - Roadway'Alignment / Profile
		, , ,	-						~~~~~~~~~~~~~~~~~~~~~~~~~~~~~~~~~~~~~~~
	W1.03.1010	RW1.03 - Roadway Alignment / Profile	2	2	06-Jul-18	09-Jul-18	133		I RW1.03 - Roadway'Alignment / Profile
ш	W1.03.1010 W1.03.1040	RW1.03 - Roadway Alignment / Profile RW1.03 - Concept Report	2 5	2 5	06-Jul-18 10-Jul-18	09-Jul-18 16-Jul-18	133 133		I RW1.03 - Roadway Alignment / Profile
ш	W1.03.1010 W1.03.1040 W1.03.1050	RW1.03 - Roadway Alignment / Profile RW1.03 - Concept Report RW1.03 - Concept Plans	2 5 5	2 5 5	06-Jul-18 10-Jul-18 10-Jul-18	09-Jul-18 16-Jul-18 16-Jul-18	133 133 133		I RW1.03 - Roadway Alignment / Profile II RW1.03 - Concept Report II RW1.03 - Concept Plans
Ш	W1.03.1010 W1.03.1040 W1.03.1050 W1.03.1060	RW1.03 - Roadway Alignment / Profile RW1.03 - Concept Report RW1.03 - Concept Plans RW1.03 - Prepare Concept Package	2 5 5 2	2 5 5 2	06-Jul-18 10-Jul-18 10-Jul-18 17-Jul-18	09-Jul-18 16-Jul-18 16-Jul-18 18-Jul-18	133 133 133 133		I RW1.03 - Roadway Alignment / Profile II RW1.03 - Concept Report II RW1.03 - Concept Plans II RW1.03 - Concept Plans II RW1.03 - Prepare Concept Package
Ш	W1.03.1010 W1.03.1040 W1.03.1050 W1.03.1060 W1.03.1090	RW1.03 - Roadway Alignment / Profile RW1.03 - Concept Report RW1.03 - Concept Plans RW1.03 - Prepare Concept Package RW1.03 - QC / CJV / Interdiscipline	2 5 5 2 5	2 5 5 2 5	06-Jul-18 10-Jul-18 10-Jul-18 17-Jul-18 19-Jul-18	09-Jul-18 16-Jul-18 16-Jul-18 18-Jul-18 25-Jul-18	133 133 133 133 163		I RW1.03 - Roadway Alignment / Profile II RW1.03 - Concept Report II RW1.03 - Concept Plans II RW1.03 - Concept Plans II RW1.03 - Prepare Concept Package II RW1.03 - QC / QJV / Interdiscipline
	W1.03.1010 W1.03.1040 W1.03.1050 W1.03.1060 W1.03.1090 W1.03.1100	RW1.03 - Roadway Alignment / Profile RW1.03 - Concept Report RW1.03 - Concept Plans RW1.03 - Prepare Concept Package RW1.03 - QC / CJV / Interdiscipline RW1.03 - Finalize Structural Concept Reports / Plans	2 5 5 2 5 3	2 5 5 2 5 3	06-Jul-18 10-Jul-18 10-Jul-18 17-Jul-18 19-Jul-18	09-Jul-18 16-Jul-18 16-Jul-18 18-Jul-18 25-Jul-18 30-Jul-18 30-Jul-18	133 133 133 133 163 163		II RW1.03 - Roadway Alignment / Profile II RW1.03 - Concept Report II RW1.03 - Concept Plans II RW1.03 - Concept Plans II RW1.03 - Prepare Concept Package II RW1.03 - QC / QJ / Interdiscipline II RW1.03 - Finalize Structural Concept Reports / Plans ◆ RW1.03 - Submit Structural Concept Reports and Plans to CJV.
	W1.03.1010 W1.03.1040 W1.03.1050 W1.03.1060 W1.03.1090 W1.03.1100 W1.03.1110	RW1.03 - Roadway Alignment / Profile RW1.03 - Concept Report RW1.03 - Concept Plans RW1.03 - Prepare Concept Package RW1.03 - QC / CJV / Interdiscipline RW1.03 - Finalize Structural Concept Reports / Plans RW1.03 - Submit Structural Concept Reports and Plans to CJV RW1.03 - CJV Document Processing	5 5 2 5 3 0	2 5 5 2 5 3 0	06-Jul-18 10-Jul-18 10-Jul-18 17-Jul-18 19-Jul-18	09-Jul-18 16-Jul-18 16-Jul-18 18-Jul-18 25-Jul-18 30-Jul-18	133 133 133 163 163 163		II RW1.03 - Roadway Alignment / Profile II RW1.03 - Concept Report II RW1.03 - Concept Plans II RW1.03 - Concept Plans II RW1.03 - Concept Package II RW1.03 - CIC//CJV / Interdiscipline II RW1.03 - Finalize Structural Concept Reports / Plans II RW1.03 - Submit Structural Concept Reports and Plans to CJV. II RW1.03 - CJV/Document Processing
	W1.03.1010 W1.03.1040 W1.03.1050 W1.03.1060 W1.03.1090 W1.03.1110	RW1.03 - Roadway Alignment / Profile RW1.03 - Concept Report RW1.03 - Concept Plans RW1.03 - Prepare Concept Package RW1.03 - QC / CJV / Interdiscipline RW1.03 - Finalize Structural Concept Reports / Plans RW1.03 - Submit Structural Concept Reports and Plans to CJV	2 5 5 2 5 3 0	2 5 5 2 5 3 0	06-Jul-18 10-Jul-18 10-Jul-18 17-Jul-18 19-Jul-18 26-Jul-18	09-Jul-18 16-Jul-18 16-Jul-18 18-Jul-18 25-Jul-18 30-Jul-18 30-Jul-18	133 133 133 133 163 163 163		II RW1.03 - Roadway Alignment / Profile II RW1.03 - Concept Report II RW1.03 - Concept Plans II RW1.03 - Concept Plans II RW1.03 - Prepare Concept Package II RW1.03 - QC / QJ / Interdiscipline II RW1.03 - Finalize Structural Concept Reports / Plans ◆ RW1.03 - Submit Structural Concept Reports and Plans to CJV.
	W1.03.1010 W1.03.1040 W1.03.1050 W1.03.1060 W1.03.1090 W1.03.1100 W1.03.1110	RW1.03 - Roadway Alignment / Profile RW1.03 - Concept Report RW1.03 - Concept Plans RW1.03 - Prepare Concept Package RW1.03 - QC / CJV / Interdiscipline RW1.03 - Finalize Structural Concept Reports / Plans RW1.03 - Submit Structural Concept Reports and Plans to CJV RW1.03 - CJV Document Processing RW1.03 - Submit Structural Concept Reports and Plans to CDOT	5 5 2 5 3 0	2 5 5 2 5 3 0	06-Jul-18 10-Jul-18 10-Jul-18 17-Jul-18 19-Jul-18 26-Jul-18	09-Jul-18 16-Jul-18 16-Jul-18 18-Jul-18 25-Jul-18 30-Jul-18 30-Jul-18 06-Aug-18	133 133 133 133 163 163 163 164 164		RW1.03 - Roadway Alignment / Profile RW1.03 - Concept Report RW1.03 - Concept Plans RW1.03 - Prepare Concept Package RW1.03 - QC / CJV / Interdiscipline RW1.03 - Finalize Structural Concept Reports / Plans RW1.03 - Submit Structural Concept Reports and Plans to CJV RW1.03 - CJV Dobument Processing RW1.03 - Submit Structural Concept Reports and Plans to CDOT
	W1.03.1010 W1.03.1040 W1.03.1050 W1.03.1060 W1.03.1090 W1.03.1110 W1.03.1120 W1.03.1130	RW1.03 - Roadway Alignment / Profile RW1.03 - Concept Report RW1.03 - Concept Plans RW1.03 - Prepare Concept Package RW1.03 - QC / CJV / Interdiscipline RW1.03 - Finalize Structural Concept Reports / Plans RW1.03 - Submit Structural Concept Reports and Plans to CJV RW1.03 - CJV Document Processing RW1.03 - Submit Structural Concept Reports and Plans to CDOT	2 5 5 2 5 3 0 5 0	2 5 5 2 5 3 0	06-Jul-18 10-Jul-18 10-Jul-18 17-Jul-18 19-Jul-18 26-Jul-18 31-Jul-18	09-Jul-18 16-Jul-18 16-Jul-18 18-Jul-18 25-Jul-18 30-Jul-18 30-Jul-18 06-Aug-18 27-Aug-18	133 133 133 133 163 163 163 164 164		I RW1.03 - Roadway Alignment / Profile II RW1.03 - Concept Report II RW1.03 - Concept Plans II RW1.03 - Concept Plans II RW1.03 - Prepare Concept Package II RW1.03 - QC / QJ / Interdiscipline II RW1.03 - Finalize Structural Concept Reports / Plans II RW1.03 - Submit Structural Concept Reports and Plans to CJV II RW1.03 - CJV Document Processing II RW1.03 - Submit Structural Concept Reports and Plans to CDOT
	W1.03.1010 W1.03.1040 W1.03.1050 W1.03.1060 W1.03.1090 W1.03.1110 W1.03.1120 W1.03.1130 W1.03.1140 W1.03.1150	RW1.03 - Roadway Alignment / Profile RW1.03 - Concept Report RW1.03 - Concept Plans RW1.03 - Prepare Concept Package RW1.03 - QC / CJV / Interdiscipline RW1.03 - Finalize Structural Concept Reports / Plans RW1.03 - Submit Structural Concept Reports and Plans to CJV RW1.03 - CJV Document Processing RW1.03 - Submit Structural Concept Reports and Plans to CDOT RW1.03 - CDOT Review RW1.03 - CDOT Review RW1.03 - Comment Resolution Meeting (Optional)	2 5 5 2 5 3 0 5 0	2 5 5 2 5 3 0 5 0	06-Jul-18 10-Jul-18 10-Jul-18 17-Jul-18 19-Jul-18 26-Jul-18 31-Jul-18	09-Jul-18 16-Jul-18 16-Jul-18 18-Jul-18 25-Jul-18 30-Jul-18 30-Jul-18 06-Aug-18 06-Aug-18 27-Aug-18 27-Aug-18	133 133 133 163 163 163 164 164 164		RW1.03 - Roadway Alignment / Profile RW1.03 - Concept Report RW1.03 - Concept Plans RW1.03 - Prepare Concept Package RW1.03 - QC / CJV / Interdiscipline RW1.03 - Finalize Structural Concept Reports / Plans RW1.03 - Submit Structural Concept Reports and Plans to CJV RW1.03 - CJV Dobument Processing RW1.03 - Submit Structural Concept Reports and Plans to CDOT
	W1.03.1010 W1.03.1040 W1.03.1050 W1.03.1060 W1.03.1100 W1.03.1110 W1.03.1120 W1.03.1130 W1.03.1140 W1.03.1150 RW1.03 - 170 WB West	RW1.03 - Roadway Alignment / Profile RW1.03 - Concept Report RW1.03 - Concept Plans RW1.03 - Prepare Concept Package RW1.03 - QC / CJV / Interdiscipline RW1.03 - Finalize Structural Concept Reports / Plans RW1.03 - Submit Structural Concept Reports and Plans to CJV RW1.03 - CJV Document Processing RW1.03 - Submit Structural Concept Reports and Plans to CDOT RW1.03 - CDOT Review RW1.03 - CDOT Review RW1.03 - Comment Resolution Meeting (Optional) t of Brighton Bridge - Preliminary (30% Level) Plan Package	2 5 5 2 5 3 0 5 0	2 5 5 2 5 3 0 5 0	06-Jul-18 10-Jul-18 10-Jul-18 17-Jul-18 19-Jul-18 26-Jul-18 31-Jul-18 07-Aug-18 27-Aug-18	09-Jul-18 16-Jul-18 16-Jul-18 18-Jul-18 25-Jul-18 30-Jul-18 30-Jul-18 06-Aug-18 06-Aug-18 27-Aug-18 27-Aug-18	133 133 133 163 163 163 164 164 164 164 164		I RW1.03 - Roadway Alignment / Profile II RW1.03 - Concept Report II RW1.03 - Concept Plans II RW1.03 - Concept Plans II RW1.03 - Concept Package II RW1.03 - QC / QJV / Interdiscipline II RW1.03 - Finalize Structural Concept Reports / Plans II RW1.03 - Submit Structural Concept Reports and Plans to CJV II RW1.03 - CJV Document Processing II RW1.03 - Submit Structural Concept Reports and Plans to CDOT II RW1.03 - CDOT Review II RW1.03 - CDOT Review II RW1.03 - COmment Resolution Meeting (Optional)
	W1.03.1010 W1.03.1040 W1.03.1050 W1.03.1060 W1.03.1090 W1.03.1110 W1.03.1120 W1.03.1130 W1.03.1140 W1.03.1150 RW1.03 - I70 WB West W1.03.2000	RW1.03 - Roadway Alignment / Profile RW1.03 - Concept Report RW1.03 - Concept Plans RW1.03 - Prepare Concept Package RW1.03 - QC / CJV / Interdiscipline RW1.03 - Finalize Structural Concept Reports / Plans RW1.03 - Submit Structural Concept Reports and Plans to CJV RW1.03 - CJV Document Processing RW1.03 - Submit Structural Concept Reports and Plans to CDOT RW1.03 - CDOT Review RW1.03 - CDOT Review RW1.03 - Comment Resolution Meeting (Optional) t of Brighton Bridge - Preliminary (30% Level) Plan Package RW1.03 - 30% Design	2 5 5 2 5 3 0 5 0 15 1 13 33 33	2 5 5 2 5 3 0 5 0 15 1 33 33	06-Jul-18 10-Jul-18 17-Jul-18 19-Jul-18 26-Jul-18 31-Jul-18 07-Aug-18 27-Aug-18 12-Jul-18	09-Jul-18 16-Jul-18 16-Jul-18 18-Jul-18 25-Jul-18 30-Jul-18 30-Jul-18 06-Aug-18 06-Aug-18 27-Aug-18 27-Aug-18 27-Aug-18	133 133 133 163 163 163 164 164 164 164 143		I RW1.03 - Roadway Alignment / Profile II RW1.03 - Concept Report II RW1.03 - Concept Plans II RW1.03 - Concept Plans II RW1.03 - Prepare Concept Package II RW1.03 - QC / QJ / Interdiscipline II RW1.03 - Finalize Structural Concept Reports / Plans II RW1.03 - Submit Structural Concept Reports and Plans to CJV II RW1.03 - CJV Document Processing II RW1.03 - Submit Structural Concept Reports and Plans to CDOT II RW1.03 - CDOT Review II RW1.03 - COOT Review II RW1.03 - Comment Resolution Meeting (Optional)
	W1.03.1010 W1.03.1040 W1.03.1050 W1.03.1060 W1.03.1090 W1.03.1110 W1.03.1120 W1.03.1130 W1.03.1140 W1.03.1150 RW1.03 - I70 WB West W1.03.2000 W1.03.2010	RW1.03 - Roadway Alignment / Profile RW1.03 - Concept Report RW1.03 - Concept Plans RW1.03 - Prepare Concept Package RW1.03 - Government Package RW1.03 - Finalize Structural Concept Reports / Plans RW1.03 - Submit Structural Concept Reports and Plans to CJV RW1.03 - CJV Document Processing RW1.03 - Submit Structural Concept Reports and Plans to CDOT RW1.03 - CDOT Review RW1.03 - CDOT Review RW1.03 - Comment Resolution Meeting (Optional) t of Brighton Bridge - Preliminary (30% Level) Plan Package RW1.03 - Openionary 30% Plan Package	2 5 5 2 5 3 0 5 0 15 1 133 33 5	2 5 5 2 5 3 0 5 0 15 1 33 33 5	06-Jul-18 10-Jul-18 17-Jul-18 19-Jul-18 26-Jul-18 31-Jul-18 07-Aug-18 27-Aug-18 12-Jul-18 12-Jul-18 12-Jul-18	09-Jul-18 16-Jul-18 16-Jul-18 18-Jul-18 25-Jul-18 30-Jul-18 30-Jul-18 06-Aug-18 06-Aug-18 27-Aug-18 27-Aug-18 27-Aug-18 27-Aug-18 18-Jul-18	133 133 133 163 163 163 164 164 164 164 143 143		I RW1.03 - Roadway Alignment / Profile II RW1.03 - Concept Report II RW1.03 - Concept Plans II RW1.03 - Prepare Concept Package II RW1.03 - QC / QJ / Interdiscipline II RW1.03 - Routural Concept Reports / Plans II RW1.03 - Submit Structural Concept Reports and Plans to CJV II RW1.03 - GJV Document Processing II RW1.03 - Submit Structural Concept Reports and Plans to CDOT II RW1.03 - Submit Structural Concept Reports and Plans to CDOT II RW1.03 - CODOT Review II RW1.03 - Comment Resolution Meeting (Optional): II RW1.03 - Preliminary 30% Plan Package
	W1.03.1010 W1.03.1040 W1.03.1050 W1.03.1060 W1.03.1090 W1.03.1110 W1.03.1120 W1.03.1130 W1.03.1140 W1.03.1150 RW1.03 - I70 WB West W1.03.2000 W1.03.2010 W1.03.2020	RW1.03 - Roadway Alignment / Profile RW1.03 - Concept Report RW1.03 - Concept Plans RW1.03 - Prepare Concept Package RW1.03 - GC / CJV / Interdiscipline RW1.03 - Finalize Structural Concept Reports / Plans RW1.03 - Submit Structural Concept Reports and Plans to CJV RW1.03 - CJV Document Processing RW1.03 - Submit Structural Concept Reports and Plans to CDOT RW1.03 - CDOT Review RW1.03 - CDOT Review RW1.03 - COMMENT Resolution Meeting (Optional) t of Brighton Bridge - Preliminary (30% Level) Plan Package RW1.03 - Preliminary 30% Plan Package RW1.03 - Preliminary 30% Plan Package RW1.03 - QC / CJV / Interdiscipline	2 5 5 2 5 3 0 5 0 15 1 1 33 33 5 5	2 5 5 2 5 3 0 5 0 15 1 33 33 5 5	06-Jul-18 10-Jul-18 10-Jul-18 17-Jul-18 19-Jul-18 26-Jul-18 31-Jul-18 27-Aug-18 12-Jul-18 12-Jul-18 12-Jul-18 19-Jul-18	09-Jul-18 16-Jul-18 16-Jul-18 18-Jul-18 25-Jul-18 30-Jul-18 30-Jul-18 06-Aug-18 06-Aug-18 27-Aug-18 27-Aug-18 27-Aug-18 27-Aug-18 27-Aug-18 27-Jul-18	133 133 133 163 163 163 164 164 164 143 143 133 133		RW1.03 - RoadwayAlignment / Profile RW1.03 - Concept Report RW1.03 - Concept Plans RW1.03 - Concept Plans RW1.03 - Concept Plans RW1.03 - Prepare Concept Package RW1.03 - QC / QJV / Interdiscipline RW1.03 - GC / GJV / Interdiscipline RW1.03 - Finalize Structural Concept Reports / Plans RW1.03 - Submit Structural Concept Reports and Plans to CJV RW1.03 - Submit Structural Concept Reports and Plans to CJV RW1.03 - Submit Structural Concept Reports and Plans to CDOT RW1.03 - Submit Structural Concept Reports and Plans to CDOT RW1.03 - CDOT Review RW1.03 - CDOT Review RW1.03 - Comment Resolution Meeting (Optional) RW1.03 - RW1.03 - RW1.03 - RW1.03 - RW1.03 - Rubmitary 30% Plan Package RW1.03 - QC / CJV / Interdiscipline
	W1.03.1010 W1.03.1040 W1.03.1050 W1.03.1060 W1.03.1090 W1.03.1110 W1.03.1120 W1.03.1130 W1.03.1140 W1.03.1150 RW1.03 - I70 WB West W1.03.2000 W1.03.2010 W1.03.2020 W1.03.2050	RW1.03 - Roadway Alignment / Profile RW1.03 - Concept Report RW1.03 - Concept Plans RW1.03 - Prepare Concept Package RW1.03 - Prepare Concept Package RW1.03 - Finalize Structural Concept Reports / Plans RW1.03 - Submit Structural Concept Reports and Plans to CJV RW1.03 - CJV Document Processing RW1.03 - Submit Structural Concept Reports and Plans to CDOT RW1.03 - Submit Structural Concept Reports and Plans to CDOT RW1.03 - CDOT Review RW1.03 - Comment Resolution Meeting (Optional) t of Brighton Bridge - Preliminary (30% Level) Plan Package RW1.03 - 30% Design RW1.03 - Preliminary 30% Plan Package RW1.03 - Freliminary 30% Plan Package RW1.03 - Finalize	2 5 5 2 5 3 0 5 0 15 1 33 33 5 5 3	2 5 5 2 5 3 0 5 0 15 1 33 33 5 5	06-Jul-18 10-Jul-18 17-Jul-18 19-Jul-18 26-Jul-18 31-Jul-18 07-Aug-18 27-Aug-18 12-Jul-18 12-Jul-18 12-Jul-18	09-Jul-18 16-Jul-18 16-Jul-18 18-Jul-18 25-Jul-18 30-Jul-18 30-Jul-18 06-Aug-18 06-Aug-18 27-Aug-18 27-Aug-18 27-Aug-18 27-Aug-18 27-Jul-18 30-Jul-18	133 133 133 163 163 163 164 164 164 143 143 133 133 133		I RW1.03 - Roadway Alignment / Profile I RW1.03 - Concept Report I RW1.03 - Concept Package I RW1.03 - Prepare Concept Package I RW1.03 - QC / GJV / Interdiscipline I RW1.03 - Finalize Structural Concept Reports / Plans I RW1.03 - Finalize Structural Concept Reports and Plans to CJV I RW1.03 - Submit Structural Concept Reports and Plans to CJV I RW1.03 - GJV Document Processing I RW1.03 - Submit Structural Concept Reports and Plans to CDOT I RW1.03 - CDOT Review I RW1.03 - CDOT Review I RW1.03 - Comment Resolution Meeting (Optional) I RW1.03 - Preliminary 30% Plan Package I RW1.03 - Preliminary 30% Plan Package I RW1.03 - GC / GJV / Interdiscipline I RW1.03 - Finalize
	W1.03.1010 W1.03.1040 W1.03.1050 W1.03.1060 W1.03.1090 W1.03.1110 W1.03.1120 W1.03.1130 W1.03.1140 W1.03.1150 RW1.03.170 WB West W1.03.2000 W1.03.2020 W1.03.2050 W1.03.2060	RW1.03 - Roadway Alignment / Profile RW1.03 - Concept Report RW1.03 - Concept Plans RW1.03 - Prepare Concept Package RW1.03 - GC / CJV / Interdiscipline RW1.03 - Finalize Structural Concept Reports / Plans RW1.03 - Submit Structural Concept Reports and Plans to CJV RW1.03 - CJV Document Processing RW1.03 - Submit Structural Concept Reports and Plans to CDOT RW1.03 - CDOT Review RW1.03 - CDOT Review RW1.03 - Comment Resolution Meeting (Optional) t of Brighton Bridge - Preliminary (30% Level) Plan Package RW1.03 - 30% Design RW1.03 - Preliminary 30% Plan Package RW1.03 - Freliminary 30% Plan Package RW1.03 - Freliminary 30% Level) Plan Package RW1.03 - Freliminary 30% Level) Plan Package	2 5 5 2 5 3 0 5 0 15 1 33 33 5 5 3	2 5 5 2 5 3 0 5 0 15 1 33 33 5 5 3	06-Jul-18 10-Jul-18 10-Jul-18 17-Jul-18 19-Jul-18 26-Jul-18 31-Jul-18 27-Aug-18 12-Jul-18 12-Jul-18 12-Jul-18 12-Jul-18 12-Jul-18 19-Jul-18	09-Jul-18 16-Jul-18 16-Jul-18 18-Jul-18 25-Jul-18 30-Jul-18 06-Aug-18 06-Aug-18 27-Aug-18 27-Aug-18 27-Aug-18 27-Aug-18 30-Jul-18 30-Jul-18	133 133 133 163 163 163 164 164 164 143 143 133 133 133		I RW1.03 - Roadway Alignment / Profile II RW1.03 - Concept Report II RW1.03 - Concept Plans II RW1.03 - Concept Plans II RW1.03 - CC / CJV / Interdiscipline II RW1.03 - Finalize Structural Concept Reports / Plans II RW1.03 - Finalize Structural Concept Reports / Plans II RW1.03 - Submit Structural Concept Reports and Plans to CJV II RW1.03 - CJV Document Processing II RW1.03 - Submit Structural Concept Reports and Plans to CDOT II RW1.03 - CDOT Review II RW1.03 - CDOT Review II RW1.03 - Comment Resolution Meeting (Optional) II RW1.03 - Preliminary 30% Plan Package II RW1.03 - Preliminary 30% Plan Package II RW1.03 - Preliminary (30% Level) Plan Package Submittal II RW1.03 - Preliminary (30% Level) Plan Package Submittal
	W1.03.1010 W1.03.1040 W1.03.1050 W1.03.1060 W1.03.1090 W1.03.1110 W1.03.1110 W1.03.1120 W1.03.1130 W1.03.1150 RW1.03.1150 RW1.03.2000 W1.03.2000 W1.03.2000 W1.03.2050 W1.03.2060 W1.03.2070	RW1.03 - Roadway Alignment / Profile RW1.03 - Concept Report RW1.03 - Concept Plans RW1.03 - Prepare Concept Package RW1.03 - Prepare Concept Package RW1.03 - Finalize Structural Concept Reports / Plans RW1.03 - Submit Structural Concept Reports and Plans to CJV RW1.03 - CJV Document Processing RW1.03 - Submit Structural Concept Reports and Plans to CDOT RW1.03 - CDOT Review RW1.03 - CDOT Review RW1.03 - Comment Resolution Meeting (Optional) t of Brighton Bridge - Preliminary (30% Level) Plan Package RW1.03 - Preliminary 30% Plan Package RW1.03 - Freliminary 30% Plan Package RW1.03 - Freliminary (30% Level) Plan Package RW1.03 - Finalize RW1.03 - Preliminary (30% Level) Plan Package Submittal RW1.03 - CJV Document Processing	2 5 5 2 5 3 0 5 0 15 1 1 33 33 5 5 3 0 5 5 5 7 7 8 7 8 7 8 7 8 7 8 7 8 7 8 7 8	2 5 5 2 5 3 0 5 0 15 1 33 33 5 5 3 0	06-Jul-18 10-Jul-18 10-Jul-18 17-Jul-18 19-Jul-18 26-Jul-18 31-Jul-18 27-Aug-18 12-Jul-18 12-Jul-18 12-Jul-18 19-Jul-18	09-Jul-18 16-Jul-18 16-Jul-18 18-Jul-18 25-Jul-18 30-Jul-18 06-Aug-18 06-Aug-18 27-Aug-18 27-Aug-18 27-Aug-18 27-Aug-18 30-Jul-18 30-Jul-18	133 133 133 163 163 163 164 164 164 143 143 133 133 133 133		I RW1.03 - Roadway Alignment / Profile II RW1.03 - Concept Report I RW1.03 - Concept Report I RW1.03 - Concept Plans I RW1.03 - Prepare Concept Package I RW1.03 - Prepare Concept Package I RW1.03 - Prepare Concept Reports / Plans RW1.03 - Finalize Structural Concept Reports / Plans RW1.03 - Submit Structural Concept Reports and Plans to CJV I RW1.03 - GJV/Document Processing RW1.03 - Submit Structural Concept Reports and Plans to CDOT I RW1.03 - CDOT Review RW1.03 - Comment Resolution Meeting (Optional) RW1.03 - Preliminary 30% Plan Package RW1.03 - Preliminary 30% Plan Package Submittal RW1.03 - Preliminary (30% Level) Plan Package Submittal RW1.03 - CJV/Document Processing
	W1.03.1010 W1.03.1040 W1.03.1050 W1.03.1060 W1.03.1090 W1.03.1110 W1.03.1120 W1.03.1130 W1.03.1140 W1.03.1150 RW1.03.170 WB West W1.03.2000 W1.03.2020 W1.03.2050 W1.03.2060	RW1.03 - Roadway Alignment / Profile RW1.03 - Concept Report RW1.03 - Concept Plans RW1.03 - Prepare Concept Package RW1.03 - GC / CJV / Interdiscipline RW1.03 - Finalize Structural Concept Reports / Plans RW1.03 - Submit Structural Concept Reports and Plans to CJV RW1.03 - CJV Document Processing RW1.03 - Submit Structural Concept Reports and Plans to CDOT RW1.03 - CDOT Review RW1.03 - CDOT Review RW1.03 - Comment Resolution Meeting (Optional) t of Brighton Bridge - Preliminary (30% Level) Plan Package RW1.03 - 30% Design RW1.03 - Preliminary 30% Plan Package RW1.03 - Freliminary 30% Plan Package RW1.03 - Freliminary 30% Level) Plan Package RW1.03 - Freliminary 30% Level) Plan Package	2 5 5 2 5 3 0 5 0 15 1 33 33 5 5 3	2 5 5 2 5 3 0 5 0 15 1 33 33 5 5 3	06-Jul-18 10-Jul-18 10-Jul-18 17-Jul-18 19-Jul-18 26-Jul-18 31-Jul-18 27-Aug-18 12-Jul-18 12-Jul-18 12-Jul-18 12-Jul-18 12-Jul-18 19-Jul-18	09-Jul-18 16-Jul-18 16-Jul-18 18-Jul-18 25-Jul-18 30-Jul-18 06-Aug-18 06-Aug-18 27-Aug-18 27-Aug-18 27-Aug-18 27-Aug-18 30-Jul-18 30-Jul-18	133 133 133 163 163 163 164 164 164 143 143 133 133 133		I RW1.03 - Roadway Alignment / Profile II RW1.03 - Concept Report II RW1.03 - Concept Plans II RW1.03 - Concept Plans II RW1.03 - CC / CJV / Interdiscipline II RW1.03 - Finalize Structural Concept Reports / Plans II RW1.03 - Finalize Structural Concept Reports / Plans II RW1.03 - Submit Structural Concept Reports and Plans to CJV II RW1.03 - CJV Document Processing II RW1.03 - Submit Structural Concept Reports and Plans to CDOT II RW1.03 - CDOT Review II RW1.03 - CDOT Review II RW1.03 - Comment Resolution Meeting (Optional) II RW1.03 - Preliminary 30% Plan Package II RW1.03 - Preliminary 30% Plan Package II RW1.03 - Preliminary (30% Level) Plan Package Submittal II RW1.03 - Preliminary (30% Level) Plan Package Submittal
	W1.03.1010 W1.03.1040 W1.03.1050 W1.03.1060 W1.03.1100 W1.03.1110 W1.03.1110 W1.03.1120 W1.03.1130 W1.03.1140 W1.03.1150 RW1.03.1150 W1.03.2000 W1.03.2000 W1.03.2000 W1.03.2000 W1.03.2000 W1.03.2050 W1.03.2060 W1.03.2070 W1.03.2080	RW1.03 - Roadway Alignment / Profile RW1.03 - Concept Report RW1.03 - Concept Plans RW1.03 - Prepare Concept Package RW1.03 - Prepare Concept Package RW1.03 - Finalize Structural Concept Reports / Plans RW1.03 - Submit Structural Concept Reports and Plans to CJV RW1.03 - CJV Document Processing RW1.03 - Submit Structural Concept Reports and Plans to CDOT RW1.03 - CDOT Review RW1.03 - COMMENT Resolution Meeting (Optional) t of Brighton Bridge - Preliminary (30% Level) Plan Package RW1.03 - Preliminary 30% Plan Package RW1.03 - Preliminary (30% Level) Plan Package RW1.03 - Finalize RW1.03 - Preliminary (30% Level) Plan Package Submittal RW1.03 - CJV Document Processing RW1.03 - Submit Preliminary (30% Level) Plan Package to CDOT	2 5 5 2 5 3 0 5 0 15 1 1 33 33 5 5 3 0	2 5 5 2 5 3 0 5 0 15 1 33 33 5 5 3 0	06-Jul-18 10-Jul-18 10-Jul-18 17-Jul-18 19-Jul-18 26-Jul-18 07-Aug-18 27-Aug-18 12-Jul-18 12-Jul-18 12-Jul-18 19-Jul-18 26-Jul-18	09-Jul-18 16-Jul-18 16-Jul-18 18-Jul-18 25-Jul-18 30-Jul-18 30-Jul-18 06-Aug-18 06-Aug-18 27-Aug-18 27-Aug-18 27-Aug-18 27-Aug-18 30-Jul-18 30-Jul-18 30-Jul-18 30-Jul-18	133 133 133 163 163 163 164 164 164 143 133 133 133 133 133		I RW1.03 - Roadway Alignment / Profile II RW1.03 - Concept Report II RW1.03 - Concept Plans II RW1.03 - Prepare Concept Package II RW1.03 - QC / CJV / Interdiscipline II RW1.03 - Submit Structural Concept Reports / Plans II RW1.03 - Submit Structural Concept Reports and Plans to CJV II RW1.03 - CJV Document Processing II RW1.03 - Submit Structural Concept Reports and Plans to CDOT II RW1.03 - CDOT Review II RW1.03 - CDOT Review II RW1.03 - Comment Resolution Meeting (Optional): III RW1.03 - Preliminary 30% Plan Package II RW1.03 - QC / CJV Interdiscipline II RW1.03 - Finalize II RW1.03 - Frenize II RW1.03 - Frenize II RW1.03 - Submit Preliminary (30% Level) Plan Package Submittal II RW1.03 - Submit Preliminary (30% Level) Plan Package to CDOT
	W1.03.1010 W1.03.1040 W1.03.1050 W1.03.1060 W1.03.1100 W1.03.1110 W1.03.1110 W1.03.1120 W1.03.1130 W1.03.1140 W1.03.1150 RW1.03.1150 W1.03.2000 W1.03.2000 W1.03.2000 W1.03.2000 W1.03.2000 W1.03.2050 W1.03.2060 W1.03.2070 W1.03.2090	RW1.03 - Roadway Alignment / Profile RW1.03 - Concept Report RW1.03 - Concept Plans RW1.03 - Prepare Concept Package RW1.03 - Prepare Concept Package RW1.03 - Finalize Structural Concept Reports / Plans RW1.03 - Submit Structural Concept Reports and Plans to CJV RW1.03 - CJV Document Processing RW1.03 - Submit Structural Concept Reports and Plans to CDOT RW1.03 - CDOT Review RW1.03 - Comment Resolution Meeting (Optional) t of Brighton Bridge - Preliminary (30% Level) Plan Package RW1.03 - Preliminary 30% Plan Package RW1.03 - Preliminary (30% Level) Plan Package RW1.03 - Preliminary (30% Level) Plan Package RW1.03 - Finalize RW1.03 - Preliminary (30% Level) Plan Package Submittal RW1.03 - CJV Document Processing RW1.03 - Submit Preliminary (30% Level) Plan Package to CDOT	2 5 5 2 5 3 0 5 0 15 1 33 33 5 5 5 3 0	2 5 5 2 5 3 0 5 0 15 1 33 33 5 5 3 0	06-Jul-18 10-Jul-18 10-Jul-18 17-Jul-18 19-Jul-18 26-Jul-18 07-Aug-18 27-Aug-18 12-Jul-18 12-Jul-18 12-Jul-18 19-Jul-18 26-Jul-18 31-Jul-18	09-Jul-18 16-Jul-18 16-Jul-18 18-Jul-18 25-Jul-18 30-Jul-18 30-Jul-18 06-Aug-18 06-Aug-18 27-Aug-18 27-Aug-18 27-Aug-18 27-Jul-18 30-Jul-18 30-Jul-18 30-Jul-18 30-Jul-18 30-Jul-18 30-Jul-18 30-Aug-18 06-Aug-18	133 133 133 163 163 163 164 164 164 143 133 133 133 133 133 133		I RW1.03 - Roadway Alignment / Profile II RW1.03 - Concept Report II RW1.03 - Concept Plans II RW1.03 - Prepare Concept Package II RW1.03 - QC / CJV / Interdiscipline II RW1.03 - QC / CJV / Interdiscipline II RW1.03 - Submit Structural Concept Reports / Plans RW1.03 - Submit Structural Concept Reports and Plans to CJV II RW1.03 - CJV Document Processing RW1.03 - Submit Structural Concept Reports and Plans to CDOT II RW1.03 - CDOT Review II RW1.03 - CDOT Review II RW1.03 - Comment Resolution Meeting (Optional): II RW1.03 - Preliminary 30% Plan Package II RW1.03 - QC / CJV / Interdiscipline II RW1.03 - Finalize RW1.03 - Preliminary (30% Level) Plan Package Submittal II RW1.03 - Submit Preliminary (30% Level) Plan Package to CDOT
	W1.03.1010 W1.03.1040 W1.03.1050 W1.03.1060 W1.03.1100 W1.03.1110 W1.03.1120 W1.03.1130 W1.03.1140 W1.03.1150 W1.03.1150 W1.03.2000 W1.03.2000 W1.03.2000 W1.03.2000 W1.03.2050 W1.03.2060 W1.03.2080 W1.03.2090 W1.03.2090 W1.03.2090	RW1.03 - Roadway Alignment / Profile RW1.03 - Concept Report RW1.03 - Concept Plans RW1.03 - Prepare Concept Package RW1.03 - Prepare Concept Package RW1.03 - Finalize Structural Concept Reports / Plans RW1.03 - Submit Structural Concept Reports and Plans to CJV RW1.03 - CJV Document Processing RW1.03 - Submit Structural Concept Reports and Plans to CDOT RW1.03 - CDOT Review RW1.03 - Comment Resolution Meeting (Optional) t of Brighton Bridge - Preliminary (30% Level) Plan Package RW1.03 - Preliminary 30% Plan Package RW1.03 - Preliminary (30% Level) Plan Package RW1.03 - Finalize RW1.03 - Freliminary (30% Level) Plan Package Submittal RW1.03 - Submit Preliminary (30% Level) Plan Package to CDOT RW1.03 - Submit Preliminary (30% Level) Plan Package to CDOT	2 5 5 2 5 3 0 5 0 15 1 33 33 5 5 5 0	2 5 5 2 5 3 0 5 0 15 1 33 33 5 5 0 5 0	06-Jul-18 10-Jul-18 10-Jul-18 17-Jul-18 19-Jul-18 26-Jul-18 31-Jul-18 07-Aug-18 27-Aug-18 12-Jul-18 12-Jul-18 19-Jul-18 26-Jul-18 31-Jul-18 31-Jul-18 27-Aug-18 31-Jul-18	09-Jul-18 16-Jul-18 16-Jul-18 18-Jul-18 25-Jul-18 30-Jul-18 30-Jul-18 06-Aug-18 06-Aug-18 27-Aug-18 27-Aug-18 27-Aug-18 27-Jul-18 30-Jul-18 30-Jul-18 30-Jul-18 30-Jul-18 30-Jul-18 30-Jul-18 30-Aug-18 06-Aug-18 27-Aug-18	133 133 133 163 163 163 164 164 164 143 133 133 133 133 133 133 143		I RW1.03 - Roadway Alignment / Profile II RW1.03 - Concept Report II RW1.03 - Concept Plans II RW1.03 - Prepare Concept Package II RW1.03 - QC / CJV / Interdiscipline II RW1.03 - Submit Structural Concept Reports / Plans II RW1.03 - Submit Structural Concept Reports and Plans to CJV II RW1.03 - CJV Document Processing II RW1.03 - Submit Structural Concept Reports and Plans to CDOT II RW1.03 - CDOT Review II RW1.03 - CDOT Review II RW1.03 - Comment Resolution Meeting (Optional): III RW1.03 - Preliminary 30% Plan Package II RW1.03 - QC / CJV Interdiscipline II RW1.03 - Finalize II RW1.03 - Frenize II RW1.03 - Frenize II RW1.03 - Submit Preliminary (30% Level) Plan Package Submittal II RW1.03 - Submit Preliminary (30% Level) Plan Package to CDOT
	W1.03.1010 W1.03.1040 W1.03.1050 W1.03.1060 W1.03.1100 W1.03.1110 W1.03.1110 W1.03.1130 W1.03.1140 W1.03.1150 W1.03.1150 RW1.03.2000 W1.03.2000 W1.03.2000 W1.03.2050 W1.03.2060 W1.03.2070 W1.03.2080 W1.03.2090 W1.03.2100 RW1.03.170 WB West	RW1.03 - Roadway Alignment / Profile RW1.03 - Concept Report RW1.03 - Concept Plans RW1.03 - Prepare Concept Package RW1.03 - Prepare Concept Package RW1.03 - Finalize Structural Concept Reports / Plans RW1.03 - Submit Structural Concept Reports and Plans to CJV RW1.03 - CJV Document Processing RW1.03 - Submit Structural Concept Reports and Plans to CDOT RW1.03 - CDOT Review RW1.03 - Comment Resolution Meeting (Optional) t of Brighton Bridge - Preliminary (30% Level) Plan Package RW1.03 - Preliminary 30% Plan Package RW1.03 - Preliminary (30% Level) Plan Package RW1.03 - Finalize RW1.03 - Freliminary (30% Level) Plan Package Submittal RW1.03 - Submit Preliminary (30% Level) Plan Package to CDOT RW1.03 - CDOT Review - 30% RW1.03 - CDOT Review - 30% RW1.03 - Comment Resolution Meeting (Optional) t of Brighton Bridge - Final (100% Level) Plan Package	2 5 5 2 5 3 0 5 0 15 1 33 33 5 5 5 0 15 1 1 15 1 1 15 1 15	2 5 5 2 5 3 0 5 0 15 1 33 33 5 5 0 5 0	06-Jul-18 10-Jul-18 10-Jul-18 17-Jul-18 19-Jul-18 26-Jul-18 07-Aug-18 27-Aug-18 12-Jul-18 12-Jul-18 12-Jul-18 131-Jul-18 131-Jul-18 131-Jul-18 26-Jul-18 31-Jul-18 31-Jul-18 31-Jul-18	09-Jul-18 16-Jul-18 16-Jul-18 18-Jul-18 25-Jul-18 30-Jul-18 30-Jul-18 06-Aug-18 06-Aug-18 27-Aug-18 27-Aug-18 27-Aug-18 30-Jul-18 30-Jul-18 30-Jul-18 30-Jul-18 30-Jul-18 30-Jul-18 30-Jul-18 30-Jul-18 30-Aug-18 06-Aug-18 27-Aug-18 27-Aug-18	133 133 133 163 163 163 164 164 164 143 133 133 133 133 133 133 143 143		I RW1.03 - RoadwayAlignment / Profile II RW1.03 - Concept Report II RW1.03 - Concept Plans II RW1.03 - Prelarie Concept Package II RW1.03 - Prelarie Concept Package II RW1.03 - Finalize Structural Concept Reports / Plans II RW1.03 - Finalize Structural Concept Reports / Plans II RW1.03 - Finalize Structural Concept Reports and Plans to CJV. II RW1.03 - CJV:Document Processing II RW1.03 - CJV:Document Processing II RW1.03 - Submit Structural Concept Reports and Plans to CDOT III RW1.03 - CDOT Review II RW1.03 - CDOT Review II RW1.03 - COmment Resolution Meeting (Optional); II RW1.03 - Preliminary 30% Plan Package II RW1.03 - Preliminary 30% Plan Package II RW1.03 - Preliminary 30% Level) Plan Package Submittal II RW1.03 - Finalize II RW1.03 - CJV:Document Processing II RW1.03 - CJV:Document Processing II RW1.03 - CJD/Document Processing II RW1.03 - CDOT Review 30% II RW1.03 - CDOT Review 30% II RW1.03 - CDOT Review 30% II RW1.03 - CDOT Review 30% II RW1.03 - CDOT Review 30%
	W1.03.1010 W1.03.1040 W1.03.1050 W1.03.1060 W1.03.1100 W1.03.1110 W1.03.1120 W1.03.1130 W1.03.1140 W1.03.1150 W1.03.1150 W1.03.2000 W1.03.2000 W1.03.2000 W1.03.2000 W1.03.2050 W1.03.2060 W1.03.2080 W1.03.2090 W1.03.2090 W1.03.2090	RW1.03 - Roadway Alignment / Profile RW1.03 - Concept Report RW1.03 - Concept Plans RW1.03 - Prepare Concept Package RW1.03 - Prepare Concept Package RW1.03 - Finalize Structural Concept Reports / Plans RW1.03 - Submit Structural Concept Reports and Plans to CJV RW1.03 - CJV Document Processing RW1.03 - Submit Structural Concept Reports and Plans to CDOT RW1.03 - CDOT Review RW1.03 - Comment Resolution Meeting (Optional) t of Brighton Bridge - Preliminary (30% Level) Plan Package RW1.03 - Preliminary 30% Plan Package RW1.03 - Preliminary (30% Level) Plan Package RW1.03 - Finalize RW1.03 - Freliminary (30% Level) Plan Package Submittal RW1.03 - Submit Preliminary (30% Level) Plan Package to CDOT RW1.03 - Submit Preliminary (30% Level) Plan Package to CDOT	2 5 5 2 5 3 0 5 0 15 1 33 33 5 5 5 0	2 5 5 2 5 3 0 5 0 15 1 33 33 5 5 0 5 0	06-Jul-18 10-Jul-18 10-Jul-18 17-Jul-18 19-Jul-18 26-Jul-18 07-Aug-18 27-Aug-18 12-Jul-18 12-Jul-18 12-Jul-18 131-Jul-18 131-Jul-18 131-Jul-18 26-Jul-18 31-Jul-18 31-Jul-18 31-Jul-18	09-Jul-18 16-Jul-18 16-Jul-18 18-Jul-18 25-Jul-18 30-Jul-18 30-Jul-18 06-Aug-18 06-Aug-18 27-Aug-18 27-Aug-18 27-Aug-18 27-Jul-18 30-Jul-18 30-Jul-18 30-Jul-18 30-Jul-18 30-Jul-18 30-Jul-18 30-Aug-18 06-Aug-18 27-Aug-18	133 133 133 163 163 163 164 164 164 143 133 133 133 133 133 133 143		I RW1.03 - Roadway Alignment / Profile II RW1.03 - Concept Report II RW1.03 - Concept Plans II RW1.03 - Prepare Concept Package II RW1.03 - QC / CJV / Interdiscipline II RW1.03 - QC / CJV / Interdiscipline II RW1.03 - Submit Structural Concept Reports / Plans RW1.03 - Submit Structural Concept Reports and Plans to CJV II RW1.03 - CJV Document Processing RW1.03 - Submit Structural Concept Reports and Plans to CDOT II RW1.03 - CDOT Review II RW1.03 - CDOT Review II RW1.03 - Comment Resolution Meeting (Optional): II RW1.03 - Preliminary 30% Plan Package II RW1.03 - QC / CJV / Interdiscipline II RW1.03 - Finalize RW1.03 - Preliminary (30% Level) Plan Package Submittal II RW1.03 - Submit Preliminary (30% Level) Plan Package to CDOT
Rema	W1.03.1010 W1.03.1040 W1.03.1050 W1.03.1060 W1.03.1090 W1.03.1110 W1.03.1110 W1.03.1120 W1.03.1130 W1.03.1150 RW1.03.1150 RW1.03.1000 W1.03.2000 W1.03.2000 W1.03.2050 W1.03.2050 W1.03.2060 W1.03.2080 W1.03.2090 W1.03.2090 W1.03.2090 W1.03.2100 RW1.03.170 WB West W1.03.2090 W1.03.2090 W1.03.2090 W1.03.2100 RW1.03.170 WB West	RW1.03 - Roadway Alignment / Profile RW1.03 - Concept Report RW1.03 - Concept Plans RW1.03 - Prepare Concept Package RW1.03 - GC / CJV / Interdiscipline RW1.03 - Finalize Structural Concept Reports / Plans RW1.03 - Submit Structural Concept Reports and Plans to CJV RW1.03 - CJV Document Processing RW1.03 - Submit Structural Concept Reports and Plans to CDOT RW1.03 - CDOT Review RW1.03 - COMMENT Resolution Meeting (Optional) tof Brighton Bridge - Preliminary (30% Level) Plan Package RW1.03 - Sow Design RW1.03 - Preliminary 30% Plan Package RW1.03 - Preliminary 30% Plan Package RW1.03 - Finalize RW1.03 - Preliminary (30% Level) Plan Package Submittal RW1.03 - CJV Document Processing RW1.03 - Submit Preliminary (30% Level) Plan Package to CDOT RW1.03 - Submit Preliminary (30% Level) Plan Package to CDOT RW1.03 - CDOT Review - 30% RW1.03 - COMMENT Resolution Meeting (Optional) tof Brighton Bridge - Final (100% Level) Plan Package RW1.03 - 100% Design	2 5 5 2 5 3 0 5 0 15 1 33 33 5 5 0 5 0 15 1 1 7 6 7 6	2 5 5 2 5 3 0 5 0 15 1 33 33 5 5 0 5 0 15 1 7 6 7 6	06-Jul-18 10-Jul-18 10-Jul-18 17-Jul-18 19-Jul-18 26-Jul-18 07-Aug-18 27-Aug-18 12-Jul-18 12-Jul-18 12-Jul-18 19-Jul-18 26-Jul-18 27-Aug-18 28-Aug-18 28-Aug-18	09-Jul-18 16-Jul-18 16-Jul-18 18-Jul-18 25-Jul-18 30-Jul-18 30-Jul-18 06-Aug-18 06-Aug-18 27-Aug-18 27-Aug-18 27-Aug-18 30-Jul-18 30-Jul-18 30-Jul-18 30-Jul-18 30-Jul-18 30-Jul-18 30-Jul-18 30-Jul-18 30-Aug-18 06-Aug-18 27-Aug-18 27-Aug-18	133 133 133 163 163 163 164 164 164 143 133 133 133 133 133 133 143 143		RW1.03 - Roadway Alignment / Profile RW1.03 - Concept Report RW1.03 - Concept Plans RW1.03 - Prepare Concept Package RW1.03 - Prepare Concept Package RW1.03 - Prepare Concept Package RW1.03 - Prepare Concept Reports / Plans RW1.03 - Submit Structural Concept Reports and Plans to CJV
	W1.03.1010 W1.03.1040 W1.03.1050 W1.03.1060 W1.03.1100 W1.03.1110 W1.03.1110 W1.03.1120 W1.03.1130 W1.03.1150 W1.03.1150 W1.03.2000 W1.03.2000 W1.03.2000 W1.03.2050 W1.03.2060 W1.03.2070 W1.03.2080 W1.03.2090 W1.03.2100 W1.03.2100 W1.03.2100 W1.03.3000 W1.03.3000	RW1.03 - Roadway Alignment / Profile RW1.03 - Concept Report RW1.03 - Concept Plans RW1.03 - Prepare Concept Package RW1.03 - GC / CJV / Interdiscipline RW1.03 - Finalize Structural Concept Reports / Plans RW1.03 - Submit Structural Concept Reports and Plans to CJV RW1.03 - CJV Document Processing RW1.03 - Submit Structural Concept Reports and Plans to CDOT RW1.03 - CDOT Review RW1.03 - Comment Resolution Meeting (Optional) t of Brighton Bridge - Preliminary (30% Level) Plan Package RW1.03 - Submit Structural Concept Reports and Plans to CDOT to Brighton Bridge - Preliminary (30% Level) Plan Package RW1.03 - Submit Preliminary 30% Plan Package RW1.03 - Preliminary 30% Plan Package RW1.03 - Finalize RW1.03 - Finalize RW1.03 - CJV Document Processing RW1.03 - CJV Document Processing RW1.03 - Submit Preliminary (30% Level) Plan Package to CDOT RW1.03 - CDOT Review - 30% RW1.03 - COMMENT - 30% RW1.03 - Comment Resolution Meeting (Optional) t of Brighton Bridge - Final (100% Level) Plan Package RW1.03 - 100% Design	2 5 5 2 5 3 0 5 0 15 1 33 33 5 5 0 5 0 15 1 1 7 6 7 6	2 5 5 2 5 3 0 5 0 15 1 33 33 5 5 0 5 0 15 1 7 6 7 6	06-Jul-18 10-Jul-18 10-Jul-18 17-Jul-18 19-Jul-18 26-Jul-18 07-Aug-18 27-Aug-18 12-Jul-18 12-Jul-18 12-Jul-18 131-Jul-18 131-Jul-18 131-Jul-18 26-Jul-18 31-Jul-18 31-Jul-18 31-Jul-18	09-Jul-18 16-Jul-18 16-Jul-18 18-Jul-18 25-Jul-18 30-Jul-18 30-Jul-18 06-Aug-18 06-Aug-18 27-Aug-18 27-Aug-18 27-Aug-18 30-Jul-18 30-Jul-18 30-Jul-18 30-Jul-18 30-Jul-18 30-Jul-18 30-Jul-18 30-Jul-18 30-Aug-18 06-Aug-18 27-Aug-18 27-Aug-18	133 133 133 163 163 163 164 164 164 143 133 133 133 133 133 133 143 143		I RW1.03 - RoadwayAlignment / Profile II RW1.03 - Concept Report II RW1.03 - Concept Plans II RW1.03 - Prelarie Concept Package II RW1.03 - Prelarie Concept Package II RW1.03 - Finalize Structural Concept Reports / Plans II RW1.03 - Finalize Structural Concept Reports / Plans II RW1.03 - Finalize Structural Concept Reports and Plans to CJV. II RW1.03 - CJV:Document Processing II RW1.03 - CJV:Document Processing II RW1.03 - Submit Structural Concept Reports and Plans to CDOT III RW1.03 - CDOT Review II RW1.03 - CDOT Review II RW1.03 - COmment Resolution Meeting (Optional); II RW1.03 - Preliminary 30% Plan Package II RW1.03 - Preliminary 30% Plan Package II RW1.03 - Preliminary 30% Level) Plan Package Submittal II RW1.03 - Finalize II RW1.03 - CJV:Document Processing II RW1.03 - CJV:Document Processing II RW1.03 - CJD/Document Processing II RW1.03 - CDOT Review 30% II RW1.03 - CDOT Review 30% II RW1.03 - CDOT Review 30% II RW1.03 - CDOT Review 30% II RW1.03 - CDOT Review 30%
Actua	W1.03.1010 W1.03.1040 W1.03.1050 W1.03.1060 W1.03.1100 W1.03.1110 W1.03.1110 W1.03.1120 W1.03.1130 W1.03.1140 W1.03.1150 RW1.03.2000 W1.03.2000 W1.03.2010 W1.03.2050 W1.03.2060 W1.03.2070 W1.03.2090 W1.03.2100 RW1.03.2100 RW1.03.2100 RW1.03.2100 RW1.03.3000 W1.03.3000 W1.03.3000 W1.03.3000 W1.03.2090 W1.03.2090 W1.03.2090 W1.03.2090 W1.03.2090 W1.03.3000	RW1.03 - Roadway Alignment / Profile RW1.03 - Concept Report RW1.03 - Concept Plans RW1.03 - Prepare Concept Package RW1.03 - Prepare Concept Package RW1.03 - Gold / Gold / Interdiscipline RW1.03 - Finalize Structural Concept Reports / Plans RW1.03 - Submit Structural Concept Reports and Plans to CJV RW1.03 - CJV Document Processing RW1.03 - Submit Structural Concept Reports and Plans to CDOT RW1.03 - CDOT Review RW1.03 - Comment Resolution Meeting (Optional) t of Brighton Bridge - Preliminary (30% Level) Plan Package RW1.03 - Oc / CJV / Interdiscipline RW1.03 - Preliminary 30% Plan Package RW1.03 - Preliminary (30% Level)Plan Package Submittal RW1.03 - Freliminary (30% Level)Plan Package to CDOT RW1.03 - Submit Preliminary (30% Level)Plan Package to CDOT RW1.03 - CDOT Review - 30% RW1.03 - Comment Resolution Meeting (Optional) t of Brighton Bridge - Final (100% Level) Plan Package RW1.03 - 100% Design Remaining Work Critical Remaining Work	2 5 5 2 5 3 0 5 0 15 1 33 33 5 5 3 0 5 0 15 1 76 76	2 5 5 2 5 3 0 5 0 15 1 33 33 5 5 3 0 5 0 15 1 76 76	06-Jul-18 10-Jul-18 10-Jul-18 17-Jul-18 19-Jul-18 26-Jul-18 07-Aug-18 27-Aug-18 12-Jul-18 12-Jul-18 12-Jul-18 19-Jul-18 26-Jul-18 27-Aug-18 28-Aug-18 28-Aug-18 28-Aug-18	09-Jul-18 16-Jul-18 16-Jul-18 18-Jul-18 25-Jul-18 30-Jul-18 30-Jul-18 06-Aug-18 06-Aug-18 27-Aug-18 27-Aug-18 27-Aug-18 30-Jul-18 30-Jul-18 30-Jul-18 30-Jul-18 30-Jul-18 30-Jul-18 30-Jul-18 30-Jul-18 30-Aug-18 06-Aug-18 27-Aug-18 27-Aug-18	133 133 133 163 163 163 164 164 164 143 133 133 133 133 133 133 143 143		I RW1.03 - RodadwayAligniment? Profile I RW1.03 - Concept Report I RW1.03 - Concept Plans I RW1.03 - Prepare Concept Package I RW1.03 - Prepare Concept Package I RW1.03 - Prepare Concept Reports / Plans I RW1.03 - Submit Structural Concept Reports / Plans I RW1.03 - Submit Structural Concept Reports and Plans to CJV I RW1.03 - Submit Structural Concept Reports and Plans to CJV I RW1.03 - Submit Structural Concept Reports and Plans to CDOT I RW1.03 - Submit Structural Concept Reports and Plans to CDOT I RW1.03 - Submit Structural Concept Reports and Plans to CDOT I RW1.03 - CDOTT Review I RW1.03 - Comment Resolution Meeting (Optional); I RW1.03 - Preliminary 30% Plan Package I RW1.03 - Preliminary 30% Plan Package I RW1.03 - Preliminary 30% Level)Plan Package Submittal I RW1.03 - Submit Preliminary (30% Level)Plan Package Submittal I RW1.03 - Submit Preliminary (30% Level)Plan Package to CDOT I RW1.03 - Submit Preliminary (30% Level)Plan Package to CDOT I RW1.03 - CDOTT Review - 30% I RW1.03 - Comment Resolution Meeting (Optional); RW1.03 - Comment Resolution Meeting (Optional);
Actua	W1.03.1010 W1.03.1040 W1.03.1050 W1.03.1060 W1.03.1090 W1.03.1110 W1.03.1110 W1.03.1120 W1.03.1130 W1.03.1150 RW1.03.1150 RW1.03.2000 W1.03.2010 W1.03.2050 W1.03.2060 W1.03.2070 W1.03.2080 W1.03.2090 W1.03.2100 RW1.03.2100 RW1.03.3000 W1.03.3000 W1.03.3000	RW1.03 - Roadway Alignment / Profile RW1.03 - Concept Report RW1.03 - Concept Plans RW1.03 - Prepare Concept Package RW1.03 - GC / CJV / Interdiscipline RW1.03 - Finalize Structural Concept Reports / Plans RW1.03 - Submit Structural Concept Reports and Plans to CJV RW1.03 - CJV Document Processing RW1.03 - Submit Structural Concept Reports and Plans to CDOT RW1.03 - CDOT Review RW1.03 - Comment Resolution Meeting (Optional) t of Brighton Bridge - Preliminary (30% Level) Plan Package RW1.03 - Submit Structural Concept Reports and Plans to CDOT to Brighton Bridge - Preliminary (30% Level) Plan Package RW1.03 - Submit Preliminary 30% Plan Package RW1.03 - Preliminary 30% Plan Package RW1.03 - Finalize RW1.03 - Finalize RW1.03 - CJV Document Processing RW1.03 - CJV Document Processing RW1.03 - Submit Preliminary (30% Level) Plan Package to CDOT RW1.03 - CDOT Review - 30% RW1.03 - COMMENT - 30% RW1.03 - Comment Resolution Meeting (Optional) t of Brighton Bridge - Final (100% Level) Plan Package RW1.03 - 100% Design	2 5 5 2 5 3 0 5 0 15 1 33 33 5 5 0 5 0 0 15 1 76 76	2 5 5 2 5 3 0 5 0 15 1 33 33 5 5 3 0 5 0 15 1 76 76	06-Jul-18 10-Jul-18 10-Jul-18 17-Jul-18 19-Jul-18 26-Jul-18 07-Aug-18 27-Aug-18 12-Jul-18 12-Jul-18 12-Jul-18 19-Jul-18 26-Jul-18 27-Aug-18 28-Aug-18 28-Aug-18 28-Aug-18	09-Jul-18 16-Jul-18 16-Jul-18 18-Jul-18 25-Jul-18 30-Jul-18 30-Jul-18 06-Aug-18 06-Aug-18 27-Aug-18 27-Aug-18 27-Aug-18 30-Jul-18 30-Jul-18 30-Jul-18 30-Jul-18 30-Jul-18 30-Jul-18 30-Jul-18 30-Jul-18 30-Aug-18 06-Aug-18 27-Aug-18 27-Aug-18	133 133 133 163 163 163 164 164 164 143 133 133 133 133 133 133 143 143		RW1.03 - Roadway Alignment / Profile RW1.03 - Concept Report RW1.03 - Concept Plans RW1.03 - Prepare Concept Package RW1.03 - Prepare Concept Package RW1.03 - Prepare Concept Package RW1.03 - Prepare Concept Reports / Plans RW1.03 - Submit Structural Concept Reports and Plans to CJV



A	ctivity Name	Orgl Dur	Rem Du	ur Start	Finish	Total Float	2017		2018	2019 2020 2021 2022 2023
■ W1.03.3010 F	RW1.03 - Roadway Geometry Check	3	3	28-Aug-18	30-Aug-18	143	JJJS	14	JJA	RW1.03 - Roadway Geometry Check
	RW1.03 - Final Geotechnical Report	5	5	28-Aug-18	04-Sep-18	143			1 1 1 1 1	RW1.03 - Final Geotechnical Report
	RW1.03 - Prepare 100% Design	10	10	28-Aug-18	· · · · · · · · · · · · · · · · · · ·	143			F -I - + - F -I -	RW1.03 + Prepare 100% Design
			0	20-Aug-10					1 1 1 T L	
	RW1.03 - Internal 60% Design Package	0	-		11-Sep-18	143				RW1.03 - Internal 60% Design Package
	RW1.03 - Independent Design Check	5	5	12-Sep-18	18-Sep-18	143				RW1;03 - Independent Design Check
■ W1.03.3060 F	RW1.03 - Comment Resolution Meeting	1	1	19-Sep-18	19-Sep-18	143	네 : : : : :	111111		RW:1:03 - Comment Resolution:Meeting
W 1.03.3070	RW1.03 - Design Revisions	3	3	24-Sep-18	26-Sep-18	143	8			RW1.03:- Design: Revisions:
■ W1.03.3080 F	RW1.03 - Drawing Revisions (CADD)	3	3	24-Sep-18	26-Sep-18	143				RW 1:03: - Drawling Revisions (CADD)
■ W1.03.3090 F	RW1.03 - Special Provisions	2	2	25-Sep-18	26-Sep-18	143			11111	RW1.03:- Special Provisions
	RW1.03 - 100% Plan Package	5	5	27-Sep-18	03-Oct-18	143	H! ! ! ! ! ! !			RW1.03 - 100% Plan Package
	Ţ .	5	5	04-Oct-18	10-Oct-18	143				I RW1.03 - QC / CJV / Interdiscipline
	RW1.03 - QC / CJV / Interdiscipline		-		-	-				
	RW1.03 - Final Design	5	5	11-Oct-18	17-Oct-18	143			H -1- + - H -1-	RWI1:03 - Final Design
■ W1.03.3150 F	RW1.03 - Submit Final (100% Level) Plan Package to CJV	0	0		17-Oct-18	143				♦ RW1:03 - Submit Final (100% Level) Plan Padkage to CUV
■ W1.03.3160 F	RW1.03 - CJV Document Processing	4	4	18-Oct-18	23-Oct-18	143	3			I RW1:03 - CUV Document Processing
■ W1.03.3170 F	RW1.03 - Submit Final (100% Level) Plan Package to CDOT	0	0		23-Oct-18	143	3			♦ RW1:03 - Submit Final (100% Level) Plan Package to CDOT
■ W1.03.3180 F	RW1.03 - CDOT Review - 100%	15	15	21-Nov-18	13-Dec-18	143				□ : RW1.03 - ¢DФТ Review - 100%
■ W1.03.3190 F	RW1.03 - Comment Resolution Meeting (Mandatory)	1	1	14-Dec-18	14-Dec-18	143				I : RW:1.03 - Comment Resolution Meeting (Mandatory):
BW1 03 - IZO WB West of Brid	hton Bridge - Release for Construction (RFC)	48	48	10-Dec-18	15-Feb-19	143				
	RW1.03 - Release for Construction (RFC)	48	48	10-Dec-18	15-Feb-19	143				RW11:03 - Réléase for Construction (RFC)
	, ,				-					
	RW1.03 - Design/Drawings Revisions	10	10	10-Dec-18	21-Dec-18	143	H! ! ! ! ! ! !			RW1:03 - Design/Drawings Revisions
	RW1.03 - Update Special Provisions	5	5	17-Dec-18	21-Dec-18	143				RW1:03 - Update Special Provisions
■ W1.03.4030 F	RW1.03 - RFC Documents	3	3	24-Dec-18	27-Dec-18	143	4-1-1-1-1-1-			I: RW1:03:-RFC:Documents:
■ W1.03.4060 F	RW1.03 - QC / CJV / Interdiscipline	5	5	28-Dec-18	04-Jan-19	143	3			II : RW1.03 -; QC /, CJV; / Interdiscipline :
■ W1.03.4070 F	RW1.03 - Finalize RFC Package	6	6	07-Jan-19	14-Jan-19	143	8			II RW1:03 - Finalize RFC Pabkage
■ W1.03.4080 F	RW1.03 - Release for Construction (RFC) Submittal to CJV	0	0		14-Jan-19	143				◆ RW1.03 - Release for Construction (RFC) Submittal to CJV
	RW1.03 - CJV Document Processing	5	5	15-Jan-19	21-Jan-19	143	HI 1 1 1 1 1 1			II RW1:03 - CJV Document Processing
	RW1.03 - Release for Construction (RFC) Submittal to CDOT	0	0	10 0011 10	21-Jan-19	143				◆ RW1:03 - Release for Construction (RFC) Submittal to CDOT
	NW 00 ODOT D : DEC	10	- 10	00 1 40	07.5.1.40					
	RW1.03 - CDOT Review - RFC	13	13	22-Jan-19	07-Feb-19	143				□ RW1.03 - CDOT Review - RFC
■ W1.03.4120 F	RW1.03 - Comment Resolution Meeting	1	1	08-Feb-19	08-Feb-19	143	4 : : : : :			: : : RW1.03 - Comment Resolution Meeting
■ W1.03.4130 F	RW1.03 - Acceptance	0	0		08-Feb-19	143	BH : : : : :			♦ RW1.03 - Acceptance
■ W1.03.4140 F	RW1.03 - Final	5	5	11-Feb-19	15-Feb-19	143				II RW1.03 - Final
■ W1.03.4150 F	RW1.03 - RFC Documents to Field	0	0		15-Feb-19	143				♦ RW1,03 - RFC Documents to Field
RW1.06 - I70 WB East of Brighton		141	141	24-Sep-18	12-Apr-19	103			<u>} </u>	
<u> </u>	hton Bridge - Structural Concept Reports / Plans	40	40	24-Sep-18		124				
							= 		: : : : <u>:</u>	
	RW1.06 - Structural Concept Reports / Plans	40	40	24-Sep-18		124				RW1:06 - Structural Concept Reports / Plans
W1.06.1010 F	RW1.06 - Roadway Alignment / Profile	2	2	24-Sep-18	25-Sep-18	78				RW 1.06: - Roadway Alignment / Profile
■ W1.06.1020 F	RW1.06 - Preliminary Geotechnical Report	5	5	24-Sep-18	28-Sep-18	75			<u> </u>	:RW1:06 -: Preliminary Geotechnical Report
■ W1.06.1030 F	RW1.06 - Conceptual Design / Layout	3	3	26-Sep-18	28-Sep-18	75	5		11111	RW 1.06 - Conceptual Design:/ Layout
■ W1.06.1040 F	RW1.06 - Concept Report	5	5	01-Oct-18	05-Oct-18	75	5		i i i i i	RW1.06 - Concept Report
	RW1.06 - Concept Plans	5	5	01-Oct-18	05-Oct-18	75				RW1.06 - Concept Plans
		2	2	08-Oct-18	09-Oct-18	75			1 1 1 1 1	RW1.06 - Prepare Concept Package
	RW1.06 - Prepare Concept Package						-11 : : : : : :			
	RW1.06 - QC / CJV / Interdiscipline	5	5	10-Oct-18	16-Oct-18	123				RW1.06 - QC / CJV / Interdiscipline
	RW1.06 - Finalize Structural Concept Reports / Plans	3	3	17-Oct-18	19-Oct-18	123				I: RW:1:06 - Finalize Structural Concept Reports:/ Plans
W 1.06.1110	RW1.06 - Submit Structural Concept Reports and Plans to CJV	0	0		19-Oct-18	123	³			RWi1:06 - Submit Structural Concept Reports and Plans to CJV
■ W1.06.1120 F	RW1.06 - CJV Document Processing	5	5	22-Oct-18	26-Oct-18	124				I: RW1:06-CUV Document Processing
■ W1.06.1130 F	RW1.06 - Submit Structural Concept Reports and Plans to CDOT	0	0		26-Oct-18	124	1			♦ RW1.06 - Submit Structural Concept Reports and Plans to CDOT
■ W1.06.1140 F	RW1.06 - CDOT Review	15	15	29-Oct-18	16-Nov-18	124				□: RW1:06 - CDOT Review
	RW1.06 - Comment Resolution Meeting (Optional)	1	1	16-Nov-18		124			L -l - L - L -l -	II RW1:06 - Comment Resolution Meeting (Optional)
	hton Bridge - Preliminary (30% Level) Plan Package	33	33	03-Oct-18		103	= 			,,,,,,,,,,,,,,,,,,,,,,,,,,,,,,,,,,,,,,
	RW1.06 - 30% Design			03-Oct-18	16-Nov-18		=		:	■ RW1:06 + 30% Design
	<u> </u>	33	33			103				
	RW1.06 - Preliminary 30% Plan Package	5	5	03-Oct-18	09-Oct-18	75			1 1 1 1 1	RW1.06 - Preliminary:30%:Plan Package
	RW1.06 - QC / CJV / Interdiscipline	5	5	10-Oct-18	16-Oct-18	75			L -l - L - L -l -	II RW/1:06 - QC:/ CJV / Interdiscipline
W 1.06.2050	RW1.06 - Finalize	3	3	17-Oct-18	19-Oct-18	75	<u> </u>			I RW1:06 - Finalize
■ W1.06.2060 F	RW1.06 - Preliminary (30% Level)Plan Package Submittal	0	0		19-Oct-18	75	s			♦ RW:1:06 - Preliminary (80% Level) Plan Package Submittal
	RW1.06 - CJV Document Processing	5	5	22-Oct-18	26-Oct-18	75	-11 : : : : : :			I RW11.06:- CJV Document Processing
	RW1.06 - Submit Preliminary (30% Level)Plan Package to CDOT	0	0	550 10	26-Oct-18	75				♦ RW 1.06:- Submit: Preliminary (30% Level) Plan Package to CDOT
W 1.06.2090 F	RW1.06 - CDOT Review - 30%	15	15	29-Oct-18	16-Nov-18	103				□ RW1.06 - CDOT Review - 30%
ng Level of Effort Rema	aining Work								~	M.
· ·	al Remaining Work	CEN	ITR	AL 70					4	Ĉ ♥ Central 70
		Р	age 78	of 399				F	ront	Range
ork ◆ Milest	tone			II Activities				, N	/lohil	ity Group
								1.V		11 W 3 A 1 3 A 1 A 1 A 1 A 1 A 1 A 1 A 1 A 1





	Activity Name	Orgi Dur	Rem Dur	Start	Finish	Total Float	2017 2018 2019 2020 2021 2022 2023
W1.06.2100	RW1.06 - Comment Resolution Meeting (Optional)	1	1	16-Nov-18	16-Nov-18	103	
RW1.06 - I70 WB East o	f Brighton Bridge - Final (100% Level) Plan Package	57	57	19-Nov-18	11-Feb-19	103	
W1.06.3000	RW1.06 - 100% Design	57	57	19-Nov-18	11-Feb-19	103	RW1.06 - 100% Design
W 1.06.3010	RW1.06 - Roadway Geometry Check	3	3	19-Nov-18	21-Nov-18	103	II RW1:06 - Roadway Geometry Check
■ W1.06.3020	RW1.06 - Final Geotechnical Report	5	5	19-Nov-18	27-Nov-18	103	II RW1.06;-Final Geotechnical Report
W1.06.3030	RW1.06 - Prepare 100% Design	10	10	19-Nov-18	04-Dec-18	103	■ RW1.06 - Prepare 100% Design
W1.06.3040	RW1.06 - Internal 60% Design Package	0	0		04-Dec-18	103	♦:RW1.06 - Internal 60% Design; Package
W1.06.3050	RW1.06 - Independent Design Check	5	5	05-Dec-18	11-Dec-18	103	1 RW1.06 - Independent Design Check
		1	1				
W1.06.3060	RW1.06 - Comment Resolution Meeting	<u> </u>	-	12-Dec-18	12-Dec-18	103	RW1.06 - Comment Resolution Meeting
■ W1.06.3070	RW1.06 - Design Revisions	3	3	17-Dec-18	19-Dec-18	103	I RW1,06 - Design Revisions
W1.06.3080	RW1.06 - Drawing Revisions (CADD)	3	3	17-Dec-18	19-Dec-18	103	I. RW1:06 - Drawing Revisions (CADD)
W1.06.3090	RW1.06 - Special Provisions	2	2	18-Dec-18	19-Dec-18	103	RW1:06 - Special Provisions
W1.06.3100	RW1.06 - 100% Plan Package	5	5	20-Dec-18	27-Dec-18	103	II: RW1:06:-100% Plan Package
W 1.06.3130	RW1.06 - QC / CJV / Interdiscipline	5	5	28-Dec-18	04-Jan-19	103	II FkW1.06 - QC / CJV/ Interdiscipline
W 1.06.3140	RW1.06 - Final Design	5	5	07-Jan-19	11-Jan-19	103	I RW1.06 - Final Design
■ W1.06.3150	RW1.06 - Submit Final (100% Level) Plan Package to CJV	0	0		11-Jan-19	103	◆ RW1.06 - Submit Final (100% Level) Plan Package to CJV
W1.06.3160	RW1.06 - CJV Document Processing	5	5	14-Jan-19	18-Jan-19	103	II RW:1:06 - CJV Document Processing
W1.06.3170	RW1.06 - Submit Final (100% Level) Plan Package to CDOT	0	0	11 0411 10	18-Jan-19	103	■ RW1.06 - Submit /Final/(100% Level)/Plan/Package to CDOT ■ RW1.06 - Submit /Final/(100% Level)/Plan/Package to CDOT
**1.00.0170	1 1.00 Submit I man (100 /o Level) I lant ackage to ODO I				10:0011-13	103	THE THE TOO CONTINUE BIRDING TOO YOU LEVELY I ROLL IN COUNTY OF THE TOO YOU LEVELY IN COUNTY OF THE TOO YOU LEVELY IN COUNTY OF THE TOO YOU LEVELY IN COUNTY OF THE TOO YOU LEVELY IN COUNTY OF THE TOO YOU LEVELY IN COUNTY OF THE TOO YOU LEVELY IN COUNTY OF THE TOO YOU LEVELY IN COUNTY OF THE TOO YOU LEVELY IN COUNTY OF THE TOO YOU LEVELY IN COUNTY OF THE TOO YOU LEVELY IN COUNTY OF THE TOO YOU LEVELY IN COUNTY OF THE TOO YOU LEVELY IN COUNTY OF THE TOO YOU LEVELY IN COUNTY OF THE TOO YOU LEVELY OF THE
■ W1.06.3180	RW1.06 - CDOT Review - 100%	15	15	21-Jan-19	08-Feb-19	103	П. RW1.06 - CDOT Review:100%
	RW1.06 - CDOT Review - 100% RW1.06 - Comment Resolution Meeting (Mandatory)		10				
W1.06.3190	8 (),	1	10-40-	11-Feb-19	11-Feb-19	103	RW1.06 - Comment Resolution Meeting (Mandatory)
	f Brighton Bridge - Release for Construction (RFC)	49	49	05-Feb-19		103	
W1.06.4000	RW1.06 - Release for Construction (RFC)	49	49	05-Feb-19	12-Apr-19	103	RW1.06 + Release for Construction (RFC)
W1.06.4010	RW1.06 - Design/Drawings Revisions	10	10	05-Feb-19	18-Feb-19	103	☐ RW.1:06 - Design/Drawings Revisions
W 1.06.4020	RW1.06 - Update Special Provisions	5	5	12-Feb-19	18-Feb-19	103	I RW1.06 - Update∖Special Provisions
W1.06.4030	RW1.06 - RFC Documents	3	3	19-Feb-19	21-Feb-19	103	II RW1.06 - RFC Documents
■ W1.06.4060	RW1.06 - QC / CJV / Interdiscipline	5	5	22-Feb-19	28-Feb-19	103	I RW1.06 - QC / QJV / Interdiscipline
W1.06.4070	RW1.06 - Finalize RFC Package	5	5	01-Mar-19	07-Mar-19	103	I RW1.06 - Finalize RFC Package
W1.06.4080	RW1.06 - Release for Construction (RFC) Submittal to CJV	0	0		07-Mar-19	103	◆ RW1.06 - Release for Construction (RFC) Submittal to CJV
W1.06.4090	RW1.06 - CJV Document Processing	5	5	08-Mar-19	14-Mar-19	103	RW1.06 - CJV Document Processing
	RW1.06 - Release for Construction (RFC) Submittal to CDOT	0	0	00-Wai-13	14-Mar-19	103	♠ RW1.06 - Release for Construction (RFC) Submittal to CDOT
W1.06.4100	NW 1.00 - Nelease for Construction (NFC) Submittal to CDO I	0	0		14-Wai-19	103	▼ NWI.00 - nelease ior construction (ning) Submitted to CDOT
W1.06.4110	RW1.06 - CDOT Review - RFC	15	15	15-Mar-19	04-Apr-19	103	□ RW1.06 - CDOT Review - RFC
W1.06.4120	RW1.06 - Comment Resolution Meeting	1	1	05-Apr-19	05-Apr-19	103	I RW1.06 - Comment Resolution Meeting
W1.06.4130	RW1.06 - Acceptance	0	0	00 / (pi 10	05-Apr-19	103	
	·	- 0		00.440	-		
W1.06.4140	RW1.06 - Final	5	5	08-Apr-19	12-Apr-19	103	.0 : RW1.06 + Final
■ W1.06.4150	RW1.06 - RFC Documents to Field	0	0		12-Apr-19	103	RW1.06 + RFC Documents to Field
RW1.07 - I70 EB East of B		141	141	24-Sep-18	12-Apr-19	103	
	Brighton Bridge - Structural Concept Reports / Plans	40	40	24-Sep-18		113	
W1.07.1000	RW1.07 - Structural Concept Reports / Plans	40	40	24-Sep-18	16-Nov-18	113	RW;1:07 : Structural Concept Reports / Plans
W 1.07.1010	RW1.07 - Roadway Alignment / Profile	2	2	24-Sep-18	25-Sep-18	75	I RW1.07 - Roadway Alignment / Profile
■ W1.07.1020	RW1.07 - Preliminary Geotechnical Report	3	3	26-Sep-18	28-Sep-18	75	I RW1.07 - Preliminary Geotèchnical Réport
■ W1.07.1030	RW1.07 - Conceptual Design / Layout	3	3	26-Sep-18	28-Sep-18	75	I RW1.07 - Conceptual Design:/ Layout
W1.07.1040	RW1.07 - Concept Report	5	5	01-Oct-18	05-Oct-18	75	
W1.07.1050	RW1.07 - Concept Plans	5	5	01-Oct-18	05-Oct-18	75	I RW1.07 - Concept Plans
W1.07.1060	RW1.07 - Ooncept Flads RW1.07 - Prepare Concept Package	2	2	08-Oct-18	09-Oct-18	75	I RW1.07 - Prepare Concept Package
	RW1.07 - Prepare Concept Package RW1.07 - QC / CJV / Interdiscipline	5	5	10-Oct-18	16-Oct-18	113	II : RW1:07 - Rrepare Concept Fackage
W1.07.1090	·	-					
W1.07.1100	RW1.07 - Finalize Structural Concept Reports / Plans	3	3	17-Oct-18	19-Oct-18	113	RW1:07 - Finalize Structural Concept Reports / Plans
■ W1.07.1110	RW1.07 - Submit Structural Concept Reports and Plans to CJV	0	0		19-Oct-18	113	♦ RW1:07 - Submit Structural Concept Reports and Plans to GJV
W1.07.1120	RW1.07 - CJV Document Processing	5	5	22-Oct-18	26-Oct-18	113	
■ W1.07.1130	RW1.07 - Submit Structural Concept Reports and Plans to CDOT	0	0		26-Oct-18	113	. ♦ RW1:07:- Submit:Structural;Concept;Reports and Plans;tq CDOT
W 1.07.1140	RW1.07 - CDOT Review	15	15	29-Oct-18	16-Nov-18	113	□: RW;1;07 - CDOT Review
W 1.07.1150	RW1.07 - Comment Resolution Meeting (Optional)	1	1	16-Nov-18	16-Nov-18	113	RW1:07 - Comment Resolution Meeting (Optional)
	Brighton Bridge - Preliminary (30% Level) Plan Package	33	33	03-Oct-18		103	
W1.07.2000	RW1.07 - 30% Design	33	33	03-Oct-18	16-Nov-18	103	RW1:07 - 30% Design
W1.07.2010	RW1.07 - Preliminary 30% Plan Package	5	5	03-Oct-18	09-Oct-18	75	I RW1.07 - Preliminary 30% Plan Package
W1.07.2010 W1.07.2020	RW1.07 - Preliminary 30/8 Figure ackage	5	5	10-Oct-18	16-Oct-18	75	יני וויאין אין אין אין אין אין אין אין אין אין
	·				19-Oct-18		RW:1:07 - Finalize
W1.07.2050	RW1.07 - Finalize	3	3	17-Oct-18		75	
W1.07.2060	RW1.07 - Preliminary (30% Level)Plan Package Submittal	0	0		19-Oct-18	75	
- W/4 07 0070	RW1.07 - CJV Document Processing	5	5	22-Oct-18	26-Oct-18	75	I RW1.07 - CUV Document Processing
W 1.07.2070							
	Remaining Work						
ng Level of Effort	Remaining Work	CFI	NTR	11 70			Central 70
	Remaining Work Critical Remaining Work			AL 70			Central 70
ng Level of Effort	9		NTRA Page 79 of K filter: All	399			Front Range Mobility Group

AC	tivity Name	Orgi Dur	Rem Dur	Start	Finish	Float 2	017	20	018 2019 2020 2021 2022 2023
N/4 07 0000	NA OZ. O koji Podrojeva (OOV. koji Nijeva Podrojeva ODOT				00.01.40			11 11 1	
■ W1.07.2080 RV	V1.07 - Submit Preliminary (30% Level)Plan Package to CDOT	0	0		26-Oct-18	75			♦ RW1:07 - Submit Preliminary (30% Level)Plan Package to CDOT
	V1.07 - CDOT Review - 30%	15	15	29-Oct-18	16-Nov-18	103			□: RW1:07 - CDOT Review - 30%
■ W1.07.2100 RV	V1.07 - Comment Resolution Meeting (Optional)	1	1	16-Nov-18	16-Nov-18	103			II. RW1:07 - Comment Resolution Meeting (Optional)
RW1.07 - I70 EB East of Bright	on Bridge - Final (100% Level) Plan Package	57	57	19-Nov-18	11-Feb-19	103			
■ W1.07.3000 RV	V1.07 - 100% Design	57	57	19-Nov-18	11-Feb-19	103			RW1:07 - 100%: Design
	V1.07 - Roadway Geometry Check	3	3	19-Nov-18	21-Nov-18	103			II. RW1,07 - Roadway Geometry Check
■ W1.07.3020 RV	V1.07 - Final Geotechnical Report	5	5	19-Nov-18	27-Nov-18	103			II RW1.07:-Final Geotechnical Report:
■ W1.07.3030 RV	V1.07 - Prepare 100% Design	10	10	19-Nov-18	04-Dec-18	103			□ RW1.07 - Prépare 100% Design
■ W1.07.3040 RV	V1.07 - Internal 60% Design Package	0	0		04-Dec-18	103			♦ RW1.07 - Internal 60% Design Package
■ W1.07.3050 RV	V1.07 - Independent Design Check	5	5	05-Dec-18	11-Dec-18	103			II RW1.07 - Independent Design Check
■ W1.07.3060 RV	V1.07 - Comment Resolution Meeting	1	1	12-Dec-18	12-Dec-18	103			II RW1.07 - Comment Resolution Meeting
■ W1.07.3070 RV	V1.07 - Design Revisions	3	3	17-Dec-18	19-Dec-18	103			I RW1:07 - Design Revisions
■ W1.07.3080 RV	V1.07 - Drawing Revisions (CADD)	3	3	17-Dec-18	19-Dec-18	103	1 1 1 1 1 1		I RW1.07 - Drawing Revisions (CADD)
■ W1.07.3090 RV	V1.07 - Special Provisions	2	2	18-Dec-18	19-Dec-18	103			II RW1.07 - Special Provisions
■ W1.07.3100 RV	V1.07 - 100% Plan Package	5	5	20-Dec-18	27-Dec-18	103			II RW1:07:-100% Plan Package
■ W1.07.3130 RV	V1.07 - QC / CJV / Interdiscipline	5	5	28-Dec-18	04-Jan-19	103			0 RW1.07 - QC / CJV / Interdiscipline
	V1.07 - Final Design	5	5	07-Jan-19	11-Jan-19	103			1 RW1.07 - Final Design
	V1.07 - Submit Final (100% Level) Plan Package to CJV	0	0		11-Jan-19	103	1-1-1-1-1-1-	111111	◆ RW1.07 - Submit Final (100% Level) Plan Package to CJV
	V1.07 - CJV Document Processing	5	5	14-Jan-19	18-Jan-19	103			II RW1.07 - CJV Document Processing
	V1.07 - Submit Final (100% Level) Plan Package to CDOT	0	0	11.04.1.10	18-Jan-19	103			◆ RW1.07 - Submit Final (100% Level) Plan Package to CDOT
11.07.0170	The Capital Har (100% 2000) Flatt Factoring to 0201				10 0011 10				,
■ W1.07.3180 RV	V1.07 - CDOT Review - 100%	15	15	21-Jan-19	08-Feb-19	103			□ RW1.07 - CDOT Review100%
	V1.07 - Comment Resolution Meeting (Mandatory)	1	1	11-Feb-19	11-Feb-19	103			I RW1.07 - Comment Resolution Meeting (Mandatory)
	on Bridge - Release for Construction (RFC)	49	49	05-Feb-19	12-Apr-19	103			
	V1.07 - Release for Construction (RFC)	49	49	05-Feb-19	12-Apr-19	103			RW1.07 - Release for Construction (RFC)
	V1.07 - Design/Drawings Revisions	10	10	05-Feb-19	18-Feb-19	103			RW1.07 - Design/Drawings Revisions
	V1.07 - Update Special Provisions	5	5	12-Feb-19	18-Feb-19	103			RW1.07 - Update Special Provisions
	V1.07 - Spoate Special Frovisions V1.07 - RFC Documents	3	3	19-Feb-19	21-Feb-19	103			I RW1:07 - RFC Documents
	V1.07 - AFC Documents V1.07 - QC / CJV / Interdiscipline	5	5	22-Feb-19	28-Feb-19	103			
	V1.07 - QC / C3 V / Interdiscipline V1.07 - Finalize RFC Package	5			07-Mar-19				■ RW1.07 - QG7.G3V / Interdisappline
	<u> </u>	0	5	01-Mar-19		103			
	V1.07 - Release for Construction (RFC) Submittal to CJV	-	0	00 May 10	07-Mar-19	103			◆ RW1.07 - Release for Construction (RFC) Submittal to CJV
	V1.07 - CJV Document Processing	5	5	08-Mar-19	14-Mar-19	103			II RW1.07 + CJV Document Processing
■ W1.07.4100 RV	V1.07 - Release for Construction (RFC) Submittal to CDOT	0	0		14-Mar-19	103			→ RW:1.07 - Release for Construction (RFC) Submittal to CDOT:
■ W1.07.4110 RV	V1.07 - CDOT Review - RFC	15	15	15-Mar-19	04-Apr-19	103			□ RW1.07CDOT Review - RFC
■ W1.07.4120 RV	V1.07 - Comment Resolution Meeting	1	1	05-Apr-19	05-Apr-19	103			I RW1.07 - Comment Resolution Meeting
	V1.07 - Acceptance	0	0		05-Apr-19	103			♦: RW1.07Acceptance:
	V1.07 - Final	5	5	08-Apr-19	12-Apr-19	103			II RW1.07 - Final
■ W1.07.4150 RV	V1.07 - RFC Documents to Field	0	0		12-Apr-19	103			→ RW1.07 - RFC Décuments to Field
RW1.08 - Southeast Drainage Are	a	141	141	24-Sep-18	·	103		<u> </u>	
	Area - Structural Concept Reports / Plans	40			16-Nov-18				
	V1.08 - Structural Concept Reports / Plans	40	40	24-Sep-18		113			RW1:08 - Structural Concept Reports /: Plans
	V1.08 - Roadway Alignment / Profile	2	2	24-Sep-18	25-Sep-18	75			
	V1.08 - Preliminary Geotechnical Report	3	3	26-Sep-18	28-Sep-18	75			I RW1.08 - Preliminary Geotechnical Report
	V1.08 - Conceptual Design / Layout	3	3	26-Sep-18	28-Sep-18	75	4-4-4-4-4-4-		I RW1.08 - Conceptual Design:/ Layout
	V1.08 - Conceptual Design / Layout	5	5	01-Oct-18	05-Oct-18	75			I :RW1.08 -;Concept Report
	V1.08 - Concept Report	5	5	01-Oct-18	05-Oct-18	75			I RW1.08 - Concept Plans
	•			01-Oct-18 08-Oct-18	05-Oct-18	75 75			I RW1.08 - Prepare Concept Package
	V1.08 - Prepare Concept Package	2	2						
	V1.08 - QC / CJV / Interdiscipline	5	5	10-Oct-18	16-Oct-18	113			I RW1:08 - QC / CJV / Interdiscipline
	V1.08 - Finalize Structural Concept Reports / Plans	3	3	17-Oct-18	19-Oct-18	113			1 RW/1 08 - Finalize Structural Concept Reports / Plans
W1.08.1110 RV	V1.08 - Submit Structural Concept Reports and Plans to CJV	0	0		19-Oct-18	113			◆ RW1:08 - Submit Structural Concept Reports and Plans to CJV
■ W1.08.1120 RV	V1.08 - CJV Document Processing	5	5	22-Oct-18	26-Oct-18	113			I: RW1,08- CJV Document Processing
	V1.08 - Submit Structural Concept Reports and Plans to CDOT	0	0		26-Oct-18	113			♦ RW1.08:- Submit:Structural:Concept:Reports and Plans to CDOT
	V1.08 - CDOT Review	15	15	29-Oct-18	16-Nov-18	113			☐ RW1:08 - CDOT Review
	V1.08 - Comment Resolution Meeting (Optional)	1	1	16-Nov-18	16-Nov-18	113			II: RW1:08 - Comment Resolution Meeting (Optional)
	Area - Preliminary (30% Level) Plan Package	33	33	03-Oct-18		103			
■ W1.08.2000 RV	V1.08 - 30% Design	33	33	03-Oct-18	16-Nov-18	103			. □ RW1;08 - 30% Design
■ W1.08.2010 RV	V1.08 - Preliminary 30% Plan Package	5	5	03-Oct-18	09-Oct-18	75			1 RW1.08 - Preliminary:30% Plan Package
■ W1.08.2020 RV	V1.08 - QC / CJV / Interdiscipline	5	5	10-Oct-18	16-Oct-18	75	<u> </u>		II: RW:1:08 - QC:/ CJV /:Interdiscipline:
aining Level of Effort Remain	ning Work			A . — ^			T		
•	Remaining Work	CEN	NTRA	4L 70					& ♥ Central 70
	9	F	Page 80 o	f 399				Fr	ront Range
Work ◆ Milesto	IIIC		K filter: All						lobility Group



Activity ID		Activity Name	Orgl Dur	Rem Dui	Start	Finish	Total	047	I 00	0000 0000 0000
							Float 20			118
	■ W1.08.2050	RW1.08 - Finalize	3	3	17-Oct-18	19-Oct-18	75	1-1-1-1	111111	RW1,08 + Finalize
	W1.08.2060	RW1.08 - Preliminary (30% Level)Plan Package Submittal	0	0		19-Oct-18	75			RW:1:08 - Preliminary (30% Level) Plan: Package Submittal:
	■ W1.08.2070	RW1.08 - CJV Document Processing	5	5	22-Oct-18	26-Oct-18	75	111111		RW1.08: CJV Document Processing
	W1.08.2080	RW1.08 - Submit Preliminary (30% Level)Plan Package to CDOT	0	0		26-Oct-18	75			♦ RW1:08:- Submit Preliminary (30% Level)Plan Package to CDOT
	W1.08.2090	RW1.08 - CDOT Review - 30%	15	15	29-Oct-18	16-Nov-18	103			□ RW1;08 - CDOT Review - 30%
	■ W1.08.2100	RW1.08 - Comment Resolution Meeting (Optional)	1	1	16-Nov-18	16-Nov-18	103	1-1-1-1-1-1		I RW1;08 - Comment Resolution Meeting (Optional)
	RW1.08 - Southeast D	Prainage Area - Final (100% Level) Plan Package	57	57	19-Nov-18	11-Feb-19	103			
	W1.08.3000	RW1.08 - 100% Design	57	57	19-Nov-18	11-Feb-19	103			RW:1.08 - 100% Design
	W1.08.3010	RW1.08 - Roadway Geometry Check	3	3	19-Nov-18	21-Nov-18	103			II RW1.08 - Roadway Geometry Check
	W1.08.3020	RW1.08 - Final Geotechnical Report	5	5	19-Nov-18	27-Nov-18	103			II RW1.08 Final Geotechnical Report
	W1.08.3030	RW1.08 - Prepare 100% Design	10	10	19-Nov-18	04-Dec-18	103	1-1-1-1-1-1		□ RW1.08 - Prepare 100% Design □ RW1.08 - Prepare 100% Design □ RW1.08 - Prepare 100% Design □ RW1.08 - Prepare 100% Design □ RW1.08 - Prepare 100% Design □ RW1.08 - Prepare 100% Design □ RW1.08 - Prepare 100% Design □ RW1.08 - Prepare 100% Design □ RW1.08 - Prepare 100% Design □ RW1.08 - Prepare 100% Design □ RW1.08 - Prepare 100% Design □ RW1.08 - RW1
	W1.08.3040	RW1.08 - Internal 60% Design Package	0	0		04-Dec-18	103			♦ RW1.08 - Internal 60% Design Package
	W1.08.3050	RW1.08 - Independent Design Check	5	5	05-Dec-18	11-Dec-18	103			1 RW1.08 + Independent Design Check
	W1.08.3060	RW1.08 - Comment Resolution Meeting	1	1	12-Dec-18	12-Dec-18	103			II RW1.08 - Comment Resolution Meeting
	W1.08.3070	RW1.08 - Design Revisions	3	3	17-Dec-18	19-Dec-18	103			I RW1:08 - Design Revisions
	W1.08.3080	RW1.08 - Drawing Revisions (CADD)	3	3	17-Dec-18	19-Dec-18	103	1-1-1-1-1-1		I RW1:08 - Drawing Revisions (CADD)
	W1.08.3090	RW1.08 - Special Provisions	2	2	18-Dec-18	19-Dec-18	103			RW1:08 - Special Provisions
	W1.08.3100	RW1.08 - 100% Plan Package	5	5	20-Dec-18	27-Dec-18	103			II: RW 1:08;-:100% Plan Package
	W1.08.3130	RW1.08 - QC / CJV / Interdiscipline	5	5	28-Dec-18	04-Jan-19	103			■ RW1.08 - QC / CJV/ Interdiscipline
	W1.08.3140	RW1.08 - Final Design	5	5	07-Jan-19	11-Jan-19	103			I RW1.08 - Final Design
	W1.08.3150	RW1.08 - Submit Final (100% Level) Plan Package to CJV	0	0		11-Jan-19	103	1-1-1-1-1-1		♦ RW1.08 - Submit Final (100% Level) Plan Package to CJV
	W1.08.3160	RW1.08 - CJV Document Processing	5	5	14-Jan-19	18-Jan-19	103			I RW:1:08 - CJV, Dacument Processing;
	W1.08.3170	RW1.08 - Submit Final (100% Level) Plan Package to CDOT	0	0		18-Jan-19	103			♥ RW1:08 - Submit Final (100% Level) Plan Package to CDOT
	■ W1.08.3180	RW1.08 - CDOT Review - 100%	15	15	21-Jan-19	08-Feb-19	103			□ RW1.08 - CDOT Review - 100%
	W1.08.3190	RW1.08 - Comment Resolution Meeting (Mandatory)	1	1	11-Feb-19	11-Feb-19	103			II RW1.08 - Comment Resolution Meeting (Mandatory)
		Orainage Area - Release for Construction (RFC)	49	49	05-Feb-19	12-Apr-19	103	1-1-1-1-1-1		
	W1.08.4000	RW1.08 - Release for Construction (RFC)	49	49	05-Feb-19	12-Apr-19	103			RW/1.08 - Release for Construction (RFC)
	W1.08.4010	RW1.08 - Design/Drawings Revisions	10	10	05-Feb-19	18-Feb-19	103			RW1;08 - Design/Drawings Revisions
	W1.08.4020	RW1.08 - Update Special Provisions	5	5	12-Feb-19	18-Feb-19	103			III: RW1:08 - Update Special Provisions
	W1.08.4030	RW1.08 - RFC Documents	3	3	19-Feb-19	21-Feb-19	103			RW1.08 - RFC Documents
	W1.08.4060	RW1.08 - QC / CJV / Interdiscipline	5	5	22-Feb-19	28-Feb-19	103			■ RW1.08 - QC / CJV / Interdiscipline
	W1.08.4070	RW1.08 - Finalize RFC Package	5	5	01-Mar-19	07-Mar-19	103			I RW1.08 - Finalize RFC Package
	W1.08.4080	RW1.08 - Release for Construction (RFC) Submittal to CJV	0	0	OT Wat 15	07-Mar-19	103			♦ RW1.08 - Release for Construction (RFC) Submittal to CJV
	W1.08.4090	RW1.08 - CJV Document Processing	5	5	08-Mar-19	14-Mar-19	103			II RW:1.08 + CJV: Document Processing
	W1.08.4100	RW1.08 - Release for Construction (RFC) Submittal to CDOT	0	0	OO IVIAI 13	14-Mar-19	103			● RW1.08 - Release for Construction (RFC) Submittal to CDOT
	■ W1.08.4110	RW1.08 - CDOT Review - RFC	15	15	15-Mar-19	04-Apr-19	103			Review - RFC
	W1.08.4120	RW1.08 - Comment Resolution Meeting	10	1	05-Apr-19	· ·	103			RW1.08 - Comment Resolution Meeting
	W1.08.4130	RW1.08 - Acceptance	0	0	00 /tpi 10	05-Apr-19	103			◆ RW1.08 - Acceptance
	W1.08.4140	RW1.08 - Final	5	5	08-Apr-19	12-Apr-19	103			□ RW/1.08 ÷ Final
	W1.08.4150	RW1.08 - RFC Documents to Field	0	0	00 /tpi 10	12-Apr-19	103			₩ RW1.08 - RFC Documents to Field:
	RW1.09 - Along Mainten		141	141	24-Sep-18	12-Apr-19	103			
		tenance Access Roads - Structural Concept Reports / Plans	40	40	24-Sep-18	16-Nov-18	113			
	W1.09.1020	RW1.09 - Structural Concept Reports / Plans	40	40	24-Sep-18	16-Nov-18	113			RW1;09 - Structural Concept Reports / Plans
	W1.09.1030	RW1.09 - Roadway Alignment / Profile	2	2	24-Sep-18	25-Sep-18	75	111111		Ik RW 1:09:- Roadway Alignment / Profile:
	W1.09.1000	RW1.09 - Preliminary Geotechnical Report	3	3	26-Sep-18	28-Sep-18	75			I RW 1.09 -: Preliminary Geotechnical Report
	W1.09.1010	RW1.09 - Conceptual Design / Layout	3	3	26-Sep-18	28-Sep-18	75	1-1-1-1-1		I RW1.09 - Conceptual Design:/ Layout
	W1.09.1040	RW1.09 - Concept Plans	5	5	01-Oct-18	05-Oct-18	75			I RW1.09 - Concept Plans
	W1.09.1050	RW1.09 - Concept Report	5	5	01-Oct-18	05-Oct-18	75			I∵RW1.09 - Concept Report
	W1.09.1060	RW1.09 - Prepare Concept Package	2	2	08-Oct-18	09-Oct-18	75			II. RW1.09 - Prepare Concept Package
	W1.09.1070	RW1.09 - QC / CJV / Interdiscipline	5	5	10-Oct-18	16-Oct-18	113			II RW:1:09 - QC:/ CJV /:Interdiscipline:
	W1.09.1100	RW1.09 - Finalize Structural Concept Reports / Plans	3	3	17-Oct-18	19-Oct-18	113			II RW1.09 - Finalize Structural Concept Reports / Plans
	W1.09.1110	RW1.09 - Submit Structural Concept Reports and Plans to CJV	0	0	17 000 10	19-Oct-18	113			→ RW1 09 - Submit Structural Concept Reports and Plans to GJV
	■ W1.09.1140	RW1.09 - CJV Document Processing	5	5	22-Oct-18	26-Oct-18	113			I RW 1.09 - CJV Document Processing
	W1.09.1170	RW1.09 - Submit Structural Concept Reports and Plans to CDOT	0	0	22 000 10	26-Oct-18	113			♦ RW1:09 - Submit Structural Concept Reports and Plans to CDOT
	W1.09.1180	RW1.09 - CDOT Review	15	15	29-Oct-18	16-Nov-18	113			□ RW1,09 - CDФT Review
	W1.09.1240	RW1.09 - Comment Resolution Meeting (Optional)	1	1	16-Nov-18	16-Nov-18	113			II. RW:1:09 - Comment Resolution Meeting (Optiorial)
		tenance Access Roads - Preliminary (30% Level) Plan Package	33	33	U3-Oct-18	16-Nov-18	103	<u> </u>		
Remainin	g Level of Effort	Remaining Work	CEN	JTR	AL 70					⇔ Central 70
Actual Le	vel of Effort	Critical Remaining Work								
Actual W	ork •	Milestone		age 81 c						ont Range
	- *		TASK	filter: All	Activities				M	obility Group
										- '

Activity ID		Activity Name	Orgl Dur	Rem Dur	Start	Finish	Total Float 2	0017	2018 2019 2020 2021 2022 2023 2024
	W1.09.1210	RW1.09 - 30% Design	33	33	03-Oct-18	16-Nov-18	103	44 14	☐: RW1:09 ÷ 30% Design
	W1.09.1220	RW1.09 - Preliminary 30% Plan Package	5	5	03-Oct-18	09-Oct-18	75		1 RW1.09 - Preliminaty:30% Plan Package
	W1.09.1270	RW1.09 - QC / CJV / Interdiscipline	5	5	10-Oct-18	16-Oct-18	75		II RW1.09 - QC:// CJV // Interdiscipline:
		RW1.09 - Finalize	3	3		19-Oct-18	75		- & - - - - - - - - -
	W1.09.1280				17-Oct-18				RW1.09 - Finalize
	W1.09.1290	RW1.09 - Preliminary (30% Level)Plan Package Submittal	0	0		19-Oct-18	75		♦ RW1 (09 - Preliminary (80% Level) Plan Package Submittal
	W1.09.1300	RW1.09 - CJV Document Processing	5	5	22-Oct-18	26-Oct-18	75	1111	II: RW1:.09:- CJV Document Processing
	W 1.09.1310	RW1.09 - Submit Preliminary (30% Level) Plan Package to CDOT	0	0		26-Oct-18	75	1111	. ♦ RW1:09:- Submit:Preliminary (30% Level)/Plan Package;to CDOT
	W1.09.1320	RW1.09 - CDOT Review - 30%	15	15	29-Oct-18	16-Nov-18	103		□ RWt1:09 - CDOT Review - 30%
	■ W1.09.1350	RW1.09 - Comment Resolution Meeting (Optional)	1	1	16-Nov-18	16-Nov-18	103		RW:1:09 - Comment Resolution Meeting (Optional)
	RW1.09 - Along Main	tenance Access Roads - Final (100% Level) Plan Package	57	57	19-Nov-18	11-Feb-19	103		
	W1.09.1120	RW1.09 - 100% Design	57	57	19-Nov-18	11-Feb-19	103		RW1.09 - 100% Design
	W1.09.1130	RW1.09 - Prepare 100% Design	10	10	19-Nov-18	04-Dec-18	103		D RW1.09 - Prepare 100% Design;
	W1.09.1150	RW1.09 - Final Geotechnical Report	5	5	19-Nov-18	27-Nov-18	103		RW1:09:-Final:Gebtechnical Report;
		·		-					- +
	W1.09.1160	RW1.09 - Roadway Geometry Check	3	3	19-Nov-18	21-Nov-18	103		RW1109 - Roadway Geometry Check
	W1.09.1190	RW1.09 - Internal 60% Design Package	0	0		04-Dec-18	103		♦ RW1.09 - Iḥternal 60% Design Package
	W1.09.1200	RW1.09 - Independent Design Check	5	5	05-Dec-18	11-Dec-18	103		扣 帛W/1.09 - Independent Design Check:
	■ W1.09.1230	RW1.09 - Comment Resolution Meeting	1	1	12-Dec-18	12-Dec-18	103		I RW1.09 - Comment Resolution Meeting
	W1.09.1330	RW1.09 - Drawing Revisions (CADD)	3	3	17-Dec-18	19-Dec-18	103		II RW1:09 - Drawing Revisions (CADD)
	W1.09.1340	RW1.09 - Design Revisions	3	3	17-Dec-18	19-Dec-18	103		II. RW1:09 - Design Revisions
	W1.09.1360	RW1.09 - Special Provisions	2	2	18-Dec-18	19-Dec-18	103		I RW1:09 - Special Provisions
								1111	
	W1.09.1370	RW1.09 - 100% Plan Package	5	5	20-Dec-18	27-Dec-18	103		II RW1:09:-100% Plan Package
	W1.09.1380	RW1.09 - QC / CJV / Interdiscipline	5	5	28-Dec-18	04-Jan-19	103		I RW1.09 - QC (CJV/ Interdiscipline:
	W1.09.1410	RW1.09 - Final Design	5	5	07-Jan-19	11-Jan-19	103		1 RW1.09 - Final Design
	W 1.09.1420	RW1.09 - Submit Final (100% Level) Plan Package to CJV	0	0		11-Jan-19	103	1111	→ RW1.09 - Submit Final (100% Level) Plan Package to CJV
	W1.09.1430	RW1.09 - CJV Document Processing	5	5	14-Jan-19	18-Jan-19	103		I RW1:09 - CJV Document Processing
	W1.09.1440	RW1.09 - Submit Final (100% Level) Plan Package to CDOT	0	0		18-Jan-19	103		★ RW1:09 - Submit Final (100% Level) Plan Package to CDOT
		, and an an an an an an an an an an an an an		-					
	W1.09.1450	RW1.09 - CDOT Review - 100%	15	15	21-Jan-19	08-Feb-19	103		□ RW1.09 - CDOT Review-100%
	W1.09.1480	RW1.09 - Comment Resolution Meeting (Mandatory)	1	1	11-Feb-19	11-Feb-19	103		II. RW.1.09 - Comment Resolution Meeting (Mandatory)
		0 ();							i nwi.ua - comment nesotutoti meening (mandatory)
		tenance Access Roads - Release for Construction (RFC)	49	49		12-Apr-19	103		
	W1.09.1460	RW1.09 - Release for Construction (RFC)	49	49	05-Feb-19	12-Apr-19	103		RW1.09 - Réléasé for Construction (RFC)
	W1.09.1470	RW1.09 - Design/Drawings Revisions	10	10	05-Feb-19	18-Feb-19	103	1111	📵 RW1109 - Design/Drawings Rėvisions
	W 1.09.1490	RW1.09 - Update Special Provisions	5	5	12-Feb-19	18-Feb-19	103		■ RW1:09 - Update Special Provisions
	W1.09.1500	RW1.09 - RFC Documents	3	3	19-Feb-19	21-Feb-19	103	1111	II. RW1:09 - RFC Documents
	W1.09.1510	RW1.09 - QC / CJV / Interdiscipline	5	5	22-Feb-19	28-Feb-19	103	- 1 - 1 - 1 - 1	I RW1.09:-QC /CJV/ Interdisciplinė
	W1.09.1540	RW1.09 - Finalize RFC Package	5	5	01-Mar-19	07-Mar-19	103		I RW1.09 - Finalize RFC Package
		RW1.09 - Release for Construction (RFC) Submittal to CJV		0	O I-IVIAI-13				
	W1.09.1550	` '	0	-	00.14 40	07-Mar-19	103		♦ RW1.09 - Release for Construction (RFC) Submittal to C/V
	W1.09.1560	RW1.09 - CJV Document Processing	5	5	08-Mar-19	14-Mar-19	103		II RW1.09 - CJV Document Processing
	■ W1.09.1570	RW1.09 - Release for Construction (RFC) Submittal to CDOT	0	0		14-Mar-19	103		RW,1.09 ÷ Release for Construction (RFC) Submittal to CDOT:
	W1.09.1580	RW1.09 - CDOT Review - RFC	15	15	15-Mar-19	04-Apr-19	103		🗓 RW1.09 - QDOT Review - RFC
	■ W1.09.1590	RW1.09 - Comment Resolution Meeting	1	1	05-Apr-19	05-Apr-19	103		I RW1.09 - Comment Resolution Meeting
	W1.09.1600	RW1.09 - Acceptance	0	0		05-Apr-19	103		NW1.09 - Acceptance
	W1.09.1610	RW1.09 - Final	5	5	08-Apr-19	12-Apr-19	103		II RW1.09 Final
	W1.09.1620	RW1.09 - RFC Documents to Field	0	0	50 / Ip. 10	12-Apr-19	103	1111	RW1.09 - RFC Documents to Field
				-	24-Sep-18	· · · · · · · · · · · · · · · · · · ·			S (Wilds find Dodding to Leib
	RW1.10 - 46th Avenue S	·	141	141			103		
		e South (South Wall) - Structural Concept Reports / Plans	40	40	24-Sep-18		113		
	W1.10.1020	RW1.10 - Structural Concept Reports / Plans	40	40	24-Sep-18	16-Nov-18	113		RW1:10 - Structural Concept Réports / Plans
	W1.10.1030	RW1.10 - Roadway Alignment / Profile	2	2	24-Sep-18	25-Sep-18	75		IFRW1:10: Roadway Alignment / Profile:
	W1.10.1000	RW1.10 - Preliminary Geotechnical Report	3	3	26-Sep-18	28-Sep-18	75		I RW1.10 - Preliminary Geotechnical Report
	W1.10.1010	RW1.10 - Conceptual Design / Layout	3	3	26-Sep-18	28-Sep-18	75	- 1-1-1-1-	l :RW1:10,-;Conceptual Design:/:Layout:
	W1.10.1040	RW1.10 - Concept Plans	5	5	01-Oct-18	05-Oct-18	75		■ RW1.10 - Concept Rlans
		·		-	01-Oct-18	05-Oct-18	75		
	W1.10.1050	RW1.10 - Concept Report	5	5					RW1.10 - Concept Report
	W1.10.1060	RW1.10 - Prepare Concept Package	2	2	08-Oct-18	09-Oct-18	75		I RW1.10 - Prepare Concept Package
	W1.10.1070	RW1.10 - QC / CJV / Interdiscipline	5	5	10-Oct-18	16-Oct-18	113	4-4-4-4-	II RW1;10 - QC / CJV / Interdiscipline
	W1.10.1100	RW1.10 - Finalize Structural Concept Reports / Plans	3	3	17-Oct-18	19-Oct-18	113		II. RW:1:10 - Finalize: Structural Concept Reports://Plans
	₩1.10.1110	RW1.10 - Submit Structural Concept Reports and Plans to CJV	0	0		19-Oct-18	113		♦ RW:1.10 - Submit Structural Concept Reports and Plans to CJV
	_								
	■ W1.10.1140	RW1.10 - CJV Document Processing	5	5	22-Oct-18	26-Oct-18	113		II: RW1:.10:-CJV Document Processing
	W1.10.1170	RW1.10 - Submit Structural Concept Reports and Plans to CDOT	0	0		26-Oct-18	113	1111	RW1.10:- Submit Structural Concept Reports and Plans to CDOT
		The state of the s					'		
Roma	ining Level of Effort	Remaining Work							
	•		CEN	1TR/	4L 70				Central 70
Actual	Level of Effort	Critical Remaining Work							
Actual	l Work ◆	◆ Milestone		age 82 of					Front Range
	•		TASK	filter: All	Activities				Mobility Group

tivity ID	Activity Name	Orgl Dur	Rem Dur	Start	Finish	Total Float	0017	2018 2019 2020 2021 2022 2023 2024
						Float		
W1.10.1180	RW1.10 - CDOT Review	15	15	29-Oct-18	16-Nov-18	113		□: RW1:10 - CDOT Review
W1.10.1240	RW1.10 - Comment Resolution Meeting (Optional)	1	1	16-Nov-18	16-Nov-18	113		RW:1:10 - Comment Resolution Meeting (Optional)
	nue South (South Wall) - Preliminary (30% Level) Plan Package	33	33	03-Oct-18		103	,	The state of the s
W1.10-46til Aveil	RW1.10 - 30% Design	33	33	03-Oct-18	16-Nov-18	103	,	RW1.10 - 30% Désign
	RW1.10 - 90% Design						,	
W1.10.1220	, ,	5	5	03-Oct-18	09-Oct-18	75	,	11 RW1.10 - Preliminary 30% Plan Package
■ W1.10.1270	RW1.10 - QC / CJV / Interdiscipline	5	5	10-Oct-18	16-Oct-18	75	, , , , , , , , , ,	II. RW:1;10 - QC:/ CJV /:Interdiscipline;
<u></u> W1.10.1280	RW1.10 - Finalize	3	3	17-Oct-18	19-Oct-18	75	/	II. RW:1:10 + Finalize
■ W1.10.1290	RW1.10 - Preliminary (30% Level)Plan Package Submittal	0	0		19-Oct-18	75	1 : : : : :	♦ RW:1:10 - Preliminary (30% Lével) Plan Package Submittal
■ W1.10.1300	RW1.10 - CJV Document Processing	5	5	22-Oct-18	26-Oct-18	75	1 : : : : :	I RW1.10- CJV Document Processing
W1.10.1310	RW1.10 - Submit Preliminary (30% Level)Plan Package to CDOT	0	0		26-Oct-18	75		♦ RW1:10:- Submit Preliminary (30% Level)Plan Package to CDOT
_	, , ,						1 1 1 1 1 1	
■ W1.10.1320	RW1.10 - CDOT Review - 30%	15	15	29-Oct-18	16-Nov-18	103		☐ RW1.10 - CDOT Review - 30%
W1.10.1350	RW1.10 - Comment Resolution Meeting (Optional)	1	1	16-Nov-18	16-Nov-18	103		II: RW1:10 - Comment Resolution Meeting (Optional)
	nue South (South Wall) - Final (100% Level) Plan Package	57	57	19-Nov-18		103	,	
W1.10.1120	RW1.10 - 100% Design	57	57	19-Nov-18	11-Feb-19	103	, ; ; ; ; ;	RW1.10 - 100% Design
							,	
W1.10.1130	RW1.10 - Prepare 100% Design	10	10	19-Nov-18	04-Dec-18	103	,	[] RW1.10 - Prépare 100% Design
□ W1.10.1150	RW1.10 - Final Geotechnical Report	5	5	19-Nov-18	27-Nov-18	103	1-1-1-1-1	II RW1.10 Final Geotechnical Report
<u></u> W1.10.1160	RW1.10 - Roadway Geometry Check	3	3	19-Nov-18	21-Nov-18	103		II. RW1:10 - Roadway Geometry Check
W 1.10.1190	RW1.10 - Internal 60% Design Package	0	0		04-Dec-18	103		◆ RW1.10 - Internal 60% Design: Package
■ W1.10.1200	RW1.10 - Independent Design Check	5	5	05-Dec-18	11-Dec-18	103		1 RW1.10 - Independent Design Check
W1.10.1230	RW1.10 - Comment Resolution Meeting	1	1	12-Dec-18	12-Dec-18	103	, ; ; ; ; ;	I RW1.10 - Comment Resolution Meeting
W1.10.1330	RW1.10 - Drawing Revisions (CADD)	3	3	17-Dec-18	19-Dec-18	103		I. RW1;10 - Drawing Revisions (CADD)
W1.10.1340	RW1.10 - Design Revisions	3	3	17-Dec-18	19-Dec-18	103	/	I. RW1:10 - Design Revisions
	-	-					1 : : : : :	
W1.10.1360	RW1.10 - Special Provisions	2	2	18-Dec-18	19-Dec-18	103		RW1:10 - Special Provisions
W1.10.1370	RW1.10 - 100% Plan Package	5	5	20-Dec-18	27-Dec-18	103		ili RW1.10-100% Plari Package
■ W1.10.1380	RW1.10 - QC / CJV / Interdiscipline	5	5	28-Dec-18	04-Jan-19	103		0 RW1.10 -QC / CJV/ Interdiscipline
□ W1.10.1410	RW1.10 - Final Design	5	5	07-Jan-19	11-Jan-19	103	ılilili.	IRW1.10 - Final Design
■ W1.10.1420	RW1.10 - Submit Final (100% Level) Plan Package to CJV	0	0		11-Jan-19	103		◆ RW1.10 - Submit Final (100% Level) Plan Package:to CJV
■ W1.10.1430	RW1.10 - CJV Document Processing	5	5	14-Jan-19	18-Jan-19	103	/	II. RW11:10 - CJV Ddcument Processing
W1.10.1440	RW1.10 - Submit Final (100% Level) Plan Package to CDOT	0	0		18-Jan-19	103	1 : : : : :	RW1:10 - Submit Final (100% Level) Plan Package to CDOT
	Titi tito Gastinici inai (10070 2010) i aiti aastago to GDG i		ŭ		10 00		1 1 1 1 1 1	
■ W1.10.1450	RW1.10 - CDOT Review - 100%	15	15	21-Jan-19	08-Feb-19	103		□ RW1.10 - CDOT Réview:-100%
W1.10.1480	RW1.10 - Comment Resolution Meeting (Mandatory)	1	1	11-Feb-19		103		I RW1:10 - Comment Resolution Meeting (Mandatory)
								n nwing - comment nesopport insenting (wantagory)
	nue South (South Wall) - Release for Construction (RFC)	49	49	05-Feb-19		103	,	
<u></u> W1.10.1460	RW1.10 - Release for Construction (RFC)	49	49	05-Feb-19	12-Apr-19	103	/	RW1.10 - Release for Construction (RFC)
<u></u> W1.10.1470	RW1.10 - Design/Drawings Revisions	10	10	05-Feb-19	18-Feb-19	103	1 : : : : :	☐ RW:1:10 - Design/Drawings Revisions
■ W1.10.1490	RW1.10 - Update Special Provisions	5	5	12-Feb-19	18-Feb-19	103	1 1 1 1 1 1	III. RW1,10 - Update Speċial Provisions
■ W1.10.1500	RW1.10 - RFC Documents	3	3	19-Feb-19	21-Feb-19	103		RW1.10 - RFC Documents
W1.10.1510	RW1.10 - QC / CJV / Interdiscipline	5	5	22-Feb-19	28-Feb-19	103		If RW1.10,- QC /CJV / Interdiscipline
W1.10.1540	RW1.10 - Finalize RFC Package	5	5	01-Mar-19	07-Mar-19	103		■ RW1.10 - Finalize RFC Package
W1.10.1550	RW1.10 - Release for Construction (RFC) Submittal to CJV	0	0	or mar ro	07-Mar-19	103	, ; ; ; ; ;	◆ RW1.10 - Release for Construction (RFC) Submittal to CJV
	,	-		00 May 10			/	
W1.10.1560	RW1.10 - CJV Document Processing	5	5	08-Mar-19	14-Mar-19	103	1 : : : : :	I RW1.10 - CJV Document Processing
W 1.10.1570	RW1.10 - Release for Construction (RFC) Submittal to CDOT	0	0		14-Mar-19	103		♦ RW1:10 - Release for Construction (RFC) Submittal to CDOT
							,	
<u></u> W1.10.1580	RW1.10 - CDOT Review - RFC	15	15	15-Mar-19	04-Apr-19	103	,	
W 1.10.1590	RW1.10 - Comment Resolution Meeting	1	1	05-Apr-19	05-Apr-19	103	,	I RW1.10 - Comment Resolution Meeting
W1.10.1600	RW1.10 - Acceptance	0	0		05-Apr-19	103	<u> </u>	
₩1.10.1610	RW1.10 - Final	5	5	08-Apr-19	12-Apr-19	103	11111	il RW1.10 + Final
W1.10.1620	RW1.10 - RFC Documents to Field	0	0		12-Apr-19	103		RW1.10 - RFC Doduments to Field
RW1.12A - 46th Avenu	1 11 11 11 11	141	141	24-Sep-18	12-Apr-19	45	11-1-1-1	
	enue North (North Wall) - Structural Concept Reports / Plans	40	40	24-Sep-18		55		
								DMM 19 0 A. Charataun Operate Barrata / Dlana
W1.12A.1020	RW1.12A - Structural Concept Reports / Plans	40	40	24-Sep-18		55		RW:1:12A - Structural Concept Reports://Plans
■ W1.12A.1030	RW1.12A - Roadway Alignment / Profile	2	2	24-Sep-18	25-Sep-18	45	/	I RW1:12A- Roadway Aligriment / Profile:
<u></u> W1.12A.1000	RW1.12A - Preliminary Geotechnical Report	3	3	26-Sep-18	28-Sep-18	45		I :RW1.12A- Přeliminary Geotechnical Report
■ W1.12A.1010	RW1.12A - Conceptual Design / Layout	3	3	26-Sep-18	28-Sep-18	45		I ˈRW1.12A- Conceptual Design / Layout
■ W1.12A.1040	RW1.12A - Concept Plans	5	5	01-Oct-18	05-Oct-18	45	11111	I RW1.12A- Concept Plans
■ W1.12A.1050	RW1.12A - Concept Report	5	5	01-Oct-18	05-Oct-18	45	11 1 1 1 1 1	IRW1.12A-Concept:Repart
W1.12A.1060	RW1.12A - Prepare Concept Package	2	2	08-Oct-18	09-Oct-18	45		I RW1.12A - Prepare Concept Package
W1.12A.1070	RW1.12A - QC / CJV / Interdiscipline	5	5	10-Oct-18	16-Oct-18	55		I RW1.12A - QC / CJV://Interdiscipline
	RW1.12A - QC / C3V / Interdiscipline RW1.12A - Finalize Structural Concept Reports / Plans	3	3	17-Oct-18	19-Oct-18			
W1.12A.1100	· ·			17-000-18		55		RW1112A - Finalize Structural Concept Reports / Plans
W1.12A.1110	RW1.12A - Submit Structural Concept Reports and Plans to CJV	0	0		19-Oct-18	55		◆ RW:1;12A - Submit Structural Concept Reports and Plans to CJV
								
Remaining Level of Effort	Remaining Work	CEN	ITP/	AL 70				© Central 70
Actual Level of Effort	Critical Remaining Work	CEN	1 1 T)	7L / U				
Actual Work	◆ Milestone	Pa	age 83 of	f 399				Front Range
Actual WOFK	▼ IVIIIE2[OHE			Activities				Mobility Group
								THIODITES GLOUP

4 JJA 1 J J J J J J J
-:::::::::::::::::::::::::::::::::::::
-
-::::::: : ::::::::::::::::::::::::::::
-:::::::: : :::::::::::::::::::::::::::
ŢŮŮŮŮŮŮŮŮŮŮŮŮŮŮŮŮŮŮŮ
_





	Activity Name	Orgl Dur		r Start	Finish	Float	2017 2018 2019 2020 2021 2022 2023
■ W1.12B.1070	RW1.12B - QC / CJV / Interdiscipline	5	5	10-Oct-18	16-Oct-18	113	II. RW1;12B + QC / CJV//Interdiscipline
■ W1.12B.1100	RW1.12B - Finalize Structural Concept Reports / Plans	3	3	17-Oct-18	19-Oct-18	113	RW:1:12B + Finalize: Structural: Concept: Reports: / Plans:
₩1.12B.1110	RW1.12B - Submit Structural Concept Reports and Plans to CJV	0	0		19-Oct-18	113	
W1.12B.1140	RW1.12B - CJV Document Processing	5	5	22-Oct-18	26-Oct-18	113	li RW1.12B - CJV Document Processing:
₩1.12B.1170	RW1.12B - Submit Structural Concept Reports and Plans to CDOT	0	0		26-Oct-18	113	→ RW1:12B - Submit Structural Concept Reports and Plans to GDOT
W1.12B.1180	RW1.12B - CDOT Review	15	15	29-Oct-18	16-Nov-18	113	□ RW1:12B - CDOT Review
■ W1.12B.1240	RW1.12B - Comment Resolution Meeting (Optional)	1	1	16-Nov-18	16-Nov-18	113	I RW1;12B - Comment Resolution Meeting (Optional)
RW1.12B - 47th Avenue	North (North Wall) - Preliminary (30% Level) Plan Package	33	33	03-Oct-18	16-Nov-18	103	
■ W1.12B.1210	RW1.12B - 30% Design	33	33	03-Oct-18	16-Nov-18	103	
■ W1.12B.1220	RW1.12B - Preliminary 30% Plan Package	5	5	03-Oct-18	09-Oct-18	75	1 RW1.12B - Préliminary 30% Plan Package
W1.12B.1270	RW1.12B - QC / CJV / Interdiscipline	5	5	10-Oct-18	16-Oct-18	75	I RW1112B - QC / CJV / Interdiscipline
■ W1.12B.1280	RW1.12B - Finalize	3	3	17-Oct-18	19-Oct-18	75	II. RW1;128 - Finalize
W1.12B.1290	RW1.12B - Preliminary (30% Level)Plan Package Submittal	0	0		19-Oct-18	75	♦ RW:1:12B + Preliminary: (30% Level) Plan: Package Submittal:
W1.12B.1300	RW1.12B - CJV Document Processing	5	5	22-Oct-18	26-Oct-18	75	li RW1.12B - CJV Document Processing:
■ W1.12B.1310	RW1.12B - Submit Preliminary (30% Level) Plan Package to CDOT	0	0		26-Oct-18	75	→ RW1:12B - Submit:Preliminary (30% Level)Plan Package to CDOT
■ W1.12B.1320	RW1.12B - CDOT Review - 30%	15	15	29-Oct-18	16-Nov-18	103	□ RW1:12B - CDOT Réview -30%
W1.12B.1350	RW1.12B - Comment Resolution Meeting (Optional)	1	1	16-Nov-18	16-Nov-18	103	I RW1:12B + Comment Resolution Meeting (Optional)
	North (North Wall) - Final (100% Level) Plan Package	57	57	19-Nov-18	11-Feb-19	103	
W1.12B.1120	RW1.12B - 100% Design	57	57	19-Nov-18	11-Feb-19	103	RW1.12B - 100% Design
W1.12B.1130	RW1.12B - Prepare 100% Design	10	10	19-Nov-18	04-Dec-18	103	RW1.12B - Prepare 100% Design
W1.12B.1150	RW1.12B - Final Geotechnical Report	5	5	19-Nov-18	27-Nov-18	103	RW1.12B:- Fihal Geotechnical Report
W1.12B.1160	RW1.12B - Roadway Geometry Check	3	3	19-Nov-18	21-Nov-18	103	RW1.12B - Roadway Geometry Check
W1.12B.1190	RW1.12B - Internal 60% Design Package	0	0	0E D 10	04-Dec-18	103	♦ RW1.12B - Internal 60% Design Package
W1.12B.1200	RW1.12B - Independent Design Check	5	5	05-Dec-18	11-Dec-18 12-Dec-18	103	1 RW1.12B - Independent Design Check
■ W1.12B.1230 ■ W1.12B.1330	RW1.12B - Comment Resolution Meeting RW1.12B - Drawing Revisions (CADD)	3	3	12-Dec-18 17-Dec-18	12-Dec-18 19-Dec-18	103 103	II RW1.12B - Comment Resolution Meeting I RW1.12B - Drawing Revisions (CADD)
W1.12B.1330 W1.12B.1340	RW1.12B - Drawing Revisions (CADD) RW1.12B - Design Revisions	3	3	17-Dec-18	19-Dec-18 19-Dec-18	103	RW112B - Drawing Revisions (CADD)
W1.12B.1340 W1.12B.1360	RW1.12B - Special Provisions	2	2	18-Dec-18	19-Dec-18	103	I RW1.12B - Безді пемзіону I RW1.12B - Special Provisions
W1.12B.1370	RW1.12B - 100% Plan Package	5	5	20-Dec-18	27-Dec-18	103	II, RW1.12B - 3perian (ovisions
W1.12B.1370	RW1.12B - QC / CJV / Interdiscipline	5	5	28-Dec-18	04-Jan-19	103	■ RW1.12B - QC / CJV / Interdiscipline
W1.12B.1410	RW1.12B - GO / GOV / Interdiscipline	5	5	07-Jan-19	11-Jan-19	103	1 RW1.12B - Firlal Design
W1.12B.1420	RW1.12B - Submit Final (100% Level) Plan Package to CJV	0	0		11-Jan-19	103	♦ RW1.12B - Submit Final (100% Level) Plan Package to CJV
■ W1.12B.1430	RW1.12B - CJV Document Processing	5	5	14-Jan-19	18-Jan-19	103	. I RW1:12B - CJV Document Processing
W1.12B.1440	RW1.12B - Submit Final (100% Level) Plan Package to CDOT	0	0		18-Jan-19	103	♦ RW1:12B - Submit Final (100% Level) Plan Package:to CDOT
W1.12B.1450	RW1.12B - CDOT Review - 100%	15	15	21-Jan-19	08-Feb-19	103	D RW1.12B - CDOT Review - 100%
W1.12B.1480	RW1.12B - Comment Resolution Meeting (Mandatory)	1	1	11-Feb-19	11-Feb-19	103	
RW1.12B - 47th Avenue	North (North Wall) - Release for Construction (RFC)	49	49	05-Feb-19	12-Apr-19	103	
■ W1.12B.1460	RW1.12B - Release for Construction (RFC)	49	49	05-Feb-19	12-Apr-19	103	RW1.12B - Release for Construction (RFC)
■ W1.12B.1470	RW1.12B - Design/Drawings Revisions	10	10	05-Feb-19	18-Feb-19	103	D RW1;12B - Design/Drawings Revisions
■ W1.12B.1490	RW1.12B - Update Special Provisions	5	5	12-Feb-19	18-Feb-19	103	II; RW1;12B - Update Special Provisions
W1.12B.1500	RW1.12B - RFC Documents	3	3	19-Feb-19	21-Feb-19	103	I RW1.12B - RFC Documents
W1.12B.1510	RW1.12B - QC / CJV / Interdiscipline	5	5	22-Feb-19	28-Feb-19	103	RW1.12B - QC / CUV / Interdiscipline
W1.12B.1540 W1.12B.1550	RW1.12B - Finalize RFC Package RW1.12B - Release for Construction (RFC) Submittal to CJV	5	5 0	01-Mar-19	07-Mar-19 07-Mar-19	103 103	RW1.12B - Finalize RFC Package RW1.12B - Release for Construction (RFC) Submittal to CJV RW1.12B - Release for Construction (RFC) Submittal to CJV
■ W1.12B.1560	RW1.12B - CJV Document Processing	5	5	08-Mar-19	14-Mar-19	103	I RW1.12B - CJV Document Processing
W1.12B.1570	RW1.12B - CoV bocurrent Processing RW1.12B - Release for Construction (RFC) Submittal to CDOT	0	0	OO-IVIAI - 13	14-Mar-19	103	■ RW:1:28 - Cov Document Frocessing ■ RW:1:12B - Release for Construction (RFC) Submittal to CDOT ■ RW:1:12B - Release for Construction (RFC) Submittal to CDOT
■ W1.12B.1580	RW1.12B - CDOT Review - RFC	15	15	15-Mar-19	04-Apr-19	103	□ RW1.12B;- CDOT;Review - RF¢
W1.12B.1590	RW1.12B - Comment Resolution Meeting	1	1	05-Apr-19	05-Apr-19	103	RW1.12B - Comment Resolution Meeting
W1.12B.1600	RW1.12B - Acceptance	0	0	1	05-Apr-19	103	◆ RW1.12B - Acceptance
W1.12B.1610	RW1.12B - Final	5	5	08-Apr-19	12-Apr-19	103	IL RW1.12B - Final
■ W1.12B.1620	RW1.12B - RFC Documents to Field	0	0		12-Apr-19	103	♦ RW1.12B - RFC Documents to Field
RW1.13 - Local Road West	of UPRR	141	141	24-Sep-18	12-Apr-19	103	
RW1.13 - Local Road We	est of UPRR - Structural Concept Reports / Plans	40	40	24-Sep-18	16-Nov-18	103	
W1.13.1020	RW1.13 - Structural Concept Reports / Plans	40	40	24-Sep-18	16-Nov-18	103	RW1.13 - Structural Concept Réports / Plans
■ W1.13.1030	RW1.13 - Roadway Alignment / Profile	2	2	24-Sep-18	25-Sep-18	75	I RW1.13;- Roadway Alignment / Profile
W1.13.1000	RW1.13 - Preliminary Geotechnical Report	3	3	26-Sep-18	28-Sep-18	75	I RW1.13 - Preliminary Geotechnical Report

Actual Work

◆ Milestone

Page 85 of 399 TASK filter: All Activities





ID	Activity Name	Orgl Dur	Rem Dur	Start	Finish	Total	10047	7 0010 0010 0000
						Float	t 2017 IJIJI IS	7 2018 2019 2020 2021 2022 2023
■ W1.13.1010	RW1.13 - Conceptual Design / Layout	3	3	26-Sep-18	28-Sep-18	75		RW1.13 - Conceptual Design:/ Layout;
W1.13.1040	RW1.13 - Concept Plans	5	5	01-Oct-18	05-Oct-18	75	ا ا ا ا ا	I RW1.13 - Concept Plans
W1.13.1050	RW1.13 - Concept Report	5	5	01-Oct-18	05-Oct-18	75	ا ا ا ا اَ ا	I RW1.13 - Concept Report
W1.13.1060	RW1.13 - Prepare Concept Package	2	2	08-Oct-18	09-Oct-18	75		I RW1.13 - Prepare Concept Package
W1.13.1070	RW1.13 - QC / CJV / Interdiscipline	5	5	10-Oct-18	16-Oct-18	103	_ ' ' '	IL RW1:13 - QC / CJV / Interdiscipline
	·		3	17-Oct-18		103		I. RW:1:13 : Finalize Structural: Concept Reports:/ Plans
W1.13.1100	RW1.13 - Finalize Structural Concept Reports / Plans	3		17-001-16	19-Oct-18		- 1 1 1	
■ W1.13.1110	RW1.13 - Submit Structural Concept Reports and Plans to CJV	0	0		19-Oct-18	103	1	→ RW1:13 - Submit Structural Concept Reports and Plans to CJV
■ W1.13.1140	RW1.13 - CJV Document Processing	5	5	22-Oct-18	26-Oct-18	103	3	I: RW1.13:- CJV Document Processing
W1.13.1170	RW1.13 - Submit Structural Concept Reports and Plans to CDOT	0	0		26-Oct-18	103	3	. ♦ RW1.13:- Submit Structural Concept Reports and Plans to CDOT
W1.13.1180	RW1.13 - CDOT Review	15	15	29-Oct-18	16-Nov-18	103	3	□ RW1:13 - CDOT Review
W1.13.1240	RW1.13 - Comment Resolution Meeting (Optional)	1	1	16-Nov-18	16-Nov-18	103		II RW1:13 - Comment Resolution Meeting (Optional)
RW1.13 - Local Road	West of UPRR - Preliminary (30% Level) Plan Package	33	33	03-Oct-18	16-Nov-18	103	4	
W1.13.1210	RW1.13 - 30% Design	33	33	03-Oct-18	16-Nov-18	103	- : : :	□ RW;1;13 - 30% Design
		5	5			75		1 RW1.13 - Preliminary 30% Plan Package
W1.13.1220	RW1.13 - Preliminary 30% Plan Package			03-Oct-18	09-Oct-18		1 1 1	
■ W1.13.1270	RW1.13 - QC / CJV / Interdiscipline	5	5	10-Oct-18	16-Oct-18	75		:II RW1;13 - QC / CJV / Interdiscipline
■ W1.13.1280	RW1.13 - Finalize	3	3	17-Oct-18	19-Oct-18	75	1 1 1	II. RW1:13 - Finaliże
■ W1.13.1290	RW1.13 - Preliminary (30% Level) Plan Package Submittal	0	0		19-Oct-18	75	ا ا ا	→ RW:1;13 - Preliminary (30% Lével) Plan Package Submittal
■ W1.13.1300	RW1.13 - CJV Document Processing	5	5	22-Oct-18	26-Oct-18	75	ا ا ا آذ	II. RW 1.13 CJV Document Processing
W1.13.1310	RW1.13 - Submit Preliminary (30% Level)Plan Package to CDOT	0	0		26-Oct-18	75	ز	. ♦ RW1.13:- Submit Preliminary (30% Level)Plan Package to CDOT
- W1 10 1000	DW4.40 ODOT Parious 200/	45	15	00.0 + 10	10 Nov. 10	100		ELDWM 40. CDOT Design. 2009/
W1.13.1320	RW1.13 - CDOT Review - 30%	15	15	29-Oct-18	16-Nov-18	103		RW1:13 - CDOT Review - 30%
W1.13.1350	RW1.13 - Comment Resolution Meeting (Optional)	1	1	16-Nov-18	16-Nov-18	103		II RW1:13 - Comment Resolution Meeting (Optional)
RW1.13 - Local Road	West of UPRR - Final (100% Level) Plan Package	57	57	19-Nov-18		103	4	
■ W1.13.1120	RW1.13 - 100% Design	57	57	19-Nov-18	11-Feb-19	103	3	RW1.13 - 100% Design
■ W1.13.1130	RW1.13 - Prepare 100% Design	10	10	19-Nov-18	04-Dec-18	103	3	0 RW1.13 - Prepare:100% Design;
W1.13.1150	RW1.13 - Final Geotechnical Report	5	5	19-Nov-18	27-Nov-18	103	3	ID: RW1.13;-:Final:Geotechnical Report:
	·							
W1.13.1160	RW1.13 - Roadway Geometry Check	3	3	19-Nov-18	21-Nov-18	103		IFRW1:13 - Roadway Geometry Check
<u></u> W1.13.1190	RW1.13 - Internal 60% Design Package	0	0		04-Dec-18	103		♦ RW1.13 - Internal 60% Design Package
■ W1.13.1200	RW1.13 - Independent Design Check	5	5	05-Dec-18	11-Dec-18	103	3	〗 帛Wfi.ft3 - Independent Design Check
W1.13.1230	RW1.13 - Comment Resolution Meeting	1	1	12-Dec-18	12-Dec-18	103	3	I RW:1.13 - Camment Resolution Meeting
W1.13.1330	RW1.13 - Drawing Revisions (CADD)	3	3	17-Dec-18	19-Dec-18	103	3	II RW1:13 - Drawing Revisions (CADD)
W1.13.1340	RW1.13 - Design Revisions	3	3	17-Dec-18	19-Dec-18	103		II. RW1:13 - Design Revisions
								,,,,,,,,,,,,,,,,,,,,,,,,,,,,,,,,,,,,,
W1.13.1360	RW1.13 - Special Provisions	2	2	18-Dec-18	19-Dec-18	103		I RW1:13 - Special Provisions
■ W1.13.1370	RW1.13 - 100% Plan Package	5	5	20-Dec-18	27-Dec-18	103		II, RW1.13:-100% Plan Package
W1.13.1380	RW1.13 - QC / CJV / Interdiscipline	5	5	28-Dec-18	04-Jan-19	103	3	1 RW1.13 - QC / CJV/ Interdiscipline
■ W1.13.1410	RW1.13 - Final Design	5	5	07-Jan-19	11-Jan-19	103	3	I RW1.13 - Final Design
W1.13.1420	RW1.13 - Submit Final (100% Level) Plan Package to CJV	0	0		11-Jan-19	103	3	→ RW1.13 - Submit Final (100% Level) Plan Package to CJV
W1.13.1430	RW1.13 - CJV Document Processing	5	5	14-Jan-19	18-Jan-19	103	_ 1 1 1	I RW1:13 - CJV Document Processing
	RW1.13 - Submit Final (100% Level) Plan Package to CDOT			14-0411-13				:
■ W1.13.1440	RW 1.13 - Submit Final (100% Level) Plan Package to CDO1	0	0		18-Jan-19	103		★ RW1;13 - Submit Final:(100%-Level):Plan:Package to CDOT
■ W1.13.1450	RW1.13 - CDOT Review - 100%	15	15	21-Jan-19	08-Feb-19	103	3	□ RW1.13 - CDOT Review-100%
W 1.13.1480	RW1.13 - Comment Resolution Meeting (Mandatory)	1	1	11-Feb-19	11-Feb-19	103	3	II. RW1.13 - Comment Resolution Meeting (Mandatory)
RW1.13 - Local Road	West of UPRR - Release for Construction (RFC)	49	49	05-Feb-19	12-Apr-19	103	3	
W1.13.1460	RW1.13 - Release for Construction (RFC)	49	49	05-Feb-19	12-Apr-19	103	3	RW1.13 - Réleasé for Construction (RFC)
W1.13.1470	RW1.13 - Design/Drawings Revisions	10	10	05-Feb-19	18-Feb-19	103		□ RW1.13 - Design/Drawings Revisions
W1.13.1490	RW1.13 - Update Special Provisions	5	5	12-Feb-19	18-Feb-19	103	-11 : : :	II. RW1,13 - Update Special Provisions
■ W1.13.1500	RW1.13 - RFC Documents	3	3	19-Feb-19	21-Feb-19	103		I, RW1;13 - RFC Documents
■ W1.13.1510	RW1.13 - QC / CJV / Interdiscipline	5	5	22-Feb-19	28-Feb-19	103	3	II RW1.13 - QC / CJV / Interdiscipline
■ W1.13.1540	RW1.13 - Finalize RFC Package	5	5	01-Mar-19	07-Mar-19	103	3	I RW1.13 - Finalize RFC Package
W1.13.1550	RW1.13 - Release for Construction (RFC) Submittal to CJV	0	0		07-Mar-19	103	3	♦ RW1.13 - Release for Construction (RFC) Submittal to CJV
W1.13.1560	RW1.13 - CJV Document Processing	5	5	08-Mar-19	14-Mar-19	103	-11:1:1	RW1.13 - CJV Document Processing
W1.13.1500 W1.13.1570	RW1.13 - Release for Construction (RFC) Submittal to CDOT	0	0	00-Wai - 19	14-Mar-19	103		RW:1.13 + Release for Construction (RFC) Submittal to CDOT
	` ,						1.1.1.1.	
W1.13.1580	RW1.13 - CDOT Review - RFC	15	15	15-Mar-19	04-Apr-19	103	- 1 1 1	BW1.13 - CDOT Review - RFC
W1.13.1590	RW1.13 - Comment Resolution Meeting	1	1	05-Apr-19	05-Apr-19	103	- 1 1 1	RW1.13 - Comment Resolution Meeting
■ W1.13.1600	RW1.13 - Acceptance	0	0		05-Apr-19	103		♦: RW1.13 - Acceptance:
W1.13.1610	RW1.13 - Final	5	5	08-Apr-19	12-Apr-19	103	3	
W1.13.1620	RW1.13 - RFC Documents to Field	0	0		12-Apr-19	103		♠ RW1.13 + RFC Documents to Field
RW1.14 - 46th Avenue N	,	143	143	19-Jan-18	09-Aug-18	274	_ : : :	
RW1.14 - 46th Avenue	e North (South Wall) - Structural Concept Reports / Plans	38	38	19-Jan-18	13-Mar-18	298	1	
Remaining Level of Effort	Remaining Work						\Box	
•		CEN	1TR	AL 70				Central 70
Actual Level of Effort	Critical Remaining Work		age 86 o					Front Range
Actual Work $lack$	◆ Milestone			Activities				Mobility Group





	Activity Name	Orgi Bui	Rem Dur	Start	Finish	Float 2017	2018 2019 2020 2021 2022 2023
■ W1.14.1020	RW1.14 - Structural Concept Reports / Plans	38	38	19-Jan-18	13-Mar-18	298	RW:1:14 : Structural Concept Reports / Plans
W1.14.1000	RW1.14 - Preliminary Geotechnical Report	5	5	19-Jan-18	25-Jan-18	310	IL RW1.14 - Preliminary Geotechnical Report
W 1.14.1010	RW1.14 - Conceptual Design / Layout	3	3	19-Jan-18	23-Jan-18	247	II RW1.14- Conceptual Désign / Laybut
W1.14.1030	RW1.14 - Roadway Alignment / Profile	2	2	22-Jan-18	23-Jan-18	247	I RW1:14:- Roadway Alignment / Profile
W 1.14.1040	RW1.14 - Concept Plans	5	5	24-Jan-18	30-Jan-18	247	I RW1.14-Concept Plans
W 1.14.1050	RW1.14 - Concept Report	5	5	24-Jan-18	30-Jan-18	247	I :RW1:14;-;Concept;Report
W1.14.1060	RW1.14 - Prepare Concept Package	2	2	31-Jan-18	01-Feb-18	247	IRW1.14 - Prepare Concept Package
W1.14.1070	RW1.14 - QC / CJV / Interdiscipline	5	5	02-Feb-18	08-Feb-18	297	1 RW1.14 - QC / CJV / Interdiscipline
W1.14.1100	RW1.14 - Finalize Structural Concept Reports / Plans	3	3	09-Feb-18	13-Feb-18	297	I RW1.14 Finalize Structural Concept Reports / Plans
W1.14.1110	RW1.14 - Submit Structural Concept Reports and Plans to CJV	0	0		13-Feb-18	297	◆ RW1:14 - Submit Structural Concept Reports and Plans to CJV
W 1.14.1140	RW1.14 - CJV Document Processing	5	5	14-Feb-18	20-Feb-18	298	. III. RW1,14 - C/IV Þócumént Processing
W1.14.1170	RW1.14 - Submit Structural Concept Reports and Plans to CDOT	0	0		20-Feb-18	298	→ RW1:14 - Submit;Structural Concept;Reports and Plans to CDOT
W 1.14.1180	RW1.14 - CDOT Review	15	15	21-Feb-18	13-Mar-18	298	□: RW1:14 : CDOT Review
W 1.14.1240	RW1.14 - Comment Resolution Meeting (Optional)	1	1	13-Mar-18	13-Mar-18	298	II RW11:14 - Comment Resolution Meeting (Optional)
RW1.14 - 46th Avenue	North (South Wall) - Preliminary (30% Level) Plan Package	36	36	26-Jan-18	16-Mar-18	274	
W1.14.1210	RW1.14 - 30% Design	36	36	26-Jan-18	16-Mar-18	274	FW114-30% Design
■ W1.14.1220	RW1.14 - Preliminary 30% Plan Package	5	5	26-Jan-18	01-Feb-18	247	■ RW1.14 - Préliminary 30% Pfan Package
■ W1.14.1270	RW1.14 - QC / CJV / Interdiscipline	5	5	02-Feb-18	08-Feb-18	247	10 RW1.14 - QC / CJV/:Interdiscipline
W1.14.1280	RW1.14 - Finalize	6	6	09-Feb-18	16-Feb-18	247	. II. RW:1:14 : Finalize:
W1.14.1290	RW1.14 - Preliminary (30% Level)Plan Package Submittal	0	0		16-Feb-18	247	RW1:14 - Preliminary (30% Lével) Plan Packagé Submittal
W1.14.1300	RW1.14 - CJV Document Processing	5	5	19-Feb-18	23-Feb-18	247	RW1.14-CUV Dooument Processing
W1.14.1310	RW1.14 - Submit Preliminary (30% Level)Plan Package to CDOT	0	0		23-Feb-18	247	♦ RW1:14 - Submit Preliminary (30% Level)Plan Package to CDOT
■ W1.14.1320	RW1.14 - CDOT Review - 30%	15	15	26-Feb-18	16-Mar-18	274	□ RW1;14 - CDOT Review - 30%
W1.14.1350	RW1.14 - Comment Resolution Meeting (Optional)	1	1	16-Mar-18	16-Mar-18	274	I RW1;14 - Comment Resolution Meeting (Optional)
	North (South Wall) - Final (100% Level) Plan Package	58	58	19-Mar-18		274	
W1.14.1120	RW1.14 - 100% Design	58	58	19-Mar-18	07-Jun-18	274	RW1.14 - 100% Design
W1.14.1130	RW1.14 - Prepare 100% Design	10	10	19-Mar-18	30-Mar-18	274	II RW1.14 - Prepare 100% Design
W1.14.1150	RW1.14 - Final Geotechnical Report	5	5	19-Mar-18	23-Mar-18	274	I: RW1:14 - Final Geotechnical Report
W1.14.1160	RW1.14 - Rinal Geoleci inical report	3	3	19-Mar-18	21-Mar-18	274	I: RW1:14 - Roadway Geometry Check
W1.14.1190	RW1.14 - Noadway Geometry Check RW1.14 - Internal 60% Design Package		0	19-IVIAI - 10	30-Mar-18	274	♦ RW1.14:- Internal 60% Design Package
	3 3	0		00 A== 10		274	
W1.14.1200	RW1.14 - Independent Design Check	5	5	02-Apr-18	06-Apr-18		RW1.14 - Independent Design Check
W1.14.1230	RW1.14 - Comment Resolution Meeting	1	1	09-Apr-18	09-Apr-18	274	I RW1.14 - Comment Resolution Meeting
W1.14.1330	RW1.14 - Drawing Revisions (CADD)	3	3	12-Apr-18	16-Apr-18	274	II RW1.14 - Drawing Revisjons (CADD)
W1.14.1340	RW1.14 - Design Revisions	3	3	12-Apr-18	16-Apr-18	274	I RW1,14 - Design Revisions
W1.14.1360	RW1.14 - Special Provisions	2	2	13-Apr-18	16-Apr-18	274	II; RW:1.14 + Special Provisions:
W1.14.1370	RW1.14 - 100% Plan Package	5	5	17-Apr-18	23-Apr-18	274	III RW11.14 - 100% Plari Package
W1.14.1380	RW1.14 - QC / CJV / Interdiscipline	5	5	24-Apr-18	30-Apr-18	274	II ˈRW1.14QC / CJV / Interdisċiplinė
W1.14.1410	RW1.14 - Final Design	7	7	01-May-18	-	274	I RW1.14 - Final ⊅esign
W1.14.1420	RW1.14 - Submit Final (100% Level) Plan Package to CJV	0	0		09-May-18	274	♦ RW1.14 - Submit Final (100% Level) Plan Package to CJV
W1.14.1430	RW1.14 - CJV Document Processing	5	5	10-May-18	16-May-18	274	II RW1.14 + CJV Doournent Processing
W1.14.1440	RW1.14 - Submit Final (100% Level) Plan Package to CDOT	0	0		16-May-18	274	♦ RW1.14 - Submit Final (100% Level) Plan Package to CDOT
W 1.14.1450	RW1.14 - CDOT Review - 100%	14	14	17-May-18	06-Jun-18	274	□ RW1.14 - CDOT Review - 100%
W 1.14.1480	RW1.14 - Comment Resolution Meeting (Mandatory)	1	1	07-Jun-18	07-Jun-18	274	1 RW1.14 - Comment Resolution Meeting (Mandatory)
RW1.14 - 46th Avenue	North (South Wall) - Release for Construction (RFC)	49	49	01-Jun-18		274	
W1.14.1460	RW1.14 - Release for Construction (RFC)	49	49	01-Jun-18	09-Aug-18	274	RW1.14 - Release for Construction (RFC)
W 1.14.1470	RW1.14 - Design/Drawings Revisions	10	10	01-Jun-18	14-Jun-18	274	☐: RW1.14 - Design/Drawings Revisions
W 1.14.1490	RW1.14 - Update Special Provisions	5	5	08-Jun-18	14-Jun-18	274	II RW1.14 - Update Special Provisions
■ W1.14.1500	RW1.14 - RFC Documents	3	3	15-Jun-18	19-Jun-18	274	I RW1:14 - RFC Documents
W1.14.1510	RW1.14 - QC / CJV / Interdiscipline	5	5	20-Jun-18	26-Jun-18	274	I∤ RW1:14- QC / CJV / Interdiscipline
W1.14.1540	RW1.14 - Finalize RFC Package	5	5	27-Jun-18	03-Jul-18	274	RW1.14 - Finalize RFC Package
W1.14.1550	RW1.14 - Release for Construction (RFC) Submittal to CJV	0	0	1	03-Jul-18	274	◆ RW1.14 - Release for Construction (RFC) Submittal to CJV
W1.14.1560	RW1.14 - CJV Document Processing	5	5	05-Jul-18	11-Jul-18	274	1 RW1.14 - CJV/Document Processing
W1.14.1570	RW1.14 - Release for Construction (RFC) Submittal to CDOT	0	0	13 30. 10	11-Jul-18	274	→ RW1.14 - Rélease for Construction (RFC) Submittal to CDOT
■ W1.14.1580	RW1.14 - CDOT Review - RFC	15	15	12-Jul-18	01-Aug-18	274	□ RW1.14 - CDOT Review - RFC
W1.14.1590	RW1.14 - Comment Resolution Meeting	1	13	02-Aug-18	02-Aug-18	274	I RW1.14 - Gomment Resolution Meeting
W1.14.1600	RW1.14 - Acceptance	0	0	02-Aug-10	02-Aug-18 02-Aug-18	274	
	RW1.14 - Acceptance	5	5	03-Aug-18		274	■ RW1.14 + Final
W 1.14.1610		1 3	ı o	UU-AUG-10	U3-Aug-10	414	

Actual Work ♦ Milestone Page 87 of 399 TASK filter: All Activities



	Activity Name	Orgi Dui	Rem Dur	r Start	Finish	Float 2		2018 2019 2020 2021 2022 2023
■ W1.14.1620	RW1.14 - RFC Documents to Field	0	0		09-Aug-18	274	JJS	J J J J J J J J J J
RW1.16 - UPRR Northeast		141	141	22-Jan-18	08-Aug-18	275		
	ast Side Wing Wall - Structural Concept Reports / Plans	40	40	22-Jan-18		285		
W1.16.1030	RW1.16 - Roadway Alignment / Profile	2	2	22-Jan-18	23-Jan-18	247		RW1.16 - Roadway Alignment / Profile
W1.16.1020	RW1.16 - Structural Concept Reports / Plans	38	38	24-Jan-18	16-Mar-18	285		RW1:16 - Structural Concept Reports / Plans
W1.16.1000	RW1.16 - Preliminary Geotechnical Report	3	3	24-Jan-18	26-Jan-18	247		I RW1: 1:6:- Preliminary Geotechnical Report
W1.16.1010	RW1.16 - Conceptual Design / Layout	3	3	24-Jan-18	26-Jan-18	247		I RW1.16 Conceptual Design / Layout
	RW1.16 - Concept Plans	5	5	29-Jan-18	02-Feb-18	247		RW1.16 - Concept Rlans
W1.16.1040	·							
W1.16.1050	RW1.16 - Concept Report	5	5	29-Jan-18	02-Feb-18	247		I RW1.16 - Concept Report
W1.16.1060	RW1.16 - Prepare Concept Package	2	2	05-Feb-18	06-Feb-18	247		I RW1.16 - Prepare Concept Package
W1.16.1070	RW1.16 - QC / CJV / Interdiscipline	5	5	07-Feb-18	13-Feb-18	285		II. RW1.16 - QC / CJV / Interdiscipline
W1.16.1100	RW1.16 - Finalize Structural Concept Reports / Plans	3	3	14-Feb-18	16-Feb-18	285		II: RW:1:16 - Finalize Structural Concept Reports://Plans
W 1.16.1110	RW1.16 - Submit Structural Concept Reports and Plans to CJV	0	0		16-Feb-18	285		★ RW1:16 - Submit Structural Concept Reports and Plans to CJV
			_					
W1.16.1140	RW1.16 - CJV Document Processing	5	5	19-Feb-18	23-Feb-18	285		I RW1.16- CJV Document Processing
W 1.16.1170	RW1.16 - Submit Structural Concept Reports and Plans to CDOT	0	0		23-Feb-18	285		. ♦ RW1:16: Suḥmit Structural Condept Reports and Plans to CDOT
■ W1.16.1180	RW1.16 - CDOT Review	15	15	26-Feb-18	16-Mar-18	285		□ RW1:16 - CDOT Review
W1.16.1240	RW1.16 - Comment Resolution Meeting (Optional)	1	1	16-Mar-18	16-Mar-18	285		I RW:1:16 - Comment Resolution Meeting (Optional)
	ast Side Wing Wall - Preliminary (30% Level) Plan Package	33	33	31-Jan-18		275		
■ W1.16.1210	RW1.16 - 30% Design	33	33	31-Jan-18	16-Mar-18	275		□: RW:1:16 - 30% Design
■ W1.16.1220	RW1.16 - Preliminary 30% Plan Package	5	5	31-Jan-18	06-Feb-18	247		II RW1.16 - Préliminary 30% Plan Package
W 1.16.1270	RW1.16 - QC / CJV / Interdiscipline	5	5	07-Feb-18	13-Feb-18	247		II RW1.16+QC / CJV / Intérdiscipline
■ W1.16.1280	RW1.16 - Finalize	3	3	14-Feb-18	16-Feb-18	247	1 1 1 1 1 1	I RW:1:16 Finalize
■ W1.16.1290	RW1.16 - Preliminary (30% Level)Plan Package Submittal	0	0		16-Feb-18	247		♦ RW:1:16 - Preliminary (30% Level) Plan; Package Submittal;
W1.16.1300	RW1.16 - CJV Document Processing	5	5	19-Feb-18	23-Feb-18	247		I RW1:16:-CJV Document Processing
W1.16.1310	RW1.16 - Submit Preliminary (30% Level)Plan Package to CDOT	0	0		23-Feb-18	247		. ::♦ RW1:16:- Submit Préliminary (30% Level)Plan Package to CDOT
	(
W1.16.1320	RW1.16 - CDOT Review - 30%	15	15	26-Feb-18	16-Mar-18	275		□ RW/1.16 - CDOT Review - 30%
W1.16.1350	RW1.16 - Comment Resolution Meeting (Optional)	1	1	16-Mar-18	16-Mar-18	275		I RW1:16 - Comment Resolution Meeting (Optional)
	ast Side Wing Wall - Final (100% Level) Plan Package	57	57	19-Mar-18		275		3,1,1,1,1,1,1,1,1,1,1,1,1,1,1,1,1,1,1,1
W1.16.1120	RW1.16 - 100% Design	57	57	19-Mar-18	06-Jun-18	275		RW1.16 -: 100% Design;
W1.16.1130	RW1.16 - Prepare 100% Design	10	10	19-Mar-18	30-Mar-18	275		II RW1.163-Prepare 100% Design
W1.16.1150	RW1.16 - Final Geotechnical Report	5	5	19-Mar-18	23-Mar-18	275		RW1.16 - Final Geotechnical Report
	·	3				275		
W1.16.1160	RW1.16 - Roadway Geometry Check	0	3	19-Mar-18				II RW1:16 - Roadway Geometry Check
W1.16.1190	RW1.16 - Internal 60% Design Package		0	00.440	30-Mar-18	275		♦ RW1.16-Internal 60% Design Package
W1.16.1200	RW1.16 - Independent Design Check	5	5	02-Apr-18	06-Apr-18	275		I RW1.16 - Independent Design Check
W1.16.1230	RW1.16 - Comment Resolution Meeting	1	1	09-Apr-18	09-Apr-18	275		RW1.16 - Comment Resolution Meeting
W1.16.1330	RW1.16 - Drawing Revisions (CADD)	3	3	12-Apr-18	16-Apr-18	275		I RW1:16 - Drawing Revisions (CADD)
W1.16.1340	RW1.16 - Design Revisions	3	3	12-Apr-18	16-Apr-18	275		ILRW1.16 - Design Revisions
W1.16.1360	RW1.16 - Special Provisions	2	2	13-Apr-18	16-Apr-18	275		IL RW1:16 - Special Provisions
■ W1.16.1370	RW1.16 - 100% Plan Package	5	5	17-Apr-18	23-Apr-18	275		II RW1;16: 100% Plan Package
■ W1.16.1380	RW1.16 - QC / CJV / Interdiscipline	5	5	24-Apr-18	30-Apr-18	275		II :RW1:.16;∹QC /:CJV / Interdiscipline
W 1.16.1410	RW1.16 - Final Design	5	5	01-May-18	07-May-18	275		II RW1.16 - Firial Design
W1.16.1420	RW1.16 - Submit Final (100% Level) Plan Package to CJV	0	0		07-May-18	275		♦ RW1.16 - Submit Final (100% Level) Plan Package to CJV
W1.16.1430	RW1.16 - CJV Document Processing	5	5	08-May-18	14-May-18	275		III. RWI1.16 - CJV Document Processing
W1.16.1440	RW1.16 - Submit Final (100% Level) Plan Package to CDOT	0	0		14-May-18	275		RW1.:16 - Submit Final (1:00%:Level) Plan Package to CDOT
W 1.16.1450	RW1.16 - CDOT Review - 100%	15	15	15-May-18	05-Jun-18	275		
W1.16.1480	RW1.16 - Comment Resolution Meeting (Mandatory)	1	1	06-Jun-18	06-Jun-18	275		1 :RW1.16 -: Comment Resolution Meeting (Mandatory)
	ast Side Wing Wall - Release for Construction (RFC)	49	49		08-Aug-18	275		
W1.16.1460	RW1.16 - Release for Construction (RFC)	49	49	31-May-18		275		RW1.16 - Release for Construction (RFC)
W1.16.1470	RW1.16 - Design/Drawings Revisions	10	10	31-May-18	13-Jun-18	275		D RW1.16 - Design/Drawings Revisions
W1.16.1490	RW1.16 - Update Special Provisions	5	5	07-Jun-18	13-Jun-18	275		I RW1.16 - Update Special Provisions
W1.16.1500	RW1.16 - RFC Documents	3	3	14-Jun-18	18-Jun-18	275		II RW1:16 - RFC Documents
W1.16.1510	RW1.16 - RC Documents RW1.16 - QC / CJV / Interdiscipline	5	5	19-Jun-18	25-Jun-18	275		RW1.16 - QC / CJV / Interdiscipline
■ VV 1.10.131U	·							
	RW1.16 - Finalize RFC Package	5	5	26-Jun-18	02-Jul-18	275		I RW1.16:-Finalize RFC Paokage
W1.16.1540	RW1.16 - Release for Construction (RFC) Submittal to CJV	0	0	00.1	02-Jul-18	275		♦ RW1.16-Release for Construction (RFC) Submittal to CJV
W1.16.1540 W1.16.1550		5	5	03-Jul-18	10-Jul-18	275		II RW1.16 - CJV Document Processing
W1.16.1540 W1.16.1550 W1.16.1560	RW1.16 - CJV Document Processing					275	1 1 1 1 1 1	
W1.16.1540 W1.16.1550	RW1.16 - CJV Document Processing RW1.16 - Release for Construction (RFC) Submittal to CDOT	0	0		10-Jul-18	_, _,	1 1 1 1 1 1	→ RW1.16 - Release for Construction (RRC) Submittal to CDOT
W1.16.1540 W1.16.1550 W1.16.1560 W1.16.1570	RW1.16 - Release for Construction (RFC) Submittal to CDOT	0		11-, lul-18				
W1.16.1540 W1.16.1550 W1.16.1560 W1.16.1570 W1.16.1580	RW1.16 - Release for Construction (RFC) Submittal to CDOT RW1.16 - CDOT Review - RFC		15	11-Jul-18	10-Jul-18 31-Jul-18	275		→ RW1.16 - Release for Construction (RFC) Submittat to CDOT: □ RW1.16 - CDOT Review - RFC
W1.16.1540 W1.16.1550 W1.16.1560 W1.16.1570 W1.16.1580 Level of Effort	RW1.16 - Release for Construction (RFC) Submittal to CDOT RW1.16 - CDOT Review - RFC Remaining Work	0 15	15					RW1:16;-CDQT; Review - RFC
W1.16.1540 W1.16.1550 W1.16.1560 W1.16.1570 W1.16.1580 Level of Effort	RW1.16 - Release for Construction (RFC) Submittal to CDOT RW1.16 - CDOT Review - RFC	0 15	15	AL 70				

Activity ID





	Activity Name	Orgi Dur	Rem Dur	Start	Finish	Total	117	2018 2019 2020 2021 2022 2023 2
						Float 20		2018 2019 2020 2021 2022 2023 2
W1.16.1590	RW1.16 - Comment Resolution Meeting	1	1	01-Aug-18	01-Aug-18	275	19 19 1	■ RW1.16 - Comment Resolution Meeting
W1.16.1600	RW1.16 - Acceptance	0	0	017 tag 10	01-Aug-18	275		◆ RW1.16 - Acceptance
W1.16.1600 W1.16.1610	RW1.16 - Final	5	5	00 Aug 10	-	275		↓ RW1.16 - Firial
		-		02-Aug-18	08-Aug-18			
W1.16.1620	RW1.16 - RFC Documents to Field	0	0		08-Aug-18	275	{- - - - - - - - - - - - -	♦ RW1.16 - RFC Documents to Field
RW1.17 - UPRR Southeas		139	139	19-Jan-18	03-Aug-18	278		
RW1.17 - UPRR South	east Side Wing Wall - Structural Concept Reports / Plans	38	38	19-Jan-18	13-Mar-18	288		
■ W1.17.1020	RW1.17 - Structural Concept Reports / Plans	38	38	19-Jan-18	13-Mar-18	288		RW:1:17 + Structural Concept Reports / Plans
W1.17.1000	RW1.17 - Preliminary Geotechnical Report	5	5	19-Jan-18	25-Jan-18	255		ß RW1.17 Preliminary Geotechnical Report
W1.17.1010	RW1.17 - Conceptual Design / Layout	3	3	19-Jan-18	23-Jan-18	250		I RW1:17 - Conceptual Design / Layout
							{- - - - - - -	:
■ W1.17.1030	RW1.17 - Roadway Alignment / Profile	2	2	22-Jan-18	23-Jan-18	250		.li RW1;17'- Roadway Alignment / Profile:
W1.17.1040	RW1.17 - Concept Plans	5	5	24-Jan-18	30-Jan-18	250		【 RW1.17 - Concept Plans
■ W1.17.1050	RW1.17 - Concept Report	5	5	24-Jan-18	30-Jan-18	250		II :RW1.17: - Concept: Report
W1.17.1060	RW1.17 - Prepare Concept Package	2	2	31-Jan-18	01-Feb-18	250		I∵RW1.17 - Prépare Concept Package
W1.17.1070	RW1.17 - QC / CJV / Interdiscipline	5	5	02-Feb-18	08-Feb-18	288		10 RW 1.17 - QC / CJV / Interdiscipline
W1.17.1100	·	3	3	09-Feb-18	13-Feb-18	288		I RW1.17 - Finalize Structural Concept Reports / Plans
	RW1.17 - Finalize Structural Concept Reports / Plans			09-Feb-16				: ; ; ; ; ; ; ; ; ; ; ; ; ; ; ; ; ; ; ;
■ W1.17.1110	RW1.17 - Submit Structural Concept Reports and Plans to CJV	0	0		13-Feb-18	288		♠ RW1.17 + Submit Structural Concept Reports and Plans to CJV:
■ W1.17.1140	RW1.17 - CJV Document Processing	5	5	14-Feb-18	20-Feb-18	288		IB: RW1:17: CJV Document Processing
■ W1.17.1170	RW1.17 - Submit Structural Concept Reports and Plans to CDOT	0	0		20-Feb-18	288		♦ RW117 - Submit Structural Concept Reports and Plans to CDOT
_								
W1.17.1180	RW1.17 - CDOT Review	15	15	21-Feb-18	13-Mar-18	288		□ RW1:17 - CDOT Review
W1.17.1240	RW1.17 - Comment Resolution Meeting (Optional)	1	1	13-Mar-18	13-Mar-18	288		II RW1:17 - Comment Resolution Meeting (Optional)
			•					n nwill 7 - Comment nesolution Meeting (Optional)
	east Side Wing Wall - Preliminary (30% Level) Plan Package	33	33	26-Jan-18		278		
W1.17.1210	RW1.17 - 30% Design	33	33	26-Jan-18	13-Mar-18	278		🛑 RW1.17-30% Design
■ W1.17.1220	RW1.17 - Preliminary 30% Plan Package	5	5	26-Jan-18	01-Feb-18	250		II RW1.17,∹Preliminary 30% Plan Package:
■ W1.17.1270	RW1.17 - QC / CJV / Interdiscipline	5	5	02-Feb-18	08-Feb-18	250		11 RW1.17 - QC / CJV / Interdiscipline
W1.17.1280	RW1.17 - Finalize	4	4	09-Feb-18	14-Feb-18	250		II RW1.17 - Finalize
W1.17.1290	RW1.17 - Preliminary (30% Level)Plan Package Submittal	0	0	00 1 00 10	14-Feb-18	250		♦ RW1:17 - Preliminary (30% Level) Plan Package Submittal
		-						
■ W1.17.1300	RW1.17 - CJV Document Processing	4	4	15-Feb-18	20-Feb-18	250		II; RW1;17 - CJV Document Processing
■ W1.17.1310	RW1.17 - Submit Preliminary (30% Level)Plan Package to CDOT	0	0		20-Feb-18	250		i → RW1;17 : Submit:Preliminary (30%;Level)Plan Package itd ĊΦΦT
■ W1.17.1320	RW1.17 - CDOT Review - 30%	15	15	21-Feb-18	13-Mar-18	278		□ RW1:17 + CDOT Review - 30%
W1.17.1350	RW1.17 - Comment Resolution Meeting (Optional)	1	1	13-Mar-18	13-Mar-18	278		RW1.17 - Comment Resolution Meeting (Optional)
RW1.17 - UPRR South	east Side Wing Wall - Final (100% Level) Plan Package	57	57	14-Mar-18	01-Jun-18	278		
	east Side Wing Wall - Final (100% Level) Plan Package	57	57 57	14-Mar-18		278		DW1 17 100% Decide
W1.17.1120	RW1.17 - 100% Design	57	57	14-Mar-18	01-Jun-18	278		RW1.17100% Design
W1.17.1120 W1.17.1130	RW1.17 - 100% Design RW1.17 - Prepare 100% Design	57 10	57 10	14-Mar-18 14-Mar-18	01-Jun-18 27-Mar-18	278 278		© RW1.17-Prepare 100% Design
W1.17.1120	RW1.17 - 100% Design RW1.17 - Prepare 100% Design RW1.17 - Final Geotechnical Report	57	57	14-Mar-18	01-Jun-18	278 278 278		[基] RW1,17;-Prepare 100% Design 18; RW1,17;-Final Geotechnical Report
W1.17.1120 W1.17.1130	RW1.17 - 100% Design RW1.17 - Prepare 100% Design	57 10	57 10	14-Mar-18 14-Mar-18	01-Jun-18 27-Mar-18	278 278		II. RW1: 17:- Prepare 100% Désign II. RW1: 17:- Final Geotechnical Réport II. RW1: 17:- Roadway Geometry Check
W1.17.1120 W1.17.1130 W1.17.1150	RW1.17 - 100% Design RW1.17 - Prepare 100% Design RW1.17 - Final Geotechnical Report	57 10 5	57 10 5	14-Mar-18 14-Mar-18 14-Mar-18	01-Jun-18 27-Mar-18 20-Mar-18	278 278 278		Li RW1.17:-Prepare 100% Design II: RW1:17:- Final Geotechnical Report II: RW1:17:- Roadway Geometry Check
W1.17.1120 W1.17.1130 W1.17.1150 W1.17.1160 W1.17.1190	RW1.17 - 100% Design RW1.17 - Prepare 100% Design RW1.17 - Final Geotechnical Report RW1.17 - Roadway Geometry Check RW1.17 - Internal 60% Design Package	57 10 5 3 0	57 10 5 3 0	14-Mar-18 14-Mar-18 14-Mar-18 14-Mar-18	01-Jun-18 27-Mar-18 20-Mar-18 16-Mar-18 27-Mar-18	278 278 278 278 278		© RW1:17:-Prepare:100% Design © RW1:17:- Final Geotechnical Report © RW1:17:- Roadway Geometry Check ♦ RW1:17:- Internal 60% Design Package
W1.17.1120 W1.17.1130 W1.17.1150 W1.17.1160 W1.17.1190 W1.17.1200	RW1.17 - 100% Design RW1.17 - Prepare 100% Design RW1.17 - Final Geotechnical Report RW1.17 - Roadway Geometry Check RW1.17 - Internal 60% Design Package RW1.17 - Independent Design Check	57 10 5 3 0 5	57 10 5 3 0 5	14-Mar-18 14-Mar-18 14-Mar-18 14-Mar-18 28-Mar-18	01-Jun-18 27-Mar-18 20-Mar-18 16-Mar-18 27-Mar-18 03-Apr-18	278 278 278 278 278 278 278		© RW1:17:- Prepare:100% Design © RW1:17:- Final Geotechnical Report © RW1:17:- Roadway Geometry Check ♦ RW1:17:- Internal 60% Design Package ■ RW1:17:- Internal 60% Design Check
W1.17.1120 W1.17.1130 W1.17.1150 W1.17.1160 W1.17.1190 W1.17.1200 W1.17.1230	RW1.17 - 100% Design RW1.17 - Prepare 100% Design RW1.17 - Final Geotechnical Report RW1.17 - Roadway Geometry Check RW1.17 - Internal 60% Design Package RW1.17 - Independent Design Check RW1.17 - Comment Resolution Meeting	57 10 5 3 0 5	57 10 5 3 0 5	14-Mar-18 14-Mar-18 14-Mar-18 14-Mar-18 28-Mar-18 04-Apr-18	01-Jun-18 27-Mar-18 20-Mar-18 16-Mar-18 27-Mar-18 03-Apr-18 04-Apr-18	278 278 278 278 278 278 278 278		© RW1.17 - Prepare 100% Design © RW1.17 - Final Geotechnical Report I RW1.17 - Roadway Geometry Check I RW1.17 - Internal 60% Design Package I RW1.17 - Independent Design Check I RW1.17 - Comment Resolution Meeting
W1.17.1120 W1.17.1130 W1.17.1150 W1.17.1160 W1.17.1190 W1.17.1200 W1.17.1230 W1.17.1330	RW1.17 - 100% Design RW1.17 - Prepare 100% Design RW1.17 - Final Geotechnical Report RW1.17 - Roadway Geometry Check RW1.17 - Internal 60% Design Package RW1.17 - Independent Design Check RW1.17 - Comment Resolution Meeting RW1.17 - Drawing Revisions (CADD)	57 10 5 3 0 5 1	57 10 5 3 0 5 1	14-Mar-18 14-Mar-18 14-Mar-18 14-Mar-18 28-Mar-18 04-Apr-18 09-Apr-18	01-Jun-18 27-Mar-18 20-Mar-18 16-Mar-18 27-Mar-18 03-Apr-18 04-Apr-18 11-Apr-18	278 278 278 278 278 278 278 278 278		II. RW1:17:- Prepare:100% Design II. RW1:17:- Final Geotechnical Report II. RW1:17:- Roadway Geometry Check ♦ RW1:17:- Internal 60% Design Package II. RW1:17:- Independent Design Check II. RW1:17:- Gomment Resolution Meeting II. RW1:17:- Drawing Revisions (CADD)
W1.17.1120 W1.17.1130 W1.17.1150 W1.17.1160 W1.17.1190 W1.17.1200 W1.17.1230	RW1.17 - 100% Design RW1.17 - Prepare 100% Design RW1.17 - Final Geotechnical Report RW1.17 - Roadway Geometry Check RW1.17 - Internal 60% Design Package RW1.17 - Independent Design Check RW1.17 - Comment Resolution Meeting	57 10 5 3 0 5	57 10 5 3 0 5	14-Mar-18 14-Mar-18 14-Mar-18 14-Mar-18 28-Mar-18 04-Apr-18	01-Jun-18 27-Mar-18 20-Mar-18 16-Mar-18 27-Mar-18 03-Apr-18 04-Apr-18	278 278 278 278 278 278 278 278 278 278		II RW1:17:- Prepare :100% Design II RW1:17:- Final Geotechnical Report II RW1:17:- Roadway Geometry Check ♦ RW1:17:- Internal 60% Design Padkage II RW1:17:- Independent Design Check II RW1:17:- Gomment Resolution Meeting II RW1:17:- Comment Resolution Meeting II RW1:17:- Design Revisions
W1.17.1120 W1.17.1130 W1.17.1150 W1.17.1160 W1.17.1190 W1.17.1200 W1.17.1230 W1.17.1330	RW1.17 - 100% Design RW1.17 - Prepare 100% Design RW1.17 - Final Geotechnical Report RW1.17 - Roadway Geometry Check RW1.17 - Internal 60% Design Package RW1.17 - Independent Design Check RW1.17 - Comment Resolution Meeting RW1.17 - Drawing Revisions (CADD)	57 10 5 3 0 5 1	57 10 5 3 0 5 1	14-Mar-18 14-Mar-18 14-Mar-18 14-Mar-18 28-Mar-18 04-Apr-18 09-Apr-18	01-Jun-18 27-Mar-18 20-Mar-18 16-Mar-18 27-Mar-18 03-Apr-18 04-Apr-18 11-Apr-18	278 278 278 278 278 278 278 278 278		II. RW1:17: - Prepare:100% Design II. RW1:17: Final Geotechnical Report II. RW1:17: Roadway Geometry Check ♦ RW1:17: Internal 60% Design Package II. RW1:17: Independent Design Check II. RW1:17: Gomment Resolution Meeting II. RW1:17: Drawing Revisions (CADD)
W1.17.1120 W1.17.1130 W1.17.1150 W1.17.1160 W1.17.1190 W1.17.1200 W1.17.1330 W1.17.1340 W1.17.1360	RW1.17 - 100% Design RW1.17 - Prepare 100% Design RW1.17 - Final Geotechnical Report RW1.17 - Roadway Geometry Check RW1.17 - Internal 60% Design Package RW1.17 - Independent Design Check RW1.17 - Comment Resolution Meeting RW1.17 - Drawing Revisions (CADD) RW1.17 - Design Revisions RW1.17 - Special Provisions	57 10 5 3 0 5 1 3 3	57 10 5 3 0 5 1 3 3	14-Mar-18 14-Mar-18 14-Mar-18 14-Mar-18 28-Mar-18 04-Apr-18 09-Apr-18 10-Apr-18	01-Jun-18 27-Mar-18 20-Mar-18 16-Mar-18 27-Mar-18 03-Apr-18 04-Apr-18 11-Apr-18 11-Apr-18	278 278 278 278 278 278 278 278 278 278		II. RW1:17:- Prepare:100% Design II. RW1:17:- Final Geotechnical Report II. RW1:17:- Roadway Geometry Check ♦ RW1:17:- Internal 60% Design Package II. RW1:17:- Independent Design Check II. RW1:17:- Independent Design Check II. RW1:17:- Comment; Resolution Meeting II. RW1:17:- Drawing Revisions (CADD) II. RW1:17:- Design Revisions II. RW1:17:- Special Provisions
W1.17.1120 W1.17.1130 W1.17.1150 W1.17.1160 W1.17.1190 W1.17.1200 W1.17.1230 W1.17.1330 W1.17.1340 W1.17.1360 W1.17.1370	RW1.17 - 100% Design RW1.17 - Prepare 100% Design RW1.17 - Final Geotechnical Report RW1.17 - Roadway Geometry Check RW1.17 - Internal 60% Design Package RW1.17 - Independent Design Check RW1.17 - Comment Resolution Meeting RW1.17 - Drawing Revisions (CADD) RW1.17 - Design Revisions RW1.17 - Special Provisions RW1.17 - 100% Plan Package	57 10 5 3 0 5 1 3 3 2 5	57 10 5 3 0 5 1 3 3 2	14-Mar-18 14-Mar-18 14-Mar-18 14-Mar-18 28-Mar-18 04-Apr-18 09-Apr-18 10-Apr-18 12-Apr-18	01-Jun-18 27-Mar-18 20-Mar-18 16-Mar-18 27-Mar-18 03-Apr-18 04-Apr-18 11-Apr-18 11-Apr-18 11-Apr-18	278 278 278 278 278 278 278 278 278 278		II. RW1:17:- Prepare:100% Design II. RW1:17:- Final Geotechnical Report II. RW1:17:- Roadway Geometry Check
W1.17.1120 W1.17.1130 W1.17.1150 W1.17.1160 W1.17.1190 W1.17.1200 W1.17.1330 W1.17.1340 W1.17.1360 W1.17.1370 W1.17.1380	RW1.17 - 100% Design RW1.17 - Prepare 100% Design RW1.17 - Final Geotechnical Report RW1.17 - Roadway Geometry Check RW1.17 - Internal 60% Design Package RW1.17 - Independent Design Check RW1.17 - Comment Resolution Meeting RW1.17 - Drawing Revisions (CADD) RW1.17 - Design Revisions RW1.17 - Special Provisions RW1.17 - 100% Plan Package RW1.17 - QC / CJV / Interdiscipline	57 10 5 3 0 5 1 3 3 2 5 5	57 10 5 3 0 5 1 3 3 2 5	14-Mar-18 14-Mar-18 14-Mar-18 14-Mar-18 28-Mar-18 04-Apr-18 09-Apr-18 10-Apr-18 12-Apr-18 19-Apr-18	01-Jun-18 27-Mar-18 20-Mar-18 16-Mar-18 27-Mar-18 03-Apr-18 04-Apr-18 11-Apr-18 11-Apr-18 11-Apr-18 18-Apr-18 25-Apr-18	278 278 278 278 278 278 278 278 278 278		II. RW1:17:- Prepare:100% Design II. RW1:17:- Final Geotechnical Report II. RW1:17:- Internal 60% Design Package II. RW1:17:- Internal 60% Design Package II. RW1:17:- Independent Design Check II. RW1:17:- Comment Resolution Meeting II. RW1:17:- Drawing Revisions (CADD) II. RW1:17:- Design Revisions II. RW1:17:- Special Provisions III. RW1:17:- 100% Plan Package III. RW1:17:- QC / QJ / Interdiscipline
W1.17.1120 W1.17.1130 W1.17.1150 W1.17.1160 W1.17.1190 W1.17.1200 W1.17.1230 W1.17.1340 W1.17.1360 W1.17.1370 W1.17.1380 W1.17.1380 W1.17.1410	RW1.17 - 100% Design RW1.17 - Prepare 100% Design RW1.17 - Final Geotechnical Report RW1.17 - Roadway Geometry Check RW1.17 - Internal 60% Design Package RW1.17 - Independent Design Check RW1.17 - Comment Resolution Meeting RW1.17 - Drawing Revisions (CADD) RW1.17 - Design Revisions RW1.17 - Special Provisions RW1.17 - 100% Plan Package RW1.17 - QC / CJV / Interdiscipline RW1.17 - Final Design	57 10 5 3 0 5 1 3 3 2 5 5 5	57 10 5 3 0 5 1 3 2 5 5	14-Mar-18 14-Mar-18 14-Mar-18 14-Mar-18 28-Mar-18 04-Apr-18 09-Apr-18 10-Apr-18 12-Apr-18	01-Jun-18 27-Mar-18 20-Mar-18 16-Mar-18 27-Mar-18 03-Apr-18 04-Apr-18 11-Apr-18 11-Apr-18 11-Apr-18 18-Apr-18 25-Apr-18	278 278 278 278 278 278 278 278 278 278		II. RW1:17:- Prepare:100% Design II. RW1:17:- Final Geotechnical Report II. RW1:17:- Internal 60% Design Package II. RW1:17:- Internal 60% Design Package II. RW1:17:- Independent Design Check II. RW1:17:- Comment Resolution Meeting II. RW1:17:- Drawing Revisions (CADD) II. RW1:17:- Design Revisions II. RW1:17:- Special Provisions II. RW1:17:- 100% Plan Package II. RW1:17:- QC / QJV / Interdiscipline II. RW1:17:- Final Design
W1.17.1120 W1.17.1130 W1.17.1150 W1.17.1160 W1.17.1190 W1.17.1200 W1.17.1230 W1.17.1340 W1.17.1360 W1.17.1370 W1.17.1380 W1.17.1380 W1.17.1410 W1.17.1420	RW1.17 - 100% Design RW1.17 - Prepare 100% Design RW1.17 - Final Geotechnical Report RW1.17 - Roadway Geometry Check RW1.17 - Internal 60% Design Package RW1.17 - Independent Design Check RW1.17 - Comment Resolution Meeting RW1.17 - Drawing Revisions (CADD) RW1.17 - Design Revisions RW1.17 - Special Provisions RW1.17 - 100% Plan Package RW1.17 - QC / CJV / Interdiscipline RW1.17 - Final Design RW1.17 - Submit Final (100% Level) Plan Package to CJV	57 10 5 3 0 5 1 3 3 2 5 5 5 5	57 10 5 3 0 5 1 3 2 5 5 5	14-Mar-18 14-Mar-18 14-Mar-18 14-Mar-18 28-Mar-18 04-Apr-18 09-Apr-18 10-Apr-18 12-Apr-18 19-Apr-18	01-Jun-18 27-Mar-18 20-Mar-18 16-Mar-18 27-Mar-18 03-Apr-18 04-Apr-18 11-Apr-18 11-Apr-18 11-Apr-18 18-Apr-18 25-Apr-18 02-May-18	278 278 278 278 278 278 278 278 278 278		II. RW1:17:- Prepare:100% Design II. RW1:17:- Final Geotechnical Report II. RW1:17:- Roadway Geometry Check
W1.17.1120 W1.17.1130 W1.17.1150 W1.17.1160 W1.17.1190 W1.17.1200 W1.17.1230 W1.17.1340 W1.17.1360 W1.17.1370 W1.17.1380 W1.17.1380 W1.17.1410	RW1.17 - 100% Design RW1.17 - Prepare 100% Design RW1.17 - Final Geotechnical Report RW1.17 - Roadway Geometry Check RW1.17 - Internal 60% Design Package RW1.17 - Independent Design Check RW1.17 - Comment Resolution Meeting RW1.17 - Drawing Revisions (CADD) RW1.17 - Design Revisions RW1.17 - Special Provisions RW1.17 - 100% Plan Package RW1.17 - QC / CJV / Interdiscipline RW1.17 - Final Design	57 10 5 3 0 5 1 3 3 2 5 5 5	57 10 5 3 0 5 1 3 2 5 5	14-Mar-18 14-Mar-18 14-Mar-18 14-Mar-18 28-Mar-18 04-Apr-18 09-Apr-18 10-Apr-18 12-Apr-18 19-Apr-18	01-Jun-18 27-Mar-18 20-Mar-18 16-Mar-18 27-Mar-18 03-Apr-18 04-Apr-18 11-Apr-18 11-Apr-18 11-Apr-18 18-Apr-18 25-Apr-18	278 278 278 278 278 278 278 278 278 278		II. RW1:17:- Prepare:100% Design II. RW1:17:- Final Geotechnical Report II. RW1:17:- Roadway Geometry Check
W1.17.1120 W1.17.1130 W1.17.1150 W1.17.1160 W1.17.1190 W1.17.1200 W1.17.1230 W1.17.1340 W1.17.1360 W1.17.1370 W1.17.1380 W1.17.1380 W1.17.1410 W1.17.1420	RW1.17 - 100% Design RW1.17 - Prepare 100% Design RW1.17 - Final Geotechnical Report RW1.17 - Roadway Geometry Check RW1.17 - Internal 60% Design Package RW1.17 - Independent Design Check RW1.17 - Comment Resolution Meeting RW1.17 - Drawing Revisions (CADD) RW1.17 - Design Revisions RW1.17 - Special Provisions RW1.17 - 100% Plan Package RW1.17 - QC / CJV / Interdiscipline RW1.17 - Final Design RW1.17 - Submit Final (100% Level) Plan Package to CJV	57 10 5 3 0 5 1 3 3 2 5 5 5 5	57 10 5 3 0 5 1 3 2 5 5 5	14-Mar-18 14-Mar-18 14-Mar-18 14-Mar-18 28-Mar-18 04-Apr-18 09-Apr-18 10-Apr-18 12-Apr-18 19-Apr-18	01-Jun-18 27-Mar-18 20-Mar-18 16-Mar-18 27-Mar-18 03-Apr-18 04-Apr-18 11-Apr-18 11-Apr-18 11-Apr-18 18-Apr-18 25-Apr-18 02-May-18	278 278 278 278 278 278 278 278 278 278		II. RW1:17:- Prepare:100% Design II. RW1:17:- Final Geotechnical Report II. RW1:17:- Roadway Geometry Check
W1.17.1120 W1.17.1130 W1.17.1150 W1.17.1160 W1.17.1190 W1.17.1200 W1.17.1230 W1.17.1330 W1.17.1340 W1.17.1360 W1.17.1370 W1.17.1380 W1.17.1410 W1.17.1420 W1.17.1430	RW1.17 - 100% Design RW1.17 - Prepare 100% Design RW1.17 - Final Geotechnical Report RW1.17 - Roadway Geometry Check RW1.17 - Internal 60% Design Package RW1.17 - Independent Design Check RW1.17 - Comment Resolution Meeting RW1.17 - Drawing Revisions (CADD) RW1.17 - Design Revisions RW1.17 - Special Provisions RW1.17 - 100% Plan Package RW1.17 - QC / CJV / Interdiscipline RW1.17 - Submit Final (100% Level) Plan Package to CJV RW1.17 - CJV Document Processing	57 10 5 3 0 5 1 3 3 2 5 5 5 5 5	57 10 5 3 0 5 1 3 3 2 5 5 5 5	14-Mar-18 14-Mar-18 14-Mar-18 14-Mar-18 28-Mar-18 04-Apr-18 09-Apr-18 10-Apr-18 12-Apr-18 19-Apr-18	01-Jun-18 27-Mar-18 20-Mar-18 16-Mar-18 27-Mar-18 03-Apr-18 11-Apr-18 11-Apr-18 11-Apr-18 11-Apr-18 125-Apr-18 02-May-18 02-May-18 09-May-18	278 278 278 278 278 278 278 278 278 278		II. RW1:17:- Prepare:100% Design II. RW1:17:- Final Geotechnical Report II. RW1:17:- Roadway Geometry Check
W1.17.1120 W1.17.1130 W1.17.1150 W1.17.1160 W1.17.1190 W1.17.1200 W1.17.1230 W1.17.1330 W1.17.1340 W1.17.1360 W1.17.1370 W1.17.1380 W1.17.1410 W1.17.1420 W1.17.1430	RW1.17 - 100% Design RW1.17 - Prepare 100% Design RW1.17 - Final Geotechnical Report RW1.17 - Roadway Geometry Check RW1.17 - Internal 60% Design Package RW1.17 - Independent Design Check RW1.17 - Comment Resolution Meeting RW1.17 - Drawing Revisions (CADD) RW1.17 - Design Revisions RW1.17 - Special Provisions RW1.17 - 100% Plan Package RW1.17 - QC / CJV / Interdiscipline RW1.17 - Submit Final (100% Level) Plan Package to CJV RW1.17 - CJV Document Processing	57 10 5 3 0 5 1 3 3 2 5 5 5 5 0 5	57 10 5 3 0 5 1 3 3 2 5 5 5 5	14-Mar-18 14-Mar-18 14-Mar-18 14-Mar-18 28-Mar-18 04-Apr-18 09-Apr-18 10-Apr-18 12-Apr-18 12-Apr-18 26-Apr-18	01-Jun-18 27-Mar-18 20-Mar-18 16-Mar-18 27-Mar-18 03-Apr-18 11-Apr-18 11-Apr-18 11-Apr-18 125-Apr-18 02-May-18 09-May-18	278 278 278 278 278 278 278 278 278 278		II. RW1:17:- Prepare:100% Design II. RW1:17:- Final Geotechnical Report II. RW1:17:- Roadway Geometry Check
W1.17.1120 W1.17.1130 W1.17.1150 W1.17.1160 W1.17.1190 W1.17.1200 W1.17.1230 W1.17.1330 W1.17.1340 W1.17.1360 W1.17.1370 W1.17.1380 W1.17.1410 W1.17.1410 W1.17.1420 W1.17.1440 W1.17.1440	RW1.17 - 100% Design RW1.17 - Prepare 100% Design RW1.17 - Final Geotechnical Report RW1.17 - Roadway Geometry Check RW1.17 - Internal 60% Design Package RW1.17 - Independent Design Check RW1.17 - Comment Resolution Meeting RW1.17 - Drawing Revisions (CADD) RW1.17 - Design Revisions RW1.17 - Special Provisions RW1.17 - Special Provisions RW1.17 - 100% Plan Package RW1.17 - QC / CJV / Interdiscipline RW1.17 - Final Design RW1.17 - Submit Final (100% Level) Plan Package to CJV RW1.17 - CJV Document Processing RW1.17 - Submit Final (100% Level) Plan Package to CDOT	57 10 5 3 0 5 1 3 3 2 5 5 5 5 5	57 10 5 3 0 5 1 3 2 5 5 5 0 5 0 5	14-Mar-18 14-Mar-18 14-Mar-18 14-Mar-18 28-Mar-18 04-Apr-18 09-Apr-18 10-Apr-18 12-Apr-18 12-Apr-18 26-Apr-18	01-Jun-18 27-Mar-18 20-Mar-18 16-Mar-18 27-Mar-18 03-Apr-18 04-Apr-18 11-Apr-18 11-Apr-18 11-Apr-18 25-Apr-18 02-May-18 09-May-18 09-May-18	278 278 278 278 278 278 278 278 278 278		II. RW1.17: - Prepare;100% Design II. RW1.17: Final Geotechnical Report II. RW1.17: Roadway Geometry Check II. RW1.17: Internal 60% Design Package II. RW1.17: Independent Design Check II. RW1.17: CDOT: Review - 100% II. RW1.17: Design Revisions (CADD) II. RW1.17: Design Revisions II. RW1.17: Special Provisions II. RW1.17: Special Provisions II. RW1.17: GC / CJY / Interdiscipline II. RW1.17: Submit Final (100% Level) Plan Package to CJV II. RW1.17: Submit Final (100% Level) Plan Package; to CDOT II. RW1.17: CDOT: Review - 100%
W1.17.1120 W1.17.1130 W1.17.1150 W1.17.1160 W1.17.1190 W1.17.1200 W1.17.1230 W1.17.1330 W1.17.1340 W1.17.1360 W1.17.1380 W1.17.1380 W1.17.1410 W1.17.1420 W1.17.1420 W1.17.1440 W1.17.1440 W1.17.1440	RW1.17 - 100% Design RW1.17 - Prepare 100% Design RW1.17 - Final Geotechnical Report RW1.17 - Roadway Geometry Check RW1.17 - Internal 60% Design Package RW1.17 - Independent Design Check RW1.17 - Comment Resolution Meeting RW1.17 - Drawing Revisions (CADD) RW1.17 - Design Revisions RW1.17 - Special Provisions RW1.17 - Special Provisions RW1.17 - 100% Plan Package RW1.17 - GJ / GJV / Interdiscipline RW1.17 - Submit Final (100% Level) Plan Package to CJV RW1.17 - CJV Document Processing RW1.17 - Submit Final (100% Level) Plan Package to CDOT RW1.17 - CDOT Review - 100% RW1.17 - Comment Resolution Meeting (Mandatory)	57 10 5 3 0 5 1 3 3 2 5 5 5 5 0 5 0 1 1 3 0 2 5 5 0 0 5 0 0 0 0 0 0 0 0 0 0 0 0 0	57 10 5 3 0 5 1 3 2 5 5 5 0 5 0 5	14-Mar-18 14-Mar-18 14-Mar-18 14-Mar-18 28-Mar-18 09-Apr-18 09-Apr-18 10-Apr-18 12-Apr-18 12-Apr-18 19-Apr-18 10-May-18 01-Jun-18	01-Jun-18 27-Mar-18 20-Mar-18 16-Mar-18 27-Mar-18 03-Apr-18 11-Apr-18 11-Apr-18 11-Apr-18 25-Apr-18 02-May-18 02-May-18 09-May-18 09-May-18	278 278 278 278 278 278 278 278 278 278		II. RW1:17 - Prepare:100% Design II. RW1:17 - Final Geotechnical Report II. RW1:17 - Roadway Geometry Check II. RW1:17 - Internal 60% Design Package II. RW1.17 - Internal 60% Design Check II. RW1.17 - Gomment Resolution Meeting II. RW1.17 - Drawing Revisions (CADD) II. RW1.17 - Design Revisions II. RW1:17 - Special Provisions II. RW1:17 - 100% Plan Package II. RW1:17 - Id0% Plan Package II. RW1:17 - Id0% Plan Package II. RW1:17 - Submit Final (100% Level) Plan Package to CJV II. RW1:17 - Submit Final (100% Level) Plan Package:to CDOT
W1.17.1120 W1.17.1130 W1.17.1150 W1.17.1160 W1.17.1190 W1.17.1200 W1.17.1230 W1.17.1330 W1.17.1340 W1.17.1360 W1.17.1370 W1.17.1380 W1.17.1410 W1.17.1420 W1.17.1420 W1.17.1440 W1.17.1440 W1.17.1450 W1.17.1480 RW1.17-UPRR South	RW1.17 - 100% Design RW1.17 - Prepare 100% Design RW1.17 - Final Geotechnical Report RW1.17 - Roadway Geometry Check RW1.17 - Internal 60% Design Package RW1.17 - Independent Design Check RW1.17 - Comment Resolution Meeting RW1.17 - Drawing Revisions (CADD) RW1.17 - Drawing Revisions RW1.17 - Special Provisions RW1.17 - Special Provisions RW1.17 - 100% Plan Package RW1.17 - QC / CJV / Interdiscipline RW1.17 - Submit Final (100% Level) Plan Package to CJV RW1.17 - CJV Document Processing RW1.17 - Submit Final (100% Level) Plan Package to CDOT RW1.17 - CDOT Review - 100% RW1.17 - Comment Resolution Meeting (Mandatory) east Side Wing Wall - Release for Construction (RFC)	57 10 5 3 0 5 1 3 3 2 5 5 5 5 0 5 0 1 1 3 2 5 5 0 5 1 1 1 1 1 1 1 1 1 1 1 1 1 1 1 1	57 10 5 3 0 5 1 3 2 5 5 5 0 5 0 5 1 7 7 7 8 9 9 9 9 9 9 9 9 9 9 9 9 9 9 9 9	14-Mar-18 14-Mar-18 14-Mar-18 14-Mar-18 28-Mar-18 09-Apr-18 09-Apr-18 10-Apr-18 12-Apr-18 12-Apr-18 19-Apr-18 26-Apr-18 03-May-18 10-May-18 01-Jun-18 25-May-18	01-Jun-18 27-Mar-18 20-Mar-18 16-Mar-18 27-Mar-18 03-Apr-18 11-Apr-18 11-Apr-18 11-Apr-18 125-Apr-18 02-May-18 02-May-18 09-May-18 09-May-18 09-May-18 01-Jun-18 03-Aug-18	278 278 278 278 278 278 278 278 278 278		RW1:17 - Prepare:100% Design RW1:17 - Final Geotechnical Report RW1:17 - Roadway Geometry Check RW1:17 - Internal 60% Design Package RW1:17 - Independent Design Check RW1:17 - Independent Design Check RW1:17 - Comment:Resolution Meeting RW1:17 - Drawing Revisions (CADD) RW1:17 - Design Revisions RW1:17 - Special Provisions RW1:17 - Special Provisions RW1:17 - 100% Plan Package RW1:17 - GO/:CJV / Interdiscipline RW1:17 - Special Provisions RW1:17 - Special Review - 100% Level) Plan Package to CDOT RW1:17 - CDOT:Review - 100% Level) Plan Package to CDOT RW1:17 - CDOT:Review - 100% Level) Plan Package to CDOT
W1.17.1120 W1.17.1130 W1.17.1150 W1.17.1160 W1.17.1190 W1.17.1230 W1.17.1330 W1.17.1340 W1.17.1360 W1.17.1360 W1.17.1370 W1.17.1380 W1.17.1410 W1.17.1420 W1.17.1420 W1.17.1420 W1.17.1440 W1.17.1440 W1.17.1440 W1.17.1450 W1.17.1480 W1.17.1480 W1.17.1460	RW1.17 - 100% Design RW1.17 - Prepare 100% Design RW1.17 - Final Geotechnical Report RW1.17 - Roadway Geometry Check RW1.17 - Internal 60% Design Package RW1.17 - Independent Design Check RW1.17 - Comment Resolution Meeting RW1.17 - Drawing Revisions (CADD) RW1.17 - Design Revisions RW1.17 - Special Provisions RW1.17 - Special Provisions RW1.17 - 100% Plan Package RW1.17 - QC / CJV / Interdiscipline RW1.17 - Final Design RW1.17 - Submit Final (100% Level) Plan Package to CJV RW1.17 - CJV Document Processing RW1.17 - Submit Final (100% Level) Plan Package to CDOT RW1.17 - CDOT Review - 100% RW1.17 - Comment Resolution Meeting (Mandatory) east Side Wing Wall - Release for Construction (RFC)	57 10 5 3 0 5 1 3 3 2 5 5 5 5 0 5 0 1 1 3 49 49	57 10 5 3 0 5 1 3 3 2 5 5 0 5 0 5 0 5 1 3 0 5 7 0 5 0 0 0 0 0 0 0 0 0 0 0 0 0 0 0	14-Mar-18 14-Mar-18 14-Mar-18 14-Mar-18 28-Mar-18 09-Apr-18 09-Apr-18 10-Apr-18 12-Apr-18 12-Apr-18 19-Apr-18 26-Apr-18 03-May-18 10-May-18 25-May-18	01-Jun-18 27-Mar-18 20-Mar-18 16-Mar-18 27-Mar-18 03-Apr-18 04-Apr-18 11-Apr-18 11-Apr-18 125-Apr-18 02-May-18 09-May-18 09-May-18 01-Jun-18 03-Aug-18 03-Aug-18	278 278 278 278 278 278 278 278		RW1.17 - Prepare 109% Design RW1.17 - Final Geotechnical Report RW1.17 - Roadway Geometry Check RW1.17 - Internal 60% Design Package RW1.17 - Independent Design Check RW1.17 - Independent Design Check RW1.17 - Comment Resolution Meeting RW1.17 - Design Revisions (CADD) RW1.17 - Design Revisions RW1.17 - Special Provisions RW1.17 - Special Provisions RW1.17 - 100% Plan Package RW1.17 - QC / CJV / Interdiscipline RW1.17 - Submit Final (100% Level) Plan Package to CJV RW1.17 - Submit Final (100% Level) Plan Package to CDOT RW1.17 - CDOT Review - 100% RW1.17 - Comment Resolution Meeting (Mandatory) RW1.17 - Comment Resolution Meeting (Mandatory)
W1.17.1120 W1.17.1130 W1.17.1150 W1.17.1160 W1.17.1190 W1.17.1200 W1.17.1230 W1.17.1330 W1.17.1340 W1.17.1360 W1.17.1370 W1.17.1380 W1.17.1410 W1.17.1420 W1.17.1420 W1.17.1440 W1.17.1440 W1.17.1450 W1.17.1480 RW1.17-UPRR South	RW1.17 - 100% Design RW1.17 - Prepare 100% Design RW1.17 - Final Geotechnical Report RW1.17 - Roadway Geometry Check RW1.17 - Internal 60% Design Package RW1.17 - Independent Design Check RW1.17 - Comment Resolution Meeting RW1.17 - Drawing Revisions (CADD) RW1.17 - Drawing Revisions RW1.17 - Special Provisions RW1.17 - Special Provisions RW1.17 - 100% Plan Package RW1.17 - QC / CJV / Interdiscipline RW1.17 - Submit Final (100% Level) Plan Package to CJV RW1.17 - CJV Document Processing RW1.17 - Submit Final (100% Level) Plan Package to CDOT RW1.17 - CDOT Review - 100% RW1.17 - Comment Resolution Meeting (Mandatory) east Side Wing Wall - Release for Construction (RFC)	57 10 5 3 0 5 1 3 3 2 5 5 5 5 0 5 0 1 1 3 2 5 5 0 5 1 1 1 1 1 1 1 1 1 1 1 1 1 1 1 1	57 10 5 3 0 5 1 3 2 5 5 5 0 5 0 5 1 7 7 7 8 9 9 9 9 9 9 9 9 9 9 9 9 9 9 9 9	14-Mar-18 14-Mar-18 14-Mar-18 14-Mar-18 28-Mar-18 09-Apr-18 09-Apr-18 10-Apr-18 12-Apr-18 12-Apr-18 19-Apr-18 26-Apr-18 03-May-18 10-May-18 01-Jun-18 25-May-18	01-Jun-18 27-Mar-18 20-Mar-18 16-Mar-18 27-Mar-18 03-Apr-18 04-Apr-18 11-Apr-18 11-Apr-18 125-Apr-18 02-May-18 09-May-18 09-May-18 01-Jun-18 03-Aug-18 03-Aug-18 08-Jun-18	278 278 278 278 278 278 278 278 278 278		RW1.17 - Prepare; 100% Design RW1.17 - Final Geotechnical Report RW1.17 - Roadway Geometry Check RW1.17 - Internal 60% Design Package RW1.17 - Independent Design Check RW1.17 - Gomment Resolution Meeting RW1.17 - Design Revisions (CADD) RW1.17 - Design Revisions RW1.17 - Special Provisions RW1.17 - Special Provisions RW1.17 - Id0% Plan Package RW1.17 - GC/CJV / Interdiscipline RW1.17 - Submit Final (100% Level) Plan Package to; CJV RW1.17 - Submit Final (100% Level) Plan Package to CDV RW1.17 - Submit Final (100% Level) Plan Package to CDOT RW1.17 - CDOT; Review - 100% RW1.17 - Gomment Resolution Meeting (Mandatory) RW1.17 - Release for Construction (RFC) RW1.17 - Design/Drawings Revisions RW1.17 - Design/Drawings Revisions RW1.17 - Design/Drawings Revisions RW1.17 - Design/Drawings Revisions
W1.17.1120 W1.17.1130 W1.17.1150 W1.17.1160 W1.17.1190 W1.17.1230 W1.17.1330 W1.17.1340 W1.17.1360 W1.17.1360 W1.17.1370 W1.17.1380 W1.17.1410 W1.17.1420 W1.17.1420 W1.17.1420 W1.17.1440 W1.17.1440 W1.17.1440 W1.17.1450 W1.17.1480 W1.17.1480 W1.17.1460	RW1.17 - 100% Design RW1.17 - Prepare 100% Design RW1.17 - Final Geotechnical Report RW1.17 - Roadway Geometry Check RW1.17 - Internal 60% Design Package RW1.17 - Independent Design Check RW1.17 - Comment Resolution Meeting RW1.17 - Drawing Revisions (CADD) RW1.17 - Design Revisions RW1.17 - Special Provisions RW1.17 - Special Provisions RW1.17 - 100% Plan Package RW1.17 - QC / CJV / Interdiscipline RW1.17 - Final Design RW1.17 - Submit Final (100% Level) Plan Package to CJV RW1.17 - CJV Document Processing RW1.17 - Submit Final (100% Level) Plan Package to CDOT RW1.17 - CDOT Review - 100% RW1.17 - Comment Resolution Meeting (Mandatory) east Side Wing Wall - Release for Construction (RFC)	57 10 5 3 0 5 1 3 3 2 5 5 5 5 0 5 0 1 1 3 49 49	57 10 5 3 0 5 1 3 3 2 5 5 0 5 0 5 0 5 1 3 0 5 7 0 5 0 0 0 0 0 0 0 0 0 0 0 0 0 0 0	14-Mar-18 14-Mar-18 14-Mar-18 14-Mar-18 28-Mar-18 09-Apr-18 09-Apr-18 10-Apr-18 12-Apr-18 19-Apr-18 26-Apr-18 03-May-18 10-May-18 01-Jun-18 25-May-18	01-Jun-18 27-Mar-18 20-Mar-18 16-Mar-18 27-Mar-18 03-Apr-18 04-Apr-18 11-Apr-18 11-Apr-18 125-Apr-18 02-May-18 09-May-18 09-May-18 01-Jun-18 03-Aug-18 03-Aug-18	278 278 278 278 278 278 278 278		RW1.17 - Prepare 100% Design RW1.17 - Final Geotechnical Report RW1.17 - Roadway Geometry Check RW1.17 - Internal 60% Design Package RW1.17 - Independent Design Check RW1.17 - Independent Design Check RW1.17 - Comment Resolution Meeting RW1.17 - Drawing Revisions (CADD) RW1.17 - Design Revisions RW1.17 - Special Provisions RW1.17 - Special Provisions RW1.17 - 100% Plan Package RW1.17 - QC / CJV / Interdiscipline RW1.17 - Final Design RW1.17 - Submit Final (100% Level) Plan Package to CJV RW1.17 - Submit Final (100% Level) Plan Package to CDOT RW1.17 - CDOT Review - 100% RW1.17 - Comment Resolution Meeting (Mandatory)
W1.17.1120 W1.17.1130 W1.17.1150 W1.17.1160 W1.17.1190 W1.17.1200 W1.17.1230 W1.17.1330 W1.17.1340 W1.17.1360 W1.17.1370 W1.17.1380 W1.17.1410 W1.17.1420 W1.17.1420 W1.17.1440 W1.17.1440 W1.17.1440 W1.17.1460 W1.17.1470 W1.17.1490	RW1.17 - 100% Design RW1.17 - Prepare 100% Design RW1.17 - Final Geotechnical Report RW1.17 - Roadway Geometry Check RW1.17 - Internal 60% Design Package RW1.17 - Independent Design Check RW1.17 - Comment Resolution Meeting RW1.17 - Drawing Revisions (CADD) RW1.17 - Design Revisions RW1.17 - Special Provisions RW1.17 - 100% Plan Package RW1.17 - QC / CJV / Interdiscipline RW1.17 - Final Design RW1.17 - Submit Final (100% Level) Plan Package to CJV RW1.17 - CJV Document Processing RW1.17 - Submit Final (100% Level) Plan Package to CDOT RW1.17 - CDOT Review - 100% RW1.17 - Comment Resolution Meeting (Mandatory) east Side Wing Wall - Release for Construction (RFC) RW1.17 - Design/Drawings Revisions RW1.17 - Update Special Provisions	57 10 5 3 0 5 1 3 3 2 5 5 5 0 5 0 5 1 1 3 49 49 10 5	57 10 5 3 0 5 1 3 2 5 5 5 0 5 0 5 1 1 3 49 49 10 5	14-Mar-18 14-Mar-18 14-Mar-18 14-Mar-18 28-Mar-18 09-Apr-18 09-Apr-18 10-Apr-18 12-Apr-18 12-Apr-18 19-Apr-18 26-Apr-18 03-May-18 01-Jun-18 25-May-18 25-May-18 25-May-18 04-Jun-18	01-Jun-18 27-Mar-18 20-Mar-18 16-Mar-18 27-Mar-18 03-Apr-18 04-Apr-18 11-Apr-18 11-Apr-18 125-Apr-18 02-May-18 09-May-18 09-May-18 01-Jun-18 03-Aug-18 08-Jun-18 08-Jun-18	278 278 278 278 278 278 278 278 278 278		RW1:17: - Prepare;100% Design RW1:17: - Final Geotechnical Report RW1:17: - Roadway Geometry Check RW1:17: - Internal 60% Design Package RW1:17: - Internal 60% Design Package RW1:17: - Independent Design Check RW1:17: - Gomment Resolution Meeting RW1:17: - Design Revisions (CADD) RW1:17: - Design Revisions RW1:17: - Special Provisions RW1:17: - Special Provisions RW1:17: - Special Provisions RW1:17: - Took Plan Package RW1:17: - Submit Final (100% Level) Plan Package to CJV RW1:17: - Submit Final (100% Level) Plan Package to CDV RW1:17: - Submit Final (100% Level) Plan Package to CDOT RW1:17: - CDOT: Review - 100% RW1:17: - CDOT: Review - 100% RW1:17: - Release for Construction (RFC) RW1:17: Design/Drawings Revisions RW1:17: Update Special Provisions
W1.17.1120 W1.17.1130 W1.17.1150 W1.17.1160 W1.17.1190 W1.17.1200 W1.17.1230 W1.17.1330 W1.17.1340 W1.17.1360 W1.17.1370 W1.17.1370 W1.17.1410 W1.17.1420 W1.17.1420 W1.17.1440 W1.17.1440 W1.17.1450 W1.17.1460 W1.17.1470 W1.17.1490 W1.17.1490 W1.17.1500	RW1.17 - 100% Design RW1.17 - Prepare 100% Design RW1.17 - Final Geotechnical Report RW1.17 - Roadway Geometry Check RW1.17 - Internal 60% Design Package RW1.17 - Independent Design Check RW1.17 - Comment Resolution Meeting RW1.17 - Drawing Revisions (CADD) RW1.17 - Design Revisions RW1.17 - Special Provisions RW1.17 - 100% Plan Package RW1.17 - 100% Plan Package RW1.17 - QC / CJV / Interdiscipline RW1.17 - Final Design RW1.17 - Submit Final (100% Level) Plan Package to CJV RW1.17 - CJV Document Processing RW1.17 - Submit Final (100% Level) Plan Package to CDOT RW1.17 - CDOT Review - 100% RW1.17 - Comment Resolution Meeting (Mandatory) east Side Wing Wall - Release for Construction (RFC) RW1.17 - Design/Drawings Revisions RW1.17 - Update Special Provisions RW1.17 - RFC Documents	57 10 5 3 0 5 1 3 3 2 5 5 0 5 0 15 1 49 49 10 5 3	57 10 5 3 0 5 1 3 2 5 5 0 5 0 5 0 5 1 49 49 10 5 3	14-Mar-18 14-Mar-18 14-Mar-18 14-Mar-18 28-Mar-18 09-Apr-18 09-Apr-18 10-Apr-18 12-Apr-18 12-Apr-18 19-Apr-18 26-Apr-18 03-May-18 01-Jun-18 25-May-18 25-May-18 25-May-18 11-Jun-18	01-Jun-18 27-Mar-18 20-Mar-18 16-Mar-18 27-Mar-18 03-Apr-18 01-Apr-18 11-Apr-18 11-Apr-18 25-Apr-18 02-May-18 09-May-18 09-May-18 01-Jun-18 03-Aug-18 08-Jun-18 08-Jun-18 13-Jun-18	278 278 278 278 278 278 278 278 278 278		RW1.17 - Prepare;100% Design RW1.17 - Final Geotechnical Report RW1.17 - Final Geotechnical Report RW1.17 - Roadway Geometry Check RW1.17 - Independent Design Package RW1.17 - Independent Design Check RW1.17 - Comment; Resolution Meeting RW1.17 - Design Revisions (CADD) RW1.17 - Design Revisions RW1.17 - Special Provisions RW1.17 - Special Provisions RW1.17 - 100% Plan Package RW1.17 - Final Design RW1.17 - Submit Final (100% Level) Plan Package to;CJV RW1.17 - Submit Final (100% Level) Plan Package to;CJV RW1.17 - Submit Final (100% Level) Plan Package to;CDV RW1.17 - CDOT; Review 100% RW1.17 - CDOT; Review 100% RW1.17 - Design/Drawings Revisions RW1.17 - Design/Drawings Revisions RW1.17 - Update Special Provisions RW1.17 - RFC Documents
W1.17.1120 W1.17.1130 W1.17.1150 W1.17.1160 W1.17.1190 W1.17.1200 W1.17.1230 W1.17.1330 W1.17.1340 W1.17.1360 W1.17.1370 W1.17.1370 W1.17.1410 W1.17.1420 W1.17.1420 W1.17.1440 W1.17.1440 W1.17.1480 RW1.17.1460 W1.17.1470 W1.17.1490 W1.17.1500 W1.17.1510	RW1.17 - 100% Design RW1.17 - Prepare 100% Design RW1.17 - Final Geotechnical Report RW1.17 - Roadway Geometry Check RW1.17 - Internal 60% Design Package RW1.17 - Independent Design Check RW1.17 - Comment Resolution Meeting RW1.17 - Drawing Revisions (CADD) RW1.17 - Design Revisions RW1.17 - Special Provisions RW1.17 - 100% Plan Package RW1.17 - 100% Plan Package RW1.17 - G/ CJV / Interdiscipline RW1.17 - Submit Final (100% Level) Plan Package to CJV RW1.17 - CJV Document Processing RW1.17 - Submit Final (100% Level) Plan Package to CDOT RW1.17 - CDOT Review - 100% RW1.17 - Comment Resolution Meeting (Mandatory) east Side Wing Wall - Release for Construction (RFC) RW1.17 - Design/Drawings Revisions RW1.17 - RFC Documents RW1.17 - RFC Documents RW1.17 - RFC Documents	57 10 5 3 0 5 1 3 3 2 5 5 5 0 5 0 5 1 1 49 49 10 5 3 3 5	57 10 5 3 0 5 1 3 2 5 5 0 5 0 5 0 5 1 49 49 10 5 3 5	14-Mar-18 14-Mar-18 14-Mar-18 14-Mar-18 28-Mar-18 09-Apr-18 09-Apr-18 10-Apr-18 12-Apr-18 12-Apr-18 19-Apr-18 26-Apr-18 03-May-18 01-Jun-18 25-May-18 25-May-18 25-May-18 11-Jun-18 11-Jun-18	01-Jun-18 27-Mar-18 20-Mar-18 16-Mar-18 27-Mar-18 03-Apr-18 01-Apr-18 11-Apr-18 11-Apr-18 25-Apr-18 02-May-18 09-May-18 09-May-18 01-Jun-18 03-Aug-18 08-Jun-18 08-Jun-18 13-Jun-18 20-Jun-18	278 278 278 278 278 278 278 278 278 278		I RW1.17 - Prepare:10,0% Design I RW1.17 - Final Geotechnical Report I RW1.17 - Roadway Geometry Check NW1.17 - Internal 60% Design Package HW1.17 - Internal 60% Design Package HW1.17 - Independent Design Check HW1.17 - Gomment Resolution Meeting RW1.17 - Drawing Revisions (CADD) RW1.17 - Design Revisions RW1.17 - Special Provisions RW1.17 - 100% Plain Package RW1.17 - 100% Plain Package RW1.17 - Internal Design RW1.17 - Submit Final (100% Level) Plan Package to CJV RW1.17 - Submit Final (100% Level) Plan Package to CDV RW1.17 - Submit Final (100% Level) Plan Package to CDV RW1.17 - CDOT Review - 100% RW1.17 - CDOT Review - 100% RW1.17 - Design/Drawings Revisions RW1.17 - Design/Drawings Revisions RW1.17 - Typidate Special Provisions RW1.17 - Ref Decign/Drawings Revisions
W1.17.1120 W1.17.1130 W1.17.1150 W1.17.1160 W1.17.1190 W1.17.1200 W1.17.1230 W1.17.1330 W1.17.1340 W1.17.1360 W1.17.1370 W1.17.1370 W1.17.1410 W1.17.1420 W1.17.1420 W1.17.1440 W1.17.1440 W1.17.1450 W1.17.1460 W1.17.1470 W1.17.1490 W1.17.1510 W1.17.1510	RW1.17 - 100% Design RW1.17 - Prepare 100% Design RW1.17 - Final Geotechnical Report RW1.17 - Roadway Geometry Check RW1.17 - Internal 60% Design Package RW1.17 - Independent Design Check RW1.17 - Comment Resolution Meeting RW1.17 - Drawing Revisions (CADD) RW1.17 - Design Revisions RW1.17 - Special Provisions RW1.17 - Special Provisions RW1.17 - 100% Plan Package RW1.17 - QC / CJV / Interdiscipline RW1.17 - Final Design RW1.17 - Submit Final (100% Level) Plan Package to CJV RW1.17 - CJV Document Processing RW1.17 - Submit Final (100% Level) Plan Package to CDOT RW1.17 - CDOT Review - 100% RW1.17 - Comment Resolution Meeting (Mandatory) east Side Wing Wall - Release for Construction (RFC) RW1.17 - Design/Drawings Revisions RW1.17 - Update Special Provisions RW1.17 - RFC Documents RW1.17 - Finalize RFC Package	57 10 5 3 0 5 1 3 3 2 5 5 5 0 5 0 15 1 49 49 10 5 3 3 5 5 5 5 5 5 7	57 10 5 3 0 5 1 3 2 5 5 0 5 0 5 0 5 1 49 49 10 5 3 5 5	14-Mar-18 14-Mar-18 14-Mar-18 14-Mar-18 28-Mar-18 09-Apr-18 09-Apr-18 10-Apr-18 12-Apr-18 12-Apr-18 19-Apr-18 26-Apr-18 03-May-18 01-Jun-18 25-May-18 25-May-18 25-May-18 11-Jun-18	01-Jun-18 27-Mar-18 20-Mar-18 16-Mar-18 27-Mar-18 03-Apr-18 01-Apr-18 11-Apr-18 11-Apr-18 125-Apr-18 02-May-18 09-May-18 09-May-18 01-Jun-18 03-Aug-18 08-Jun-18 13-Jun-18 20-Jun-18 27-Jun-18	278 278 278 278 278 278 278 278 278 278		II RW1.17 - Prepare 100% Design II RW1.17 - Final Geotechnical Report II RW1.17 - Roadway Geometry Check → RW1.17 - Internal 60% Design Package II RW1.17 - Independent Design Check → RW1.17 - Independent Design Check → RW1.17 - Gomment Resolution Meeting II RW1.17 - Design Revisions (CADD) II RW1.17 - Design Revisions (CADD) II RW1.17 - Special Provisions II RW1.17 - Special Provisions II RW1.17 - 100% Plan Package II RW1.17 - OC./CJV / Interdiscipline II RW1.17 - Submit Final (100% Level) Plan Package to CJV II RW1.17 - Submit Final (100% Level) Plan Package to CDV II RW1.17 - Submit Final (100% Level) Plan Package to CDOT II RW1.17 - CDOT.Review - 100% II RW1.17 - CDOT.Review - 100% II RW1.17 - Design/Drawings Revisions II RW1.17 - Design/Drawings Revisions II RW1.17 - Design/Drawings Revisions II RW1.17 - Recomment Resolution (RFC) II RW1.17 - Recomment Resolution Revisions II RW1.17 - Recomment Resolut
W1.17.1120 W1.17.1130 W1.17.1150 W1.17.1160 W1.17.1190 W1.17.1200 W1.17.1230 W1.17.1330 W1.17.1340 W1.17.1360 W1.17.1370 W1.17.1370 W1.17.1410 W1.17.1420 W1.17.1420 W1.17.1440 W1.17.1440 W1.17.1450 W1.17.1460 W1.17.1470 W1.17.1490 W1.17.1510 W1.17.1550	RW1.17 - 100% Design RW1.17 - Prepare 100% Design RW1.17 - Final Geotechnical Report RW1.17 - Roadway Geometry Check RW1.17 - Internal 60% Design Package RW1.17 - Independent Design Check RW1.17 - Comment Resolution Meeting RW1.17 - Drawing Revisions (CADD) RW1.17 - Design Revisions RW1.17 - Special Provisions RW1.17 - 100% Plan Package RW1.17 - 100% Plan Package RW1.17 - G/ CJV / Interdiscipline RW1.17 - Submit Final (100% Level) Plan Package to CJV RW1.17 - CJV Document Processing RW1.17 - Submit Final (100% Level) Plan Package to CDOT RW1.17 - CDOT Review - 100% RW1.17 - Comment Resolution Meeting (Mandatory) east Side Wing Wall - Release for Construction (RFC) RW1.17 - Design/Drawings Revisions RW1.17 - RFC Documents RW1.17 - RFC Documents RW1.17 - RFC Documents	57 10 5 3 0 5 1 3 3 2 5 5 5 0 5 0 15 1 49 49 10 5 3 3 5 0 0 5 5 0 0 0 0 0 0 0 0 0 0 0	57 10 5 3 0 5 1 3 2 5 5 0 5 0 5 0 5 1 49 49 10 5 3 5	14-Mar-18 14-Mar-18 14-Mar-18 14-Mar-18 28-Mar-18 09-Apr-18 09-Apr-18 10-Apr-18 12-Apr-18 12-Apr-18 19-Apr-18 26-Apr-18 03-May-18 01-Jun-18 25-May-18 25-May-18 25-May-18 11-Jun-18 11-Jun-18	01-Jun-18 27-Mar-18 20-Mar-18 16-Mar-18 27-Mar-18 03-Apr-18 01-Apr-18 11-Apr-18 11-Apr-18 25-Apr-18 02-May-18 09-May-18 09-May-18 01-Jun-18 03-Aug-18 08-Jun-18 13-Jun-18 27-Jun-18 27-Jun-18	278 278 278 278 278 278 278 278 278 278		II RW1.17 - Prepare 100% Design II RW1.17 - Final Geotechnical Report II RW1.17 - Roadway Geometry Check FW1.17 - Internal 60% Design Package FW1.17 - Independent Design Check FW1.17 - Independent Design Check FW1.17 - Comment Resolution Meeting RW1.17 - Design Revisions (CADD) RW1.17 - Special Provisions RW1.17 - Special Provisions RW1.17 - Special Provisions RW1.17 - GOC/CJV / Interdiscipline RW1.17 - Final Design RW1.17 - Final Design RW1.17 - Submit Final (100% Level) Plan Package to CJV RW1.17 - Submit Final (100% Level) Plan Package to CDOT RW1.17 - CDOT Review - 100% RW1.17 - CDOTT Review - 100% RW1.17 - Comment Resolution Meeting (Mandatory) RW1.17 - Design/Drawings Revisions RW1.17 - Lypdate Special Provisions RW1.17 - Lypdate Special Provisions RW1.17 - Release for Construction (RFC) RW1.17 - Release FC Package RW1.17 - Release FC Package RW1.17 - Release FC Package
W1.17.1120 W1.17.1130 W1.17.1150 W1.17.1160 W1.17.1190 W1.17.1200 W1.17.1230 W1.17.1330 W1.17.1340 W1.17.1360 W1.17.1370 W1.17.1370 W1.17.1410 W1.17.1420 W1.17.1420 W1.17.1440 W1.17.1440 W1.17.1450 W1.17.1460 W1.17.1470 W1.17.1490 W1.17.1510 W1.17.1510	RW1.17 - 100% Design RW1.17 - Prepare 100% Design RW1.17 - Final Geotechnical Report RW1.17 - Roadway Geometry Check RW1.17 - Internal 60% Design Package RW1.17 - Independent Design Check RW1.17 - Comment Resolution Meeting RW1.17 - Drawing Revisions (CADD) RW1.17 - Design Revisions RW1.17 - Special Provisions RW1.17 - Special Provisions RW1.17 - 100% Plan Package RW1.17 - QC / CJV / Interdiscipline RW1.17 - Final Design RW1.17 - Submit Final (100% Level) Plan Package to CJV RW1.17 - CJV Document Processing RW1.17 - Submit Final (100% Level) Plan Package to CDOT RW1.17 - CDOT Review - 100% RW1.17 - Comment Resolution Meeting (Mandatory) east Side Wing Wall - Release for Construction (RFC) RW1.17 - Design/Drawings Revisions RW1.17 - Update Special Provisions RW1.17 - RFC Documents RW1.17 - Finalize RFC Package	57 10 5 3 0 5 1 3 3 2 5 5 5 0 5 0 15 1 49 49 10 5 3 3 5 5 5 5 5 5 7	57 10 5 3 0 5 1 3 2 5 5 0 5 0 5 0 5 1 49 49 10 5 3 5 5	14-Mar-18 14-Mar-18 14-Mar-18 14-Mar-18 28-Mar-18 09-Apr-18 09-Apr-18 10-Apr-18 12-Apr-18 12-Apr-18 19-Apr-18 26-Apr-18 03-May-18 01-Jun-18 25-May-18 25-May-18 25-May-18 11-Jun-18 11-Jun-18	01-Jun-18 27-Mar-18 20-Mar-18 16-Mar-18 27-Mar-18 03-Apr-18 01-Apr-18 11-Apr-18 11-Apr-18 125-Apr-18 02-May-18 09-May-18 09-May-18 01-Jun-18 03-Aug-18 08-Jun-18 13-Jun-18 20-Jun-18 27-Jun-18	278 278 278 278 278 278 278 278 278 278		II RW1.17 - Prepare 100% Design II RW1.17 - Final Geotechnical Report II RW1.17 - Roadway Geometry Check
W1.17.1120 W1.17.1130 W1.17.1150 W1.17.1160 W1.17.1190 W1.17.1200 W1.17.1230 W1.17.1330 W1.17.1340 W1.17.1360 W1.17.1370 W1.17.1370 W1.17.1410 W1.17.1420 W1.17.1420 W1.17.1440 W1.17.1440 W1.17.1450 W1.17.1460 W1.17.1470 W1.17.1490 W1.17.1510 W1.17.1550	RW1.17 - 100% Design RW1.17 - Prepare 100% Design RW1.17 - Final Geotechnical Report RW1.17 - Roadway Geometry Check RW1.17 - Internal 60% Design Package RW1.17 - Independent Design Check RW1.17 - Comment Resolution Meeting RW1.17 - Drawing Revisions (CADD) RW1.17 - Design Revisions RW1.17 - Special Provisions RW1.17 - Special Provisions RW1.17 - 100% Plan Package RW1.17 - GC / CJV / Interdiscipline RW1.17 - Final Design RW1.17 - Submit Final (100% Level) Plan Package to CJV RW1.17 - CJV Document Processing RW1.17 - Submit Final (100% Level) Plan Package to CDOT RW1.17 - CDOT Review - 100% RW1.17 - CDOT Review - 100% RW1.17 - Comment Resolution Meeting (Mandatory) east Side Wing Wall - Release for Construction (RFC) RW1.17 - Design/Drawings Revisions RW1.17 - Update Special Provisions RW1.17 - Release for Construction (RFC) RW1.17 - Release for Construction (RFC) RW1.17 - Release for Construction (RFC) RW1.17 - Release for Construction (RFC) RW1.17 - Release for Construction (RFC) RW1.17 - Release for Construction (RFC) RW1.17 - Release for Construction (RFC) Submittal to CJV	57 10 5 3 0 5 1 3 3 2 5 5 5 0 5 0 15 1 49 49 10 5 3 3 5 0 0 5 5 0 0 0 0 0 0 0 0 0 0 0	57 10 5 3 0 5 1 3 2 5 5 0 5 0 5 0 15 1 49 49 10 5 3 5 0	14-Mar-18 14-Mar-18 14-Mar-18 14-Mar-18 14-Mar-18 28-Mar-18 09-Apr-18 09-Apr-18 10-Apr-18 12-Apr-18 12-Apr-18 19-Apr-18 26-Apr-18 01-Jun-18 25-May-18 25-May-18 25-May-18 11-Jun-18 11-Jun-18 11-Jun-18 11-Jun-18	01-Jun-18 27-Mar-18 20-Mar-18 16-Mar-18 27-Mar-18 03-Apr-18 01-Apr-18 11-Apr-18 11-Apr-18 25-Apr-18 02-May-18 09-May-18 09-May-18 01-Jun-18 03-Aug-18 08-Jun-18 13-Jun-18 27-Jun-18 27-Jun-18	278 278 278 278 278 278 278 278 278 278		II RW1.17 - Prepare 100% Design II RW1.17 - Final Geotechnical Report II RW1.17 - Roadway Geometry Check FW1.17 - Internal 60% Design Package FW1.17 - Internal 60% Design Package FW1.17 - Independent Design Check FW1.17 - Independent Design Check FW1.17 - Comment Resolution Meeting FW1.17 - Design Revisions (CADD) FW1.17 - Special Provisions FW1.17 - Special Provisions FW1.17 - Special Provisions FW1.17 - GOC / CJV / Interdiscipline FW1.17 - Final Design FW1.17 - Submit Final (100% Level) Plan Package to CJV FW1.17 - Submit Final (100% Level) Plan Package to CDOT FW1.17 - CDOT Review - 100% FW1.17 - CDOT Review - 100% FW1.17 - Comment Resolution Meeting (Mandatory) FW1.17 - Design/Drawings Revisions FW1.17 - Design/Drawings Revisions FW1.17 - Independent FW1.17 - Independent FW1.17 - Independent FW1.17 - Felease for Construction (RFC) FW1.17 - Felease FFC Package FW1.17 - Felease FFC Package FW1.17 - Felease FFC Package
W1.17.1120 W1.17.1130 W1.17.1150 W1.17.1160 W1.17.1190 W1.17.1200 W1.17.1230 W1.17.1330 W1.17.1340 W1.17.1360 W1.17.1380 W1.17.1380 W1.17.1410 W1.17.1420 W1.17.1440 W1.17.1440 W1.17.1440 W1.17.1450 W1.17.1460 W1.17.1470 W1.17.1490 W1.17.1500 W1.17.1550 W1.17.1560	RW1.17 - 100% Design RW1.17 - Prepare 100% Design RW1.17 - Final Geotechnical Report RW1.17 - Roadway Geometry Check RW1.17 - Internal 60% Design Package RW1.17 - Independent Design Check RW1.17 - Independent Design Check RW1.17 - Design Revisions (CADD) RW1.17 - Design Revisions (CADD) RW1.17 - Design Revisions RW1.17 - Special Provisions RW1.17 - 100% Plan Package RW1.17 - 100% Plan Package RW1.17 - GUJV Interdiscipline RW1.17 - Submit Final (100% Level) Plan Package to CJV RW1.17 - Submit Final (100% Level) Plan Package to CDOT RW1.17 - Submit Final (100% Level) Plan Package to CDOT RW1.17 - CDOT Review - 100% RW1.17 - CDOT Review - 100% RW1.17 - Comment Resolution Meeting (Mandatory) east Side Wing Wall - Release for Construction (RFC) RW1.17 - Design/Drawings Revisions RW1.17 - Update Special Provisions RW1.17 - RFC Documents RW1.17 - RFC Documents RW1.17 - Release for Construction (RFC) Submittal to CJV RW1.17 - Release for Construction (RFC) Submittal to CJV RW1.17 - CJV Document Processing	57 10 5 3 0 5 1 3 3 2 5 5 5 0 15 1 49 49 10 5 3 5 5 0 5 0 5 5 0 0 5 0 0 0 0 0 0 0	57 10 5 3 0 5 1 3 2 5 5 5 0 5 0 15 1 49 49 10 5 3 5 0 5 0 5 0 5 0 0 0 0 0 0 0 0 0 0	14-Mar-18 14-Mar-18 14-Mar-18 14-Mar-18 14-Mar-18 28-Mar-18 09-Apr-18 09-Apr-18 10-Apr-18 12-Apr-18 12-Apr-18 19-Apr-18 26-Apr-18 01-Jun-18 25-May-18 25-May-18 25-May-18 25-May-18 21-Jun-18 11-Jun-18 11-Jun-18 12-Jun-18	01-Jun-18 27-Mar-18 20-Mar-18 16-Mar-18 27-Mar-18 03-Apr-18 01-Apr-18 11-Apr-18 11-Apr-18 25-Apr-18 02-May-18 09-May-18 09-May-18 01-Jun-18 03-Aug-18 08-Jun-18 13-Jun-18 27-Jun-18 27-Jun-18	278 278 278 278 278 278 278 278 278 278		II RW1.17 - Prepare i 0,0% Design II RW1.17 - Final Geotechnical Report I RW1.17 - Final Geotechnical Report I RW1.17 - Internal 60% Design Package I RW1.17 - Internal 60% Design Package I RW1.17 - Internal Resolution Meeting I RW1.17 - Comment Resolution Meeting I RW1.17 - Design Revisions (CADD) I RW1.17 - Design Revisions I RW1.17 - Special Provisions I RW1.17 - Special Provisions I RW1.17 - Internal Code I RW1.17 - Final Design I RW1.17 - Final Design I RW1.17 - Submit Final (100% Level) Plan Package to CJV I RW1.17 - Submit Final (100% Level) Plan Package to CDT I RW1.17 - Submit Final (100% Level) Plan Package to CDT I RW1.17 - CDOT Review = 100% I RW1.17 - CDOT Review = 100% I RW1.17 - Geomment Resolution Meeting (Mandatory) I RW1.17 - Design/Drawings Revisions I RW1.17 - Package for Construction (RFC) I RW1.17 - Refease for Construction (RFC)
W1.17.1120 W1.17.1130 W1.17.1150 W1.17.1160 W1.17.1190 W1.17.1200 W1.17.1230 W1.17.1330 W1.17.1340 W1.17.1360 W1.17.1380 W1.17.1380 W1.17.1410 W1.17.1420 W1.17.1420 W1.17.1440 W1.17.1440 W1.17.1450 W1.17.1460 W1.17.1470 W1.17.1500 W1.17.1500 W1.17.1500 W1.17.1560 W1.17.1560	RW1.17 - 100% Design RW1.17 - Prepare 100% Design RW1.17 - Final Geotechnical Report RW1.17 - Roadway Geometry Check RW1.17 - Internal 60% Design Package RW1.17 - Independent Design Check RW1.17 - Independent Design Check RW1.17 - Design Revisions (CADD) RW1.17 - Design Revisions (CADD) RW1.17 - Design Revisions RW1.17 - Special Provisions RW1.17 - 100% Plan Package RW1.17 - 100% Plan Package RW1.17 - GV / CJV / Interdiscipline RW1.17 - Submit Final (100% Level) Plan Package to CJV RW1.17 - Submit Final (100% Level) Plan Package to CDOT RW1.17 - Submit Final (100% Level) Plan Package to CDOT RW1.17 - CDOT Review - 100% RW1.17 - Comment Resolution Meeting (Mandatory) east Side Wing Wall - Release for Construction (RFC) RW1.17 - Design/Drawings Revisions RW1.17 - Update Special Provisions RW1.17 - Recomments RW1.17 - Release for Construction (RFC) RW1.17 - Release for Construction (RFC) RW1.17 - Release for Construction (RFC) RW1.17 - Release for Construction (RFC) RW1.17 - Release for Construction (RFC) RW1.17 - Release for Construction (RFC) RW1.17 - Release for Construction (RFC) Submittal to CJV RW1.17 - CJV Document Processing	57 10 5 3 0 5 1 3 3 2 5 5 5 0 15 1 49 49 10 5 3 5 5 0 5 0 5 5 0 0 5 0 0 0 0 0 0 0	57 10 5 3 0 5 1 3 2 5 5 5 0 5 0 15 1 49 49 10 5 3 5 5 0 5	14-Mar-18 14-Mar-18 14-Mar-18 14-Mar-18 14-Mar-18 28-Mar-18 09-Apr-18 09-Apr-18 10-Apr-18 12-Apr-18 12-Apr-18 19-Apr-18 26-Apr-18 01-Jun-18 25-May-18 25-May-18 25-May-18 25-May-18 21-Jun-18 11-Jun-18 11-Jun-18 12-Jun-18	01-Jun-18 27-Mar-18 20-Mar-18 16-Mar-18 27-Mar-18 03-Apr-18 01-Apr-18 11-Apr-18 11-Apr-18 25-Apr-18 02-May-18 09-May-18 09-May-18 01-Jun-18 03-Aug-18 08-Jun-18 13-Jun-18 27-Jun-18 27-Jun-18	278 278 278 278 278 278 278 278 278 278		II RW1.17 - Prepare 100% Design II RW1.17 - Final Geotechnical Report II RW1.17 - Roadway Geometry Check FRW1.17 - Internal 60% Design Package FRW1.17 - Independent Design Check FW1.17 - Independent Design Check FW1.17 - Comment Resolution Meeting FW1.17 - Design Revisions (CADD) FW1.17 - Special Provisions FW1.17 - Special Provisions FW1.17 - Special Provisions FW1.17 - GOC / CJV / Interdiscipline FW1.17 - Final Design FW1.17 - Final Design FW1.17 - Submit Final (100% Level) Plan Package to CJV FW1.17 - Submit Final (100% Level) Plan Package to CDOT FW1.17 - CDOT Review - 100% FW1.17 - CDOT Review - 100% FW1.17 - Comment Resolution Meeting (Mandatory) FW1.17 - Design/Drawings Revisions FW1.17 - Lypdate Special Provisions FW1.17 - Lypdate Special Provisions FW1.17 - IRFC Decuments FW1.17 - IRFC Decuments FW1.17 - Finalize FFC Package FW1.17 - Finalize FFC Package FW1.17 - Finalize FFC Package
W1.17.1120 W1.17.1130 W1.17.1150 W1.17.1160 W1.17.1190 W1.17.1230 W1.17.1230 W1.17.1330 W1.17.1340 W1.17.1360 W1.17.1370 W1.17.1380 W1.17.1410 W1.17.1420 W1.17.1420 W1.17.1420 W1.17.1440 W1.17.1440 W1.17.1450 W1.17.1460 W1.17.1470 W1.17.1490 W1.17.1500 W1.17.1500 W1.17.1560 emaining Level of Effort ctual Level of Effort	RW1.17 - 100% Design RW1.17 - Prepare 100% Design RW1.17 - Final Geotechnical Report RW1.17 - Final Geotechnical Report RW1.17 - Roadway Geometry Check RW1.17 - Internal 60% Design Package RW1.17 - Independent Design Check RW1.17 - Comment Resolution Meeting RW1.17 - Design Revisions (CADD) RW1.17 - Design Revisions RW1.17 - Special Provisions RW1.17 - 100% Plan Package RW1.17 - 100% Plan Package RW1.17 - Final Design RW1.17 - Submit Final (100% Level) Plan Package to CJV RW1.17 - CJV Document Processing RW1.17 - Submit Final (100% Level) Plan Package to CDOT RW1.17 - CDOT Review - 100% RW1.17 - Comment Resolution Meeting (Mandatory) east Side Wing Wall - Release for Construction (RFC) RW1.17 - Design/Drawings Revisions RW1.17 - Update Special Provisions RW1.17 - RFC Documents RW1.17 - Finalize RFC Package RW1.17 - Release for Construction (RFC) Submittal to CJV RW1.17 - CJV Document Processing RW1.17 - Release for Construction (RFC) Submittal to CJV RW1.17 - Release for Construction (RFC) Submittal to CJV RW1.17 - CJV Document Processing	57 10 5 3 0 5 1 3 3 2 5 5 5 0 5 0 15 1 49 49 10 5 3 3 5 5 0 5 0 5 0 0 0 0 0 0 0 0 0 0	57 10 5 3 0 5 1 3 3 2 5 5 0 5 0 15 1 49 49 10 5 3 5 0 5	14-Mar-18 14-Mar-18 14-Mar-18 14-Mar-18 14-Mar-18 28-Mar-18 09-Apr-18 09-Apr-18 10-Apr-18 12-Apr-18 26-Apr-18 03-May-18 01-Jun-18 25-May-18 25-May-18 25-May-18 25-May-18 24-Jun-18 11-Jun-18 14-Jun-18 24-Jun-18	01-Jun-18 27-Mar-18 20-Mar-18 16-Mar-18 27-Mar-18 03-Apr-18 01-Apr-18 11-Apr-18 11-Apr-18 25-Apr-18 02-May-18 09-May-18 09-May-18 01-Jun-18 03-Aug-18 08-Jun-18 13-Jun-18 27-Jun-18 27-Jun-18	278 278 278 278 278 278 278 278 278 278		□ RW1.17- Prepare 100% Design □ RW1.17- Final Geotechnical Report □ RW1.17- Independent Design Package □ RW1.17- Independent Design Check □ RW1.17- Independent Design Check □ RW1.17- Organiert Resolution Meeting □ RW1.17- Design Revisions (CADD) □ RW1.17- Design Revisions □ RW1.17- Special Provisions □ RW1.17- Special Provisions □ RW1.17- Special Provisions □ RW1.17- Special Provisions □ RW1.17- Independent Design □ RW1.17- Independent Provisions □ RW1.17- Independent Provisions □ RW1.17- Independent Provisions □ RW1.17- Submit Final (100% Level) Plan Package to CJV □ RW1.17- Submit Final (100% Level) Plan Package to CJV □ RW1.17- Submit Final (100% Level) Plan Package to CDOT □ RW1.17- Submit Final (100% Level) Plan Package to CDOT □ RW1.17- CODOT-Review - 100% □ RW1.17- Comment Resolution Meeting (Mandatory) □ RW1.17- Pelease for Construction (RFC) □ RW1.17- Design/Drawings Revisions □ RW1.17- Propate Special Provisions □ RW1.17- Finalize RFC Package □ RW1.17- Finalize RFC Package □ RW1.17- Finalize RFC Package □ RW1.17- Finalize RFC Package □ RW1.17- Finalize RFC Package □ RW1.17- Release for Construction (RFC) Submittal to CJV □ RW1.17- Release for Construction (RFC) Submittal to CJV
W1.17.1120 W1.17.1130 W1.17.1150 W1.17.1160 W1.17.1190 W1.17.1230 W1.17.1230 W1.17.1330 W1.17.1340 W1.17.1360 W1.17.1370 W1.17.1380 W1.17.1410 W1.17.1420 W1.17.1420 W1.17.1420 W1.17.1440 W1.17.1440 W1.17.1450 W1.17.1460 W1.17.1470 W1.17.1490 W1.17.1500 W1.17.1500 W1.17.1560 emaining Level of Effort ctual Level of Effort	RW1.17 - 100% Design RW1.17 - Prepare 100% Design RW1.17 - Final Geotechnical Report RW1.17 - Roadway Geometry Check RW1.17 - Internal 60% Design Package RW1.17 - Independent Design Check RW1.17 - Independent Design Check RW1.17 - Design Revisions (CADD) RW1.17 - Design Revisions (CADD) RW1.17 - Design Revisions RW1.17 - Special Provisions RW1.17 - 100% Plan Package RW1.17 - 100% Plan Package RW1.17 - GV / CJV / Interdiscipline RW1.17 - Submit Final (100% Level) Plan Package to CJV RW1.17 - Submit Final (100% Level) Plan Package to CDOT RW1.17 - Submit Final (100% Level) Plan Package to CDOT RW1.17 - CDOT Review - 100% RW1.17 - Comment Resolution Meeting (Mandatory) east Side Wing Wall - Release for Construction (RFC) RW1.17 - Design/Drawings Revisions RW1.17 - Update Special Provisions RW1.17 - Recomments RW1.17 - Release for Construction (RFC) RW1.17 - Release for Construction (RFC) RW1.17 - Release for Construction (RFC) RW1.17 - Release for Construction (RFC) RW1.17 - Release for Construction (RFC) RW1.17 - Release for Construction (RFC) RW1.17 - Release for Construction (RFC) Submittal to CJV RW1.17 - CJV Document Processing	57 10 5 3 0 5 1 1 3 3 2 5 5 5 0 5 0 15 1 49 49 10 5 3 5 5 0 5 5 0 5 7 7 8 9 9 9 9 9 9 9 9 9 9 9 9 9 9 9 9 9	57 10 5 3 0 5 1 3 2 5 5 5 0 5 0 15 1 49 49 10 5 3 5 5 0 5	14-Mar-18 14-Mar-18 14-Mar-18 14-Mar-18 14-Mar-18 28-Mar-18 09-Apr-18 09-Apr-18 10-Apr-18 12-Apr-18 12-Apr-18 13-Apr-18 26-Apr-18 10-May-18 25-May-18	01-Jun-18 27-Mar-18 20-Mar-18 16-Mar-18 27-Mar-18 03-Apr-18 01-Apr-18 11-Apr-18 11-Apr-18 25-Apr-18 02-May-18 09-May-18 09-May-18 01-Jun-18 03-Aug-18 08-Jun-18 13-Jun-18 27-Jun-18 27-Jun-18	278 278 278 278 278 278 278 278 278 278		If RW1.17 - Prepare i 0,0% Design If RW1.17 - Final Geotechnical Report If RW1.17 - Focatival Geometry Check

	Activity Name	Orgl Dur	Rem Dur	Start	Finish	Total Float 20		2018 2019 2020 2021 2022 2023
■ W1.17.1570	RW1.17 - Release for Construction (RFC) Submittal to CDOT	0	0		05-Jul-18	278	11 13 1	JJA JJA JJA JJA JJ J J J J J J J J J J
— W4 47 4500	DW4.47 ODOT During DEO	45	45	00 1 1 40	00 1140	070	. - - - -	
W1.17.1580 W1.17.1590	RW1.17 - CDOT Review - RFC	15	15 1	06-Jul-18 27-Jul-18	26-Jul-18 27-Jul-18	278 278		日 RW1:17:- CDOT Review - RFC I RW1:17:- Comment Resolution Meeting
W1.17.1600	RW1.17 - Comment Resolution Meeting RW1.17 - Acceptance	0	0	27-Jul-10	27-Jul-18	278		
W1.17.1610	RW1.17 - Acceptance	5	5	30-Jul-18	03-Aug-18	278		▼ Inw 1.17 - Acceptance
W1.17.1620	RW1.17 - RFC Documents to Field	0	0	30-301-10	03-Aug-18	278		♦ RW1.17 RFC Documents to Field
RW1.19 - 46th Avenue South		142	142	19-Jan-18	08-Aug-18	275	++++++	→ 117 (-17 - 11 O 2004) (316 O 1
	th (North Wall) - Structural Concept Reports / Plans	38	38	19-Jan-18		288		
W1.19.1020	RW1.19 - Structural Concept Reports / Plans	38	38	19-Jan-18	13-Mar-18	288		RW1.19 + Structural Concept Reports / Plans
■ W1.19.1000	RW1.19 - Preliminary Geotechnical Report	5	5	19-Jan-18	25-Jan-18	252		■ RW1.19 - Preliminary Geotechnical Report
W1.19.1010	RW1.19 - Conceptual Design / Layout	3	3	19-Jan-18	23-Jan-18	247		I RW1:19 - Conceptual Design / Layout
W1.19.1030	RW1.19 - Roadway Alignment / Profile	2	2	22-Jan-18	23-Jan-18	247	1-1-1-1-1	IL RW1:19:- Roadway Alignment / Profile:
W1.19.1040	RW1.19 - Concept Plans	5	5	24-Jan-18	30-Jan-18	247		I RW1.19 - Concept Plans
W1.19.1050	RW1.19 - Concept Report	5	5	24-Jan-18	30-Jan-18	247		II RW1.19 - Concept Report
W1.19.1060	RW1.19 - Prepare Concept Package	2	2	31-Jan-18	01-Feb-18	247		I RW1.19 - Prépare Concept Package
W1.19.1070	RW1.19 - QC / CJV / Interdiscipline	5	5	02-Feb-18	08-Feb-18	288		II RW1.19 - QC / CJV / Interdiscipline
W1.19.1100	RW1.19 - Finalize Structural Concept Reports / Plans	3	3	09-Feb-18	13-Feb-18	288	1-1-1-1-1	I RW1:19 - Finalize: Structural Concept; Reports / Plans
W1.19.1110	RW1.19 - Submit Structural Concept Reports and Plans to CJV	0	0	00 1 00 10	13-Feb-18	288		RW:1:19 + Submit Structural Concept Reports and Plans to CJV
W1.13.1110	111V1.13 - Submit Structural Concept Heports and Flans to Cov		0		13-1 65-10	200		• TWILLS TOUSING STREET, REPORTS AND THE STREET, BUTCHES TO STREET, BU
W1.19.1140	RW1.19 - CJV Document Processing	5	5	14-Feb-18	20-Feb-18	288		II: RW:1:19: CJV Document Processing
W1.19.1170	RW1.19 - Submit Structural Concept Reports and Plans to CDOT	0	0	1110010	20-Feb-18	288		♦ RW1.19 - Submit Structural Concept Reports and Plans to CDOT
W1.19.1170	11W 1.19 - Submit Structural Concept Reports and Flans to ODO I	0	0		20-1 60-10	200		William Submit Strategia Contegration State in an Site CDO
W1.19.1180	RW1.19 - CDOT Review	15	15	21-Feb-18	13-Mar-18	288		□ RW1.19 - CDOT Review
W1.19.1240	RW1.19 - Comment Resolution Meeting (Optional)	10	1	13-Mar-18	13-Mar-18	288	4444	I RW1:19 - Comment Resolution Meeting (Optional)
	th (North Wall) - Preliminary (30% Level) Plan Package	36	36	26-Jan-18		275		1. TWO 19 Comment respects inequing (Optional)
W1.19.1210	RW1.19 - 30% Design	36	36	26-Jan-18	16-Mar-18	275		□ : RW;1:19
	-	5	5	26-Jan-18	01-Feb-18	247		I RW1.19 - Rreliminary 30% Plan Package
W1.19.1220	RW1.19 - Preliminary 30% Plan Package							
W1.19.1270	RW1.19 - QC / CJV / Interdiscipline	5	5	02-Feb-18	08-Feb-18	247	. - - - -	1 RW1.19 - QC / CJV / Interdiscipline
W1.19.1280	RW1.19 - Finalize	6	6	09-Feb-18	16-Feb-18	247		II RW1.19 - Finalize
W1.19.1290	RW1.19 - Preliminary (30% Level)Plan Package Submittal	0	0	10 = 1 10	16-Feb-18	247		♦ RW1.19 - Prefiminary (30% Level) Plan Package Submittal
W1.19.1300	RW1.19 - CJV Document Processing	5	5	19-Feb-18	23-Feb-18	247		I RW1.19 - CJV Document Processing
■ W1.19.1310	RW1.19 - Submit Preliminary (30% Level)Plan Package to CDOT	0	0		23-Feb-18	247		. ♦ RW1.19:- Submit Preliminary (30% Level)Plan Package:to CD@T
	DW4 40 ODOT During 2007	45	4.5	00 5-1-40	40.1440			
W1.19.1320	RW1.19 - CDOT Review - 30%	15	15	26-Feb-18	16-Mar-18	275		RW1.19 - CDOT Review - 30%
W1.19.1350	RW1.19 - Comment Resolution Meeting (Optional) th (North Wall) - Final (100% Level) Plan Package		1	16-Mar-18	16-Mar-18	275		I RW1:19 - Comment Resolution Meeting (Optional)
		57	57	19-Mar-18		275 275		
W1.19.1120	RW1.19 - 100% Design	57	57	19-Mar-18	06-Jun-18			RW1.19 - 100% Design
W1.19.1130	RW1.19 - Prepare 100% Design	10	10	19-Mar-18	30-Mar-18	275		II :RW1.19 - Prepare:100% Design
W1.19.1150	RW1.19 - Final Geotechnical Report	5	5	19-Mar-18	23-Mar-18	275	4-4-4-4-4	RW1.19 Final Geotechnical Report
W1.19.1160	RW1.19 - Roadway Geometry Check	3	3	19-Mar-18	21-Mar-18	275		I RW1.19 - Roadway Geometry Check
W1.19.1190	RW1.19 - Internal 60% Design Package	0	0		30-Mar-18	275	11111	♦ RW1.19 - Internal 60% Design Package
■ W1.19.1200	RW1.19 - Independent Design Check	5	5	02-Apr-18	06-Apr-18	275	11111	I :RW1.19 -:Independent Design Check:
W1.19.1230	RW1.19 - Comment Resolution Meeting	1	1	09-Apr-18	09-Apr-18	275		II RW1.19 - Comment Resolution Meeting
W1.19.1330	RW1.19 - Drawing Revisions (CADD)	3	3	12-Apr-18	16-Apr-18	275		II. RW1:19 - Drawing Revisions (CADD)
W1.19.1340	RW1.19 - Design Revisions	3	3	12-Apr-18	16-Apr-18	275		II RW1.19 - Design Revisions
W1.19.1360	RW1.19 - Special Provisions	2	2	13-Apr-18	16-Apr-18	275		I RW1:19 - Special Provisions
■ W1.19.1370	RW1.19 - 100% Plan Package	5	5	17-Apr-18	23-Apr-18	275		III; RW1;19-100% Plan Package
■ W1.19.1380	RW1.19 - QC / CJV / Interdiscipline	5	5	24-Apr-18	30-Apr-18	275		II ∖RW1.19¦-'QC /∖CJV / Interdiscipline
W 1.19.1410	RW1.19 - Final Design	5	5	01-May-18	07-May-18	275	11111	□ RW1.19 - Final Design
W1.19.1420	RW1.19 - Submit Final (100% Level) Plan Package to CJV	0	0		07-May-18	275	1 1 1 1 1	♦ RW1.19 - Submit Final (100% Lével) Plan Package to CJV
W1.19.1430	RW1.19 - CJV Document Processing	5	5	08-May-18	14-May-18	275		III RW1.19 - CJV Document Processing
W1.19.1440	RW1.19 - Submit Final (100% Level) Plan Package to CDOT	0	0		14-May-18	275		♦ RW1:19 - Submit Final (100% Leve) Plan Package to CDOT
W1.19.1450	RW1.19 - CDOT Review - 100%	15	15	15-May-18	05-Jun-18	275		. □ RW1.19 -CDOT Review: 100%
W 1.19.1480	RW1.19 - Comment Resolution Meeting (Mandatory)	1	1	06-Jun-18	06-Jun-18	275		J RW1.19 - Comment Resolution Meeting (Mandatory)
RW1.19 - 46th Avenue Sou	th (North Wall) - Release for Construction (RFC)	49	49	31-May-18	08-Aug-18	275		
W1.19.1460	RW1.19 - Release for Construction (RFC)	49	49	31-May-18	08-Aug-18	275		RW1.19 - Release for Construction (RFC)
W1.19.1470	RW1.19 - Design/Drawings Revisions	10	10	31-May-18	13-Jun-18	275		🖟 RW1.19 - Design/Drawings Revisions
■ W1.19.1490	RW1.19 - Update Special Provisions	5	5	07-Jun-18	13-Jun-18	275		II RW1.19 - Update Special Provisions
- W1 10 1500	RW1.19 - RFC Documents	3	3	14-Jun-18	18-Jun-18	275		II: RW:1:19 + RFC Documents
■ W1.19.1500	RW1.19 - QC / CJV / Interdiscipline	5	5	19-Jun-18	25-Jun-18	275		I: RW1:19-QC/CJV/Interdiscipline
			_		==			
W1.19.1510								
W1.19.1510	maining Work	0 51	ITD	A. 70				A source Tools
W1.19.1510 Level of Effort Re	maining Work	CEN	ITR	AL 70				♣♥ Central 70
W1.19.1510 Level of Effort Re			ITRA					Front Range

Activity ID



tivity ID	Activity Name	Orgl Dur	Rem Dur	Start	Finish	Total	17 2018 2019 2020 2021 2022 2023 2024 J
W1.19.1540	RW1.19 - Finalize RFC Package	5	5	26-Jun-18	02-Jul-18	275	1 RW1.19 - Finalize RFC Package
W1.19.1550	RW1.19 - Release for Construction (RFC) Submittal to CJV	0	0		02-Jul-18	275	♦ RW 1.19:-Release for Construction (RFC) Submittal to CJV
W1.19.1560	RW1.19 - CJV Document Processing	5	5	03-Jul-18	10-Jul-18	275	■ RW1.19 - CJV Document Processing
W1.19.1570	RW1.19 - Release for Construction (RFC) Submittal to CDOT	0	0		10-Jul-18	275	◆ RW1.19 - Release for Construction (RFC) Submittal to CDOT
■ W1.19.1580	RW1.19 - CDOT Review - RFC	15	15	11-Jul-18	31-Jul-18	275	□ RW1.19-CDOT Review - RFC
₩1.19.1590	RW1.19 - Comment Resolution Meeting	1	1	01-Aug-18	01-Aug-18	275	RW1.19Comment Resolution Meeting
₩1.19.1600	RW1.19 - Acceptance	0	0		01-Aug-18	275	♦ RW1.19 - Acceptance
■ W1.19.1610	RW1.19 - Final	5	5	02-Aug-18	08-Aug-18	275	I RW1.19 - Firlal
■ W1.19.1620	RW1.19 - RFC Documents to Field	0	0		08-Aug-18	275	NW1.19 - RFC Documents to Field
RW1.20 - York Street Sc	outheast Quadrant Wall	140	140	02-Nov-17	22-May-18	329	
RW1.20 - York Street	t Southeast Quadrant Wall - Structural Concept Reports / Plans	41	41	02-Nov-17	03-Jan-18	337	
<u></u> W1.20.1020	RW1.20 - Structural Concept Reports / Plans	41	41	02-Nov-17	03-Jan-18	337	RW1.20 - Structural Concept Reports/ Plans
<u></u> W1.20.1000	RW1.20 - Preliminary Geotechnical Report	5	5	02-Nov-17	08-Nov-17	306	I RW 1.20 - Preliminary Gebtechnical Report:
<u></u> W1.20.1010	RW1.20 - Conceptual Design / Layout	3	3	02-Nov-17	06-Nov-17	301	II RW1.20 - Conceptual Design / Layout
W1.20.1030	RW1.20 - Roadway Alignment / Profile	2	2	03-Nov-17	06-Nov-17	301	II RW1.20 - RoadwayAlignment / Profile
W1.20.1040	RW1.20 - Concept Plans	5	5	07-Nov-17	13-Nov-17	301	II RW1:20 - Concept Plans
W1.20.1050	RW1.20 - Concept Report	5	5	07-Nov-17	13-Nov-17	301	II RW1:20 - Concept Report
W 1.20.1060	RW1.20 - Prepare Concept Package	2	2	14-Nov-17	15-Nov-17	301	II. RW1:20 + Preparé Concept Package:
W1.20.1070	RW1.20 - QC / CJV / Interdiscipline	5	5	16-Nov-17	22-Nov-17	337	II. RW1.20 - QC://CJV / Interdiscipline
<u></u> W1.20.1100	RW1.20 - Finalize Structural Concept Reports / Plans	5	5	27-Nov-17	01-Dec-17	337	I RW1.20 -Finalize Structural Concept Réports / Plans
■ W1.20.1110	RW1.20 - Submit Structural Concept Reports and Plans to CJV	0	0		01-Dec-17	337	♦ RW1.20 - Submit Structural Concept Reports and Plans to CJV
W 1.20.1140	RW1.20 - CJV Document Processing	5	5	04-Dec-17	08-Dec-17	337	10 RW1.20 - ¢JV Document Processing
■ W1.20.1170	RW1.20 - Submit Structural Concept Reports and Plans to CDOT	0	0		12-Dec-17	337	♦ RW1.20 - Submit Structural Concept Reports and Plans to CDOT
<u></u> W1.20.1180	RW1.20 - CDOT Review	14	14	13-Dec-17	03-Jan-18	337	□ RW1.20 - CDOT Review
■ W1.20.1240	RW1.20 - Comment Resolution Meeting (Optional)	1	1	03-Jan-18	03-Jan-18	337	1 RW1.20 - Comment Resolution Meeting (Optional)
RW1.20 - York Street	t Southeast Quadrant Wall - Preliminary (30% Level) Plan Package	34	34	09-Nov-17	29-Dec-17	329	
W 1.20.1210	RW1.20 - 30% Design	34	34	09-Nov-17	29-Dec-17	329	. <mark>≔.</mark> FRW1.20⊱30% Deşign
■ W1.20.1220	RW1.20 - Preliminary 30% Plan Package	5	5	09-Nov-17	15-Nov-17	301	III RW1:20 - Preliminary;30% Plan Package
W 1.20.1270	RW1.20 - QC / CJV / Interdiscipline	5	5	16-Nov-17	22-Nov-17	301	II. RW1.20 - QC://CJV / Interdiscipline
W1.20.1280	RW1.20 - Finalize	3	3	27-Nov-17	29-Nov-17	301	I RW1:20:-Finalize
W1.20.1290	RW1.20 - Preliminary (30% Level)Plan Package Submittal	0	0		29-Nov-17	301	◆ RW1.20:-Prelliminary (30% Level) Plan Package:Submittal
<u></u> W1.20.1300	RW1.20 - CJV Document Processing	5	5	30-Nov-17	06-Dec-17	301	II RW1.20 - CJV Document Processing
W1.20.1310	RW1.20 - Submit Preliminary (30% Level)Plan Package to CDOT	0	0		08-Dec-17	301	♦ RW1.20 - Submit Preliminary (30% Lével) Plan Package to CDOT:
<u></u> W1.20.1320	RW1.20 - CDOT Review - 30%	14	14	11-Dec-17	29-Dec-17	329	IB RW1.20:-CDOT:Review - 30%
■ W1.20.1350	RW1.20 - Comment Resolution Meeting (Optional)	1	1	29-Dec-17	29-Dec-17	329	k: RW1:.20;-;Comment Resolution Meeting; (Optional);
	t Southeast Quadrant Wall - Final (100% Level) Plan Package	76	76	04-Dec-17	21-Mar-18	329	
<u></u> W1.20.1150	RW1.20 - Final Geotechnical Report	5	5	04-Dec-17	08-Dec-17	348	1 RW1.20 - Final Geotechnical Report
■ W1.20.1120	RW1.20 - 100% Design	57	57	02-Jan-18	21-Mar-18	329	RW1:20-100% Design
■ W1.20.1130	RW1.20 - Prepare 100% Design	10	10	02-Jan-18	15-Jan-18	329	II RW1.20 - Prepare 100% Design
■ W1.20.1160	RW1.20 - Roadway Geometry Check	3	3	02-Jan-18	04-Jan-18	329	I :RW1.20 - Roadway Geometry;Check:
■ W1.20.1190	RW1.20 - Internal 60% Design Package	0	0		15-Jan-18	329	♥ RW:1:20 + Internal:60% Design Package
■ W1.20.1200	RW1.20 - Independent Design Check	5	5	16-Jan-18	22-Jan-18	329	II RW1.20: Independent Design Check
■ W1.20.1230	RW1.20 - Comment Resolution Meeting	1	1	23-Jan-18	23-Jan-18	329	Il RW1.20- Comment Resolution Meeting
■ W1.20.1330	RW1.20 - Drawing Revisions (CADD)	3	3	26-Jan-18	30-Jan-18	329	I RW1.20 - Drawing Revisions (CADD)
■ W1.20.1340	RW1.20 - Design Revisions	3	3	26-Jan-18	30-Jan-18	329	I RW1.20,∹Design Revisipns
■ W1.20.1360	RW1.20 - Special Provisions	2	2	29-Jan-18	30-Jan-18	329	I :RW1:20:-:Special Provisions
■ W1.20.1370	RW1.20 - 100% Plan Package	5	5	31-Jan-18	06-Feb-18	329	I RW1.20 - 100% Plah Padkage:
■ W1.20.1380	RW1.20 - QC / CJV / Interdiscipline	5	5	07-Feb-18	13-Feb-18	329	ˈ᠒ˈRW1.20 + QC / CJV / Interdiscipline
<u></u> W1.20.1410	RW1.20 - Final Design	5	5	14-Feb-18	20-Feb-18	329	II: RW1;20 - Final Design
<u></u> W1.20.1420	RW1.20 - Submit Final (100% Level) Plan Package to CJV	0	0		20-Feb-18	329	RW1:20 - Submit Final (100% Level) Plan Package to CJV
<u></u> W1.20.1430	RW1.20 - CJV Document Processing	5	5	21-Feb-18	27-Feb-18	329	I RW1:20;-CJV Dodument Processing
W1.20.1440	RW1.20 - Submit Final (100% Level) Plan Package to CDOT	0	0		27-Feb-18	329	♦ RW1.20-Submit Final (100% Level) Plan Package to CDOT
■ W1.20.1450	RW1.20 - CDOT Review - 100%	15	15	28-Feb-18	20-Mar-18	329	□: RW1120 - CDOT Review - 100%:
W1.20.1480	RW1.20 - Comment Resolution Meeting (Mandatory)	1	1	21-Mar-18		329	RW1:20 - Comment Resolution Meeting (Mandatory)
	t Southeast Quadrant Wall - Release for Construction (RFC)	49	49		22-May-18		
W1.20.1460	RW1.20 - Release for Construction (RFC)	49	49	15-Mar-18		329	RW1:20 - Release for Construction (RFC):
□ W1.20.1470	RW1.20 - Design/Drawings Revisions	10	10	15-Mar-18	28-Mar-18	329	□ RW1.20 - Design/Drawings Revisions
Remaining Level of Effort Actual Level of Effort	Remaining Work Critical Remaining Work	CEN	ITR	AL 70			Ĉ♥ Central 70
	Milestone		age 91 o filter: All	f 399 Activities			Front Range Mobility Group



Activity ID	Activity Name	Orgl Dur	Rem Dur	Start	Finish	Total Float	2017	2018 2019 2020 2021 2022 2023 2024
							JJS	
<u></u> W1.20.1490	RW1.20 - Update Special Provisions	5	5	22-Mar-18	28-Mar-18	329	11111	II RW1.20; - Update Special Provisions:
■ W1.20.1500	RW1.20 - RFC Documents	3	3	29-Mar-18	02-Apr-18	329		I RW1.20 - RFC Documents:
<u></u> W1.20.1510	RW1.20 - QC / CJV / Interdiscipline	5	5	03-Apr-18	09-Apr-18	329	[]]]]	II RW1.20 - QC / CJV//Interdiscipline
<u></u> W1.20.1540	RW1.20 - Finalize RFC Package	5	5	10-Apr-18	16-Apr-18	329	11111	II. RW1.20 - Finalize RFC Package
<u></u> ₩1.20.1550	RW1.20 - Release for Construction (RFC) Submittal to CJV	0	0		16-Apr-18	329	(1111	● RW1.20 - Rélease for Construction (RFC) Submittal to CJV
W 1.20.1560	RW1.20 - CJV Document Processing	5	5	17-Apr-18	23-Apr-18	329		II: RW1:20 - CJV Document Processing
■ W1.20.1570	RW1.20 - Release for Construction (RFC) Submittal to CDOT	0	0		23-Apr-18	329		♦ RW1:20 - Release for Construction (RFC) Submittal to CDOT
₩1.20.1580	RW1.20 - CDOT Review - RFC	15	15	24-Apr-18	14-May-18	329	Hilli	□ RW:1:20 ÷ CDOT Review.∹RFC
W1.20.1590	RW1.20 - Comment Resolution Meeting	1	1	15-May-18	15-May-18	329	Ш	II RW1.20 - Comment Resolution Meeting
W1.20.1600	RW1.20 - Acceptance	0	0	10 May 10	15-May-18	329	Ш	➤ RW1.20 - Acceptance
W1.20.1600 W1.20.1610	RW1.20 - Acceptance	5	5	16-May-18	22-May-18	329		■ RW1:20 - Acceptance
	RW1.20 - RFC Documents to Field	0	0	10-Way-10	-	329	Hilli	• RW1:20 - RFC Documents to Field:
W1.20.1620		-		00 Nov 17	22-May-18		Hiridi	W NW 1.20 - NC Decuments to Free.
RW1.21 - Drainage Bridge	<u> </u>	140	140	02-Nov-17	22-May-18	329		
	dge to Josephine South - Structural Concept Reports / Plans	38	38	02-Nov-17		340	11111	
₩1.21.1020	RW1.21 - Structural Concept Reports / Plans	38	38	02-Nov-17	28-Dec-17	340	11111	RW1.21 - Structural Concept Reports / Plans
<u></u> W1.21.1000	RW1.21 - Preliminary Geotechnical Report	5	5	02-Nov-17	08-Nov-17	306	11111	II RW1.21 - Preliminary Geotechnical Report
■ W1.21.1010	RW1.21 - Conceptual Design / Layout	3	3	02-Nov-17	06-Nov-17	301	14-14-1	II RW1.21 - Conceptual Design / Layout
<u></u> W1.21.1030	RW1.21 - Roadway Alignment / Profile	2	2	03-Nov-17	06-Nov-17	301	11111	1 RW1.21 - Roadway'Alignment / Profile
W1.21.1040	RW1.21 - Concept Plans	5	5	07-Nov-17	13-Nov-17	301	$\Pi\Pi^{\dagger}$	II RW1.21 - Concept Plans
■ W1.21.1050	RW1.21 - Concept Report	5	5	07-Nov-17	13-Nov-17	301	[[]]	II RW1.21 - Concept Report
W1.21.1060	RW1.21 - Prepare Concept Package	2	2	14-Nov-17	15-Nov-17	301	Ш	II RW1.21 - Prepare Concept Package
W1.21.1070	RW1.21 - QC / CJV / Interdiscipline	5	5	16-Nov-17	22-Nov-17	340	Ш	II. RW1;21 - QC;/CJV / Interdiscipline;
₩1.21.1100	RW1.21 - Finalize Structural Concept Reports / Plans	3	3	27-Nov-17	29-Nov-17	340	ritti	I RW1:21:-Finalize Structural Concept Reports / Plans
W1.21.1110	RW1.21 - Submit Structural Concept Reports and Plans to CJ	-	0	27 1407 17	29-Nov-17	340	(♦ RW1.21:- Submit Structural Concept Reports and Plans to CJV
W 1.21.1110	11W1.21 - Submit Structural Concept Neports and Flans to Co	0	U		29-110V-17	340	(V 14V1.2.1 - Submit Structural Contest in reports and Figure 5.000
■ W1.21.1140	RW1.21 - CJV Document Processing	5	5	30-Nov-17	06-Dec-17	340		II ˈRW1.21 - CJV Document Processing
	-		0	30-1100-17			(
■ W1.21.1170	RW1.21 - Submit Structural Concept Reports and Plans to CD	OOT 0	U		06-Dec-17	340	[]]]]	♦ RW1.21 - Şubmit Ştructural Concept Reports and Plans to CDOT
- W1 01 1100	DW4 04 CDOT Daview	15	15	07 Dec 17	00 Dec 17	0.40	[]]]]	
W1.21.1180	RW1.21 - CDOT Review	15	15	07-Dec-17	28-Dec-17	340	14-4-43	□ RW1.21 CDOT Review
■ W1.21.1240	RW1.21 - Comment Resolution Meeting (Optional)	1	1	28-Dec-17	28-Dec-17	340	[]]]]	[RW1.21;-Comment Resolution Meeting (Optional)
	dge to Josephine South - Preliminary (30% Level) Plan Packag		34		29-Dec-17	329	[]]]]	
<u></u> W1.21.1210	RW1.21 - 30% Design	34	34	09-Nov-17	29-Dec-17	329	[]]]]	RW1.21:-30% Design
<u></u> W1.21.1220	RW1.21 - Preliminary 30% Plan Package	5	5	09-Nov-17	15-Nov-17	301	11111	II. RW1.21 + Preliminary 30% Plan Package
■ W1.21.1270	RW1.21 - QC / CJV / Interdiscipline	5	5	16-Nov-17	22-Nov-17	301		II. RW1,21- QC/ CJV / Interdiscipline
■ W1.21.1280	RW1.21 - Finalize	5	5	27-Nov-17	01-Dec-17	301	$\Pi\Pi$	0 FW1.21 Finalize
■ W1.21.1290	RW1.21 - Preliminary (30% Level)Plan Package Submittal	0	0		01-Dec-17	301	[]]]]	♦ RW1.21; - Preliminary (30% Level) Plan Package; Submittal
■ W1.21.1300	RW1.21 - CJV Document Processing	5	5	04-Dec-17	08-Dec-17	301	[]]]]	1 RW1.21 - CV Document Processing
₩1.21.1310	RW1.21 - Submit Preliminary (30% Level)Plan Package to CI	OOT 0	0		08-Dec-17	301	(♦ RW1.21 - Submit Preliminary (30% Level) Plan Package to CDOT
- W4 04 4000	DW4 04 CDOT Basissas 2007	- 14		44 Dag 47	00 Dag 17	000	(
W1.21.1320	RW1.21 - CDOT Review - 30%	14	14	11-Dec-17	29-Dec-17	329		□ RW1.21:-CDOT Review - 30%
■ W1.21.1350	RW1.21 - Comment Resolution Meeting (Optional)	1	1	29-Dec-17	29-Dec-17	329	11111	FRW1.21 - Comment Resolution Meeting (Optional)
	dge to Josephine South - Final (100% Level) Plan Package	57	57	02-Jan-18		329	11111	
<u></u> W1.21.1120	RW1.21 - 100% Design	57	57	02-Jan-18	21-Mar-18	329	11111	RW1;21 - 100% Design
<u></u> W1.21.1130	RW1.21 - Prepare 100% Design	10	10	02-Jan-18	15-Jan-18	329	[]]]]	□: RW:1.21 + Prepare 100% Design
<u></u> W1.21.1150	RW1.21 - Final Geotechnical Report	5	5	02-Jan-18	08-Jan-18	329		🗓 RW1.21 - Final Geotechnical Report
<u></u> W1.21.1160	RW1.21 - Roadway Geometry Check	3	3	02-Jan-18	04-Jan-18	329		I RW1.21 - Roadway Geometry Chedk:
W1.21.1190	RW1.21 - Internal 60% Design Package	0	0		15-Jan-18	329		♦ RW;1.21 - Internal 60% Design Package
■ W1.21.1200	RW1.21 - Independent Design Check	5	5	16-Jan-18	22-Jan-18	329	(1111	III RW1;21:- Independent Design Check
■ W1.21.1230	RW1.21 - Comment Resolution Meeting	1	1	23-Jan-18	23-Jan-18	329	(1111	RW1:21 - Comment Resolution:Meeting:
W1.21.1330	RW1.21 - Drawing Revisions (CADD)	3	3	26-Jan-18	30-Jan-18	329	(1111	I RW1.21:-Drawing Revisions (CADD)
W1.21.1340	RW1.21 - Design Revisions	3	3	26-Jan-18	30-Jan-18	329	(1111)	I√RW1.21: Design Revisions
W1.21.1360	RW1.21 - Special Provisions	2	2	29-Jan-18	30-Jan-18	329		I RW1.21 - Special Provisions
W1.21.1370	RW1.21 - 100% Plan Package	5	5	31-Jan-18	06-Feb-18	329		I RW1.21 - 100% Plan Package:
W1.21.1370 W1.21.1380	RW1.21 - QC / CJV / Interdiscipline	5	5	07-Feb-18	13-Feb-18	329	Ш	II RW:1.21 + QC / CJV / Interdiscipline;
	·							
W1.21.1410	RW1.21 - Final Design	5	5	14-Feb-18	20-Feb-18	329	-4-4-4-	RW1:21 - Final Design
W1.21.1420	RW1.21 - Submit Final (100% Level) Plan Package to CJV	0	0		20-Feb-18	329	$\Pi\Pi^{\dagger}$	→ RW1,21 - Submit Final (100% Level) Plan Package to CJV
W1.21.1430	RW1.21 - CJV Document Processing	5	5	21-Feb-18	27-Feb-18	329	$\Pi\Pi^{\dagger}$	【 RW1.21 - CJY Document Processing
□ W1.21.1440	RW1.21 - Submit Final (100% Level) Plan Package to CDOT	0	0		27-Feb-18	329		. ♦ :RW1.21:-Submit Final (100% Level) Plan Package to CDOT:
■ W1.21.1450	RW1.21 - CDOT Review - 100%	15	15	28-Feb-18	20-Mar-18	329		□: RW1;21; CDOT Review - 1,00%;
W1.21.1480	RW1.21 - Comment Resolution Meeting (Mandatory)	1	1	21-Mar-18	21-Mar-18	329		RW.1:21 - Comment Resolution:Meeting (Mandatory):
	, , , , , , , , , , , , , , , , , , , ,							Y.), T. T. T. T. T. T. T. T. T. T. T. T. T.
Remaining Level of Effort	Remaining Work	○ENI	TD 4	AI 70				Ĉ ♥ Central 70
Actual Level of Effort	Critical Remaining Work	CEN	IN	AL 70				
	· ·	Pa	ige 92 of	399				Front Range
Actual Work ◆ ◆	Milestone			Activities				Mobility Group





						Float 2017	
						J J	
	e to Josephine South - Release for Construction (RFC)	49	49	15-Mar-18		329	
W1.21.1460	RW1.21 - Release for Construction (RFC)	49	49	15-Mar-18	22-May-18	329	RW1:21 - Release for Construction (RFC)
W1.21.1470	RW1.21 - Design/Drawings Revisions	10	10	15-Mar-18	28-Mar-18	329	□ RW1.21 - Design/Drawings Revisions
W1.21.1490	RW1.21 - Update Special Provisions	5	5	22-Mar-18	28-Mar-18	329	□ RW1.21 - Update Special Provisions
W1.21.1500	RW1.21 - RFC Documents	3	3	29-Mar-18	02-Apr-18	329	I RW1.21 - RFC Documents
■ W1.21.1510	RW1.21 - QC / CJV / Interdiscipline	5	5	03-Apr-18	09-Apr-18	329	II RW1.21 - QC / CJV:/ Interdiscipline
■ W1.21.1540	RW1.21 - Finalize RFC Package	5	5	10-Apr-18	16-Apr-18	329	:10: RW1:21 + Finalize RFC Package:
W1.21.1550	RW1.21 - Release for Construction (RFC) Submittal to CJV	0	0		16-Apr-18	329	♠ RW1:21 - Release for Construction (RFC) Submittal to CJV
W1.21.1560	RW1.21 - CJV Document Processing	5	5	17-Apr-18	23-Apr-18	329	II RW1,21 - CJV Document Processing
■ W1.21.1570	RW1.21 - Release for Construction (RFC) Submittal to CDOT	0	0		23-Apr-18	329	. ♦ RW1;21 - Release for Construction;(RFC);Submittal to СРОТ
W 1.21.1580	RW1.21 - CDOT Review - RFC	15	15	24-Apr-18	14-May-18	329	□ RWI 21 - CDOT Review -RFC
W1.21.1590	RW1.21 - Comment Resolution Meeting	1	1	15-May-18	15-May-18	329	II. RW1.21 - Comment Resolution Meeting
W1.21.1600	RW1.21 - Acceptance	0	0		15-May-18	329	● RW:1.21 - Acceptance
W 1.21.1610	RW1.21 - Final	5	5	16-May-18	22-May-18	329	II: RW11.21 - Final
■ W1.21.1620	RW1.21 - RFC Documents to Field	0	0		22-May-18	329	■ RW1.21 - RFC Documents to Field
RW1.22 - York Street to Jos	sephine North	145	145	26-Oct-17	22-May-18	329	
RW1.22 - York Street to	Josephine North - Structural Concept Reports / Plans	38	38	02-Nov-17	28-Dec-17	340	
■ W1.22.1000	RW1.22 - Preliminary Geotechnical Report	5	5	02-Nov-17	08-Nov-17	306	II RW1.22 - Preliminary Geotechnical Report
■ W1.22.1010	RW1.22 - Conceptual Design / Layout	3	3	02-Nov-17	06-Nov-17	301	I RW1.22 - Conceptual Design / Layout
W1.22.1020	RW1.22 - Structural Concept Reports / Plans	37	37	03-Nov-17	28-Dec-17	340	RW 1.22: - Structural Concept Reports / Plans
W1.22.1030	RW1.22 - Roadway Alignment / Profile	2	2	03-Nov-17	06-Nov-17	301	J RW1.22 - Roadway Alignment / Profile
W1.22.1040	RW1.22 - Concept Plans	5	5	07-Nov-17	13-Nov-17	301	II RW1.22 - Concept Plans
W1.22.1050	RW1.22 - Concept Report	5	5	07-Nov-17	13-Nov-17	301	II RW1.22 + Concept Report
W1.22.1060	RW1.22 - Prepare Concept Package	2	2	14-Nov-17	15-Nov-17	301	II. RW1.22 - Preparé Concept Package
W1.22.1070	RW1.22 - QC / CJV / Interdiscipline	5	5	16-Nov-17	22-Nov-17	340	I RW1.22 - QC: / CJV / Interdiscipline
W1.22.1100	RW1.22 - Finalize Structural Concept Reports / Plans	3	3	27-Nov-17	29-Nov-17	340	I RW1.22 - Finalize Structural Concept Reports / Plans
W1.22.1110	RW1.22 - Submit Structural Concept Reports and Plans to CJV	0	0	27 1107 17	29-Nov-17	340	◆ RW1.22 - Submit Structural Concept Reports and Plans to CJV
■ W1.22.1140	RW1.22 - CJV Document Processing	5	5	30-Nov-17	06-Dec-17	340	II RW1.22 - CJV Document Processing
	RW1.22 - Submit Structural Concept Reports and Plans to CDOT	0	0	30-1100-17		340	♦ RW1.22 - Submit Structural Concept Reports and Plans to CDOT
W1.22.1170	· ·	0	U		06-Dec-17		
W1.22.1180	RW1.22 - CDOT Review	15	15	07-Dec-17	28-Dec-17	340	□ RW1.22-CDOTReview
■ W1.22.1240	RW1.22 - Comment Resolution Meeting (Optional)	1	1	28-Dec-17	28-Dec-17	340	I RW1.22:-Comment Resolution Meeting:(Optional):
RW1.22 - York Street to	Josephine North - Preliminary (30% Level) Plan Package	44	44	26-Oct-17	29-Dec-17	329	
■ W1.22.1210	RW1.22 - 30% Design	44	44	26-Oct-17	29-Dec-17	329	
■ W1.22.1220	RW1.22 - Preliminary 30% Plan Package	15	15	26-Oct-17	15-Nov-17	301	□: RW1.22 + Preliminary 30% Plan Package
W1.22.1270	RW1.22 - QC / CJV / Interdiscipline	5	5	16-Nov-17	22-Nov-17	301	II RW1:22 - QC:/CJV / Interdiscipline
W1.22.1280	RW1.22 - Finalize	5	5	27-Nov-17	01-Dec-17	301	II RW1.22 - Finalize
W 1.22.1290	RW1.22 - Preliminary (30% Level)Plan Package Submittal	0	0		01-Dec-17	301	♦ RW1.22 - Préliminary (30% Levél)Plan Páckáge Submittal
W 1.22.1300	RW1.22 - CJV Document Processing	5	5	04-Dec-17	08-Dec-17	301	1 RW1.22 - ÇJV Document Processing
W1.22.1310	RW1.22 - Submit Preliminary (30% Level)Plan Package to CDOT	0	0		08-Dec-17	301	♦ RW1.22 - Submit Pretiminary (30% Level) Plan Package to CDOT:
■ W1.22.1320	RW1.22 - CDOT Review - 30%	14	14	11-Dec-17	29-Dec-17	329	D: RW1.22;-;CDOT Review - 30%
■ W1.22.1350	RW1.22 - Comment Resolution Meeting (Optional)	1	1	29-Dec-17	29-Dec-17	329	RW1.22:-Comment Resolution Meeting: (Optional):
RW1.22 - York Street to	Josephine North - Final (100% Level) Plan Package	62	62	22-Dec-17	21-Mar-18	329	
W1.22.1120	RW1.22 - 100% Design	62	62	22-Dec-17	21-Mar-18	329	RW1:22 - 100% Design
W1.22.1130	RW1.22 - Prepare 100% Design	15	15	22-Dec-17	15-Jan-18	329	□ RW1.22 - Prepare 100% Design
W1.22.1150	RW1.22 - Final Geotechnical Report	5	5	02-Jan-18	08-Jan-18	329	I RW1.22 - Final Geotechnical Report
W1.22.1160	RW1.22 - Roadway Geometry Check	3	3	02-Jan-18	04-Jan-18	331	I RW1.22 - Roadway Gebmetry:Check
W1.22.1190	RW1.22 - Internal 60% Design Package	0	0	== 54.1 10	15-Jan-18	329	♦ RW1.22 - Internal 60% Design Package
W1.22.1200	RW1.22 - Independent Design Check	5	5	16-Jan-18	22-Jan-18	329	II RW1:22: Independent Design Check
W1.22.1230	RW1.22 - Comment Resolution Meeting	1	1	23-Jan-18	23-Jan-18	329	I RW1:22:- Comment Resolution Meeting
W1.22.1330	RW1.22 - Drawing Revisions (CADD)	3	3		30-Jan-18	329	I RW1.22 - Drawing Revisions (CADD)
				26-Jan-18			
W1.22.1340	RW1.22 - Design Revisions	3	3	26-Jan-18	30-Jan-18	329	I RW1:22 - Design Revisions
W1.22.1360	RW1.22 - Special Provisions	2	2	29-Jan-18	30-Jan-18	329	RW1.22 - Special Provisions
W1.22.1370	RW1.22 - 100% Plan Package	5	5	31-Jan-18	06-Feb-18	329	□ RW1.22 - 100% Plan Package
W1.22.1380	RW1.22 - QC / CJV / Interdiscipline	5	5	07-Feb-18	13-Feb-18	329	II RW1.22 - QC / CJV / Interdiscipline
W1.22.1410	RW1.22 - Final Design Package	5	5	14-Feb-18	20-Feb-18	329	III RW1:22 - Final Design Package
W1.22.1420	RW1.22 - Submit Final (100% Level) Plan Package to CJV	0	0		20-Feb-18	329	. ♦ RW1:22 - Submit:Final (100% Level) Plan Package to CJV
W1.22.1430	RW1.22 - CJV Document Processing	5	5	21-Feb-18	27-Feb-18	329	I RW1.22 - CJV Dodument Processing

Actual Level of Effort Actual Work Milestone

Page 93 of 399 TASK filter: All Activities





	Activity Name	Orgi Dur	Rem Du	r Start	Finish	Float 20	017 2018 2019 2020 2021 2022 2023 JJ 3 J JJ J J J J J
■ W1.22.1440	RW1.22 - Submit Final (100% Level) Plan Package to CDOT	0	0		27-Feb-18	329	10 3 10 10 11 10 11 10 11 10 11 10 11 10 11 10 11 10 11 10 11 10 1
W1.22.1450	RW1.22 - CDOT Review - 100%	15	15	28-Feb-18		329	□ RW1,22 - CDOT Review - 100%
W1.22.1480	RW1.22 - Comment Resolution Meeting (Mandatory)	1	1			329	RW1\22 - Comment Resolution Meeting (Mandatory)
	to Josephine North - Release for Construction (RFC)	49	49	15-Mar-18		329	
W1.22.1460	RW1.22 - Release for Construction (RFC)	49	49	15-Mar-18	22-May-18	329	RW1;22 - Release for Construction (RFC)
W1.22.1470	RW1.22 - Design/Drawings Revisions	10	10	15-Mar-18	28-Mar-18	329	□ RW1.22 - Design/Drawings Revisions
W1.22.1490	RW1.22 - Update Special Provisions	5	5	22-Mar-18	28-Mar-18	329	I RW1.22: Update Special Provisions:
W1.22.1500	RW1.22 - RFC Documents	3	3	29-Mar-18	02-Apr-18	329	I :RW1.22 -: RFC Documents
W1.22.1510	RW1.22 - QC / CJV / Interdiscipline	5	5	03-Apr-18	09-Apr-18	329	II RW1.22 - QC / CJV://Interdiscipline
W1.22.1540	RW1.22 - Finalize RFC Package	5	5	10-Apr-18	16-Apr-18	329	🗓 RW1.22 + Finalize RFC Package
W1.22.1550	RW1.22 - Release for Construction (RFC) Submittal to CJV	0	0		16-Apr-18	329	♦ RW1.22 - Release for Construction (RFC) Submittal to CUV
W1.22.1560	RW1.22 - CJV Document Processing	5	5	17-Apr-18	23-Apr-18	329	II: RW1;22 - CJV Document Processing
■ W1.22.1570	RW1.22 - Release for Construction (RFC) Submittal to CDOT	0	0		23-Apr-18	329	♦ RW1;22 - Release for Construction;(RFC); Submittal to CDOT
W1.22.1580	RW1.22 - CDOT Review - RFC	15	15	24-Apr-18	14-May-18	329	□ RW1.22 + CDOT Review - RFC
■ W1.22.1590	RW1.22 - Comment Resolution Meeting	1	1	15-May-18	15-May-18	329	I RW1.22 - Comment Resolution Meeting
■ W1.22.1600	RW1.22 - Acceptance	0	0		15-May-18	329	◆ RW1.22 - Acceptance
W1.22.1610	RW1.22 - Final	5	5	16-May-18	-	329	□ RW1:22 - Final
W1.22.1620	RW1.22 - RFC Documents to Field	0	0	1 1, 1	22-May-18	329	♦ RW1:22 - RFC Documents to Field
RW1.23 - Josephine to C		140	140	02-Nov-17	22-May-18	329	
	o Cover South - Structural Concept Reports / Plans	38	38	02-Nov-17		340	
W1.23.1030	RW1.23 - Conceptual Design / Layout	3	3	02-Nov-17		301	I RW1.23 - Conceptual Design / Layout
W1.23.1000	RW1.23 - Structural Concept Reports / Plans	37	37	03-Nov-17	28-Dec-17	340	RW 1.23:- Structural Concept Reports / Plans:
W1.23.1010	RW1.23 - Preliminary Geotechnical Report	5	5	03-Nov-17	09-Nov-17	305	1 RW1.23 - Preliminary Geotechnical Report
W1.23.1020	RW1.23 - Roadway Alignment / Profile	2	2	03-Nov-17	06-Nov-17	301	1 RW1.23 - Roadway Alignment / Profile
W1.23.1040	RW1.23 - Concept Plans	5	5	07-Nov-17	13-Nov-17	301	II RW1.23 + Concept Plans
W1.23.1050	RW1.23 - Concept Report	5	5	07-Nov-17	13-Nov-17	301	ID RW1.23 - Concept Report
W1.23.1060	RW1.23 - Prepare Concept Package	2	2	14-Nov-17	15-Nov-17	301	I RW1.23 - Prepare Concept Package
W1.23.1070	RW1.23 - QC / CJV / Interdiscipline	5	5	16-Nov-17	22-Nov-17	340	RW1:23 - QC//CJV / Interdiscipline
W1.23.1100	RW1.23 - Finalize Structural Concept Reports / Plans	3	3	27-Nov-17	29-Nov-17	340	I RW1:23:-Finalize Structural Concept Reports / Plans
W1.23.1100 W1.23.1110	RW1.23 - Submit Structural Concept Reports and Plans to CJV	0	0	27-1107-17	29-Nov-17	340	◆ RW1.23Submit Structural Concept Reports and Plans to CJV
W1.23.1110	11W 1.25 - Submit Structural Concept Treports and Flans to Cov	0			29-1100-17	340	▼ ITW I.23 - Gubrini Gridettirali Guriepti riepti islanti i iaris to Cuv
■ W1.23.1130	RW1.23 - CJV Document Processing	5	5	30-Nov-17	06-Dec-17	340	RW1.23 - CJV Document Processing
W1.23.1160	RW1.23 - Submit Structural Concept Reports and Plans to CDOT	0	0	00 1404 17	06-Dec-17	340	◆ RW1.23 - Submit Structural Concept Reports and Plans to CDOT
	DWG CDOT D			07.0 47	00 D 17		
W1.23.1170 W1.23.1200	RW1.23 - CDOT Review RW1.23 - Comment Resolution Meeting (Optional)	15	15	07-Dec-17 28-Dec-17	28-Dec-17 28-Dec-17	340 340	F RW1.23:-CDOT Review [RW1.23:-Comment Resolution Meeting: (Optional):
	o Cover South - Preliminary (30% Level) Plan Package	34	34	09-Nov-17		329	(1744 1.45 - Continent resolution rigering (Optional)
W1.23.1180	RW1.23 - 30% Design	34	34	09-Nov-17		329	: RW1:23:-30% Design
W1.23.1180	RW1.23 - 90% Design	5	5	09-Nov-17	15-Nov-17	301	II RW1.23 - Preliminary 30% Plan Package
W1.23.1190	RW1.23 - QC / CJV / Interdiscipline	5	5	16-Nov-17	22-Nov-17	301	RW1.23 - QC / CUV / Interdiscipline
W1.23.1240	RW1.23 - Finalize	5	5	27-Nov-17	01-Dec-17	301	I RW1.23 - GC/ CDV / Interdiscipline
W1.23.1250	RW1.23 - Preliminary (30% Level)Plan Package Submittal	0	0	27-NOV-17	01-Dec-17	301	
		-		04-Dec-17	01-Dec-17 08-Dec-17		
W1.23.1270 W1.23.1280	RW1.23 - CJV Document Processing RW1.23 - Submit Preliminary (30% Level)Plan Package to CDOT	5	5	04-Dec-17	08-Dec-17 08-Dec-17	301 301	
W1.23.1290	RW1.23 - CDOT Review - 30%	14	14	11-Dec-17	29-Dec-17	329	□ RW1.23CDOT:Review - 30%
W1.23.1330	RW1.23 - Comment Resolution Meeting (Optional)	1	1	29-Dec-17	29-Dec-17	329	(RW1.23:-Comment Resolution Meeting (Optional)
	o Cover South - Final (100% Level) Plan Package	57	57	02-Jan-18		329	
W1.23.1120	RW1.23 - 100% Design	57	57	02-Jan-18	21-Mar-18	329	RW1;23 - 100% Design
W1.23.1140	RW1.23 - Final Geotechnical Report	5	5	02-Jan-18	08-Jan-18	329	📗 🗓 RW1.23 - Final Geotechnical Report
W1.23.1150	RW1.23 - Roadway Geometry Check	3	3	02-Jan-18	04-Jan-18	329	I RW1.23 - Roadway Geometry Check
■ W1.23.1260	RW1.23 - Prepare 100% Design	10	10	02-Jan-18	15-Jan-18	329	□ RW1.23 - Prepare 100% Design
■ W1.23.1300	RW1.23 - Internal 60% Design Package	0	0		15-Jan-18	329	♦ RW;1.23 - Internal;60% Design Package
■ W1.23.1310	RW1.23 - Independent Design Check	5	5	16-Jan-18	22-Jan-18	329	II: RW1:23:- Independent Design Check
■ W1.23.1320	RW1.23 - Comment Resolution Meeting	1	1	23-Jan-18	23-Jan-18	329	li RW1:23:- Comment Resolution:Meeting:
■ W1.23.1340	RW1.23 - Drawing Revisions (CADD)	3	3	26-Jan-18	30-Jan-18	329	I RW1.23 - Drawing Revisions (CADD)
■ W1.23.1350	RW1.23 - Design Revisions	3	3	26-Jan-18	30-Jan-18	329	I RW1.23 - Design Revisions
W 1.23.1360	RW1.23 - Special Provisions	2	2	29-Jan-18	30-Jan-18	329	RW1:23 - Special Provisions
W 1.23.1370	RW1.23 - 100% Plan Package	5	5	31-Jan-18	06-Feb-18	329	I RW1.23 - 100% Plan Package:
W1.23.1380	RW1.23 - QC / CJV / Interdiscipline	5	5	07-Feb-18	13-Feb-18	329	II: RW1.23 + QC / CJV / Interdiscipline:
g Level of Effort	Remaining Work	0 E1	ITD	A 1 70			
vel of Effort	Critical Remaining Work	CEI	NIK	AL 70			© ♥ Central 70
	-	F	Page 94 o	of 399			Front Range
rk ♦ •	Milestone			l Activities			Mobility Group



Activity ID		Activity Name	Orgl Dur	Rem Dur	Start	Finish	Total		2018 2019 2020 2021 2022 2023 2024
							Float		2018 2019 2020 2021 2022 2023 2024 3
	W1.23.1410	RW1.23 - Final Design	5	5	14-Feb-18	20-Feb-18	329		II. RW1;23 - Final Design
	■ W1.23.1420	RW1.23 - Submit Final (100% Level) Plan Package to CJV	0	0		20-Feb-18	329		RW1:23 - Submit Final (100% Level) Plan Package to CJV
	■ W1.23.1430	RW1.23 - CJV Document Processing	5	5	21-Feb-18	27-Feb-18	329		■ RW1.23 - CJV Dodument Processing
	W1.23.1440	RW1.23 - Submit Final (100% Level) Plan Package to CDOT	0	0		27-Feb-18	329		♦ RW1.23:-Submit Final (100% Level) Plan Package to CDOT
	W1.23.1450	RW1.23 - CDOT Review - 100%	15	15	28-Feb-18	20-Mar-18	329	-1 : : :	□ RW1;23 - CDOT Review - 100%
	W1.23.1480	RW1.23 - Comment Resolution Meeting (Mandatory)	1	1	21-Mar-18		329	#	II: RW1;23 - Comment Resolution:Meeting (Mandatory):
		o Cover South - Release for Construction (RFC)	49	49	15-Mar-18			1 1 1	
	W1.23.1460	RW1.23 - Release for Construction (RFC)	49	49	15-Mar-18	22-May-18	329	- 1 1 1	RW1.23 - Release for Construction (RFC)
	W1.23.1470	RW1.23 - Design/Drawings Revisions	10	10	15-Mar-18	28-Mar-18	329		□ RW1.23 - Design/Drawings Revisions
	W1.23.1490	RW1.23 - Update Special Provisions	5	5	22-Mar-18	28-Mar-18	329		RW1.23 - Update Special Provisions: REST
	W1.23.1500	RW1.23 - RFC Documents	3	3	29-Mar-18	02-Apr-18	329	4 - 4 - 4	1 RW1.23 -RFC Documents
	W1.23.1510	RW1.23 - QC / CJV / Interdiscipline	5	5	03-Apr-18	09-Apr-18	329	1 1 1	I RW1.23 - QC / CJV;//Interdiscipline
	W1.23.1540	RW1.23 - Finalize RFC Package	5	5	10-Apr-18	16-Apr-18	329	1 1 1	II. RW1 23 - Finalize RFC Package
	W1.23.1550	RW1.23 - Release for Construction (RFC) Submittal to CJV RW1.23 - CJV Document Processing	5	5	17-Apr-18	16-Apr-18	329 329	1 1 1	RW1.23 - Release for Construction (RFC) Submittal to CUV RW1.23 - CJV Document Processing
	W1.23.1560 W1.23.1570	RW1.23 - Release for Construction (RFC) Submittal to CDOT	0	0	17-Api-16	23-Apr-18 23-Apr-18	329	- 1	
	W1.23.1370	NW 1.23 - Release for Construction (RFC) Submittal to CDO1	0	0		23-Api-16	329		¬νν1,25 - η είε μας Είοι Ο Ο Ιολί τυταίο τις (η Γολή βαρτή πίμαι 1.0 ο Ο Ο Ο Ι
	■ W1.23.1580	RW1.23 - CDOT Review - RFC	15	15	24-Apr-18	14-May-18	329	1-1-1-1	□ RW1.23 - CDOT Review - RFC
	W1.23.1590	RW1.23 - Comment Resolution Meeting	1	1	15-May-18	15-May-18	329	-11 : : : :	II. RW1.23 - Comment Resolution Meeting
	W1.23.1600	RW1.23 - Acceptance	0	0	10 May 10	15-May-18	329		➤ RW1.23 - Acceptance
	W1.23.1610	RW1.23 - Final	5	5	16-May-18	22-May-18	329	1 1 1	III RW1\23 - Final
	W1.23.1620	RW1.23 - RFC Documents to Field	0	0		22-May-18	329		♦ RW1:23 - RFC Documents to Field
	RW1.24 - Josephine to C		142	142	31-Oct-17	22-May-18	329	+	
		o Cover North - Structural Concept Reports / Plans	37	37			340		
	■ W1.24.1000	RW1.24 - Structural Concept Reports / Plans	37	37	03-Nov-17	28-Dec-17	340		RW 1:24:- Structural Concept Reports / Plans:
	■ W1.24.1010	RW1.24 - Preliminary Geotechnical Report	5	5	03-Nov-17	09-Nov-17	302		1 RW1.24 - Preliminary Geotechnical Report
	■ W1.24.1020	RW1.24 - Roadway Alignment / Profile	2	2	07-Nov-17	08-Nov-17	310		I RW 1.24 - Roadway Alignment / Profile
	■ W1.24.1030	RW1.24 - Conceptual Design / Layout	3	3	07-Nov-17	09-Nov-17	302		I RW1.24 - Conceptual Design / Layout
	■ W1.24.1040	RW1.24 - Concept Plans	5	5	10-Nov-17	16-Nov-17	302	1111	II RW1 24 - Concept Plans
	■ W1.24.1050	RW1.24 - Concept Report	5	5	10-Nov-17	16-Nov-17	302		II: RW1.24 + Concept Report
	W 1.24.1060	RW1.24 - Prepare Concept Package	2	2	17-Nov-17	20-Nov-17	302		RW1.24 - Prepare Concept Package
	W 1.24.1070	RW1.24 - QC / CJV / Interdiscipline	5	5	21-Nov-17	29-Nov-17	340		II ·FIW1.24- ·QC / CJV / Interdiscipline
	W 1.24.1100	RW1.24 - Finalize Structural Concept Reports / Plans	3	3	30-Nov-17	04-Dec-17	340		I RW1.24 - Finalize Structural Concept Reports / Plans
	■ W1.24.1110	RW1.24 - Submit Structural Concept Reports and Plans to CJV	0	0		04-Dec-17	340		♦ RW1.24 - Submit Structural Concept Reports and Plans to CJV
								1	
	W1.24.1120	RW1.24 - CJV Document Processing	4	4	05-Dec-17	08-Dec-17	340	-11 1 1 1	II : RW1.24 - CUV: Document Processing:
	■ W1.24.1130	RW1.24 - Submit Structural Concept Reports and Plans to CDOT	0	0		08-Dec-17	340		; ♦: RW1.24 - Submit Structural Concept Reports and Plans to CDOT:
		DW4.04 ODOT D		10	44.5.47	00.0 47	0.40	4	
	W1.24.1140	RW1.24 - CDOT Review	13	13	11-Dec-17	28-Dec-17	340		□ RW1.24; CDOT Review
	W1.24.1170	RW1.24 - Comment Resolution Meeting (Optional)	1	1	28-Dec-17	28-Dec-17	340	1 1 1	I RW1.24:-Comment Resolution Meeting (Optional)
	W1.24 - Josephine to	o Cover North - Preliminary (30% Level) Plan Package	41	41		29-Dec-17			
	W1.24.1160 W1.24.1160	RW1.24 - 30% Design RW1.24 - Preliminary 30% Plan Package	41 15	41 15	31-Oct-17 31-Oct-17	29-Dec-17	329 302	1	RW1:24;-30% Design
	W1.24.1160 W1.24.1200	RW1.24 - Preliminary 50% Plan Package	5	5	21-Nov-17	20-Nov-17 29-Nov-17	302		■ FW1:24:-QC /:CJV / Interdiscipline
	W1.24.1200 W1.24.1230	RW1.24 - Finalize	3	3	30-Nov-17	04-Dec-17	302		I RW1.24 - Finalize
	W1.24.1240	RW1.24 - Preliminary (30% Level)Plan Package Submittal	0	0	30-1400-17	04-Dec-17 04-Dec-17	302		♦ RW1.24 - Préliminary (30% Level)Plan Package Submittal
	W1.24.1250	RW1.24 - CJV Document Processing	5	5	05-Dec-17	11-Dec-17	302	- 1 1 1 1	I RW1.24 - CJV Document Processing
	W1.24.1280	RW1.24 - Submit Preliminary (30% Level)Plan Package to CDOT	0	0	00 Dec 17	11-Dec-17	302	- 1 1 1	◆ RW1.24 - Submit Preliminary (30% Level) Plan Package to CDOT
	VV 1.2 1. 1200	THE TENENT CONTINUE OF THE CON				11 200 17	002		<u> </u>
	W1.24.1290	RW1.24 - CDOT Review - 30%	13	13	12-Dec-17	29-Dec-17	329		□ RW1.24:-CDOT:Review + 30%
	W1.24.1330	RW1.24 - Comment Resolution Meeting (Optional)	1	1	29-Dec-17	29-Dec-17	329		I RW 1.24:-Comment Resolution Meeting (Optional)
		o Cover North - Final (100% Level) Plan Package	62	62		21-Mar-18	329		3,1,1,1,1,1,1,1,1,1,1,1,1,1,1,1,1,1,1,1
	W1.24.1210	RW1.24 - 100% Design	62	62	22-Dec-17	21-Mar-18	329		RW1:24 - 100% Design
	■ W1.24.1220	RW1.24 - Prepare 100% Design	15	15	22-Dec-17	15-Jan-18	329	- : : :	□ RW1.24 - Prepare 100% Design
	■ W1.24.1260	RW1.24 - Final Geotechnical Report	5	5	02-Jan-18	08-Jan-18	329	- 1 1 1	D : RW1.24 - Final Geotechnical Report
	■ W1.24.1270	RW1.24 - Roadway Geometry Check	3	3	02-Jan-18	04-Jan-18	331		I RW1.24 - Roadway Gebmetry Check
	■ W1.24.1300	RW1.24 - Internal 60% Design Package	0	0		15-Jan-18	329	- 1 1 1	NW1.24 - Internal 60% Design Package
	■ W1.24.1310	RW1.24 - Independent Design Check	5	5	16-Jan-18	22-Jan-18	329		II RW1;24- Independent Design Check
	■ W1.24.1320	RW1.24 - Comment Resolution Meeting	1	1	23-Jan-18	23-Jan-18	329		RW1;24 - Comment Resolution Meeting
	■ W1.24.1340	RW1.24 - Drawing Revisions (CADD)	3	3	26-Jan-18	30-Jan-18	329		I RW1.24 - Drawing Revisions (CADD)
	W1.24.1350	RW1.24 - Design Revisions	3	3	26-Jan-18	30-Jan-18	329	\mathbb{L}^{m}	I :RW1.24-:Design Revisions
			-					$\overline{}$	
Remaini	ng Level of Effort	Remaining Work	CEN	ITD	AL 70				Central 70
Actual Le	evel of Effort	Critical Remaining Work	CEI	4 1 L	AL /U				
Actual W	/ork ♠ ₫	▶ Milestone		Page 95 o					Front Range
/ lotaal V	• • • • • • • • • • • • • • • • • • • •		TASK	(filter: All	Activities				Mobility Group



)	Activity Name	Orgl Dur	Rem Dur	Start	Finish	Total	7 0040 0040 0000 0004 0000 0000
						Float 201	7 2018 2019 2020 2021 2022 2023 20
W1.24.1360	RW1.24 - Special Provisions	2	2	29-Jan-18	30-Jan-18	329	RW1.24; -Special Provisions
W1.24.1370	RW1.24 - 100% Plan Package	5	5	31-Jan-18	06-Feb-18	329	□ RW1.24 - 100% Plan Package:
W1.24.1380	RW1.24 - QC / CJV / Interdiscipline	5	5	07-Feb-18	13-Feb-18	329	II RW1.24 + QC / CJV / Interdiscipline:
W1.24.1410	RW1.24 - Final Design Package	5	5	14-Feb-18	20-Feb-18	329	RW1.24 - Final Design Package
W1.24.1410 W1.24.1420	RW1.24 - Final Design Frackage RW1.24 - Submit Final (100% Level) Plan Package to CJV	0	0	14-1 60-10	20-Feb-18	329	
	` ' '			01 Fab 10		:	♦ RW1;24 - Submit Final (100% Level) Plan Package to CJV
W1.24.1430	RW1.24 - CJV Document Processing	5	5	21-Feb-18	27-Feb-18	329	II RW1.24:-CJV Document Processing
■ W1.24.1440	RW1.24 - Submit Final (100% Level) Plan Package to CDOT	0	0		27-Feb-18	329	. ♦ RW1:24:-:Submit Final (100% Level) Plan Package to:CDOT:
■ W1.24.1450	RW1.24 - CDOT Review - 100%	15	15	28-Feb-18	20-Mar-18	329	□: RW1:24 - CDOT Review - 1:00%:
■ W1.24.1480	RW1.24 - Comment Resolution Meeting (Mandatory)	1	1	21-Mar-18		329	RW1:24 - Comment Resolution:Meeting (Mandatory)
RW1.24 - Josephine t	to Cover North - Release for Construction (RFC)	49	49	15-Mar-18	22-May-18	329	
W 1.24.1460	RW1.24 - Release for Construction (RFC)	49	49	15-Mar-18	22-May-18	329	RW1;24: Release for Construction (RFC)
W 1.24.1470	RW1.24 - Design/Drawings Revisions	10	10	15-Mar-18	28-Mar-18	329	🗓 RW 1.24 - Design/Drawings Revisions
W1.24.1490	RW1.24 - Update Special Provisions	5	5	22-Mar-18	28-Mar-18	329	II RW 1.24:- Update Special Provisions:
W1.24.1500	RW1.24 - RFC Documents	3	3	29-Mar-18	02-Apr-18	329	RW1.24 - RFC Documents
W1.24.1510	RW1.24 - QC / CJV / Interdiscipline	5	5	03-Apr-18	09-Apr-18	329	II RW1.24 - QC / CJV:/ Interdiscipline
W1.24.1540	RW1.24 - Finalize RFC Package	5	5	10-Apr-18	16-Apr-18	329	IL RW1.24 - Finalize RFC Package
W1.24.1550	RW1.24 - Release for Construction (RFC) Submittal to CJV	0	0	10710110	16-Apr-18	329	◆ RW:1.24 - Release for Construction (REC) Submittal to:CJV
		5		17 Anii 10	· · · · · · · · · · · · · · · · · · ·	329	
W1.24.1560	RW1.24 - CJV Document Processing		5	17-Apr-18	23-Apr-18		II RW1:24 - CJV Document Processing
■ W1.24.1570	RW1.24 - Release for Construction (RFC) Submittal to CDOT	0	0		23-Apr-18	329	→ RW1:24 - Release for Construction (RFC) Submittal to CDOT
							<u></u>
■ W1.24.1580	RW1.24 - CDOT Review - RFC	15	15	24-Apr-18	14-May-18	329	. □ RW1:24 - CDOT Review - RFC
■ W1.24.1590	RW1.24 - Comment Resolution Meeting	1	1	15-May-18	15-May-18	329	II. RW1.24 - Comment Resolution Meeting
W1.24.1600	RW1.24 - Acceptance	0	0		15-May-18	329	♦ RW1:24 - Acceptance
W1.24.1610	RW1.24 - Final	5	5	16-May-18	22-May-18	329	II RW1:24- Final
W1.24.1620	RW1.24 - RFC Documents to Field	0	0		22-May-18	329	♦ RW1:24 - RFC Documents to Field:
RW1.25 - Clayton Street	t to Fillmore South	142	142	02-Nov-17	24-May-18	327	
	reet to Fillmore South - Structural Concept Reports / Plans	40	40		02-Jan-18	347	
W1.25-1020	RW1.25 - Structural Concept Reports / Plans		40	02-Nov-17		347	BW1.25 - Structural Concept Reports / Plans
	···	40	-				
W1.25.1000	RW1.25 - Preliminary Geotechnical Report	5	5	02-Nov-17	08-Nov-17	361	II RW1.25 - Preliminary Geptechnical Report
W1.25.1010	RW1.25 - Conceptual Design / Layout	3	3	02-Nov-17	06-Nov-17	301	I RW1.25 - Canceptual Design / Layout
■ W1.25.1030	RW1.25 - Roadway Alignment / Profile	2	2	03-Nov-17	06-Nov-17	301	1 RW1.25 - Roadway Alignment / Profile
■ W1.25.1040	RW1.25 - Concept Plans	5	5	07-Nov-17	13-Nov-17	301	III RWi1:25 - Concept Plans
■ W1.25.1050	RW1.25 - Concept Report	5	5	07-Nov-17	13-Nov-17	301	II RW1:25 - Conoept Report
W1.25.1060	RW1.25 - Prepare Concept Package	2	2	14-Nov-17	15-Nov-17	301	RW1.25 + Prepare Concept Package:
W1.25.1070	RW1.25 - QC / CJV / Interdiscipline	5	5	16-Nov-17	22-Nov-17	346	II: RW1:25 - QC / CUV / Interdiscipline
W1.25.1100	RW1.25 - Finalize Structural Concept Reports / Plans	5	5	27-Nov-17	01-Dec-17	346	□ RW1.25 - Finalize Structural Concept Reports / Plans
W1.25.1110	RW1.25 - Submit Structural Concept Reports and Plans to CJV	0	0		01-Dec-17	346	◆ RW1.25 - Submit Structural Concept Reports and Plans to CJV
W1.25.1110	11171.25 Custinit Structural Consopt Hoporto and Figure to Cov				01 200 17		7
■ W1.25.1140	RW1.25 - CJV Document Processing	5	5	04-Dec-17	08-Dec-17	347	1 RW1.25 - CJV Document Processing
W1.25.1170	RW1.25 - Submit Structural Concept Reports and Plans to CDOT	0	0	04 000 17	08-Dec-17	347	RW1.25 - Submit Structural Concept Reports and Plans to CDOT
W1.25.1170	NW 1.25 - Subitilit Structural Concept Reports and Flans to CDO I	0	0		06-Dec-17	347	And the state of t
- W4 05 4400	DW4 of ODOT D			11.5 17	00.1.40		
W1.25.1180	RW1.25 - CDOT Review	15	15	11-Dec-17	02-Jan-18	347	□ :RW1.25 -: CDOT: Review I :RW1.25 -: Comment:Resolution Meeting (Optional)
W1.25.1240	RW1.25 - Comment Resolution Meeting (Optional)	1	1	02-Jan-18	02-Jan-18	347	::::::::::::::::::::::::::::::::::::::
	reet to Fillmore South - Preliminary (30% Level) Plan Package	34	34		29-Dec-17	327	
W1.25.1210	RW1.25 - 30% Design	34	34	09-Nov-17	29-Dec-17	327	RW1.25-30% Design
W1.25.1220	RW1.25 - Preliminary 30% Plan Package	5	5	09-Nov-17	15-Nov-17	301	□ RW1.25 - Preliminary 30% Plan Package
■ W1.25.1270	RW1.25 - QC / CJV / Interdiscipline	5	5	16-Nov-17	22-Nov-17	301	II RW1;25 - QC;/CJV / Interdiscipline
W1.25.1280	RW1.25 - Finalize	3	3	27-Nov-17	29-Nov-17	301	I. RW1.25,∹Finalize
W1.25.1290	RW1.25 - Preliminary (30% Level)Plan Package Submittal	0	0		29-Nov-17	301	♦ RW1.25:-Preliminary (30% Level) Plan Package; Submittal
W1.25.1300	RW1.25 - CJV Document Processing	5	5	04-Dec-17	08-Dec-17	301	1 RW1.25 - CJV Document Processing
	•			04-Dec-17			
■ W1.25.1310	RW1.25 - Submit Preliminary (30% Level)Plan Package to CDOT	0	0		08-Dec-17	301	♦ RW1.25 - Submit Prefiminary (30% Level) Plan Package to CDOT
	DW4 of ODOT D :			11.5 :=	00 7 :=		
W1.25.1320	RW1.25 - CDOT Review - 30%	14	14	11-Dec-17	29-Dec-17	327	□ RW1.25-CDOTReview-30%
W1.25.1350	RW1.25 - Comment Resolution Meeting (Optional)	1	1	29-Dec-17	29-Dec-17	327	(RW1:25:-Comment Resolution Meeting (Optional)
RW1.25 - Clayton Str	reet to Fillmore South - Final (100% Level) Plan Package	59	59	02-Jan-18	23-Mar-18	327	
W1.25.1120	RW1.25 - 100% Design	59	59	02-Jan-18	23-Mar-18	327	EW1.25 - 100% Design
W1.25.1130	RW1.25 - Prepare 100% Design	10	10	02-Jan-18	15-Jan-18	327	RW1.25 - Prepare 100% Design
W1.25.1150	RW1.25 - Final Geotechnical Report	5	5	02-Jan-18	08-Jan-18	327	I RW1.25 - Final Geotechnical Report
W1.25.1160	RW1.25 - Roadway Geometry Check	3	3	02-Jan-18	04-Jan-18	327	I RW1.25 - Roadway Geometry Check
W1.25.1100	RW1.25 - Internal 60% Design Package	0	0	5 <u></u> 5 <u>0</u> 5011 10	15-Jan-18	327	♦ RW1.25 - Internal 60% Design Package
	0 0			16 low 10			
■ W1.25.1200	RW1.25 - Independent Design Check	5	5	16-Jan-18	22-Jan-18	327	II: RW1:25:- Independent Design Check
	· · · · · · ·					I	
Remaining Level of Effort	Remaining Work	CEI	JTR	AL 70			co ♥ Central 70
Actual Level of Effort	Critical Remaining Work						
	◆ Milestone	F	Page 96 o	f 399			Front Range
Actual VVOIR	▼ IVIIIOGIOTIC	TASK	(filter: All	Activities			Mobility Group



Activity ID		Activity Name	Orgl Dur	Rem Dur	Start	Finish	Total	
							Float 201	7 2018 2019 2020 2021 2022 2023 2024
	W1.25.1230	RW1.25 - Comment Resolution Meeting	1	1	23-Jan-18	23-Jan-18	327	
	W1.25.1330	RW1.25 - Drawing Revisions (CADD)	3	3	26-Jan-18	30-Jan-18	327	I RW1.25 - Drawing Revisions (CADD)
	W1.25.1340	RW1.25 - Design Revisions	3	3	26-Jan-18	30-Jan-18	327	RW1.25 - Design Revisions
	W1.25.1360	RW1.25 - Special Provisions	2	2	29-Jan-18	30-Jan-18	327	I RW1.25 - Special Provisions
	W1.25.1370	RW1.25 - 100% Plan Package	5	5	31-Jan-18	06-Feb-18	327	II RW1.25 - 100% Plan Package
	W1.25.1380	RW1.25 - QC / CJV / Interdiscipline	5	5	07-Feb-18	13-Feb-18	327	II. RW1.25 - QC / CJV / Interdiscipline
	W1.25.1410	RW1.25 - Final Design	7	7	14-Feb-18	22-Feb-18	327	II. RW1:25 - Final Design
	W1.25.1420	RW1.25 - Submit Final (100% Level) Plan Package to CJV	0	0		22-Feb-18	327	♦ RW1:25 - Submit Final (100% Level) Plan Package to CUV
	W1.25.1430	RW1.25 - CJV Document Processing	5	5	23-Feb-18	01-Mar-18	327	I RW1.25 - CJV Document Processing
	W1.25.1440	RW1.25 - Submit Final (100% Level) Plan Package to CDOT	0	0		01-Mar-18	327	♦ RW1.25;-Submit Final (100% Level) Plan Package to CDOT
	■ W1.25.1450	RW1.25 - CDOT Review - 100%	15	15	02-Mar-18	22-Mar-18	327	☐ RW1;25 - CDOT Review - 100%
	W1.25.1480	RW1.25 - Comment Resolution Meeting (Mandatory)	1	1	23-Mar-18	-	327	I: RW1,25 - Comment Resolution Meeting (Mandatory)
		eet to Fillmore South - Release for Construction (RFC)	49	49		24-May-18	327	
	W1.25.1460	RW1.25 - Release for Construction (RFC)	49	49	19-Mar-18	24-May-18	327	RW1.25:- Release for Construction (RFC)
	W1.25.1470	RW1.25 - Design/Drawings Revisions	10	10	19-Mar-18	30-Mar-18	327	RW1.25 - Design/Drawings Revisions
	W1.25.1490	RW1.25 - Update Special Provisions	5	5	26-Mar-18	30-Mar-18	327	RW1.25;- Update Special Provisions:
	W1.25.1500	RW1.25 - RFC Documents	3	3	02-Apr-18	04-Apr-18	327	RW1.25 - RFC Documents
	W1.25.1510	RW1.25 - QC / CJV / Interdiscipline	5	5	05-Apr-18	11-Apr-18	327	1 RW1.25 - QC / CJV./Interdisciptine
	W1.25.1510 W1.25.1540	RW1.25 - Finalize RFC Package	5	5	12-Apr-18	· ·	327	II RW1:25 - Finalize RFC Package
		0			12-Api-10	18-Apr-18		
	W1.25.1550	RW1.25 - Release for Construction (RFC) Submittal to CJV	0	0	10.410	18-Apr-18	327	→ RW1,25 - Release for Construction (RFC) Submittal to CJV
	W1.25.1560	RW1.25 - CJV Document Processing	5	5	19-Apr-18	25-Apr-18	327	II RW1:25:- CJV Document Processing
	W1.25.1570	RW1.25 - Release for Construction (RFC) Submittal to CDOT	0	0		25-Apr-18	327	. ♦ RW1:25:- Release for Construction (RFC) Submittal to CDOT
	W1.25.1580	RW1.25 - CDOT Review - RFC	15	15	26-Apr-18	16-May-18	327	□ RW1.25 - CDOT Review - RFC
	W 1.25.1590	RW1.25 - Comment Resolution Meeting	1	1	17-May-18	17-May-18	327	II. RW:1:25 - Comment Resolution Meeting
	W1.25.1600	RW1.25 - Acceptance	0	0		17-May-18	327	● RW1:25 - Acceptance
	W1.25.1610	RW1.25 - Final	5	5	18-May-18	24-May-18	327	II RW1:25- Final
	■ W1.25.1620	RW1.25 - RFC Documents to Field	0	0		24-May-18	327	♦ RW1:25- RFC Documents to Field
	RW1.26 - Clayton Street	to Fillmore North	144	144	27-Oct-17	22-May-18	329	
		eet to Fillmore North - Structural Concept Reports / Plans	38	38	03-Nov-17	29-Dec-17	350	
	W1.26.1000	RW1.26 - Structural Concept Reports / Plans	38	38	03-Nov-17	29-Dec-17	350	RW1.26:-Structural Concept Reports / Plans
	W1.26.1010	RW1.26 - Preliminary Geotechnical Report	5	5	03-Nov-17	09-Nov-17	306	II RW1.26 - Preliminary Geotechnical Report
	W1.26.1020	RW1.26 - Roadway Alignment / Profile	2	2	03-Nov-17	06-Nov-17	309	J. RW1.26 - Roadway Alignment / Profile
	W1.26.1030	RW1.26 - Conceptual Design / Layout	3	3	03-Nov-17	07-Nov-17	301	J RW1.26 - Canceptual Design / Layout
	W1.26.1040	RW1.26 - Concept Plans	5	5	08-Nov-17	14-Nov-17	301	III RWI1.26 + Concept Plans
	W1.26.1050	RW1.26 - Concept Report	5	5	08-Nov-17	14-Nov-17	301	III RW/1.26 - Concept Report
	W1.26.1060	RW1.26 - Prepare Concept Package	2	2	15-Nov-17	16-Nov-17	301	I RW1.26 - Prepare Concept Package
	W1.26.1070	RW1.26 - QC / CJV / Interdiscipline	5	5	17-Nov-17	27-Nov-17	344	I RW1:26-QC / CJV / Interdiscipline
	W1.26.1100	RW1.26 - Finalize Structural Concept Reports / Plans	3	3	28-Nov-17	30-Nov-17	344	RW1.26:-Finalize Structural Concept Reports / Plans
	W1.26.1110	RW1.26 - Submit Structural Concept Reports and Plans to CJV	0	0	20110117	30-Nov-17	344	◆ RW1:26;- Submit Structural Concept Reports; and Plans; to CJV
	■ W1.26.1120	RW1.26 - CJV Document Processing	5	5	01-Dec-17	07-Dec-17	350	II :RW1.26 -; CJV:Document Processing
	W1.26.1120 W1.26.1130	RW1.26 - Submit Structural Concept Reports and Plans to CDOT	0	0	01-Dec-17		350	♦ RW1.26 - Submit Structural Concept Reports and Plans to CDOT
	■ W1.26.1130	RW 1.26 - Submit Structural Concept Reports and Plans to CDO I	0	U		07-Dec-17	350	→ HW1.26 - Submit Structural Concept Reports and Plans to CDO1
	■ W1.26.1140	RW1.26 - CDOT Review	15	15	08-Dec-17	29-Dec-17	350	□ RW1.26CDOT Review
	W1.26.1170	RW1.26 - Comment Resolution Meeting (Optional)	10	10	29-Dec-17	29-Dec-17 29-Dec-17	350	RW1.26Comment Resolution Meeting (Optional)
		eet to Fillmore North - Preliminary (30% Level) Plan Package	10	40				r nw i.20- Comment nesolution Meeting (Φρίοπαι)
			43	43	27-Oct-17		329	CHAIR CONTRACTOR CONTR
	W1.26.1150	RW1.26 - 30% Design	43	43	27-Oct-17	29-Dec-17	329	RW1,26-30% Design
	W1.26.1160	RW1.26 - Preliminary 30% Plan Package	15	15	27-Oct-17	16-Nov-17	301	RW1.26 - Preliminary:30% Plan: Package
	W1.26.1200	RW1.26 - QC / CJV / Interdiscipline	5	5	17-Nov-17	27-Nov-17	301	
	W1.26.1230	RW1.26 - Finalize	4	4	28-Nov-17	01-Dec-17	301	I RW1.26 - Finalize
	W1.26.1240	RW1.26 - Preliminary (30% Level)Plan Package Submittal	0	0		01-Dec-17	301	♦ RW1.26 - Prelimínary (30% Level)P(an Package Submittal
	W1.26.1250	RW1.26 - CJV Document Processing	5	5	04-Dec-17	08-Dec-17	301	II RW1.26 - CJV; Dopument Processing
	■ W1.26.1280	RW1.26 - Submit Preliminary (30% Level)Plan Package to CDOT	0	0		08-Dec-17	301	◆ RW1.26 - \$ubmit Preliminary (30% Level)Plan Pabkage to CDOT
	■ W1.26.1290	RW1.26 - CDOT Review - 30%	14	14	11-Dec-17	29-Dec-17	329	::::: IDL::RW1.26:-:CDIOT::Review + 30%
	W1.26.1330	RW1.26 - Comment Resolution Meeting (Optional)	1	1	29-Dec-17	29-Dec-17	329	RW1.26:-Comment Resolution Meeting (Optional):
		eet to Fillmore North - Final (100% Level) Plan Package	62	62	22-Dec-17		329	
	W1.26.1210	RW1.26 - 100% Design	62	62	22-Dec-17	21-Mar-18	329	□□□ : RW1;26 - 100% Design
	W1.26.1220	RW1.26 - Prepare 100% Design	15	15	22-Dec-17	15-Jan-18	329	□ RW:1.26 + Prepare 100% Design
	W1.26.1260	RW1.26 - Final Geotechnical Report	5	5	02-Jan-18	08-Jan-18	329	RW1.26 - Final Geotechnical Report
			-	-			1 11 1	
Rema	aining Level of Effort	Remaining Work	CEN	ITP	AL 70			© Central 70
Actua	al Level of Effort	Critical Remaining Work						
Actua	al Work ◆	◆ Milestone		age 97 o				Front Range
,			TASK	filter: All	Activities			Mobility Group





Activity ID	Activity Name	Orgl Dur	Rem Dur	Start	Finish	Total	2047 2040 2040 2040 2040 2040 2040 2040
						Float	2017 2018 2019 2020 2021 2022 2023 2024
- W4 00 1070	DW4 00 Banduray Constatus Charle			00 lan 10	04 les 10	001	
W1.26.1270	RW1.26 - Roadway Geometry Check	3	3	02-Jan-18	04-Jan-18	331	I RW1.26 - Roadway Gepmetry Check
W1.26.1300	RW1.26 - Internal 60% Design Package	0	0		15-Jan-18	329	● RW/1.26 - Internal 60% Design Package
□ W1.26.1310	RW1.26 - Independent Design Check	5	5	16-Jan-18	22-Jan-18	329	II: RW1:26 - Indépendent Design Check
■ W1.26.1320	RW1.26 - Comment Resolution Meeting	1	1	23-Jan-18	23-Jan-18	329	RW1:26 - Comment Resolution:Meeting
■ W1.26.1340	RW1.26 - Drawing Revisions (CADD)	3	3	26-Jan-18	30-Jan-18	329	I RW1.26 - Drawing Revisions (¢ADD)
■ W1.26.1350	RW1.26 - Design Revisions	3	3	26-Jan-18	30-Jan-18	329	I RW1.26 - Design Revisions
W1.26.1360	RW1.26 - Special Provisions	2	2	29-Jan-18	30-Jan-18	329	I RW1.26 - Special Provisions
W1.26.1370	RW1.26 - 100% Plan Package	5	5	31-Jan-18	06-Feb-18	329	0 RW1.26 - 100% Plan Package
W1.26.1380	RW1.26 - QC / CJV / Interdiscipline	5	5	07-Feb-18	13-Feb-18	329	II RW1.26 + QC / CJV / Interdiscipline
	·	5	5	14-Feb-18	20-Feb-18	329	■ RW1,26 - Final Design; Package
W1.26.1410	RW1.26 - Final Design Package			14-1-60-10			
W1.26.1420	RW1.26 - Submit Final (100% Level) Plan Package to CJV	0	0		20-Feb-18	329	♦ RW1,26 - Submit;Final;(100% Level); Plan; Package to CJV
■ W1.26.1430	RW1.26 - CJV Document Processing	5	5	21-Feb-18	27-Feb-18	329	I RW1.26;-CJV Document Processing
■ W1.26.1440	RW1.26 - Submit Final (100% Level) Plan Package to CDOT	0	0		27-Feb-18	329	♦ RW1.26Submit Final (100% Level) Plan Package to CDOT
<u></u> W1.26.1450	RW1.26 - CDOT Review - 100%	15	15	28-Feb-18	20-Mar-18	329	☐: RW1:26 - CDOT Review - 100%
W 1.26.1480	RW1.26 - Comment Resolution Meeting (Mandatory)	1	1	21-Mar-18	21-Mar-18	329	I RW1,26 - Comment Resolution Meeting (Mandatory)
RW1.26 - Clayton Stree	t to Fillmore North - Release for Construction (RFC)	49	49	15-Mar-18	22-May-18	329	
W1.26.1460	RW1.26 - Release for Construction (RFC)	49	49	15-Mar-18	22-May-18	329	RW1;26 - Release for Construction (RFC)
W1.26.1470	RW1.26 - Design/Drawings Revisions	10	10	15-Mar-18	28-Mar-18	329	□ RW1.26:- Design/Drawings Revisions
W1.26.1490	RW1.26 - Update Special Provisions	5	5	22-Mar-18	28-Mar-18	329	I RW1.26:- Update Special Provisions
W1.26.1500	RW1.26 - RFC Documents	3	3	29-Mar-18	02-Apr-18	329	I ˈRW1.26 - RFC Documents
<u></u> W1.26.1510	RW1.26 - QC / CJV / Interdiscipline	5	5	03-Apr-18	09-Apr-18	329	II RW1.26 - QC / ÇJV//Interdiscipline
■ W1.26.1540	RW1.26 - Finalize RFC Package	5	5	10-Apr-18	16-Apr-18	329	II RW1.26 - Finalize RFC Package
■ W1.26.1550	RW1.26 - Release for Construction (RFC) Submittal to CJV	0	0		16-Apr-18	329	RW1.26 → Release for Construction (RFC) Submittal to CJV
W1.26.1560	RW1.26 - CJV Document Processing	5	5	17-Apr-18	23-Apr-18	329	
W1.26.1570	RW1.26 - Release for Construction (RFC) Submittal to CDOT	0	0		23-Apr-18	329	♦ RW1:26 - Release for Construction (RFC) Submittal to GDOT
W1.23.1076	THE TRIBUDE OF CONDITIONS (THE C) CONTINUE TO CO.				20 / (p) 10	020	• • • • • • • • • • • • • • • • • • • •
■ W1.26.1580	RW1.26 - CDOT Review - RFC	15	15	24-Apr-18	14-May-18	329	□ RW1.26 - CDOT Review - RFC
				· ·			· · · · · · · · · · · · · · · · ·
W1.26.1590	RW1.26 - Comment Resolution Meeting	1	1	15-May-18	15-May-18	329	I RW1 26 - Comment Resolution Meeting
■ W1.26.1600	RW1.26 - Acceptance	0	0		15-May-18	329	♦: RW1.26 - Acceptance
<u></u> W1.26.1610	RW1.26 - Final	5	5	16-May-18	22-May-18	329	: [I: RW1:26: Final:
W1.26.1620	RW1.26 - RFC Documents to Field	0	0		22-May-18	329	. RW1.26 - RFC Documents to Field
RW1.27 - West of Milwauk	ee South	142	142	02-Nov-17	24-May-18	327	
RW1,27 - West of Milwa	ukee South - Structural Concept Reports / Plans	40	40	02-Nov-17	02-Jan-18	336	
W1.27.1020	RW1.27 - Structural Concept Reports / Plans	40	40	02-Nov-17	02-Jan-18	336	RW1.27 - Structural Concept; Reports / Plans;
W1.27.1000	RW1.27 - Preliminary Geotechnical Report	5	5	02-Nov-17	08-Nov-17	306	I RW1.27 - Preliminary Geotechnical Report
W1.27.1000 W1.27.1010	,	3	3		06-Nov-17	301	
	RW1.27 - Conceptual Design / Layout		-	02-Nov-17			RW1.27 - Conceptual Design / Layout
W1.27.1030	RW1.27 - Roadway Alignment / Profile	2	2	03-Nov-17	06-Nov-17	301	II RW1.27 - Roadway Alignment / Profile
■ W1.27.1040	RW1.27 - Concept Plans	5	5	07-Nov-17	13-Nov-17	301	II. RW1.27 - Concept Plans
■ W1.27.1050	RW1.27 - Concept Report	5	5	07-Nov-17	13-Nov-17	301	II. RW1.27 - Concept Report:
■ W1.27.1060	RW1.27 - Prepare Concept Package	2	2	14-Nov-17	15-Nov-17	301	II RW:1.27 + Prepare Concept Package
■ W1.27.1070	RW1.27 - QC / CJV / Interdiscipline	5	5	16-Nov-17	22-Nov-17	336	II RW1.27 - Q/C:/ /CJV / Interdiscipline
₩1.27.1100	RW1.27 - Finalize Structural Concept Reports / Plans	5	5	27-Nov-17	01-Dec-17	336	RW1.27 - Finalize Structural Concept Reports / Plans
W1.27.1110	RW1.27 - Submit Structural Concept Reports and Plans to CJV	0	0	-	01-Dec-17	336	♦ RW1.27 - Submit Structural Concept Reports and Plans to CJV
W LEZZIII O	1111 1.27 Cubinit Girubitata Consopt Hoporto and Fidino to Cov				01 200 17		7 (30) (30) (30) (30) (30) (30) (30) (30) (30) (30) (30) (30)
■ W1.27.1140	RW1.27 - CJV Document Processing	5	5	04-Dec-17	08-Dec-17	336	II RW1.27 - CJV;Document Processing
	RW1.27 - Submit Structural Concept Reports and Plans to CDOT	0	0	04-Dec-17		336	RW1.27 - Submit Structural Concept Reports and Plans to CDOT:
■ W1.27.1170	RW 1.27 - Submit Structural Concept Reports and Plans to CDO 1	0	U		08-Dec-17	330	▼ nw1.27 - Submit Structural Concept neports and mans to CDO1
— W4 07 4400	DW4 07 CDOT Daview	45	15	11 Dec 17	00 les 10	000	□ RW1.27 - CDOT Review
W1.27.1180	RW1.27 - CDOT Review	15	15	11-Dec-17	02-Jan-18	336	
W1.27.1240	RW1.27 - Comment Resolution Meeting (Optional)	1	1	02-Jan-18	02-Jan-18	336	I:RW1.27:-Comment:Resolution Meeting (Optional)
RW1.27 - West of Milwa	ukee South - Preliminary (30% Level) Plan Package	34	34	09-Nov-17		327	
■ W1.27.1210	RW1.27 - 30% Design	34	34	09-Nov-17	29-Dec-17	327	. F.W1.27:- 30% Design
■ W1.27.1220	RW1.27 - Preliminary 30% Plan Package	5	5	09-Nov-17	15-Nov-17	301	III. RW1 27 - Preliminary 30% Plan Package
■ W1.27.1270	RW1.27 - QC / CJV / Interdiscipline	5	5	16-Nov-17	22-Nov-17	301	II, RW1:27 - QC://CJV / Interdiscipline
W1.27.1280	RW1.27 - Finalize	5	5	27-Nov-17	01-Dec-17	301	□ RW1.27Finalize
W1.27.1290	RW1.27 - Preliminary (30% Level)Plan Package Submittal	0	0	27 1101 17	01-Dec-17	301	♦ RW1.27 - Préliminary (30% Level)Plan Package Submittal
			-	04 Dec 17			
<u></u> W1.27.1300	RW1.27 - CJV Document Processing	5	5	04-Dec-17	08-Dec-17	301	II RW1.27 - CJV Document Processing
■ W1.27.1310	RW1.27 - Submit Preliminary (30% Level)Plan Package to CDOT	0	0		08-Dec-17	301	♦ RW1.27 - Submit Preliminary (30% Level) Plan Package to CDOT:
<u></u> W1.27.1320	RW1.27 - CDOT Review - 30%	14	14	11-Dec-17	29-Dec-17	327	□ RW1.27-CDOTReview: 30%
■ W1.27.1350	RW1.27 - Comment Resolution Meeting (Optional)	1	1	29-Dec-17	29-Dec-17	327	I. RW1.27:- Comment Resolution Meeting (Optional):
RW1.27 - West of Milwa	ukee South - Final (100% Level) Plan Package	59	59	02-Jan-18	23-Mar-18	327	
							······································
Remaining Level of Effort	Remaining Work	^	ITC -				(2007)
· ·		CEN	II KA	L 70			Central 70
	Critical Remaining Work						Front Range
Actual Work ♦ ♦	Milestone		age 98 of				
		TASK	filter: All A	CUVIIIES			Mobility Group
	l .						

W1.27.1120 RW1.27 - 100% Design 59 59 59 02-Jan-18 23-Mar-18 327	2022 2023 2024
W1.27.1120 RW1.27 - 100% Design 59 59 02-Jan-18 23-Mar-18 327 IRW1.27 - 1700% Design 10 10 02-Jan-18 327 IRW1.27 - 1700% Design 10 10 02-Jan-18 327 IRW1.27 - 1700% Design 10 IRW1.27 - IRW1.27 - 1700% Design 10 IRW1.27 - IRW1.27 - 1700% Design 10 IRW1.27 - IRW1.27 - 1700% Design 10 IRW1.27 - I	
W1.27.1130 RW1.27 - Prepare 100% Design 10 10 02-Jan-18 15-Jan-18 327 W1.27.1150 RW1.27 - Final Geotechnical Report 5 5 02-Jan-18 08-Jan-18 327 W1.27.1150 RW1.27 - Final Geotechnical Report 15-Jan-18 327 W1.27.1150 RW1.27 - Indexpander Check 3 3 02-Jan-18 08-Jan-18 327 W1.27.1150 RW1.27 - Indexpander Design Check 5 5 16-Jan-18 327 W1.27.1200 RW1.27 - Indexpander Design Check 5 5 16-Jan-18 327 RW1.27 - Indexpander Design Check 5 5 16-Jan-18 327 RW1.27 - Indexpander Design Check RW1.27.1230 RW1.27 - Comment Resolution Meeting 1 1 23-Jan-18 327 RW1.27 - Comment Resolution Meeting W1.27.1330 RW1.27 - Design Revisions (CADD) 3 3 26-Jan-18 30-Jan-18 327 RW1.27 - Special Provisions 3 3 26-Jan-18 30-Jan-18 327 RW1.27 - Special Provisions 3 3 26-Jan-18 30-Jan-18 327 RW1.27 - Special Provisions 3 3 26-Jan-18 30-Jan-18 327 RW1.27 - Special Provisions 3 3 26-Jan-18 30-Jan-18 327 RW1.27 - Special Provisions 3 3 3 3 3 3 3 3 3	
W1.27.1160 RW1.27 - Roadway Geometry Check 3 3 02-Jan-18 04-Jan-18 327 RW1.27 - Roadway Geometry Check W1.27.1190 RW1.27 - Internal 60% Design Package 0 0 15-Jan-18 327 RW1.27 - Internal 60% Design Package RW1.27.1200 RW1.27 - Independent Design Check 5 5 16-Jan-18 327 III RW1.27 - Independent Design Check RW1.27 - Comment Resolution Meeting 1 1 23-Jan-18 327 III RW1.27 - Comment Resolution Meeting RW1.27 - Drawing Revisions (CADD) 3 3 26-Jan-18 327 III RW1.27 - Drawing Revisions (CADD) RW1.27 - Design Revisions 3 3 26-Jan-18 327 III RW1.27 - Drawing Revisions (CADD) RW1.27 - Design Revisions 3 3 26-Jan-18 327 III RW1.27 - Drawing Revisions (CADD) RW1.27 - Design Revisions 2 2 29-Jan-18 30-Jan-18 327 III RW1.27 - Design Revisions 2 2 29-Jan-18 30-Jan-18 327 III RW1.27 - Design Revisions W1.27 - 100% Plan Package 5 5 31-Jan-18 06-Feb-18 327 III RW1.27 - 100% Plan Package III RW1.27 - 100% Plan Package III RW1.27 - III	
W1.27.1190 RW1.27 - Internal 60% Design Package 0 0 0 15-Jan-18 327 RW1.27 - Internal 60% Design Package 1 RW1.27 - Independent Design Check 5 5 16-Jan-18 22-Jan-18 327 RW1.27 - Independent Design Check 1 RW1.27 - Independent Design Check RW1.27 - Independent Design Revisions RW1.27 - Independent Design RW1.27 - Independent Design RW1.27 - Independent Design Revisions RW1.27 - Independent Design Independent Design RW1.27 - Independent Design Independe	
W1.27.1190 RW1.27 - Internal 60% Design Package 0 0 0 15-Jan-18 327 RW1.27 - Internal 60% Design Package W1.27.1200 RW1.27 - Independent Design Check 5 5 16-Jan-18 22-Jan-18 327 If RW1.27 - Independent Design Check RW1.27 - Independent Design Independent Design Independent Design Independent De	
W1.27.1230 RW1.27 - Comment Resolution Meeting 1 1 23-Jan-18 23-Jan-18 327	
W1.27.1230 RW1.27 - Comment Resolution Meeting 1 1 23-Jan-18 23-Jan-18 327	
W1.27.1330 RW1.27 - Drawing Revisions (CADD) 3 3 26-Jan-18 30-Jan-18 327 I RW1.27 - Drawing Revisions (CADD)	
W1.27.1340 RW1.27 - Design Revisions 3 3 26-Jan-18 30-Jan-18 327 RW1.27 - Design Revisions 2 2 29-Jan-18 30-Jan-18 327 RW1.27 - Design Revisions 2 2 29-Jan-18 30-Jan-18 327 RW1.27 - Special Provisions 2 2 29-Jan-18 30-Jan-18 327 RW1.27 - Special Provisions 2 2 29-Jan-18 30-Jan-18 327 RW1.27 - Special Provisions 2 2 29-Jan-18 30-Jan-18 327 RW1.27 - Special Provisions 2 2 29-Jan-18 30-Jan-18 327 RW1.27 - Special Provisions 2 2 29-Jan-18 30-Jan-18 327 RW1.27 - Special Provisions 2 2 29-Jan-18 30-Jan-18 327 RW1.27 - Special Provisions 2 2 29-Jan-18 30-Jan-18 327 RW1.27 - Special Provisions 2 2 29-Jan-18 327 RW1.27 - Special Provisions 2 2 2 29-Jan-18 327 RW1.27 - Special Provisions 2 2 2 29-Jan-18 327 RW1.27 - Special Provisions 2 2 2 29-Jan-18 327 RW1.27 - Special Provisions 2 2 2 2 2 2 2 2 2	
W1.27.1360 RW1.27 - Special Provisions 2 2 29-Jan-18 30-Jan-18 327 RW1.27 - Special Provisions 1 RW1.27 - 100% Plan Package 5 5 31-Jan-18 06-Feb-18 327 II RW1.27 - 100% Plan Package 1 RW1.27 - QC / CJV / Interdiscipline 5 5 07-Feb-18 13-Feb-18 327 II RW1.27 - Final Design 7 7 14-Feb-18 22-Feb-18 327 II RW1.27 - Final Design 8 W1.27 - Submit Final (100% Level) Plan Package to CJV 0 0 22-Feb-18 327 W1.27 - Submit Final (100% Level) Plan Package to CJV W1.27 - Submit Final (100% Level) Plan Package to CJV W1.27 - Submit Final (100% Level) Plan Package to CJV W1.27 - Submit Final (100% Level) Plan Package to CJV W1.27 - Submit Final (100% Level) Plan Package to CJV W1.27 - Submit Final (100% Level) Plan Package to CDV W1.27 - Submit Final (100% Level) Plan Package to CDV W1.27 - Submit Final (100% Level) Plan Package to CDOT W1.27 - Submit Final (100% Level) Plan	
W1.27.1370 RW1.27 - 100% Plan Package 5 5 31-Jan-18 06-Feb-18 327	
W1.27.1380 RW1.27 - QC / CJV / Interdiscipline 5 5 07-Feb-18 13-Feb-18 327 RW1.27 + QC / CJV / Interdiscipline W1.27.1410 RW1.27 - Final Design 7 7 14-Feb-18 22-Feb-18 327 RW1.27 - Final Design W1.27.1420 RW1.27 - Submit Final (100% Level) Plan Package to CJV 0 0 22-Feb-18 327 RW1.27 - Submit Final (100% Level) Plan Package to CJV W1.27.1430 RW1.27 - CJV Document Processing 5 5 23-Feb-18 01-Mar-18 327 RW1.27 - CJV Document Processing RW1.27 - Submit Final (100% Level) Plan Package to CDOT W1.27.1440 RW1.27 - Submit Final (100% Level) Plan Package to CDOT W1.27.1450 RW1.27 - CDOT Review - 100% 15 15 02-Mar-18 327 RW1.27 - CDOT Review - 100% RW1.27 - CDOT	
W1.27.1410 RW1.27 - Final Design 7 7 14-Feb-18 22-Feb-18 327	
W1.27.1420 RW1.27 - Submit Final (100% Level) Plan Package to CJV 0 0 0 22-Feb-18 327	
W1.27.1430 RW1.27 - CJV Document Processing 5 5 23-Feb-18 01-Mar-18 327	
W1.27.1440 RW1.27 - Submit Final (100% Level) Plan Package to CDOT 0 01-Mar-18 327 ★ RW1.27 - Submit Final (100% Level) Plan Package to CDOT W1.27.1450 RW1.27 - CDOT Review - 100% 15 15 02-Mar-18 22-Mar-18 327 D: RW1.27 - CDOT Review - 100%	
■ W1.27.1450 RW1.27 - CDOT Review - 100% 15 15 02-Mar-18 22-Mar-18 327 □ RW1.27 - CDOT Review - 100%	· · · · · · · · · · · • • • · · · · · ·
1 1 1 1 1 1 1 1 1 1 1 1 1 1 1 1 1 1 1 1	
RW1.27 - West of Milwaukee South - for Construction (RFC) 49 49 49 49 327	
■ W1.27.1460 RW1.27 - Release for Construction (RFC) 49 49 19-Mar-18 24-May-18 327 RW1.27 - Release for Construction (RFC)	
W1.27.1470 RW1.27 - Design/Drawings Revisions 10 10 19-Mar-18 327 LRW 1.27 - Design/Drawings Revisions	
W1.27-1490 RW1.27 - Update Special Provisions 5 5 26-Mar-18 327 LRW1.27 - Update Special Provisions	
■ W1.27.1500 RW1.27 - RFC Documents 3 3 02-Apr-18 04-Apr-18 327 RW1.27 - RFC Documents	
■ W1.27.1510 RW1.27 - QC / CJV / Interdiscipline 5 5 05-Apr-18 11-Apr-18 327 1 RW1.27 - QC / CJV / Interdiscipline	
■ W1.27.1540 RW1.27 - Finalize RFC Package 5 5 12-Apr-18 327	
w W1.27.1550 RW1.27 - Release for Construction (RFC) Submittal to CJV 0 0 18-Apr-18 327	
■ W1.27.1560 RW1.27 - CJV Document Processing 5 5 19-Apr-18 327 LRW1.27 - CJV Document Processing	
W1.27.1570 RW1.27 - Release for Construction (RFC) Submittal to CDOT 0 0 25-Apr-18 327 ★RW1.27 - Release for Construction (RFC) Submittal to CDOT	
□ W1.27.1580 RW1.27 - CDOT Review - RFC 15 15 26-Apr-18 16-May-18 327 □ RW1.27 - CDOT Review - RFC	
W1.27.1590 RW1.27 - Comment Resolution Meeting 1 1 17-May-18 327 RW1.27 - Comment Resolution Meeting	
■ W1.27.1600 RW1.27 - Acceptance 0 0 17-May-18 327	
■ W1.27.1610 RW1.27 - Final 5 5 18-May-18 327 RW1.27 - Final	
W1.27.1620 RW1.27 - RFC Documents to Field 0 0 24-May-18 327 ★RW1.27 - RFC Documents to Field	
RW1.27A - East of Milwaukee South 139 139 03-Nov-17 22-May-18 329	
RW1.27A - East of Milwaukee South - Structural Concept Reports / Plans 40 40 03-Nov-17 03-Jan-18 337	
W1.27A.1000 RW1.27A - Structural Concept Reports / Plans 40 40 03-Nov-17 03-Jan-18 337 RW1.27A - Structural Concept Reports / Plans	
W1.27A.1010 RW1.27A - Preliminary Geotechnical Report 5 5 03-Nov-17 09-Nov-17 301 RW1.27A - Preliminary Geotechnical Report	
W1.27A-176iiiiiiiiii y Geoleciiiicai (report) W1.27A-176iiiiiiiiii y Geoleciiiicai (report) W1.27A-176iiiiiiiiii y Geoleciiiicai (report) W1.27A-176iiiiiiiiii y Geoleciiiicai (report) W1.27A-176iiiiiiiiii y Geoleciiiicai (report) W1.27A-176iiiiiiiiii y Geoleciiiicai (report) W1.27A-176iiiiiiiiii y Geoleciiiicai (report) W1.27A-176iiiiiiiiii y Geoleciiiicai (report)	
William Schopadi Boogii Edydd	
■ W1.27A.1040 RW1.27A - Concept Plans 5 5 10-Nov-17 16-Nov-17 301 RW1.27A - Concept Plans 5 5 10-Nov-17 16-Nov-17 301	
■ W1.27A.1050 RW1.27A - Concept Report 5 5 10-Nov-17 16-Nov-17 301	
■ W1.27A.1060 RW1.27A - Prepare Concept Package 2 2 17-Nov-17 301 RW1.27A - Prepare Concept Package	
■ W1.27A.1070 RW1.27A - QC / CJV / Interdiscipline 5 5 21-Nov-17 29-Nov-17 337 I RW 1.27A - QC / CJV / Interdiscipline	.
W1.27A.1100 RW1.27A - Finalize Structural Concept Reports / Plans 3 3 30-Nov-17 04-Dec-17 337	
w1.27A-1110 RW1.27A- Submit Structural Concept Reports and Plans to CJV 0 0 04-Dec-17 337 ♦ RW1.27A- Submit Structural Concept Reports and Plans to CJV	
■ W1.27A.1140 RW1.27A - CJV Document Processing 5 5 05-Dec-17 11-Dec-17 337	
💼 W1.27A.1170 RW1.27A - Submit Structural Concept Reports and Plans to CDOT 0 11-Dec-17 337 🕴 🙀 RW1.27A - Submit Structural Concept Reports and Plans to CDOT	
■ W1.27A-1180 RW1.27A - CDOT Review 15 15 12-Dec-17 03-Jan-18 337 RW1.27A - CDOT Review	
■ W1.27A.1240 RW1.27A - Comment Resolution Meeting (Optional) 1 1 03-Jan-18 03-Jan-18 337 : : : : : : : : : : : : : : : : : :	
RW1.27A - East of Milwaukee South - Preliminary (30% Level) Plan Package 31 31 14-Nov-17 29-Dec-17 329	
■ W1.27A.1210 RW1.27A - 30% Design 31 31 14-Nov-17 29-Dec-17 329 ■ RW1.27A - 30% Design	
■ W1.27A.1220 RW1.27A - Preliminary 30% Plan Package 5 5 14-Nov-17 20-Nov-17 301 RW1.27A - Preliminary 30% Plan Package	
■ W1.27A.1270 RW1.27A - QC / CJV / Interdiscipline 5 5 21-Nov-17 29-Nov-17 301 I RW1.27A - QC / CJV / Interdiscipline	
■ W1.27A.1280 RW1.27A - Finalize 3 3 30-Nov-17 04-Dec-17 301 RW1.27A - Finalize	,,,,,,,,,,,,,,,,,,,,,,,,,,,,,,,,,,,,,,
W1.27A.1290 RW1.27A - Preliminary (30% Level) Plan Package Submittal 0 0 0 04-Dec-17 301 ♦ RW1.27A - Preliminary (30% Level) Plan Package Submittal	
W1.27A.1300 RW1.27A - CJV Document Processing 4 4 05-Dec-17 08-Dec-17 301	
W1.27A.1310 RW1.27A - Submit Preliminary (30% Level)Plan Package to CDOT 0 0 08-Dec-17 301 ♣ RW1.27A - Submit Preliminary (30% Level)Plan Package to CDOT	
300 17 300	
	
Remaining Level of Effort Remaining Work	
Actual Level of Effort Critical Remaining Work CENTRAL 70	
Page 99 of 399	
Actual Work Milestone TASK filter: All Activities Mobility Group	
Widdinty droup	

	Activity Name	Orgi Dur		Start	Finish	Float	017	2018 2019 2020 2021 2022 2023
							JJS	
W1.27A.1320	RW1.27A - CDOT Review - 30%	14		11-Dec-17	29-Dec-17	329		□ RW1.27A- CDOT Review - 30%
W1.27A.1350	RW1.27A - Comment Resolution Meeting (Optional)	1		29-Dec-17	29-Dec-17	329		I RW1.27A- Comment Resolution Meeting (Optional)
	wa ukee South - Fin al (100% Level) Plan Package	57		02-Jan-18		329		
W1.27A.1120	RW1.27A - 100% Design	57		02-Jan-18	21-Mar-18	329		RW1:27A - 100% Design
W1.27A.1130	RW1.27A - Prepare 100% Design	10	10	02-Jan-18	15-Jan-18	329		B RW1.27A - Prepare 100% Design
W1.27A.1150	RW1.27A - Final Geotechnical Report	5		02-Jan-18	08-Jan-18	329		I RW1.27A - Final Geotechnical Report
W1.27A.1160	RW1.27A - Roadway Geometry Check	3		02-Jan-18	04-Jan-18	329		I RW1.27A - Roadway Geometry Check
W1.27A.1190	RW1.27A - Internal 60% Design Package	0	0		15-Jan-18	329		NW1.27A - Internal 60% Design Package
W1.27A.1200	RW1.27A - Independent Design Check	5	5	16-Jan-18	22-Jan-18	329		II RW1:27A - Independent Design Check
W1.27A.1230	RW1.27A - Comment Resolution Meeting	1		23-Jan-18	23-Jan-18	329		I RW1:27A - Comment Resolution Meeting
W1.27A.1330	RW1.27A - Drawing Revisions (CADD)	3		26-Jan-18	30-Jan-18	329		I RW1.27A- Drawing Revisions (CADD)
W1.27A.1340	RW1.27A - Design Revisions	3		26-Jan-18	30-Jan-18	329		RW1.27A- Design/Revisions:
W1.27A.1360	RW1.27A - Special Provisions	2		29-Jan-18	30-Jan-18	329		RW1.27A- Special Provisions
W1.27A.1370	RW1.27A - 100% Plan Package	5		31-Jan-18	06-Feb-18	329	11111	RW1.27A100% Plan Package
W1.27A.1380	RW1.27A - QC / CJV / Interdiscipline	5		07-Feb-18	13-Feb-18	329		II. RW1.27A - QC / CJV/ Interdiscipline
W1.27A.1410	RW1.27A - Final Design	5		14-Feb-18	20-Feb-18	329		II. RW1:27A+ Final Design
W1.27A.1420	RW1.27A - Submit Final (100% Level) Plan Package to CJV	0	0		20-Feb-18	329		♦ RW1:27A+ Submit Final (100%:Level) Plan Package:to CJV:
W1.27A.1430	RW1.27A - CJV Document Processing	5		21-Feb-18	27-Feb-18	329		■ RW1.27A - CJV Document Processing
■ W1.27A.1440	RW1.27A - Submit Final (100% Level) Plan Package to CDOT	0	0		27-Feb-18	329		◆ RW1.27A- Submit Final (100% Level) Plan Package to CDOT
- M4 07A 14F0	DW4 074 ODOT Daview 4000/	4.5		00 Fab 10	00 May 10			Bi Division A COOT D. III. Johnson
W1.27A.1450	RW1.27A - CDOT Review - 100%	15		28-Feb-18	20-Mar-18	329		RW1:27A - CDOT Review - 100%
W1.27A.1480	RW1.27A - Comment Resolution Meeting (Mandatory)	1		21-Mar-18		329		II. RW1;27A - Comment Resolution Meeting (Mandatory)
	waukee South - Release for Construction (RFC)	49		15-Mar-18		329		
W1.27A.1460	RW1.27A - Release for Construction (RFC)	49	49	15-Mar-18	22-May-18	329		RW1.27A - Release for Construction (RFC)
W1.27A.1470	RW1.27A - Design/Drawings Revisions	10	10	15-Mar-18	28-Mar-18	329		RW1.27A- Design/Drawings Revisions
W1.27A.1490	RW1.27A - Update Special Provisions	5		22-Mar-18	28-Mar-18	329		RW1.27A - Update Special Provisions
W1.27A.1500	RW1.27A - RFC Documents	3		29-Mar-18	02-Apr-18	329		RW1.27A - RFC Documents
W1.27A.1510	RW1.27A - QC / CJV / Interdiscipline	5		03-Apr-18	09-Apr-18	329		1 RW1.27A - QC / CJV / Interdiscipline
W1.27A.1540	RW1.27A - Finalize RFC Package	5	5	10-Apr-18	16-Apr-18	329		II. RW1.27A - Finalize RFC Package
■ W1.27A.1550	RW1.27A - Release for Construction (RFC) Submittal to CJV	0	0		16-Apr-18	329		♠ RWi1.27A - Release for Construction (RFC) Submittal to CJV
■ W1.27A.1560	RW1.27A - CJV Document Processing	5	5	17-Apr-18	23-Apr-18	329		© RW1:27A - CJV Document Processing
W1.27A.1570	RW1.27A - Release for Construction (RFC) Submittal to CDOT	0	0	17-Api-10	23-Apr-18	329		◆ RW1.27A - Release for Construction (RFC) Submittal to CDOT
W1.27A.1370	TWV 1.27A - Melease for Construction (Mr. C) Submittal to CDC 1		0		23-Api-10	329		▼ TW 1.27 ↑ Triesday (or Construction (Thir G) Submitted to CDC)
W1.27A.1580	RW1.27A - CDOT Review - RFC	15	15	24-Apr-18	14-May-18	329		□ RW1.27A-;CDOT Review;-RFC
W1.27A.1590	RW1.27A - Comment Resolution Meeting	1	1	15-May-18	15-May-18	329		I RW1.27A - Comment Resolution Meeting
W1.27A.1600	RW1.27A - Acceptance	0	0		15-May-18	329		♦ RW1.27A - Acceptance
W1.27A.1610	RW1.27A - Final	5	5	16-May-18	22-May-18	329		0 RW1:27A - Final
W1.27A.1620	RW1.27A - RFC Documents to Field	0	0		22-May-18	329		◆ RW1:27A - RFC Documents to Field
RW1.28 - East of Milwauk	· ·	140	140	02-Nov-17	22-May-18	329		
	aukee South - Drainage - Structural Concept Reports / Plans	38			28-Dec-17	340		
W1.28.1000	RW1.28 - Structural Concept Reports / Plans	38		02-Nov-17	28-Dec-17	340	11111	RW 1.28;-Structural Concept;Reports / Plans
W1.28.1010	RW1.28 - Preliminary Geotechnical Report	5		02-Nov-17	08-Nov-17	306	1 1 1 1 1	RW1.28 - Preliminary Geptechnical Report
W1.28.1030	RW1.28 - Conceptual Design / Layout	3	-	02-Nov-17	06-Nov-17	301	1 1 1 1 1	RW1.28 - Conceptual Design / Layout
W1.28.1020	RW1.28 - Roadway Alignment / Profile	2		03-Nov-17	06-Nov-17	301		RW1.28 - Roadway Alignment / Profile
W1.28.1040	RW1.28 - Concept Plans	5		07-Nov-17	13-Nov-17	301		PW1:28 - Concept Plans
W1.28.1050	RW1.28 - Concept Plans	5		07-Nov-17	13-Nov-17	301		I. RW:1:28 - Concept Report:
W1.28.1060	RW1.28 - Prepare Concept Package	2	2	14-Nov-17	15-Nov-17	301	1 1 1 1 1	: RW:1:28 - Prepare Concept Package:
W1.28.1070	RW1.28 - QC / CJV / Interdiscipline	5	5	16-Nov-17	22-Nov-17	340	1 1 1 1 1	RW1.28 - QC://CUV / Interdiscipline
W1.28.1100	RW1.28 - Finalize Structural Concept Reports / Plans	3	-	27-Nov-17	29-Nov-17	340		I RW1.28 - Finalize Structural Concept Reports / Plans
W1.28.1110	RW1.28 - Submit Structural Concept Reports and Plans to CJV	0	0	27-1100-17	29-Nov-17	340		◆ RW1.28 - Submit Structural Concept Reports and Plans to CJV
W1.28.1110	NW 1.20 - Submit Structural Concept Reports and Flans to Cov	0	0		29-NOV-17	340		▼ rtv (.20; - Gubrill Gruptura; Goritept neppris and rians to Cov.
■ W1.28.1140	RW1.28 - CJV Document Processing	5	5	30-Nov-17	06-Dec-17	340	11111	I RW1.28 - CJV Document Processing
W1.28.1170	RW1.28 - Submit Structural Concept Reports and Plans to CDOT	0	0	00 1407 17	06-Dec-17	340	1 1 1 1 1	RW1.28 - Submit Structural Concept Reports and Plans to CDOT
VV 1.20.1170	111111.20 Oubline of dotal and object topolis and halfs to OBO I		0		00 000 17	040		7 1-0 0
W1.28.1180	RW1.28 - CDOT Review	15	15	07-Dec-17	28-Dec-17	340		□ RW1:28;-CDOT:Review
W1.28.1240	RW1.28 - Comment Resolution Meeting (Optional)	10		28-Dec-17	28-Dec-17	340	1-1-1-1-1	RW1.28:-Comment Resolution Meeting! (Optional)
	aukee South - Drainage - Preliminary (30% Level) Plan Package	34			29-Dec-17	329		
W1.28.1210	RW1.28 - 30% Design	34		09-Nov-17		329		RW1.2830% Design
W1.28.1220	RW1.28 - Preliminary 30% Plan Package	5		09-Nov-17	15-Nov-17	301		FRW1.28 - Preliminary 30% Plan Package
W1.28.1270	RW1.28 - QC / CJV / Interdiscipline	5	5	16-Nov-17	22-Nov-17	301		RW1:28 - QC/ CJV / Interdiscipline
W1.28.1270 W1.28.1280	RW1.28 - Finalize	5	5	27-Nov-17		301		I RW1.28 - Finalize
** 1.20.1200	THE LEG THOUSE				01 060-17	301		# 131F C-6-0 1111 MAR-0
ing Level of Effort	Remaining Work							
•		CEN	ITRA	L 70				Ĉ ♥ Central 70
_evel of Effort	Critical Remaining Work							
EOVOI OI EIIOIT		_	400 - 11	200				
	Milestone	Par	ge 100 of 3	399				Front Range

Activity ID





Activity ID	Activity Name	Orgl Dur	Rem Dur	Start	Finish	Total Float 201	17
W1.28.1290	RW1.28 - Preliminary (30% Level)Plan Package Submittal	0	0		01-Dec-17	301	→ RW1.28, -; Preliminary (30% Level) Plan Package; Submittal
W1.28.1300	RW1.28 - CJV Document Processing	5	5	04-Dec-17	08-Dec-17	301	1 RW1.28 - CJV Document Processing
W1.28.1310	RW1.28 - Submit Preliminary (30% Level)Plan Package to CDOT	0	0	0.1200.17	08-Dec-17	301	♦ RW1.28 - Submit Preliminary (30% Level)Plan Package to CDOT:
■ W1.28.1320	RW1.28 - CDOT Review - 30%	14	14	11-Dec-17	29-Dec-17	329	□ RW1.28:-CDOT Review - 30%
W1.28.1350	RW1.28 - Comment Resolution Meeting (Optional)	1	1	29-Dec-17	29-Dec-17	329	[RW1.28Comment Resolution Meeting (Optional)
	aukee South - Drainage - Final (100% Level) Plan Package	57	57	02-Jan-18		329	
■ W1.28.1120	RW1.28 - 100% Design	57	57	02-Jan-18	21-Mar-18	329	RW1;28 - 100% Design
W1.28.1130	RW1.28 - Prepare 100% Design	10	10	02-Jan-18	15-Jan-18	329	☐: RW1.28 - Prepare 100% Design
W1.28.1150	RW1.28 - Final Geotechnical Report	5	5	02-Jan-18	08-Jan-18	329	🔋 RW1.28 - Final Geotechnical Report
W1.28.1160	RW1.28 - Roadway Geometry Check	3	3	02-Jan-18	04-Jan-18	329	I RW1.28 - Roadway Geometry Check
W1.28.1190	RW1.28 - Internal 60% Design Package	0	0	10.1.10	15-Jan-18	329	♦ RW1.28 - Internal 60% Design Package
W1.28.1200	RW1.28 - Independent Design Check	5	5	16-Jan-18	22-Jan-18	329	II; RW1:28- Independent Design Check
W1.28.1230	RW1.28 - Comment Resolution Meeting	1	1	23-Jan-18	23-Jan-18	329	RW1:28:- Comment Resolution:Meeting
W1.28.1330	RW1.28 - Drawing Revisions (CADD)	3	3	26-Jan-18	30-Jan-18	329	I RW1.28 - Drawing Revisions (CADD)
W1.28.1340	RW1.28 - Design Revisions	3	3	26-Jan-18	30-Jan-18	329	I RW1.28 - Design Revisions
W1.28.1360	RW1.28 - Special Provisions	2	2	29-Jan-18	30-Jan-18	329	I RW1.28 - Special Provisions
W1.28.1370	RW1.28 - 100% Plan Package	5	5	31-Jan-18	06-Feb-18	329	I RW1.28 - 100% Plan Package
W1.28.1380	RW1.28 - QC / CJV / Interdiscipline	5	5	07-Feb-18	13-Feb-18	329	II. RW1.28 ; QC / CJV / Interdiscipline:
W1.28.1410	RW1.28 - Final Design	5	5	14-Feb-18	20-Feb-18	329	RW1:28 - Final Design
W1.28.1420	RW1.28 - Submit Final (100% Level) Plan Package to CJV	0	0		20-Feb-18	329	♦ RW1;28 - Submit Final (100% Level) Plan Package to CUV
W1.28.1430	RW1.28 - CJV Document Processing	5	5	21-Feb-18	27-Feb-18	329	RW1.28 - CuV Document Processing
■ W1.28.1440	RW1.28 - Submit Final (100% Level) Plan Package to CDOT	0	0		27-Feb-18	329	♦ :RW1.28;- Submit Final (100% Level) Plan Package to;CDOT:
W 1.28.1450	RW1.28 - CDOT Review - 100%	15	15	28-Feb-18	20-Mar-18	329	□: RW1:28 - CDOT Review - 1:00%
W1.28.1480	RW1.28 - Comment Resolution Meeting (Mandatory)	1	1	21-Mar-18	21-Mar-18	329	I: RW1:28:- Comment Resolution:Meeting (Mandatory):
RW1.28 - East of Milwa	aukee South - Drainage - Release for Construction (RFC)	49	49	15-Mar-18	22-May-18	329	
W1.28.1460	RW1.28 - Release for Construction (RFC)	49	49	15-Mar-18	22-May-18	329	RW1,28 - Release for Construction (RFC)
W1.28.1470	RW1.28 - Design/Drawings Revisions	10	10	15-Mar-18	28-Mar-18	329	II. RW1.28- Design/Drawings Revisions
W1.28.1490	RW1.28 - Update Special Provisions	5	5	22-Mar-18	28-Mar-18	329	II. RW1.28;- Update Special Provisions;
W1.28.1500	RW1.28 - RFC Documents	3	3	29-Mar-18	02-Apr-18	329	I :RW1.28 -: RFC: Documents:
W1.28.1510	RW1.28 - QC / CJV / Interdiscipline	5	5	03-Apr-18	09-Apr-18	329	I RW1.28 - QC / CJV/ Interdiscipline
W1.28.1540	RW1.28 - Finalize RFC Package	5	5	10-Apr-18	16-Apr-18	329	II RW1.28 - Finalize RFC Package
W1.28.1550	RW1.28 - Release for Construction (RFC) Submittal to CJV	0	0		16-Apr-18	329	● RW1.28 - Release for Construction (RFC) Submittal to CJV
W1.28.1560	RW1.28 - CJV Document Processing	5	5	17-Apr-18	23-Apr-18	329	II: RW1:28 - CUV Document Probassing
W1.28.1570	RW1.28 - Release for Construction (RFC) Submittal to CDOT	0	0		23-Apr-18	329	♦ RW1:28 - Release for Construction:(RFC) Submittal to CDOT
W1.28.1580	RW1.28 - CDOT Review - RFC	15	15	24-Apr-18	14-May-18	329	RW1.28 + CDOT Review: RFC
W1.28.1590	RW1.28 - Comment Resolution Meeting	1	1	15-May-18	15-May-18	329	RW1.28 - Comment Resolution Meeting
W1.28.1600	RW1.28 - Acceptance	0	0	10 1110, 10	15-May-18	329	RW1.28 - Acceptance
W1.28.1610	RW1.28 - Final	5	5	16-May-18		329	II. RW1.28 - Final
W1.28.1620	RW1.28 - RFC Documents to Field	0	0		22-May-18	329	RW:1:28 - RFC Documents to:Field:
RW1.29 - Eastbound off-i		140	140	02-Nov-17	22-May-18	329	
	ff-ramp to Steel - Structural Concept Reports / Plans	38	38		28-Dec-17	340	
W1,29,1020	RW1.29 - Structural Concept Reports / Plans	38	38	02-Nov-17	28-Dec-17	340	RW 1.29: Structural Concept Reports / Plans
W1,29,1000	RW1.29 - Preliminary Geotechnical Report	5	5	02-Nov-17	08-Nov-17	306	I RW 1.29 - Preliminary Geotechnical Report
W1.29.1010	RW1.29 - Conceptual Design / Layout	3	3	02-Nov-17	06-Nov-17	301	■ RW1.29 - Conceptual:Design /:Layout
W1.29.1030	RW1.29 - Roadway Alignment / Profile	2	2	03-Nov-17	06-Nov-17	301	1 RW1.29 - Rdadway Alignment / Profile
W1.29.1040	RW1.29 - Concept Plans	5	5	07-Nov-17	13-Nov-17	301	II RW1.29 - Concept Plans
W1.29.1050	RW1.29 - Concept Report	5	5	07-Nov-17	13-Nov-17	301	II RW1.29 - Concept Report
W1.29.1060	RW1.29 - Prepare Concept Package	2	2	14-Nov-17	15-Nov-17	301	IL RW1.29 - Prepare Concept Package
W1.29.1070	RW1.29 - QC / CJV / Interdiscipline	5	5	16-Nov-17	22-Nov-17	340	III RW1;29 - Q(C//CJV / Interdiscipline)
W1.29.1100	RW1.29 - Finalize Structural Concept Reports / Plans	3	3	27-Nov-17	29-Nov-17	340	I RW1:29;-Finalize Structural Concept Reports / Plans
W1.29.1110	RW1.29 - Submit Structural Concept Reports and Plans to CJV	0	0		29-Nov-17	340	♦ RW1.29:-Submit Structural Concept Reports and Plans to CJV
- W4 00 44 40	DW1 20 C IV Decument Processing	-		20 Nov. 17	06 D 17	040	B DW4 20 C N/Dob/world Distributed
W1.29.1140	RW1.29 - CJV Document Processing	5	5	30-Nov-17	06-Dec-17	340	RW1.29 - CJV:Document Processing
■ W1.29.1170	RW1.29 - Submit Structural Concept Reports and Plans to CDOT	0	0		06-Dec-17	340	♦ RW1.29 - Submit Structural Concept Reports and Plans to CDOT
W1.29.1180	RW1.29 - CDOT Review	15	15	07-Dec-17	28-Dec-17	340	□ RW1.29:-:CDOT Review
W1.29.1180 W1.29.1240	RW1.29 - CDOT Review RW1.29 - Comment Resolution Meeting (Optional)	10	10	28-Dec-17	28-Dec-17 28-Dec-17	340	I RW1.29:-Comment Resolution Meeting (Optional)
	ff-ramp to Steel - Preliminary (30% Level) Plan Package	34	34		29-Dec-17	329	t 1/14 1-40, dointueur i resolutut indelin (Astrolutu).
■ W1.29-1210	RW1.29 - 30% Design	34	34	09-Nov-17		329	: ⊑ :RW1.29:-;30% Design
Remaining Level of Effort	Remaining Work	^-		A			
•		CEN	HR/	4L 70			© Central 70
Actual Level of Effort	Critical Remaining Work		age 101 c				Front Range
Actual Work ♦ ♦	Milestone			Activities			Mobility Group
		17.010					Wooling Group

activity ID			Activity Name	Orgl Dur	Rem Dur	Start	Finish	Total	
								Float 201	7 2018 2019 2020 2021 2022 2023 2024
		W1.29.1220	RW1.29 - Preliminary 30% Plan Package	5	5	09-Nov-17	15-Nov-17	301	11. RW:1.29 + Preliminary:30% Plan: Package
		W1.29.1270	RW1.29 - QC / CJV / Interdiscipline	5	5	16-Nov-17	22-Nov-17	301	III RW1:29 - Q.C./ CJV / Interdiscipline:
		W1.29.1280	RW1.29 - Finalize	5	5	27-Nov-17	01-Dec-17	301	□ RW1.29 - Finalize
		W1.29.1290	RW1.29 - Preliminary (30% Level)Plan Package Submittal	0	0	27 1101 17	01-Dec-17	301	♦ RW1.29 - Préliminary (30% Levél)Plan Package Submittal
		W1.29.1300	RW1.29 - CJV Document Processing	5	5	04-Dec-17	08-Dec-17	301	RW1.29 - CJV Document Processing
			RW1.29 - Submit Preliminary (30% Level) Plan Package to CDOT	0	0	04-Dec-17		301	RW1.29 - \$ubmit Preliminary (30% Level) Plan Package to CDOT: RW1.29 - \$ubmit Preliminary (30% Level) Plan Package to CDOT:
		W1.29.1310	RW 1.29 - Submit Preliminary (30% Level) Plan Package to CDO I	0	U		08-Dec-17	301	▼ RW 1.29 - Sub(nit Pretriinary (30% Level) Plan Package to QDOT
			DWG 00 ODOT By ive 000/		4.4	44 D 47	00 D : . 47	200	
		W1.29.1320	RW1.29 - CDOT Review - 30%	14	14	11-Dec-17	29-Dec-17	329	□ RW1.29 - CDOT Review - 30%
		W1.29.1350	RW1.29 - Comment Resolution Meeting (Optional)	1	1	29-Dec-17	29-Dec-17	329	l RW1.29:-:Comment Resolution Meeting (Optional)
			off-ramp to Steel - Final (100% Level) Plan Package	60	60		21-Mar-18	329	
		W1.29.1120	RW1.29 - 100% Design	60	60	27-Dec-17	21-Mar-18	329	RW1;29: 100% Design
		W1.29.1160	RW1.29 - Roadway Geometry Check	3	3	27-Dec-17	29-Dec-17	332	(ˈRW1:29: -Roadway Geometry Check
		W1.29.1130	RW1.29 - Prepare 100% Design	10	10	02-Jan-18	15-Jan-18	329	□ RW:1-29 - Prepare 100% Design
		W1.29.1150	RW1.29 - Final Geotechnical Report	5	5	02-Jan-18	08-Jan-18	329	II RW1.29 - Final Geotechrical Report
		W1.29.1190	RW1.29 - Internal 60% Design Package	0	0		15-Jan-18	329	♦ RW1.29 - Internal 60% Design Package
		W1.29.1200	RW1.29 - Independent Design Check	5	5	16-Jan-18	22-Jan-18	329	II RW1:29 Independent Design Check
		W1.29.1230	RW1.29 - Comment Resolution Meeting	1	1	23-Jan-18	23-Jan-18	329	RW1;29:- Comment Resolution Meeting
		W1.29.1330	RW1.29 - Drawing Revisions (CADD)	3	3	26-Jan-18	30-Jan-18	329	I RW1.29 - Drawing Revisions (CADD)
		W1.29.1340	RW1.29 - Design Revisions	3	3	26-Jan-18	30-Jan-18	329	I RW1.29 - Design Revisions
			•						
		W1.29.1360	RW1.29 - Special Provisions	2	2	29-Jan-18	30-Jan-18	329	I RW1.29 - Special Provisions
		W1.29.1370	RW1.29 - 100% Plan Package	5	5	31-Jan-18	06-Feb-18	329	〗 RW1.29 - 100% Plan Package:
		W1.29.1380	RW1.29 - QC / CJV / Interdiscipline	5	5	07-Feb-18	13-Feb-18	329	II RW1 29 - QC / CJV / Interdiscipline
		W1.29.1410	RW1.29 - Final Design	5	5	14-Feb-18	20-Feb-18	329	II: RW1:29: Final Design:
		W1.29.1420	RW1.29 - Submit Final (100% Level) Plan Package to CJV	0	0		20-Feb-18	329	. ♦ RW1:29 Submit Final (100% Level) Plan Package to CJV
		W1.29.1430	RW1.29 - CJV Document Processing	5	5	21-Feb-18	27-Feb-18	329	I RW1.29 - CJV Dodulment Processing
		W1.29.1440	RW1.29 - Submit Final (100% Level) Plan Package to CDOT	0	0		27-Feb-18	329	◆ RW1.29 - Submit Final (100% Level) Plan Package to CDOT
		W1.29.1450	RW1.29 - CDOT Review - 100%	15	15	28-Feb-18	20-Mar-18	329	□ RW1:29 - CDOT Review - 100%
		W1.29.1480	RW1.29 - Comment Resolution Meeting (Mandatory)	1	1	21-Mar-18		329	I. RW1;29 - Comment Resolution Meeting (Mandatory)
			off-ramp to Steel - Release for Construction (RFC)	49	49	15-Mar-18			
			RW1.29 - Release for Construction (RFC)						RW1:29 - Release for Construction (RFC)
		W1.29.1460	,	49	49	15-Mar-18	22-May-18	329	
		W1.29.1470	RW1.29 - Design/Drawings Revisions	10	10	15-Mar-18	28-Mar-18	329	II RW1.29 - Design/Drawings Revisions
		W1.29.1490	RW1.29 - Update Special Provisions	5	5	22-Mar-18	28-Mar-18	329	¶ RW 1.29:- Update Special Provisions:
		W1.29.1500	RW1.29 - RFC Documents	3	3	29-Mar-18	02-Apr-18	329	I RW1.29 - RFC Documents
		W1.29.1510	RW1.29 - QC / CJV / Interdiscipline	5	5	03-Apr-18	09-Apr-18	329	II RW1.29 - QC / CJV1/ Interdiscipline
		W1.29.1540	RW1.29 - Finalize RFC Package	5	5	10-Apr-18	16-Apr-18	329	II. RW:1.29 - Finalize RFC Package
		W1.29.1550	RW1.29 - Release for Construction (RFC) Submittal to CJV	0	0		16-Apr-18	329	▶ RW1.29 - Release for Construction (RFC) Submittal to CUV
		W1.29.1560	RW1.29 - CJV Document Processing	5	5	17-Apr-18	23-Apr-18	329	II RW1.29 - CJV Décument Processing
		W1.29.1570	RW1.29 - Release for Construction (RFC) Submittal to CDOT	0	0		23-Apr-18	329	◆ RW1;29 - Release for Construction (RFC) Submittal to CDOT
		11 11.20.1070	Tive 1.25 Traisage for Senioragion (Till S) Submittal to SECT				20 7 (0) 10	020	7,77,720,7300,07,07,07,07,07,07,07,07,07,07,07,07,0
		W1.29.1580	RW1.29 - CDOT Review - RFC	15	15	24-Apr-18	14-May-18	329	□ RW1.29 - CDOT Review - RFC
		W1.29.1590	RW1.29 - Comment Resolution Meeting	10	1	15-May-18	15-May-18	329	RW1.29 - Comment Resolution Meeting
			Ţ.	1	0	13-Way-10	-		
		W1.29.1600	RW1.29 - Acceptance	0		10.14	15-May-18	329	● RW1.29 - Acceptance
		W1.29.1610	RW1.29 - Final	5	5	16-May-18		329	II RW1:29 - Fihal
		W1.29.1620	RW1.29 - RFC Documents to Field	0	0		22-May-18	329	◆ RW1:29 - RFC Documents to Field
		RW1.30 - Eastbound I-7		139	139	03-Nov-17	22-May-18	329	
		RW1.30 - Eastbound	I-70 to Steele - Structural Concept Reports / Plans	38	38		29-Dec-17	339	
		W1.30.1020	RW1.30 - Structural Concept Reports / Plans	38	38	03-Nov-17	29-Dec-17	339	RW1.30Structural Concept Reports / Plans:
		W1.30.1000	RW1.30 - Preliminary Geotechnical Report	5	5	03-Nov-17	09-Nov-17	306	1 RW1.30 - Preliminary Geotechnical Report
		W1.30.1010	RW1.30 - Conceptual Design / Layout	3	3	03-Nov-17	07-Nov-17	301	I RW1.30 - Conceptual Design / Layout
		W1.30.1030	RW1.30 - Roadway Alignment / Profile	2	2	03-Nov-17	06-Nov-17	301	I RW 1.30 - Roadway Alignment / Profile
		W1.30.1040	RW1.30 - Concept Plans	5	5	08-Nov-17	14-Nov-17	301	II. RW:1.30 + Concept Plans
			RW1.30 - Concept Plans RW1.30 - Concept Report	5	5			301	II. RW:1.30 - Concept Report
		W1.30.1050	·			08-Nov-17	14-Nov-17	1	
		W1.30.1060	RW1.30 - Prepare Concept Package	2	2	15-Nov-17	16-Nov-17	301	RW1.30 - Prepare Concept Package
		W1.30.1070	RW1.30 - QC / CJV / Interdiscipline	5	5	17-Nov-17	27-Nov-17	339	I RW1.30 - QC / CJV / Interdiscipline
		W1.30.1100	RW1.30 - Finalize Structural Concept Reports / Plans	3	3	28-Nov-17	30-Nov-17	339	I RW1.30,-Finalize Structural Concept Reports / Plans
		W1.30.1110	RW1.30 - Submit Structural Concept Reports and Plans to CJV	0	0		30-Nov-17	339	♦ RW1:30;-;Submit Structural Concept Reports; and Plans; to CJV:
								ļII i	
		W1.30.1140	RW1.30 - CJV Document Processing	5	5	01-Dec-17	07-Dec-17	339	II :RW1.30 -; CJV;Document Processing
		W1.30.1170	RW1.30 - Submit Structural Concept Reports and Plans to CDOT	0	0		07-Dec-17	339	♦: RW1.30 -: Submit Structural Concept Reports and Plans to CDOT:
		W1.30.1180	RW1.30 - CDOT Review	15	15	08-Dec-17	29-Dec-17	339	ID: RW1.30;-;CDOT∶Review
			·	!		*	1		
	Remaining L	Level of Effort	Remaining Work	^ E\	ITD	A 1 70			A 5007 Constant 70
	Actual Level		Critical Remaining Work	CEN	ιιΚ	AL 70			Central 70
				Pa	age 102 d	of 399			Front Range
	Actual Work	(◆ Milestone			Activities			Mobility Group
				IASIN	moi. All	, louvillos			IVIODIIILV GIOUD





	Activity Name	Orgl Dur	Rem Dur	Start	Finish	Total Float 2	017 2018 2019 2020 2021 2022 2023
						I	
W1.30.1240	RW1.30 - Comment Resolution Meeting (Optional)	1	1	29-Dec-17	29-Dec-17	339	(RW1:30:- Comment Resolution Meeting: (Optional):
	70 to Steele - Preliminary (30% Level) Plan Package	33	33		29-Dec-17	329	
<u></u> W1.30.1210	RW1.30 - 30% Design	33	33	10-Nov-17	29-Dec-17	329	RW1.30:-30% Design
W 1.30.1220	RW1.30 - Preliminary 30% Plan Package	5	5	10-Nov-17	16-Nov-17	301	I RW1.30 - Preliminary 30% Plan Package
■ W1.30.1270	RW1.30 - QC / CJV / Interdiscipline	5	5	17-Nov-17	27-Nov-17	301	
W1.30.1280	RW1.30 - Finalize	4	4	28-Nov-17	01-Dec-17	301	RW1.30 - Firnatize
W1.30.1290	RW1.30 - Preliminary (30% Level)Plan Package Submittal	0	0		01-Dec-17	301	♦ RW1.30 - Preliminary (30% Level) Plan Package Submittal
W1.30.1300	RW1.30 - CJV Document Processing	5	5	04-Dec-17	08-Dec-17	301	1 RW1.30 - CJV Document Processing
		0	0	04-060-17			RW1.30 - Submit Preliminary (30% Level)Plan Package to CDOT
W1.30.1310	RW1.30 - Submit Preliminary (30% Level) Plan Package to CDOT	0	U		08-Dec-17	301	₩ HVV1.30 - Suomit Preiminary (30% Levei) man Hackage to ODO11
■ W1.30.1320	RW1.30 - CDOT Review - 30%	14	14	11-Dec-17	29-Dec-17	329	☐ RW1.30CDOT Review - 30%
W1.30.1350	RW1.30 - Comment Resolution Meeting (Optional)	1	1	29-Dec-17	29-Dec-17	329	(RW1.30:- Comment Resolution Meeting (Optional)
	70 to Steele - Final (100% Level) Plan Package	57	57	02-Jan-18		329	
W1.30-Lastbould F	RW1.30 - 100% Design	57	57	02-Jan-18	21-Mar-18	329	RW1:30 - 100% Design
W1.30.1120		10	10	02-Jan-18	15-Jan-18	329	RW1.30 - Prepare 100% Design
	RW1.30 - Prepare 100% Design				-		
W1.30.1150	RW1.30 - Final Geotechnical Report	5	5	02-Jan-18	08-Jan-18	329	II RW1.30 - Final Geotechnical Report
W1.30.1160	RW1.30 - Roadway Geometry Check	3	3	02-Jan-18	04-Jan-18	329	I RW1.30 - Roadway Geometry Check
W 1.30.1190	RW1.30 - Internal 60% Design Package	0	0		15-Jan-18	329	♦ RW:1.30 - Internal:60% Design Package
W 1.30.1200	RW1.30 - Independent Design Check	5	5	16-Jan-18	22-Jan-18	329	II; RW1:30:- Independent Design Check
■ W1.30.1230	RW1.30 - Comment Resolution Meeting	1	1	23-Jan-18	23-Jan-18	329	I RW1:30 - Comment Resolution Meeting
■ W1.30.1330	RW1.30 - Drawing Revisions (CADD)	3	3	26-Jan-18	30-Jan-18	329	I RW1.30 - Drawing Revisions (CADD)
W1.30.1340	RW1.30 - Design Revisions	3	3	26-Jan-18	30-Jan-18	329	I RW1.30 - Design Revisions
W1.30.1340	RW1.30 - Special Provisions	2	2	29-Jan-18	30-Jan-18	329	RW1.30 - Special Provisions
	·				-		
W1.30.1370	RW1.30 - 100% Plan Package	5	5	31-Jan-18	06-Feb-18	329	II RW1.30 - 100% Plan Package
W1.30.1380	RW1.30 - QC / CJV / Interdiscipline	5	5	07-Feb-18	13-Feb-18	329	II RW1.30 + QC / CJV / Interdiscipline
W1.30.1410	RW1.30 - Final Design	5	5	14-Feb-18	20-Feb-18	329	II RW1;30 - Final Design
■ W1.30.1420	RW1.30 - Submit Final (100% Level) Plan Package to CJV	0	0		20-Feb-18	329	♦ RW1:30 - Submit Final (100% Level) Plan Package to CJV
■ W1.30.1430	RW1.30 - CJV Document Processing	5	5	21-Feb-18	27-Feb-18	329	RW1:30;-CJV Document:Processing
W1.30.1440	RW1.30 - Submit Final (100% Level) Plan Package to CDOT	0	0		27-Feb-18	329	◆ RW1.30:- Submit Final (100% Level) Plan Package to CDOT
■ W1.30.1450	RW1.30 - CDOT Review - 100%	15	15	28-Feb-18	20-Mar-18	329	□ RW1:30 - CDOT Review - 1/00%
W1.30.1480	RW1.30 - Comment Resolution Meeting (Mandatory)	1	1	21-Mar-18	21-Mar-18	329	I RW1:30 - Comment Resolution Meeting (Mandatory)
BW1.30 - Eastbound I-7	70 to Steele - Release for Construction (RFC)	49	49	15-Mar-18	22-May-18		
W1.30.1460	RW1.30 - Release for Construction (RFC)	49	49	15-Mar-18	22-May-18	329	RW1,30 - Release for Construction (RFC)
W1.30.1470	RW1.30 - Design/Drawings Revisions	10	10	15-Mar-18	28-Mar-18	329	RW1.30;- Design/Drawings Revisions
W1.30.1470	5 5	5	5	22-Mar-18		329	
	RW1.30 - Update Special Provisions	-			28-Mar-18		Il RW1.30 - Update Special Provisions
W1.30.1500	RW1.30 - RFC Documents	3	3	29-Mar-18	02-Apr-18	329	I RW1.30 - RFC Documents
W1.30.1510	RW1.30 - QC / CJV / Interdiscipline	5	5	03-Apr-18	09-Apr-18	329	II RW1.30 - QC / CJV/ Interdiscipline
W1.30.1540	RW1.30 - Finalize RFC Package	5	5	10-Apr-18	16-Apr-18	329	II RW1 30 - Finalize RFC Package
■ W1.30.1550	RW1.30 - Release for Construction (RFC) Submittal to CJV	0	0		16-Apr-18	329	RW1:30 ÷ Release for Construction (RFC) Submittal to:CJV
■ W1.30.1560	RW1.30 - CJV Document Processing	5	5	17-Apr-18	23-Apr-18	329	II RW1:30 - CJV Document Processing
■ W1.30.1570	RW1.30 - Release for Construction (RFC) Submittal to CDOT	0	0		23-Apr-18	329	♦ RW1:30 - Release for Construction (RFC) Submittal to CDOT
■ W1.30.1580	RW1.30 - CDOT Review - RFC	15	15	24-Apr-18	14-May-18	329	□ RW1.30 + CDOT Review:RFC
		10		· · · · · · · · · · · · · · · · · · ·			
W1.30.1590	RW1.30 - Comment Resolution Meeting	1	1	15-May-18	15-May-18	329	I RW1.30 - Comment Resolution Meeting
W1.30.1600	RW1.30 - Acceptance	0	0		15-May-18	329	. ♦ RW1.30 - Acceptance
■ W1.30.1610	RW1.30 - Final	5	5	16-May-18	22-May-18	329	
W 1.30.1620	RW1.30 - RFC Documents to Field	0	0		22-May-18	329	♦ RW.1.30 - RFC Documents to Field
RW1.31 - WB I-70 West of	Steel at Vasquez	156	156	11-Oct-17	22-May-18	329	
	of Steel at Vasquez - Structural Concept Reports / Plans	55	55	11-Oct-17	29-Dec-17	339	
W1.31.1000	RW1.31 - Structural Concept Reports / Plans	55	55	11-Oct-17	29-Dec-17	339	RW1.31:-Structural Concept;Reports / Plans
W1.31.1010	RW1.31 - Preliminary Geotechnical Report	5	5	11-Oct-17	17-Oct-17	316	II. RW:1:31 - Preliminary, Geotechnical; Report
	·						
W1.31.1020	RW1.31 - Roadway Alignment / Profile	2	2	03-Nov-17	06-Nov-17	309	1 RW1.31 - Rdadway Alignment / Profile
W1.31.1030	RW1.31 - Conceptual Design / Layout	3	3	03-Nov-17	07-Nov-17	301	I RW1.31 - Conceptual Design / Layout
■ W1.31.1040	RW1.31 - Concept Plans	5	5	08-Nov-17	14-Nov-17	301	III RW1.31 - Concept Plans
W 1.31.1050	RW1.31 - Concept Report	5	5	08-Nov-17	14-Nov-17	301	: [0] RW(1.31 - Concept Report:
■ W1.31.1060	RW1.31 - Prepare Concept Package	2	2	15-Nov-17	16-Nov-17	301	II. RW:1.31 + Prepare Concept Package
W1.31.1070	RW1.31 - QC / CJV / Interdiscipline	5	5	17-Nov-17	27-Nov-17	339	RW1:31 - QC/CJV / Interdiscipline
W1.31.1100	RW1.31 - Finalize Structural Concept Reports / Plans	3	3	28-Nov-17	30-Nov-17	339	I RW1.31Finalize Structural Concept Reports / Plans
W1.31.1110	RW1.31 - Submit Structural Concept Reports and Plans to CJV	0	0	20 1404-17	30-Nov-17	339	◆ RW1.31 - Submit Structural Concept Reports and Plans to CJV
W1.31.1120	RW1.31 - CJV Document Processing	5	5	01-Dec-17	07-Dec-17	339	II RW1.31 - ÇJV Document Processing
).	1		
naining Level of Effort	Remaining Work						
ŭ	Remaining Work	CEN	ITR <i>P</i>	AL 70			& ♥ Central 70
ual Level of Effort	Critical Remaining Work			AL 70			
ual Level of Effort		Pa	ITRA age 103 of filter: All A	f 399			Front Range Mobility Group

Activity ID	Activity Name	Orgl Dur	Rem Dur	Start	Finish	Total	
						Float	
W4 04 4400	DWG 04 - 0 has 1 Oursel and 0 are all Black to ODOT				07 D		
■ W1.31.1130	RW1.31 - Submit Structural Concept Reports and Plans to CDOT	0	0		07-Dec-17	339	♦ RW1.31 - Submit Structural Concept Reports and Plans to CDOT:
							∦ ∤ : : : : : : : : : : : : : : : : : : :
<u></u> W1.31.1140	RW1.31 - CDOT Review	15	15	08-Dec-17	29-Dec-17	339	
<u></u> W1.31.1170	RW1.31 - Comment Resolution Meeting (Optional)	1	1	29-Dec-17	29-Dec-17	339	l RW1.31:-:Comment Resolution Meeting:(Optional):
RW1.31 - WB I-70 We	st of Steel at Vasquez - Preliminary (30% Level) Plan Package	43	43	27-Oct-17	29-Dec-17	329	
■ W1.31.1150	RW1.31 - 30% Design	43	43	27-Oct-17	29-Dec-17	329	FW1.31-30% Design
■ W1.31.1160	RW1.31 - Preliminary 30% Plan Package	15	15	27-Oct-17	16-Nov-17	301	0 RW/1.31 - Preliminary,30% Plan Package
W1.31.1200	RW1.31 - QC / CJV / Interdiscipline	5	5	17-Nov-17	27-Nov-17	301	IL RW1:31 - QC/CJV / Interdiscipline
W1.31.1230	RW1.31 - Finalize	4	4	28-Nov-17	01-Dec-17	301	I RW1.31 - Finalize
W1.31.1240	RW1.31 - Preliminary (30% Level)Plan Package Submittal	0	0	20 1101 17	01-Dec-17	301	<mark> </mark>
				04.0 47			╢ ╶╴╴╴
■ W1.31.1250	RW1.31 - CJV Document Processing	5	5	04-Dec-17	08-Dec-17	301	10 RW1.31 - Ç./V Document Processing
■ W1.31.1280	RW1.31 - Submit Preliminary (30% Level)Plan Package to CDOT	0	0		08-Dec-17	301	♦ RW1.31 - Şubmit Preliminary (30% Level) Plan Package to CDOT:
<u></u> W1.31.1290	RW1.31 - CDOT Review - 30%	14	14	11-Dec-17	29-Dec-17	329	
W 1.31.1330	RW1.31 - Comment Resolution Meeting (Optional)	1	1	29-Dec-17	29-Dec-17	329	l: RW1.31;-;Comment Resolution Meeting; (Optional);
RW1.31 - WB I-70 We	st of Steel at Vasquez - Final (100% Level) Plan Package	62	62	22-Dec-17	21-Mar-18	329	
W1.31.1210	RW1.31 - 100% Design	62	62	22-Dec-17	21-Mar-18	329	RW1.31 - 100% Design
W1.31.1220	RW1.31 - Prepare 100% Design	15	15	22-Dec-17	15-Jan-18	329	# · · · · · · · · · · · · · · · · · · ·
W1.31.1260	RW1.31 - Final Geotechnical Report	5	5	02-Jan-18	08-Jan-18	329	
		-	-				
W1.31.1270	RW1.31 - Roadway Geometry Check	3	3	02-Jan-18	04-Jan-18	331	I RW1.31 - Roadway Geometry Check
W1.31.1300	RW1.31 - Internal 60% Design Package	0	0		15-Jan-18	329	∥
_ W 1.31.1310	RW1.31 - Independent Design Check	5	5	16-Jan-18	22-Jan-18	329	
□ W1.31.1320	RW1.31 - Comment Resolution Meeting	1	1	23-Jan-18	23-Jan-18	329	RW1:31- Comment Resolution Meeting
■ W1.31.1340	RW1.31 - Drawing Revisions (CADD)	3	3	26-Jan-18	30-Jan-18	329	I RW1.31 - Drawing Revisions (CADD)
■ W1.31.1350	RW1.31 - Design Revisions	3	3	26-Jan-18	30-Jan-18	329	I RW1.31- Design Revisions
W1.31.1360	RW1.31 - Special Provisions	2	2	29-Jan-18	30-Jan-18	329	U
W1.31.1370	RW1.31 - 100% Plan Package	5	5	31-Jan-18	06-Feb-18	329	∥
	-		-		-		
W1.31.1380	RW1.31 - QC / CJV / Interdiscipline	5	5	07-Feb-18	13-Feb-18	329	4
W1.31.1410	RW1.31 - Final Design Package	5	5	14-Feb-18	20-Feb-18	329	
<u></u> W1.31.1420	RW1.31 - Submit Final (100% Level) Plan Package to CJV	0	0		20-Feb-18	329	♦ RW1:31 - Submit Final (100% Level) Plan Package to CJV
W 1.31.1430	RW1.31 - CJV Document Processing	5	5	21-Feb-18	27-Feb-18	329	
W1.31.1440	RW1.31 - Submit Final (100% Level) Plan Package to CDOT	0	0		27-Feb-18	329	♦ RW1.31 - Submit Final (100% Level) Plan Package to CDOT
	· · · · · ·						
■ W1.31.1450	RW1.31 - CDOT Review - 100%	15	15	28-Feb-18	20-Mar-18	329	□ RW1.31 - CDOT Review - 100%
W1.31.1480	RW1.31 - Comment Resolution Meeting (Mandatory)	1	1	21-Mar-18	21-Mar-18	329	I RW1:31 - Comment Resolution Meeting (Mandatory):
	st of Steel at Vasquez - Release for Construction (RFC)	49	49	15-Mar-18		329	
W1.31.1460	RW1.31 - Release for Construction (RFC)	49	49	15-Mar-18	22-May-18	329	RW:1:31 - Release for Construction (RFC)
	, ,				-		41 : : : : : : : : : : : : : : : : : : :
W1.31.1470	RW1.31 - Design/Drawings Revisions	10	10	15-Mar-18	28-Mar-18	329	∦
W1.31.1490	RW1.31 - Update Special Provisions	5	5	22-Mar-18	28-Mar-18	329	
<u></u> W1.31.1500	RW1.31 - RFC Documents	3	3	29-Mar-18	02-Apr-18	329	I RW1.31 - RFC Documents
W 1.31.1510	RW1.31 - QC / CJV / Interdiscipline	5	5	03-Apr-18	09-Apr-18	329	II RW∄-81 - QC / CJV/-Interdisciptine
■ W1.31.1540	RW1.31 - Finalize RFC Package	5	5	10-Apr-18	16-Apr-18	329	JI RW:1.31 - Finalize RFC Package
W1.31.1550	RW1.31 - Release for Construction (RFC) Submittal to CJV	0	0	•	16-Apr-18	329	•
W1.31.1560	RW1.31 - CJV Document Processing	5	5	17-Apr-18	23-Apr-18	329	.
	-	0	0	17 7101 10	· · · · · · · · · · · · · · · · · · ·	329	∤
■ W1.31.1570	RW1.31 - Release for Construction (RFC) Submittal to CDOT	0	U		23-Apr-18	329	₩ RW 1,31 - Release for Construction (RFC) Submittal to CDO1
_ W4 04 4500	DW4.94 CDOT Poview DEC	1-	4.5	04 4 10	14 Mai: 10		T DW 24 COOT DAILY PRO
W1.31.1580	RW1.31 - CDOT Review - RFC	15	15	24-Apr-18	14-May-18	329	#
W1.31.1590	RW1.31 - Comment Resolution Meeting	1	1	15-May-18	15-May-18	329	
<u></u> W1.31.1600	RW1.31 - Acceptance	0	0		15-May-18	329	U
W 1.31.1610	RW1.31 - Final	5	5	16-May-18	22-May-18	329	II: RW1:31 - Final
W1.31.1620	RW1.31 - RFC Documents to Field	0	0		22-May-18	329	A RW1.31 - RFC Documents to Field
RW1.32 - Westbound or		156	156	11-Oct-17	22-May-18	329	
	on-ramp from Vasquez - Structural Concept Reports / Plans	55	55	11-Oct-17	29-Dec-17	339	
W1.32.1000	RW1.32 - Structural Concept Reports / Plans			11-Oct-17	29-Dec-17 29-Dec-17		DW1 22 Ctrustural Concent Pagette / Plage
	·	55	55			339	U
₩1.32.1010	RW1.32 - Preliminary Geotechnical Report	5	5	11-Oct-17	17-Oct-17	316	Ⅱ
<u></u> W1.32.1020	RW1.32 - Roadway Alignment / Profile	2	2	03-Nov-17	06-Nov-17	309	
W1.32.1030	RW1.32 - Conceptual Design / Layout	3	3	03-Nov-17	07-Nov-17	301	I RW1.32 - Conceptual Design / Layout
W1.32.1040	RW1.32 - Concept Plans	5	5	08-Nov-17	14-Nov-17	301	III RW/1/32 - Concept Plans
W1.32.1050	RW1.32 - Concept Report	5	5	08-Nov-17	14-Nov-17	301	III. RW/1.32 - Concept Report
W1.32.1060	RW1.32 - Prepare Concept Package	2	2	15-Nov-17	16-Nov-17	301	II. RW1.32 - Prepare Concept Package:
W1.32.1000 W1.32.1070	RW1.32 - QC / CJV / Interdiscipline	5	5	17-Nov-17		339	
	·		5		27-Nov-17		+
W1.32.1100	RW1.32 - Finalize Structural Concept Reports / Plans	3	3	28-Nov-17	30-Nov-17	339	RW1.32 - Finalize Structural Concept Reports / Plans
Domeining Level of Effect	1 Pamaining Work	_					
Remaining Level of Effort	Remaining Work	CEV	JTR/	AL 70			Central 70
Actual Level of Effort	Critical Remaining Work						
Actual Work	♦ Milestone		age 104 of				Front Range
	· ·······	TASK	filter: All A	Activities			Mobility Group
							The state of the s

Activity ID		Activity Name	Orgl Dur	Rem Dur	Start	Finish	Total_	
							Float 20	2017 2018 2019 2020 2021 2022 2023 2024 3 3 3 3 3 3 3 3 3
	■ W1.32.1110	RW1.32 - Submit Structural Concept Reports and Plans to CJV	0	0		30-Nov-17	339	◆ RW1.32;- Submit Structural Concept Reports and Plans to CJV
	W1.32.1120	RW1.32 - CJV Document Processing	5	5	01-Dec-17	07-Dec-17	339	II RW1.32 - CJV Document Processing
	W1.32.1130	RW1.32 - Submit Structural Concept Reports and Plans to CDOT	0	0		07-Dec-17	339	♦ RW1.32 - Submit Structural Concept Reports and Plans to CDOT
	W1.32.1140	RW1.32 - CDOT Review	15	15	08-Dec-17	29-Dec-17	339	ID: RW1:32;-;CD;OT;Review
	W1.32.1170	RW1.32 - Comment Resolution Meeting (Optional)	1	1	29-Dec-17	29-Dec-17	339	RW1.32 -Comment Resolution Meeting (Optional)
	RW1.32 - Westbou	und on-ramp from Vasquez - Preliminary (30% Level) Plan Package	43	43	27-Oct-17	29-Dec-17	329	
	W1.32.1150	RW1.32 - 30% Design	43	43	27-Oct-17	29-Dec-17	329	
	W1.32.1160	RW1.32 - Preliminary 30% Plan Package	15	15	27-Oct-17	16-Nov-17	301	□: RW1.32 + Preliminary:30% Plan Package
	W1.32.1200	RW1.32 - QC / CJV / Interdiscipline	5	5	17-Nov-17	27-Nov-17	301	l RW1.32;- QC /′CJV / Interdiscipline
	W1.32.1230	RW1.32 - Finalize	4	4	28-Nov-17		301	RW1.32 - Finalize
	W1.32.1240	RW1.32 - Preliminary (30% Level)Plan Package Submittal	0	0	04 Dec 17	01-Dec-17	301	♦ RW1.32 - Prelimínary (30% Level) Plan Package Supmittal
	W1.32.1250 W1.32.1280	RW1.32 - CJV Document Processing RW1.32 - Submit Preliminary (30% Level)Plan Package to CDOT	5	5	04-Dec-17	08-Dec-17 08-Dec-17	301 301	II RW1.32 - C√V Document Processing ♦ RW1.32 - Submit Pretiminary (30% Levet) Plan Package to CDOT:
	W 1.32.1200	11W1.32 - Submit Helliminary (30% Level) land ackage to ODO1		0		00-Dec-17	301	▼ 1,1471.52 - Swithit Heinima y (50% Level) Hart Habage to GDOH
	■ W1.32.1290	RW1.32 - CDOT Review - 30%	14	14	11-Dec-17	29-Dec-17	329	D RW1:32;-;CDOT;Review - 30%
	W1.32.1330	RW1.32 - Comment Resolution Meeting (Optional)	1	1	29-Dec-17	29-Dec-17	329	l :RW1.32:-:Comment Resolution Meeting:(Optional):
	RW1.32 - Westbou	und on-ramp from Vasquez - Final (100% Level) Plan Package	62	62	22-Dec-17	21-Mar-18	329	
	W1.32.1210	RW1.32 - 100% Design	62	62	22-Dec-17	21-Mar-18	329	RW1.32 - 100% Design
	W1.32.1220	RW1.32 - Prepare 100% Design	15	15	22-Dec-17	15-Jan-18	329	□ RW:1.32 - Prepare 100% Design
	W1.32.1260	RW1.32 - Final Geotechnical Report	5	5	02-Jan-18	08-Jan-18	329	II RW1.32 - Final Geotechnicat Report
	W1.32.1270 W1.32.1300	RW1.32 - Roadway Geometry Check RW1.32 - Internal 60% Design Package	0	0	02-Jan-18	04-Jan-18 15-Jan-18	331 329	I RW1.32 - Roadway Geometry Check: ■ RW1.32 - Internal 60% Design Package
	W1.32.1310	RW1.32 - Internal 60% Design Fackage	5	5	16-Jan-18	22-Jan-18	329	■ RW1.32 - Internation/s Design Fackage IF RW1.32 - Independent Design Check
	W1.32.1320	RW1.32 - Comment Resolution Meeting	1	1	23-Jan-18	23-Jan-18	329	RW1;32:- Comment Resolution: Meeting
	W1.32.1340	RW1.32 - Drawing Revisions (CADD)	3	3	26-Jan-18	30-Jan-18	329	I RW 1.32 -: Drawing: Revisions (CADD)
	W1.32.1350	RW1.32 - Design Revisions	3	3	26-Jan-18	30-Jan-18	329	I RW1.32 - Design Revisions
	W1.32.1360	RW1.32 - Special Provisions	2	2	29-Jan-18	30-Jan-18	329	I RW1.32 - Special Provisions
	■ W1.32.1370	RW1.32 - 100% Plan Package	5	5	31-Jan-18	06-Feb-18	329	II RW1.32 - 100% Plan Package:
	W1.32.1380	RW1.32 - QC / CJV / Interdiscipline	5	5	07-Feb-18	13-Feb-18	329	il RW1.32 - QC / CJV / Interdiscipline:
	W1.32.1410	RW1.32 - Final Design Package	5	5	14-Feb-18	20-Feb-18	329	II RW1:32 - Final Design Package
	W1.32.1420 W1.32.1430	RW1.32 - Submit Final (100% Level) Plan Package to CJV RW1.32 - CJV Document Processing	5	5	21-Feb-18	20-Feb-18 27-Feb-18	329 329	. ♦ R.W.1.32 - Submit:Final:(100% Level) Plan:Package to CJV ■ RW1.32:-CJV Dodument:Processing
	W1.32.1440	RW1.32 - GSV Bocament Processing RW1.32 - Submit Final (100% Level) Plan Package to CDOT	0	0	21-1 60-10	27-Feb-18	329	♦ RW1.32:-Submit Final (100% Level) Plan Package to CDOT
	■ W1.32.1450	RW1.32 - CDOT Review - 100%	15	15	28-Feb-18	20-Mar-18	329	□: RW1:32 - CDOT Review - 100%
	W1.32.1480	RW1.32 - Comment Resolution Meeting (Mandatory)	1	1	21-Mar-18		329	I: RW1:32 - Comment Resolution Meeting (Mandatory)
	RW1.32 - Westbou	und on-ramp from Vasquez - Release for Construction (RFC)	49	49	15-Mar-18	22-May-18	329	
	W1.32.1460	RW1.32 - Release for Construction (RFC)	49	49	15-Mar-18	22-May-18	329	RW1:32 - Release for Construction:(RFC);
	W1.32.1470	RW1.32 - Design/Drawings Revisions	10	10	15-Mar-18	28-Mar-18	329	□ RW1.32:- Design/Drawings Revisions
	W1.32.1490	RW1.32 - Update Special Provisions	5	5	22-Mar-18	28-Mar-18	329	□ RW1.32 - Update Special Provisions
	W1.32.1500	RW1.32 - RFC Documents	3	3	29-Mar-18	02-Apr-18	329	I RW1.32 - RFC Documents
	W1.32.1510 W1.32.1540	RW1.32 - QC / CJV / Interdiscipline	5	5	03-Apr-18	09-Apr-18	329 329	I RW1.32 - QC / CJV/ Interdiscipline
	W1.32.1550	RW1.32 - Finalize RFC Package RW1.32 - Release for Construction (RFC) Submittal to CJV	0	0	10-Apr-18	16-Apr-18 16-Apr-18	329	II: RW1.32 + Finalize RFC Package ★ RW1.32 - Release for Construction (RFC) Submittal to CJV
	W1.32.1560	RW1.32 - CJV Document Processing	5	5	17-Apr-18	23-Apr-18	329	IF RW1:32 - CJV Document Processing
	W1.32.1570	RW1.32 - Release for Construction (RFC) Submittal to CDOT	0	0	<u> </u>	23-Apr-18	329	♦ RW1:32 - Release for Construction (RFC) Submittal to CDOT
	W1.32.1580	RW1.32 - CDOT Review - RFC	15	15	24-Apr-18	14-May-18	329	□ RW1.32 - CDOT Review - RFC
	W1.32.1590 W1.32.1600	RW1.32 - Comment Resolution Meeting RW1.32 - Acceptance	0	0	15-May-18	15-May-18 15-May-18	329 329	I RW:1.32 - Comment Resolution Meeting ★ RW:1.32 - Acceptance
	W1.32.1610	RW1.32 - Final	5	5	16-May-18	-	329	■ RW1.32 - Acceptance
	W1.32.1620	RW1.32 - RFC Documents to Field	0	0	10 May 10	22-May-18	329	★ RW1:32 - RFC Documents to Field
		ok Street South - Drainage	140	140	07-May-18	21-Nov-18	201	
	RW1.34 - West of 0	Cook Street South - Drainage - Structural Concept Reports / Plans	42	42	07-May-18	05-Jul-18	208	
	W1.34.1020	RW1.34 - Structural Concept Reports / Plans	42	42	07-May-18		208	RW1.34 - Structural Concept Reports / Plans
	W1.34.1000	RW1.34 - Preliminary Geotechnical Report	5	5	07-May-18	11-May-18	173	II : RW1.34 - Preliminaty: Geotechnical Report
	W1.34.1030	RW1.34 - Roadway Alignment / Profile	2	2	07-May-18	-	176	I RW1.34 - Roadway Alignment / Profile
	W1.34.1010	RW1.34 - Conceptual Design / Layout	3	3	09-May-18	,	173	I RW1.84 - Conceptual Design / Layout
	W1.34.1040	RW1.34 - Concept Plans	5	5	14-May-18	-	173	I RW1:34 - Concept Plans:
	W1.34.1050	RW1.34 - Concept Report	5	5	14-May-18	18-May-18	173	II RW:1:34 - Concept Report:
Remai	ning Level of Effort	Remaining Work	CEN	JTD	AL 70			Central 70
Actual	Level of Effort	Critical Remaining Work						
Actual	Work •	◆ Milestone		age 105 o				Front Range
			I ASK	. mær: All	Activities			Mobility Group

ctivity ID		Activity Name	Orgl Dur Rem Du		Start	Finish	Total							
							Float 201		2018	2019 2020 	2021	2022	2023	
	W1.34.1060	RW1.34 - Prepare Concept Package	2	2	21-May-18	22-May-18	173	11911		V1.34 - Prepare Concept Package	11191111991111	19111199111	19111991	11119111199
	W1.34.1070	RW1.34 - QC / CJV / Interdiscipline	5	5	23-May-18	30-May-18	208		The state of the state of	W1:34 - QC / CJV / Interdiscipline				
	W1.34.1100	RW1.34 - Finalize Structural Concept Reports / Plans	5	5	31-May-18	-	208			W1.34 - Finalize Structural Concept Reports /	Plans			1-
	W1.34.1110	RW1.34 - Submit Structural Concept Reports and Plans to CJV	0	0	31-May-10	06-Jun-18	208			W1.34 - Submit Structural Concept Reports a				
	W1.34.1140	RW1.34 - CJV Document Processing	5	5	07-Jun-18	13-Jun-18	208		ı ı	W1.34 - CJV Document Processing				
	W1.34.1170	RW1.34 - Submit Structural Concept Reports and Plans to CDOT	0	0	07-3011-10	13-Jun-18	208		1 1 1 1 1 1 1 1 1	W1.34 - Submit Structural Concept Reports a	nd Plans to CDOT			
				1-	11.1.10	05.1.1.0				3,47,47,48,87,4				
	W1.34.1180	RW1.34 - CDOT Review	15	15	14-Jun-18	05-Jul-18	208			RW1.34 - CDOT Review			1-	4-1-14-1-14-1-1-1-1
	W1.34.1240	RW1.34 - Comment Resolution Meeting (Optional)	1	1	05-Jul-18	05-Jul-18	208		111111111	RW1.34 - Comment Resolution Meeting (Opti	onal);			
		ook Street South - Drainage - Preliminary (30% Level) Plan Package	32	32	16-May-18		201							
	W1.34.1210	RW1.34 - 30% Design	32	32	16-May-18	29-Jun-18	201			RW 1,34;-30% Design				
	W1.34.1220	RW1.34 - Preliminary 30% Plan Package	5	5	16-May-18	22-May-18	173			V1.34 - Preliminary 30% Plan Package				
	W1.34.1270	RW1.34 - QC / CJV / Interdiscipline	5	5	23-May-18	30-May-18	173	-1-1-1-1-1	-1	N1.34 - QC / CJV / Interdiscipline		4-1-24-2-4-2-4-2-4-2-4-2-4-2-4-2-4-2-4-2	1-1-11-1-1-1-1-1-1-1-1-1-1-1-1-1-1-1-1-1	
	W1.34.1280	RW1.34 - Finalize	3	3	31-May-18	04-Jun-18	173		(1 R)	W1.34 - Finalize				
	W1.34.1290	RW1.34 - Preliminary (30% Level)Plan Package Submittal	0	0		04-Jun-18	173		◆ R\	W1.34 - Preliminary (30% Level) Plan Package	Submittal		1:::::::::	
	W1.34.1300	RW1.34 - CJV Document Processing	4	4	05-Jun-18	08-Jun-18	173		I R	W1.34 - CJV Document Processing				
	W1.34.1310	RW1.34 - Submit Preliminary (30% Level)Plan Package to CDOT	0	0		08-Jun-18	173		♦ R	W1.34 - Submit Preliminary (30% Level)Plan	ackage to CDOT			
	■ W1.34.1320	RW1.34 - CDOT Review - 30%	15	15	11-Jun-18	29-Jun-18	201			RW1.34 - CDOT Review - 30%				
	W1.34.1350	RW1.34 - Comment Resolution Meeting (Optional)	1	1	29-Jun-18	29-Jun-18	201	+		RW1.34 - Comment Resolution Meeting (Optic	nal)	1- 4-1- 4- 1- 1- 1- 1- 1- 1- 1- 1- 1- 1- 1- 1- 1-	1-1-11-1-1-1-1	<u> </u>
		ook Street South - Drainage - Final (100% Level) Plan Package	57	57	02-Jul-18	20-Sep-18	201			11 1 1 1 1 1 1 1 1 1 1 1 1 1 1 1 1 1 1	1.4.			
	W1.34.1120	RW1.34 - 100% Design	57	57	02-Jul-18	20-Sep-18	201		::::::::::::::::::::::::::::::::::::::	RW:1:34 - 100% Design				
	W1.34.1120	RW1.34 - Prepare 100% Design	10	10	02-Jul-18	16-Jul-18	201			RW1.34 - Prepare 100% Design				
	W1.34.1150	RW1.34 - Frepare 100 /s Design	5	5	02-Jul-18		201			RW1.34 - Final Geotechnical Report				
		· ·		-		09-Jul-18						4-	1-1-1-1-1-1-1-1-1-1-1	<u> </u>
	W1.34.1160	RW1.34 - Roadway Geometry Check	3	3	02-Jul-18	05-Jul-18	201			RW1.34 Roadway Geometry Check				
	W1.34.1190	RW1.34 - Internal 60% Design Package	0	0		16-Jul-18	201			RW1.34 - Internal 60% Design Package				
	W1.34.1200	RW1.34 - Independent Design Check	5	5	17-Jul-18	23-Jul-18	201			RW1.34 - Independent Design Check				
	W1.34.1230	RW1.34 - Comment Resolution Meeting	1	1	24-Jul-18	24-Jul-18	201			RW1.34 - Comment Resolution Meeting				
	W1.34.1330	RW1.34 - Drawing Revisions (CADD)	3	3	27-Jul-18	31-Jul-18	201			RW1.34 - Drawing Revisions (CADD)			1.1.11.1.1.1.1.1.1	
	W1.34.1340	RW1.34 - Design Revisions	3	3	27-Jul-18	31-Jul-18	201			RW1.34 - Design Revisions			1:::::::::	
	W1.34.1360	RW1.34 - Special Provisions	2	2	30-Jul-18	31-Jul-18	201		1111111	RW1:34:-Special Provisions				
	W1.34.1370	RW1.34 - 100% Plan Package	5	5	01-Aug-18	07-Aug-18	201		::::: 0	RW1.34 - 100% Plan Package			1:::::::::	
	W 1.34.1380	RW1.34 - QC / CJV / Interdiscipline	5	5	08-Aug-18	14-Aug-18	201		::::::0	RW1.34 + QC / CJV / Interdiscipline			1::::::::::::::::::::::::::::::::::::::	
	W1.34.1410	RW1.34 - Final Design	5	5	15-Aug-18	21-Aug-18	201			RW1:34 - Final Design				
	W1.34.1420	RW1.34 - Submit Final (100% Level) Plan Package to CJV	0	0		21-Aug-18	201		1111111	♠ RW1;34 - Submit Final (100% Level) Plan I	Package to CJV			
	W1.34.1430	RW1.34 - CJV Document Processing	5	5	22-Aug-18	28-Aug-18	201			RW1.34 - CJV Document Processing				
	W1.34.1440	RW1.34 - Submit Final (100% Level) Plan Package to CDOT	0	0		28-Aug-18	201			♦ RW1.34 - Submit Final (100% Level) Plan	Package to CDOT			
	■ W1.34.1450	RW1.34 - CDOT Review - 100%	15	15	29-Aug-18	19-Sep-18	201			RW:1.34 - CDOT Review - 1:00%				
	W1.34.1480	RW1.34 - Coor Review - 100% RW1.34 - Comment Resolution Meeting (Mandatory)	13	10		· · · · · ·				RW134 - Comment Resolution Meeting (Mandathall III			
		3 (),	49	49	20-Sep-18	20-Sep-18 21-Nov-18	201			in nviisar Comment nesolutoriweeting (vialiualui y)			
	W1.34 - West 61 Co	pok Street South - Drainage - Release for Construction (RFC) RW1.34 - Release for Construction (RFC)	49		14-Sep-18	21-Nov-18				RW1.34 - Release for Construction (F	<u> </u>			
				49	· ·		201				Γ Ψ):			
	W1.34.1470	RW1.34 - Design/Drawings Revisions	10	10	14-Sep-18	27-Sep-18	201			RW1.34 - Design/Drawings Revisions				
	W1.34.1490	RW1.34 - Update Special Provisions	5	5	21-Sep-18	27-Sep-18	201			RW1.34 - Update Special Provisions			1::::::::::::::::::::::::::::::::::::::	
	W1.34.1500	RW1.34 - RFC Documents	3	3	28-Sep-18	02-Oct-18	201	-1-1-1-1-1-1		RW1.34 - RFC Documents			1-	
	W1.34.1510	RW1.34 - QC / CJV / Interdiscipline	5	5	03-Oct-18	09-Oct-18	201			I RW1.34 - QC / CJV / Interdiscipline				
	W1.34.1540	RW1.34 - Finalize RFC Package	5	5	10-Oct-18	16-Oct-18	201			II RW134 - Finalize RFC Package			1::::::::::::::::::::::::::::::::::::::	
	W1.34.1550	RW1.34 - Release for Construction (RFC) Submittal to CJV	0	0		16-Oct-18	201			RW1 34 - Release for Construction (RF	C) Submittal to CJV			
	W1.34.1560	RW1.34 - CJV Document Processing	5	5	17-Oct-18	23-Oct-18	201			RW1.34 - CJV Document Processing				
	W1.34.1570	RW1.34 - Release for Construction (RFC) Submittal to CDOT	0	0		23-Oct-18	201			◆ RW1.34 - Release for Construction (RF	C) Submittal to CDOT			
	W1.34.1580	RW1.34 - CDOT Review - RFC	15	15	24-Oct-18	13-Nov-18	201			RW1.34 - CDOT Review - RFC				
	W1.34.1590	RW1.34 - Comment Resolution Meeting	1	1	14-Nov-18	14-Nov-18	201			I RW1.34 - Comment Resolution Meetin	g		[::::::::	
	W1.34.1600	RW1.34 - Acceptance	0	0		14-Nov-18	201			♠ RW1.34 - Acceptance			1::::::::::	
	■ W1.34.1610	RW1.34 - Final	5	5	15-Nov-18	21-Nov-18	201			RW1.34 - Final			1:::::::::	
	■ W1.34.1620	RW1.34 - RFC Documents to Field	0	0		21-Nov-18	201			RW1.34 - RFC Documents to Field				
	RW1.35 - Eastbound I-7	70 to Cook	141	141	04-May-18	21-Nov-18	955							
	RW1.35 - Eastbound	I I-70 to Cook - Structural Concept Reports / Plans	38	38	04-May-18	27-Jun-18	1058						1	
	W1.35.1020	RW1.35 - Structural Concept Reports / Plans	38	38	04-May-18		213			RW1.35 - Structural Concept Reports / Plans			1	
	W1.35.1000	RW1.35 - Preliminary Geotechnical Report	5	5	04-May-18	10-May-18	1091			/1.35 - Preliminary Geptechnical Report			1::::::::	
	W1.35.1010	RW1.35 - Conceptual Design / Layout	3	3	04-May-18	-	173		The state of the state of	/1.35 - Conceptual Design / Layout			<u> </u>	
Pomoir	ning Level of Effort	Remaining Work								<u> </u>				
	Level of Effort	Critical Remaining Work	CEN	NTR	AL 70						Central	l 70		
		-		age 106 d			1		From	nt Range	Ŷ			
Actual \	Work ♦	◆ Milestone			Activities		1			oility Group				
			17.01						IVIOL	DILLY CHOOL				





	Activity Name	Orgl Dur	nelli Dül	Start	Finish	Total Float 2	2017 2018 2019 2020 2021 2022 2023
W1.35.1030	RW1.35 - Roadway Alignment / Profile	2	2	07-May-18	08-May-18	173	I. RW1.35 - Roadway Alignment / Profile
W1.35.1040	RW1.35 - Concept Plans	5	5	09-May-18	15-May-18	173	III RW:1.35 - Concept Plans:
W1.35.1050	RW1.35 - Concept Report	5	5	09-May-18	15-May-18	173	II: RW1.35 - Concept Report:
W1.35.1060	RW1.35 - Prepare Concept Package	2	2	16-May-18	17-May-18	173	RW1:35 - Prepare Concept Package
W1.35.1070	RW1.35 - QC / CJV / Interdiscipline	5	5	18-May-18	24-May-18	213	II RW1,35 - QC/CJV / Interdiscipline
W1.35.1100	RW1.35 - Finalize Structural Concept Reports / Plans	3	3	25-May-18	30-May-18	213	It RW1.35;- Finalize Structural Concept Reports / Plans
W1.35.1100	RW1.35 - Submit Structural Concept Reports and Plans to CJV	0	0	23-iviay-10	30-May-18	213	RW1.35:- Submit Structural Concept Reports and Plans to CJV. RW1.35:- Submit Structural Concept Reports and Plans to CJV.
	DWG 6 0 WD			04.14	00 1 40		
W1.35.1140 W1.35.1170	RW1.35 - CJV Document Processing RW1.35 - Submit Structural Concept Reports and Plans to CDOT	5	5	31-May-18	06-Jun-18 06-Jun-18	213 213	RW1.35 - CJV:Document: Processing
***************************************	11111.00 Cashiik Ciradana Concept Noporte and Thank to CSC 1						V
W1.35.1180	RW1.35 - CDOT Review	15	15	07-Jun-18 27-Jun-18	27-Jun-18 27-Jun-18	213	☐ RW1.35:- CDOT Review
W1.35.1240	RW1.35 - Comment Resolution Meeting (Optional)	05	05			213	[RW1:35:- Comment Resolution Meeting (Optional)
	-70 to Cook - Preliminary (30% Level) Plan Package	35	35	11-May-18		201	
W1.35.1210	RW1.35 - 30% Design	35	35	11-May-18	29-Jun-18	201	IRW1:35:- 30% Design
W1.35.1220	RW1.35 - Preliminary 30% Plan Package	5	5	11-May-18	17-May-18	173	II: RW:1:35 - Preliminary 30% Plan Package
W1.35.1270	RW1.35 - QC / CJV / Interdiscipline	5	5	18-May-18	24-May-18	173	II: RW1:35:- QC /:CJV / Interdiscipline
W1.35.1280	RW1.35 - Finalize	5	5	25-May-18	01-Jun-18	173	II RW1.35Finalize
W1.35.1290	RW1.35 - Preliminary (30% Level)Plan Package Submittal	0	0		01-Jun-18	173	♦ RW1.35 - Preliminary (30% Level) Plan Package Submittal
W1.35.1300	RW1.35 - CJV Document Processing	5	5	04-Jun-18	08-Jun-18	173	II RW1.35 - CUV Dopument Processing
W1.35.1310	RW1.35 - Submit Preliminary (30% Level)Plan Package to CDOT	0	0		08-Jun-18	173	♦ RW1.35 - Submit Preliminary (30% Level) Plan Package to CDOT:
■ W1.35.1320	RW1.35 - CDOT Review - 30%	15	15	11-Jun-18	29-Jun-18	201	□ RW1.35:-CDOT:Review - 30%
W1.35.1350		10	10	29-Jun-18	29-Jun-18	201	RW1.35 - Comment Resolution Meeting (Optional)
	RW1.35 - Comment Resolution Meeting (Optional)) AW 1.33 - Comment resolution Meeting (Optonal)
	-70 to Cook - Final (100% Level) Plan Package	57	57	02-Jul-18		201	, , , , , , , , , , , , , , , , , , , ,
W1.35.1120	RW1.35 - 100% Design	57	57	02-Jul-18	20-Sep-18	201	RW1;35-100% Design
W1.35.1130	RW1.35 - Prepare 100% Design	10	10	02-Jul-18	16-Jul-18	201	□ RW1.35 - Prepare 100% Design
■ W1.35.1150	RW1.35 - Final Geotechnical Report	5	5	02-Jul-18	09-Jul-18	201	II : RW1.35 - Final Geotechnical Report
W1.35.1160	RW1.35 - Roadway Geometry Check	3	3	02-Jul-18	05-Jul-18	201	I RW1.35 - Roadway Geometry Check
W1.35.1190	RW1.35 - Internal 60% Design Package	0	0		16-Jul-18	201	NW1.35 - Internal 60% Design Package
W1.35.1200	RW1.35 - Independent Design Check	5	5	17-Jul-18	23-Jul-18	201	II RW1,35⊱ Independent Design Check
W1.35.1230	RW1.35 - Comment Resolution Meeting	1	1	24-Jul-18	24-Jul-18	201	I RW1:35 - Comment Resolution;Meeting
W1.35.1330	RW1.35 - Drawing Revisions (CADD)	3	3	27-Jul-18	31-Jul-18	201	I :RW1:35:∹Drawing/Revisions (CADD):
	, ,						
W1.35.1340	RW1.35 - Design Revisions	3	3	27-Jul-18	31-Jul-18	201	I RW1.35 Design Revisions
W1.35.1360	RW1.35 - Special Provisions	2	2	30-Jul-18	31-Jul-18	201	l ʿRW1.35- Special Provisions
W1.35.1370	RW1.35 - 100% Plan Package	5	5	01-Aug-18	07-Aug-18	201	1 RW1.35 - 100% Plan Package
W1.35.1380	RW1.35 - QC / CJV / Interdiscipline	5	5	08-Aug-18	14-Aug-18	201	II RW1.35 - QC / CJV./ Interdiscipline
W1.35.1410	RW1.35 - Final Design	5	5	15-Aug-18	21-Aug-18	201	II. RW1:35: Final Design
W1.35.1420	RW1.35 - Submit Final (100% Level) Plan Package to CJV	0	0		21-Aug-18	201	🔷 RW1:35 - Submit:Finali (100% Level) Plan Package to CJV
W1.35.1430	RW1.35 - CJV Document Processing	5	5	22-Aug-18	28-Aug-18	201	II RW1:35:∹CJV Document Processing
W1.35.1440	RW1.35 - Submit Final (100% Level) Plan Package to CDOT	0	0		28-Aug-18	201	♦ RW1:35:- Submit Final (100% Level) Plan Package to CDOT:
■ W1.35.1450	RW1.35 - CDOT Review - 100%	15	15	29-Aug-18	19-Sep-18	201	□ RW:1;35- CDOT Review - 1:00%:
W1.35.1480	RW1.35 - Comment Resolution Meeting (Mandatory)	1	1	20-Sep-18	-	201	II. RW:1:35 - Comment Resolution:Meeting (Mandatory):
RW1.35 - Eastbound	l-70 to Cook - Release for Construction (RFC)	49	49	14-Sep-18	21-Nov-18	201	
W1.35.1460	RW1.35 - Release for Construction (RFC)	49	49	14-Sep-18	21-Nov-18	201	RW1:35 - Rèléase for Construction (RFC)
W1.35.1470	RW1.35 - Design/Drawings Revisions	10	10	14-Sep-18	27-Sep-18	201	II RW1.35:- Design/Drawings Revisions
W1.35.1490	RW1.35 - Update Special Provisions	5	5	21-Sep-18	27-Sep-18	201	RW1:35: Update Special Provisions:
W1.35.1490	RW1.35 - RFC Documents	3	3	28-Sep-18	02-Oct-18	201	I RW1.35 - RFC Documents:
			-	- ·			
W1.35.1510	RW1.35 - QC / CJV / Interdiscipline	5	5	03-Oct-18	09-Oct-18	201	1 RW1.35 - QC / CJV / Interdiscipline
W1.35.1540	RW1.35 - Finalize RFC Package	5	5	10-Oct-18	16-Oct-18	201	□ RW1.35 - Finalize RFC Package
W1.35.1550	RW1.35 - Release for Construction (RFC) Submittal to CJV	0	0		16-Oct-18	201	→ RW1:35 - Rèléase for Construction (RFC) Submittal to CJV
■ W1.35.1560	RW1.35 - CJV Document Processing	5	5	17-Oct-18	23-Oct-18	201	II. RW1;35 - CUV Document Processing
W1.35.1570	RW1.35 - Release for Construction (RFC) Submittal to CDOT	0	0		23-Oct-18	201	: ♦ RW1:35 - Release for Construction (RFC) Submittal to CDOT
■ W1.35.1580	RW1.35 - CDOT Review - RFC	15	15	24-Oct-18	13-Nov-18	201	□ RW1.35 - CDOT Review - RFC
W1.35.1590	RW1.35 - Comment Resolution Meeting	1	1	14-Nov-18	14-Nov-18	201	II RW1.35 + Comment Resolution Meeting
W1.35.1600	RW1.35 - Acceptance	0	0		14-Nov-18	201	National Properties Acceptance
W1.35.1610	RW1.35 - Final	5	5	15-Nov-18	21-Nov-18	201	I RW1:35 Final
W1.35.1620	RW1.35 - RFC Documents to Field	0	0	10.107 10	21-Nov-18	201	
RW1.36 - Westbound I-7		141	141	07-May-18		200	
	I-70 of Cook - Structural Concept Reports / Plans	40		07-May-18		210	
	· ·						
Level of Effort	Remaining Work	CEN	ITR	AL 70			Central 70
el of Effort	Critical Remaining Work		age 107				Front Range
i. 🔺 .	Milestone		0				
k ♦ •		TASK	tilter. All	Activities			Mobility Group





	Activity Name	Orgl Dur	Hem Di	ur Start	Finish	Float 2		2018	2019	2020	2021	2022	2023
■ W1.36.1020	RW1.36 - Structural Concept Reports / Plans	40	40	07-May-18	02-Jul-18	210			Structural Concept	Reports / Plans	JJA	J A JJA	JJJ
W1.36.1000	RW1.36 - Preliminary Geotechnical Report	5	5	07-May-18		177	1 1 1 1 1 1 1 1 1 1 1 1	111111111	liminary Geotechn				
W1.36.1030	RW1.36 - Roadway Alignment / Profile	2	2	07-May-18	-	177			dway Alignment /				:
W1.36.1010	RW1.36 - Conceptual Design / Layout	3	3	09-May-18	-	177			nceptual Design / L	.			
	1 0 7		5		-				1 11 1 1 1 1 9 1 1	ayout			
W1.36.1040	RW1.36 - Concept Plans	5	-	14-May-18	-	177		I RW1 36 - Co					
■ W1.36.1050	RW1.36 - Concept Report	5	5	14-May-18	-	177		I RW1.36 - Co					
W1.36.1060	RW1.36 - Prepare Concept Package	2	2	21-May-18	22-May-18	177		I: RW1.36 - Pre	epare Concept Pac	ckage : : : : : : : :			
W 1.36.1070	RW1.36 - QC / CJV / Interdiscipline	5	5	23-May-18	30-May-18	210		I RW1.36 - Q	C / CJV / Interdisci	pline			
W1.36.1100	RW1.36 - Finalize Structural Concept Reports / Plans	3	3	31-May-18	04-Jun-18	210		I RW1.36 - Fi	nalize Structural C	oncept Reports / Plar	ns		
W1.36.1110	RW1.36 - Submit Structural Concept Reports and Plans to CJV	0	0		04-Jun-18	210				oncept Reports and F			
■ W1.36.1140	RW1.36 - CJV Document Processing	5	5	05-Jun-18	11-Jun-18	210		I RW1.36 - C	JV Document Prod	cessing			
W1.36.1170	RW1.36 - Submit Structural Concept Reports and Plans to CDOT	0	0		11-Jun-18	210		◆ RW1.36 - \$	ubmit Structural C	oncept Reports and F	Plans to CDOT		
■ W1.36.1180	RW1.36 - CDOT Review	15	15	12-Jun-18	02-Jul-18	210		RW1.36 - 0	CDOT Review				
■ W1.36.1240	RW1.36 - Comment Resolution Meeting (Optional)	1	1	02-Jul-18	02-Jul-18	210	, , , , , , , , , , , , , , , , , , ,	I RW1.36-0	Comment Resoluti	on Meeting (Optional)[
BW1.36 - Westbound I-70	of Cook - Preliminary (30% Level) Plan Package	33	33			200					1		
W1.36.1210	RW1.36 - 30% Design	33	33	16-May-18		200		I RW1.36 - 3	20% Docion				
■ W1.36.1220	RW1.36 - Preliminary 30% Plan Package	5	5	16-May-18	-	177			eliminary 30% Plar				
W1.36.1270	RW1.36 - QC / CJV / Interdiscipline	5	5	23-May-18	30-May-18	177		RW1.36 - Q	C / CJV / Interdisci	pline : : : : : : : : :			
W1.36.1280	RW1.36 - Finalize	5	5	31-May-18	06-Jun-18	177		I RW1.36 - Fi	nalize				
W1.36.1290	RW1.36 - Preliminary (30% Level)Plan Package Submittal	0	0		06-Jun-18	177		◆ RW1.36 - Pr	eliminary (30% Le	vel)Plan Package Su	ıbmittal		
W1.36.1300	RW1.36 - CJV Document Processing	3	3	07-Jun-18	11-Jun-18	177			JV Document Prod	1 12 1 1 1 1 1 1 1 2 1 1			-
	Ţ.		-	07-Juli- 10									
■ W1.36.1310	RW1.36 - Submit Preliminary (30% Level)Plan Package to CDOT	0	0		11-Jun-18	177		◆ RW1.36 - \$	ubmit Preliminary ((30% Level) Plan Pac	kage to ODO1		
■ W1.36.1320	RW1.36 - CDOT Review - 30%	15	15	12-Jun-18	02-Jul-18	200		■ RW1.36 - 0	DOT Review - 30	0%			
W1.36.1350	RW1.36 - Comment Resolution Meeting (Optional)	1	1	02-Jul-18	02-Jul-18	200	1-1-1-1-1-1-1-1-1-1	I RW1.36 - 0	Comment Resoluti	on Meeting (Optional			
	of Cook - Final (100% Level) Plan Package	57	57		21-Sep-18	200					1		
W1.36.1120	RW1.36 - 100% Design	57	57	03-Jul-18	21-Sep-18	200		DW1'	36 - 100% Design				
	-												
W1.36.1130	RW1.36 - Prepare 100% Design	10	10	03-Jul-18	17-Jul-18	200		1 1 1 1 1 1 1 1 1 1 1	Prepare 100% De				
W1.36.1150	RW1.36 - Final Geotechnical Report	5	5	03-Jul-18	10-Jul-18	200			Final Geotechnica	. '' - 1 - '' - 1 - '' - 1 - 1 -			
W 1.36.1160	RW1.36 - Roadway Geometry Check	3	3	03-Jul-18	06-Jul-18	200		I RW1.36 -	Roadway Geomet	ry Check			
W1.36.1190	RW1.36 - Internal 60% Design Package	0	0		17-Jul-18	200			Internal 60% Desi	1			-
W1.36.1200	RW1.36 - Independent Design Check	5	5	18-Jul-18	24-Jul-18	200			Independent Des	7			
										F1111111111			-
W1.36.1230	RW1.36 - Comment Resolution Meeting	1	1	25-Jul-18	25-Jul-18	200			Comment Resolu				
W1.36.1330	RW1.36 - Drawing Revisions (CADD)	3	3	30-Jul-18	01-Aug-18	200			- Drawing Revisio				
W 1.36.1340	RW1.36 - Design Revisions	3	3	30-Jul-18	01-Aug-18	200		I RW1.36	- Design Revisions				
■ W1.36.1360	RW1.36 - Special Provisions	2	2	31-Jul-18	01-Aug-18	200		I RW1.36	- Special Provision	ıs			
W1.36.1370	RW1.36 - 100% Plan Package	5	5	02-Aug-18	08-Aug-18	200			- 100% Plan Pack				-
W1.36.1380	RW1.36 - QC / CJV / Interdiscipline	5	5	09-Aug-18	_	200			QC / CJV / Inter	19 1 1 1 1 1 1 1 1 1 1			
	·		5		-					uiscipiirie			
<u></u> W1.36.1410	RW1.36 - Final Design	5	5	16-Aug-18		200			- Final Design				
W 1.36.1420	RW1.36 - Submit Final (100% Level) Plan Package to CJV	0	0		22-Aug-18	200		→ RW1 36	: - Submit Final (10	00% Level) Plan Pack	kage to CJV		
W1.36.1430	RW1.36 - CJV Document Processing	5	5	23-Aug-18	29-Aug-18	200			6 - CJV Document				
W1.36.1440	RW1.36 - Submit Final (100% Level) Plan Package to CDOT	0	0		29-Aug-18	200				00% Level) Plan Pac	kage to CDOT		
■ W1.36.1450	RW1.36 - CDOT Review - 100%	15	15	30-Aug-18	20-Sep-18	200		■ RW11	B6 - CDOT Reviev	v - 100%			
W1.36.1480	RW1.36 - Comment Resolution Meeting (Mandatory)	1	1	21-Sep-18		200				solution Meeting (Mar	ndatory)		
	of Cook - Release for Construction (RFC)	49	49		26-Nov-18	200	 			·	·		· 1 - 1 - 1 - 1 - 1 - 1 - 1 - 1 - 1 - 1
W1.36.1460	RW1.36 - Release for Construction (RFC)	49	49	17-Sep-18		200			W1 36 - Release fo	or Construction (RFC	,; ; ; ; ; ; ; ; ; ; ; ; ; ; ; ; ; ; ;		
	` '		_	<u> </u>				1 1 1 1 1 1 1 1 1			1		
W1.36.1470	RW1.36 - Design/Drawings Revisions	10	10	17-Sep-18		200			36 - Design/Drawi				
W1.36.1490	RW1.36 - Update Special Provisions	5	5	24-Sep-18	28-Sep-18	200			36 - Update Speci				
W1.36.1500	RW1.36 - RFC Documents	3	3	01-Oct-18	03-Oct-18	200		I RW1	36 - RFC Docume	ents			: [:::::::::::::::::::::::::::::::::::
W1.36.1510	RW1.36 - QC / CJV / Interdiscipline	5	5	04-Oct-18	10-Oct-18	200			.36 - QC / ÇJV / Ir	. ''			
W1.36.1540	RW1.36 - Finalize RFC Package	5	5	11-Oct-18	17-Oct-18	200			36 - Finalize RFC				
			-	11-001-10							N. Marata Land O. N. C.		: [
W1.36.1550	RW1.36 - Release for Construction (RFC) Submittal to CJV	0	0		17-Oct-18	200				Construction (RFC) S	Submittal to CJV		
W1.36.1560	RW1.36 - CJV Document Processing	5	5	18-Oct-18	24-Oct-18	200		i i i i RW	1.36 - CJV Docum	ent Processing			
W 1.36.1570	RW1.36 - Release for Construction (RFC) Submittal to CDOT	0	0		24-Oct-18	200		♦ RW	1.36 - Release for	Construction (RFC)	Submittal to CDO	Ţ	
W 1.36.1580	RW1.36 - CDOT Review - RFC	15	15	25-Oct-18	14-Nov-18	200			/1.36 - CDOT Rev				
W1.36.1590	RW1.36 - Comment Resolution Meeting	1	1	15-Nov-18	15-Nov-18	200		i i i kv	/1 36 - Comment	Resolution Meeting			
W1.36.1600	RW1.36 - Acceptance	0	0		15-Nov-18	200			/1.36 - Acceptance				
W1.36.1610	RW1.36 - Final	5	5	16-Nov-18		200			V1.36 - Final				
	Remaining Work				20-NOV-10	200	<u> </u>		V 1.30,-,FIIIdi, , ,		Ĉ [™] Centr	ral 70	
evel of Effort C	Critical Remaining Work			RAL 70			1	ront Don	ď	,	co y Cent.	Tat 70	
ork ♦ M	/lilestone		age 108					ront Ran		Y			
		T401/	C. C. L	II Activities			1	Mobility G		I			





Windows Fig. 12 Fig.							0017	0040	1 2010 2020 2001 2000 2000
Wide Wide						Float			
MODIFICATION Mode	W1 36 1620 RW1 36 - REC Documents to Field	0	0		26-Nov-18	200	144 14	11191111997	BW1:36-:BEC:Documents to Field
10 12 13 13 13 13 13 13 13		-	-	24-Sep-18			<u> </u>		1.4 / 111 / 1-40 / 14 / 1-41 / 1-41 / 1-41 / 1-41 / 1-41 / 1-41 / 1-41 / 1-41 / 1-41 / 1-41 / 1-41 / 1-41 / 1-4
March Marc							4		
March 1965 1975 Professional Profess							1		RW/1/37 - Structural Concept Reports / Plans
W.127-1919 W.127-Command Design Lipsoid 2 2 2 25-Sep 19 25-Sep 1									
M 10 70 00				· · · · · ·	· ·		41 1 1 1 1		
Wild Professor Wild Professor S. S. O-O-O-19			· · · · · ·			1-1-1-1			
W1 27 195				· · · · · ·	· ·				
W.127-105 W.12	·								· · · · · · · · · · · · · · · · · · ·
W137 FOR W137 OF CLEV Interceptance 5 5 0.00 cts 1.00 cts 1.1									
W 175 TO W 175 F. Peaks Sit Change Reports Plant S 5 5 17 C 18 2.0 - 18 11 11 11 11 11 11 11		2		08-Oct-18					
W. 17-1100 W. 17-1100-1100-1100-1100-1100-1100-1100-1	■ W1.37.1070 RW1.37 - QC / CJV / Interdiscipline	5	5	10-Oct-18	16-Oct-18	113			III. RW:1:37 + QC:/ CJV /:Interdiscipline
W1-57 11/3	W1.37.1100 RW1.37 - Finalize Structural Concept Reports / Plans	5	5	17-Oct-18	23-Oct-18	113			
W. W. W. W. W. W. W. W. W. W. W. W. W.	W1.37.1110 RW1.37 - Submit Structural Concept Reports and Plans to CJV	0	0		23-Oct-18	113			RW1:37 - Submit Strudtural Concept Reports and Plans to CJV
W. 57 100	■ W1.37.1140 RW1.37 - CJV Document Processing	3	3	24-Oct-18	26-Oct-18	113	1 1 1 1 1		RW1.37 - CJV Document Processing
W. 17.7 1240 CRIVITY - Cardinate Medical Medical Processing Control 1	W1.37.1170 RW1.37 - Submit Structural Concept Reports and Plans to CDOT	Γ 0	0		26-Oct-18	113			◆ RW1.37 - Submit Structural Concept Reports and Plans to CDOT
W. 17.7 1240 CRIVITY - Cardinate Medical Medical Processing Control 1	■ W1.37.1180 RW1.37 - CDOT Review	15	15	29-Oct-18	16-Nov-18	113			□ RW137 - CDOT Review
W.1.271-250 RW1.37 - Packerinary 2015 Level Plan Package 30 30 30 30 30 30 30 3			1				1-1-1-1-1-	- +	/- / - b - b - b - b - b - b - b - b - b
Wilst Wils		· · · · · · · · · · · · · · · · · · ·	33						The state of the s
W. W. 157 Posternary Str. Per Personary Str. P									BWI 37 - 30% Decim
W. 137-1270 W. 137-7-1270									
W. 137 160			-	-	-				
Will 37 1930 PMI 37 Primmary (20% Loved Plan Package Submitted 0 0 2 20-04 15 75 Will 37 1930 PMI 37 Corporate Processing 5 5 22 -04 18 75 Will 37 1930 PMI 37 - Submitted Planting (20% Level)** Package to CDOT 0 0 2 20-04 18 75 Will 37 1930 PMI 37 - Corporate Planting (20% Level)** Package to CDOT 15 15 22 -04 18 17 Will 37 1930 PMI 37 - Corporate Planting (20% Level)** Package to CDOT 15 15 22 -04 18 18 18 Will 37 1930 PMI 37 - Corporate Planting (20% Level)** Package to CDOT 16 16 16 16 16 16 16 Will 37 1930 PMI 37 - Corporate Planting (20% Level)** Package to CDOT 16 16 16 16 16 16 Will 37 1930 PMI 37 - Corporate Planting (20% Level)** Package to CDOT 16 16 16 16 16 16 Will 37 1930 PMI 37 - Corporate Planting (20% Level)** Package to CDOT 16 16 16 16 16 16 Will 37 1930 PMI 37 - Corporate Planting (20% Level)** Package to CDOT 16 16 16 16 16 16 Will 37 1930 PMI 37 - Corporate Planting (20% Level)** Package to CDOT 16 16 16 16 16 16 Will 37 1930 PMI 37 - Corporate Planting (20% Level)** Package to CDOT 16 16 16 16 16 16 Will 37 1930 PMI 37 - Corporate Planting (20% Level)** Package to CDOT 16 16 16 16 16 16 Will 37 1930 PMI 37 - Corporate Planting (20% Level)** Package to CDOT 16 16 16 16 16 16 Will 37 1930 PMI 37 - Corporate Planting (20% Level)** Package to CDOT 16 16 16 16 16 16 16 Will 37 1930 PMI 37 - Corporate Planting (20% Level)** Package to CDOT 16 16 16 16 16 16 16 1	-	-	-				+		! - ! - ! - ! - ! - ! - ! - ! - ! - ! -
W.137.1900 N.W.137 - CAV Document Processing S S 20 C-18 26 C-01-18 75 \$				17-Oct-18	-		41 1 1 1 1		
W. 137.1300 RW 137 - Comment Resolution (20% Level) Plan Package is CODT Package is CODT Review - 30% RW 137 - Comment Resolution Meeting (Optional) 1 1 16 Nov 18 103 105 RW 137 - Comment Resolution Meeting (Optional) 1 1 16 Nov 18 103 105 RW 137 - Resolution Meeting (Optional) 1 1 16 Nov 18 103 105 RW 137 - Resolution Meeting (Optional) 1 1 16 Nov 18 103 105 RW 137 - Resolution Meeting (Optional) 1 1 16 Nov 18 103 105 RW 137 - Resolution Meeting (Optional) 1 1 16 Nov 18 103 105 RW 137 - Resolution Meeting (Optional) 1 1 16 Nov 18 103 105 RW 137 - Resolution Meeting (Optional) 1 1 16 Nov 18 103 105 RW 137 - Resolution Meeting (Optional) 1 1 16 Nov 18 103 105 RW 137 - Resolution Meeting (Optional) 1 1 105 RW 137 - Resolution Meeting (Optional) 1 1 105 RW 137 - Resolution Meeting (Optional) 1 1 105 RW 137 - Resolution Meeting (Optional) 1 1 105 RW 137 - Resolution Meeting (Optional) 1 1 105 RW 137 - Resolution Meeting (Optional) 1 1 105 RW 137 - Resolution Meeting (Optional) 1 1 105 RW 137 - Resolution Meeting (Optional) 1 1 105 RW 137 - Resolution Meeting (Optional) 1 1 105 RW 137 - Resolution Meeting (Optional) 1 1 105 RW 137 - Resolution Meeting (Optional) 1 1 105 RW 137 - Resolution Meeting (Optional) 1 1 105 RW 137 - Resolution Meeting (Optional) 1 1 105 RW 137 - Resolution Meeting (Optional) 1 1 105 RW 137 - Resolution Meeting (Optional) 1 1 105 RW 137 - Resolution Meeting (Optional) 1 1 1 1 1 1 1 1 1			-				1 1 1 1 1		
W1.37.1320 RW1.37 - CDOT Review - 30% 15 15 25 - Col. 11 16 Nov - 18 103 18 RW1.37 COOT Review - 30% 18 RW1.37 TOO REVIEW - 30% 18 RW1.37				22-Oct-18			41 1 1 1 1		
W.137.1500 RV1.37 Comment Resolution Modering (Ordicards) 1 1 16 Nov. 18 103 17 Nov. 18 103 17 Nov. 18 103 17 Nov. 18 103 17 Nov. 18 103 17 Nov. 19 Nov. 18 103 17 Nov. 19 Nov. 18 103 17 Nov. 19 Nov. 19 17 Nov. 19 Nov. 19 17 Nov. 19 Nov. 19 17 Nov. 19 Nov. 19 17 Nov. 19 No	W1.37.1310 RW1.37 - Submit Preliminary (30% Level)Plan Package to CDOT	ГО	0		26-Oct-18	75			♦ RW1:37 - Submit Preliminary (30% Level)Plan Package to CDOT
W1371 Section Part 100% Design 100% 1	■ W1.37.1320 RW1.37 - CDOT Review - 30%	15	15	29-Oct-18	16-Nov-18	103			□ RW1:37 - CDOT Review - 30%
W.13.7.1120 RW1.37 - Propare 100% Design 10 10 10 19 40 - 10 8	W1.37.1350 RW1.37 - Comment Resolution Meeting (Optional)	1	1	16-Nov-18	16-Nov-18	103			I RW137 - Comment Resolution Meeting (Optional)
W.137.1120 RW1.37 - Frozer 100% Design 10 10 19-Nov-18 11-Reb-19 103 103 19-Nov-18 11-Reb-19 103 19-No	RW1.37 - Eastbound I-70 to BNSF Market Lead - Final (100% Level) Plan Package	57	57	19-Nov-18	11-Feb-19	103			
W.13.7.1150	W1.37.1120 RW1.37 - 100% Design	57	57	19-Nov-18	11-Feb-19	103	1		RW1.37 - 100% Design
W.137.1150 RW.1.37 - Final Geotechnical Report 5 5 19 Nov-18 27 Nov-18 103 1 RW.1.37 - Final Geotechnical Report			10						
W137.1190 RW137 - Readway Geometry Check 3 3 3 9 Nov. 18 2 Nov. 18 103					-				
Wil 37-1190 RWI 37 - Indermal 60% Design Package 0 0 0 0 0 0 0 0 0			-				1-1-1-1-		
Wil 37 1200	, ,		-	13-1404-10					
Wil 37.1230 RWI 37 Comment Resolution Meeting 1 1 1 2 Dec 18 12 Dec 18 120 130 1 1 1 1 120 130 1 1 1 130 1 1 1 130 1 1 1 130 1 1 1 130 1 1 1 130 1 1 1 130 1 1 1 130 1 1 1 130 1 1 1 130 1 1 1 130 1 1 1 130 1 1 1 130 1 1 1 130 1 1 1 130 1 1 1 130 1 1 1 1 130 1 1 1 1 130 1 1 1 1 1 1 1 1 1			-	0F Dog 10			1 1 1 1 1		: : : : : : : : : : : : : : : : : : :
W1.37.1330 RW1.37 - Drawing Revisions (CADD) 3 3 17-Dec-18 19-Dec-18 103 1 RW1.37 - Design Revisions (CADD)			3				1 1 1 1 1		
W1.37.1340			1						
W1.37.1360							1-4-4-4		······································
W1.37.1370 RW1.37 - 100% Plan Package 5 5 20-Dec-18 27-Dec-18 103							1 : : : :		
W1.37.1380		2	2	18-Dec-18	19-Dec-18	103			: : : : : : : : : : : : : : : : : : :
W1.37.1410 RW1.37 - Final Design 5 5 07-Jan-19 11-Jan-19 103 1 RW1.37 - Submit Final (100% Level) Plan Package to CJV 0 0 11-Jan-19 103		5	5		27-Dec-18	103			
W1.37.1420 RW1.37 - Submit Final (100% Level) Plan Package to CJV 0 0 11-Jan-19 103	■ W1.37.1380 RW1.37 - QC / CJV / Interdiscipline	5	5	28-Dec-18	04-Jan-19	103			Û RW1.37 - QC / CJV/ Interdiscipline
W1.37.1430 RW1.37 - CJV Document Processing 5 5 14-Jan-19 18-Jan-19 103	■ W1.37.1410 RW1.37 - Final Design	5	5	07-Jan-19	11-Jan-19	103			
W1.37.1430 RW1.37 - CJV Document Processing 5 5 14-Jan-19 18-Jan-19 103	■ W1.37.1420 RW1.37 - Submit Final (100% Level) Plan Package to CJV	0	0		11-Jan-19	103	mii ii		♦ RW 1.37 - Submit Final (100% Level) Plan Package to CJV
W1.37.1440 RW1.37 - Submit Final (100% Level) Plan Package to CDOT 0 0 0 18-Jan-19 103	` ' '	5	5	14-Jan-19			1		
■ W1.37.1480 RW1.37 - Comment Resolution Meeting (Mandatory) 1 1 11-Feb-19 11-Feb-19 103 I: RW1.37 : Comment Resolution Meeting (Mandatory) 1 1 11-Feb-19 11-Feb-19 103 I: RW1.37 : Comment Resolution Meeting (Mandatory) 1 1 11-Feb-19 11-Feb-19 103 III RW1.37 : Comment Resolution Meeting (Mandatory) 1 1 11-Feb-19 11-Feb-19 103 III RW1.37 : Comment Resolution Meeting (Mandatory) 1 1 11-Feb-19 11-Feb-19 103 III RW1.37 : Release for Construction (RFC) 49 49 05-Feb-19 12-Apr-19 103 III RW1.37 : Release for Construction (RFC) <									
W1.37.1480 RW1.37 - Comment Resolution Meeting (Mandatory) 1 1 11-Feb-19 103 11-Feb-19 103 11-RW1.37 - Comment Resolution Meeting (Mandatory) 1 1 11-Feb-19 103 11-RW1.37 - Comment Resolution Meeting (Mandatory) 1 1 11-Feb-19 103 11-RW1.37 - Release for Construction (RFC) 49 49 05-Feb-19 12-Apr-19 103 10-Apr-19 103 11-RW1.37 - Release for Construction (RFC) 49 49 05-Feb-19 12-Apr-19 103 11-RW1.37 - Release for Construction (RFC) 103	W1.37.1450 RW1.37 - CDOT Review - 100%	15	15	21-Jan-19	08-Feb-19	103			□ RW1.37 - CDOT Review - 100%
RW1.37 - Eastbound I-70 to BNSF Market Lead - Release for Construction (RFC)			1				1		
■ W1.37.1460 RW1.37 - Release for Construction (RFC) 49 49 05-Feb-19 12-Apr-19 103 ■ W1.37.1470 RW1.37 - Design/Drawings Revisions 10 10 05-Feb-19 18-Feb-19 103 ■ W1.37.1490 RW1.37 - Update Special Provisions 5 5 12-Feb-19 18-Feb-19 103 ■ W1.37.1500 RW1.37 - RFC Documents 3 3 19-Feb-19 21-Feb-19 103 ■ W1.37.1510 RW1.37 - QC / CJV / Interdiscipline 5 5 22-Feb-19 28-Feb-19 103 ■ W1.37.1540 RW1.37 - Finalize RFC Package 5 5 01-Mar-19 07-Mar-19 103 ■ W1.37.1550 RW1.37 - Release for Construction (RFC) Submittal to CJV 0 0 0 07-Mar-19 103 10 RW1.37 - Release for Construction (RFC) Submittal to CJV ■ W1.37.1560 RW1.37 - Release for Construction (RFC) Submittal to CDOT 0 0 14-Mar-19 103 10 RW1.37 - Release for Construction (RFC) Submittal to CDOT ■ W1.37.1570 RW1.37 - Release for Construction (RFC) Submittal to CDOT 0 14-Mar-19 103 103 103 10 RW1.37 - Release for Construction (RFC) Submittal to CD			49				/		
W1.37.1470 RW1.37 - Design/Drawings Revisions 10 10 05-Feb-19 18-Feb-19 103 18-Feb-19						-			PW1 37 - Pologge for Construction (PEC)
W1.37.1490 RW1.37 - Update Special Provisions 5 5 12-Feb-19 18-Feb-19 103					· · · · · · · · · · · · · · · · · · ·				
W1.37.1500 RW1.37 - RFC Documents 3 3 19-Feb-19 21-Feb-19 103 II RW1.37 - RFC Documents W1.37.1510 RW1.37 - QC / CJV / Interdiscipline 5 5 22-Feb-19 28-Feb-19 103 II RW1.37 - QC / CJV / Interdiscipline W1.37.1540 RW1.37 - Finalize RFC Package 5 5 01-Mar-19 07-Mar-19 103 II RW1.37 - Finalize RFC Package W1.37.1550 RW1.37 - Release for Construction (RFC) Submittal to CJV 0 0 07-Mar-19 103 II RW1.37 - Release for Construction (RFC) Submittal to CJV W1.37.1560 RW1.37 - CJV Document Processing 5 5 08-Mar-19 14-Mar-19 103 II RW1.37 - Release for Construction (RFC) Submittal to CDOT W1.37.1570 RW1.37 - Release for Construction (RFC) Submittal to CDOT 0 0 14-Mar-19 103 II RW1.37 - Release for Construction (RFC) Submittal to CDOT									
W1.37.1510 RW1.37 - QC / CJV / Interdiscipline 5 5 22-Feb-19 28-Feb-19 103 I RW1.37 - QC / CJV / Interdiscipline W1.37.1540 RW1.37 - Finalize RFC Package 5 5 01-Mar-19 07-Mar-19 103 W1.37.1550 RW1.37 - Release for Construction (RFC) Submittal to CJV 0 0 07-Mar-19 103 W1.37.1560 RW1.37 - CJV Document Processing 5 5 08-Mar-19 14-Mar-19 103 W1.37.1570 RW1.37 - Release for Construction (RFC) Submittal to CDOT 0 14-Mar-19 103									
W1.37.1540 RW1.37 - Finalize RFC Package 5 5 01-Mar-19 07-Mar-19 103 W1.37.1550 RW1.37 - Release for Construction (RFC) Submittal to CJV 0 0 07-Mar-19 103 W1.37.1560 RW1.37 - CJV Document Processing 5 5 08-Mar-19 14-Mar-19 103 W1.37.1570 RW1.37 - Release for Construction (RFC) Submittal to CDOT 0 0 14-Mar-19 103							44444		
W1.37.1550 RW1.37 - Release for Construction (RFC) Submittal to CJV 0 0 07-Mar-19 103 W1.37.1560 RW1.37 - CJV Document Processing 5 5 08-Mar-19 103 W1.37.1570 RW1.37 - Release for Construction (RFC) Submittal to CDOT 0 0 14-Mar-19 103 W1.37 - Release for Construction (RFC) Submittal to CDOT 0 0 14-Mar-19 103							1		
W1.37.1560 RW1.37 - CJV Document Processing 5 5 08-Mar-19 14-Mar-19 103 11 RW1.37 + CJV Document Processing W1.37.1570 RW1.37 - Release for Construction (RFC) Submittal to CDOT 0 0 14-Mar-19 103 ★ RW1.37 + Release for Construction (RFC) Submittal to CDOT		5	5	01-Mar-19	07-Mar-19	103			
W1.37.1560 RW1.37 - CJV Document Processing 5 5 08-Mar-19 14-Mar-19 103 11 RW1.37 + CJV Document Processing W1.37.1570 RW1.37 - Release for Construction (RFC) Submittal to CDOT 0 0 14-Mar-19 103 ★ RW1.37 + Release for Construction (RFC) Submittal to CDOT	■ W1.37.1550 RW1.37 - Release for Construction (RFC) Submittal to CJV	0	0		07-Mar-19	103			
	■ W1.37.1560 RW1.37 - CJV Document Processing	5	5	08-Mar-19	14-Mar-19	103			
■ W1.37.1580 RW1.37 - CDOT Review - RFC 15 15 15-Mar-19 04-Apr-19 103	W1.37.1570 RW1.37 - Release for Construction (RFC) Submittal to CDOT	0	0		14-Mar-19	103			RW:1.37 - Release for Construction (RFC) Submittal to CDOT.
■ - <u> </u>	■ W1.37.1580 RW1.37 - CDOT Review - RFC	15	15	15-Mar-19	04-Apr-19	103			. RW1.37CDOT Review - RFC
	g Level of Effort Remaining Work vel of Effort Critical Remaining Work	CEI	NIK	AL 70					Ĉ ♥ Central 70

Actual Work

Activity ID





	Activity Name	Orgl Dur	Rem Dur	Start	Finish	Total	2017	0040 0000 0000 0000
						Float	2017 [J[J[]]S[]]	2018 2019 2020 2021 2022 2023 1
W1.37.1590	RW1.37 - Comment Resolution Meeting	1	1	05-Apr-19	05-Apr-19	103	99 19 11	RW1.37 - Comment Resolution Meeting
W1.37.1600	RW1.37 - Acceptance	0	0		05-Apr-19	103		♦: RW1.37; Acceptance:
W1.37.1610	RW1.37 - Final	5	5	08-Apr-19	12-Apr-19	103		II RW1.37 - Final
W1.37.1620	RW1.37 - RFC Documents to Field	0	0		12-Apr-19	103		RW1.37 - RFC Doouments to Field
	0 West of BNSF Market Lead	139	139	21-Sep-18		106		
	I-70 West of BNSF Market Lead - Structural Concept Reports / Plans	36	36		09-Nov-18	118		
W1.38.1020	RW1.38 - Structural Concept Reports / Plans	36	36	21-Sep-18		118		RW1.38 - Structural Concept Reports/Plans
W1.38.1000	RW1.38 - Preliminary Geotechnical Report	5	5	21-Sep-18		80		RW1:38:- Preliminary Geotechnical Report
W1.38.1010	RW1.38 - Conceptual Design / Layout	3	3	21-Sep-18		75		■ RW 1.38 - Conceptual Design / Layout ■ RW 1.38 - Conceptual Design / Layout
W1.38.1030	RW1.38 - Roadway Alignment / Profile	2	2	24-Sep-18	25-Sep-18	75		I RW 1:38 - Roadway Alignment / Profile:
W1.38.1040	RW1.38 - Concept Plans	5	5	26-Sep-18	02-Oct-18	75		I RW1.38 - Concept Plans
	·	-		· · · · · · · · · · · · · · · · · · ·				
W1.38.1050	RW1.38 - Concept Report	5	5	26-Sep-18	02-Oct-18	75		I RW1.38 - Concept Report
W1.38.1060	RW1.38 - Prepare Concept Package	2	2	03-Oct-18	04-Oct-18	75		1 RW1.38 - Prepare Concept Package
W1.38.1070	RW1.38 - QC / CJV / Interdiscipline	5	5	05-Oct-18	11-Oct-18	118		II RW1.38 - QC / CJV / Interdiscipfine
W1.38.1100	RW1.38 - Finalize Structural Concept Reports / Plans	3	3	12-Oct-18	16-Oct-18	118		II RW:1:38 - Finalize Structural Goncept Reports / Plans
■ W1.38.1110	RW1.38 - Submit Structural Concept Reports and Plans to CJV	0	0		16-Oct-18	118		RW:1:38 - Submit Structural Concept Reports and Plans to CJV:
			_	1-0:10				
W1.38.1140	RW1.38 - CJV Document Processing	3	3	17-Oct-18	19-Oct-18	118		II. RW:1:38 - CJV Dacument Processing:
W 1.38.1170	RW1.38 - Submit Structural Concept Reports and Plans to CDOT	0	0		19-Oct-18	118		RW:1:38 - Submit Structural Concept Reports and Plans to CDOT:
W1.38.1180	RW1.38 - CDOT Review	15	15	22-Oct-18	09-Nov-18	118		□ RW1.38 - CDOT Review
W1.38.1240	RW1.38 - Comment Resolution Meeting (Optional)	1	1	09-Nov-18		118		I RW1.38 - Comment Resolution Meeting (Optional)
RW1.38 - Westbound I	I-70 West of BNSF Market Lead - Preliminary (30% Level) Plan Package	33	33	28-Sep-18		106		
W1.38.1210	RW1.38 - 30% Design	33	33	28-Sep-18	13-Nov-18	106		
W1.38.1220	RW1.38 - Preliminary 30% Plan Package	5	5	28-Sep-18	04-Oct-18	75		🚺 : RW 1.38 - Preliminary 30% Plan Package:
W1.38.1270	RW1.38 - QC / CJV / Interdiscipline	5	5	05-Oct-18	11-Oct-18	75		1 RW1.38 - QC / CJV./ Interdiscipline
W1.38.1280	RW1.38 - Finalize	3	3	12-Oct-18	16-Oct-18	75		II RW:1:38 - Finaliże
W1.38.1290	RW1.38 - Preliminary (30% Level)Plan Package Submittal	0	0		16-Oct-18	75		◆ RW:1:38 - Preliminary (30% Level) Plan Package Submittal
W1.38.1300	RW1.38 - CJV Document Processing	5	5	17-Oct-18	23-Oct-18	75		I RW1:38 - CJV Document Processing
W1.38.1310	RW1.38 - Submit Preliminary (30% Level)Plan Package to CDOT	0	0		23-Oct-18	75		♦ RW1:38 - Submit;Preliminary (30%, Level) Plan Package;to CDOT
W1.38.1320	RW1.38 - CDOT Review - 30%	15	15	24-Oct-18	13-Nov-18	106		□ RW1.38 + CDOT Review - 30%
W1.38.1350	RW1.38 - Comment Resolution Meeting (Optional)	1	1	13-Nov-18		106		II RW1.38 + Comment Resolution Meeting (Optional)
RW1.38 - Westbound I	I-70 West of BNSF Market Lead - Final (100% Level) Plan Package	57	57	14-Nov-18		106		
W1.38.1120	RW1.38 - 100% Design	57	57	14-Nov-18	06-Feb-19	106		RW1.38-1100% Design
W 1.38.1130	RW1.38 - Prepare 100% Design	10	10	14-Nov-18	29-Nov-18	106		□ RW1.38 - Prepare 100% Design
W1.38.1150	RW1.38 - Final Geotechnical Report	5	5	14-Nov-18	20-Nov-18	106		II. RW1:38 - Final Geotechnical Report
W1.38.1160	RW1.38 - Roadway Geometry Check	3	3	14-Nov-18	16-Nov-18	106		II RW:1:38 - Roadway Geometry Check
W1.38.1190	RW1.38 - Internal 60% Design Package	0	0		29-Nov-18	106		♦ RW1.38 - Internal 60% Design Package
W1.38.1200	RW1.38 - Independent Design Check	5	5	30-Nov-18	06-Dec-18	106		■ RW1.38 - Independent Design Check
■ W1.38.1230	RW1.38 - Comment Resolution Meeting	1	1	07-Dec-18		106		I RW1.38 - Comment Resolution Meeting
W1.38.1330	RW1.38 - Drawing Revisions (CADD)	3	3	12-Dec-18	14-Dec-18	106		I RW:1.38 - Drawing Revisions (CADD)
W1.38.1340	RW1.38 - Design Revisions	3	3	12-Dec-18	14-Dec-18	106		II RW1.38 - Design Revisions
W1.38.1360	RW1.38 - Special Provisions	2	2	13-Dec-18	14-Dec-18	106		II RW1.38 - Special Provisions
W1.38.1370	RW1.38 - 100% Plan Package	5	5	17-Dec-18	21-Dec-18	106		II RW1.38-100% Plan Package
		5		24-Dec-18				II RW 1.38 - QC / CJV / Interdiscipline
W1.38.1380	RW1.38 - QC / CJV / Interdiscipline		5		31-Dec-18	106		
W1.38.1410	RW1.38 - Final Design	5	5	02-Jan-19	08-Jan-19	106		RW1.38 - Final Design
W1.38.1420	RW1.38 - Submit Final (100% Level) Plan Package to CJV	0	0	00 1- 12	08-Jan-19	106		◆: RW1.38 - Submit Final (100% Level) Plan Package to CJV
W1.38.1430	RW1.38 - CJV Document Processing	5	5	09-Jan-19	15-Jan-19	106		II RW/1/38 - CJV Document Processing
■ W1.38.1440	RW1.38 - Submit Final (100% Level) Plan Package to CDOT	0	0		15-Jan-19	106		♦ RW1:38 - Submit Final (100% Level) Plan Package to CDOT
	DWA 00 ODOT D		1.5	40 1 15	05.5.1.15	,		
W1.38.1450	RW1.38 - CDOT Review - 100%	15	15	16-Jan-19	05-Feb-19	106		D RW1.38 - CDOT Review - 100%
W1.38.1480	RW1.38 - Comment Resolution Meeting (Mandatory)	11	1	06-Feb-19	06-Feb-19	106	- - - - - - - - - - - -	I RW1.38 - Comment Resolution Meeting (Mandatory)
,	I-70 West of BNSF Market Lead - Release for Construction (RFC)	49	49		09-Apr-19	106		1
W1.38.1460	RW1.38 - Release for Construction (RFC)	49	49	31-Jan-19	09-Apr-19	106		RW1.38 - Release for Construction (RRC)
■ W1.38.1470	RW1.38 - Design/Drawings Revisions	10	10	31-Jan-19	13-Feb-19	106		□ RW11/38 ÷ Désigh/Drawings Révisions
W 1.38.1490	RW1.38 - Update Special Provisions	5	5	07-Feb-19	13-Feb-19	106		II RW11:38 - Update Special Provisions
W1.38.1500	RW1.38 - RFC Documents	3	3	14-Feb-19	18-Feb-19	106		II; RW1;38 - RFC Documents
W 1.38.1510	RW1.38 - QC / CJV / Interdiscipline	5	5	19-Feb-19	25-Feb-19	106	1-1-0-1-1	IL :RW1:38;-QC;/;CJV / Interdiscipline
W1.38.1540	RW1.38 - Finalize RFC Package	5	5	26-Feb-19	04-Mar-19	106		I RW1.38 -: Finalize RFC Package
W1.38.1550	RW1.38 - Release for Construction (RFC) Submittal to CJV	0	0		04-Mar-19	106		♦ RW1.38 - Release for Construction (RFC) Submittal to CJV
W1.38.1560	RW1.38 - CJV Document Processing	5	5	05-Mar-19	11-Mar-19	106		II RW1.38 - ÇJV Document Processing
					,		1	
maining Level of Effort	Remaining Work	CEN	JTR	AL 70				⇔ Central 70
ual Level of Effort	Critical Remaining Work						1	
ual Work ♦ ♦	Milestone		age 110 c					Front Range
•		TASK	filter: All	Activities				Mobility Group



ity ID	Activity Name	Orgl Dur	Rem Dur	Start	Finish	Total Float	t 2017	2018 2019 2020 2021 2022 2023 2024
W1.38.15	70 RW1.38 - Release for Construction (RFC) Submittal to CDOT	0	0		11-Mar-19	106		J JJA JJA JJA JJA JJ JJ JJ JJA JJA JJA
W1.38.13	70 Trelease for Construction (The C) Submittal to CDO1	0	U		I I - IVIAI - 13	100		▼ 11V11.50 - 1,telease (b), Gd1st(dution (11), G) Sobhilita (b) GDC(1
■ W1.38.158	80 RW1.38 - CDOT Review - RFC	15	15	12-Mar-19	01-Apr-19	106	,	: RW1.38 - CDOT; Review - RFC
■ W1.38.159	90 RW1.38 - Comment Resolution Meeting	1	1	02-Apr-19	02-Apr-19	106		1 RW1.38 - Comment Resolution Meeting
W1.38.160	·	0	0		02-Apr-19	106		◆ RW1.38 - Acceptance
<u></u> W1.38.16 ⁻¹		5	5	03-Apr-19	09-Apr-19	106		10 RW1.38 - Final
■ W1.38.162		0	0		09-Apr-19	106	- H - d - d - d - d - d - d - d - d -	♦ RW1.38 - RFC Documents to Field
	pound I-70 to Monroe	139	139	21-Sep-18	09-Apr-19	106	_	
	stbound I-70 to Monroe - Structural Concept Reports / Plans	36	36	21-Sep-18				
W1.39.102	· ·	36	36	21-Sep-18	09-Nov-18	118		RW1.39 - Structural Concept Reports/ Plans
W1.39.100	, ,	5	5 3	21-Sep-18 21-Sep-18	27-Sep-18 25-Sep-18	80 75		I RW1:39:- Preliminary Geotechnical Report I RW1:39:- Conceptual Design / Layout
W1.39.10	, , ,	2	2	24-Sep-18	25-Sep-18	75		I RW1:39: Roadway Alignment / Profile;
W1.39.104		5	5	26-Sep-18	02-Oct-18	75		☐ RW1.39 - Concept Plans
W1.39.105		5	5	26-Sep-18	02-Oct-18	75		□ RW1.39 - Concept Report
W1.39.10	· ·	2	2	03-Oct-18	04-Oct-18	75		RW1.39 - Prepare Concept Package
₩1.39.10	70 RW1.39 - QC / CJV / Interdiscipline	5	5	05-Oct-18	11-Oct-18	118	41	II RW1.39 - QC / CJV//Interdiscipline
■ W1.39.110	00 RW1.39 - Finalize Structural Concept Reports / Plans	3	3	12-Oct-18	16-Oct-18	118		II: RW:1:39 - Finalize; Structural: Concept Reports: / Plans
■ W1.39.111	10 RW1.39 - Submit Structural Concept Reports and Plans to CJV	0	0		16-Oct-18	118	41 : : : : : : : : :	♦ RW/1/39 - Submit Structural Concept Reports and Plans to CJV
				_				
W1.39.114	0	3	3	17-Oct-18	19-Oct-18	118		RW:1:39 - CJV Document Processing
■ W1.39.117	70 RW1.39 - Submit Structural Concept Reports and Plans to CDOT	0	0		19-Oct-18	118		→ RW1:39 - Submit Structural Concept Reports and Plans to CDOT.
W1.39.118	RW1.39 - CDOT Review	15	15	22-Oct-18	09-Nov-18	118	-	□ RW1.39 - CDOT Review
W1.33.116		13	1	09-Nov-18	09-Nov-18	118		I RW1.39 - Comment Resolution Meeting (Optional)
	stbound I-70 to Monroe - Preliminary (30% Level) Plan Package	33	33		13-Nov-18		=!!!!!!!!!!!!!!!!!!!!!!!!!!!!!!!!!!!!	,, common recording (optionar)
■ W1.39.12		33	33	28-Sep-18	13-Nov-18	106	- : : : : : : : : : :	□ RW1.39 ÷ 30% Design
■ W1.39.122	20 RW1.39 - Preliminary 30% Plan Package	5	5	28-Sep-18	04-Oct-18	75	,	
W1.39.127	70 RW1.39 - QC / CJV / Interdiscipline	5	5	05-Oct-18	11-Oct-18	75	, <u> </u>	1 RW1.39 - QC / CJV / Interdiscipline
W1.39.128	80 RW1.39 - Finalize	3	3	12-Oct-18	16-Oct-18	75	,	II RW1.39 - Finaliże
■ W1.39.129	90 RW1.39 - Preliminary (30% Level)Plan Package Submittal	0	0		16-Oct-18	75		♦ RW:1,39 - Preliminary (30% Level)Plan Package Submittal
W1.39.130	0	5	5	17-Oct-18	23-Oct-18	75		II: RW1:39 - CJV Document Processing
■ W1.39.13	10 RW1.39 - Submit Preliminary (30% Level)Plan Package to CDOT	Γ 0	0		23-Oct-18	75		:♦ RW1:39 - Submit:Preliminary (30%:Level)Plan Package:to CDOT
- W1 00 100	20 RW1.39 - CDOT Review - 30%	45	- 15	04.0 + 40	10 Nav. 10	100		
W1.39.132		15	15 1	24-Oct-18 13-Nov-18	13-Nov-18 13-Nov-18	106 106		RW1.39 + CDOT Review - 30% RW1.39 + Comment Resolution Meeting (Optional)
	stbound I-70 to Monroe - Final (100% Level) Plan Package	57	57		06-Feb-19		_ 	
W1.39.112	·	57	57	14-Nov-18	06-Feb-19	106		RW1.39 - 100% Design
W1.39.113	30 RW1.39 - Prepare 100% Design	10	10	14-Nov-18	29-Nov-18	106	AL	□ RW1.39 - Prepare 100% Design:
W1.39.115	50 RW1.39 - Final Geotechnical Report	5	5	14-Nov-18	20-Nov-18	106	<u> </u>	: II: RW1:39 - Final Gleotechnical Report
W1.39.116	60 RW1.39 - Roadway Geometry Check	3	3	14-Nov-18	16-Nov-18	106		II RW1/39 - Roadway Geometry Check
■ W1.39.119	90 RW1.39 - Internal 60% Design Package	0	0		29-Nov-18	106	<u>. </u>	. ♦ RW1.39 - Internal 60% Design Package
■ W1.39.120	00 RW1.39 - Independent Design Check	5	5	30-Nov-18	06-Dec-18	106		II :RW1.39 - Independent Design; Check;
W1.39.123		1	1	07-Dec-18	07-Dec-18	106	-11	I RW1.39 - Comment Resolution Meeting
W1.39.133		3	3	12-Dec-18	14-Dec-18	106		II RW:1:39 - Drawing Revisions (CADD)
W1.39.134		3	3	12-Dec-18	14-Dec-18	106		RW1.39 - Design Revisions
W1.39.136	·	2 5	2 5	13-Dec-18 17-Dec-18	14-Dec-18 21-Dec-18	106 106		I RW1.39 - Special Provisions
— W1.39.13 ⁻¹ — W1.39.13 ⁻¹	Ţ.	5	5	24-Dec-18	31-Dec-18	106		II: RW1;39;-100% Plan Package II: RW1:39;-'QC /:CJV / Interdiscipline
W1.39.130 W1.39.14	·	5	5	02-Jan-19	08-Jan-19	106	- i i i i i i i i i	1 RW1.39 - Final Design
W1.39.142		0	0	02 0an 13	08-Jan-19	106		♦ RW1.39 - Submit Final (100% Level) Plan Package to CJV
W1.39.143	, ,	5	5	09-Jan-19	15-Jan-19	106		I RW1:39 - CJV Document Processing
W1.39.144		0	0		15-Jan-19	106		♦ RW1;39 - Submit Final (100% Level) Plan Package to CDDT
<u></u> W1.39.145		15	15	16-Jan-19	05-Feb-19	106		□ RW1.39 - CDOT Review - 100%
W1.39.148	O ()/	1	1	06-Feb-19	06-Feb-19	106		II RW1.39 - Comment Resolution Meeting (Mandatory)
	stbound I-70 to Monroe - Release for Construction (RFC)	49	49	31-Jan-19		106		
W1.39.146		49	49	31-Jan-19	09-Apr-19	106		RW1.39 - Release for Construction (RFC)
W1.39.143	0 0	10	10 5	31-Jan-19	13-Feb-19 13-Feb-19	106 106		□ RW1;39 - Dęsign/Drawings Ręvisions :□ RW1;39 - Update Special Provisions
— W1.39.149 — W1.39.150		3	3	07-Feb-19 14-Feb-19	13-Feb-19 18-Feb-19	106	-11 : : : : : : : : :	IL RW1:39 - Update Special Provisions IL RW1:39 - RFC Documents
W1.39.15		5	5	19-Feb-19	25-Feb-19	106		It: RW1,39; RFC Documents It: RW1,39; RFC Documents
VV 1.33.13	TO QO/OUT/ Interdiscipline	J	J	10 1 60-13	20 1 60-13	100	 	
Remaining Level of Effort	Remaining Work	251	ITO	A I 70				(coor Country 70
Actual Level of Effort	Critical Remaining Work	CEN	IIK/	AL 70				Ĉ ♥ Central 70
Actual Work	◆ Milestone	Pa	age 111 o	of 399				Front Range
Actual WOIN	▼ IVIIIGOLOTIC			Activities				Mobility Group

Activity ID





ID	Activity Name	Orgl Dur	Rem Dur	Start	Finish	Total	Total Float 2017		40 0000 0000 0000
								201 J J	18
W1.39.1540	RW1.39 - Finalize RFC Package	5	5	26-Feb-19	04-Mar-19	106	7717	 	II :RW1.39:Finalize RFC Package
■ W1.39.1550	RW1.39 - Release for Construction (RFC) Submittal to CJV	0	0		04-Mar-19	106			♦ RW1.39 - Release for Construction (RFC) Submittal to CJV
W1.39.1560	RW1.39 - CJV Document Processing	5	5	05-Mar-19	11-Mar-19	106			1 RW1.39 - CJV Document Processing
W1.39.1570	RW1.39 - Release for Construction (RFC) Submittal to CDOT	0	0		11-Mar-19	106			♠ RW1.39 - Release for Construction (RFC) Submittal to CDOT
W1.39.1580	RW1.39 - CDOT Review - RFC	15	15	12-Mar-19	01-Apr-19	106			RW1.39 - CDOT Review - RFC
W 1.39.1590	RW1.39 - Comment Resolution Meeting	1	1	02-Apr-19	02-Apr-19	106			J RW1.39,∹Gomment;Resolution Meeting
■ W1.39.1600	RW1.39 - Acceptance	0	0		02-Apr-19	106			♦ RW t.39 - Acceptance
W1.39.1610	RW1.39 - Final	5	5	03-Apr-19	09-Apr-19	106			11 RW1.39 - Final
W1.39.1620	RW1.39 - RFC Documents to Field	0	0		09-Apr-19	106			♦ RW1.39 - RFC Documents to Field
RW1.40 - Westbound I-7	70 West of Monroe	139	139	21-Sep-18		106			
RW1.40 - Westbound	l I-70 West of Monroe - Structural Concept Reports / Plans	36	36	21-Sep-18	09-Nov-18	118			
W1.40.1020	RW1.40 - Structural Concept Reports / Plans	36	36	21-Sep-18		118			RW1.40 - Structural Concept Reports://Plans
W1.40.1000	RW1.40 - Preliminary Geotechnical Report	5	5	21-Sep-18	27-Sep-18	80			RW1:40:- Preliminary Geotechnical Report
W1.40.1010	RW1.40 - Conceptual Design / Layout	3	3	21-Sep-18	25-Sep-18	75			RW1.40:- Conceptual Design / Layout
	RW1.40 - Roadway Alignment / Profile	2	2	24-Sep-18	25-Sep-18	75			-1-6-3-4-6-3-6-3-6-3-6-3-1-1-1-1-1-1-1-1-1-1-6-3-1-6-3-6-1-6-1
W1.40.1030	, ,			· ·	· · · · · · · · · · · · · · · · · · ·				I RW1.40- Roadway Alignment / Profile
W1.40.1040	RW1.40 - Concept Plans	5	5	26-Sep-18	02-Oct-18	75			RW1.40 - Concept Plans
■ W1.40.1050	RW1.40 - Concept Report	5	5	26-Sep-18	02-Oct-18	75			□ RW1.40 -Concept Report
□ W1.40.1060	RW1.40 - Prepare Concept Package	2	2	03-Oct-18	04-Oct-18	75			1 RW1.40 - Prepare Concept Package
W1.40.1070	RW1.40 - QC / CJV / Interdiscipline	5	5	05-Oct-18	11-Oct-18	118			1 RW1.40 - QC / CJV / Interdiscipline
W1.40.1100	RW1.40 - Finalize Structural Concept Reports / Plans	3	3	12-Oct-18	16-Oct-18	118			II RW1.40 - Finaliże Structural Concept Reports / Plans
W1.40.1110	RW1.40 - Submit Structural Concept Reports and Plans to CJV	0	0		16-Oct-18	118			◆ RW:1:40 - Submit Structural Concept Reports and Plans to GJV
_									
■ W1.40.1140	RW1.40 - CJV Document Processing	3	3	17-Oct-18	19-Oct-18	118			I RW:1:40 - CJV Dacument Processing
W1.40.1170	RW1.40 - Submit Structural Concept Reports and Plans to CDOT	0	0		19-Oct-18	118			◆ RW:1:40 - Submit Structural Concept Reports and Plans to CDOT
	The commentation of the comment of t		Ū						
■ W1.40.1180	RW1.40 - CDOT Review	15	15	22-Oct-18	09-Nov-18	118			□ RW1.40 - CDOT Review
W1.40.1240	RW1.40 - Comment Resolution Meeting (Optional)	10	1	09-Nov-18	09-Nov-18	118			II RW1.40 - Comment Resolution Meeting (Optional)
	311 7								i nwi.eo - comment nesolutosi weeting (Optional)
	I I-70 West of Monroe - Preliminary (30% Level) Plan Package	33	33	28-Sep-18		106			
■ W1.40.1210	RW1.40 - 30% Design	33	33	28-Sep-18		106			. □ RW1.40 + 30% Design
W1.40.1220	RW1.40 - Preliminary 30% Plan Package	5	5	28-Sep-18	04-Oct-18	75			. 0 :RW1.40 -:Preliminary 30% Plan Package:
<u></u> W1.40.1270	RW1.40 - QC / CJV / Interdiscipline	5	5	05-Oct-18	11-Oct-18	75			10 RW1.40 - QC / CJV./Interdisciptine
W 1.40.1280	RW1.40 - Finalize	3	3	12-Oct-18	16-Oct-18	75			II. RW:1:40 - Finalize:
■ W1.40.1290	RW1.40 - Preliminary (30% Level)Plan Package Submittal	0	0		16-Oct-18	75			▶ RW:1:40 - Preliminary (30% Lével) Plan Packagé \$ubmittal
■ W1.40.1300	RW1.40 - CJV Document Processing	5	5	17-Oct-18	23-Oct-18	75			I RW1:40 - CJV Document Processing
W1.40.1310	RW1.40 - Submit Preliminary (30% Level) Plan Package to CDOT	0	0		23-Oct-18	75			♦ RW1;40 - Submit Preliminary (30%; Level) Plan Package to CDOT
_	, , , ,								
■ W1.40.1320	RW1.40 - CDOT Review - 30%	15	15	24-Oct-18	13-Nov-18	106			0 RW1.40 - CDOT Review - 30%
W1.40.1350	RW1.40 - Comment Resolution Meeting (Optional)	1	1	13-Nov-18	13-Nov-18	106		(- - - - - - - - - - - - - - 	I RW1:40 - Comment Resolution Meeting (Optional)
	I I-70 West of Monroe - Final (100% Level) Plan Package	57	57		06-Feb-19				
W1.40.1120	RW1.40 - 100% Design	57	57	14-Nov-18	06-Feb-19	106			RW1.40 - 100% Design
	-					106			· · · · · · · · · · · · · · · · · · ·
W1.40.1130	RW1.40 - Prepare 100% Design	10	10	14-Nov-18	29-Nov-18				□ RW1.40 - Prepare 100% Design
W1.40.1150	RW1.40 - Final Geotechnical Report	5	5	14-Nov-18	20-Nov-18	106		 	II RW1;40 - Final Geotechnical Report
■ W1.40.1160	RW1.40 - Roadway Geometry Check	3	3	14-Nov-18	16-Nov-18	106			II: RW:1:40 - Roadway, Geometry Check
■ W1.40.1190	RW1.40 - Internal 60% Design Package	0	0		29-Nov-18	106			. ♦ RW1.40 - Internal 60% Design Package
■ W1.40.1200	RW1.40 - Independent Design Check	5	5	30-Nov-18	06-Dec-18	106			□ RW1.40 - Independent Design Check
W1.40.1230	RW1.40 - Comment Resolution Meeting	1	1	07-Dec-18	07-Dec-18	106			I RW1.40 - Comment Resolution Meeting
■ W1.40.1330	RW1.40 - Drawing Revisions (CADD)	3	3	12-Dec-18	14-Dec-18	106			II. RW1.40 - Drawing Revisions (CADD)
■ W1.40.1340	RW1.40 - Design Revisions	3	3	12-Dec-18	14-Dec-18	106	7-7-2-1-1-1-	,-,-,-,-,-,-,-,-,-,-,-,-,-,-,-,-,-,-,-	II: RW1.40 - Design Revisions
W1.40.1360	RW1.40 - Special Provisions	2	2	13-Dec-18	14-Dec-18	106			II. RW1.40 - Special Provisions
W1.40.1370	RW1.40 - 100% Plan Package	5	5	17-Dec-18	21-Dec-18	106			II. RW1.40:- 100% Plan Package
W1.40.1380	RW1.40 - QC / CJV / Interdiscipline	5	5	24-Dec-18	31-Dec-18	106			■ FW 1.40 - QC / CJV / Interdiscipline
	·		-						
W1.40.1410	RW1.40 - Final Design	5	5	02-Jan-19	08-Jan-19	106			I RW1.40 - Final Design
W1.40.1420	RW1.40 - Submit Final (100% Level) Plan Package to CJV	0	0	:	08-Jan-19	106			♦ RW1.40 - Submit Final (100% Level) Plan Package to CJV
W1.40.1430	RW1.40 - CJV Document Processing	5	5	09-Jan-19	15-Jan-19	106			II: RW:1:40 + CJV: Dacument Processing:
W 1.40.1440	RW1.40 - Submit Final (100% Level) Plan Package to CDOT	0	0		15-Jan-19	106			★ RW1:40 - Submit Final (100%: Level) Plan Package to CDOT
■ W1.40.1450	RW1.40 - CDOT Review - 100%	15	15	16-Jan-19	05-Feb-19	106			□ RW1.40 - CDOT Review - 100%
W 1.40.1480	RW1.40 - Comment Resolution Meeting (Mandatory)	1	1	06-Feb-19	06-Feb-19	106			I RW1.40 - Comment Resolution Meeting (Mandatory)
RW1.40 - Westbound	I I-70 West of Monroe - Release for Construction (RFC)	49	49	31-Jan-19	09-Apr-19	106			
W1.40.1460	RW1.40 - Release for Construction (RFC)	49	49	31-Jan-19	09-Apr-19	106			RW1.40 - Release for Construction (RFC)
■ W1.40.1470	RW1.40 - Design/Drawings Revisions	10	10	31-Jan-19	13-Feb-19	106			□: RW:1:40 ÷ Design/Drawings Revisions
	-				1 2 1 4				
Remaining Level of Effort	Remaining Work	^	ITO	A 1 70					A COOT C
Actual Level of Effort	Critical Remaining Work	CEN	IIK/	AL 70					Ĉ ♥ Central 70
	ů –		age 112 c					Fre	ont Range
Actual Work •	◆ Milestone			Activities					obility Group
		IASK	mici. All	, 10ti VILICO			1	17/10	(DIMITY CT(OHI)





	Activity Name	Orgl Dur Rem Dui	r Start	Finish	Total	2047
					Float 2	2017 2018 2019 2020 2021 2022 2023 20
W1.40.1490	RW1.40 - Update Special Provisions	5 5	07-Feb-19	13-Feb-19	106	II. RW1.40 - Update/Special Provisions
W1.40.1500	RW1.40 - RFC Documents	3 3	14-Feb-19	18-Feb-19	106	RW1.40 - RFC Documents
W1.40.1510	RW1.40 - QC / CJV / Interdiscipline	5 5	19-Feb-19	25-Feb-19	106	
W1.40.1540	RW1.40 - Finalize RFC Package	5 5	26-Feb-19	04-Mar-19	106	RW1.40 - Finalize RFC Package
W1.40.1550	RW1.40 - Release for Construction (RFC) Submittal to CJV	0 0	2010010	04-Mar-19	106	♦ RW1.40 - Release for Construction (RFC) Submittal to CJV
W1.40.1560	RW1.40 - CJV Document Processing	5 5	05-Mar-19	11-Mar-19	106	
		0 0	US-IVIAI-19		106	RW1.40 - Release for Construction (RFC) Submittal to CDOT
■ W1.40.1570	RW1.40 - Release for Construction (RFC) Submittal to CDOT			11-Mar-19	106	₩ RWT.40 - Release for Construction (RFC) Submittal to CDCT
= W4 40 4500	DW4 40, ODOT Darious DEO	10 10	40.1440	04 4 40	100	
W1.40.1580	RW1.40 - CDOT Review - RFC	15 15	12-Mar-19	01-Apr-19	106	:□ :RW1.40 -:CDOT: Review - RFC
W1.40.1590	RW1.40 - Comment Resolution Meeting	1 1	02-Apr-19	02-Apr-19	106	I RW1.40 - Comment Resolution Meeting
W1.40.1600	RW1.40 - Acceptance	0 0		02-Apr-19	106	♦ RW1.40 -: Acceptance
W1.40.1610	RW1.40 - Final	5 5	03-Apr-19	09-Apr-19	106	加中W1.40,中inal
W1.40.1620	RW1.40 - RFC Documents to Field	0 0		09-Apr-19	106	RW1.40 - RFC Documents to Field
RW1.41 - Colorado (S	W Quadrant)	141 141	04-May-18	21-Nov-18	201	
RW1.41 - Colorado	(SW Quadrant) - Structural Concept Reports / Plans	40 40	04-May-18	29-Jun-18	211	, : : : : : : : : : : : : : : : : : : :
W1.41.1020	RW1.41 - Structural Concept Reports / Plans	40 40	04-May-18		211	RW1.41 - Structurál Concept Reports / Plans
W1.41.1000	RW1.41 - Preliminary Geotechnical Report	5 5	04-May-18		176	B RW1.41 - Preliminary Geotechnical Report
W1.41.1010	RW1.41 - Conceptual Design / Layout	3 3	04-May-18	-	173	I RW1.41 - Conceptual Design /Layout
W1.41.1030	RW1.41 - Roadway Alignment / Profile	2 2	07-May-18		173	RW1.41 - Roadway Alignment / Profile
	. 0		-			
W1.41.1040	RW1.41 - Concept Plans	5 5	09-May-18		173	II RW1.41 - Concept Plans
W1.41.1050	RW1.41 - Concept Report	5 5	09-May-18		173	II RW1.41 + Concept Report
■ W1.41.1060	RW1.41 - Prepare Concept Package	2 2	16-May-18	17-May-18	173	I RW1;41 - Preparė Concept Package
W1.41.1070	RW1.41 - QC / CJV / Interdiscipline	5 5	18-May-18	24-May-18	211	II: RW1:41 - QC / CJV / Interdiscipline
W 1.41.1100	RW1.41 - Finalize Structural Concept Reports / Plans	5 5	25-May-18	01-Jun-18	211	I RW1.41⊢Finalize Structural Concept Reports / Plans
W 1.41.1110	RW1.41 - Submit Structural Concept Reports and Plans to CJV	0 0		01-Jun-18	211	◆ RW1.41 - Submit Structural Concept Reports and Plans to CJV
						(
W 1.41.1140	RW1.41 - CJV Document Processing	5 5	04-Jun-18	08-Jun-18	211	II RW1.41 - CJV/Document Processing
W1.41.1170	RW1.41 - Submit Structural Concept Reports and Plans to CDOT	0 0		08-Jun-18	211	♦ RW1.41 - Submit Structural Concept Reports and Plans to CDOT
						,
■ W1.41.1180	RW1.41 - CDOT Review	15 15	11-Jun-18	29-Jun-18	211	☐ RW1.41 - CDOT Review
W1.41.1240	RW1.41 - Comment Resolution Meeting (Optional)	1 1	29-Jun-18	29-Jun-18	211	RW1:41 - Comment Resolution Meeting (Optional)
	(SW Quadrant) - Preliminary (30% Level) Plan Package	35 35	11-May-18		201	, , , , , , , , , , , , , , , , , , , ,
W1.41.1210	RW1.41 - 30% Design				201	RW1.41 - 30% Design
	•	35 35	11-May-18			
W1.41.1220	RW1.41 - Preliminary 30% Plan Package	5 5	11-May-18	-	173	II RW1:41 - Preliminary 30% Plan Package
■ W1.41.1270	RW1.41 - QC / CJV / Interdiscipline	5 5	18-May-18		173	II RW1.41 - QC / CJV / Interdiscipline
■ W1.41.1280	RW1.41 - Finalize	5 5	25-May-18		173	I RW1.41 - Finalize
W1.41.1290	RW1.41 - Preliminary (30% Level) Plan Package Submittal	0 0		01-Jun-18	173	♦ RW1.41 - Preliminary (30% Level) Plan Package Submittal
W1.41.1300	RW1.41 - CJV Document Processing	5 5	04-Jun-18	08-Jun-18	173	II : RW1.41 → CJV: Document Processing
W 1.41.1310	RW1.41 - Submit Preliminary (30% Level)Plan Package to CDOT	0 0		08-Jun-18	173	♦ RW1.41 - Submit Preliminary (30% Level) Plan Package to CDOT
						,
■ W1.41.1320	RW1.41 - CDOT Review - 30%	15 15	11-Jun-18	29-Jun-18	201	□ RW1.41 - CDOT Review - 30%
W1.41.1350	RW1.41 - Comment Resolution Meeting (Optional)	1 1	29-Jun-18	29-Jun-18	201	[RW1.41 - Comment Resolution Meeting (Optional)
RW1.41 - Colorado	(SW Quadrant) - Final (100% Level) Plan Package	57 57	02-Jul-18		201	
W1.41.1120	RW1.41 - 100% Design	57 57	02-Jul-18	20-Sep-18	201	RW1;41 - 100% Design
W1.41.1130	RW1.41 - Prepare 100% Design	10 10	02-Jul-18	16-Jul-18	201	□ RW1.41 + Prepare 100% Design
	RW1.41 - Frepare 100% Design	5 5	02-Jul-18	09-Jul-18	201	□ RW1.41 - Final Géotechnical Report
W1.41.1150	'					II RW1.41 - Final Geolectrincal Report I RW1.41 - Roadway Geometry Check
W1.41.1160	RW1.41 - Roadway Geometry Check		02-Jul-18	05-Jul-18	201	
W1.41.1190	RW1.41 - Internal 60% Design Package	0 0	ļ .= :	16-Jul-18	201	♦ RW1.41 - Internal 60% Design Package
■ W1.41.1200	RW1.41 - Independent Design Check	5 5	17-Jul-18	23-Jul-18	201	RW1:41 - Independent Design Check
■ W1.41.1230	RW1.41 - Comment Resolution Meeting	1 1	24-Jul-18	24-Jul-18	201	RW1:41 - Commert Resolution:Meeting
W1.41.1330	RW1.41 - Drawing Revisions (CADD)	3 3	27-Jul-18	31-Jul-18	201	I RW1.41- Drawing Revisions (CADD)
■ W1.41.1340	RW1.41 - Design Revisions	3 3	27-Jul-18	31-Jul-18	201	RW1.41 - Design Revisions
W1.41.1360	RW1.41 - Special Provisions	2 2	30-Jul-18	31-Jul-18	201	RW1.41:- Special Provisions
W1.41.1370	RW1.41 - 100% Plan Package	5 5	01-Aug-18	07-Aug-18	201	II : RW1.41; - 100%;Plan Package:
W1.41.1380	RW1.41 - QC / CJV / Interdiscipline	5 5	08-Aug-18	14-Aug-18	201	II RW1.41 + QC / CJV./:Interdiscipline
W1.41.1410	RW1.41 - Final Design	5 5	15-Aug-18		201	RW1.41 - Final Design
	RW1.41 - Final Design	0 0	10-Aug-10			
W1.41.1420	, , ,		00 4 10	21-Aug-18	201	♦ RW1.41 - Submit Final (100% Level) Plan Package to CJV
W1.41.1430	RW1.41 - CJV Document Processing	5 5	22-Aug-18		201	[I] RW1:41 - CJV Document Processing
■ W1.41.1440	RW1.41 - Submit Final (100% Level) Plan Package to CDOT	0 0		28-Aug-18	201	. ♦ RW1:41-Submit Final (100% Level) Plan Package to CDOT
■ W1.41.1450	RW1.41 - CDOT Review - 100%	15 15	29-Aug-18		201	☐: RW1;41 - CDOT Review - 100%
W1.41.1480	RW1.41 - Comment Resolution Meeting (Mandatory)	1 1	20-Sep-18	20-Sep-18	201	II: RW:1:41 - Comment Resolution:Meeting (Mandatory):
aining Level of Effort	Remaining Work	CENTO	A1 70			♣ Central 70
al Level of Effort	Critical Remaining Work	CENTR	AL /U			
	G	Page 113 (of 399			Front Range
al Work •	◆ Milestone	TASK filter: All				Mobility Group

Actual Work





	Activity Name	Orgi Dui	Rem Dur	Start	rt Finish	Float 2017		018 2019 2020 2021 2022 2023 JJA J A JJA J J J J
RW1.41 - Colorado (S	W Quadrant) - Release for Construction (RFC)	49	49	14-Sep-18	21-Nov-18	201		447
W1.41.1460	RW1.41 - Release for Construction (RFC)	49	49	14-Sep-18	21-Nov-18	201		RW1:41 - Release for Construction:(RFC):
W 1.41.1470	RW1.41 - Design/Drawings Revisions	10	10	14-Sep-18	27-Sep-18	201		□ RW1.41 Design/Drawings Revisions
W1.41.1490	RW1.41 - Update Special Provisions	5	5	21-Sep-18	27-Sep-18	201		RW1.41 - Update Special Provisions
W1.41.1500	RW1.41 - RFC Documents	3	3	28-Sep-18	02-Oct-18	201		I RW1.41 - RFC Documents
W1.41.1510	RW1.41 - QC / CJV / Interdiscipline	5	5	03-Oct-18	09-Oct-18	201		Ø RW1.41 - QC / CJV/ Interdiscipline
W1.41.1540	RW1.41 - Finalize RFC Package	5	5	10-Oct-18	16-Oct-18	201		
W1.41.1550	RW1.41 - Release for Construction (RFC) Submittal to CJV	0	0		16-Oct-18	201		RW1:41 - Release for Construction (RFC) Submittal to CJV
W1.41.1560	RW1.41 - CJV Document Processing	5	5	17-Oct-18	23-Oct-18	201		I. RW1.41 - CJV Document Processing
W1.41.1570	RW1.41 - Release for Construction (RFC) Submittal to CDOT	0	0		23-Oct-18	201		♦ RW1.41 - Release for Construction (RFC) Submittal to CDOT
W 1.41.1580	RW1.41 - CDOT Review - RFC	15	15	24-Oct-18	13-Nov-18	201		□ RW1.41 - CDOT Review - RFC
W 1.41.1590	RW1.41 - Comment Resolution Meeting	1	1	14-Nov-18	14-Nov-18	201		II RW1.41 + Comment Resolution Meeting
W 1.41.1600	RW1.41 - Acceptance	0	0		14-Nov-18	201		♠ RW1.41 ÷ Acceptance
W 1.41.1610	RW1.41 - Final	5	5	15-Nov-18	21-Nov-18	201		I RW1.41 - Final
W 1.41.1620	RW1.41 - RFC Documents to Field	0	0		21-Nov-18	201		◆ RW1.41 - RFC Documents to Field
RW1.42 - 46th Avenue So	outh (South Wall)	141	141	04-May-18	21-Nov-18	201	- +	
RW1.42 - 46th Avenue	South (South Wall) - Structural Concept Reports / Plans	40	40	04-May-18	29-Jun-18	211		
■ W1.42.1020	RW1.42 - Structural Concept Reports / Plans	40	40	04-May-18	29-Jun-18	211		RW1:42:- Structural Concept Reports / Plans:
■ W1.42.1000	RW1.42 - Preliminary Geotechnical Report	5	5	04-May-18	10-May-18	178		RW1.42 - Preliminary Geotechnical Report
■ W1.42.1010	RW1.42 - Conceptual Design / Layout	3	3	04-May-18	08-May-18	173	1111111111	RW1.42 - Conceptual Design / Layout
■ W1.42.1030	RW1.42 - Roadway Alignment / Profile	2	2	07-May-18	08-May-18	173		RW1.42 - Roadway Alignment / Profile
■ W1.42.1040	RW1.42 - Concept Plans	5	5	09-May-18	15-May-18	173		RW1.42 - Concept Plans
■ W1.42.1050	RW1.42 - Concept Report	5	5	09-May-18	15-May-18	173		RW1.42 - Concept Report
■ W1.42.1060	RW1.42 - Prepare Concept Package	2	2	16-May-18		173	11111111 <u>1</u> 1	RW1.42 - Prepare Concept Package
W1.42.1070	RW1.42 - QC / CJV / Interdiscipline	5	5	18-May-18		211		RW 1.42 - QC / CJV / Interdiscipline
■ W1.42.1100	RW1.42 - Finalize Structural Concept Reports / Plans	5	5	25-May-18	-	211		RW1.42 - Finalize Structural Concept Reports / Plans
W1.42.1110	RW1.42 - Submit Structural Concept Reports and Plans to CJV	0	0		01-Jun-18	211	•	RW1.42 - Submit Structural Concept Reports and Plans to CJV
■ W1.42.1140	RW1.42 - CJV Document Processing	5	5	04-Jun-18	08-Jun-18	211		RW1.42 - CJV Dopument Processing
W1.42.1170	RW1.42 - Submit Structural Concept Reports and Plans to CDOT	0	0		08-Jun-18	211	•	RW1.42 - Submit Structural Concept Reports and Plans to CDOT
■ W1.42.1180	RW1.42 - CDOT Review	15	15	11-Jun-18	29-Jun-18	211	- + - - + - - + - -	II RW1.42:- CDOT Review
W1.42.1240	RW1.42 - Comment Resolution Meeting (Optional)	1	1	29-Jun-18	29-Jun-18	211		RW1.42:- Comment Resolution Meeting (Optional)
	South (South Wall) - Preliminary (30% Level) Plan Package	35	35	11-May-18		201		
W1.42.1210	RW1.42 - 30% Design	35	35	11-May-18	29-Jun-18	201		II. RW1:42:-30% Design:
■ W1.42.1220	RW1.42 - Preliminary 30% Plan Package	5	5	11-May-18	17-May-18	173		RW,1,42 - Preliminary 30% Plan Package
W1.42.1270	RW1.42 - QC / CJV / Interdiscipline	5	5	18-May-18	24-May-18	173	-+	RW1:42:- QC:/:CJV / Interdiscipline
W1.42.1280	RW1.42 - Finalize	5	5	25-May-18	01-Jun-18	173		RW1.42 - Finalize
W1.42.1290	RW1.42 - Preliminary (30% Level)Plan Package Submittal	0	0		01-Jun-18	173	•	RW1.42 - Préliminary (30% Level)Plan Package Submittal
W1.42.1300	RW1.42 - CJV Document Processing	5	5	04-Jun-18	08-Jun-18	173		RW1.42 - CJV Document Processing
W 1.42.1310	RW1.42 - Submit Preliminary (30% Level)Plan Package to CDOT	0	0		08-Jun-18	173	•	PRW1.42 - Submit Preliminary (30% Level) Plan Package to CDOT
W1.42.1320	RW1.42 - CDOT Review - 30%	15	15	11-Jun-18	29-Jun-18	201		I 'RW1;42'- CDOT Review - 30%
W1.42.1350	RW1.42 - Comment Resolution Meeting (Optional)	1	1	29-Jun-18	29-Jun-18	201	- + - - + - - + - -	RW1:42:- Comment Resolution: Meeting: (Optional)
	South (South Wall) - Final (100% Level) Plan Package	57	57	02-Jul-18	20-Sep-18	201		9.1.
W1.42.1120	RW1.42 - 100% Design	57	57	02-Jul-18	20-Sep-18	201		RW1:42 - 100% Design
W1.42.1130	RW1.42 - Prepare 100% Design	10	10	02-Jul-18	16-Jul-18	201		D RW1.42 - Prepare 100% Design
W1.42.1150	RW1.42 - Final Geotechnical Report	5	5	02-Jul-18	09-Jul-18	201		I RW1.42 - Final Geotechnical Report
W1.42.1160	RW1.42 - Roadway Geometry Check	3	3	02-Jul-18	05-Jul-18	201	- † - - - - -	I :RW1.42 - Roadway Geometry Check
W1.42.1190	RW1.42 - Internal 60% Design Package	0	0	02 001 10	16-Jul-18	201		RW1.42 - Internal 60% Design Package
W1.42.1200	RW1.42 - Independent Design Check	5	5	17-Jul-18	23-Jul-18	201		II RW1.42 - Independent Design Check
W1.42.1230	RW1.42 - Comment Resolution Meeting	1	1	24-Jul-18	24-Jul-18	201		I: RW1;42 - Comment Resolution Meeting
		1						
W1.42.1330	RW1.42 - Drawing Revisions (CADD)	3	3	27-Jul-18	31-Jul-18	201		I RW1.42 - Drawing Revisions (CADD)
W1.42.1340	RW1.42 - Design Revisions	3	3	27-Jul-18	31-Jul-18	201		I RW1.42 - Design Revisions
W1.42.1360	RW1.42 - Special Provisions	2	2	30-Jul-18	31-Jul-18	201		RW1.42:-Special Provisions
W1.42.1370	RW1.42 - 100% Plan Package	5	5	01-Aug-18	07-Aug-18	201		RW1.42 - 100% Plan Package
W1.42.1380	RW1.42 - QC / CJV / Interdiscipline	5	5	08-Aug-18	14-Aug-18	201		II RW1.42 - QC / CJV / Interdiscipline
W1.42.1410	RW1.42 - Final Design	5	5	15-Aug-18	21-Aug-18	201		II, RW1,42 - Final Design;
W1.42.1420	RW1.42 - Submit Final (100% Level) Plan Package to CJV	0	0		21-Aug-18	201		. ♦ RW1.42 - Submit Final (100% Level) Plan Package to CJV
W1.42.1430	RW1.42 - CJV Document Processing	5	5	22-Aug-18	28-Aug-18	201		I RW1.42:-CJV Document Processing

Actual Level of Effort

Actual Work

Critical Remaining Work Milestone

Page 114 of 399 TASK filter: All Activities





	Activity Name	Orgi Dur	Rem Du	ur Start	Finish	Total Float 20		2018 2019 2020 2021 2022 2023
W1.42.1440	RW1.42 - Submit Final (100% Level) Plan Package to CDOT	0	0		28-Aug-18	201	14 14 1 14 1	
W1.42.1450	RW1.42 - CDOT Review - 100%	15	15	29-Aug-18	19-Sep-18	201		☐ RW1:42 - CDOT Review - 100%
W1.42.1480	RW1.42 - Comment Resolution Meeting (Mandatory)	1	1 40	20-Sep-18		201		RW1.42 - Comment Resolution Meeting (Mandatory)
W1.42 - 46th Avenue	e South (South Wall) - Release for Construction (RFC) RW1.42 - Release for Construction (RFC)	49	49	14-Sep-18 14-Sep-18		201		RW1,42 - Release for Construction (RFC)
W1.42.1470	RW1.42 - Design/Drawings Revisions	10	10	14-Sep-18	27-Sep-18	201		RW1:42 - Design/Drawings Revisions
W1.42.1490	RW1.42 - Update Special Provisions	5	5	21-Sep-18	27-Sep-18	201		RW1,42 - Update Special Provisions
W1.42.1500	RW1.42 - RFC Documents	3	3	28-Sep-18	02-Oct-18	201		■ RW1.42 - RFC Documents
W1.42.1510	RW1.42 - QC / CJV / Interdiscipline	5	5	03-Oct-18	09-Oct-18	201		1 RW1.42 - QC / CJV./ Interdiscipline
W1.42.1540	RW1.42 - Finalize RFC Package	5	5	10-Oct-18	16-Oct-18	201		II. RW1.42 - Finalize RFC Package
W1.42.1550	RW1.42 - Release for Construction (RFC) Submittal to CJV	0	0		16-Oct-18	201		◆ RW1,42 - Release for Construction (RFC) Submittal to CJV
W1.42.1560	RW1.42 - CJV Document Processing	5	5	17-Oct-18	23-Oct-18	201		I; RW1.42 - CJV Document Processing
W1.42.1570	RW1.42 - Release for Construction (RFC) Submittal to CDOT	0	0		23-Oct-18	201		♦ RW1.42 - Release for Construction (RFC) Submittal to CDOT
■ W1.42.1580	RW1.42 - CDOT Review - RFC	15	15	24-Oct-18	13-Nov-18	201		☐ RW1.42 + CDOT ReviewRFC
W1.42.1590	RW1.42 - Comment Resolution Meeting	1	1	14-Nov-18	14-Nov-18	201		II RW1.42 - Comment Resolution Meeting
W1.42.1600	RW1.42 - Acceptance	0	0		14-Nov-18	201		♦ RW1.42 + Acceptance
W1.42.1610	RW1.42 - Final	5	5	15-Nov-18	21-Nov-18	201		I RW1,42 - Final
W1.42.1620	RW1.42 - RFC Documents to Field	0	0		21-Nov-18	201		♦ RW1:42 - RFC Documents to Field:
RW1.43 - 46th Avenue So	outh (North Wall)	141	141	04-May-18	21-Nov-18	201	1 - 7 - 1 - 1 - 7 - 1 - 1 - 7 - 1 - 7 - 1	
RW1.43 - 46th Avenue	e South (North Wall) - Structural Concept Reports / Plans	40	40	04-May-18		211		
W1.43.1020	RW1.43 - Structural Concept Reports / Plans	40	40	04-May-18	29-Jun-18	211		RW1:43:- Structural Concept Reports / Plans
W1.43.1000	RW1.43 - Preliminary Geotechnical Report	5	5	04-May-18	10-May-18	178		II RW1.43 - Preliminary Geptechnical Report
W1.43.1010	RW1.43 - Conceptual Design / Layout	3	3	04-May-18	08-May-18	173		I RW1.43 - Conceptual Design / Layout
W1.43.1030	RW1.43 - Roadway Alignment / Profile	2	2	07-May-18	-	173		I RW1.43 - Roadway'Alignment / Profile
W1.43.1040	RW1.43 - Concept Plans	5	5	09-May-18	15-May-18	173		II RW1.43 - Concept Plans
W1.43.1050	RW1.43 - Concept Report	5	5	09-May-18	15-May-18	173		II RW1.43 - Concept Report
W1.43.1060 W1.43.1070	RW1.43 - Prepare Concept Package RW1.43 - QC / CJV / Interdiscipline	5	5	16-May-18 18-May-18	17-May-18 24-May-18	173 211		II: RW1:43 - Prepare Concept Package: II: RW1:43 - QC /:CJV / Interdiscipline
W1.43.1100	RW1.43 - Finalize Structural Concept Reports / Plans	5	5	25-May-18	-	211		RW1.43 - GC/7.037 / Interclosophine RW1.43 - Finalize Structural Concept Reports / Plans
W1.43.1110	RW1.43 - Submit Structural Concept Reports and Plans to CJV	0	0	25-Way-10	01-Jun-18	211		◆ RW1.43 - Submit Structural Concept Reports and Plans to CJV
• • • • • • • • • • • • • • • • • • • •	THE RESERVE OF COURT OF THE PERSON OF THE PE				01 0011 10			+ 1 1 1 1 1 1 1 1 1 1 1 1 1 1 1 1 1 1 1
W1.43.1140	RW1.43 - CJV Document Processing	5	5	04-Jun-18	08-Jun-18	211		I RW1.43 - CJV Document Processing
W1.43.1170	RW1.43 - Submit Structural Concept Reports and Plans to CDOT	0	0		08-Jun-18	211		◆ RW1.43 - Submit Structural Concept Reports and Plans to CDOT
■ W1.43.1180	RW1.43 - CDOT Review	15	15	11-Jun-18	29-Jun-18	211		□ RW1.43:- 'CDOT' Review
W1.43.1240	RW1.43 - Comment Resolution Meeting (Optional)	1	1	29-Jun-18	29-Jun-18	211	!- ! -	[RW1:43 - Comment Resolution Meeting (Optional)
RW1.43 - 46th Avenue	e South (North Wall) - Preliminary (30% Level) Plan Package	35	35	11-May-18	29-Jun-18	201		
W1.43.1210	RW1.43 - 30% Design	35	35	11-May-18	29-Jun-18	201		: RW 1.43;- 30% Design
W1.43.1220	RW1.43 - Preliminary 30% Plan Package	5	5	11-May-18	17-May-18	173		II RW1:43 - Preliminary 30% Plan Package
W1.43.1270	RW1.43 - QC / CJV / Interdiscipline	5	5	18-May-18	-	173		II RW 1.43 - QC / CJV / Interdiscipline
W1.43.1280	RW1.43 - Finalize	5	5	25-May-18		173		RW1.43 - Finalize
W1.43.1290	RW1.43 - Preliminary (30% Level)Plan Package Submittal	0	0		01-Jun-18	173		♦ RW1.43 - Preliminary (30% Level)Plan Package Submittal
W1.43.1300	RW1.43 - CJV Document Processing	5	5	04-Jun-18	08-Jun-18	173		II: RW1.43 - CJV Document Processing
W1.43.1310	RW1.43 - Submit Preliminary (30% Level)Plan Package to CDOT	0	0		08-Jun-18	173		◆ RW1.43 - Submit Preliminary (30% Lével) Plan Package to CDOT
■ W1.43.1320	RW1.43 - CDOT Review - 30%	15	15	11-Jun-18	29-Jun-18	201		☐ RW1.43:- CDOT/Review - 30%
W1.43.1350	RW1.43 - Comment Resolution Meeting (Optional)	1	1	29-Jun-18	29-Jun-18	201		(RW 1:43:- Comment Resolution Meeting (Optional)
	e South (North Wall) - Final (100% Level) Plan Package	57	57	02-Jul-18	20-Sep-18	201		
W1.43.1120	RW1.43 - 100% Design	57	57	02-Jul-18	20-Sep-18	201		RW1:43 - 100% Design
W1.43.1130	RW1.43 - Prepare 100% Design	10	10	02-Jul-18	16-Jul-18	201		☐ RW1.43 + Prepare 100% Design
W1.43.1150	RW1.43 - Final Geotechnical Report	5	5	02-Jul-18	09-Jul-18	201		II RW1.43 - Final Geotechnical Report
W1.43.1160	RW1.43 - Roadway Geometry Check	3	3	02-Jul-18	05-Jul-18	201		I RW1.43 - Roadway Geometry Check
W1.43.1190	RW1.43 - Internal 60% Design Package	0	5	17 10 10	16-Jul-18 23-Jul-18	201		★ RW1.43 - Internal 60% Design Package RW1.43 - Independent Design Chack
W1.43.1200 W1.43.1230	RW1.43 - Independent Design Check RW1.43 - Comment Resolution Meeting	5	1	17-Jul-18 24-Jul-18	23-Jul-18 24-Jul-18	201		II RW1:43 - Independent Design Check I RW1:43 - Comment Resolution Meeting
W1.43.1230 W1.43.1330	RW1.43 - Comment Resolution Meeting RW1.43 - Drawing Revisions (CADD)	3	3	24-Jul-18 27-Jul-18	24-Jul-18 31-Jul-18	201		RW1.43 - Comment Resolution Meeting RW1.43 - Drawing Revisions (CADD)
W1.43.1340	RW1.43 - Design Revisions	3	3	27-Jul-18	31-Jul-18	201		RW1.43- Design Revisions
W1.43.1360	RW1.43 - Special Provisions	2	2	30-Jul-18	31-Jul-18	201		I RW1.43 - Special Provisions
W1.43.1370	RW1.43 - 100% Plan Package	5	5	01-Aug-18	07-Aug-18	201		II RW1.43 - 100%;Plan Package
W1.43.1380	RW1.43 - QC / CJV / Interdiscipline	5	5	08-Aug-18	14-Aug-18	201		II: RW1.43 + QC / CJV./:Interdiscipline
ng Level of Effort	Remaining Work							Alson
evel of Effort	Critical Remaining Work			AL 70				å ♥ Central 70
	♦ Milestone		Page 115					Front Range
	I	IASI	rv miter: Al	II Activities			Ī	Mobility Group





Activity ID	Activity Name	Orgl Dui	Rem Dur	r Start	Finish	Total	
							at 2017 2018 2019 2020 2021 2022 2023 2024
W1.43.1410	RW1.43 - Final Design	5	5	15-Aug-18	21-Aug-18	201	
W1.43.1420	RW1.43 - Submit Final (100% Level) Plan Package to C	CJV 0	0		21-Aug-18	201	01
W1.43.1430	RW1.43 - CJV Document Processing	5	5	22-Aug-18	28-Aug-18	201	01 I RW1.43 - CJV Document Processing
W1.43.1440	RW1.43 - Submit Final (100% Level) Plan Package to C	DOT 0	0		28-Aug-18	201	01 ♦ RW1.43 - Submit Final (100% Level) Plan Package to CDOT
<u></u> W1.43.1450	RW1.43 - CDOT Review - 100%	15	15	29-Aug-18	19-Sep-18	201	
W1.43.1480	RW1.43 - Comment Resolution Meeting (Mandatory)	1	1	20-Sep-18		201	
	nue South (North Wall) - Release for Construction (RFC)	49	49		21-Nov-18		➡
W1.43.1460	RW1.43 - Release for Construction (RFC)	49	49	14-Sep-18		201	——
■ W1.43.1470	RW1.43 - Design/Drawings Revisions	10	10	14-Sep-18	27-Sep-18	201	
■ W1.43.1490	RW1.43 - Update Special Provisions	5	5	21-Sep-18	27-Sep-18	201	
W1.43.1500	RW1.43 - RFC Documents	3	3	28-Sep-18	02-Oct-18	201	
W1.43.1510	RW1.43 - QC / CJV / Interdiscipline	5	5	03-Oct-18	09-Oct-18	201	———————————————————————————————————————
W1.43.1540	RW1.43 - Finalize RFC Package	5	5	10-Oct-18	16-Oct-18	201	— · · · · · · · · · · · · · · · · · ·
W1.43.1550	RW1.43 - Release for Construction (RFC) Submittal to C		0		16-Oct-18	201	— <mark> </mark>
W1.43.1560	RW1.43 - CJV Document Processing	5	5	17-Oct-18	23-Oct-18	201	
■ W1.43.1570	RW1.43 - Release for Construction (RFC) Submittal to C	CDOT 0	0		23-Oct-18	201	01
- W4 40 4500	DW4 40 ODOT Dwisse DEO	45	45	04.0-1.40	40 N 40	004	
W1.43.1580	RW1.43 - CDOT Review - RFC	15	15	24-Oct-18	13-Nov-18	201	
₩1.43.1590 ₩1.43.1600	RW1.43 - Comment Resolution Meeting	1 0	0	14-Nov-18	14-Nov-18	201 201	———————————————————————————————————————
	RW1.43 - Acceptance RW1.43 - Final			15 Nov. 10	14-Nov-18		— <mark> </mark>
W1.43.1610 W1.43.1620	RW1.43 - Final RW1.43 - RFC Documents to Field	5	5	15-Nov-18	21-Nov-18	201	
			141	04-May-18	21-Nov-18	201	
RW1.44 - Eastbound		141 40	40		21-Nov-18 29-Jun-18	211	
W1.44- Eastbour	nd I-70 to Colorado - Structural Concept Reports / Plans RW1.44 - Structural Concept Reports / Plans	40	40	04-May-18	29-Jun-18	211	== : : : : : : : : : : : : : : : : : :
W1.44.1020 W1.44.1000	RW1.44 - Structural Concept Reports / Plans	5	5	04-May-18	10-May-18	178	——
W1.44.1000 W1.44.1010	RW1.44 - Conceptual Design / Layout	3	3	04-May-18	08-May-18	178	
W1.44.1010 W1.44.1030	RW1.44 - Conceptual Design / Layout	2	2	04-May-18	08-May-18	173	
W1.44.1030 W1.44.1040	RW1.44 - Roadway Alignment / Frome	5	5	07-May-18	15-May-18	173	—II : : : : : : : : : : : : : : : : : :
W1.44.1040 W1.44.1050	RW1.44 - Concept Report	5	5	09-May-18	15-May-18	173	———————————————————————————————————————
W1.44.1060	RW1.44 - Concept Neport	2	2	16-May-18	17-May-18	173	— <mark> </mark>
W1.44.1000 W1.44.1070	RW1.44 - QC / CJV / Interdiscipline	5	5	18-May-18	24-May-18	211	
W1.44.1100	RW1.44 - Go / Go / Interdiscipline RW1.44 - Finalize Structural Concept Reports / Plans	5	5	25-May-18	01-Jun-18	211	
W1.44.1100 W1.44.1110	RW1.44 - Submit Structural Concept Reports and Plans		0	23-iviay-10	01-Jun-18	211	—
W1.44.1110	11W 1.44 - Submit Structural Concept Heports and Flans	0	0		01-0011-10	211	The state of the s
W1.44.1140	RW1.44 - CJV Document Processing	5	5	04-Jun-18	08-Jun-18	211	11 I RW1.44 - CJV Document Processing
W1.44.1170	RW1.44 - Submit Structural Concept Reports and Plans		0		08-Jun-18	211	— : : : : : : : : : : : : : : : : : :
■ W1.44.1180	RW1.44 - CDOT Review	15	15	11-Jun-18	29-Jun-18	211	11 B RW1.44 - CDOT: Review
W1.44.1240	RW1.44 - Comment Resolution Meeting (Optional)	1	1	29-Jun-18	29-Jun-18	211	11 RW1.44 - Comment Resolution Meeting (Optional)
RW1.44 - Eastbour	nd I-70 to Colorado - Preliminary (30% Level) Plan Package	35	35	11-May-18	29-Jun-18	201	71
W1.44.1210	RW1.44 - 30% Design	35	35	11-May-18	29-Jun-18	201	01
W1.44.1220	RW1.44 - Preliminary 30% Plan Package	5	5	11-May-18	17-May-18	173	73 II. RW:1:44 - Pretiminary 30%; Ptan; Package
■ W1.44.1270	RW1.44 - QC / CJV / Interdiscipline	5	5	18-May-18	24-May-18	173	73 II. RW1:44- QC /:CJV / Inter/alscipline
W1.44.1280	RW1.44 - Finalize	5	5	25-May-18	01-Jun-18	173	73 I RW1.44 - Finalize
W1.44.1290	RW1.44 - Preliminary (30% Level)Plan Package Submit	tal 0	0		01-Jun-18	173	73 ♦ RW1.44 - Preliminary (30% Level) Plan Package Submittal
W1.44.1300	RW1.44 - CJV Document Processing	5	5	04-Jun-18	08-Jun-18	173	73 P.W1.44 - ÇJV: Document Processing
W1.44.1310	RW1.44 - Submit Preliminary (30% Level)Plan Package	to CDOT 0	0		08-Jun-18	173	73 ♣ RW1.44 - Submit Preliminary (30% Leviel) Plan Papkage to CDOT:
W1.44.1320	RW1.44 - CDOT Review - 30%	15	15	11-Jun-18	29-Jun-18	201	01 DL:RW1:44:- CDOT:Review : 30%
W1.44.1350	RW1.44 - Comment Resolution Meeting (Optional)	1	1	29-Jun-18	29-Jun-18	201	01 t RW1:44 - Comment Resolution Meeting (Optional):
RW1.44 - Eastbour	nd I-70 to Colorado - Final (100% Level) Plan Package	57	57	02-Jul-18		201	== ・・・・・・・・・・・・・・・・・・・・・・・・・・・・・・・・・・
■ W1.44.1120	RW1.44 - 100% Design	57	57	02-Jul-18	20-Sep-18	201	
<u></u> W1.44.1130	RW1.44 - Prepare 100% Design	10	10	02-Jul-18	16-Jul-18	201	—
<u></u> W1.44.1150	RW1.44 - Final Geotechnical Report	5	5	02-Jul-18	09-Jul-18	201	• • • • • • • • • • • • • • • • • • •
W1.44.1160	RW1.44 - Roadway Geometry Check	3	3	02-Jul-18	05-Jul-18	201	——
<u></u> W1.44.1190	RW1.44 - Internal 60% Design Package	0	0		16-Jul-18	201	
<u></u> W1.44.1200	RW1.44 - Independent Design Check	5	5	17-Jul-18	23-Jul-18	201	
<u></u> W1.44.1230	RW1.44 - Comment Resolution Meeting	1	1	24-Jul-18	24-Jul-18	201	
W1.44.1330	RW1.44 - Drawing Revisions (CADD)	3	3	27-Jul-18	31-Jul-18	201	
■ W1.44.1340	RW1.44 - Design Revisions	3	3	27-Jul-18	31-Jul-18	201	01 RW1.44;-Design Revisions
Democialization Level of Effect	Demaining Work						
Remaining Level of Effort	Remaining Work	CF	NTR	AL 70			Central 70
Actual Level of Effort	Critical Remaining Work						
Actual Work ◆	◆ Milestone		Page 116 (Front Range
		TAS	rv iiiter: All	Activities			Mobility Group





ctivity ID		Activity Name	Orgl Dur	Rem Dur	Start	Finish	Total Float 201	2017 2018 2019 2020 2021 2022 2023 2024
	W1.44.1360	RW1.44 - Special Provisions	2	2	30-Jul-18	31-Jul-18	201	I:RW1.44:-Special Provisions
	■ W1.44.1370	RW1.44 - 100% Plan Package	5	5	01-Aug-18	07-Aug-18	201	I : RW1.44 - 100%;Plan Package:
	■ W1.44.1380	RW1.44 - QC / CJV / Interdiscipline	5	5	08-Aug-18	14-Aug-18	201	II RW1.44 - QC / CJV / Intérdisciplirle
	■ W1.44.1410	RW1.44 - Final Design	5	5	15-Aug-18	21-Aug-18	201	II RW1,44 - Final Design
	■ W1.44.1420	RW1.44 - Submit Final (100% Level) Plan Package to CJV	0	0		21-Aug-18	201	♦ RW1;44 - Submit Final (100% Level) Plan Package to CJV
	W1.44.1430	RW1.44 - CJV Document Processing	5	5	22-Aug-18		201	II RW1.44-CJV Document Processing
	W1.44.1440	RW1.44 - Submit Final (100% Level) Plan Package to CDOT	0	0		28-Aug-18	201	♦ RW1.44:-Submit Final (100% Level) Plan Rackage to CDOT
	_	, and a second s		-		3		
	■ W1.44.1450	RW1.44 - CDOT Review - 100%	15	15	29-Aug-18	19-Sep-18	201	☐ RW1:444 - CDOT Review - 100%
	■ W1.44.1480	RW1.44 - Comment Resolution Meeting (Mandatory)	1	1	20-Sep-18	20-Sep-18	201	RW1:44 - Comment Resolution Meeting (Mandatory)
	RW1.44 - Eastbound	I-70 to Colorado - Release for Construction (RFC)	49	49	14-Sep-18	21-Nov-18	201	
	W1.44.1460	RW1.44 - Release for Construction (RFC)	49	49	14-Sep-18		201	RW1,44 - Release for Construction (RFC)
	W1.44.1470	RW1.44 - Design/Drawings Revisions	10	10	14-Sep-18	27-Sep-18	201	RW1:44: Design/Drawings Revisions
	W1.44.1490	RW1.44 - Update Special Provisions	5	5	21-Sep-18	27-Sep-18	201	I RW1:44:- Update Special Provisions
	W1.44.1500	RW1.44 - RFC Documents	3	3	28-Sep-18	02-Oct-18	201	I RW1.44 ∹RFC Documents
	W1.44.1510	RW1.44 - QC / CJV / Interdiscipline	5	5	03-Oct-18	09-Oct-18	201	II RW1.44 - QC / CJV / Interdiscipline
	W1.44.1540	RW1.44 - Finalize RFC Package	5	5	10-Oct-18	16-Oct-18	201	I RW1,44 - Finalize RFC Package
	W1.44.1550	RW1.44 - Release for Construction (RFC) Submittal to CJV	0	0	10-001-10	16-Oct-18	201	♦ RW:1:44 - Release for Construction (RFC);Submittal to:CJV
			5	5	17-Oct-18			RW1.44 - CJV Document Processing
	W1.44.1560	RW1.44 - CJV Document Processing			17-001-18	23-Oct-18	201	
	■ W1.44.1570	RW1.44 - Release for Construction (RFC) Submittal to CDOT	0	0		23-Oct-18	201	◆ RW1.44 - Release for Construction (RFC) Submittal to CDOT
	= W4 44 1500	RW1.44 - CDOT Review - RFC		4.5	04.0 - 10	10 Nov. 10	001	
	W1.44.1580		15	15	24-Oct-18	13-Nov-18	201	RW1.44 - CDOT Review - RFC
	W1.44.1590	RW1.44 - Comment Resolution Meeting	1	1	14-Nov-18	14-Nov-18	201	I RW1.44 - Comment Resolution Meeting
	W1.44.1600	RW1.44 - Acceptance	0	0		14-Nov-18	201	♠ RW1.44 - Acceptance
	W1.44.1610	RW1.44 - Final	5	5	15-Nov-18	21-Nov-18	201	II. RW1,44+ Final
	W1.44.1620	RW1.44 - RFC Documents to Field	0	0		21-Nov-18	201	★ RW1.44+ RFC Documents to Field
	RW1.44A - Eastbound I-		141	141	04-May-18		201	
	RW1.44A - Eastbound	d I-70 to Colorado - Structural Concept Reports / Plans	40	40		29-Jun-18	211	
	W1.44A.1020	RW1.44A - Structural Concept Reports / Plans	40	40	04-May-18	29-Jun-18	211	RW1.44A- Structural Concept Reports / Plans
	W 1.44A.1000	RW1.44A - Preliminary Geotechnical Report	5	5	04-May-18	10-May-18	178	1 RW1.44A - Preliminary Geotechnical Report
	W 1.44A.1010	RW1.44A - Conceptual Design / Layout	3	3	04-May-18	08-May-18	173	1 RW1.44A- Conceptual Design / Layout
	■ W1.44A.1030	RW1.44A - Roadway Alignment / Profile	2	2	07-May-18	08-May-18	173	II RW1.44A- Roadway Alighment / Profile
	■ W1.44A.1040	RW1.44A - Concept Plans	5	5	09-May-18	15-May-18	173	II RWii 44A - Concept Plans
	■ W1.44A.1050	RW1.44A - Concept Report	5	5	09-May-18	15-May-18	173	II RW1.44A - Concept Report
	W1.44A.1060	RW1.44A - Prepare Concept Package	2	2	16-May-18	17-May-18	173	I: RW1:44A - Prepare Concept Package
	W1.44A.1070	RW1.44A - QC / CJV / Interdiscipline	5	5	18-May-18	24-May-18	211	II: RW1:44A+ QC:/ CJV / Interdiscipline
	W1.44A.1100	RW1.44A - Finalize Structural Concept Reports / Plans	5	5	25-May-18	01-Jun-18	211	RW1.44A- Finalize Structural Concept Reports / Plans
	W1.44A.1110	RW1.44A - Submit Structural Concept Reports and Plans to CJV	0	0	20 May 10	01-Jun-18	211	♦ RW1.44A- Submit Structural Concept Reports and Plans to CJV
	W1.447.1110	11441.4471 Cubinit Ciractural Concept Reports and Figure 1000		U		01 0011 10	2	¥ 1777 Spanit Carpaga a Sonospa 1554 Carpa Sono
	W1.44A.1140	RW1.44A - CJV Document Processing	5	5	04-Jun-18	08-Jun-18	211	II RW1.44A - CJV Document Processing
	W1.44A.1170	RW1.44A - Submit Structural Concept Reports and Plans to CDOT	0	0	01001110	08-Jun-18	211	♦ RW1.44A - Submit Structural Goncept Reports and Plans to CDOT
	W1.44A.1170	11W 1.44A - Gubillit Gil dotal al Golicept Tieports and Flans to GBO 1		U		00-0011-10	211	The 1.44 Contint disastinal deliver interprise and 1 tales to 400
	■ W1.44A.1180	RW1.44A - CDOT Review	15	15	11-Jun-18	29-Jun-18	211	□ RW1,44A - CDOT Review
	W1.44A.1240	RW1.44A - Comment Resolution Meeting (Optional)	10	1	29-Jun-18	29-Jun-18	211	I RW1,44A - Comment Resolution Meeting (Optional)
		d I-70 to Colorado - Preliminary (30% Level) Plan Package	35	35		29-Jun-18	201	(AW 1.444 - Comment nesonation Meeting (Optional)
		RW1.44A - 30% Design						Day (An page December
	W1.44A.1210	9	35	35	11-May-18	29-Jun-18	201	RW1,44A - 30% Desigh
	W1.44A.1220	RW1.44A - Preliminary 30% Plan Package	5	5	11-May-18	17-May-18	173	
	W1.44A.1270	RW1.44A - QC / CJV / Interdiscipline	5	5	18-May-18	24-May-18	173	II RW1,44A - QC / CJV / Interdiscipline
	W1.44A.1280	RW1.44A - Finalize	5	5	25-May-18	01-Jun-18	173	I RW1.44A- Finalize
	W1.44A.1290	RW1.44A - Preliminary (30% Level)Plan Package Submittal	0	0		01-Jun-18	173	♦ RW1.44A- Preliminary (30% Level) Plan Package Sübmittal
	W1.44A.1300	RW1.44A - CJV Document Processing	5	5	04-Jun-18	08-Jun-18	173	RW1.44A-CJV DocumentiProcessing
	W 1.44A.1310	RW1.44A - Submit Preliminary (30% Level) Plan Package to CDOT	0	0		08-Jun-18	173	♦ RW1.44A-Submit Preliminary (30% Level)Plan Package to CDOT
								<u> </u>
	W1.44A.1320	RW1.44A - CDOT Review - 30%	15	15	11-Jun-18	29-Jun-18	201	□ RW1,44A CDOT Review 30%
	W1.44A.1350	RW1.44A - Comment Resolution Meeting (Optional)	1	1	29-Jun-18	29-Jun-18	201	f. RW1.44A - Comment Résolution Meeting (Фрtional)
	RW1.44A - Eastbound	d I-70 to Colorado - Final (100% Level) Plan Package	57	57	02-Jul-18	20-Sep-18	201	(
	W1.44A.1120	RW1.44A - 100% Design	57	57	02-Jul-18	20-Sep-18	201	RW1:44A-100%;Design
	W1.44A.1130	RW1.44A - Prepare 100% Design	10	10	02-Jul-18	16-Jul-18	201	□ RW1.44A - Prépare 100% Design
	■ W1.44A.1150	RW1.44A - Final Geotechnical Report	5	5	02-Jul-18	09-Jul-18	201	II RW1.44A - Final Geotechnical Report
	W1.44A.1160	RW1.44A - Roadway Geometry Check	3	3	02-Jul-18	05-Jul-18	201	I_RW1.44A- Roadway Geometry Check
	W1.44A.1190	RW1.44A - Internal 60% Design Package	0	0		16-Jul-18	201	♠ RW1.44A - Internal 60% Design Package
	W1.44A.1200	RW1.44A - Independent Design Check	5	5	17-Jul-18	23-Jul-18	201	
					527 10			
Rem	naining Level of Effort	Remaining Work	^	ITC	A 1			(500)
	<u> </u>		CEN	IIR/	AL 70			Ĉ ♥ Central 70
	ual Level of Effort	Critical Remaining Work		 age 117 c				Front Range
Actu	ual Work ◆ •	◆ Milestone			Activities			Mobility Group
			IASN	mici. All	ACUVILIES.			





Activity ID		Activity Name	Orgl Dur	Rem Dur	Start	Finish	Total	2017 2018 2019 2020 2021 2022 2023 2024
							Float 201	2017 2018 2019 2020 2021 2022 2023 2024 2017 2018 2019 2020 2021 2022 2023 2024 2023 2024 2025 2025 2025 2025 2025 2025 2025
	■ W1.44A.1230	RW1.44A - Comment Resolution Meeting	1	1	24-Jul-18	24-Jul-18	201	I. RW1:44A - Comment Resolution Meeting
	W1.44A.1330	RW1.44A - Drawing Revisions (CADD)	3	3	27-Jul-18	31-Jul-18	201	I :RW1.44A: Drawing Revisions (CADD)
	W1.44A.1340	RW1.44A - Design Revisions	3	3	27-Jul-18	31-Jul-18	201	RW1.44A- Design Revisions
	■ W1.44A.1360	RW1.44A - Special Provisions	2	2	30-Jul-18	31-Jul-18	201	RW1.44A- Special Provisions
	■ W1.44A.1370	RW1.44A - 100% Plan Package	5	5	01-Aug-18	07-Aug-18	201	II RW1.44A-100% Plan Package
	■ W1.44A.1380	RW1.44A - QC / CJV / Interdiscipline	5	5	08-Aug-18	14-Aug-18	201	II RW1.44A - QC / CJV / Interdiscipline
	■ W1.44A.1410	RW1.44A - Final Design	5	5	15-Aug-18	21-Aug-18	201	II RW:1.44A+ Final Design
	■ W1.44A.1420	RW1.44A - Submit Final (100% Level) Plan Package to CJV	0	0		21-Aug-18	201	♦ RW1.44A+ Submit Final (100% Level) Plan Package to CJV
	W1.44A.1430	RW1.44A - CJV Document Processing	5	5	22-Aug-18	28-Aug-18	201	II RW1:44A- CJV Document Processing
	■ W1.44A.1440	RW1.44A - Submit Final (100% Level) Plan Package to CDOT	0	0		28-Aug-18	201	♦ RW1:44A- Submit Final (100% Level) Plan Package to CDOT
	W 1.44A.1450	RW1.44A - CDOT Review - 100%	15	15	29-Aug-18	19-Sep-18	201	☐ RW;1;44A- CDOT Review;100%
	W1.44A.1480	RW1.44A - Comment Resolution Meeting (Mandatory)	1	1	20-Sep-18	-	201	II. RW:1,44A - Comment Resolution Meeting (Mandatory)
		I-70 to Colorado - Release for Construction (RFC)	49	49	14-Sep-18		201	
	W1.44A.1460	RW1.44A - Release for Construction (RFC)	49	49		21-Nov-18	201	RW1.44A+ Release for Construction (RFC)
	W1.44A.1470	RW1.44A - Design/Drawings Revisions	10	10	14-Sep-18	27-Sep-18	201	I RW1:44A- Design/Drawings Revisions
	W1.44A.1490	RW1.44A - Update Special Provisions	5	5	21-Sep-18	27-Sep-18	201	I RW1:44A - Update Special Provisions
	W1.44A.1500	RW1.44A - RFC Documents	3	3	28-Sep-18	02-Oct-18	201	0 RW1.44A- RFC Documents
	W1.44A.1510	RW1.44A - QC / CJV / Interdiscipline	5	5	03-Oct-18	09-Oct-18	201	1 RW1.44A - QC /:CJV / Interdiscipline
	W1.44A.1540	RW1.44A - Finalize RFC Package	5	5	10-Oct-18	16-Oct-18	201	III RW1.44A - Finalize RFC Package
	W1.44A.1550	RW1.44A - Release for Construction (RFC) Submittal to CJV	0	0		16-Oct-18	201	Telease for Construction (RFC) Submittal to CJV
	■ W1.44A.1560	RW1.44A - CJV Document Processing	5	5	17-Oct-18	23-Oct-18	201	I RW1.44A+ CJV Document Processing
	W 1.44A.1570	RW1.44A - Release for Construction (RFC) Submittal to CDOT	0	0		23-Oct-18	201	(RFC) Submittal to;CDOT:
	■ W1.44A.1580	RW1.44A - CDOT Review - RFC	15	15	24-Oct-18	13-Nov-18	201	🗓 RW1.44A - CDOT Review:- RFC
	W1.44A.1590	RW1.44A - Comment Resolution Meeting	1	1	14-Nov-18	14-Nov-18	201	II. RW1:44A - Comment Resolution Meeting
	W1.44A.1600	RW1.44A - Acceptance	0	0	141404 10	14-Nov-18	201	RW1:44A - Acceptance
	W1.44A.1610	RW1.44A - Final	5	5	15-Nov-18	21-Nov-18	201	RW1,44A+ Final
	W1.44A.1620	RW1.44A - RFC Documents to Field	0	0	10110110	21-Nov-18	201	➤ RW1.44A- RFC Documents to Field
) West of Colorado (Soil Nail)	141	141	04-May-18	21-Nov-18	201	
		t of Colorado (Soil Nail) - Structural Concept Reports / Plans	40	40	•	29-Jun-18	211	
	W1.45.1020	RW1.45 - Structural Concept Reports / Plans	40	40	04-May-18	29-Jun-18	211	RW1.45:- Structural Concept Reports / Plans:
	W1.45.1000	RW1.45 - Preliminary Geotechnical Report	5	5	04-May-18	10-May-18	178	1 RW1.45 - Preliminary Geotechnical Report
	■ W1.45.1010	RW1.45 - Conceptual Design / Layout	3	3	04-May-18	08-May-18	173	I RW1.45 - Gonceptual Design / Layout
	■ W1.45.1030	RW1.45 - Roadway Alignment / Profile	2	2	07-May-18	08-May-18	173	RW1.45 - Roadway/Alignment / Profile
	■ W1.45.1040	RW1.45 - Concept Plans	5	5	09-May-18	15-May-18	173	II. RW1.45 - Concept Plans
	■ W1.45.1050	RW1.45 - Concept Report	5	5	09-May-18	15-May-18	173	III. RW:1.45 + Concept Report
	■ W1.45.1060	RW1.45 - Prepare Concept Package	2	2	16-May-18	17-May-18	173	II: RW:1:45 - Preparé Coricépt Package:
	■ W1.45.1070	RW1.45 - QC / CJV / Interdiscipline	5	5	18-May-18	24-May-18	211	II RW1.45- QC / CJV / Interdiscipline
	■ W1.45.1100	RW1.45 - Finalize Structural Concept Reports / Plans	5	5	25-May-18	01-Jun-18	211	
	W1.45.1110	RW1.45 - Submit Structural Concept Reports and Plans to CJV	0	0		01-Jun-18	211	◆ RW1.45 - Submit Structural Concept Reports and Plans to CJV
	■ W1.45.1140	RW1.45 - CJV Document Processing	5	5	04-Jun-18	08-Jun-18	211	□ RW1.45 - CJV:Dopument Processing
	W1.45.1170	RW1.45 - Submit Structural Concept Reports and Plans to CDOT	0	0	0.00	08-Jun-18	211	♦ RW1.45 - Submit Structural Concept Réports and Plans to CDOT
	■ W1.45.1180	RW1.45 - CDOT Review	15	15	11-Jun-18	29-Jun-18	211	☐ RW1.45:-CDOT Review
	W1.45.1240	RW1.45 - Comment Resolution Meeting (Optional)	1	1	29-Jun-18	29-Jun-18	211	I RW1.45- Comment Resolution Meeting (Optional)
		of Colorado (Soil Nail) - Preliminary (30% Level) Plan Package	35	35		29-Jun-18	201	
	W1.45.1210	RW1.45 - 30% Design	35	35	11-May-18	29-Jun-18	201	RW1.45 - 30% Design
	W1.45.1220	RW1.45 - Preliminary 30% Plan Package	5	5	11-May-18	17-May-18	173	II RW1:45 - Preliminary 30% Plan Package
	■ W1.45.1270	RW1.45 - QC / CJV / Interdiscipline	5	5	18-May-18	24-May-18	173	I: RW1.45 QC:/:CJV / Interdiscipline
	W1.45.1280	RW1.45 - Finalize	5	5	25-May-18	01-Jun-18	173	0 RW1.45 - Finalize
	W1.45.1290	RW1.45 - Preliminary (30% Level)Plan Package Submittal	0	0		01-Jun-18	173	♦ RW1.45 - Preliminary (30% Level) Plan Package Submittal
	W1.45.1300	RW1.45 - CJV Document Processing	5	5	04-Jun-18	08-Jun-18	173	II RW1.45 - CJV Document Processing
	W1.45.1310	RW1.45 - Submit Preliminary (30% Level) Plan Package to CDOT	0	0		08-Jun-18	173	♦ RW1.45 - Submit Preliminary (30% Level) Plan; Package to CDOT:
		., (1., saags 12.5.5.1		-				
	■ W1.45.1320	RW1.45 - CDOT Review - 30%	15	15	11-Jun-18	29-Jun-18	201	© RW1.45:- CDOT Review - 30%
	W1.45.1350	RW1.45 - Comment Resolution Meeting (Optional)	1	1	29-Jun-18	29-Jun-18	201	I. RW1.45:- Comment Resolution Meeting (Optional)
	RW1.45 - WB I-70 West	of Colorado (Soil Nail) - Final (100% Level) Plan Package	57	57	02-Jul-18	20-Sep-18	201	
	■ W1.45.1120	RW1.45 - 100% Design	57	57	02-Jul-18	20-Sep-18	201	RW1:45 - 100% Design
	W 1.45.1130	RW1.45 - Prepare 100% Design	10	10	02-Jul-18	16-Jul-18	201	□ RW1.45 - Prepare 100% Design
Remainin	g Level of Effort	Remaining Work	CEN	ITD/	AL 70			Ĉ ♥ Central 70
Actual Le	vel of Effort	Critical Remaining Work	CLIV	1/-	7L / U			John John John John John John John John

Actual Level of Effort Actual Work

Critical Remaining Work Milestone

Page 118 of 399 TASK filter: All Activities



	RW1.45 - Final Geotechnical Report RW1.45 - Roadway Geometry Check RW1.45 - Internal 60% Design Package RW1.45 - Independent Design Check RW1.45 - Comment Resolution Meeting RW1.45 - Drawing Revisions (CADD) RW1.45 - Design Revisions RW1.45 - Special Provisions RW1.45 - Special Provisions RW1.45 - 100% Plan Package RW1.45 - GC / CJV / Interdiscipline RW1.45 - Final Design RW1.45 - Submit Final (100% Level) Plan Package to CJV RW1.45 - Submit Final (100% Level) Plan Package to CDOT RW1.45 - Submit Final (100% Level) Plan Package to CDOT RW1.45 - Submit Final (100% Level) Plan Package to CDOT RW1.45 - CDOT Review - 100% RW1.45 - Comment Resolution Meeting (Mandatory) Colorado (Soil Nail) - Release for Construction (RFC) RW1.45 - Design/Drawings Revisions RW1.45 - Design/Drawings Revisions RW1.45 - RFC Documents RW1.45 - RFC Documents RW1.45 - Release for Construction (RFC) Submittal to CJV RW1.45 - Release for Construction (RFC) Submittal to CDOT RW1.45 - Release for Construction (RFC) Submittal to CDOT	5 3 0 5 1 3 3 2 5 5 5 0 5 0 15 1 49 49 10 5 3 5 5 0	5 3 0 5 1 1 3 3 2 5 5 5 0 5 0 15 1 49 49 10 5 5 5 0 5 0 5 0 0 5 0 0 0 0 0 0 0 0	02-Jul-18 02-Jul-18 17-Jul-18 24-Jul-18 27-Jul-18 27-Jul-18 30-Jul-18 01-Aug-18 08-Aug-18 15-Aug-18 22-Aug-18 22-Aug-18 29-Aug-18 20-Sep-18 14-Sep-18 14-Sep-18 21-Sep-18 28-Sep-18 03-Oct-18	21-Nov-18	201 201 201 201 201 201 201 201 201 201	J. J. J. J. J. J. J. J.								
W1.45.1190 W1.45.1200 W1.45.1230 W1.45.1330 W1.45.1340 W1.45.1360 W1.45.1370 W1.45.1380 W1.45.1410 W1.45.1420 W1.45.1420 W1.45.1440 W1.45.1440 W1.45.1450 W1.45.1460 W1.45.1460 W1.45.1490 W1.45.1510 W1.45.1550 W1.45.1550 W1.45.1550 W1.45.1550 W1.45.1550 W1.45.1570 W1.45.1590 W1.45.1590	RW1.45 - Internal 60% Design Package RW1.45 - Independent Design Check RW1.45 - Comment Resolution Meeting RW1.45 - Drawing Revisions (CADD) RW1.45 - Design Revisions RW1.45 - Special Provisions RW1.45 - 100% Plan Package RW1.45 - QC / CJV / Interdiscipline RW1.45 - Final Design RW1.45 - Submit Final (100% Level) Plan Package to CJV RW1.45 - CJV Document Processing RW1.45 - Submit Final (100% Level) Plan Package to CDOT RW1.45 - CDOT Review - 100% RW1.45 - Comment Resolution Meeting (Mandatory) Colorado (Soil Nail) - Release for Construction (RFC) RW1.45 - Design/Drawings Revisions RW1.45 - Design/Drawings Revisions RW1.45 - Release for Construction (RFC) RW1.45 - Release for Construction (RFC) RW1.45 - Release for Construction (RFC) RW1.45 - Release for Construction (RFC) RW1.45 - Release for Construction (RFC) RW1.45 - Release for Construction (RFC) Submittal to CJV RW1.45 - Release for Construction (RFC) Submittal to CDOT	0 5 1 3 3 2 5 5 5 0 5 0 15 1 49 49 10 5 3 5 5	0 5 1 3 3 2 5 5 5 0 5 0 15 1 49 49 10 5 3 5 5	17-Jul-18 24-Jul-18 27-Jul-18 27-Jul-18 30-Jul-18 01-Aug-18 08-Aug-18 15-Aug-18 22-Aug-18 22-Aug-18 20-Sep-18 14-Sep-18 14-Sep-18 21-Sep-18 28-Sep-18 03-Oct-18	16-Jul-18 23-Jul-18 24-Jul-18 31-Jul-18 31-Jul-18 31-Jul-18 07-Aug-18 14-Aug-18 21-Aug-18 28-Aug-18 28-Aug-18 29-Sep-18 21-Nov-18 27-Sep-18 27-Sep-18 02-Oct-18	201 201 201 201 201 201 201 201	 RW1:45 - Internat 60%: Design Package IF RW1:45 - Independent Design Check IFW1:45 - Comment Resolution: Meeting IFW1:45 - Design Revisions (CADD) IFW1:45 - Design Revisions IFW1:45 - Special Provisions IFW1:45 - 100%: Plan Package IFW1:45 - QC / QJV//Interdiscipline IFW1:45 - Final Design RW1:45 - Submitt Final (100% Level): Plan: Package to CJV IFW1:45 - Submitt Final (100% Level): Plan: Package to CDOT IFW1:45 - Submitt Final (100% Level): Plan Package to CDOT IFW1:45 - CDOT Review - 100%: IFW1:45 - CDOT Review - 100%: IFW1:45 - Comment Resolution Meeting (Mandatory): RW1:45 - Design/Drawings Revisions IFW1:45 - Design/Drawings Revisions IFW1:45 - Update Special Provisions 								
W1.45.1200 W1.45.1230 W1.45.1330 W1.45.1340 W1.45.1360 W1.45.1370 W1.45.1380 W1.45.1410 W1.45.1420 W1.45.1420 W1.45.1440 W1.45.1440 W1.45.1460 W1.45.1460 W1.45.1490 W1.45.1500 W1.45.1500 W1.45.1500 W1.45.1550 W1.45.1550 W1.45.1550 W1.45.1570 W1.45.1580 W1.45.1580 W1.45.1580	RW1.45 - Independent Design Check RW1.45 - Comment Resolution Meeting RW1.45 - Drawing Revisions (CADD) RW1.45 - Design Revisions RW1.45 - Special Provisions RW1.45 - 100% Plan Package RW1.45 - QC / CJV / Interdiscipline RW1.45 - Final Design RW1.45 - Submit Final (100% Level) Plan Package to CJV RW1.45 - CJV Document Processing RW1.45 - Submit Final (100% Level) Plan Package to CDOT RW1.45 - CDOT Review - 100% RW1.45 - COmment Resolution Meeting (Mandatory) Colorado (Soil Nail) - Release for Construction (RFC) RW1.45 - Design/Drawings Revisions RW1.45 - Update Special Provisions RW1.45 - RFC Documents RW1.45 - Release for Construction (RFC) SW1.45 - Finalize RFC Package RW1.45 - Release for Construction (RFC) Submittal to CJV RW1.45 - Release for Construction (RFC) Submittal to CDOT	5 1 3 3 2 5 5 5 0 5 0 15 1 49 49 10 5 3 5 5	5 1 3 3 2 5 5 5 0 5 0 15 1 49 49 10 5 3 5 5	24-Jul-18 27-Jul-18 27-Jul-18 30-Jul-18 01-Aug-18 08-Aug-18 15-Aug-18 22-Aug-18 29-Aug-18 20-Sep-18 14-Sep-18 14-Sep-18 21-Sep-18 28-Sep-18 03-Oct-18	23-Jul-18 24-Jul-18 31-Jul-18 31-Jul-18 31-Jul-18 07-Aug-18 14-Aug-18 21-Aug-18 21-Aug-18 28-Aug-18 29-Aug-18 21-Nov-18 21-Nov-18 27-Sep-18 27-Sep-18 02-Oct-18	201 201 201 201 201 201 201 201	RW1.45 - Independent Design Check RW1.45 - Comment Resolution Meeting RW1.45 - Drawing Revisions (CADD) RW1.45 - Design Revisions (CADD) RW1.45 - Design Revisions RW1.45 - Special Provisions RW1.45 - 100% Plan Package RW1.45 - 100% Plan Package RW1.45 - Final Design RW1.45 - Final Design RW1.45 - Submit Final (100% Level) Plan Package to CJV RW1.45 - CJV Document Processing RW1.45 - Submit Final (100% Level) Plan Package to CDOT RW1.45 - Submit Final (100% Level) Plan Package to CDOT RW1.45 - CDOT Review - 100% RW1.45 - CDOT Review - 100% RW1.45 - Domment Resolution Meeting (Mandatory) RW1.45 - Design/Drawings Revisions RW1.45 - Design/Drawings Revisions RW1.45 - Update Special Provisions								
W1.45.1230 W1.45.1330 W1.45.1340 W1.45.1360 W1.45.1370 W1.45.1380 W1.45.1410 W1.45.1420 W1.45.1420 W1.45.1440 W1.45.1440 W1.45.1440 W1.45.1460 W1.45.1460 W1.45.1470 W1.45.1490 W1.45.1510 W1.45.1550 W1.45.1550 W1.45.1550 W1.45.1550 W1.45.1570 W1.45.1590	RW1.45 - Comment Resolution Meeting RW1.45 - Drawing Revisions (CADD) RW1.45 - Design Revisions RW1.45 - Special Provisions RW1.45 - Special Provisions RW1.45 - 100% Plan Package RW1.45 - QC / CJV / Interdiscipline RW1.45 - Final Design RW1.45 - Submit Final (100% Level) Plan Package to CJV RW1.45 - CJV Document Processing RW1.45 - Submit Final (100% Level) Plan Package to CDOT RW1.45 - Submit Final (100% Level) Plan Package to CDOT RW1.45 - CDOT Review - 100% RW1.45 - Comment Resolution Meeting (Mandatory) Colorado (Soil Nail) - Release for Construction (RFC) RW1.45 - Release for Construction (RFC) RW1.45 - Design/Drawings Revisions RW1.45 - Update Special Provisions RW1.45 - RFC Documents RW1.45 - Release for Construction (RFC) Submittal to CJV RW1.45 - Release for Construction (RFC) Submittal to CDOT	1 3 3 2 5 5 5 0 5 0 15 1 49 49 10 5 3 5 5	1 3 3 2 5 5 5 0 5 0 15 1 49 49 10 5 3 5 5	24-Jul-18 27-Jul-18 27-Jul-18 30-Jul-18 01-Aug-18 08-Aug-18 15-Aug-18 22-Aug-18 29-Aug-18 20-Sep-18 14-Sep-18 14-Sep-18 21-Sep-18 28-Sep-18 03-Oct-18	24-Jul-18 31-Jul-18 31-Jul-18 31-Jul-18 31-Jul-18 07-Aug-18 14-Aug-18 21-Aug-18 21-Aug-18 28-Aug-18 28-Aug-18 29-Sep-18 21-Nov-18 27-Sep-18 27-Sep-18 02-Oct-18 09-Oct-18	201 201 201 201 201 201 201 201	I RW1.45 - Comment Resolution: Meeting: I RW1.45 - Design Revisions (CADD): I RW1.45 - Design Revisions: RW1.45 - Special Provisions I RW1.45 - 100% Plan Package: I RW1.45 - QC / CJV / Interdiscipline: I RW1.45 - Final Design: RW1.45 - Submit: Final: (100% Level): Plan Package to CJV I RW1.45 - CJV Document Processing RW1.45 - Submit Final: (100% Level): Plan Package to CJV I RW1.45 - CDV Review - 100% RW1.45 - CDOT Review - 100% I RW1.45 - CDOT Review - 100% I RW1.45 - Comment Resolution Meeting (Mandatory): RW1.45 - Design/Drawings Revisions I RW1.45 - Design/Drawings Revisions								
W1.45.1330 W1.45.1340 W1.45.1360 W1.45.1370 W1.45.1380 W1.45.1410 W1.45.1420 W1.45.1420 W1.45.1440 W1.45.1440 W1.45.1460 W1.45.1460 W1.45.1470 W1.45.1490 W1.45.1510 W1.45.1510 W1.45.1550 W1.45.1550 W1.45.1570 W1.45.1570	RW1.45 - Drawing Revisions (CADD) RW1.45 - Design Revisions RW1.45 - Special Provisions RW1.45 - 100% Plan Package RW1.45 - QC / CJV / Interdiscipline RW1.45 - Final Design RW1.45 - Submit Final (100% Level) Plan Package to CJV RW1.45 - CJV Document Processing RW1.45 - Submit Final (100% Level) Plan Package to CDOT RW1.45 - Submit Final (100% Level) Plan Package to CDOT RW1.45 - CDOT Review - 100% RW1.45 - COMMENT Resolution Meeting (Mandatory) Colorado (Soil Nail) - Release for Construction (RFC) RW1.45 - Release for Construction (RFC) RW1.45 - Design/Drawings Revisions RW1.45 - Update Special Provisions RW1.45 - RFC Documents RW1.45 - RC / CJV / Interdiscipline RW1.45 - Finalize RFC Package RW1.45 - Release for Construction (RFC) Submittal to CJV RW1.45 - Release for Construction (RFC) Submittal to CDOT	3 2 5 5 5 0 5 0 15 1 49 49 10 5 3 5 0	3 2 5 5 5 0 0 5 0 15 1 49 49 10 5 3 5 5	27-Jul-18 27-Jul-18 30-Jul-18 30-Jul-18 01-Aug-18 15-Aug-18 22-Aug-18 22-Aug-18 20-Sep-18 14-Sep-18 14-Sep-18 21-Sep-18 28-Sep-18 03-Oct-18	31-Jul-18 31-Jul-18 31-Jul-18 07-Aug-18 14-Aug-18 21-Aug-18 21-Aug-18 28-Aug-18 28-Aug-18 29-Sep-18 21-Nov-18 21-Nov-18 27-Sep-18 02-Oct-18 09-Oct-18	201 201 201 201 201 201 201 201	RW1.45:- Drawing: Revisions. (CADD): RW1.45:- Design Revisions. RW1.45:- Special Provisions. RW1.45:- Special Provisions. RW1.45:- Special Provisions. RW1.45:- QC / CJV / Interdiscipline. RW1.45:- Final Design. RW1.45:- Final Design. RW1.45:- SubmittFinal (100% Level): Plan Package to CJV RW1.45:- CJV Document Processing. RW1.45:- SubmittFinal (100% Level): Plan Package to CDOT. RW1.45:- SubmittFinal (100% Level): Plan Package to CDOT. RW1.45:- CDOT Review - 100% RW1.45:- CDOT Review - 100% RW1.45:- Design/Drawings Revisions. RW1.45:- Design/Drawings Revisions. RW1.45:- Update Special Provisions.	W1.45.1340 W1.45.1360 W1.45.1370 W1.45.1380 W1.45.1410 W1.45.1420 W1.45.1430 W1.45.1440 W1.45.1440 W1.45.1460 W1.45.1460 W1.45.1490 W1.45.1510 W1.45.1510 W1.45.1550 W1.45.1550 W1.45.1570 W1.45.1570 W1.45.1590	RW1.45 - Design Revisions RW1.45 - Special Provisions RW1.45 - 100% Plan Package RW1.45 - QC / CJV / Interdiscipline RW1.45 - Final Design RW1.45 - Submit Final (100% Level) Plan Package to CJV RW1.45 - CJV Document Processing RW1.45 - Submit Final (100% Level) Plan Package to CDOT RW1.45 - Submit Final (100% Level) Plan Package to CDOT RW1.45 - CDOT Review - 100% RW1.45 - COMERCHARD Resolution Meeting (Mandatory) Colorado (Soil Nail) - Release for Construction (RFC) RW1.45 - Release for Construction (RFC) RW1.45 - Design/Drawings Revisions RW1.45 - Update Special Provisions RW1.45 - RFC Documents RW1.45 - RFC Documents RW1.45 - Finalize RFC Package RW1.45 - Release for Construction (RFC) Submittal to CJV RW1.45 - Release for Construction (RFC) Submittal to CDOT	3 2 5 5 5 0 5 0 15 1 49 49 10 5 3 5 0	3 2 5 5 5 0 0 5 0 15 1 49 49 10 5 3 5 5	27-Jul-18 30-Jul-18 01-Aug-18 08-Aug-18 15-Aug-18 22-Aug-18 29-Aug-18 20-Sep-18 14-Sep-18 14-Sep-18 21-Sep-18 28-Sep-18 03-Oct-18	31-Jul-18 31-Jul-18 07-Aug-18 14-Aug-18 21-Aug-18 21-Aug-18 28-Aug-18 28-Aug-18 19-Sep-18 20-Sep-18 21-Nov-18 27-Sep-18 27-Sep-18 02-Oct-18	201 201 201 201 201 201 201 201 201 201	RW1.45:-Design Revisions RW1.45:-Special Provisions RW1.45:-Special Provisions RW1.45:-100% Plan Package RW1.45:-QC / CJV / Interdiscipline RW1.45:-Final Design RW1.45:-Final Design RW1.45:-Submit Final (100% Level) Plan Package to CJV RW1.45:-CJV Document Processing RW1.45:-Submit Final (100% Level) Plan Package to CDOT RW1.45:-CDOT Review - 100% Evel) Plan Package to CDOT RW1.45:-CDOT Review - 100% RW1.45:-CDOT Review - 100% RW1.45:-Design/Drawings Revisions RW1.45:-Design/Drawings Revisions RW1.45:-Design/Drawings Revisions RW1.45:-Update Special Provisions
W1.45.1360 W1.45.1370 W1.45.1380 W1.45.1410 W1.45.1420 W1.45.1430 W1.45.1440 W1.45.1440 W1.45.1460 W1.45.1460 W1.45.1490 W1.45.1510 W1.45.1510 W1.45.1550 W1.45.1550 W1.45.1550 W1.45.1570 W1.45.1570 W1.45.1590	RW1.45 - Special Provisions RW1.45 - 100% Plan Package RW1.45 - QC / CJV / Interdiscipline RW1.45 - Final Design RW1.45 - Submit Final (100% Level) Plan Package to CJV RW1.45 - CJV Document Processing RW1.45 - Submit Final (100% Level) Plan Package to CDOT RW1.45 - Submit Final (100% Level) Plan Package to CDOT RW1.45 - CDOT Review - 100% RW1.45 - COMMENT Revolution Meeting (Mandatory) Colorado (Soil Nail) - Release for Construction (RFC) RW1.45 - Release for Construction (RFC) RW1.45 - Design/Drawings Revisions RW1.45 - Update Special Provisions RW1.45 - RFC Documents RW1.45 - RC Documents RW1.45 - GC / CJV / Interdiscipline RW1.45 - Finalize RFC Package RW1.45 - Release for Construction (RFC) Submittal to CJV RW1.45 - Release for Construction (RFC) Submittal to CDOT	2 5 5 5 0 5 0 15 1 49 49 10 5 3 5 0	2 5 5 0 0 15 1 49 10 5 3 5 0	30-Jul-18 01-Aug-18 08-Aug-18 15-Aug-18 22-Aug-18 29-Aug-18 20-Sep-18 14-Sep-18 14-Sep-18 21-Sep-18 28-Sep-18 03-Oct-18	31-Jul-18 07-Aug-18 14-Aug-18 21-Aug-18 21-Aug-18 28-Aug-18 28-Aug-18 19-Sep-18 20-Sep-18 21-Nov-18 27-Sep-18 27-Sep-18 02-Oct-18 09-Oct-18	201 201 201 201 201 201 201 201 201 201	RW1.45 - Special Provisions RW1.45 - 100% Plan Package RW1.45 - QC / CJV / Interdiscipline RW1.45 - Final Design: RW1.45 - Submit: Final: (100% Level); Plan: Package to CJV RW1.45 - CJV Document Processing RW1.45 - Submit Final: (100% Level) Plan: Package to CDOT RW1.45 - CDOT Review - 100% RW1.45 - CDOT Review - 100% RW1.45 - Comment Resolution Meeting (Mandatory) RW1.45 - Design/Drawings Revisions RW1.45 - Design/Drawings Revisions RW1.45 - Update Special Provisions								
W1.45.1370 W1.45.1380 W1.45.1410 W1.45.1420 W1.45.1430 W1.45.1440 W1.45.1440 W1.45.1440 W1.45.1460 W1.45.1460 W1.45.1490 W1.45.1510 W1.45.1500 W1.45.1500 W1.45.1550 W1.45.1550 W1.45.1550 W1.45.1590 W1.45.1590	RW1.45 - 100% Plan Package RW1.45 - QC / CJV / Interdiscipline RW1.45 - Final Design RW1.45 - Submit Final (100% Level) Plan Package to CJV RW1.45 - CJV Document Processing RW1.45 - Submit Final (100% Level) Plan Package to CDOT RW1.45 - CDOT Review - 100% RW1.45 - CDOT Review - 100% RW1.45 - Comment Resolution Meeting (Mandatory) Colorado (Soil Nail) - Release for Construction (RFC) RW1.45 - Release for Construction (RFC) RW1.45 - Design/Drawings Revisions RW1.45 - Update Special Provisions RW1.45 - RFC Documents RW1.45 - RFC Documents RW1.45 - Release for Construction (RFC) Submittal to CJV RW1.45 - Release for Construction (RFC) Submittal to CDOT	5 5 0 5 0 15 1 49 49 10 5 3 5 0	5 5 5 0 5 0 15 1 49 49 10 5 3 5 0	01-Aug-18 08-Aug-18 15-Aug-18 22-Aug-18 29-Aug-18 20-Sep-18 14-Sep-18 14-Sep-18 21-Sep-18 28-Sep-18 03-Oct-18	07-Aug-18 14-Aug-18 21-Aug-18 21-Aug-18 28-Aug-18 28-Aug-18 19-Sep-18 20-Sep-18 21-Nov-18 27-Sep-18 27-Sep-18 02-Oct-18 09-Oct-18	201 201 201 201 201 201 201 201 201 201	RW1.45 - 100% Plan Package RW1.45 - QC / CJV / Interdiscipline RW1.45 - Final Design: RW1.45 - Submit Final (100% Level) Plan Package to CJV RW1.45 - CJV Document Processing RW1.45 - Submit Final (100% Level) Plan Package to CDOT RW1.45 - CDOT Review - 100% RW1.45 - CDOT Review - 100% RW1.45 - Comment Resolution Meeting (Mandatory) RW1.45 - Release for Construction (RFC) RW1.45 - Design/Drawings Revisions RW1.45 - Update Special Provisions								
W1.45.1380 W1.45.1410 W1.45.1420 W1.45.1430 W1.45.1440 W1.45.1450 W1.45.1480 W1.45.1460 W1.45.1470 W1.45.1490 W1.45.1510 W1.45.1510 W1.45.1550 W1.45.1550 W1.45.1570 W1.45.1570 W1.45.1590	RW1.45 - QC / CJV / Interdiscipline RW1.45 - Final Design RW1.45 - Submit Final (100% Level) Plan Package to CJV RW1.45 - CJV Document Processing RW1.45 - Submit Final (100% Level) Plan Package to CDOT RW1.45 - CDOT Review - 100% RW1.45 - Comment Resolution Meeting (Mandatory) Colorado (Soil Nail) - Release for Construction (RFC) RW1.45 - Release for Construction (RFC) RW1.45 - Design/Drawings Revisions RW1.45 - Update Special Provisions RW1.45 - RFC Documents RW1.45 - GC / CJV / Interdiscipline RW1.45 - Finalize RFC Package RW1.45 - Release for Construction (RFC) Submittal to CJV RW1.45 - Release for Construction (RFC) Submittal to CDOT	5 5 0 5 0 15 1 49 49 10 5 3 5 5	5 5 0 5 0 15 1 1 49 49 10 5 3 5 0	08-Aug-18 15-Aug-18 22-Aug-18 29-Aug-18 20-Sep-18 14-Sep-18 14-Sep-18 21-Sep-18 28-Sep-18 03-Oct-18	14-Aug-18 21-Aug-18 21-Aug-18 28-Aug-18 28-Aug-18 19-Sep-18 20-Sep-18 21-Nov-18 27-Sep-18 27-Sep-18 02-Oct-18	201 201 201 201 201 201 201 201 201 201	II. RW1.45 - QC / CJV / Interdiscipline: III. RW1.45 - Final Design: RW1.45 - Submit Final (100% Level): Plan Package to CJV II. RW1.45 - CJV Document Processing RW1.45 - Submit Final (100% Level) Plan Package to CDOT RW1.45 - CDOT Review - 100% II. RW1.45 - Comment Resolution Meeting (Mandatory) RW1.45 - Release for Construction (RFC) RW1.45 - Design/Drawings Revisions II. RW1.45 - Update Special Provisions								
W1.45.1410 W1.45.1420 W1.45.1430 W1.45.1440 W1.45.1450 W1.45.1480 RW1.45.480 W1.45.1460 W1.45.1470 W1.45.1490 W1.45.1510 W1.45.1500 W1.45.1570 W1.45.1550 W1.45.1550 W1.45.1570 W1.45.1570	RW1.45 - Final Design RW1.45 - Submit Final (100% Level) Plan Package to CJV RW1.45 - CJV Document Processing RW1.45 - Submit Final (100% Level) Plan Package to CDOT RW1.45 - CDOT Review - 100% RW1.45 - Comment Resolution Meeting (Mandatory) Colorado (Soil Nail) - Release for Construction (RFC) RW1.45 - Release for Construction (RFC) RW1.45 - Design/Drawings Revisions RW1.45 - Update Special Provisions RW1.45 - RFC Documents RW1.45 - QC / CJV / Interdiscipline RW1.45 - Finalize RFC Package RW1.45 - Release for Construction (RFC) Submittal to CJV RW1.45 - CJV Document Processing RW1.45 - Release for Construction (RFC) Submittal to CDOT	5 0 5 0 15 1 49 49 10 5 3 5 0 5	5 0 5 0 15 1 1 49 49 10 5 3 5 5	29-Aug-18 29-Aug-18 20-Sep-18 14-Sep-18 14-Sep-18 21-Sep-18 28-Sep-18 03-Oct-18	21-Aug-18 21-Aug-18 28-Aug-18 28-Aug-18 19-Sep-18 20-Sep-18 21-Nov-18 21-Nov-18 27-Sep-18 27-Sep-18 02-Oct-18	201 201 201 201 201 201 201 201 201 201	II: RW1:45: Final Design: RW1:45: Submit:Final (100% Level): Plan:Package to CJV II: RW1:45: CJV Document Processing RW1:45: Submit Final (100% Level) Plan Package to CDOT RW1:45: CDOT Review - 100% I: RW1:45: Comment Resolution; Meeting (Mandatory) RW1:45: Design/Drawings Revisions II: RW1:45: Design/Drawings Revisions II: RW1:45: Update Special Provisions								
W1.45.1420 W1.45.1430 W1.45.1440 W1.45.1440 W1.45.1480 RW1.45 - WB I-70 West of 0 W1.45.1460 W1.45.1470 W1.45.1490 W1.45.1510 W1.45.1500 W1.45.1500 W1.45.1570 W1.45.1580 W1.45.1590	RW1.45 - Submit Final (100% Level) Plan Package to CJV RW1.45 - CJV Document Processing RW1.45 - Submit Final (100% Level) Plan Package to CDOT RW1.45 - CDOT Review - 100% RW1.45 - Comment Resolution Meeting (Mandatory) Colorado (Soil Nail) - Release for Construction (RFC) RW1.45 - Release for Construction (RFC) RW1.45 - Design/Drawings Revisions RW1.45 - Update Special Provisions RW1.45 - RFC Documents RW1.45 - QC / CJV / Interdiscipline RW1.45 - Finalize RFC Package RW1.45 - Release for Construction (RFC) Submittal to CJV RW1.45 - CJV Document Processing RW1.45 - Release for Construction (RFC) Submittal to CDOT	0 5 0 15 1 49 49 10 5 3 5 0 5	0 5 0 15 1 49 49 10 5 3 5 5	29-Aug-18 29-Aug-18 20-Sep-18 14-Sep-18 14-Sep-18 14-Sep-18 21-Sep-18 28-Sep-18 03-Oct-18	21-Aug-18 28-Aug-18 28-Aug-18 19-Sep-18 20-Sep-18 21-Nov-18 21-Nov-18 27-Sep-18 27-Sep-18 02-Oct-18 09-Oct-18	201 201 201 201 201 201 201 201 201 201	RW1:45:- Submit:Final (100% Level): Plan:Package to CUV RW1:45:- CUV Document Processing RW1:45:- Submit Final (100% Level): Plan:Package to CDOT RW1:45:- CDOT Review - 100%: RW1:45:- Comment Resolution:Meeting (Mandatory): RW1:45:- Comment Resolution:Meeting (Mandatory): RW1:45:- Design/Drawings Revisions: RW1:45:- Design/Drawings Revisions: RW1:45:- Update Special Provisions:								
W1.45.1430 W1.45.1440 W1.45.1450 W1.45.1480 RW1.45 - WB I-70 West of 0 W1.45.1460 W1.45.1470 W1.45.1510 W1.45.1500 W1.45.1540 W1.45.1550 W1.45.1550 W1.45.1570 W1.45.1570	RW1.45 - CJV Document Processing RW1.45 - Submit Final (100% Level) Plan Package to CDOT RW1.45 - CDOT Review - 100% RW1.45 - Comment Resolution Meeting (Mandatory) Colorado (Soil Nail) - Release for Construction (RFC) RW1.45 - Release for Construction (RFC) RW1.45 - Design/Drawings Revisions RW1.45 - Update Special Provisions RW1.45 - RFC Documents RW1.45 - QC / CJV / Interdiscipline RW1.45 - Finalize RFC Package RW1.45 - Release for Construction (RFC) Submittal to CJV RW1.45 - CJV Document Processing RW1.45 - Release for Construction (RFC) Submittal to CDOT	5 0 15 1 49 49 10 5 3 5 0 5	5 0 15 1 49 49 10 5 3 5 5	29-Aug-18 20-Sep-18 14-Sep-18 14-Sep-18 14-Sep-18 21-Sep-18 28-Sep-18 03-Oct-18	28-Aug-18 28-Aug-18 19-Sep-18 20-Sep-18 21-Nov-18 21-Nov-18 27-Sep-18 27-Sep-18 02-Oct-18	201 201 201 201 201 201 201 201 201 201	II RW1:45:- CUV Document Processing								
W1.45.1440 W1.45.1450 W1.45.1480 RW1.45 - WB I-70 West of C W1.45.1460 W1.45.1470 W1.45.1500 W1.45.1510 W1.45.1540 W1.45.1550 W1.45.1560 W1.45.1570 W1.45.1580 W1.45.1590	RW1.45 - Submit Final (100% Level) Plan Package to CDOT RW1.45 - CDOT Review - 100% RW1.45 - Comment Resolution Meeting (Mandatory) Colorado (Soil Nail) - Release for Construction (RFC) RW1.45 - Release for Construction (RFC) RW1.45 - Design/Drawings Revisions RW1.45 - Update Special Provisions RW1.45 - RFC Documents RW1.45 - QC / CJV / Interdiscipline RW1.45 - Finalize RFC Package RW1.45 - Release for Construction (RFC) Submittal to CJV RW1.45 - CJV Document Processing RW1.45 - Release for Construction (RFC) Submittal to CDOT	0 15 1 49 49 10 5 3 5 0 5	0 15 1 49 49 10 5 3 5 5	29-Aug-18 20-Sep-18 14-Sep-18 14-Sep-18 14-Sep-18 21-Sep-18 28-Sep-18 03-Oct-18	28-Aug-18 19-Sep-18 20-Sep-18 21-Nov-18 21-Nov-18 27-Sep-18 27-Sep-18 02-Oct-18 09-Oct-18	201 201 201 201 201 201 201 201 201	RW1:45 - Submit Final (100% Level) Plan Package to CDOT RW1:45 - CDOT Review - 100% I RW1:45 - Comment Resolution Meeting (Mandatory) RW1:45 - Release for Construction (RFC) RW1:45 - Design/Drawings Revisions RW1:45 - Update Special Provisions								
W1.45.1450 W1.45.1480 RW1.45-WB I-70 West of 0 W1.45.1460 W1.45.1470 W1.45.1490 W1.45.1500 W1.45.1510 W1.45.1540 W1.45.1560 W1.45.1570 W1.45.1570 W1.45.1580 W1.45.1580 W1.45.1590	RW1.45 - CDOT Review - 100% RW1.45 - Comment Resolution Meeting (Mandatory) Colorado (Soil Nail) - Release for Construction (RFC) RW1.45 - Release for Construction (RFC) RW1.45 - Design/Drawings Revisions RW1.45 - Update Special Provisions RW1.45 - RFC Documents RW1.45 - QC / CJV / Interdiscipline RW1.45 - Finalize RFC Package RW1.45 - Release for Construction (RFC) Submittal to CJV RW1.45 - CJV Document Processing RW1.45 - Release for Construction (RFC) Submittal to CDOT	15 1 49 49 10 5 3 5 0 5	15 1 49 49 10 5 3 5 5	20-Sep-18 14-Sep-18 14-Sep-18 14-Sep-18 21-Sep-18 28-Sep-18 03-Oct-18	19-Sep-18 20-Sep-18 21-Nov-18 21-Nov-18 27-Sep-18 27-Sep-18 02-Oct-18 09-Oct-18	201 201 201 201 201 201 201 201	RW1:45 - CDOT Review - 100%: RW1:45 - Comment Resolution Meeting (Mandatory): RW1:45 - Release for Construction (RFC) RW1:45 - Design/Drawings Revisions RW1:45 - Update Special Provisions								
W1.45.1480 RW1.45 - WB I-70 West of C W1.45.1460 W1.45.1470 W1.45.1490 W1.45.1510 W1.45.1540 W1.45.1550 W1.45.1560 W1.45.1570 W1.45.1580 W1.45.1580 W1.45.1590	RW1.45 - Comment Resolution Meeting (Mandatory) Colorado (Soil Nail) - Release for Construction (RFC) RW1.45 - Release for Construction (RFC) RW1.45 - Design/Drawings Revisions RW1.45 - Update Special Provisions RW1.45 - RFC Documents RW1.45 - QC / CJV / Interdiscipline RW1.45 - Finalize RFC Package RW1.45 - Release for Construction (RFC) Submittal to CJV RW1.45 - CJV Document Processing RW1.45 - Release for Construction (RFC) Submittal to CDOT	1 49 49 10 5 3 5 0 5	1 49 49 10 5 3 5 5	20-Sep-18 14-Sep-18 14-Sep-18 14-Sep-18 21-Sep-18 28-Sep-18 03-Oct-18	20-Sep-18 21-Nov-18 21-Nov-18 27-Sep-18 27-Sep-18 02-Oct-18 09-Oct-18	201 201 201 201 201 201 201	i: RW1:45 - Comment Resolution Meeting (Mandatory): □□: RW1:45 - Release for Construction (RFC) I: RW1:45 - Design/Drawings Revisions I: RW1:45 - Update Special Provisions								
RW1.45 - WB I-70 West of 0 W1.45.1460 W1.45.1470 W1.45.1490 W1.45.1500 W1.45.1510 W1.45.1540 W1.45.1550 W1.45.1560 W1.45.1570	Colorado (Soil Nail) - Release for Construction (RFC) RW1.45 - Release for Construction (RFC) RW1.45 - Design/Drawings Revisions RW1.45 - Update Special Provisions RW1.45 - RFC Documents RW1.45 - QC / CJV / Interdiscipline RW1.45 - Finalize RFC Package RW1.45 - Release for Construction (RFC) Submittal to CJV RW1.45 - CJV Document Processing RW1.45 - Release for Construction (RFC) Submittal to CDOT	49 10 5 3 5 0 5	49 10 5 3 5 5 0	14-Sep-18 14-Sep-18 14-Sep-18 21-Sep-18 28-Sep-18 03-Oct-18	21-Nov-18 21-Nov-18 27-Sep-18 27-Sep-18 02-Oct-18 09-Oct-18	201 201 201 201 201 201	RW.1:45 - Release for Construction (RFC) B RW.1:45 - Design/Drawings Revisions RW.1:45 - Update Special Provisions								
W1.45.1460 W1.45.1470 W1.45.1490 W1.45.1500 W1.45.1510 W1.45.1540 W1.45.1550 W1.45.1570 W1.45.1570 W1.45.1590	RW1.45 - Release for Construction (RFC) RW1.45 - Design/Drawings Revisions RW1.45 - Update Special Provisions RW1.45 - RFC Documents RW1.45 - QC / CJV / Interdiscipline RW1.45 - Finalize RFC Package RW1.45 - Release for Construction (RFC) Submittal to CJV RW1.45 - CJV Document Processing RW1.45 - Release for Construction (RFC) Submittal to CDOT	49 10 5 3 5 0 5	49 10 5 3 5 5 0	14-Sep-18 14-Sep-18 21-Sep-18 28-Sep-18 03-Oct-18	21-Nov-18 27-Sep-18 27-Sep-18 02-Oct-18 09-Oct-18	201 201 201 201	B. RW1:45 - Design/Drawings Revisions								
W1.45.1470 W1.45.1490 W1.45.1500 W1.45.1510 W1.45.1540 W1.45.1560 W1.45.1570 W1.45.1570 W1.45.1590	RW1.45 - Design/Drawings Revisions RW1.45 - Update Special Provisions RW1.45 - RFC Documents RW1.45 - QC / CJV / Interdiscipline RW1.45 - Finalize RFC Package RW1.45 - Release for Construction (RFC) Submittal to CJV RW1.45 - CJV Document Processing RW1.45 - Release for Construction (RFC) Submittal to CDOT	10 5 3 5 5 0 5	10 5 3 5 5 0	14-Sep-18 21-Sep-18 28-Sep-18 03-Oct-18	27-Sep-18 27-Sep-18 02-Oct-18 09-Oct-18	201 201 201	B. RW1:45 - Design/Drawings Revisions RW1:45 - Update Special Provisions								
W1.45.1490 W1.45.1500 W1.45.1510 W1.45.1540 W1.45.1550 W1.45.1560 W1.45.1570 W1.45.1570 W1.45.1590	RW1.45 - Update Special Provisions RW1.45 - RFC Documents RW1.45 - QC / CJV / Interdiscipline RW1.45 - Finalize RFC Package RW1.45 - Release for Construction (RFC) Submittal to CJV RW1.45 - CJV Document Processing RW1.45 - Release for Construction (RFC) Submittal to CDOT	5 3 5 5 0	5 3 5 5	21-Sep-18 28-Sep-18 03-Oct-18	27-Sep-18 02-Oct-18 09-Oct-18	201 201	I RW1.45 - Update Special Provisions								
W1.45.1500 W1.45.1510 W1.45.1540 W1.45.1550 W1.45.1560 W1.45.1570 W1.45.1570 W1.45.1590	RW1.45 - RFC Documents RW1.45 - QC / CJV / Interdiscipline RW1.45 - Finalize RFC Package RW1.45 - Release for Construction (RFC) Submittal to CJV RW1.45 - CJV Document Processing RW1.45 - Release for Construction (RFC) Submittal to CDOT	3 5 5 0 5	3 5 5	28-Sep-18 03-Oct-18	02-Oct-18 09-Oct-18	201	· · · · · · · · · · · · · · · · · · ·								
W1.45.1500 W1.45.1510 W1.45.1540 W1.45.1550 W1.45.1560 W1.45.1570 W1.45.1570 W1.45.1590	RW1.45 - RFC Documents RW1.45 - QC / CJV / Interdiscipline RW1.45 - Finalize RFC Package RW1.45 - Release for Construction (RFC) Submittal to CJV RW1.45 - CJV Document Processing RW1.45 - Release for Construction (RFC) Submittal to CDOT	3 5 5 0 5	5 5 0	28-Sep-18 03-Oct-18	02-Oct-18 09-Oct-18	201	· · · · · · · · · · · · · · · · · · ·								
W1.45.1510 W1.45.1540 W1.45.1550 W1.45.1560 W1.45.1570 W1.45.1580 W1.45.1590	RW1.45 - QC / CJV / Interdiscipline RW1.45 - Finalize RFC Package RW1.45 - Release for Construction (RFC) Submittal to CJV RW1.45 - CJV Document Processing RW1.45 - Release for Construction (RFC) Submittal to CDOT	5 5 0 5	5 5 0	03-Oct-18	09-Oct-18										
W1.45.1550 W1.45.1560 W1.45.1570 W1.45.1580 W1.45.1590	RW1.45 - Finalize RFC Package RW1.45 - Release for Construction (RFC) Submittal to CJV RW1.45 - CJV Document Processing RW1.45 - Release for Construction (RFC) Submittal to CDOT	0 5	0	10-Oct-18	16-Oct-18		1 RW1.45 - QC / CJV/ Interdisciptine								
W1.45.1550 W1.45.1560 W1.45.1570 W1.45.1580 W1.45.1590	RW1.45 - Release for Construction (RFC) Submittal to CJV RW1.45 - CJV Document Processing RW1.45 - Release for Construction (RFC) Submittal to CDOT	0 5		10 001 10		201	II. RW:1:45 - Finalize RFC Package								
W1.45.1560 W1.45.1570 W1.45.1580 W1.45.1590	RW1.45 - CJV Document Processing RW1.45 - Release for Construction (RFC) Submittal to CDOT	5			16-Oct-18	201	RW1.45 - Release for Construction (RFC) Submittal to CJV								
W1.45.1570 W1.45.1580 W1.45.1590	RW1.45 - Release for Construction (RFC) Submittal to CDOT	-		17-Oct-18	23-Oct-18	201	I RW1:45 - CJV Document Processing								
W1.45.1590	RW1.45 - CDOT Review - RFC		0	17 000 10	23-Oct-18	201	♦ RW1:45 - Release for Construction (RFC) Submittal to CDOT								
		15	15	24-Oct-18	13-Nov-18	201	□ RW1.45 - CDOT Review - RFC								
W1.45.1600	RW1.45 - Comment Resolution Meeting	1	1	14-Nov-18	14-Nov-18	201	I RW1.45 - Comment Resolution Meeting								
	RW1.45 - Acceptance	0	0		14-Nov-18	201	RW1.45 + Acceptance								
W1.45.1610	RW1.45 - Final	5	5	15-Nov-18	21-Nov-18	201	I RW1.45 - Final								
W1.45.1620	RW1.45 - RFC Documents to Field	0	0		21-Nov-18	201	★ RW1.45 - RFC Doduments to Field								
RW1.45A - Westbound I-70 We	Vest of Colorado (MSE)	141	141	04-May-18	21-Nov-18	201									
RW1.45A - Westbound I-70	0 West of Colorado (MSE) - Structural Concept Reports / Plans	40	40	04-May-18	29-Jun-18	211									
■ W1.45A.1010	RW1.45A - Preliminary Geotechnical Report	5	5	04-May-18	10-May-18	178	1 RW1.45A - Preliminary Geotechnical Report								
■ W1.45A.1030	RW1.45A - Conceptual Design / Layout	3	3	04-May-18	08-May-18	173	I RW1.45A - Conceptual Design / Layoùt								
■ W1.45A.1000	RW1.45A - Structural Concept Reports / Plans	39	39	07-May-18	29-Jun-18	211	RW1:45A - Structural Concept Reports / Plans								
■ W1.45A.1020	RW1.45A - Roadway Alignment / Profile	2	2	07-May-18	08-May-18	173	I RW1.45A'- Roadway Alignment / Profile								
■ W1.45A.1040	RW1.45A - Concept Plans	5	5	09-May-18	15-May-18	173	IL RW1.45A - Concept Plans								
■ W1.45A.1050	RW1.45A - Concept Report	5	5	09-May-18	15-May-18	173	II RW:1.45A - Concept Report								
■ W1.45A.1060	RW1.45A - Prepare Concept Package	2	2	16-May-18	17-May-18	173	I RW1:45A - Prepare Concept Package								
■ W1.45A.1070	RW1.45A - QC / CJV / Interdiscipline	5	5	18-May-18	24-May-18	211	II. RW1:45A-QC / CJV / Interdiscipline								
■ W1.45A.1100	RW1.45A - Finalize Structural Concept Reports / Plans	5	5	25-May-18	01-Jun-18	211	I RW1.45A: Finalize Structural Concept Reports / Plans								
W1.45A.1110	RW1.45A - Submit Structural Concept Reports and Plans to CJV	0	0		01-Jun-18	211	♦ RW1.45A: Submit Structural Concept Reports and Plans to CJV:								
W1.45A.1140	RW1.45A - CJV Document Processing	5	5	04-Jun-18	08-Jun-18	211	I RW1.45A-:CJV Document:Pracessing								
■ W1.45A.1170	RW1.45A - Submit Structural Concept Reports and Plans to CDOT	0	0		08-Jun-18	211	♦: RW1.45A-:Submit Structural Concept Reports; and Plans to CDOT								
■ W1.45A.1180	RW1.45A - CDOT Review	15	15	11-Jun-18	29-Jun-18	211	ID: RW1.45A; CDOT Review								
W 1.45A.1240	RW1.45A - Comment Resolution Meeting (Optional)	1	1	29-Jun-18	29-Jun-18	211	I RW1.45A - Comment Resolution Meeting (Optional)								
RW1.45A - Westbound I-70	0 West of Colorado (MSE) - Preliminary (30% Level) Plan Package	35	35	11-May-18	29-Jun-18	201									
W1.45A.1210	RW1.45A - 30% Design	35	35	11-May-18	29-Jun-18	201	: RW1:45A-30% Design								
W 1.45A.1220	RW1.45A - Preliminary 30% Plan Package	5	5	11-May-18	17-May-18	173	: II: RW1;45A-: Preliminary;30%;Plan Package;								
■ W1.45A.1270	RW1.45A - QC / CJV / Interdiscipline	5	5	18-May-18	24-May-18	173	II: RW1.45A + QC:/ CJV /:Interdiscipline:								
■ W1.45A.1280	RW1.45A - Finalize	5	5	25-May-18	01-Jun-18	173	0 RW1.45A- Finalize								
■ W1.45A.1290	RW1.45A - Preliminary (30% Level)Plan Package Submittal	0	0		01-Jun-18	173	♦ RW1.45A- Preliminary (30% Level) Plan Package Submittal								
■ W1.45A.1300	RW1.45A - CJV Document Processing	5	5	04-Jun-18	08-Jun-18	173	I RW1.45A - CJV Document Processing								
W1.45A.1310	RW1.45A - Submit Preliminary (30% Level)Plan Package to CDOT	0	0		08-Jun-18	173	♦ RW1.45A-Submit Preliminary (30% Level)Plan Package to CDOT								
■ W1.45A.1320	RW1.45A - CDOT Review - 30%	15	15	11-Jun-18	29-Jun-18	201	. ☐ :RW1:45A - CDOT Review - 30%								
W1.45A.1350	RW1.45A - Comment Resolution Meeting (Optional)	1	1	29-Jun-18	29-Jun-18	201	l :RW1:45A+ Comment Resolution Meeting (Optional)								
aining Level of Effort Re	emaining Work	^	ı	A 1 70											
•	ritical Remaining Work			AL 70			© Central 70								
	ilestone		age 119 (of 399 Activities			Front Range Mobility Group								





	Activity Name	Orgl Dur	Rem Du	r Start	Finish	Total Float	2017	2018 2019 2020 2021 2022 2023 2024
RW1.45A - Westbour	nd I-70 West of Colorado (MSE) - Final (100% Level) Plan Package	57	57	02-Jul-18	20-Sep-18	201	JJS	
W1.45A.1120	RW1.45A - 100% Design	57	57	02-Jul-18	20-Sep-18	201		RW:1:45A-100%:Design
W1.45A.1130	RW1.45A - Prepare 100% Design	10	10	02-Jul-18	16-Jul-18	201		□ RW1.45A - Prépare 100% Design
W1.45A.1150	RW1.45A - Final Geotechnical Report	5	5	02-Jul-18	09-Jul-18	201		□ RW1.45A-Final Geotechnical Report
W1.45A.1160	RW1.45A - Roadway Geometry Check	3	3	02-Jul-18	05-Jul-18	201		I RW1.45A- Roadway Geometry Check
W1.45A.1190	RW1.45A - Internal 60% Design Package	0	0	02 001 10	16-Jul-18	201		◆ RW1.45A - Internal 60% Design Package
W1.45A.1190 W1.45A.1200	RW1.45A - Independent Design Check	5	5	17-Jul-18	23-Jul-18	201	- : : : : : : : : :	■ RW1.45A+Independent/Design Check
	·						-	
W1.45A.1230	RW1.45A - Comment Resolution Meeting	1	1	24-Jul-18	24-Jul-18	201		RW1.45A - Comment Resolution Meeting
W1.45A.1330	RW1.45A - Drawing Revisions (CADD)	3	3	27-Jul-18	31-Jul-18	201		I RW1.45A- Drawing Revisions (CADD)
■ W1.45A.1340	RW1.45A - Design Revisions	3	3	27-Jul-18	31-Jul-18	201		I ;RW1.45A- Design;Revisions
■ W1.45A.1360	RW1.45A - Special Provisions	2	2	30-Jul-18	31-Jul-18	201		RW1.45A- Special Provisions
<u></u> W1.45A.1370	RW1.45A - 100% Plan Package	5	5	01-Aug-18	07-Aug-18	201		II RW1.45A∹100% Plan Package
■ W1.45A.1380	RW1.45A - QC / CJV / Interdiscipline	5	5	08-Aug-18	14-Aug-18	201		II RW1.45A - QC / CJV/ Interdiscipline
■ W1.45A.1410	RW1.45A - Final Design	5	5	15-Aug-18	21-Aug-18	201		II RW1,45A-Final Design
■ W1.45A.1420	RW1.45A - Submit Final (100% Level) Plan Package to CJV	0	0		21-Aug-18	201		◆ RW1,45A - Submit Final (100% Level) Plan Package:to C-W
■ W1.45A.1430	RW1.45A - CJV Document Processing	5	5	22-Aug-18		201		IL RW1:45A- CJV Dacument Processing
W1.45A.1440	RW1.45A - Submit Final (100% Level) Plan Package to CDOT	0	0		28-Aug-18	201	-1	♦ RW1.45A:- Submit Final:(100% Level): Plan:Package to CDOT:
• • • • • • • • • • • • • • • • • • • •	1111 1. 1011 Submit I mai (10070 2010) Flat Flat aditago to ODO F				20 7 109 10	201		V
W1.45A.1450	RW1.45A - CDOT Review - 100%	15	15	29-Aug-18	19-Sep-18	201		☐: RW:1:45A - CDOT Review:-:100%
W1.45A.1480			10		· · · · · · · · · · · · · · · · · · ·		-	.
_	RW1.45A - Comment Resolution Meeting (Mandatory)	1	1 -40-	20-Sep-18	<u> </u>	201		I RW1:45A - Comment Resolution Meeting (Mandatory)
	nd I-70 West of Colorado (MSE) - Release for Construction (RFC)	49	49	14-Sep-18		201	-1	
■ W1.45A.1460	RW1.45A - Release for Construction (RFC)	49	49	14-Sep-18	21-Nov-18	201	1 : : : : : : : : :	RW1;45A - Release for Construction (RFC)
■ W1.45A.1470	RW1.45A - Design/Drawings Revisions	10	10	14-Sep-18	27-Sep-18	201		Let RW 1:45A - Design/Drawings Revisions
■ W1.45A.1490	RW1.45A - Update Special Provisions	5	5	21-Sep-18	27-Sep-18	201		I RW1:45A- Update Special Provisions
■ W1.45A.1500	RW1.45A - RFC Documents	3	3	28-Sep-18	02-Oct-18	201		II RW1.45A- RFC Documents
■ W1.45A.1510	RW1.45A - QC / CJV / Interdiscipline	5	5	03-Oct-18	09-Oct-18	201		1 RW1.45A - QC / GJV / Interdisciplinė
W1.45A.1540	RW1.45A - Finalize RFC Package	5	5	10-Oct-18	16-Oct-18	201		ILRW:1:45A - Finalize RFC Package
W1.45A.1550	RW1.45A - Release for Construction (RFC) Submittal to CJV	0	0		16-Oct-18	201		→ RW:1:45A - Release for Construction (RFC) Submittal to CJV
■ W1.45A.1560	RW1.45A - CJV Document Processing	5	5	17-Oct-18	23-Oct-18	201		I. RW1:45A + CJV Document Processing
W1.45A.1570	RW1.45A - Release for Construction (RFC) Submittal to CDOT	0	0		23-Oct-18	201		→ RW1:45A - Release for Construction (RFC) Submittal to CDOT:
= W4 450 4500	DW4 454 ODOT Dwitter DEO	45	4.5	04.0.1.40	40 No. 40	004	+	
■ W1.45A.1580	RW1.45A - CDOT Review - RFC	15	15	24-Oct-18	13-Nov-18	201		□ RW1.45A - CDOT Review - RFC
■ W1.45A.1590	RW1.45A - Comment Resolution Meeting	1	1	14-Nov-18	14-Nov-18	201		RW1.45A - Comment Resolution Meeting
■ W1.45A.1600	RW1.45A - Acceptance	0	0		14-Nov-18	201		♦ RW1 45A - Acceptance
<u></u> W1.45A.1610	RW1.45A - Final	5	5	15-Nov-18	21-Nov-18	201		I RW1;45A- Final
■ W1.45A.1620	RW1.45A - RFC Documents to Field	0	0		21-Nov-18	201		→ RW1.45A - RFC Documents to Field
RW1.46 - 46th Avenue N	lorth (South Wall)	141	141	04-May-18	21-Nov-18	201		
RW1.46 - 46th Avenu	ie North (South Wall) - Structural Concept Reports / Plans	40	40	04-May-18	29-Jun-18	211		
W1.46.1020	RW1.46 - Structural Concept Reports / Plans	40	40	04-May-18	29-Jun-18	211		RW1.46 - Structural Concept Reports / Plans
W1.46.1000	RW1.46 - Preliminary Geotechnical Report	5	5	04-May-18	10-May-18	178		I RW1.46 - Preliminary Geotechnical Report
W1.46.1010	RW1.46 - Conceptual Design / Layout	3	3	04-May-18	08-May-18	173		1 RW1.46 - Conceptual Design / Layout
W1.46.1030	RW1.46 - Roadway Alignment / Profile	2	2	07-May-18	08-May-18	173	the significant of the significant	RW1.46 ⊰ Roadway;Alignment / Profile
	RW1.46 - Concept Plans	5	5			173		I RW1.46 - Concept Plans
W1.46.1040	1		-	09-May-18	15-May-18		11 1 1 1 1 1 1 1 1 1 1	
■ W1.46.1050	RW1.46 - Concept Report	5	5	09-May-18	15-May-18	173	41 1 1 1 1 1 1 1 1 1	II RW1.46 - Concept Report
W1.46.1060	RW1.46 - Prepare Concept Package	2	2	16-May-18	17-May-18	173		II. RW:1:46 - Prepare Concept Package:
<u></u> W1.46.1070	RW1.46 - QC / CJV / Interdiscipline	5	5	18-May-18	24-May-18	211		II. RW1.46 - QC / CJV / Interdiscipline
■ W1.46.1100	RW1.46 - Finalize Structural Concept Reports / Plans	5	5	25-May-18	01-Jun-18	211		II RW1.46 - Finalize Structural Concept Reports / Plans
W 1.46.1110	RW1.46 - Submit Structural Concept Reports and Plans to CJV	0	0		01-Jun-18	211		♦ RW1.46 - Submit Structural Concept Reports and Plans to CJV
■ W1.46.1140	RW1.46 - CJV Document Processing	5	5	04-Jun-18	08-Jun-18	211		□ RW1.46 - CJV Document Processing
■ W1.46.1170	RW1.46 - Submit Structural Concept Reports and Plans to CDOT	0	0		08-Jun-18	211		♦ RW1.46 - Submit Structural Concept Reports and Plans to CDOT
■ W1.46.1180	RW1.46 - CDOT Review	15	15	11-Jun-18	29-Jun-18	211		□ RW1.46-CDOTReview
W1.46.1240	RW1.46 - Comment Resolution Meeting (Optional)	1	1	29-Jun-18	29-Jun-18	211		(, RW1:46:- Comment Resolution Meeting; (Optional);
	ie North (South Wall) - Preliminary (30% Level) Plan Package	35	35		29-Jun-18	201		
- RW1.46 - 46th Avenu		35	35	11-May-18		201	=1 	RW1.46:- 30% Design:
	BW1 46 - 30% Design		5	11-May-18	17-May-18	173		I RW1.46 - Preliminary 30% Plan Package
W1.46.1210	RW1.46 - 30% Design RW1.46 - Preliminary 30% Plan Package	, h	J		-			II RW1.46- QC /CJV / Interdiscipline
W1.46.1210 W1.46.1220	RW1.46 - Preliminary 30% Plan Package	5	E	10 1/01/10		173	TI : : : : : : : : : :	
W1.46.1210 W1.46.1220 W1.46.1270	RW1.46 - Preliminary 30% Plan Package RW1.46 - QC / CJV / Interdiscipline	5	5	18-May-18	24-May-18		1-	
W1.46.1210 W1.46.1220 W1.46.1270 W1.46.1280	RW1.46 - Preliminary 30% Plan Package RW1.46 - QC / CJV / Interdiscipline RW1.46 - Finalize	5 5	5	18-May-18 25-May-18	01-Jun-18	173		🐧 RW1.46 - Finalize
W1.46.1210 W1.46.1220 W1.46.1270 W1.46.1280 W1.46.1290	RW1.46 - Preliminary 30% Plan Package RW1.46 - QC / CJV / Interdiscipline RW1.46 - Finalize RW1.46 - Preliminary (30% Level)Plan Package Submittal	5 5 0	5 0	25-May-18	01-Jun-18 01-Jun-18	173		II RW1.46 - Finalize ◆ RW1.46 - Preliminary (30% Level)Plan Package Submittal
W1.46.1210 W1.46.1220 W1.46.1270 W1.46.1280	RW1.46 - Preliminary 30% Plan Package RW1.46 - QC / CJV / Interdiscipline RW1.46 - Finalize	5 5	5		01-Jun-18			🐧 RW1.46 - Finalize
W1.46.1210 W1.46.1220 W1.46.1270 W1.46.1280 W1.46.1290 W1.46.1300	RW1.46 - Preliminary 30% Plan Package RW1.46 - QC / CJV / Interdiscipline RW1.46 - Finalize RW1.46 - Preliminary (30% Level) Plan Package Submittal RW1.46 - CJV Document Processing	5 5 0 5	5 0 5	25-May-18 04-Jun-18	01-Jun-18 01-Jun-18	173		RW1.46 - Finalize RW1.46 - Preliminary (30% Level) Plan Package Submittal RW1.46 - CJV Dobument Processing
W1.46.1210 W1.46.1220 W1.46.1270 W1.46.1280 W1.46.1290 W1.46.1300 Remaining Level of Effort	RW1.46 - Preliminary 30% Plan Package RW1.46 - QC / CJV / Interdiscipline RW1.46 - Finalize RW1.46 - Preliminary (30% Level) Plan Package Submittal RW1.46 - CJV Document Processing Remaining Work	5 5 0 5	5 0 5	25-May-18 04-Jun-18	01-Jun-18 01-Jun-18	173		II RW1.46 - Finalize ◆ RW1.46 - Preliminary (30% Level)Plan Package Submittal
W1.46.1210 W1.46.1220 W1.46.1270 W1.46.1280 W1.46.1300 Remaining Level of Effort Actual Level of Effort	RW1.46 - Preliminary 30% Plan Package RW1.46 - QC / CJV / Interdiscipline RW1.46 - Finalize RW1.46 - Preliminary (30% Level) Plan Package Submittal RW1.46 - CJV Document Processing	5 5 0 5	5 0 5	25-May-18 04-Jun-18	01-Jun-18 01-Jun-18	173		RW1.46 - Finalize RW1.46 - Preliminary (30% Level) Plan Package Submittal RW1.46 - CJV Dobument Processing





		Activity Name	Orgi Dur	Rem Dur	Start	Finish	Float 2017	2018 2019 2020 2021 2022 2023
No. 5 (20) 100 10								
Wide Control Region (Action Control Region (Action Control Region (Action Control Region Control	■ W1.46.1310	RW1.46 - Submit Preliminary (30% Level)Plan Package to CDOT	0	0		08-Jun-18		
## 07-44150 ## 07-45 Control Frenches Mode (Control Frenches) ## 07-44150 ## 07-45 Control Frenches (Control Frenches) ## 07-44150	W1.46.1320	RW1.46 - CDOT Review - 30%	15	15	11-Jun-18	29-Jun-18	201	□ RW1:46;-CDOT Review - 30%
The Control Annexe Prof. Control Con	W1.46.1350	RW1.46 - Comment Resolution Meeting (Optional)	1	1	29-Jun-18	29-Jun-18	201	I RW 1.46; Comment Resolution Meeting (Optional)
Windows Wind	RW1.46 - 46th Avenu		57	57	02-Jul-18		201	
Wide State								RW1:46 - 100% Design
10 15 15 15 15 15 15 15								
Wild State								
Wide 100		·						
27 / 16 / 150					02-3ul-16			
Wide 500 Nev-46 - Contract Read And Anthology 1 1 1 1 1 1 1 1 1		5 5			47 1.140			
W. S. S.								· · · · · · · · · · · · · · · · · · ·
W - 44 - 100 No. 14 - 10 Page of Processor 2 3 5 7.5 - 10 1 Page 66 Page 07 Page 10			1	-				
Wide 1000 Novin 4 - December 1000 1								
Wild of 170								
Wild Act 100 Wild		·						
W. 484 1450 W. 484 250 W. 484 1450 W		-						
W. 464 487 W. 164 Sector for an LOCK Locky Part Protection (C. C. C.) The Comment of t	■ W1.46.1380	·			-			
W. 146 1297 W. 146	W1.46.1410		5	5	15-Aug-18	21-Aug-18	201	
W.1.6.1.460	W1.46.1420	` ,	0	0		21-Aug-18		. ♦ RW.1:46 - Submit; Final. (100% Level); Plan: Package to CJV
W. 46.1432 FW. 46. COOT Review 100% 15 15 26-Aug ** 0 19-Sep ** 10 20 1 ep ** 10 20 1 19-Sep ** 10 20 19-Sep ** 10 20 1 19-Sep ** 10 20 19-Sep *	W1.46.1430	RW1.46 - CJV Document Processing	5	5	22-Aug-18	28-Aug-18	201	
W.1.40.1160	W 1.46.1440	RW1.46 - Submit Final (100% Level) Plan Package to CDOT	0	0		28-Aug-18	201	♦ RW1:46 Suḥmit Final (190% Level) Plan Package to CDOT
W.1.6.1-60								
With 46 19th Annual North Collection (With Collection (With Collection) (With Coll	W 1.46.1450	RW1.46 - CDOT Review - 100%	15	15	29-Aug-18	19-Sep-18	201	□ RW1:46- CDOT Review -100%
W11.6.1-160 FW11.6- Tribuses for Contraction (FFC) 49 49 49 49 49 49 49 4	W 1.46.1480	RW1.46 - Comment Resolution Meeting (Mandatory)	1	1	20-Sep-18	20-Sep-18		II. RW1:46:- Comment Resolution Meeting (Mandatory):
W1.43.1-90 PW1-45 - Degree Provisions 10 10 14 5-18 22 5-18 10 1 1 1 1 1 1 1 1	RW1.46 - 46th Avenu	ue North (South Wall) - Release for Construction (RFC)	49	49	14-Sep-18	21-Nov-18	201	
Wild-16-160 Wild-16-160	W 1.46.1460	RW1.46 - Release for Construction (RFC)	49	49	14-Sep-18	21-Nov-18	201	RW1.46 - Release for Construction (RFC)
WY.46.1510 WY.46.25 C.O.	W 1.46.1470	RW1.46 - Design/Drawings Revisions	10	10	14-Sep-18	27-Sep-18	201	B RW1.46 - Design/Drawings Revisions
## Wild 45 Dec PM J 46 DC C CAP / Innecticapher 5	■ W1.46.1490	RW1.46 - Update Special Provisions	5	5	21-Sep-18	27-Sep-18	201	I RW1.46 - Update Special Provisions
## Wild 1-50 RVI -46 OC C. CAV Interdespine 5 5 10 Oc 18	■ W1.46.1500	RW1.46 - RFC Documents	3	3	28-Sep-18	02-Oct-18	201	RW1.46 - RFC Documents:
Wil-A6-1550	W1.46.1510	RW1.46 - QC / CJV / Interdiscipline	5	5	03-Oct-18	09-Oct-18		1 RW1.46 - QC / CJV / Interdisciptine
W1.46.1500 RW1.46 - Places for Communication (RFC) Submitted to CAY 0 0 0 0 0 0 0 0 0	W1.46.1540	RW1.46 - Finalize RFC Package	5	5	10-Oct-18	16-Oct-18	201	
# W1.46.1500 MV1.46 - CAV Document Processing 5 5 37 Oct-18 201	W1.46.1550	RW1.46 - Release for Construction (RFC) Submittal to CJV	0	0			201	
W1.46.1500 RW1.46 - Revises for Construction (RFC) Submitted to CDOT W1.46.1500 RW1.46 - CDOT Revisev - RFC W1.46.1500 RW1.46 - CDOT Revisev - RFC W1.46.1500 RW1.46 - CDOT Revisev - RFC W1.46.1500 RW1.46 - CDOT Revisev - RFC W1.46.1500 RW1.46 - CDOT Revisev - RFC W1.46.1500 RW1.46 - CDOT Revisev - RFC W1.46.1500 RW1.46 - CDOT Revisev - RFC W1.46.1500 RW1.46 - Repeated RW1.47 - Repeated RW1.47 -		,	5		17-Oct-18			
W1.46.1590 RW1.46 - COOT Review - RFC 15 15 24 Out - 18 13 Nov - 18 201		0	-		17 000 10			
## 14.61.500 RW1.46. Comment Resolution Meeting ## 14.61.500 RW1.46. Recognations ## 14.61.500 RW1.46. Final ## 14.61.500 RW1.47. Final ## 14.61.500 RW1.47.	—	The first term of the first te				20 000 10		7, 7, 7, 7, 7, 7, 7, 7, 7, 7, 7, 7, 7, 7
W1.46.1800 W1.46.Paceptance 0 0 U4-Nov-18 201	W 1.46.1580		15	15	24-Oct-18	13-Nov-18	201	□ RW1.46 - CDOT Réview - RFC
Wil-46-1610 RWI-46-Final 5 5 15-Nov-18 201	W 1.46.1590	RW1.46 - Comment Resolution Meeting	1	1	14-Nov-18	14-Nov-18	201	
Wil-46-1610 RVI-46-Finel 5 5 15-Nov-18 201	W1.46.1600	RW1.46 - Acceptance	0	0		14-Nov-18	201	♦ RW:1.46 - Acceptance
RW1-47 - Colorado (NW Quadrant) 141	■ W1.46.1610	RW1.46 - Final	5	5	15-Nov-18	21-Nov-18	201	II RW1.46 - Final
RW1.47 - Colorado (RW Outstrant) - Structural Concept Reports / Plans 40 40 00-May-18 23-Jun-18 231	W1.46.1620	RW1.46 - RFC Documents to Field	0	0		21-Nov-18	201	→ RW1.46 - RFC Documents to Field
RW147-1000 RW147 - Prelimenary General Reports Plans 40 40 0.4Msy18 29-Jun-18 211 RW147 - Strictural Concept Reports Plans 40 0.4Msy18 19-Jun-18 211 RW147 - Strictural Concept Reports Plans 40 0.4Msy18 19-Jun-18 211 RW147 - Strictural Concept Reports Plans 40 0.4Msy18 19-Jun-18 211 RW147 - Strictural Concept Reports Plans 1 RW147 - Strictural Concept Reports Plans	RW1.47 - Colorado (NV	V Quadrant)	141	141	04-May-18	21-Nov-18	201	
Wil 47.1020 RWI 47 - Prolimary Genetic Haports / Plans 40 40 04-May-18 29-Jun-18 211 17-Wil 47 - Structural Concept Reports / Plans 17-Wil 47 - Structural Concept Report 17-Wil 47 - Structural		· ·						
W1.47.1000 RW1.47 - Proliminary Geotechnical Report 5 5 04-May-18 10-May-18 178 1 178 1 179 1 179 1 1 179 1 1 1 1 1 1 1 1 1								RWI147:- Structural Concept Reports / Plans
W1.47.1010 RW1.47 - Conceptual Design / Layout 3 3 O4-May-18 08-May-18 173 1 RW1.47 - Conceptual Cheego / Layout 2 2 07-May-18 08-May-18 173 1 RW1.47 - Conceptual Cheego / Layout 2 07-May-18 08-May-18 173 1 RW1.47 - Conceptual Cheego / Layout 2 07-May-18 08-May-18 173 1 RW1.47 - Conceptual Cheego / Layout 2 07-May-18 08-May-18 173 1 RW1.47 - Concept Report 173 RW1.47 - Concept Report 173 RW1.47 - Concept Report 173		·			-			
W1.47.1030 RW1.47 - Roadway Algoment / Profile 2 2 0.74Mg-18 0.94Mg-18 173 1.54Mg-18 173 1.64Mg-18		·				-		
■ W1.47.1040					-	-		· · · · · · · · · · · · · · · · · · ·
W1.47.1050 RW1.47 - Concept Report 5 5 0.9 May-18 15-May-18 173 1 RW1.47 - Concept Report 1 1 RW1.47 - Concept Report 1 1 1 1 1 1 1 1 1						-		
W1.47.1060 RW1.47 - Prepare Concept Package 2 2 16-May-18 17-May-18 173 1 17-May-18 17-May-18 173 1 17-May-18 173 1 17-May-18 17-May-		·			-	-		
W1.47.1070 RW1.47 - QC / CJV / Interdiscipline 5 5 18-May-18 24-May-18 211		' '				-		
W1.47.1100 RW1.47 - Finalize Structural Concept Reports / Plans 5 5 25-May-18 01-Jun-18 211		1 0			-	-		
W1.47.1110		·			-	-		
W1.47.1140 RW1.47 - CJV Document Processing W1.47.1170 RW1.47 - CJV Document Processing W1.47.1170 RW1.47 - Submit Structural Concept Reports and Plans to CDOT W1.47.1180 RW1.47 - CDOT Review W1.47.1240 RW1.47 - CDOT Review W1.47.1240 RW1.47 - Comment Resolution Meeting (Optional) W1.47.1240 RW1.47 - Colorado (NW Quadrant) - Preliminary (30% Level) Plan Package W1.47.1210 RW1.47 - 30% Design W1.47.1210 RW1.47 - Preliminary 30% Plan Package W1.47.1220 RW1.47 - Preliminary 30% Plan Package W1.47.120 RW1.47 - Preliminary 30% Plan Package W1.47.120 RW1.47 - OC / CJV / Interdiscipline W1.47.120 RW1.47 - OC / CJV / Interdiscipline Remaining Level of Effort Remaining Work Page 121 of 399 CENTRAL 70 Page 121 of 399 Front Range W1.48 - Milestone W1.49 - Milestone W1.47 - CDOT Review II. RW1.47 - CDOT Review III. RW1.47 - 30% Design III. RW1.47 - OC / CJV / Interdiscipline Front Range Front Range		·			25-May-18			
W1.47.1170 RW1.47 - Submit Structural Concept Reports and Plans to CDOT 0 0 0 08-Jun-18 211	■ W1.47.1110	RW1.47 - Submit Structural Concept Reports and Plans to CJV	0	0		01-Jun-18	211	. RW1.47;-:Submit Structural Concept Reports and Plans to CJV.
W1.47.1170 RW1.47 - Submit Structural Concept Reports and Plans to CDOT 0 0 0 0 0 0 0 0 0	- W1 47 1140	PW1 47 C IV Document Processing		5	04 lup 19	09 lun 19	211	II PW1 47 C W Document Proceeding
W1.47.1180 RW1.47 - CDOT Review 15 15 11-Jun-18 29-Jun-18 211 18 RW1.47 - CDOT.Review 15 17-Jun-18 29-Jun-18 20-Jun-18 29-Jun-18 20-Jun-18 29-Jun-18 29-Jun-18 20-Jun-18 20-		-			04-3011-16			
W1.47.1240 RW1.47 - Comment Resolution Meeting (Optional) 1 29-Jun-18	₩1.47.1170	NW 1.47 - Submit Structural Concept Reports and Plans to CDO I	0	U		00-Juli-10	211	V. MW 1.4% - Submit Structural Concept Reports and Platis to CDO.
W1.47.1240 RW1.47 - Comment Resolution Meeting (Optional) 1 1 29-Jun-18 29-Jun	W1 47 1180	RW1 47 - CDOT Review	15	15	11-Jun-18	29-Jun-18	211	III: /RW1:47:-/CDOT: Review
RW1.47 - Colorado (NW Quadrant) - Preliminary (30% Level) Plan Package 35 35 11-May-18 29-Jun-18 201			1					
W1.47.1210 RW1.47 - 30% Design 35 35 11-May-18 29-Jun-18 201 RW1.47 - 30% Design 35 35 11-May-18 29-Jun-18 201 RW1.47 - 30% Design 35 35 11-May-18 17-May-18			35					
W1.47.1220 RW1.47 - Preliminary 30% Plan Package 5 5 11-May-18 17-May-18 17-				_				i BW/1.47. 30% Design
W1.47.1270 RW1.47 - QC / CJV / Interdiscipline 5 5 18-May-18 24-May-18 173 Remaining Level of Effort Actual Level of Effort Critical Remaining Work Actual Work Milestone Remaining Work Page 121 of 399					-			
Remaining Level of Effort Actual Level of Effort Critical Remaining Work Actual Work Actual Work Page 121 of 399 CENTRAL 70 Front Range		, ,	-			-		
Actual Level of Effort Critical Remaining Work Actual Work Actual Work Page 121 of 399 CENTRAL /U Front Range	W1.47.12/0	nw 1.47 - QC / CJv / Interaiscipline	5	5	18-May-18	∠4-May-18	1/3	. II. MVV 1:47 - QU7/CJV 7 INTerascipline
Actual Level of Effort Critical Remaining Work Actual Work Actual Work Page 121 of 399 CENTRAL /U Front Range	Remaining Level of Effort	Remaining Work		ITC	A 1 = -			(5007/)
Actual Work Actual			CEN	NIRA	AL 70			
		5	F	Page 121 d	of 399			Front Range
TAON IIILOT, AII AOLIVILIOS IVIDITIIII	Actual Work	▼ Milestone						Mobility Group





Activity ID	Activity Name	Orgl Dur	Rem Dur	Start	Finish	Total Float 20	2017 2018 2019 2020 2021 2022 2023 2024
						J	
■ W1.47.1280	RW1.47 - Finalize	5	5	25-May-18	01-Jun-18	173	0 RW1.47-Finalize
W1.47.1290	RW1.47 - Preliminary (30% Level)Plan Package Submittal	0	0		01-Jun-18	173	◆:RW1.47 - Preliminary (30% Level) Plan Package:Submittal
□ W1.47.1300 □ W1.47.1310	RW1.47 - CJV Document Processing RW1.47 - Submit Preliminary (30% Level)Plan Package to CDOT	5	5 0	04-Jun-18	08-Jun-18 08-Jun-18	173 173	RW1.47 - CJV: Document Processing RW1.47 - Submit Preliminary (30% Level) Plan Package to CDOT
■ W1.47.1320	RW1.47 - CDOT Review - 30%	15	15	11-Jun-18	29-Jun-18	201	□ RW1.47-CDOTReview-30%
W1.47.1320 W1.47.1350	RW1.47 - Comment Resolution Meeting (Optional)	10	1	29-Jun-18	29-Jun-18	201	(RW1.47 - Comment Resolution Meeting (Optional)
	uadrant) - Final (100% Level) Plan Package	57	57	02-Jul-18		201	() () () () () () () () () ()
W1.47.1120	RW1.47 - 100% Design	57	57	02-Jul-18	20-Sep-18	201	RW:1:47 - 100% Design
■ W1.47.1130	RW1.47 - Prepare 100% Design	10	10	02-Jul-18	16-Jul-18	201	RW1.47 + Prepare 100% Design
W1.47.1150	RW1.47 - Final Geotechnical Report	5	5	02-Jul-18	09-Jul-18	201	II RW1.47 - Final Geotechnical Report
W1.47.1160	RW1.47 - Roadway Geometry Check	3	3	02-Jul-18	05-Jul-18	201	I RW1.47; - Roadway Geometry Check
W1.47.1190	RW1.47 - Internal 60% Design Package	0	0		16-Jul-18	201	♦ RW1.47 + Internat 60% Design Package
■ W1.47.1200	RW1.47 - Independent Design Check	5	5	17-Jul-18	23-Jul-18	201	II. RW1.47 - Independent Design Check
<u></u> W1.47.1230	RW1.47 - Comment Resolution Meeting	1	1	24-Jul-18	24-Jul-18	201	RW1;47 - Comment Resolution:Meeting
W1.47.1330	RW1.47 - Drawing Revisions (CADD)	3	3	27-Jul-18	31-Jul-18	201	I RW1.47: Drawing Revisions (CADD)
W1.47.1340	RW1.47 - Design Revisions	3	3	27-Jul-18	31-Jul-18	201	I ∵RW1.47∵ Deşign Revisions
W1.47.1360	RW1.47 - Special Provisions	2	2	30-Jul-18	31-Jul-18	201	RW1.47:-Special Provisions
W1.47.1370	RW1.47 - 100% Plan Package	5	5	01-Aug-18	07-Aug-18	201	II : RW1.47 - 100%;Plan Package;
W1.47.1380	RW1.47 - QC / CJV / Interdiscipline	5	5	08-Aug-18	14-Aug-18	201	II RW1.47 + QC / CJV / Interdiscipline
W1.47.1410	RW1.47 - Final Design	5	5	15-Aug-18	21-Aug-18	201	□ RW1,47 - Final Design
W1.47.1420	RW1.47 - Submit Final (100% Level) Plan Package to CJV	0	0	00.1	21-Aug-18	201	♦ RW1,47 - Submit Final (100% Level) Plan Package to CJV
W1.47.1430 W1.47.1440	RW1.47 - CJV Document Processing RW1.47 - Submit Final (100% Level) Plan Package to CDOT	5	5 0	22-Aug-18	28-Aug-18 28-Aug-18	201	IL RW 1:47;-;CJV Document Processing ◆ RW 1:47;-;Submit Final (100% Level) Plan Package to;CDOT:
W1.47.1450	RW1.47 - CDOT Review - 100%	15	15	29-Aug-18	19-Sep-18	201	□: RW:1:47 - CDOT Review - 1:00%;
W1.47.1480	RW1.47 - Comment Resolution Meeting (Mandatory)	1	1	20-Sep-18	20-Sep-18	201	II RW1:47 - Comment Resolution Meeting (Mandatory)
	uadrant) - Release for Construction (RFC)	49	49	14-Sep-18	· .	201	
	RW1.47 - Release for Construction (RFC)	49	49	14-Sep-18	21-Nov-18	201	RW1;47 - Release for Construction (RFC)
W1.47.1470	RW1.47 - Design/Drawings Revisions	10	10	14-Sep-18	27-Sep-18	201	D: RW1:47:-Design/Drawings Revisions
W1.47.1490	RW1.47 - Update Special Provisions	5	5	21-Sep-18	27-Sep-18	201	RW1.47:-Update Special Provisions:
W1.47.1500	RW1.47 - RFC Documents	3	3	28-Sep-18	02-Oct-18	201	I RW1.47 - RFC Documents
W1.47.1510	RW1.47 - QC / CJV / Interdiscipline	5	5	03-Oct-18	09-Oct-18	201	1 RW1.47 - QC / CJV./Interdiscipline
W1.47.1540	RW1.47 - Finalize RFC Package	5	5	10-Oct-18	16-Oct-18	201	II. RW:1:47 - Finalize RFC Package
W1.47.1550	RW1.47 - Release for Construction (RFC) Submittal to CJV	0	0		16-Oct-18	201	♦ RW;1;47 - Release for Construction;(RFC);Submittal to;CJV;
W1.47.1560	RW1.47 - CJV Document Processing	5	5	17-Oct-18	23-Oct-18	201	II: RW1:47 - CJV Document Processing
W1.47.1570	RW1.47 - Release for Construction (RFC) Submittal to CDOT	0	0	04.0 . 40	23-Oct-18	201	→ RW1:47 - Release for Construction (RFC) Submittal to CDOT
W1.47.1580	RW1.47 - CDOT Review - RFC	15	15	24-Oct-18	13-Nov-18	201	□ RW1.47 + CDOT Review - RFC
W1.47.1590	RW1.47 - Comment Resolution Meeting	1	1	14-Nov-18	14-Nov-18	201	I RW1.47 - Comment Resolution Meeting
W1.47.1600	RW1.47 - Acceptance	0	0	45 Nov. 40	14-Nov-18	201	→ RW1.47 - Acceptance - RW1.47 - Finds - RW1.47 - Finds
W1.47.1610	RW1.47 - Final	5	5	15-Nov-18	21-Nov-18	201	I: RW1:47: Final ★ RW1:47: RFC Documents to:Field:
W1.47.1620	RW1.47 - RFC Documents to Field	0	0 132	12 Aug 10	21-Nov-18 19-Feb-19	201 895	RW.1.4/ - RFG Documents to Flero.
RW1.48 - Colorado (SE Quadr	adrant) - Structural Concept Reports / Plans	132 41	41	13-Aug-18 13-Aug-18		986	
W1.48.1020	RW1.48 - Structural Concept Reports / Plans	41	41	13-Aug-18	09-Oct-18	141	RW1.48 - Structural Concept Reports / Plans
W1.48.1000	RW1.48 - Preliminary Geotechnical Report	5	5	13-Aug-18	17-Aug-18	1022	I: RW:1:48 - Preliminary Geotechnical:Report
W1.48.1010	RW1.48 - Conceptual Design / Layout	3	3	13-Aug-18	15-Aug-18	103	II. RW1.48 + Conceptual Design / Laydut
W1.48.1030	RW1.48 - Roadway Alignment / Profile	2	2	13-Aug-18	14-Aug-18	103	II RW1.48 - Roadway.Alignment./ Profile
₩1.48.1040	RW1.48 - Concept Plans	5	5	16-Aug-18	22-Aug-18	103	I RW1;48 - Concept Plans
W1.48.1050	RW1.48 - Concept Report	5	5	16-Aug-18	22-Aug-18	103	I RW1;48 - Concept Report
W1.48.1060	RW1.48 - Prepare Concept Package	2	2	23-Aug-18	24-Aug-18	103	I. RW1:48:- Prepare Concept Package
W1.48.1070	RW1.48 - QC / CJV / Interdiscipline	5	5	27-Aug-18	31-Aug-18	141	I RW1.48 - QC / CJV / Interdiscipline
W1.48.1100	RW1.48 - Finalize Structural Concept Reports / Plans	6	6	04-Sep-18	11-Sep-18	141	1 RW1.48 - Finalize Structural Concept Reports / Plans
₩1.48.1110	RW1.48 - Submit Structural Concept Reports and Plans to CJV	0	0		11-Sep-18	141	♣ RW1.48 - Şubmit Structural Concept Reports and Plans to CJY
<u></u> W1.48.1140	RW1.48 - CJV Document Processing	5	5	12-Sep-18	18-Sep-18	141	II RW1:48 - CJV Document Processing
W1.48.1170	RW1.48 - Submit Structural Concept Reports and Plans to CDOT	0	0	10.0	18-Sep-18	141	→ RW:1:48 - Submit Structural Concept Reports and Plans to CDOT
W1.48.1180	RW1.48 - CDOT Review	15	15	19-Sep-18	09-Oct-18	141	□ RW1.48 - CDOT Review
W1.48.1240	RW1.48 - Comment Resolution Meeting (Optional)	1	1	09-Oct-18	09-Oct-18	141	I RW1.48 - Comment Resolution Meeting (Optional)
RW1.48 - Colorado (SE Qua	adrant) - Preliminary (30% Level) Plan Package	32	32	20-Aug-18	03-Oct-18	154	
Remaining Level of Effort Remaining Level of Effort Crit		ITR <i>A</i> ge 122 of	AL 70			Front Range Central 70	
Actual Work ◆ Mile		filter: All A				Mobility Group	

Activity ID		Activity Name	Orgl Dur	Rem Dur	Start	Finish	Total Float	2017	2018 2019 2020 2021 2022 2023 2024
								2017 [JJ] [S	
	W1.48.1210	RW1.48 - 30% Design	32	32	20-Aug-18	03-Oct-18	154	-1-11-	☐ RW1.48 - 30%, Design
	W1.48.1220	RW1.48 - Preliminary 30% Plan Package	5	5	20-Aug-18	-	103		II: RW1:48:- Preliminary 30% Plan Package
	W1.48.1270	RW1.48 - QC / CJV / Interdiscipline	5	5	27-Aug-18		103		I RW1.48 - QC / CJV / Interdiscipline
	W1.48.1280	RW1.48 - Finalize	4	4	04-Sep-18	-	103	- 4 - 4 - 11	N RW1.48 - Finalize
		RW1.48 - Preliminary (30% Level)Plan Package Submittal	-		04-06p-10		103		
	W1.48.1290	, , ,	0	0	100 10	07-Sep-18			♦ RW1.48 - Preliminary (30% Level) Plan Package Submittal
	W1.48.1300	RW1.48 - CJV Document Processing	5	5	10-Sep-18	- ·	103		II. RW1.48 - CJV Document Processing
	W1.48.1310	RW1.48 - Submit Preliminary (30% Level)Plan Package to CDOT	0	0		14-Sep-18	103		♦ RW1.48 - Submit Preliminary (30%:Level)Plan Package to CDOT:
	W 1.48.1320	RW1.48 - CDOT Review - 30%	13	13	17-Sep-18	03-Oct-18	154		☐ RW1.48 - CDOT Review - 30%
	■ W1.48.1350	RW1.48 - Comment Resolution Meeting (Optional)	1	1	03-Oct-18	03-Oct-18	154		I RW1.48 - Comment Resolution Meeting (Optional)
	RW1.48 - Colorado (S	SE Quadrant) - Final (100% Level) Plan Package	67	67	12-Sep-18	17-Dec-18	141		
	W1.48.1120	RW1.48 - 100% Design	67	67	12-Sep-18	17-Dec-18	141		RW1.48 - 100% Design
	W1.48.1150	RW1.48 - Final Geotechnical Report	5	5	12-Sep-18	18-Sep-18	151		II: RW1:48 - Final Geotechnical Report
		·			· · · · · · · · · · · · · · · · · · ·	· · · · · · · · · · · · · · · · · · ·		1 1 1 1	. , , , , , , , , , , , , , , , , , , ,
	W1.48.1160	RW1.48 - Roadway Geometry Check	3	3	12-Sep-18	14-Sep-18	151		I: RW1.48 - Roadway Geometry Check
	W1.48.1130	RW1.48 - Prepare 100% Design	10	10	26-Sep-18	09-Oct-18	141		□ RW1.48 - Prepare 100% Design
	W1.48.1190	RW1.48 - Internal 60% Design Package	0	0		09-Oct-18	141		♦ RW1.48 - Internal 60% Design Package
	W 1.48.1200	RW1.48 - Independent Design Check	5	5	10-Oct-18	16-Oct-18	141		II RW1148 - (ndependent Design Check
	W1.48.1230	RW1.48 - Comment Resolution Meeting	1	1	17-Oct-18	17-Oct-18	141		1 RWi1:48 - Comment Resolution Meeting
	W1.48.1330	RW1.48 - Drawing Revisions (CADD)	3	3	22-Oct-18	24-Oct-18	141		II. RW1.48 - Drawing Revisions (CADD)
	W1.48.1340	RW1.48 - Design Revisions	3	3	22-Oct-18	24-Oct-18	141		I RW1.48- Design Revisions
									· · · · · · · · · · · · · · · · · · ·
	W1.48.1360	RW1.48 - Special Provisions	2	2	23-Oct-18	24-Oct-18	141		I RW1.48 - Special Provisions
	W1.48.1370	RW1.48 - 100% Plan Package	5	5	25-Oct-18	31-Oct-18	141		II RW1.48 - 100% Plan Package:
	W 1.48.1380	RW1.48 - QC / CJV / Interdiscipline	5	5	01-Nov-18	07-Nov-18	141		II RW1.48 - QC / CJV:/ Interdisciptine
	W 1.48.1410	RW1.48 - Final Design	5	5	08-Nov-18	14-Nov-18	141		II. RW1.48 - Final Design
	W1.48.1420	RW1.48 - Submit Final (100% Level) Plan Package to CJV	0	0		14-Nov-18	141		♦ RW1.48 - Submit Final (100% Level) Plan Package to CJV
	W1.48.1430	RW1.48 - CJV Document Processing	5	5	15-Nov-18	21-Nov-18	141		I RW1:48 - CJV Document Processing
		Ÿ			13-1100-16				
	■ W1.48.1440	RW1.48 - Submit Final (100% Level) Plan Package to CDOT	0	0		21-Nov-18	141		RW1;48 - Submit:Final:(100%; Level):Plan;Package to CDOT:
	W 1.48.1450	RW1.48 - CDOT Review - 100%	15	15	26-Nov-18	14-Dec-18	141		□ RW1.48 - CDOT Review - 100%
	■ W1.48.1480	RW1.48 - Comment Resolution Meeting (Mandatory)	1	1	17-Dec-18	17-Dec-18	141		I. RW1 48 - Comment Resolution Meeting (Mandatory):
	BW1.48 - Colorado (S	SE Quadrant) - Release for Construction (RFC)	49	49		19-Feb-19	141	-1-1-1-1	
	W1.48.1460	RW1.48 - Release for Construction (RFC)	49	49	11-Dec-18		141		RW1:48 - Release for Construction (RFC)
		•							
	W1.48.1470	RW1.48 - Design/Drawings Revisions	10	10	11-Dec-18	24-Dec-18	141		□ RW1.48 - Deśign/Drawings Revisions
	W1.48.1490	RW1.48 - Update Special Provisions	5	5	18-Dec-18	24-Dec-18	141		II. RW1:48- Update Special Provisions
	W1.48.1500	RW1.48 - RFC Documents	3	3	26-Dec-18	28-Dec-18	141		I RW1.48 - RFC Documents:
	W1.48.1510	RW1.48 - QC / CJV / Interdiscipline	5	5	31-Dec-18	07-Jan-19	141		II RW1.48 QC / CJV/ Interdiscipline
	W1.48.1540	RW1.48 - Finalize RFC Package	5	5	08-Jan-19	14-Jan-19	141		I RW1.48 - Findlize RFC Package
		•		-	00-0411-19				
	W1.48.1550	RW1.48 - Release for Construction (RFC) Submittal to CJV	0	0		14-Jan-19	141		♠ RW1.48 + Release for Construction (RFC) Submittal to CUV
	■ W1.48.1560	RW1.48 - CJV Document Processing	5	5	15-Jan-19	21-Jan-19	141		II RW1;48 - C∜V Þocument Processing
	W 1.48.1570	RW1.48 - Release for Construction (RFC) Submittal to CDOT	0	0		21-Jan-19	141		♦ RW1:48 - Release for Construction (RFC) Submittal to CDOT
	_								
	■ W1.48.1580	RW1.48 - CDOT Review - RFC	15	15	22-Jan-19	11-Feb-19	141		□ RW1,48 - CDOT Review - RFC
	W1.48.1590	RW1.48 - Comment Resolution Meeting	1	1	12-Feb-19	12-Feb-19	141		II: RW1.48 - Comment Resolution Meeting
	W1.48.1600	RW1.48 - Acceptance	0	0	12 1 00 10	12-Feb-19	141		♦ RW1.48 - Acceptance
		·		-	10 5 1 10				,,,,,,,,,,,,,,,,,,,,,,,,,,,,,,,,,,,,,,
	W1.48.1610	RW1.48 - Final	5	5	13-Feb-19	19-Feb-19	141		II RW1:48 - Final
	W1.48.1620	RW1.48 - RFC Documents to Field	0	0		19-Feb-19	141		♦ RW1,48 - RF¢ Documents to Field
	RW1.49 - I-70 EB from C	Colorado Bridge	130	130	13-Aug-18	15-Feb-19	143		
	RW1.49 - I-70 EB from	m Colorado Bridge - Structural Concept Reports / Plans	39	39	13-Aug-18	05-Oct-18	143		
	W1.49.1020	RW1.49 - Structural Concept Reports / Plans	39	39	13-Aug-18	05-Oct-18	143		RW1.49 - Structural Concept Reports / Plans
	W1.49.1000	RW1.49 - Preliminary Geotechnical Report	5	5	13-Aug-18	17-Aug-18	106		I RW1.49 - Prefiminary Geotechnical Report
	W1.49.1010	RW1.49 - Conceptual Design / Layout	3	3	13-Aug-18	15-Aug-18	103		I RW1.49 - Conceptual Design / Layout
	W 1.49.1030	RW1.49 - Roadway Alignment / Profile	2	2	13-Aug-18	14-Aug-18	103		RW:1.49 + Roadway:Alignment:/ Profile
	■ W1.49.1040	RW1.49 - Concept Plans	5	5	16-Aug-18	22-Aug-18	103		RW1:49 - Concept Plans
	W1.49.1050	RW1.49 - Concept Report	5	5	16-Aug-18	22-Aug-18	103		I RW1/49 - Concept Report
			2			-			
	W1.49.1060	RW1.49 - Prepare Concept Package		2	23-Aug-18	24-Aug-18	103		Il RW1.49 - Prepare Concept Package
	W1.49.1070	RW1.49 - QC / CJV / Interdiscipline	5	5	27-Aug-18	31-Aug-18	143	-4-4-4-4	I RW1.49 - QC / QJV / Interdiscipline
	■ W1.49.1100	RW1.49 - Finalize Structural Concept Reports / Plans	6	6	04-Sep-18	11-Sep-18	143		1 RW1.49 - Finalize Structural Concept Reports / Plans
	₩1.49.1110	RW1.49 - Submit Structural Concept Reports and Plans to CJV	0	0		11-Sep-18	143		★ RW1.49 - Submit Structural Concept Reports and Plans to CUV
	_								
	■ W1.49.1140	RW1.49 - CJV Document Processing	5	5	12-Sep-18	18-Sep-18	143		RW:1:49 - CJV Document Processing:
		Ţ.			12 Cop 10	· · · · · · · · · · · · · · · · · · ·			
	■ W1.49.1170	RW1.49 - Submit Structural Concept Reports and Plans to CDOT	0	0		18-Sep-18	143		→ RW1:49 - Submit Structural Concept Reports and Plans to CDOT.
<u> </u>								1	
Rem	aining Level of Effort	Remaining Work		ITD	ΛΙ 7 Ω				© Central 70
Actus	al Level of Effort	Critical Remaining Work	CEI	A I L	4L 70				
		· ·	P	age 123 c	of 399				Front Range
Actu	al Work ◆	◆ Milestone		filter: All					
			IASN	mior. All	, TOUVILLES				Mobility Group
•									·

Activity ID		Activity Name	Orgl Dur	Rem Dur	Start	Finish	Total Float 201	17	201	8 2019 2020 2021 2022 2023 2024
							l	iji si i		
	■ W1.49.1180	RW1.49 - CDOT Review	13	13	19-Sep-18	05-Oct-18	143	-11-11	17 1 1 1 1 1 1 1 1	II RW1.49 - CDOT Review
	W1.49.1240	RW1.49 - Comment Resolution Meeting (Optional)	1	1	05-Oct-18	05-Oct-18	143			1 RW 1.49 - Comment Resolution Meeting (Optional)
		Colorado Bridge - Preliminary (30% Level) Plan Package	34	34	20-Aug-18		152			
	W1.49.1210	RW1.49 - 30% Design	34	34	20-Aug-18	05-Oct-18	152			RW1.49 - 30% Design
	W1.49.1220	RW1.49 - Preliminary 30% Plan Package	5	5	20-Aug-18	24-Aug-18	103			I. RW1;49:- Preliminary 30% Plan Package
	W1.49.1270	RW1.49 - QC / CJV / Interdiscipline	5	5	27-Aug-18	31-Aug-18	103			I RW 1.49 - QC / CJV / Interdiscipline
	W1.49.1280	RW1.49 - Finalize	3	3	04-Sep-18	06-Sep-18	103		1-1-1-1-1-1-	1 RW1.49 - Finalize
	W1.49.1290	RW1.49 - Preliminary (30% Level) Plan Package Submittal	0	0	04-3ep-18	06-Sep-18	103			◆ RW1.49 - Préliminary (30% Levél)Plan Páckage Submittal
		, , ,	5	-	07.0 10					
	W1.49.1300	RW1.49 - CJV Document Processing		5	07-Sep-18	13-Sep-18	103			I RW1.49 - CJV Document Processing
	■ W1.49.1310	RW1.49 - Submit Preliminary (30% Level) Plan Package to CDOT	0	0		13-Sep-18	103			→ RW1.49 - \$ubmit Preliminary (30% Level)Plan Package to CDOT
	- W4 40 4000	DW4 40 ODOT Daview 000/	10	10	10.0 10	05 0 + 10	150			th Third its COCT Database here
	W1.49.1320	RW1.49 - CDOT Review - 30%	13	13	19-Sep-18	05-Oct-18	152		4-1-1-1-1-1-1	RW1.49 - CDOT Review - 30%
	W1.49.1350	RW1.49 - Comment Resolution Meeting (Optional)	1	1	05-Oct-18	05-Oct-18	152			3 RW1.49 - Comment Resolution Meeting (Optional)
		Colorado Bridge - Final (100% Level) Plan Package	65	65		13-Dec-18	143			
	■ W1.49.1120	RW1.49 - 100% Design	65	65	12-Sep-18	13-Dec-18	143			RW1.49 + 100% Design
	<u></u> ₩1.49.1150	RW1.49 - Final Geotechnical Report	5	5	12-Sep-18	18-Sep-18	151			II: RW:1:49 - Final Geotechnical Report
	W1.49.1160	RW1.49 - Roadway Geometry Check	3	3	12-Sep-18	14-Sep-18	151			I. RW1.49 - Roadway Geometry Check
	W 1.49.1130	RW1.49 - Prepare 100% Design	10	10	24-Sep-18	05-Oct-18	143			1 RW 1.49 - Prepare: 1.00% Design:
	W 1.49.1190	RW1.49 - Internal 60% Design Package	0	0		05-Oct-18	143			♦ RW1.49 - Internal 60% Design Package
	■ W1.49.1200	RW1.49 - Independent Design Check	5	5	08-Oct-18	12-Oct-18	143			I RW1.49 - Independent Design Check
	■ W1.49.1230	RW1.49 - Comment Resolution Meeting	1	1	15-Oct-18	15-Oct-18	143			RW1.49 - Comment Resolution Meeting
	W1.49.1330	RW1.49 - Drawing Revisions (CADD)	3	3	18-Oct-18	22-Oct-18	143			I. RW1.49 - Drawing Revisions (CADD)
	W1.49.1340	RW1.49 - Design Revisions	3	3	18-Oct-18	22-Oct-18	143			II: RW.1,49 - Design Revisions
	W1.49.1360	RW1.49 - Special Provisions	2	2	19-Oct-18	22-Oct-18	143			I: RW.1.49 - Special Provisions
	W1.49.1370	RW1.49 - 100% Plan Package	5	5	23-Oct-18	29-Oct-18	143			RW1.49100% Plan Package
	W1.49.1380	RW1.49 - QC / CJV / Interdiscipline	5	5	30-Oct-18	05-Nov-18	143			RW1.49 - QC / CJV/ Interdiscipline
		·	5	5	06-Nov-18		143			
	W1.49.1410	RW1.49 - Final Design		-	06-N0V-16	12-Nov-18			4-1-1-1-1-1	I RW1.49 - Final Design
	W1.49.1420	RW1.49 - Submit Final (100% Level) Plan Package to CJV	0	0	40.11	12-Nov-18	143			◆ RW1.49 - Submit Final (100%:Level) Plan Package:to CJV
	W1.49.1430	RW1.49 - CJV Document Processing	5	5	13-Nov-18	19-Nov-18	143			II: RW1:49 - CJV Document Processing
	■ W1.49.1440	RW1.49 - Submit Final (100% Level) Plan Package to CDOT	0	0		19-Nov-18	143			♦ RW1:49 - Submit:Final:(100% Level):Plan:Package to CDOT
		DWG 40 ODOT D : 4000/			00.11 40	10.5 10	<u> </u>			
	W1.49.1450	RW1.49 - CDOT Review - 100%	15	15	20-Nov-18	12-Dec-18	143			□ RW1.49 - CDOT Réview -100%
	W1.49.1480	RW1.49 - Comment Resolution Meeting (Mandatory)	1	1	13-Dec-18	13-Dec-18	143		444444	I RW1.49 - Comment Resolution Meeting (Mandatory)
		Colorado Bridge - Release for Construction (RFC)	49	49	07-Dec-18	15-Feb-19	143			
	■ W1.49.1460	RW1.49 - Release for Construction (RFC)	49	49	07-Dec-18	15-Feb-19	143			RW(1.49 - Release for Construction (RFC):
	■ W1.49.1470	RW1.49 - Design/Drawings Revisions	10	10	07-Dec-18	20-Dec-18	143			II RW1:49 - Design/Drawlings Revisions
	■ W1.49.1490	RW1.49 - Update Special Provisions	5	5	14-Dec-18	20-Dec-18	143			I RW1:49 - Update Special Provisions
	W1.49.1500	RW1.49 - RFC Documents	3	3	21-Dec-18	26-Dec-18	143			I RW1:49- RFC Documents
	■ W1.49.1510	RW1.49 - QC / CJV / Interdiscipline	5	5	27-Dec-18	03-Jan-19	143			II RW1.49 -QC / QJV / Interdisciplinė
	W 1.49.1540	RW1.49 - Finalize RFC Package	5	5	04-Jan-19	10-Jan-19	143			II RW1.49 - Finalize RFC Package
	■ W1.49.1550	RW1.49 - Release for Construction (RFC) Submittal to CJV	0	0		10-Jan-19	143			◆ RW1.49 - Rellease for Construction (RFC) Submittal to CUV
	■ W1.49.1560	RW1.49 - CJV Document Processing	5	5	11-Jan-19	17-Jan-19	143			I RW1:49 - CJV Document Processing
	■ W1.49.1570	RW1.49 - Release for Construction (RFC) Submittal to CDOT	0	0		17-Jan-19	143			● RW1,49 - Release for Construction (RFC) Submittal to CDOT
	W 1.49.1580	RW1.49 - CDOT Review - RFC	15	15	18-Jan-19	07-Feb-19	143			□ RW1.49 - CDOT Review - RFC
	W1.49.1590	RW1.49 - Comment Resolution Meeting	1	1	08-Feb-19	08-Feb-19	143			I RW1.49 - Comment Resolution Meeting
	■ W1.49.1600	RW1.49 - Acceptance	0	0		08-Feb-19	143			♦ RW1.49 - Acceptance:
	■ W1.49.1610	RW1.49 - Final	5	5	11-Feb-19	15-Feb-19	143			II. RW:1.49 - Final
	W1.49.1620	RW1.49 - RFC Documents to Field	0	0		15-Feb-19	143			RW1.49 + RFC Documents to Field
	RW1.50 - South of Staplet		128	128	13-Aug-18	13-Feb-19	10		777777	
		leton Drive South - Structural Concept Reports / Plans	39	39	13-Aug-18		10			
	W1.50.1020	RW1.50 - Structural Concept Reports / Plans	39	39		05-Oct-18	10			RW1.50 - Structural Concept; Reports:/ Plans;
	W1.50.1000	RW1.50 - Preliminary Geotechnical Report	5	5	13-Aug-18	17-Aug-18	15			RW:1:50 - Preliminary Geotechnical Report
	W1.50.1010	RW1.50 - Conceptual Design / Layout	3	3	13-Aug-18	15-Aug-18	10			II. RW1.50 - Conceptual Design / Layout
	W1.50.1030	RW1.50 - Gorideptdat Design / Edyodt RW1.50 - Roadway Alignment / Profile	2	2	13-Aug-18	14-Aug-18	10			I RW1.50 - Roadway/Alignment / Profile
	W1.50.1040	RW1.50 - Concept Plans	5	5	16-Aug-18	22-Aug-18	10			I RW1;50 - Concept Plans
	W1.50.1050	RW1.50 - Concept Report	5	5	16-Aug-18	22-Aug-18	10			II: RW1:50 - Concept Report:
	W1.50.1060	RW1.50 - Prepare Concept Package	2	2	23-Aug-18	24-Aug-18	10			RW1:50 - Prepare Concept Package
	■ W1.50.1070	RW1.50 - QC / CJV / Interdiscipline	5	5	27-Aug-18	31-Aug-18	10	-1-1-1-1-1-		I RW1.50 - QC / CJV / Interdiscipline
	■ W1.50.1100	RW1.50 - Finalize Structural Concept Reports / Plans	6	6	04-Sep-18	11-Sep-18	10			1] RW1.50 - Finalize Structural Concept Reports / Plans
	W1.50.1110	RW1.50 - Submit Structural Concept Reports and Plans to CJV	0	0		11-Sep-18	10			♠ RW1.50 + Submit Structural Concept Reports and Plans to CUV
								<u> </u>		
Damainin	a Lovel of Effort	Pomoining Work								
	ŭ	Remaining Work	CFN	ITR/	AL 70			i		Ĉ ♥ Central 70
Actual Le	vel of Effort	Critical Remaining Work						i	Fire	
Actual Wo	ork $lack$	Milestone		ge 124 o				i		ont Range
	·		TASK f	filter: All	Activities			i	Mo	obility Group
<u> </u>										

		- 9 -	Rem Dur	Start	Finish	Total Float	2017	2018 2019 2020 2021 2022 2023
W 1.50.1140	RW1.50 - CJV Document Processing	5	5	12-Sep-18	18-Sep-18	10		■ RW:1:50 - CJV Dacument Processing;
■ W1.50.1170	RW1.50 - Submit Structural Concept Reports and Plans to CDOT	0	0		18-Sep-18	10		♠ RW1:50 - Submit Structural Concept Reports and Plans to CDOT.
<u></u> W1.50.1180	RW1.50 - CDOT Review	13	13	19-Sep-18	05-Oct-18	10		☐ RW1.50 -CDOT Review
■ W1.50.1240	RW1.50 - Comment Resolution Meeting (Optional)	11	1	05-Oct-18	05-Oct-18	10	1111	1 RW1.50 -Comment Resolution Meeting (Optional)
RW1.50 - South of St	apleton Drive South - Preliminary (30% Level) Plan Package	33	33	20-Aug-18	04-Oct-18	20	1111	: : : : : : : : : : : : : : : : : : :
W1.50.1210	RW1.50 - 30% Design	33	33	20-Aug-18	04-Oct-18	20	1111	
■ W1.50.1220	RW1.50 - Preliminary 30% Plan Package	5	5	20-Aug-18	24-Aug-18	20		II RW1:50 - Preliminary 30% Plan Package
■ W1.50.1270	RW1.50 - QC / CJV / Interdiscipline	5	5	27-Aug-18	31-Aug-18	20		I:RW1:50 -;QC /:CJV / Interdiscipline
W1.50.1280	RW1.50 - Finalize	6	6	04-Sep-18	11-Sep-18	20		1]: RW1.50 - Finalize
W1.50.1290	RW1.50 - Preliminary (30% Level)Plan Package Submittal	0	0	1	11-Sep-18	20		♦ RW1.50 - Preliminary (30% Level) Plan Package Submittal
W1.50.1300	RW1.50 - CJV Document Processing	4	4	12-Sep-18	17-Sep-18	20		RW1:50 - CJV Document Processing
W1.50.1310	RW1.50 - Submit Preliminary (30% Level) Plan Package to CDOT	0	0	.2 cop .c	17-Sep-18	20		♦ RW1:50 - Submit Preliminary (30%; Level) Plan Package to CDOT
	(co/c zerel). Idin adilage to eze :				σορ .σ			
■ W1.50.1320	RW1.50 - CDOT Review - 30%	13	13	18-Sep-18	04-Oct-18	20		□ RW1.50 - CDOT Review - 30%
W1.50.1350	RW1.50 - Comment Resolution Meeting (Optional)	1	1	04-Oct-18	04-Oct-18	20		1 RW1.50 - Comment Resolution Meeting (Optional)
	apleton Drive South - Final (100% Level) Plan Package	64	64		12-Dec-18	10		Collection (Option)
W1.50.1120	RW1.50 - 100% Design	64	64	12-Sep-18	12-Dec-18	10		DWI 50 1009 Florida
	Ţ.			· · · · · · · · · · · · · · · · · · ·				RW1.50 - 100% Design
W1.50.1150	RW1.50 - Final Geotechnical Report	5	5	12-Sep-18	18-Sep-18	18		: : : : : : : : : : : : : : : : : : :
W1.50.1160	RW1.50 - Roadway Geometry Check	3	3	12-Sep-18	14-Sep-18	18		I RW1.50 - Roadway Geometry Check
W1.50.1130	RW1.50 - Prepare 100% Design	10	10	24-Sep-18	05-Oct-18	10		Ü RW1.50 - Prepare: 100% Design;
W1.50.1190	RW1.50 - Internal 60% Design Package	0	0		05-Oct-18	10		♦ RW1.50 - Internal 60% Design Package
W1.50.1200	RW1.50 - Independent Design Check	5	5	08-Oct-18	12-Oct-18	10		I RW1.50 - Independent Design Check
W1.50.1230	RW1.50 - Comment Resolution Meeting	1	1	15-Oct-18	15-Oct-18	10		I RW1.50 - Соммелt Resolution Meeting
W1.50.1330	RW1.50 - Drawing Revisions (CADD)	3	3	18-Oct-18	22-Oct-18	10		I RW1,50 - Drawing Revisions (CADD)
W1.50.1340	RW1.50 - Design Revisions	3	3	18-Oct-18	22-Oct-18	10		I. RW1;50 - Design Revisions
W 1.50.1360	RW1.50 - Special Provisions	2	2	19-Oct-18	22-Oct-18	10		I RW1.50 - Special Provisions
W1.50.1370	RW1.50 - 100% Plan Package	5	5	23-Oct-18	29-Oct-18	10		II RW1.50 - 100% Plan Package
■ W1.50.1380	RW1.50 - QC / CJV / Interdiscipline	5	5	30-Oct-18	05-Nov-18	10		0 RW1.50 - QC / CJV / Interdiscipline
■ W1.50.1410	RW1.50 - Final Design	5	5	06-Nov-18	12-Nov-18	10	1111	11 RW1.50 - Final Design
W1.50.1420	RW1.50 - Submit Final (100% Level) Plan Package to CJV	0	0		12-Nov-18	10		♦ RW1.50 - Submit Final (100% Level) Plan Package to CJV
W1.50.1430	RW1.50 - CJV Document Processing	4	4	13-Nov-18	16-Nov-18	10		II RW/1/50 - CJV Document Processing
W1.50.1440	RW1.50 - Submit Final (100% Level) Plan Package to CDOT	0	0		16-Nov-18	10	1111	♦ RW1:50 - Submit Final (100%;Level) Plan Package to CDOT
W1.55.1116	1111 1.50 Cushiki iliai (100% 2010) Fiairi dakago to 050 F				10 1107 10		1111	
■ W1.50.1450	RW1.50 - CDOT Review - 100%	15	15	19-Nov-18	11-Dec-18	10		□ RW1.50 - CDOT Review - 100%
W1.50.1480	RW1.50 - Comment Resolution Meeting (Mandatory)	1	1	12-Dec-18	12-Dec-18	10	1111	I RW1.50 - Comment Resolution Meeting (Mandatory)
	apleton Drive South - Release for Construction (RFC)	48	48	06-Dec-18		10		
RW1.50 - South of Si						10		RW:1:50 - Release for Construction;(RFC)
		48	48	06-Dec-18	13-Feb-19		1 1 1 1	
W1.50.1460	RW1.50 - Release for Construction (RFC)	48 10	48 10	06-Dec-18	13-Feb-19 19-Dec-18	-	1 1 1 1	1 RW1/50 - Design/Drawings Revisions
W1.50.1460 W1.50.1470	RW1.50 - Release for Construction (RFC) RW1.50 - Design/Drawings Revisions	10	10	06-Dec-18	19-Dec-18	10		RW1:50 - Désign/Drawings Revisions RW1:50 - Undate Spécial Provisions
W1.50.1460 W1.50.1470 W1.50.1490	RW1.50 - Release for Construction (RFC) RW1.50 - Design/Drawings Revisions RW1.50 - Update Special Provisions	10 5	10 5	06-Dec-18 13-Dec-18	19-Dec-18 19-Dec-18	10 10		II. RW1,50 - Update Special Provisions
W1.50.1460 W1.50.1470 W1.50.1490 W1.50.1500	RW1.50 - Release for Construction (RFC) RW1.50 - Design/Drawings Revisions RW1.50 - Update Special Provisions RW1.50 - RFC Documents	10 5 3	10 5 3	06-Dec-18 13-Dec-18 20-Dec-18	19-Dec-18 19-Dec-18 24-Dec-18	10 10 10		II RW1:50 - Update Special Provisions II RW1:50 - RFC Documents
W1.50.1460 W1.50.1470 W1.50.1490 W1.50.1500 W1.50.1510	RW1.50 - Release for Construction (RFC) RW1.50 - Design/Drawings Revisions RW1.50 - Update Special Provisions RW1.50 - RFC Documents RW1.50 - QC / CJV / Interdiscipline	10 5 3 5	10 5 3 5	06-Dec-18 13-Dec-18 20-Dec-18 26-Dec-18	19-Dec-18 19-Dec-18 24-Dec-18 02-Jan-19	10 10 10 10		II RW1;50 - Update Special Provisions II RW1;50 - RFC Documents II RW1.50 - QC / CJV / Interdiscipline
W1.50.1460 W1.50.1470 W1.50.1490 W1.50.1500 W1.50.1510 W1.50.1540	RW1.50 - Release for Construction (RFC) RW1.50 - Design/Drawings Revisions RW1.50 - Update Special Provisions RW1.50 - RFC Documents RW1.50 - QC / CJV / Interdiscipline RW1.50 - Finalize RFC Package	10 5 3 5 5	10 5 3 5 5	06-Dec-18 13-Dec-18 20-Dec-18	19-Dec-18 19-Dec-18 24-Dec-18 02-Jan-19 09-Jan-19	10 10 10 10		II RW1:50 - Update Special Provisions II RW1:50 - RFC Documents II RW1.50 - QC / CJV / Interdiscipline II RW1.50 - Finalize RFC Package
W1.50.1460 W1.50.1470 W1.50.1490 W1.50.1500 W1.50.1510 W1.50.1540 W1.50.1550	RW1.50 - Release for Construction (RFC) RW1.50 - Design/Drawings Revisions RW1.50 - Update Special Provisions RW1.50 - RFC Documents RW1.50 - QC / CJV / Interdiscipline RW1.50 - Finalize RFC Package RW1.50 - Release for Construction (RFC) Submittal to CJV	10 5 3 5 5 0	10 5 3 5 5 0	06-Dec-18 13-Dec-18 20-Dec-18 26-Dec-18 03-Jan-19	19-Dec-18 19-Dec-18 24-Dec-18 02-Jan-19 09-Jan-19 09-Jan-19	10 10 10 10 10		II RW1:50 - Update Special Provisions II: RW1:50 - RFC Documents II: RW1:50 - QC /: QJV / Interdiscipline II: RW1:50 - Finalize RFC: Package ♣ RW1:50 - Release for Construction (RFC) Submittal to CJV
W1.50.1460 W1.50.1470 W1.50.1490 W1.50.1500 W1.50.1510 W1.50.1540 W1.50.1550 W1.50.1560	RW1.50 - Release for Construction (RFC) RW1.50 - Design/Drawings Revisions RW1.50 - Update Special Provisions RW1.50 - RFC Documents RW1.50 - QC / CJV / Interdiscipline RW1.50 - Finalize RFC Package RW1.50 - Release for Construction (RFC) Submittal to CJV RW1.50 - CJV Document Processing	10 5 3 5 5 0 4	10 5 3 5 5 0 4	06-Dec-18 13-Dec-18 20-Dec-18 26-Dec-18	19-Dec-18 19-Dec-18 24-Dec-18 02-Jan-19 09-Jan-19 09-Jan-19 15-Jan-19	10 10 10 10 10 10 10		II RW1.50 - Update Special Provisions II RW1.50 - RFC Documents II RW1.50 - QC / QJV / Interdiscipline II RW1.50 - Finalize RFC Package ♠ RW1.50 - Release for Construction (RFC) Submittal to CJV II RW1.50 - QJV Document Processing
W1.50.1460 W1.50.1470 W1.50.1490 W1.50.1500 W1.50.1510 W1.50.1540 W1.50.1550	RW1.50 - Release for Construction (RFC) RW1.50 - Design/Drawings Revisions RW1.50 - Update Special Provisions RW1.50 - RFC Documents RW1.50 - QC / CJV / Interdiscipline RW1.50 - Finalize RFC Package RW1.50 - Release for Construction (RFC) Submittal to CJV	10 5 3 5 5 0	10 5 3 5 5 0	06-Dec-18 13-Dec-18 20-Dec-18 26-Dec-18 03-Jan-19	19-Dec-18 19-Dec-18 24-Dec-18 02-Jan-19 09-Jan-19 09-Jan-19	10 10 10 10 10		II RW1:50 - Update Special Provisions II: RW1:50 - RFC Documents II: RW1:50 - QC /: QJV / Interdiscipline II: RW1:50 - Finalize RFC: Package ♣ RW1:50 - Release for Construction (RFC) Submittal to CJV
W1.50.1460 W1.50.1470 W1.50.1490 W1.50.1500 W1.50.1510 W1.50.1540 W1.50.1550 W1.50.1560 W1.50.1570	RW1.50 - Release for Construction (RFC) RW1.50 - Design/Drawings Revisions RW1.50 - Update Special Provisions RW1.50 - RFC Documents RW1.50 - QC / CJV / Interdiscipline RW1.50 - Finalize RFC Package RW1.50 - Release for Construction (RFC) Submittal to CJV RW1.50 - CJV Document Processing RW1.50 - Release for Construction (RFC) Submittal to CDOT	10 5 3 5 5 0 4	10 5 3 5 5 0 4 0	06-Dec-18 13-Dec-18 20-Dec-18 26-Dec-18 03-Jan-19	19-Dec-18 19-Dec-18 24-Dec-18 02-Jan-19 09-Jan-19 09-Jan-19 15-Jan-19	10 10 10 10 10 10 10 10		II RW1:50 - Update Special Provisions II : RW1:50 - RFC Documents II : RW1:50 - QC /: QJV / Interdiscipline II : RW1:50 - Finalize : RFC : Package II : RW1:50 - Finalize : RFC : Package II : RW1:50 - Release for Construction (RFC) Submittal to CJV II : RW1:50 - CJV Document Processing: II : RW1:50 - Release for Construction (RFC) : Submittal to CDOT
W1.50.1460 W1.50.1470 W1.50.1470 W1.50.1490 W1.50.1510 W1.50.1510 W1.50.1550 W1.50.1560 W1.50.1570 W1.50.1580	RW1.50 - Release for Construction (RFC) RW1.50 - Design/Drawings Revisions RW1.50 - Update Special Provisions RW1.50 - RFC Documents RW1.50 - QC / CJV / Interdiscipline RW1.50 - Finalize RFC Package RW1.50 - Release for Construction (RFC) Submittal to CJV RW1.50 - CJV Document Processing RW1.50 - Release for Construction (RFC) Submittal to CDOT	10 5 3 5 5 0 4 0	10 5 3 5 5 0 4 0	06-Dec-18 13-Dec-18 20-Dec-18 26-Dec-18 03-Jan-19 10-Jan-19	19-Dec-18 19-Dec-18 24-Dec-18 02-Jan-19 09-Jan-19 09-Jan-19 15-Jan-19 15-Jan-19	10 10 10 10 10 10 10 10		I RW1:50 - Update Special Provisions I RW1:50 - RFC Documents I RW1:50 - QC / CJV / Interdiscipline I RW1:50 - Finalize RFC Package ◆ RW1:50 - Release for Construction (RFC) Submittal to CJV I RW1:50 - CJV Document Processing ◆ RW1:50 - Release for Construction (RFC) Submittal to CDOT
W1.50.1460 W1.50.1470 W1.50.1470 W1.50.1500 W1.50.1510 W1.50.1540 W1.50.1550 W1.50.1560 W1.50.1570 W1.50.1580 W1.50.1590	RW1.50 - Release for Construction (RFC) RW1.50 - Design/Drawings Revisions RW1.50 - Update Special Provisions RW1.50 - RFC Documents RW1.50 - QC / CJV / Interdiscipline RW1.50 - Finalize RFC Package RW1.50 - Release for Construction (RFC) Submittal to CJV RW1.50 - CJV Document Processing RW1.50 - Release for Construction (RFC) Submittal to CDOT RW1.50 - CDOT Review - RFC RW1.50 - Comment Resolution Meeting	10 5 3 5 5 0 4 0	10 5 3 5 0 4 0	06-Dec-18 13-Dec-18 20-Dec-18 26-Dec-18 03-Jan-19	19-Dec-18 19-Dec-18 24-Dec-18 02-Jan-19 09-Jan-19 09-Jan-19 15-Jan-19 15-Jan-19 05-Feb-19	10 10 10 10 10 10 10 10 10		RW1.50 - Update Special Provisions RW1.50 - RFC Documents RW1.50 - RFC Documents RW1.50 - QC / GJV / Interdiscipline RW1.50 - Finalize RFC Package RW1.50 - Release for Construction (RFC) Submittal to CJV RW1.50 - CJV Document Processing RW1.50 - CJV Document Processing RW1.50 - Release for Construction (RFC) Submittal to CDOT
W1.50.1460 W1.50.1470 W1.50.1470 W1.50.1500 W1.50.1510 W1.50.1540 W1.50.1550 W1.50.1560 W1.50.1570 W1.50.1580 W1.50.1590 W1.50.1600	RW1.50 - Release for Construction (RFC) RW1.50 - Design/Drawings Revisions RW1.50 - Update Special Provisions RW1.50 - RFC Documents RW1.50 - QC / CJV / Interdiscipline RW1.50 - Finalize RFC Package RW1.50 - Release for Construction (RFC) Submittal to CJV RW1.50 - CJV Document Processing RW1.50 - Release for Construction (RFC) Submittal to CDOT RW1.50 - CDOT Review - RFC RW1.50 - Comment Resolution Meeting RW1.50 - Acceptance	10 5 3 5 5 0 4 0	10 5 3 5 0 4 0	06-Dec-18 13-Dec-18 20-Dec-18 26-Dec-18 03-Jan-19 10-Jan-19 16-Jan-19 06-Feb-19	19-Dec-18 19-Dec-18 24-Dec-18 02-Jan-19 09-Jan-19 15-Jan-19 15-Jan-19 05-Feb-19 06-Feb-19	10 10 10 10 10 10 10 10 10 10		RW1.50 - Update Special Provisions I RW1.50 - RFC Documents I RW1.50 - RFC Documents I RW1.50 - QC / CJV / Interdiscipline I RW1.50 - Finalize RFC Package NRW1.50 - Release for Construction (RFC) Submittal to CJV I RW1.50 - CJV Document Processing RW1.50 - CJV Document Processing RW1.50 - Release for Construction (RFC) Submittal to QDOT
W1.50.1460 W1.50.1470 W1.50.1470 W1.50.1500 W1.50.1510 W1.50.1540 W1.50.1550 W1.50.1560 W1.50.1570 W1.50.1580 W1.50.1590	RW1.50 - Release for Construction (RFC) RW1.50 - Design/Drawings Revisions RW1.50 - Update Special Provisions RW1.50 - RFC Documents RW1.50 - QC / CJV / Interdiscipline RW1.50 - Finalize RFC Package RW1.50 - Release for Construction (RFC) Submittal to CJV RW1.50 - CJV Document Processing RW1.50 - Release for Construction (RFC) Submittal to CDOT RW1.50 - CDOT Review - RFC RW1.50 - Comment Resolution Meeting	10 5 3 5 5 0 4 0	10 5 3 5 0 4 0	06-Dec-18 13-Dec-18 20-Dec-18 26-Dec-18 03-Jan-19 10-Jan-19	19-Dec-18 19-Dec-18 24-Dec-18 02-Jan-19 09-Jan-19 15-Jan-19 15-Jan-19 05-Feb-19 06-Feb-19	10 10 10 10 10 10 10 10 10		RW1.50 - Update Special Provisions RW1.50 - RFC Documents RW1.50 - RFC Documents RW1.50 - QC / GJV / Interdiscipline RW1.50 - Finalize RFC Package RW1.50 - Release for Construction (RFC) Submittal to CJV RW1.50 - CJV Document Processing RW1.50 - CJV Document Processing RW1.50 - Release for Construction (RFC) Submittal to CDOT
W1.50.1460 W1.50.1470 W1.50.1470 W1.50.1500 W1.50.1510 W1.50.1540 W1.50.1550 W1.50.1560 W1.50.1570 W1.50.1580 W1.50.1590 W1.50.1600	RW1.50 - Release for Construction (RFC) RW1.50 - Design/Drawings Revisions RW1.50 - Update Special Provisions RW1.50 - RFC Documents RW1.50 - QC / CJV / Interdiscipline RW1.50 - Finalize RFC Package RW1.50 - Release for Construction (RFC) Submittal to CJV RW1.50 - CJV Document Processing RW1.50 - Release for Construction (RFC) Submittal to CDOT RW1.50 - CDOT Review - RFC RW1.50 - Comment Resolution Meeting RW1.50 - Acceptance	10 5 3 5 5 0 4 0	10 5 3 5 0 4 0	06-Dec-18 13-Dec-18 20-Dec-18 26-Dec-18 03-Jan-19 10-Jan-19 16-Jan-19 06-Feb-19	19-Dec-18 19-Dec-18 24-Dec-18 02-Jan-19 09-Jan-19 15-Jan-19 15-Jan-19 05-Feb-19 06-Feb-19	10 10 10 10 10 10 10 10 10 10		RW1.50 - Update Special Provisions I RW1.50 - RFC Documents I RW1.50 - RFC Documents I RW1.50 - QC / CJV / Interdiscipline I RW1.50 - Finalize RFC Package NRW1.50 - Release for Construction (RFC) Submittal to CJV I RW1.50 - CJV Document Processing RW1.50 - CJV Document Processing RW1.50 - Release for Construction (RFC) Submittal to QDOT
W1.50.1460 W1.50.1470 W1.50.1470 W1.50.1490 W1.50.1500 W1.50.1510 W1.50.1540 W1.50.1550 W1.50.1560 W1.50.1570 W1.50.1580 W1.50.1600 W1.50.1600 W1.50.1610	RW1.50 - Release for Construction (RFC) RW1.50 - Design/Drawings Revisions RW1.50 - Update Special Provisions RW1.50 - RFC Documents RW1.50 - GC / CJV / Interdiscipline RW1.50 - Finalize RFC Package RW1.50 - Release for Construction (RFC) Submittal to CJV RW1.50 - CJV Document Processing RW1.50 - Release for Construction (RFC) Submittal to CDOT RW1.50 - CDOT Review - RFC RW1.50 - COMMENT RESOLUTION Meeting RW1.50 - Acceptance RW1.50 - Final RW1.50 - RFC Documents to Field	10 5 3 5 5 0 4 0	10 5 3 5 0 4 0 15 1 0 5	06-Dec-18 13-Dec-18 20-Dec-18 26-Dec-18 03-Jan-19 10-Jan-19 06-Feb-19 07-Feb-19	19-Dec-18 19-Dec-18 24-Dec-18 24-Dec-18 02-Jan-19 09-Jan-19 15-Jan-19 15-Jan-19 05-Feb-19 06-Feb-19 13-Feb-19 13-Feb-19 13-Feb-19	10 10 10 10 10 10 10 10 10 10 10		RW1.50 - Update Special Provisions I RW1.50 - RFC Documents RW1.50 - RFC Documents RW1.50 - QC / CJV / Interdiscipline I RW1.50 - Finalize RFC Package RW1.50 - Release for Construction (RFC) Submittal to CJV RW1.50 - CJV Document Processing RW1.50 - CJV Document Processing RW1.50 - Release for Construction (RFC) Submittal to QDOT RW1.50 - CDOT Review - RFC RW1.50 - CDOT Review - RFC RW1.50 - Comment Resolution Meeting RW1.50 - Acceptance I RW1.50 - Final
W1.50.1460 W1.50.1470 W1.50.1490 W1.50.1500 W1.50.1510 W1.50.1550 W1.50.1560 W1.50.1570 W1.50.1580 W1.50.1590 W1.50.1600 W1.50.1610 W1.50.1620 RW1.50.4 South of Sta	RW1.50 - Release for Construction (RFC) RW1.50 - Design/Drawings Revisions RW1.50 - Update Special Provisions RW1.50 - RFC Documents RW1.50 - GC / CJV / Interdiscipline RW1.50 - Finalize RFC Package RW1.50 - Release for Construction (RFC) Submittal to CJV RW1.50 - CJV Document Processing RW1.50 - Release for Construction (RFC) Submittal to CDOT RW1.50 - CDOT Review - RFC RW1.50 - COMMENT RESOLUTION Meeting RW1.50 - Acceptance RW1.50 - Final RW1.50 - RFC Documents to Field	10 5 3 5 5 0 4 0 15 1 0 5	10 5 3 5 0 4 0 15 1 0 5	06-Dec-18 13-Dec-18 20-Dec-18 26-Dec-18 03-Jan-19 10-Jan-19 06-Feb-19 07-Feb-19	19-Dec-18 19-Dec-18 24-Dec-18 02-Jan-19 09-Jan-19 15-Jan-19 15-Jan-19 05-Feb-19 06-Feb-19 13-Feb-19 13-Feb-19	10 10 10 10 10 10 10 10 10 10 10		RW1.50 - Update Special Provisions I RW1.50 - RFC Documents RW1.50 - RFC Documents RW1.50 - QC / CJV / Interdiscipline I RW1.50 - Finalize RFC Package RW1.50 - Release for Construction (RFC) Submittal to CJV RW1.50 - CJV Document Processing RW1.50 - CJV Document Processing RW1.50 - Release for Construction (RFC) Submittal to QDOT RW1.50 - CDOT Review - RFC RW1.50 - CDOT Review - RFC RW1.50 - Comment Resolution Meeting RW1.50 - Acceptance I RW1.50 - Final
W1.50.1460 W1.50.1470 W1.50.1490 W1.50.1500 W1.50.1510 W1.50.1550 W1.50.1560 W1.50.1570 W1.50.1580 W1.50.1590 W1.50.1600 W1.50.1610 W1.50.1620 RW1.50.4 South of Sta	RW1.50 - Release for Construction (RFC) RW1.50 - Design/Drawings Revisions RW1.50 - Update Special Provisions RW1.50 - RFC Documents RW1.50 - QC / CJV / Interdiscipline RW1.50 - Finalize RFC Package RW1.50 - Release for Construction (RFC) Submittal to CJV RW1.50 - CJV Document Processing RW1.50 - Release for Construction (RFC) Submittal to CDOT RW1.50 - CDOT Review - RFC RW1.50 - COMMENT RESOLUTION Meeting RW1.50 - Acceptance RW1.50 - Final RW1.50 - RFC Documents to Field	10 5 3 5 5 0 4 0 15 1 0 5 0	10 5 3 5 0 4 0 15 1 0 5 0	06-Dec-18 13-Dec-18 20-Dec-18 26-Dec-18 03-Jan-19 10-Jan-19 06-Feb-19 07-Feb-19	19-Dec-18 19-Dec-18 24-Dec-18 24-Dec-18 02-Jan-19 09-Jan-19 15-Jan-19 15-Jan-19 05-Feb-19 06-Feb-19 13-Feb-19 13-Feb-19 13-Feb-19	10 10 10 10 10 10 10 10 10 10 10 10 10		RW1.50 - Update Special Provisions I RW1.50 - RFC Documents RW1.50 - RFC Documents RW1.50 - QC / CJV / Interdiscipline I RW1.50 - Finalize RFC Package RW1.50 - Release for Construction (RFC) Submittal to CJV RW1.50 - CJV Document Processing RW1.50 - CJV Document Processing RW1.50 - Release for Construction (RFC) Submittal to QDOT RW1.50 - CDOT Review - RFC RW1.50 - CDOT Review - RFC RW1.50 - Comment Resolution Meeting RW1.50 - Acceptance I RW1.50 - Final
W1.50.1460 W1.50.1470 W1.50.1490 W1.50.1500 W1.50.1510 W1.50.1550 W1.50.1560 W1.50.1570 W1.50.1580 W1.50.1590 W1.50.1600 W1.50.1620 RW1.50.4 - South of Star	RW1.50 - Release for Construction (RFC) RW1.50 - Design/Drawings Revisions RW1.50 - Update Special Provisions RW1.50 - RFC Documents RW1.50 - QC / CJV / Interdiscipline RW1.50 - Finalize RFC Package RW1.50 - Release for Construction (RFC) Submittal to CJV RW1.50 - CJV Document Processing RW1.50 - Release for Construction (RFC) Submittal to CDOT RW1.50 - CDOT Review - RFC RW1.50 - COMMENT Resolution Meeting RW1.50 - Acceptance RW1.50 - Final RW1.50 - RFC Documents to Field pleton Drive South Stapleton Drive South - Structural Concept Reports / Plans	10 5 3 5 5 0 4 0 15 1 0 5 0	10 5 3 5 5 0 4 0 15 1 0 5 0 128 39	06-Dec-18 13-Dec-18 20-Dec-18 26-Dec-18 03-Jan-19 10-Jan-19 06-Feb-19 07-Feb-19 13-Aug-18	19-Dec-18 19-Dec-18 24-Dec-18 24-Dec-18 02-Jan-19 09-Jan-19 15-Jan-19 15-Jan-19 05-Feb-19 06-Feb-19 13-Feb-19 13-Feb-19 13-Feb-19 13-Feb-19 05-Oct-18	10 10 10 10 10 10 10 10 10 10 10 10 10		I RW1.50 - Update Special Provisions I RW1.50 - RFC Documents I RW1.50 - GC / GJV / Interdiscipline I RW1.50 - Finalize RFC Package RW1.50 - Release for Construction (RFC) Submittal to CJV I RW1.50 - CJV Document Processing RW1.50 - Release for Construction (RFC) Submittal to QDQT I RW1.50 - CDQT Review - RFC I RW1.50 - Comment Resolution Meeting RW1.50 - Acceptance I RW1.50 - Final RW1.50 - RFC Documents to Field
W1.50.1460 W1.50.1470 W1.50.1490 W1.50.1500 W1.50.1510 W1.50.1550 W1.50.1560 W1.50.1570 W1.50.1580 W1.50.1590 W1.50.1600 W1.50.1620 RW1.50A - South of Starwing W1.50A.1020 W1.50A.1020	RW1.50 - Release for Construction (RFC) RW1.50 - Design/Drawings Revisions RW1.50 - Update Special Provisions RW1.50 - RFC Documents RW1.50 - QC / CJV / Interdiscipline RW1.50 - Finalize RFC Package RW1.50 - Release for Construction (RFC) Submittal to CJV RW1.50 - CJV Document Processing RW1.50 - Release for Construction (RFC) Submittal to CDOT RW1.50 - CDOT Review - RFC RW1.50 - COOT Review - RFC RW1.50 - Comment Resolution Meeting RW1.50 - Acceptance RW1.50 - Final RW1.50 - RFC Documents to Field pleton Drive South Stapleton Drive South - Structural Concept Reports / Plans RW1.50A - Preliminary Geotechnical Report	10 5 3 5 5 0 4 0 15 1 0 5 0 128 39	10 5 3 5 5 0 4 0 15 1 0 5 0 128 39 39	06-Dec-18 13-Dec-18 20-Dec-18 26-Dec-18 03-Jan-19 10-Jan-19 06-Feb-19 07-Feb-19 13-Aug-18 13-Aug-18 13-Aug-18	19-Dec-18 19-Dec-18 24-Dec-18 02-Jan-19 09-Jan-19 15-Jan-19 15-Jan-19 05-Feb-19 06-Feb-19 13-Feb-19 13-Feb-19 13-Feb-19 13-Feb-19 05-Oct-18 17-Aug-18	10 10 10 10 10 10 10 10 10 10 10 10 10 1		II RW1.50 - Update Special Provisions II RW1.50 - RFC Documents II RW1.50 - RFC Documents II RW1.50 - GC / GJV / Interdiscipline II RW1.50 - Release for Construction (RFC) Submittal to CJV II RW1.50 - CJV Document Processing ■ RW1.50 - Release for Construction (RFC) Submittal to CJV II RW1.50 - Release for Construction (RFC) Submittal to CDOT II RW1.50 - Release for Construction (RFC) Submittal to CDOT II RW1.50 - CDOT Review - RFC II RW1.50 - Comment Resolution Meeting ■ RW1.50 - Acceptance III RW1.50 - Final ■ RW1.50 - RFC Documents to Field ■ RW1.50 - RFC Documents to Field ■ RW1.50A - Structural Concept Reports / Plans II RW1.50A - Preliminary Geotechnical Report
W1.50.1460 W1.50.1470 W1.50.1470 W1.50.1490 W1.50.1500 W1.50.1510 W1.50.1550 W1.50.1560 W1.50.1570 W1.50.1570 W1.50.1580 W1.50.1590 W1.50.1600 W1.50.1610 W1.50.1620 RW1.50A - South of Sta RW1.50A - South of Sta W1.50A.1020 W1.50A.1010	RW1.50 - Release for Construction (RFC) RW1.50 - Design/Drawings Revisions RW1.50 - Update Special Provisions RW1.50 - RFC Documents RW1.50 - GC / CJV / Interdiscipline RW1.50 - Finalize RFC Package RW1.50 - Release for Construction (RFC) Submittal to CJV RW1.50 - CJV Document Processing RW1.50 - Release for Construction (RFC) Submittal to CDOT RW1.50 - CDOT Review - RFC RW1.50 - COMMENT Resolution Meeting RW1.50 - Acceptance RW1.50 - Final RW1.50 - Final RW1.50 - RFC Documents to Field pleton Drive South Stapleton Drive South - Structural Concept Reports / Plans RW1.50A - Preliminary Geotechnical Report RW1.50A - Conceptual Design / Layout	10 5 3 5 5 0 4 0 15 1 0 5 0 128 39 39 5 3	10 5 3 5 5 0 4 0 15 1 0 5 0 128 39 5 39 5 3	06-Dec-18 13-Dec-18 20-Dec-18 26-Dec-18 03-Jan-19 10-Jan-19 06-Feb-19 07-Feb-19 13-Aug-18 13-Aug-18 13-Aug-18 13-Aug-18 13-Aug-18	19-Dec-18 19-Dec-18 24-Dec-18 24-Dec-18 02-Jan-19 09-Jan-19 15-Jan-19 15-Jan-19 05-Feb-19 06-Feb-19 13-Feb-19 13-Feb-19 13-Feb-19 05-Oct-18 17-Aug-18	10 10 10 10 10 10 10 10 10 10 10 10 10 1		RW1.50 - Update Special Provisions RW1.50 - RFC Documents RW1.50 - RFC Documents RW1.50 - RFC Documents RW1.50 - Finalize RFC Package RW1.50 - Release for Construction (RFC) Submittal to CJV RW1.50 - Release for Construction (RFC) Submittal to CJV RW1.50 - Release for Construction (RFC) Submittal to CDOT RW1.50 - Release for Construction (RFC) Submittal to CDOT RW1.50 - CDOT Review - RFC RW1.50 - Comment Resolution Meeting RW1.50 - Acceptance RW1.50 - Acceptance RW1.50 - RFC Documents to Field RW1.50 - RFC Documents to Field RW1.50 - RFC Documents to Field RW1.50A - Structural Concept Reports / Plans RW1.50A - Conceptual Design / Layout
W1.50.1460 W1.50.1470 W1.50.1470 W1.50.1490 W1.50.1500 W1.50.1510 W1.50.1550 W1.50.1560 W1.50.1570 W1.50.1570 W1.50.1580 W1.50.1600 W1.50.1600 W1.50.1620 RW1.50A - South of Sta RW1.50A - South of Sta W1.50A.1020 W1.50A.1030	RW1.50 - Release for Construction (RFC) RW1.50 - Design/Drawings Revisions RW1.50 - Update Special Provisions RW1.50 - RFC Documents RW1.50 - GC / CJV / Interdiscipline RW1.50 - Finalize RFC Package RW1.50 - Release for Construction (RFC) Submittal to CJV RW1.50 - CJV Document Processing RW1.50 - Release for Construction (RFC) Submittal to CDOT RW1.50 - CDOT Review - RFC RW1.50 - COOT Review - RFC RW1.50 - Acceptance RW1.50 - Final RW1.50 - Final RW1.50 - RFC Documents to Field pleton Drive South Stapleton Drive South - Structural Concept Reports / Plans RW1.50A - Preliminary Geotechnical Report RW1.50A - Roadway Alignment / Profile	10 5 3 5 5 0 4 0 15 1 0 5 0 128 39 39 5 3	10 5 3 5 5 0 4 0 15 1 0 5 0 128 39 5 3 2	06-Dec-18 13-Dec-18 20-Dec-18 26-Dec-18 03-Jan-19 10-Jan-19 06-Feb-19 07-Feb-19 13-Aug-18 13-Aug-18 13-Aug-18 13-Aug-18 13-Aug-18 13-Aug-18	19-Dec-18 19-Dec-18 24-Dec-18 24-Dec-18 02-Jan-19 09-Jan-19 15-Jan-19 15-Jan-19 06-Feb-19 06-Feb-19 13-Feb-19	10 10 10 10 10 10 10 10 10 10 10 10 10 1		II. RW1;50 - Update;Special Provisions II. RW1;50 - RFC;Documents II. RW1;50 - QC / GJV / Interdiscipline III. RW1;50 - GQC / GJV / Interdiscipline III. RW1;50 - Release for Construction (RFC) Submittal to CJV III. RW1;50 - CJV Document Processing III. RW1;50 - Release for Construction (RFC) Submittal to CDOT III. RW1;50 - Release for Construction (RFC) Submittal to CDOT III. RW1;50 - CJV Document Resolution Meeting III. RW1;50 - Comment Resolution Meeting III. RW1;50 - Acceptance III. RW1;50 - Final III. RW1;50 - RFC Documents to Field III. RW1;50 - RFC Documents to Field III. RW1;50 - RFC Documents to Field III. RW1;50 - RFC Documents to Field III. RW1;50 - RFC Documents to Field III. RW1;50 - RFC Documents to Field III. RW1;50 - RFC Documents to Field
W1.50.1460 W1.50.1470 W1.50.1470 W1.50.1490 W1.50.1500 W1.50.1510 W1.50.1550 W1.50.1560 W1.50.1570 W1.50.1570 W1.50.1600 W1.50.1600 W1.50.1610 W1.50.1620 RW1.50A - South of Sta RW1.50A - South of Sta W1.50A.1020 W1.50A.1030 W1.50A.1030 W1.50A.1040	RW1.50 - Release for Construction (RFC) RW1.50 - Design/Drawings Revisions RW1.50 - Update Special Provisions RW1.50 - RFC Documents RW1.50 - RFC Documents RW1.50 - Finalize RFC Package RW1.50 - Release for Construction (RFC) Submittal to CJV RW1.50 - CJV Document Processing RW1.50 - Release for Construction (RFC) Submittal to CDOT RW1.50 - CDOT Review - RFC RW1.50 - Comment Resolution Meeting RW1.50 - Acceptance RW1.50 - Final RW1.50 - Final RW1.50 - RFC Documents to Field pleton Drive South Stapleton Drive South - Structural Concept Reports / Plans RW1.50A - Preliminary Geotechnical Report RW1.50A - Roadway Alignment / Profile RW1.50A - Concept Plans	10 5 3 5 5 0 4 0 15 1 0 5 0 128 39 39 5 3 2 5	10 5 3 5 5 0 4 0 15 1 0 5 0 128 39 5 3 2 5	06-Dec-18 13-Dec-18 20-Dec-18 26-Dec-18 03-Jan-19 10-Jan-19 06-Feb-19 07-Feb-19 13-Aug-18 13-Aug-18 13-Aug-18 13-Aug-18 13-Aug-18 13-Aug-18 13-Aug-18 13-Aug-18	19-Dec-18 19-Dec-18 24-Dec-18 24-Dec-18 02-Jan-19 09-Jan-19 15-Jan-19 15-Jan-19 05-Feb-19 06-Feb-19 13-Feb-19 13-Feb-19 13-Feb-19 05-Oct-18 17-Aug-18 15-Aug-18 14-Aug-18 22-Aug-18	10 10 10 10 10 10 10 10 10 10 10 10 10 1		II RW1.50 - Update Special Provisions II RW1.50 - RFC Documents II RW1.50 - QC / QJV / Interdiscipline II RW1.50 - Finalize:RFC:Rackage II RW1.50 - Release for Construction (RFC) Submittal to CJV II RW1.50 - CJV Document Processing II RW1.50 - Release for Construction (RFC) Submittal to CDOT II RW1.50 - CDOT Review - RFC II RW1.50 - Comment Resolution Meeting II RW1.50 - Acceptance III RW1.50 - Final III RW1.50 - Final III RW1.50 - RFC Documents to Field: III RW1.50 - RFC Documents To Field: III RW1.50 - RFC Documents To Field: III RW1.50 - RFC Documents To Field: III RW1.50 - RFC Documents To Field: III RW1.50 - RFC Documents To Field: III RW1.50 - RFC Documents To Field: III RW1.50 - RFC Documents To Field: III RW1.50 - RFC Documents To Field: III RW1.50 - RFC Documents To Field: III RW1.50 - Rocadway Alignment To Profile III RW1.50 - Rocadway Alignment To Profile III RW1.50 - Concept Plans:
W1.50.1460 W1.50.1470 W1.50.1470 W1.50.1490 W1.50.1500 W1.50.1510 W1.50.1550 W1.50.1560 W1.50.1570 W1.50.1570 W1.50.1600 W1.50.1600 W1.50.1610 W1.50.1620 RW1.50A - South of Sta RW1.50A - South of Sta W1.50A.1020 W1.50A.1030 W1.50A.1040 W1.50A.1050	RW1.50 - Release for Construction (RFC) RW1.50 - Design/Drawings Revisions RW1.50 - Update Special Provisions RW1.50 - RFC Documents RW1.50 - RFC Documents RW1.50 - Finalize RFC Package RW1.50 - Release for Construction (RFC) Submittal to CJV RW1.50 - CJV Document Processing RW1.50 - Release for Construction (RFC) Submittal to CDOT RW1.50 - Release for Construction (RFC) Submittal to CDOT RW1.50 - CDOT Review - RFC RW1.50 - Comment Resolution Meeting RW1.50 - Acceptance RW1.50 - Final RW1.50 - Final RW1.50 - RFC Documents to Field pleton Drive South Stapleton Drive South - Structural Concept Reports / Plans RW1.50A - Preliminary Geotechnical Report RW1.50A - Conceptual Design / Layout RW1.50A - Concept Plans RW1.50A - Concept Report	10 5 3 5 5 0 4 0 15 1 0 5 0 128 39 39 5 3 2 5 5	10 5 3 5 5 0 4 0 15 1 0 5 0 128 39 5 3 2 5 5	06-Dec-18 13-Dec-18 20-Dec-18 26-Dec-18 03-Jan-19 10-Jan-19 06-Feb-19 07-Feb-19 13-Aug-18 13-Aug-18 13-Aug-18 13-Aug-18 13-Aug-18 13-Aug-18 13-Aug-18 13-Aug-18 13-Aug-18 13-Aug-18 13-Aug-18	19-Dec-18 19-Dec-18 19-Dec-18 24-Dec-18 02-Jan-19 09-Jan-19 09-Jan-19 15-Jan-19 15-Jan-19 06-Feb-19 06-Feb-19 13-Feb-19 13-Feb-19 13-Feb-19 13-Feb-19 13-Fab-19 13-Fab-19 13-Fab-19 13-Fab-19 13-Fab-19 13-Fab-19 25-Oct-18 17-Aug-18 15-Aug-18 12-Aug-18 22-Aug-18	10 10 10 10 10 10 10 10 10 10 10 10 10 1		I RW1:50 - Update Special Provisions I RW1:50 - RFC:Documents I RW1:50 - RFC:Documents I RW1:50 - QC / CJV / Interdiscipline I RW1:50 - Release for Construction (RFC) Submittal to CJV II RW1:50 - Release for Construction (RFC) Submittal to CJV II RW1:50 - CJV Document Processing ★ RW1:50 - Release for Construction (RFC) Submittal to CDOT II RW1:50 - CDOT Review - RFC I RW1:50 - Comment Resolution Meeting ★ RW1:50 - Acceptance II RW1:50 - Final ★ RW1:50 - RFC Documents to Field I RW1:50 - RFC Documents to Field I RW1:50A - Preliminary Geotechnical Report RFC RW1:50A - Preliminary Geotechnical Report RFC RW1:50A - Roadway Alignment / Profile I RW1:50A - Concept Plans I RW1:50A - C
W1.50.1460 W1.50.1470 W1.50.1470 W1.50.1490 W1.50.1500 W1.50.1510 W1.50.1550 W1.50.1560 W1.50.1560 W1.50.1570 W1.50.1570 W1.50.1600 W1.50.1600 W1.50.1610 W1.50.1620 RW1.50A - South of Sta RW1.50A - South of Sta W1.50A.1020 W1.50A.1030 W1.50A.1040 W1.50A.1050 W1.50A.1050 W1.50A.1050	RW1.50 - Release for Construction (RFC) RW1.50 - Design/Drawings Revisions RW1.50 - Update Special Provisions RW1.50 - RFC Documents RW1.50 - RFC Documents RW1.50 - Finalize RFC Package RW1.50 - Release for Construction (RFC) Submittal to CJV RW1.50 - CJV Document Processing RW1.50 - Release for Construction (RFC) Submittal to CDOT RW1.50 - Release for Construction (RFC) Submittal to CDOT RW1.50 - CDOT Review - RFC RW1.50 - Comment Resolution Meeting RW1.50 - Acceptance RW1.50 - Final RW1.50 - Final RW1.50 - Final RW1.50 - RFC Documents to Field pleton Drive South Stapleton Drive South - Structural Concept Reports / Plans RW1.50A - Structural Concept Reports / Plans RW1.50A - Preliminary Geotechnical Report RW1.50A - Conceptual Design / Layout RW1.50A - Concept Plans RW1.50A - Concept Report RW1.50A - Concept Report RW1.50A - Prepare Concept Package	10 5 3 5 5 0 4 0 15 1 0 5 0 128 39 39 5 3 2 5 5	10 5 3 5 5 0 4 0 15 1 0 5 0 128 39 39 5 5 2	06-Dec-18 13-Dec-18 20-Dec-18 26-Dec-18 03-Jan-19 10-Jan-19 16-Jan-19 06-Feb-19 07-Feb-19 13-Aug-18	19-Dec-18 19-Dec-18 24-Dec-18 24-Dec-18 02-Jan-19 09-Jan-19 15-Jan-19 15-Jan-19 05-Feb-19 06-Feb-19 13-Feb-19 13-Feb-19 05-Oct-18 17-Aug-18 15-Aug-18 22-Aug-18 24-Aug-18	10 10 10 10 10 10 10 10 10 10 10 10 10 1		II. RW1;50 - Update Special Provisions II. RW1;50 - RFC;Documents II. RW1,50 - GC / CJV / Interdiscipline II. RW1,50 - Hinalize;RFC;Package III. RW1,50 - Release for Construction (RFC) Submittal to CJV III. RW1;50 - CJV Document Processing III. RW1;50 - Release for Construction;(RFC);Submittal to CDOT III. RW1;50 - Release for Construction;(RFC);Submittal to CDOT III. RW1,50 - CDOT;Review - RFC III. RW1,50 - Comment Resolution Meeting III. RW1,50 - Acceptance III. RW1;50 - RFC Documents to Field: III. RW1;50 - RFC Documents to Field: III. RW1,50A - Preliminary Geotechnical Report III. RW1,50A - Gonceptual Design / Layout III. RW1,50A - Roadway Alignment / Profile III. RW1,50A - Concept Report III. RW1,50A - Concept Report III. RW1,50A - Concept Report III. RW1,50A - Concept Report III. RW1,50A - Concept Report III. RW1,50A - Prepare Concept Package
W1.50.1460 W1.50.1470 W1.50.1470 W1.50.1490 W1.50.1500 W1.50.1510 W1.50.1550 W1.50.1560 W1.50.1570 W1.50.1570 W1.50.1600 W1.50.1600 W1.50.1610 W1.50.1620 RW1.50A - South of Sta RW1.50A - South of Sta W1.50A.1020 W1.50A.1030 W1.50A.1040 W1.50A.1050	RW1.50 - Release for Construction (RFC) RW1.50 - Design/Drawings Revisions RW1.50 - Update Special Provisions RW1.50 - RFC Documents RW1.50 - RFC Documents RW1.50 - Finalize RFC Package RW1.50 - Release for Construction (RFC) Submittal to CJV RW1.50 - CJV Document Processing RW1.50 - Release for Construction (RFC) Submittal to CDOT RW1.50 - Release for Construction (RFC) Submittal to CDOT RW1.50 - CDOT Review - RFC RW1.50 - Comment Resolution Meeting RW1.50 - Acceptance RW1.50 - Final RW1.50 - Final RW1.50 - RFC Documents to Field pleton Drive South Stapleton Drive South - Structural Concept Reports / Plans RW1.50A - Preliminary Geotechnical Report RW1.50A - Conceptual Design / Layout RW1.50A - Concept Plans RW1.50A - Concept Report	10 5 3 5 5 0 4 0 15 1 0 5 0 128 39 39 5 3 2 5 5	10 5 3 5 5 0 4 0 15 1 0 5 0 128 39 5 3 2 5 5	06-Dec-18 13-Dec-18 20-Dec-18 26-Dec-18 03-Jan-19 10-Jan-19 16-Jan-19 06-Feb-19 07-Feb-19 13-Aug-18	19-Dec-18 19-Dec-18 19-Dec-18 24-Dec-18 02-Jan-19 09-Jan-19 09-Jan-19 15-Jan-19 15-Jan-19 06-Feb-19 06-Feb-19 13-Feb-19 13-Feb-19 13-Feb-19 13-Feb-19 13-Faug-18 15-Aug-18 15-Aug-18 22-Aug-18	10 10 10 10 10 10 10 10 10 10 10 10 10 1		I RW1:50 - Update Special Provisions I RW1:50 - RFC:Documents I RW1:50 - RFC:Documents I RW1:50 - QC / CJV / Interdiscipline I RW1:50 - Release for Construction (RFC) Submittal to CJV II RW1:50 - Release for Construction (RFC) Submittal to CJV II RW1:50 - CJV Document Processing ★ RW1:50 - Release for Construction (RFC) Submittal to CDOT II RW1:50 - CDOT Review - RFC I RW1:50 - Comment Resolution Meeting ★ RW1:50 - Acceptance II RW1:50 - Final ★ RW1:50 - RFC Documents to Field I RW1:50 - RFC Documents to Field I RW1:50A - Preliminary Geotechnical Report RFC RW1:50A - Preliminary Geotechnical Report RFC RW1:50A - Roadway Alignment / Profile I RW1:50A - Concept Plans I RW1:50A - C
W1.50.1460 W1.50.1470 W1.50.1470 W1.50.1490 W1.50.1500 W1.50.1510 W1.50.1540 W1.50.1550 W1.50.1560 W1.50.1570 W1.50.1570 W1.50.1600 W1.50.1600 W1.50.1610 W1.50.1620 RW1.50A - South of Sta RW1.50A - South of Sta W1.50A.1020 W1.50A.1030 W1.50A.1040 W1.50A.1050 W1.50A.1050 W1.50A.1060 W1.50A.1060 W1.50A.1070	RW1.50 - Release for Construction (RFC) RW1.50 - Design/Drawings Revisions RW1.50 - Update Special Provisions RW1.50 - RFC Documents RW1.50 - RFC Documents RW1.50 - GC / GJV / Interdiscipline RW1.50 - Finalize RFC Package RW1.50 - Release for Construction (RFC) Submittal to CJV RW1.50 - CJV Document Processing RW1.50 - Release for Construction (RFC) Submittal to CDOT RW1.50 - CDOT Review - RFC RW1.50 - Comment Resolution Meeting RW1.50 - Acceptance RW1.50 - Final RW1.50 - Final RW1.50 - RFC Documents to Field pleton Drive South Stapleton Drive South Stapleton Drive South - Structural Concept Reports / Plans RW1.50A - Preliminary Geotechnical Report RW1.50A - Conceptual Design / Layout RW1.50A - Roadway Alignment / Profile RW1.50A - Concept Plans RW1.50A - Concept Report RW1.50A - Prepare Concept Package RW1.50A - Prepare Concept Package	10 5 3 5 5 0 4 0 15 1 0 5 0 128 39 39 5 3 2 5 5	10 5 3 5 5 0 4 0 15 1 0 5 0 128 39 39 5 5 2 5	06-Dec-18 13-Dec-18 20-Dec-18 26-Dec-18 26-Dec-18 03-Jan-19 10-Jan-19 16-Jan-19 07-Feb-19 13-Aug-18 13-Aug-18 13-Aug-18 13-Aug-18 13-Aug-18 13-Aug-18 13-Aug-18 13-Aug-18 13-Aug-18 13-Aug-18 13-Aug-18 23-Aug-18 23-Aug-18	19-Dec-18 19-Dec-18 24-Dec-18 24-Dec-18 02-Jan-19 09-Jan-19 15-Jan-19 15-Jan-19 05-Feb-19 06-Feb-19 13-Feb-19 13-Feb-19 05-Oct-18 17-Aug-18 15-Aug-18 22-Aug-18 24-Aug-18	10 10 10 10 10 10 10 10 10 10 10 10 10 1		RW1.50 - Update; Spedial Provisions RW1.50 - RFC Documents RW1.50 - RFC Documents RW1.50 - RFC Pockage PRW1.50 - RFC Package RW1.50 - Release for Construction (RFC) Submittal to CUV RW1.50 - Release for Construction (RFC) Submittal to CUV RW1.50 - Release for Construction (RFC) Submittal to CDOT RW1.50 - Release for Construction (RFC) Submittal to CDOT RW1.50 - CODOT; Review: RFC RW1.50 - Comment Resolution Meeting RW1.50 - Acceptance RW1.50 - Acceptance RW1.50 - Final RW1.50 - RFC Documents to Field RW1.50 - RFC Documents to Field RW1.50A - Reliminary Geotechnical Reports Plans RW1.50A - Reliminary Geotechnical Report RW1.50A - Concept Plans RW1.50A - Concept Plans RW1.50A - Roadway Alignment Profile RW1.50A - Concept Plans RW1.50A - Concept Report RW1.50A - Prepare Concept Plackage RW1.50A - Pr
W1.50.1460 W1.50.1470 W1.50.1470 W1.50.1500 W1.50.1510 W1.50.1550 W1.50.1560 W1.50.1570 W1.50.1570 W1.50.1600 W1.50.1610 W1.50.1620 RW1.50A - South of Sta RW1.50A - South of Sta W1.50A.1020 W1.50A.1030 W1.50A.1040 W1.50A.1050 W1.50A.1050 W1.50A.1050 W1.50A.1070 Remaining Level of Effort	RW1.50 - Release for Construction (RFC) RW1.50 - Design/Drawings Revisions RW1.50 - Update Special Provisions RW1.50 - RFC Documents RW1.50 - RFC Documents RW1.50 - Finalize RFC Package RW1.50 - Release for Construction (RFC) Submittal to CJV RW1.50 - CJV Document Processing RW1.50 - Release for Construction (RFC) Submittal to CDOT RW1.50 - Release for Construction (RFC) Submittal to CDOT RW1.50 - CDOT Review - RFC RW1.50 - Comment Resolution Meeting RW1.50 - Acceptance RW1.50 - Final RW1.50 - Final RW1.50 - Final RW1.50 - RFC Documents to Field pleton Drive South Stapleton Drive South - Structural Concept Reports / Plans RW1.50A - Structural Concept Reports / Plans RW1.50A - Preliminary Geotechnical Report RW1.50A - Roadway Alignment / Profile RW1.50A - Concept Plans RW1.50A - Concept Report RW1.50A - Prepare Concept Package RW1.50A - QC / CJV / Interdiscipline	10 5 3 5 5 0 4 0 15 1 0 5 0 128 39 39 5 3 2 5 5	10 5 3 5 5 0 4 0 15 1 0 5 0 128 39 39 5 5 2 5	06-Dec-18 13-Dec-18 20-Dec-18 26-Dec-18 26-Dec-18 03-Jan-19 10-Jan-19 16-Jan-19 07-Feb-19 13-Aug-18 13-Aug-18 13-Aug-18 13-Aug-18 13-Aug-18 13-Aug-18 13-Aug-18 13-Aug-18 13-Aug-18 13-Aug-18 13-Aug-18 23-Aug-18 23-Aug-18	19-Dec-18 19-Dec-18 24-Dec-18 24-Dec-18 02-Jan-19 09-Jan-19 15-Jan-19 15-Jan-19 05-Feb-19 06-Feb-19 13-Feb-19 13-Feb-19 05-Oct-18 17-Aug-18 15-Aug-18 22-Aug-18 24-Aug-18	10 10 10 10 10 10 10 10 10 10 10 10 10 1		RW1.50 - Update; Spedial Provisions RW1.50 - RFC Documents RW1.50 - RFC Documents RW1.50 - RFC Pockage PRW1.50 - RFC Package RW1.50 - Release for Construction (RFC) Submittal to CUV RW1.50 - Release for Construction (RFC) Submittal to CUV RW1.50 - Release for Construction (RFC) Submittal to CDOT RW1.50 - Release for Construction (RFC) Submittal to CDOT RW1.50 - CODOT; Review: RFC RW1.50 - Comment Resolution Meeting RW1.50 - Acceptance RW1.50 - Acceptance RW1.50 - Final RW1.50 - RFC Documents to Field RW1.50 - RFC Documents to Field RW1.50A - Reliminary Geotechnical Reports Plans RW1.50A - Reliminary Geotechnical Report RW1.50A - Concept Plans RW1.50A - Concept Plans RW1.50A - Roadway Alignment Profile RW1.50A - Concept Plans RW1.50A - Concept Report RW1.50A - Prepare Concept Plackage RW1.50A - Pr
W1.50.1460 W1.50.1470 W1.50.1470 W1.50.1490 W1.50.1500 W1.50.1510 W1.50.1540 W1.50.1550 W1.50.1560 W1.50.1570 W1.50.1570 W1.50.1600 W1.50.1600 W1.50.1610 W1.50.1620 RW1.50A - South of Sta RW1.50A - South of Sta W1.50A.1020 W1.50A.1030 W1.50A.1040 W1.50A.1050 W1.50A.1050 W1.50A.1060 W1.50A.1060 W1.50A.1070	RW1.50 - Release for Construction (RFC) RW1.50 - Design/Drawings Revisions RW1.50 - Update Special Provisions RW1.50 - RFC Documents RW1.50 - RFC Documents RW1.50 - GC / GJV / Interdiscipline RW1.50 - Finalize RFC Package RW1.50 - Release for Construction (RFC) Submittal to CJV RW1.50 - CJV Document Processing RW1.50 - Release for Construction (RFC) Submittal to CDOT RW1.50 - CDOT Review - RFC RW1.50 - Comment Resolution Meeting RW1.50 - Acceptance RW1.50 - Final RW1.50 - Final RW1.50 - RFC Documents to Field pleton Drive South Stapleton Drive South Stapleton Drive South - Structural Concept Reports / Plans RW1.50A - Preliminary Geotechnical Report RW1.50A - Conceptual Design / Layout RW1.50A - Roadway Alignment / Profile RW1.50A - Concept Plans RW1.50A - Concept Report RW1.50A - Prepare Concept Package RW1.50A - Prepare Concept Package	10 5 3 5 5 0 4 0 15 1 0 5 0 128 39 39 5 3 2 5 5 2 5	10 5 3 5 5 0 4 0 15 1 0 5 0 128 39 5 3 2 5 5 7 8 8 8 9 9 9 9 9 9 9 9 9 9 9 9 9	06-Dec-18 13-Dec-18 20-Dec-18 26-Dec-18 03-Jan-19 10-Jan-19 16-Jan-19 06-Feb-19 07-Feb-19 13-Aug-18 13-Aug-18 13-Aug-18 13-Aug-18 13-Aug-18 13-Aug-18 13-Aug-18 13-Aug-18 13-Aug-18 13-Aug-18	19-Dec-18 19-Dec-18 24-Dec-18 24-Dec-18 02-Jan-19 09-Jan-19 15-Jan-19 15-Jan-19 05-Feb-19 06-Feb-19 13-Feb-19 13-Feb-19 05-Oct-18 17-Aug-18 15-Aug-18 22-Aug-18 24-Aug-18	10 10 10 10 10 10 10 10 10 10 10 10 10 1		RW1.50 - Update Special Provisions RW1.50 - RFC Documents RW1.50 - GC / CJV / Interdiscipline RW1.50 - Reflease for Construction (RFC) Submittal to CJV RW1.50 - Release for Construction (RFC) Submittal to CJV RW1.50 - Release for Construction (RFC) Submittal to CDOT RW1.50 - Release for Construction (RFC) Submittal to CDOT RW1.50 - Release for Construction (RFC) Submittal to CDOT RW1.50 - RElease for Construction (RFC) Submittal to CDOT RW1.50 - RElease for Construction (RFC) Submittal to CDOT RW1.50 - RELEASE RW1.50 - REC RW1.50 - REC RELEASE RELEASE RW1.50 - RELEASE RELEASE RW1.50 - RELEASE RELEASE RW1.50 - RELEASE RELEASE RW1.50 - RELEASE RELEASE RW1.50 - RELEASE RELEASE RW1.50 - RELEASE RELEASE RW1.50 - RELEASE RELEASE RW1.50 - RELEASE RELEASE RW1.50 - RELEASE RELEASE RW1.50 - RW1.50 - RW1.50 - RW1.50 - RW1.50 - RW1.50 - RW1.50 - RW1.50 - RW1.50 - RW1.
W1.50.1460 W1.50.1470 W1.50.1470 W1.50.1500 W1.50.1510 W1.50.1540 W1.50.1550 W1.50.1560 W1.50.1570 W1.50.1580 W1.50.1590 W1.50.1600 W1.50.1610 W1.50.1620 RW1.50A - South of Sta RW1.50A - South of Sta W1.50A.1020 W1.50A.1030 W1.50A.1040 W1.50A.1050 W1.50A.1050 W1.50A.1070 Remaining Level of Effort	RW1.50 - Release for Construction (RFC) RW1.50 - Design/Drawings Revisions RW1.50 - Update Special Provisions RW1.50 - RFC Documents RW1.50 - RFC Documents RW1.50 - Finalize RFC Package RW1.50 - Release for Construction (RFC) Submittal to CJV RW1.50 - CJV Document Processing RW1.50 - Release for Construction (RFC) Submittal to CDOT RW1.50 - Release for Construction (RFC) Submittal to CDOT RW1.50 - CDOT Review - RFC RW1.50 - Comment Resolution Meeting RW1.50 - Acceptance RW1.50 - Final RW1.50 - Final RW1.50 - Final RW1.50 - RFC Documents to Field pleton Drive South Stapleton Drive South - Structural Concept Reports / Plans RW1.50A - Structural Concept Reports / Plans RW1.50A - Preliminary Geotechnical Report RW1.50A - Roadway Alignment / Profile RW1.50A - Concept Plans RW1.50A - Concept Report RW1.50A - Prepare Concept Package RW1.50A - QC / CJV / Interdiscipline	10 5 3 5 5 0 4 0 15 1 0 5 0 128 39 39 5 3 2 5 5 2 5	10 5 3 5 5 0 4 0 15 1 0 5 0 128 39 39 5 5 2 5	06-Dec-18 13-Dec-18 20-Dec-18 26-Dec-18 03-Jan-19 10-Jan-19 16-Jan-19 06-Feb-19 07-Feb-19 13-Aug-18 13-Aug-18 13-Aug-18 13-Aug-18 13-Aug-18 13-Aug-18 13-Aug-18 13-Aug-18 13-Aug-18 13-Aug-18 13-Aug-18 13-Aug-18 13-Aug-18	19-Dec-18 19-Dec-18 24-Dec-18 24-Dec-18 02-Jan-19 09-Jan-19 15-Jan-19 15-Jan-19 05-Feb-19 06-Feb-19 13-Feb-19 13-Feb-19 05-Oct-18 17-Aug-18 15-Aug-18 22-Aug-18 24-Aug-18	10 10 10 10 10 10 10 10 10 10 10 10 10 1		RW1.50 - Update; Spedial Provisions RW1.50 - RFC Documents RW1.50 - RFC Documents RW1.50 - RFC Pockage PRW1.50 - RFC Package RW1.50 - Release for Construction (RFC) Submittal to CUV RW1.50 - Release for Construction (RFC) Submittal to CUV RW1.50 - Release for Construction (RFC) Submittal to CDOT RW1.50 - Release for Construction (RFC) Submittal to CDOT RW1.50 - CODOT; Review: RFC RW1.50 - Comment Resolution Meeting RW1.50 - Acceptance RW1.50 - Acceptance RW1.50 - Final RW1.50 - RFC Documents to Field RW1.50 - RFC Documents to Field RW1.50A - Reliminary Geotechnical Reports Plans RW1.50A - Reliminary Geotechnical Report RW1.50A - Concept Plans RW1.50A - Concept Plans RW1.50A - Roadway Alignment Profile RW1.50A - Concept Plans RW1.50A - Concept Report RW1.50A - Prepare Concept Plackage RW1.50A - Pr



	6 0 5 0	04-Sep-18 12-Sep-18	11-Sep-18 11-Sep-18 18-Sep-18	10 10	19 19	J I RV	V1.50A - Finalize Structural Concep V1.50A - Submit Structural Concept	t Reports / Plans		471111	7 1 1 1 1 1 4	
5 0 13 1 33	5 0 13		18-Sep-18			♦ RW	V1.50A - Submit Structural Concept	Reports and Plans to C.I	<i>j</i>	1111111	1 1 1 1 1 1	1 1 1 1 1 1
13 1 33	0 13 1							inappina and i land to be	vi i i i i i i i i i	1 1 1 1 1 1 1 1		
13 1 33	0 13 1					-111111						
13 1 33	13 1			10			N1:50A - CJV Document Processin	~				
33	1		18-Sep-18	10		: : : ₩ RV	N1 50A - Submit Structural Concep	t Reports and Plans to CI	DOT	:::: ! :::		
33	1	19-Sep-18	05-Oct-18	10			W1.50A - CDOT Review					
	<u> </u>	05-Oct-18	05-Oct-18	10			W1.50A- Comment Resolution Me	etina (Ontional)				
	33	20-Aug-18		20			vv r. voa - comment resolution we	eting (Optional)				
33	33	20-Aug-18	04-Oct-18	20		⊟ B	W1.50A-30% Design					
5	5	20-Aug-18	24-Aug-18	20			1.50A - Preliminary 30% Plan Pack	age				
5	5	27-Aug-18	31-Aug-18	20			/1.50A - QC / CJV / Interdiscipline	Y				
6	6	04-Sep-18	11-Sep-18	20		I RV	V1.50A - Finalize					
0	0		11-Sep-18	20		♦ RV	V1.50A - Preliminary (30% Level)Pl	an Package Submittal				
4	4	12-Sep-18	17-Sep-18	20		I RV	W1:50A - CJV Document Processing	g: : : : : : : : : : : : : : : : : : :				
0	0		17-Sep-18	20		♦ RV	W1.50A - Submit Preliminary (30%	Level)Plan Package to CI	DOT			
13	13	18-Sep-18	04-Oct-18	20			W1.50A-CDOTReview + 30%					
1	1	04-Oct-18	04-Oct-18	20			W1.50A - Comment Resolution Me	eting (Optional)				
	64	12-Sep-18		10								
64	64	12-Sep-18	12-Dec-18	10			RW1.50A - 100% Design					
5	5	12-Sep-18	18-Sep-18	18			N1:50A - Final Geotechnical Repor					
3	3	12-Sep-18	14-Sep-18	18			V1.50A - Roadway Geometry Chec	Ki i i i i i i i i i i i i i i i i i i				+
0	10	24-Sep-18	05-Oct-18 05-Oct-18	10			W1.50A - Prepare 100% Design W1.50A - Internal 60% Design Pac	kada				
5	5	08-Oct-18	12-Oct-18	10			RW 1.50A - Independent Design Che			:::: ! :::		
1	1	15-Oct-18	15-Oct-18	10			RW1:50A - Comment Resolution Me					
3	3	18-Oct-18	22-Oct-18	10			RW1.50A - Comment Revisions (CA)					
3	3	18-Oct-18	22-Oct-18	10			RW1.50A - Design Revisions	-+				
2	2	19-Oct-18	22-Oct-18	10			RW1.50A - Special Provisions					
5	5	23-Oct-18	29-Oct-18	10			RW1.50A - 100% Plan Package					
5	5	30-Oct-18	05-Nov-18	10			RW1.50A - QC / CJV / Interdisciplin	ne : : : : : : : : : : : : : : : : :				
5	5	06-Nov-18	12-Nov-18	10			RW1.50A - Final Design					
0	0		12-Nov-18	10			RW1.50A - Submit Final (100% Le	vel) Plan Package to CJ\	/:			
4	4	13-Nov-18	16-Nov-18	10			RW1 50A - CJV Document Proces	ssing				
0	0		16-Nov-18	10			RW1,50A - Submit Final (100% Le	evel) Plan Package to CD	ΦΤ : : : : : :			
										:::: ! :::		
15	15	19-Nov-18	11-Dec-18	10			I RW1 50A - CDOT Review - 100					
1	1	12-Dec-18	12-Dec-18	10			I RW1.50A - Comment Resolution	Meeting (Mandatory)				+
	48		13-Feb-19	10			DW/4/50/1/Dalatalatal					
48	48	06-Dec-18	13-Feb-19	10			RW1.50A - Release for Cons					
10 5	10 5	06-Dec-18 13-Dec-18	19-Dec-18 19-Dec-18	10			□ RW1,50A - Design/Drawings Re □ RW1,50A - Update Special Prov			: : : : ! : :		
3	3	20-Dec-18	24-Dec-18	10			RW1.50A - RFC Documents					
5	 5	26-Dec-18	02-Jan-19	10			I RW1.50A- ARC DOCUMENTS.	indine		++++		
5	5	03-Jan-19	09-Jan-19	10			RW1.50A - Finalize RFC Pack					
0	0	11 22	09-Jan-19	10			RW1.50A - Release for Constr	9 1 1 1 1 1 1 1 1 1 1 1 1 1	CJV			
4	4	10-Jan-19	15-Jan-19	10			RW1.50A - CJV Document Pro					
0	0		15-Jan-19	10			RW1,50A - Release for Constr	uction (RFO) Submittal to	СРОТ			
4.5		10.1	05.5.1.15		+++++++				+4-4-4-4-4-4-4-	÷÷÷∔∔		+++++
15	15	16-Jan-19	05-Feb-19	10			RW1.50A - CDOT Review - I					
1	1	06-Feb-19	06-Feb-19	10			I RW1.50A - Comment Resolu	uon weeting				
5	5	07-Feb-19	06-Feb-19 13-Feb-19	10			RW1.50A - Acceptance					
0	0	07-560-19	13-Feb-19 13-Feb-19	10			RW1.50A - RFC Documents	to Field				
130	130	13-Aug-18	15-Feb-19	23	++++++		TIVELOUA - THE DUCUMENTS				+ + - + - + - + - + -	++++
	39	13-Aug-18		23								
39	39			23			W1.53 - Structural Concept Report	s/Plans				
5	5	13-Aug-18	17-Aug-18	28								
3	3	13-Aug-18	15-Aug-18	23						:		
2	2	-	-	23						7. 11 11 11 11 11 11 11 11 11 11 11 11 11		
5 3 2	N	5 3 2	5 13-Aug-18 3 13-Aug-18	5 13-Aug-18 17-Aug-18 3 13-Aug-18 15-Aug-18 2 13-Aug-18 14-Aug-18	5 13-Aug-18 17-Aug-18 28 3 13-Aug-18 15-Aug-18 23 2 13-Aug-18 14-Aug-18 23	5 13-Aug-18 17-Aug-18 28 3 13-Aug-18 15-Aug-18 23 2 13-Aug-18 14-Aug-18 23	5 13-Aug-18 17-Aug-18 28 I RW 3 13-Aug-18 15-Aug-18 23 RW 2 13-Aug-18 14-Aug-18 23 RW	5 13-Aug-18 17-Aug-18 28 I RW1.53 - Prefiningly Geotechnical Reg 3 13-Aug-18 15-Aug-18 23 I RW1.53 - Conceptual Design / Layout 2 13-Aug-18 14-Aug-18 23 I RW1.53 - Roadway Alignment / Profile	5 13-Aug-18 17-Aug-18 28 II RW1.53 - Preliminary Geotechnical Report 3 13-Aug-18 15-Aug-18 23 RW1.53 - Conceptual Design / Layout 2 13-Aug-18 14-Aug-18 23 II RW1.53 - Roadway Alignment / Profile	5 13-Aug-18 17-Aug-18 28 I RW1.53 - Preliminary Geotechnical Report 3 13-Aug-18 15-Aug-18 23 I RW1.53 - Conceptual Design / Layout 2 13-Aug-18 14-Aug-18 23 I RW1.53 - Roadway Alignment / Profile	5 13-Aug-18 17-Aug-18 28 I RW1.53 Preliminary Geotechnical Report 3 13-Aug-18 15-Aug-18 23 RW1.53 Conceptual Design / Layout 2 13-Aug-18 14-Aug-18 23 I RW1.53 Roadway Alignment / Profile	5 13-Aug-18 17-Aug-18 28 II RW1.53 - Preliminary Geotechnical Report 3 13-Aug-18 15-Aug-18 23 RW1.53 - Conceptual Design / Layout 2 13-Aug-18 14-Aug-18 23 II RW1.53 - Roadway Alignment / Profile

◆ Milestone

Actual Work

Page 126 of 399 TASK filter: All Activities



Activity ID		Activity Name	Orgl Dur	Rem Dur	Start	Finish	Total							
,							Float 201		201			2022	2023	2024
	W1.53.1040	RW1.53 - Concept Plans	5	5	16-Aug-18	22-Aug-18	23	14 14 11		RW1,53 - Concept Plans				111141111444
	W1.53.1050	RW1.53 - Concept Report	5	5	16-Aug-18	22-Aug-18	23			RW1.53 - Concept Report			l::::::::	
	W1.53.1060	RW1.53 - Prepare Concept Package	2	2	23-Aug-18		23			RW1.53 - Prepare Concept Package				
	W1.53.1070	RW1.53 - QC / CJV / Interdiscipline	5	5	27-Aug-18	31-Aug-18	23			I RW1.53 - QC / CJV / Interdiscipline				
	W1.53.1100	RW1.53 - Finalize Structural Concept Reports / Plans	6	6	04-Sep-18	11-Sep-18	23				Reports / Plans			
	W1.53.1110	RW1.53 - Submit Structural Concept Reports and Plans to CJV	0	0		11-Sep-18	23			◆ RW1.53 + Submit Structural Concept				
						·								
	W 1.53.1140	RW1.53 - CJV Document Processing	5	5	12-Sep-18	18-Sep-18	23			I RW1.53 - CJV Dacument Processing				
	W1.53.1170	RW1.53 - Submit Structural Concept Reports and Plans to CDOT	0	0		18-Sep-18	23			RW1.53 - Submit Structural Concept	Reports and Plans to CDO	П : : : : : : : : : : : : : : : : : :	l::::::::	
	W1.53.1180	RW1.53 - CDOT Review	13	13	19-Sep-18	05-Oct-18	23			RW1.53 - CDOT Review				
	W1.53.1240	RW1.53 - Comment Resolution Meeting (Optional)	1	1	05-Oct-18	05-Oct-18	23			1 RW1.53 - Comment Resolution Mee	ting (Optional)		l:::::::::	
		pleton Drive North - Preliminary (30% Level) Plan Package	34	34	20-Aug-18		32							
	W1.53.1210	RW1.53 - 30% Design	34	34	20-Aug-18		32			RW1.53 - 30% Design				
	W1.53.1220	RW1.53 - Preliminary 30% Plan Package	5	5	20-Aug-18		32			RW1.53 - Preliminary 30% Plan Packa	ige::::::::::::		l::::::::	
	W1.53.1270	RW1.53 - QC / CJV / Interdiscipline RW1.53 - Finalize	5	5 6	27-Aug-18 04-Sep-18	31-Aug-18 11-Sep-18	32		-+-+-+-+-	RW1.53 - QC / CJV / Interdiscipline				-+
	W1.53.1280 W1.53.1290	RW1.53 - Preliminary (30% Level)Plan Package Submittal	0	0	04-Sep-16	11-Sep-18	32			RW1.53 - Preliminary (30% Level) Pla	n Podkogo Šubmittal			
	W1.53.1290 W1.53.1300	RW1.53 - CJV Document Processing	5	5	12-Sep-18	18-Sep-18	32			I RW1.53 - CJV Document Processing			.	
	W1.53.1310	RW1.53 - GJV Document Processing RW1.53 - Submit Preliminary (30% Level) Plan Package to CDOT	0	0	12-0ch-10	18-Sep-18	32			 RW1.53 - Cov Edeciment Processing RW1.53 - Submit Preliminary (30% L 		# : : : : : : : : : : : : : : :		
	W 1.33.1310	1177 1.30 - Submit Fremilinary (30 % Level) Hall Fackage (0 ODO)		U		10-3eh-10	32			, , , , , , , , , , , , , , , , , , ,	STORY INTO I AUTOMOBILI CITY			
	■ W1.53.1320	RW1.53 - CDOT Review - 30%	13	13	19-Sep-18	05-Oct-18	32			BW1.53 - CDOT Review - 30%				
	W1.53.1350	RW1.53 - Comment Resolution Meeting (Optional)	1	1	05-Oct-18	05-Oct-18	32		ttitit	1 RW1.53 - Comment Resolution Mee	ting (Optional)			
		pleton Drive North - Final (100% Level) Plan Package	65	65	12-Sep-18		23							
	■ W1.53.1120	RW1.53 - 100% Design	65	65	12-Sep-18	13-Dec-18	23			RW1.53 - 100% Design				
	W1.53.1150	RW1.53 - Final Geotechnical Report	5	5	12-Sep-18	18-Sep-18	31			RW1,53 - Final Geotechnical Report				
	W1.53.1160	RW1.53 - Roadway Geometry Check	3	3	12-Sep-18	14-Sep-18	31			RW1.53 - Roadway Geometry Check			I : : : : : : : : : :	
	W1.53.1130	RW1.53 - Prepare 100% Design	10	10	24-Sep-18	05-Oct-18	23	- - - - - - 		RW1.53 - Prepare 100% Design	,,,,,,,,,,,,,,,,,,,,,,,,,,,,,,,,,,,,,,			
	W1.53.1190	RW1.53 - Internal 60% Design Package	0	0	·	05-Oct-18	23			RW1.53 - Internal 60% Design Pack	age			
	■ W1.53.1200	RW1.53 - Independent Design Check	5	5	08-Oct-18	12-Oct-18	23			I RW1.53 - Independent Design Che	ck		.	
	W1.53.1230	RW1.53 - Comment Resolution Meeting	1	1	15-Oct-18	15-Oct-18	23			I RW1.53 - Comment Resolution Me	eting : : : : : : : : : : : : : : : : : : :			
	W1.53.1330	RW1.53 - Drawing Revisions (CADD)	3	3	18-Oct-18	22-Oct-18	23			RW1.53 - Drawing Revisions (CAE	(D)			
	W1.53.1340	RW1.53 - Design Revisions	3	3	18-Oct-18	22-Oct-18	23			RW1.53 - Design Revisions	, , , , , , , , , , , , , , , , , , ,			
	W1.53.1360	RW1.53 - Special Provisions	2	2	19-Oct-18	22-Oct-18	23			RW1.53 - Special Provisions			l : : : : : : : : :	
	W1.53.1370	RW1.53 - 100% Plan Package	5	5	23-Oct-18	29-Oct-18	23			I RW1.53 - 100% Plan Package				
	W1.53.1380	RW1.53 - QC / CJV / Interdiscipline	5	5	30-Oct-18	05-Nov-18	23				e::::::::::			
	W1.53.1410	RW1.53 - Final Design	5	5	06-Nov-18	12-Nov-18	23			1 RW1.53 - Final Design				
	W 1.53.1420	RW1.53 - Submit Final (100% Level) Plan Package to CJV	0	0		12-Nov-18	23			RW1.53 - Submit Final (100% Le	rel) Plan Package to CJV		l::::::::	
	W 1.53.1430	RW1.53 - CJV Document Processing	5	5	13-Nov-18	19-Nov-18	23			RW1.53 - CJV Document Proces	sing			
	W 1.53.1440	RW1.53 - Submit Final (100% Level) Plan Package to CDOT	0	0		19-Nov-18	23				vel) Plan Package to CDOT			
	W1.53.1450	RW1.53 - CDOT Review - 100%	15	15	20-Nov-18	12-Dec-18	23			□ RW1.53 - CDOT Review - 1009			l:::::::::	
	W1.53.1480	RW1.53 - Comment Resolution Meeting (Mandatory)	1	1	13-Dec-18	13-Dec-18	23			I RW1.53 - Comment Resolution	Meeting (Mandatory)			
		pleton Drive North - Release for Construction (RFC)	49	49	07-Dec-18		23							
	W1.53.1460	RW1.53 - Release for Construction (RFC)	49	49	07-Dec-18	15-Feb-19	23			RW1.53 - Release for Cons				
	W1.53.1470	RW1.53 - Design/Drawings Revisions	10	10	07-Dec-18	20-Dec-18	23			■ RW1.53 - Design/Drawings Rev			I : : : : : : : : : :	
	W1.53.1490	RW1.53 - Update Special Provisions	5	5	14-Dec-18	20-Dec-18	23			I RW1 53 - Update Special Provi	sions			
	W1.53.1500	RW1.53 - RFC Documents	3	3	21-Dec-18	26-Dec-18	23			I RW1.53 - RFC Documents	nline		-	
	W1.53.1510	RW1.53 - QC / CJV / Interdiscipline	5	5	27-Dec-18	03-Jan-19	23			RW1.53 - QC / CJV / Interdisc				
	W1.53.1540	RW1.53 - Finalize RFC Package RW1.53 - Release for Construction (RFC) Submittal to CJV	5	5	04-Jan-19	10-Jan-19	23			RW1.53 - Finalize RFC Packa	ř	W		
	W1.53.1550	,	0	0	11 lon 10	10-Jan-19	23			RW1.53 - Release for Constru		Y		
	W1.53.1560	RW1.53 - CJV Document Processing RW1.53 - Release for Construction (RFC) Submittal to CDOT	5	5	11-Jan-19	17-Jan-19	23					NOT.		
	W1.53.1570	nvv 1.33 - nelease for Construction (RFC) Submittal to CDOT	0	0		17-Jan-19	23			◆ RW1.53 - Release for Constru	ichori(med); Submittal (0:OL	,U1		
	W1.53.1580	RW1.53 - CDOT Review - RFC	15	15	18-Jan-19	07-Feb-19	23	- - - - -		□ RW1.53 - CDOT Review - F	;-;-:-:-:-:-:-:-:-:-:-:-:-:-:-:-:-:-:-:	+++++++++++++++++++++++++++++++++++++++	-	
	W1.53.1580 W1.53.1590	RW1.53 - Comment Resolution Meeting	13	1	08-Feb-19	08-Feb-19	23			RW1.53 - Comment Resolut				
	W1.53.1600	RW1.53 - Acceptance	0	0	00100-19	08-Feb-19	23			RW1.53 - Acceptance				
	W1.53.1610	RW1.53 - Final	5	5	11-Feb-19	15-Feb-19	23			RW1.53 + Final				
	W1.53.1620	RW1.53 - RFC Documents to Field	0	0	11.1.00.10	15-Feb-19	23			◆ RW1.53 - RFC Documents	o Field		 	
	RW1.51 - Eastbound on-r		130	130	13-Aug-18	15-Feb-19	124				T. (- T. T			
		on-ramp from Colorado - Structural Concept Reports / Plans	39	39		05-Oct-18	124							
	W1.51.1020	RW1.51 - Structural Concept Reports / Plans	39	39		05-Oct-18	124			RW1.51 - Structural Concept Repor	ts:/ Plans:		l:::::::::::::::::::::::::::::::::::::	
		The state of the s					1						• • • • • • • • • • • • • • • • • • • •	
F	Remaining Level of Effort	Remaining Work		ITD	AI 70						& ♥ Centra	170		
	Actual Level of Effort	Critical Remaining Work	CEN	IIK/	AL 70						co & Centra	11 / 0		
		Milestone	Pa	ige 127 d	of 399				Fro	ont Range				
<i>f</i>	notual VV UIR	Y IVIIIGGEOFIE			Activities					bility Group				





Activity ID		Activity Name	Orgl Dur	Rem Dur	Start	Finish	Total	17	20:	118 2019 2020 2021 2022 2023 2024
							Float 20		20 [.]	
	■ W1.51.1000	RW1.51 - Preliminary Geotechnical Report	5	5	13-Aug-18	17-Aug-18	108			I. RW:1.51 - Preliminary Geotechnical:Report
	₩1.51.1010	RW1.51 - Conceptual Design / Layout	3	3	13-Aug-18	15-Aug-18	103			II. RW1.51 + Conceptual Design / Layout
	■ W1.51.1030	RW1.51 - Roadway Alignment / Profile	2	2	13-Aug-18	14-Aug-18	103			RW1.51 + Roadway/Alignment/ Profile
	■ W1.51.1040	RW1.51 - Concept Plans	5	5	16-Aug-18	22-Aug-18	103			I: RW1:51 - Concept Plans
	■ W1.51.1050	RW1.51 - Concept Report	5	5	16-Aug-18	22-Aug-18	103			I RW1,51 - Concept Report
	W1.51.1060	RW1.51 - Prepare Concept Package	2	2	23-Aug-18	24-Aug-18	103			PW1:51: Prepare Concept Package
	■ W1.51.1070	RW1.51 - QC / CJV / Interdiscipline	5	5	27-Aug-18	31-Aug-18	124			I :RW1:51:-iQC /:CJV / Interdiscipline
	■ W1.51.1100	RW1.51 - Finalize Structural Concept Reports / Plans	6	6	04-Sep-18	11-Sep-18	124			1 RW1.51 - Finalize:Structural Concept:Reports / Plans
	₩1.51.1110	RW1.51 - Submit Structural Concept Reports and Plans to CJV	0	0		11-Sep-18	124			♠ RW1.51 - Şubmit Structural Concept Reports and Plans to CJV
	- W1 51 1140	DW4 54 O N/ Description	-		10.0 10	10 0 10	104			
	W1.51.1140	RW1.51 - CJV Document Processing	5	5	12-Sep-18	18-Sep-18	124 124			I RW1:51 - CJV Document Processing
	■ W1.51.1170	RW1.51 - Submit Structural Concept Reports and Plans to CDOT	0	0		18-Sep-18	124			♦ RW1;51 - Submit Structural Concept Reports and Plans to GDOT
	■ W1.51.1180	RW1.51 - CDOT Review	13	13	19-Sep-18	05-Oct-18	124			□ RW1.51 -:CDOT Review
	■ W1.51.1240	RW1.51 - Comment Resolution Meeting (Optional)	1	1	05-Oct-18	05-Oct-18	124		(- - - - - - - - - - - - - - 	J :RW1.51; -: Comment: Resolution Meeting (Optional)
	RW1.51 - Eastbound o	on-ramp from Colorado - Preliminary (30% Level) Plan Package	34	34	20-Aug-18	05-Oct-18	133			
	■ W1.51.1210	RW1.51 - 30% Design	34	34	20-Aug-18		133			■ RW1.51 - 30% Design
	₩1.51.1220	RW1.51 - Preliminary 30% Plan Package	5	5	20-Aug-18	24-Aug-18	103			IFRW1.51 - Preliminary 30% Plan Package
	₩1.51.1270	RW1.51 - QC / CJV / Interdiscipline	5	5	27-Aug-18		103			I RW1.51-QC/GJV/Interdiscipline
	₩1.51.1280	RW1.51 - Finalize	6	6	04-Sep-18	11-Sep-18	103		(- - - - - - - - - - - - - - - - - - -	10 RW1.51 + Finalize
	₩1.51.1290	RW1.51 - Preliminary (30% Level)Plan Package Submittal	0	0		11-Sep-18	103			♦ RW1.51 ÷ Preliminary;(30% Level)Plan:Package Submittal:
	₩1.51.1300	RW1.51 - CJV Document Processing	5	5	12-Sep-18	18-Sep-18	103			II RW1.51 - CJV Document Processing
	W1.51.1310	RW1.51 - Submit Preliminary (30% Level)Plan Package to CDOT	0	0		18-Sep-18	103			◆ RW1.51 - Submit Preliminary (30% Level)Plan Package to CDOT
	— W4 54 4000	DW4.54 ODOT During 9997	10		10.010	05.0.1.10	100			IN THE COURT OF A PARK
	W1.51.1320 W1.51.1350	RW1.51 - CDOT Review - 30% RW1.51 - Comment Resolution Meeting (Optional)	13	13	19-Sep-18 05-Oct-18	05-Oct-18 05-Oct-18	133 133			RW1.51 - CDOT Review - 30% RW1.51 - Comment Resolution Meeting (Optional)
		on-ramp from Colorado - Final (100% Level) Plan Package	65	65	12-Sep-18		124			τη την τ. 5τ - '- Ορτιπτιετιτ περοιαμού τνιθεμής (Ορφοτιαι)
	W1.51 - Eastbound o	RW1.51 - 100% Design			· · · · · ·	13-Dec-18				PW/4 51 1000/ Debiad
	W1.51.1120 W1.51.1150	-	65 5	65 5	12-Sep-18		124 132			RW:1.51 + 100% Design
		RW1.51 - Final Geotechnical Report	3		12-Sep-18	18-Sep-18	132			ID RW1/51 - Final Geotechnical Report
	W1.51.1160 W1.51.1130	RW1.51 - Roadway Geometry Check RW1.51 - Prepare 100% Design	10	3 10	12-Sep-18 24-Sep-18	14-Sep-18 05-Oct-18	124			U RW1.51 - Roadway Geometry Check □ RW1.51 - Prepare 100% Design
	W1.51.1190	RW1.51 - Frepare 100% Design	0	0	24-3ep-16	05-Oct-18	124			
	W1.51.1190 W1.51.1200	RW1.51 - Internal 60% Design Flackage	5	5	08-Oct-18	12-Oct-18	124			
	W1.51.1230	RW1.51 - Independent Design Check RW1.51 - Comment Resolution Meeting	1	1	15-Oct-18	15-Oct-18	124			RW1.51 - Comment Resolution Meeting
	W1.51.1330	RW1.51 - Drawing Revisions (CADD)	3	3	18-Oct-18	22-Oct-18	124			I RW1:51 - Drawing Revisions (CADD)
	W1.51.1340	RW1.51 - Drawing Nevisions	3	3	18-Oct-18	22-Oct-18	124			I: RW1:51 - Design Revisions
	W1.51.1360	RW1.51 - Special Provisions	2	2	19-Oct-18	22-Oct-18	124			II. RW1:51 - Special Provisions
	W1.51.1370	RW1.51 - 100% Plan Package	5	5	23-Oct-18	29-Oct-18	124			It: RW1:51:-:100% Plan Package:
	W1.51.1380	RW1.51 - QC / CJV / Interdiscipline	5	5	30-Oct-18	05-Nov-18	124			■ RW1.51 - QC / CJV / Interdiscipline
	W1.51.1410	RW1.51 - Final Design	5	5	06-Nov-18	12-Nov-18	124			1 RW1.51 - Final Design
	W1.51.1420	RW1.51 - Submit Final (100% Level) Plan Package to CJV	0	0		12-Nov-18	124		<u> </u>	♦ RW1.51 - Submit Final (100% Level) Plan Package to CJV
	W1.51.1430	RW1.51 - CJV Document Processing	5	5	13-Nov-18	19-Nov-18	124			III. RW1:51 - CJV Document Processing
	W1.51.1440	RW1.51 - Submit Final (100% Level) Plan Package to CDOT	0	0		19-Nov-18	124			RW1:51 - Submit:Final:(100% Level);Plan:Package to CDOT
		, , , , , , , , , , , , , , , , , , ,								
	W1.51.1450	RW1.51 - CDOT Review - 100%	15	15	20-Nov-18	12-Dec-18	124			
	W1.51.1480	RW1.51 - Comment Resolution Meeting (Mandatory)	1	1	13-Dec-18	13-Dec-18	124			I RW1.51 - Comment Resolution Meeting (Mandatory)
		on-ramp from Colorado - Release for Construction (RFC)	49	49	07-Dec-18		124			
	W1.51.1460	RW1.51 - Release for Construction (RFC)	49	49	07-Dec-18	15-Feb-19	124			RW1,51 - Release for Construction (RFC)
	W1.51.1470	RW1.51 - Design/Drawings Revisions	10	10	07-Dec-18	20-Dec-18	124			II. RW1,51 - Design/Drawings Revisions
	W1.51.1490	RW1.51 - Update Special Provisions	5	5	14-Dec-18	20-Dec-18	124			I RW1.51 - Update Special Provisions
	W1.51.1500	RW1.51 - RFC Documents	3	3	21-Dec-18	26-Dec-18	124			RW1.51:- RFC:Documents
	W1.51.1510	RW1.51 - QC / CJV / Interdiscipline	5	5	27-Dec-18	03-Jan-19	124			I RW1.51 - QC / CJV / Interdisciplinė
	W1.51.1540	RW1.51 - Finalize RFC Package	5	5	04-Jan-19	10-Jan-19	124			I RW1.51 - Finalize RFC Package
	W1.51.1550	RW1.51 - Release for Construction (RFC) Submittal to CJV	0	0	44 1 40	10-Jan-19	124			◆ RW1.51 - Release for Construction (RFC) Submittal to CJV
	W1.51.1560	RW1.51 - CJV Document Processing	5	5	11-Jan-19	17-Jan-19	124			II RW1.51 - CJV Document Processing
	■ W1.51.1570	RW1.51 - Release for Construction (RFC) Submittal to CDOT	0	0		17-Jan-19	124			RW1:51 - Release for Construction (RFC) Submittal to CDOT
	W1.51.1580	RW1.51 - CDOT Review - RFC	15	15	18-Jan-19	07-Feb-19	124			□ RW1.51 - CDOT RéviewRFC
	W1.51.1590	RW1.51 - Comment Resolution Meeting	1	1	08-Feb-19	08-Feb-19	124			I RW1.51 - Comment Resolution Meeting
	W1.51.1600	RW1.51 - Acceptance	0	0		08-Feb-19	124			♦ RW1.51 -Acceptance
	W1.51.1610	RW1.51 - Final	5	5	11-Feb-19	15-Feb-19	124			II RW1;51 ÷ Final
	■ W1.51.1620	RW1.51 - RFC Documents to Field	0	0		15-Feb-19	124			→ RW:1:51 ÷ RFC Documents to Field:
								1		
Rem	naining Level of Effort	Remaining Work	CEN	ITR	AL 70			i		© Central 70
Actu	ual Level of Effort	Critical Remaining Work	CLIV	1 1/	7L / U			i		ont Range
		ll en en en en en en en en en en en en en	D.	~~ 100 ~	+ 1100					

Actual Work

◆ Milestone

Page 128 of 399 TASK filter: All Activities





	Activity Name	Orgl Dur	Rem Dur	r Start	Finish	Total Float 2		I,	2018 2019	2020 2021	2022 2023	
BW1 52 - I-70 Weethound to	o Colorado Bridge (Soil Nail)	130	130	13-Aug-18	15-Feb-19	143	JJ S I	14				
	d to Colorado Bridge (Soil Nail) - Structural Concept Reports / Plans	39	39	13-Aug-18		143						
W1.52.1020	RW1.52 - Structural Concept Reports / Plans	39	39	13-Aug-18	05-Oct-18	143			RW1.52 - Structural Concer	nt Beborts / Plans		
W1.52.1000	RW1.52 - Preliminary Geotechnical Report	5	5	13-Aug-18	17-Aug-18	108			I RW1.52 - Preliminary Geotech			
W1.52.1000	RW1.52 - Conceptual Design / Layout	3	3	13-Aug-18	15-Aug-18	103			I RW1.52 - Conceptual Design /			
W1.52.1010	RW1.52 - Gonceptual Design / Eayout	2	2	13-Aug-18	14-Aug-18	103		- {- { - }-	I: RW1.52 - Roadway: Alignment;			
										Profile:		
W1.52.1040	RW1.52 - Concept Plans	5	5	16-Aug-18	22-Aug-18	103			RW1.52 - Concept Plans			
W1.52.1050	RW1.52 - Concept Report	5	5	16-Aug-18	22-Aug-18	103	111111		RW1.52 - Concept Report			1111
W1.52.1060	RW1.52 - Prepare Concept Package	2	2	23-Aug-18		103		111	RW1.52 - Prepare Concept Pa		1 1 1 1 1 1 1 1 1 1 1 1 1 1 1 1 1 1 1	
W1.52.1070	RW1.52 - QC / CJV / Interdiscipline	5	5	27-Aug-18	31-Aug-18	143	4-4-4-4-4-4		RW1.52 - QC / GJV / Interdisc		-}-}-	4-1-1-
W1.52.1100	RW1.52 - Finalize Structural Concept Reports / Plans	6	6	04-Sep-18	11-Sep-18	143		111	I RW1.52 - Finalize Structural	_ , , , , , , , , , , , , , , , , , , ,		
■ W1.52.1110	RW1.52 - Submit Structural Concept Reports and Plans to CJV	0	0		11-Sep-18	143			RW1.52 + Submit Structural C	Concept Reports and Plans to CJV		
■ W1.52.1140	RW1.52 - CJV Document Processing	5	5	12-Sep-18	18-Sep-18	143			RW1.52 - CJV Dacument Pr	ocessing:		
W1.52.1170	RW1.52 - Submit Structural Concept Reports and Plans to CDOT	0	0		18-Sep-18	143			RW1.52 - Submit Structural C	Concept Reports and Plans to CDOT		
_	·				·							
■ W1.52.1180	RW1.52 - CDOT Review	13	13	19-Sep-18	05-Oct-18	143			RW1.52 - CDOT Review			
■ W1.52.1240	RW1.52 - Comment Resolution Meeting (Optional)	1	1	05-Oct-18	05-Oct-18	143	3 - 1 - 1 - 1 - 1 - 1		1 RW1.52 - Comment Resolu	tion Meeting (Optional)		1111
	d to Colorado Bridge (Soil Nail) - Preliminary (30% Level) Plan Package	34	34	20-Aug-18	05-Oct-18	152						
W1.52.1210	RW1.52 - 30% Design	34	34	20-Aug-18	05-Oct-18	152			RW1.52 - 30% Design			
W1.52.1220	RW1.52 - Preliminary 30% Plan Package	5	5	20-Aug-18	24-Aug-18	103			RW1.52 - Preliminary 30% Pla	n Package		
W1.52.1270	RW1.52 - QC / CJV / Interdiscipline	5	5	27-Aug-18	31-Aug-18	103			I RW1.52 - QC / CJV / Interdisc			
W1.52.1270	RW1.52 - Finalize	3	3	04-Sep-18	06-Sep-18	103			1 RW1.52 Finalize			1-1-1-1-
W1.52.1290	RW1.52 - Preliminary (30% Level) Plan Package Submittal	0	0	04 OCP 10	06-Sep-18	103			◆ RW1.52 - Preliminary (30% L	ovel\Dan Packago Submittal		
W1.52.1290 W1.52.1300	RW1.52 - CJV Document Processing	5	5	07-Sep-18	13-Sep-18	103			RW1.52 - CJV Document Pro			
	9	0		07-Sep-16	· ·	103				(30% Level) Plan Package to CDOT		
W 1.52.1310	RW1.52 - Submit Preliminary (30% Level)Plan Package to CDOT	0	0		13-Sep-18	103		111	₩ RW1.52 - Submit Preimiliary	(50% Level) Flan Package to CDO1.		
■ W1.52.1320	RW1.52 - CDOT Review - 30%	13	13	19-Sep-18	05-Oct-18	152			RW1.52 - CDOT Review - 3	30%		
■ W1.52.1350	RW1.52 - Comment Resolution Meeting (Optional)	1	1	05-Oct-18	05-Oct-18	152			1 RW1.52 - Comment Resolu	tion Meeting (Optional)		
	d to Colorado Bridge (Soil Nail) - Final (100% Level) Plan Package	65	65	12-Sep-18		143		-111				
W1.52.1120	RW1.52 - 100% Design	65	65	12-Sep-18	13-Dec-18	143			RW1.52 - 100% Design			
W1.52.1150	RW1.52 - Final Geotechnical Report	5	5	12-Sep-18	18-Sep-18	151			RW1,52 - Final Geotechnical	Report		
W1.52.1160	RW1.52 - Roadway Geometry Check	3	3	12-Sep-18	14-Sep-18	151			I RW1.52 - Roadway Geometi			
W1.52.1130	RW1.52 - Prepare 100% Design	10	10	24-Sep-18	05-Oct-18	143			RW1.52 - Prepare 100% De			
W1.52.1190	RW1.52 - Internal 60% Design Package	0	0	24 OCP 10	05-Oct-18	143			♦ RW1.52 - Internal 60% Des			
W1.52.1190 W1.52.1200	RW1.52 - Independent Design Check	5	5	08-Oct-18	12-Oct-18	143			I RW1.52 - Independent Des	.		
	RW1.52 - Independent Design Check	1	1	15-Oct-18		143			I RW1.52 - Comment Resolu		::::::::::::::::::::::::::::::::::::::	
W1.52.1230	Ÿ				15-Oct-18	143						
W1.52.1330	RW1.52 - Drawing Revisions (CADD)	3	3	18-Oct-18	22-Oct-18				RW1.52 - Drawing Revisio			
W1.52.1340	RW1.52 - Design Revisions	3	3	18-Oct-18	22-Oct-18	143		111	RW1.52 - Design Revision			
W1.52.1360	RW1.52 - Special Provisions	2	2	19-Oct-18	22-Oct-18	143		111	RW1 52 - Special Provision			
W 1.52.1370	RW1.52 - 100% Plan Package	5	5	23-Oct-18	29-Oct-18	143		111	I RW1.52 - 100% Plan Pack			
■ W1.52.1380	RW1.52 - QC / CJV / Interdiscipline	5	5	30-Oct-18	05-Nov-18	143		111	1 RW1.52 - QC / CJV / Inter	discipline:		
■ W1.52.1410	RW1.52 - Final Design	5	5	06-Nov-18	12-Nov-18	143			1 RW1.52 - Final Design			
■ W1.52.1420	RW1.52 - Submit Final (100% Level) Plan Package to CJV	0	0		12-Nov-18	143				00% Level) Plah Padkage to CJV 💠 🕌		
■ W1.52.1430	RW1.52 - CJV Document Processing	5	5	13-Nov-18	19-Nov-18	143			RW1.52 - CJV Document			
■ W1.52.1440	RW1.52 - Submit Final (100% Level) Plan Package to CDOT	0	0		19-Nov-18	143			♦ RW1.52 - Submit Final (1	00% Level) Plan Package to CDOT		
■ W1.52.1450	RW1.52 - CDOT Review - 100%	15	15	20-Nov-18	12-Dec-18	143			BW1.52 - CDOT Revie	w - 100%		
W1.52.1480	RW1.52 - Comment Resolution Meeting (Mandatory)	1	1	13-Dec-18	13-Dec-18	143				solution Meeting (Mandatory)		
	d to Colorado Bridge (Soil Nail) - Release for Construction (RFC)	49	49	07-Dec-18		143						1111
W1.52.1460	RW1.52 - Release for Construction (RFC)	49	49	07-Dec-18	15-Feb-19	143			RW1.52 + Release for	or Construction (REC)	1 1 1 1 1 1 1 1 1 1 1 1 1 1 1 1 1 1	
W1.52.1470	RW1.52 - Design/Drawings Revisions	10	10	07-Dec-18	20-Dec-18	143			RW1.52 - Design/Draw			
W1.52.1470 W1.52.1490	RW1.52 - Design/brawings nevisions	5	5	14-Dec-18	20-Dec-18	143			RW1.52 - Update Spec	19		
	·	3				143			RW1.52 - RFC Docum			
W1.52.1500	RW1.52 - RFC Documents		3	21-Dec-18	26-Dec-18							
W1.52.1510	RW1.52 - QC / CJV / Interdiscipline	5	5	27-Dec-18	03-Jan-19	143						
W1.52.1540	RW1.52 - Finalize RFC Package	5	5	04-Jan-19	10-Jan-19	143			RW1.52 - Finalize RF0			
W1.52.1550	RW1.52 - Release for Construction (RFC) Submittal to CJV	0	0	ļ.,	10-Jan-19	143				Construction (RFC) Submittal to CJV		
W 1.52.1560	RW1.52 - CJV Document Processing	5	5	11-Jan-19	17-Jan-19	143			II RW152 - CJV Docum			
■ W1.52.1570	RW1.52 - Release for Construction (RFC) Submittal to CDOT	0	0		17-Jan-19	143			◆ RW1.52 - Release for	Construction (RFC) Submittal to CDOT		
■ W1.52.1580	RW1.52 - CDOT Review - RFC	15	15	18-Jan-19	07-Feb-19	143		+++	□ RW1.52 - CDOT Re	view;-RFC		++-++
W1.52.1590	RW1.52 - Comment Resolution Meeting	1	1	08-Feb-19	08-Feb-19	143			I RW1.52 - Comment			
sing Level of Effect .	Domaining Walls						l					
· ·	Remaining Work	CEN	ITR	AL 70					"	& Central 70		
	Critical Remaining Work		age 129 (ront Range			
Vork ♦ N	Milestone		-	Activities					Mobility Group			
		.,							VICA MILLY CALCULAL			

Activity ID





	Activity Name	Orgrour	Rem Dur	Start	Finish	Float 201		2018 2019 2020 2021 2022 2023
■ W1.52.1600	RW1.52 - Acceptance	0	0		08-Feb-19	143		
W1.52.1610	RW1.52 - Final	5	5	11-Feb-19	15-Feb-19	143		II. RW:1:52 - Final
W1.52.1620	RW1.52 - RFC Documents to Field	0	0		15-Feb-19	143		♦ RW1/52 - RFC Documents to Field
	d to Colorado Bridge (MSE)	130	130	13-Aug-18		143		
	und to Colorado Bridge (MSE) - Structural Concept Reports / Plans	39	39		05-Oct-18			
W1.52A-1020	RW1.52A - Structural Concept Reports / Plans	39	39	13-Aug-18		143		RW1.52A- Structural Concept Reports / Plans
	· ·							RW1.52A - Rreliminary:Geotechnical Report:
W1.52A.1000	RW1.52A - Preliminary Geotechnical Report	5	5	13-Aug-18	17-Aug-18	108		
W1.52A.1010	RW1.52A - Conceptual Design / Layout	3	3	13-Aug-18	15-Aug-18	103		RW1.52A - Conceptual Design / Layout
W1.52A.1030	RW1.52A - Roadway Alignment / Profile	2	2	13-Aug-18	14-Aug-18	103		I RW1.52A - Roadway Alignment / Profile
■ W1.52A.1040	RW1.52A - Concept Plans	5	5	16-Aug-18	22-Aug-18	103		I RW1:52A - Concept Plans
<u> </u>	RW1.52A - Concept Report	5	5	16-Aug-18	22-Aug-18	103		I RW1,52A - Concept Report
W 1.52A.1060	RW1.52A - Prepare Concept Package	2	2	23-Aug-18	24-Aug-18	103		I RW1.52A- Prepare Concept Package
W 1.52A.1070	RW1.52A - QC / CJV / Interdiscipline	5	5	27-Aug-18	31-Aug-18	143		I RW1.52A- QC / CJV / Interdiscipline
■ W1.52A.1100	RW1.52A - Finalize Structural Concept Reports / Plans	6	6	04-Sep-18	11-Sep-18	143		1 RW1.52A - Finalize Structural Concept Reports / Plans
W1.52A.1110	RW1.52A - Submit Structural Concept Reports and Plans to CJV	0	0		11-Sep-18	143		◆ RW1.52A - Submit Structural Concept Reports and Plans to CJV
	DW4 FOA ON December 1			10.0 10	40.040	140		'a' Fried '-DA O N/G
W1.52A.1140	RW1.52A - CJV Document Processing	5	5	12-Sep-18	18-Sep-18	143		II RW1:52A - CJV Document Processing
■ W1.52A.1170	RW1.52A - Submit Structural Concept Reports and Plans to CDOT	0	0		18-Sep-18	143		♠ RW:1:52A - Submit Structural Concept Reports and Plans to CDOT:
	DWV 504 ODOT D			10.0	05.0			
W1.52A.1180	RW1.52A - CDOT Review	13	13	19-Sep-18	05-Oct-18	143	+	□ RW1.52A- CDOT Review
W1.52A.1240	RW1.52A - Comment Resolution Meeting (Optional)	1	1	05-Oct-18	05-Oct-18	143		1 RW1.52A- Comment Resolution:Meeting:(Optional):
	und to Colorado Bridge (MSE) - Preliminary (30% Level) Plan Package	34	34	20-Aug-18		152		
<u> </u>	RW1.52A - 30% Design	34	34	20-Aug-18	05-Oct-18	152		
■ W1.52A.1220	RW1.52A - Preliminary 30% Plan Package	5	5	20-Aug-18	24-Aug-18	103		II RW1,52A - Preliminary 30% Plan Package
W 1.52A.1270	RW1.52A - QC / CJV / Interdiscipline	5	5	27-Aug-18	31-Aug-18	103		I RW 1.52A- QC/CJV / Interdiscipline
■ W1.52A.1280	RW1.52A - Finalize	6	6	04-Sep-18	11-Sep-18	103	T	1] RW1.52A - Firialize
■ W1.52A.1290	RW1.52A - Preliminary (30% Level) Plan Package Submittal	0	0		11-Sep-18	103		♦ RW1.52A - Préliminary (30% Level)Plan Package: Submittal
W1.52A.1300	RW1.52A - CJV Document Processing	5	5	12-Sep-18	18-Sep-18	103		RW:1:52A - CJV: Document Processing
■ W1.52A.1310	RW1.52A - Submit Preliminary (30% Level)Plan Package to CDOT	0	0		18-Sep-18	103		RW1,52A - Submit Preliminary (30% Level) Plan Package to CDOT
■ W1.52A.1320 ■ W1.52A.1350	RW1.52A - CDOT Review - 30% RW1.52A - Comment Resolution Meeting (Optional)	13	13	19-Sep-18 05-Oct-18	05-Oct-18 05-Oct-18	152 152		I RW1.52A- CDOT Review - 30% I RW1.52A- Comment Resolution Meeting (Optional):
	und to Colorado Bridge (MSE) - Final (100% Level) Plan Package	65	65	12-Sep-18		143		11W 1-92A Somment resolution integring (Optional)
W1.52A-1-70 WeStb00	RW1.52A - 100% Design			12-Sep-18	13-Dec-18			DWY FOA 1000 Desire
	· ·	65	65	· · · · · · · · · · · · · · · · · · ·		143		RW1.52A - 100% Design
■ W1.52A.1150	RW1.52A - Final Geotechnical Report	5	5	12-Sep-18	18-Sep-18	151		II RW1:52A - Final Geotechnical Report
■ W1.52A.1160	RW1.52A - Roadway Geometry Check	3	3	12-Sep-18	14-Sep-18	151		I RW1.52A - Roadway Geometry Check
■ W1.52A.1130	RW1.52A - Prepare 100% Design	10	10	24-Sep-18	05-Oct-18	143		
■ W1.52A.1190	RW1.52A - Internal 60% Design Package	0	0		05-Oct-18	143		◆ RW1.52A:- Internal 60% Design Package:
W1.52A.1200	RW1.52A - Independent Design Check	5	5	08-Oct-18	12-Oct-18	143		II RW1.52A - Independent Design Check
W1.52A.1230	RW1.52A - Comment Resolution Meeting	1	1	15-Oct-18	15-Oct-18	143		II RW1.52A - Comment Resolution Meeting
■ W1.52A.1330	RW1.52A - Drawing Revisions (CADD)	3	3	18-Oct-18	22-Oct-18	143	1111111	II. RW1,52A - Drawing Revisjons (CADD)
■ W1.52A.1340	RW1.52A - Design Revisions	3	3	18-Oct-18	22-Oct-18	143		I; RW1:52A : Design Revisions
■ W1.52A.1360	RW1.52A - Special Provisions	2	2	19-Oct-18	22-Oct-18	143		I: RW1:52A + Special Provisions
W1.52A.1370	RW1.52A - 100% Plan Package	5	5	23-Oct-18	29-Oct-18	143		I RW1.52A- 100% Plan Packagé
W1.52A.1380	RW1.52A - QC / CJV / Interdiscipline	5	5	30-Oct-18	05-Nov-18	143		RW1.52A- QC / CJV / Interdiscipline
	·	5						1 RW1.52A - Final Design
W1.52A.1410	RW1.52A - Final Design		5	06-Nov-18	12-Nov-18	143		
W1.52A.1420	RW1.52A - Submit Final (100% Level) Plan Package to CJV	0	0	40.11	12-Nov-18	143		◆ RW1.52A - Submit Final (100% Level) Plan Package to CJV:
W1.52A.1430	RW1.52A - CJV Document Processing	5	5	13-Nov-18	19-Nov-18	143		II: RW1:52A - CJV:Dobument Processing
■ W1.52A.1440	RW1.52A - Submit Final (100% Level) Plan Package to CDOT	0	0		19-Nov-18	143		◆ RW1\52A - Submit Final (100% Level) Plan Package to CDOT
■ W1.52A.1450	RW1.52A - CDOT Review - 100%	15	15	20-Nov-18	12-Dec-18	143		☐ RW1.52A - CDOT Review - 100%
W1.52A.1480	RW1.52A - Comment Resolution Meeting (Mandatory)	1	1	13-Dec-18		143		I RW1.52A - Comment Resolution Meeting (Mandatory)
	und to Colorado Bridge (MSE) - Release for Construction (RFC)	49	49		15-Feb-19		1-1-1-1-1-1-1	
W1.52A.1460	RW1.52A - Release for Construction (RFC)	49	49	07-Dec-18	15-Feb-19	143		RW:1:52A -: Release for Construction (RFC)
W1.52A.1470	RW1.52A - Design/Drawings Revisions	10	10	07-Dec-18	20-Dec-18	143		II RW1/52A - Design/Drawings Revisions
W1.52A.1470	RW1.52A - Design/brawings nevisions	5	5	14-Dec-18	20-Dec-18	143		I RW1/52A - Update Special Provisions
	RW1.52A - Opdate Special Provisions RW1.52A - RFC Documents							
W1.52A.1500		3	3	21-Dec-18	26-Dec-18	143		I RW1.52A- RFC Doduments
W1.52A.1510	RW1.52A - QC / CJV / Interdiscipline	5	5	27-Dec-18	03-Jan-19	143		II ∖RW1.52A-QC / CJV / Interdiscipline
W1.52A.1540	RW1.52A - Finalize RFC Package	5	5	04-Jan-19	10-Jan-19	143		I RW1.52A - Finalize RFC Package:
■ W1.52A.1550	RW1.52A - Release for Construction (RFC) Submittal to CJV	0	0		10-Jan-19	143		♦: RW1.52A - Release for Construction (RFC) Submittal to CJV
■ W1.52A.1560	RW1.52A - CJV Document Processing	5	5	11-Jan-19	17-Jan-19	143		II RW:1:52A - CJV:Document Processing
Level of Effort	Remaining Work	^	ITP	A 1 70				A CORT. CO. LAND.
	Critical Remaining Work	CEN	NIK	AL 70				& Central 70
	_	D.	000 100	of 200				Front Range
* *	Milestone		age 130 (Activities		ļ		Mobility Group

Activity ID





	Activity Name	Orgl Dur F	Rem Dur	Start	Finish	Total Float	2017	2018 2019 2020 2021 2022 2023 202
							JJ	
■ W1.52A.1570	RW1.52A - Release for Construction (RFC) Submittal to CDOT	0	0		17-Jan-19	143		◆ RW:1:52A - Release for Construction (RFC) Submittal to CDOT
W1.52A.1580	RW1.52A - CDOT Review - RFC	15	15	18-Jan-19	07-Feb-19	143		□ RW1.52A-CDOT Review - RFC
W1.52A.1590	RW1.52A - Comment Resolution Meeting	1	1	08-Feb-19	08-Feb-19	143		II RW1.52A-Comment Resolution Meeting
W1.52A.1600	RW1.52A - Acceptance	0	0		08-Feb-19	143	1 1 1	♠ RW1.52AAcceptance
W1.52A.1610	RW1.52A - Final	5	5	11-Feb-19	15-Feb-19	143		II RW1:52A - Final
W1.52A.1620	RW1.52A - RFC Documents to Field	0	0		15-Feb-19	143		★ RW1;5≱A - RFQ Documents to Field
RW1.54 - Westbound I-70	0 from Dahlia	130	130	13-Aug-18	15-Feb-19	131		
RW1.54 - Westbound I	I-70 from Dahlia - Structural Concept Reports / Plans	39	39	13-Aug-18		131		
W1.54.1020	RW1.54 - Structural Concept Reports / Plans	39	39	13-Aug-18	05-Oct-18	131	1 1 1	RW1.54 - Structural Concept Reports / Plans
W1.54.1000	RW1.54 - Preliminary Geotechnical Report	5	5	13-Aug-18	17-Aug-18	108		I RW1.54 : Preliminary Geotechnical Report
W 1.54.1010	RW1.54 - Conceptual Design / Layout	3	3	13-Aug-18	15-Aug-18	103		II. RW1.54 - Conceptual Design / Layout
W1.54.1030	RW1.54 - Roadway Alignment / Profile	2	2	13-Aug-18	14-Aug-18	103		I RW1.54 - Roadway:Alignment:/ Profile
W1.54.1040	RW1.54 - Concept Plans	5	5	16-Aug-18	22-Aug-18	103		II RW1:54: Concept Plans
W1.54.1050	RW1.54 - Concept Report	5	5	16-Aug-18	22-Aug-18	103		I. RW1:54 - Concept Report
W1.54.1060	RW1.54 - Prepare Concept Package	2	2	23-Aug-18	24-Aug-18	103		I RW1.54- Prepare Concept Package
W1.54.1070	RW1.54 - QC / CJV / Interdiscipline	5	5	27-Aug-18	31-Aug-18	131		I FW1.54-QC / CJV / Interdiscipline
W1.54.1100	RW1.54 - Finalize Structural Concept Reports / Plans	6	6	04-Sep-18	11-Sep-18	131		1 RW1.54 - Finalize Structural Concept Reports / Plans
W1.54.1110	RW1.54 - Submit Structural Concept Reports and Plans to CJV	0	0	1	11-Sep-18	131		★ RW1.54 - Submit Structural Concept Reports and Plans to CJV
			-		225.0			
W1.54.1140	RW1.54 - CJV Document Processing	5	5	12-Sep-18	18-Sep-18	131		II: RW:1:54 - CJV Dacument Processing
W1.54.1170	RW1.54 - Submit Structural Concept Reports and Plans to CDOT	0	0	1	18-Sep-18	131		RW1:54 - Submit Structural Concept Reports and Plans to CDOT
	The first of the control of the cont		ŭ		.0 000 .0		111	
W1.54.1180	RW1.54 - CDOT Review	13	13	19-Sep-18	05-Oct-18	131		RW1.54 - CDOT Review
W1.54.1240	RW1.54 - Comment Resolution Meeting (Optional)	1	1	05-Oct-18	05-Oct-18	131		N RW1.54 - Gomment Resolution Meeting (Optional)
	I-70 from Dahlia - Preliminary (30% Level) Plan Package	34	34	20-Aug-18		140	1 1 1	
W1.54.1210	RW1.54 - 30% Design	34	34	20-Aug-18	05-Oct-18	140		
W1.54.1220	RW1.54 - Preliminary 30% Plan Package	5	5	20-Aug-18	24-Aug-18	103		I: RW1.54:-Preliminary 30% Plan Package
W1.54.1220 W1.54.1270	RW1.54 - QC / CJV / Interdiscipline	5	5			103		I RW1.54 - QC / CJV / Interdiscipline
	RW1.54 - GC / C3V / Interdiscipline		6	27-Aug-18	31-Aug-18			1 RW1.54 - Go / GJV / Interdisciplinte
W1.54.1280		6		04-Sep-18	11-Sep-18	103		. , , , , , , , , , , , , , , , , , , ,
W1.54.1290	RW1.54 - Preliminary (30% Level)Plan Package Submittal	0	0	100 10	11-Sep-18	103		RW1.54 - Preliminary (30% Level) Plan Package Submittal: Reversion 1.5 - Preliminary (30% Level) Plan Package Submittal:
W1.54.1300	RW1.54 - CJV Document Processing	5	5	12-Sep-18	18-Sep-18	103		II RW1:54 - CJV Document Processing
W1.54.1310	RW1.54 - Submit Preliminary (30% Level)Plan Package to CDOT	0	0		18-Sep-18	103		# RW1:54 - Submit Preliminary (30%: Level) Plan Package to CDOT
W1.54.1320	RW1.54 - CDOT Review - 30%	13	13	19-Sep-18	05-Oct-18	140		□ RW1.54 - CDOT Review - 30%
W1.54.1350	RW1.54 - Comment Resolution Meeting (Optional)	1	1	05-Oct-18	05-Oct-18	140		1 RW1.54 -: Comment' Resolution Meeting (Optional)
_	I-70 from Dahlia - Final (100% Level) Plan Package	65	65	12-Sep-18		131	111	
W1.54.1120	RW1.54 - 100% Design	65	65	12-Sep-18	13-Dec-18	131		RW1.54 - 100% Design
W1.54.1150	RW1.54 - Final Geotechnical Report	5	5	12-Sep-18	18-Sep-18	139	1 1 1	: II: RW1;54: Final Geotechnical Report
W1.54.1160	RW1.54 - Roadway Geometry Check	3	3	12-Sep-18	14-Sep-18	139		II RW1.54 - Roadway Geometry Check
W1.54.1130	RW1.54 - Prepare 100% Design	10	10	24-Sep-18	05-Oct-18	131		□ RW1.54 - Prépare 100% Design
W 1.54.1190	RW1.54 - Internal 60% Design Package	0	0		05-Oct-18	131		♦ RW1.54 - Internal 60% Design Package
W1.54.1200	RW1.54 - Independent Design Check	5	5	08-Oct-18	12-Oct-18	131		I RW1.54 - Independent Design Check
W1.54.1230	RW1.54 - Comment Resolution Meeting	1	1	15-Oct-18	15-Oct-18	131		:I : RW1.54 - Comment Resolution Meeting
W1.54.1330	RW1.54 - Drawing Revisions (CADD)	3	3	18-Oct-18	22-Oct-18	131		RW1:54 - Drawing Revisions (CADD)
W1.54.1340	RW1.54 - Design Revisions	3	3	18-Oct-18	22-Oct-18	131		I RW1.54 - Design Revisions
W1.54.1360	RW1.54 - Special Provisions	2	2	19-Oct-18	22-Oct-18	131		Il RW1.54 - Special Provisions
W1.54.1370	RW1.54 - 100% Plan Package	5	5	23-Oct-18	29-Oct-18	131		II RW1.54100% Plan Package
W1.54.1380	RW1.54 - QC / CJV / Interdiscipline	5	5	30-Oct-18	05-Nov-18	131		RW1.54 - QC / CJV / Interdiscipline
W1.54.1410	RW1.54 - Final Design	5	5	06-Nov-18	12-Nov-18	131		1 RW1.54 + Final Design
W1.54.1420	RW1.54 - Submit Final (100% Level) Plan Package to CJV	0	0	11	12-Nov-18	131		► RW1.54 + Submit Final (100% Level) Plan Package to CJV
W1.54.1430	RW1.54 - CJV Document Processing	5	5	13-Nov-18	19-Nov-18	131		II RW1.54 - CJV Document Processing
W1.54.1440	RW1.54 - Submit Final (100% Level) Plan Package to CDOT	0	0	10 1404-10	19-Nov-18	131		► RW1;54 - Submit;Final (100% Level);Plan;Package to CDOT
VV 1.54.144U	Trev 1.34 - Submit I mai (100 /o Level) Flam Fackage to GDO I	0	U		19-1404-10	131		- (144.1.3+ - Σφολιμίτι μιθαί(14ο/ω τελεθί). Ιθαι(1βαναθεί το ΔΕΔ).
■ W1.54.1450	RW1.54 - CDOT Review - 100%	15	15	20-Nov-18	12-Dec-18	131		□ RW1.54 - CDOT Review - 100%
W1.54.1480	RW1.54 - Comment Resolution Meeting (Mandatory)	15	1	13-Dec-18	13-Dec-18	131		RW1.54 + Comment Resolution Meeting (Mandatory)
	I-70 from Dahlia - Release for Construction (RFC)	49	40-	07-Dec-18				, i i i i i i i i i i i i i i i i i i i
	RW1.54 - Release for Construction (RFC)		49 49		15-Feb-19 15-Feb-19	131		DW/1/5// Dologo for Carotty lating / (DEC)
		49		07-Dec-18		131	1 1 1	RW1/54 + Réléasé for Construction (RFC)
W1.54.1470	RW1.54 - Design/Drawings Revisions	10	10	07-Dec-18	20-Dec-18	131		II RW1.54 - Design/Drawings Revisions
W1.54.1490	RW1.54 - Update Special Provisions	5	5	14-Dec-18	20-Dec-18	131		I RW1;54 - Update Special Provisions
W1.54.1500	RW1.54 - RFC Documents	3	3	21-Dec-18	26-Dec-18	131		I. RW1:54-RFC/Documents
W1.54.1510	RW1.54 - QC / CJV / Interdiscipline	5	5	27-Dec-18	03-Jan-19	131		RW1.54 - QC / CJV / Interdiscipline
el of Effort	Remaining Work	CEN	TD/	AL 70				Ĉ Central 70
Effort	Critical Remaining Work	CEN	117/	7L / U			1	
• •	Milestone	,	ge 131 o					Front Range
•		TASK f	ilter: All	Activities			- 1	Mobility Group

Rem Actua Actual Work

Activity ID





W1.54.1540 W1.54.1550 W1.54.1560 W1.54.1570	RW1.54 - Finalize RFC Package RW1.54 - Release for Construction (RFC) Submittal to CJV RW1.54 - CJV Document Processing	5	5	04-Jan-19	10-Jan-19	Float 20 131	J S I	2018 2019 2020 2021 2022 2023 2024 J J J J J J J J J J J J J J J J J J J
W1.54.1550 W1.54.1560	RW1.54 - Release for Construction (RFC) Submittal to CJV			04-Jan-19	10-Jan-19		9 19 11	
W1.54.1550 W1.54.1560	RW1.54 - Release for Construction (RFC) Submittal to CJV			0.00				1 1 1 1 1 1 1 1 1 1 1 1 1 1 1 1 1 1 1
W1.54.1560	, ,		0		10-Jan-19	131		♦ RW1.54 - Release for Construction (RFC) Submittal to CJV
		5	5	11-Jan-19	17-Jan-19	131		II RW1:54 - CJV Document Processing
	RW1.54 - Release for Construction (RFC) Submittal to CDOT	0	0	11 0411 13	17-Jan-19	131		★ RW1:54 - Release for Construction (RFC) Submittal to CDOT
V 1.54.1070	11W1.54 - Helease for Construction (Till O) Submittal to ODO 1		0		17-0411-13	151		• IW 154 Telegation Constitution (Vill G) Gubrillitation CODO
■ W1.54.1580	RW1.54 - CDOT Review - RFC	15	15	18-Jan-19	07-Feb-19	131		□ RW1.54 - CDOT ReviewRFC
W1.54.1590	RW1.54 - Comment Resolution Meeting	10	1	08-Feb-19	08-Feb-19	131		RW1.54 - Comment Resolution Meeting
W1.54.1600	RW1.54 - Acceptance	0	0	00-1 60-19	08-Feb-19	131		♦: RW1.54 - Acceptance:
		5	5	11 Fab 10		131		F NV1.54 - Acceptance:
W1.54.1610	RW1.54 - Final	-	-	11-Feb-19	15-Feb-19			
W1.54.1620	RW1.54 - RFC Documents to Field	0	0		15-Feb-19	131		RW/1.54 + RFC Documents to Field:
	ond by Colorado Bridge	130	130	13-Aug-18	15-Feb-19	143		
	Pond by Colorado Bridge - Structural Concept Reports / Plans	39	39		05-Oct-18	143		
■ W1.55.1020	RW1.55 - Structural Concept Reports / Plans	39	39	13-Aug-18		143		RW 1.55 - Structural Concept; Reports / Plans
W1.55.1000	RW1.55 - Preliminary Geotechnical Report	5	5	13-Aug-18	17-Aug-18	108		II: RW:1:55 - Preliminary: Geotechnical Report
□ W1.55.1010	RW1.55 - Conceptual Design / Layout	3	3	13-Aug-18	15-Aug-18	103		II RW1.55 + Conceptual Design / Layout
<u></u> W1.55.1030	RW1.55 - Roadway Alignment / Profile	2	2	13-Aug-18	14-Aug-18	103		
■ W1.55.1040	RW1.55 - Concept Plans	5	5	16-Aug-18	22-Aug-18	103		II. RW1,55- Concept Plans
■ W1.55.1050	RW1.55 - Concept Report	5	5	16-Aug-18	22-Aug-18	103		I RW1.55 Concept Report
■ W1.55.1060	RW1.55 - Prepare Concept Package	2	2	23-Aug-18	24-Aug-18	103		II RW1.55- Prepare Concept Package
■ W1.55.1070	RW1.55 - QC / CJV / Interdiscipline	5	5	27-Aug-18	31-Aug-18	143		I RW1555-QC / CJV / Interdisciplinė
■ W1.55.1100	RW1.55 - Finalize Structural Concept Reports / Plans	6	6	04-Sep-18	11-Sep-18	143		RW1.55 - Finalize Structural Concept Reports / Plans
W1.55.1110	RW1.55 - Submit Structural Concept Reports and Plans to CJV	0	0		11-Sep-18	143		◆ RW1.55 - Submit Structural Concept Reports and Plans to CUV
■ W1.55.1140	RW1.55 - CJV Document Processing	5	5	12-Sep-18	18-Sep-18	143		IL RW1;55 - CJV Document Processing
W1.55.1170	RW1.55 - Submit Structural Concept Reports and Plans to CDOT	0	0		18-Sep-18	143		◆ RW1:55 - Submit Structural Concept Reports and Plans to CDOT
	The case of a contract of the case of the				.0 000 .0			
■ W1.55.1180	RW1.55 - CDOT Review	13	13	19-Sep-18	05-Oct-18	143		□ RW1.55 - CDOT Review
W1.55.1240	RW1.55 - Comment Resolution Meeting (Optional)	1	1	05-Oct-18	05-Oct-18	143		1 RW1.55 - Comment Resolution Meeting (Optional)
	Pond by Colorado Bridge - Preliminary (30% Level) Plan Package	34	34	20-Aug-18		152		(,,,,,,,,,,,,,,,,,,,,,,,,,,,,,,,,,,,,,,
W1.55.1210	RW1.55 - 30% Design	34	34	20-Aug-18	05-Oct-18	152		RW1.55 - 30% Design
W1.55.1210 W1.55.1220	RW1.55 - Preliminary 30% Plan Package	5	5	20-Aug-18	24-Aug-18	103		I RW1:55: Preliminary 30% Plan Package
	, ,		-		-			
W1.55.1270	RW1.55 - QC / CJV / Interdiscipline	5	5	27-Aug-18	31-Aug-18	103		I RW1.55 - QC / CJV / Interdiscipline
W1.55.1280	RW1.55 - Finalize	6	6	04-Sep-18	11-Sep-18	103		1 RW1.55 + Finalize
W1.55.1290	RW1.55 - Preliminary (30% Level)Plan Package Submittal	0	0		11-Sep-18	103		▶ RW1.55 + Preliminary:(30% Level)Plan:Package Submittal:
■ W1.55.1300	RW1.55 - CJV Document Processing	5	5	12-Sep-18	18-Sep-18	103		III RW1;55 - CJV Þocument Processing;
W1.55.1310	RW1.55 - Submit Preliminary (30% Level)Plan Package to CDOT	0	0		18-Sep-18	103		→ RW1;55 - Submit Preliminary (30%;Level)Plan Package to CDOT
■ W1.55.1320	RW1.55 - CDOT Review - 30%	13	13	19-Sep-18	05-Oct-18	152		□ RW1.55 - CDOT Review - 30%
■ W1.55.1350	RW1.55 - Comment Resolution Meeting (Optional)	1	1	05-Oct-18	05-Oct-18	152		J :RW1.55 -: Comment: Resolution Meeting (Optional):
RW1.55 - Northeast	Pond by Colorado Bridge - Final (100% Level) Plan Package	65	65	12-Sep-18	13-Dec-18	143		
<u></u> W1.55.1120	RW1.55 - 100% Design	65	65	12-Sep-18	13-Dec-18	143		RW1.55 - 100% Design
■ W1.55.1150	RW1.55 - Final Geotechnical Report	5	5	12-Sep-18	18-Sep-18	151		II. RW1;55- Final Geétechni¢al Réport
■ W1.55.1160	RW1.55 - Roadway Geometry Check	3	3	12-Sep-18	14-Sep-18	151		I RW1 55 - Roadway Geometry Check
W1.55.1130	RW1.55 - Prepare 100% Design	10	10	24-Sep-18	05-Oct-18	143		I RW1.55 - Prepare 100% Design;
■ W1.55.1190	RW1.55 - Internal 60% Design Package	0	0		05-Oct-18	143		
W1.55.1200	RW1.55 - Independent Design Check	5	5	08-Oct-18	12-Oct-18	143		II RW1.55 - Independent Design Check
W1.55.1230	RW1.55 - Comment Resolution Meeting	1	1	15-Oct-18	15-Oct-18	143		RW1.55 - Comment Resolution Meeting
W1.55.1330	RW1.55 - Drawing Revisions (CADD)	3	3	18-Oct-18	22-Oct-18	143		I RW1:55 - Drawing Revisions (CADD)
W1.55.1340	RW1.55 - Design Revisions	3	3	18-Oct-18	22-Oct-18	143		I: RW1:55 - Design Revisions
W1.55.1360	RW1.55 - Special Provisions	2	2	19-Oct-18	22-Oct-18	143		I RW1:55 - Special Provisions
W1.55.1360 W1.55.1370	·	5	5	23-Oct-18	29-Oct-18	143		RW1.55;-100% Plan Package
	RW1.55 - 100% Plan Package		-					
W1.55.1380	RW1.55 - QC / CJV / Interdiscipline	5	5	30-Oct-18	05-Nov-18	143		RW1.55 - QC / CJV / Interdiscipline
W1.55.1410	RW1.55 - Final Design	5	5	06-Nov-18	12-Nov-18	143		Il RW1.55 - Final Design
W1.55.1420	RW1.55 - Submit Final (100% Level) Plan Package to CJV	0	0		12-Nov-18	143		RW1.55 - Submit Final (100% Level) Plan Package to CJV
<u></u> W1.55.1430	RW1.55 - CJV Document Processing	5	5	13-Nov-18	19-Nov-18	143		II: RW1:55 - CJV Document Processing
■ W1.55.1440	RW1.55 - Submit Final (100% Level) Plan Package to CDOT	0	0		19-Nov-18	143		→ RW1;55 - Submit;Final;(100%;Level);Plan;Packagel to CDOT
<u></u> W1.55.1450	RW1.55 - CDOT Review - 100%	15	15	20-Nov-18	12-Dec-18	143		□ RW1.55 ÷ CDOT Review100%
■ W1.55.1480	RW1.55 - Comment Resolution Meeting (Mandatory)	1	1	13-Dec-18	13-Dec-18	143		I RW1.55 - Comment Resolution Meeting (Mandatory)
	Pond by Colorado Bridge - Release for Construction (RFC)	49	49	07-Dec-18		143		
■ W1.55.1460	RW1.55 - Release for Construction (RFC)	49	49	07-Dec-18	15-Feb-19	143		RW:1:55 - Release for Construction:(RFC)
■ W1.55.1470	RW1.55 - Design/Drawings Revisions	10	10	07-Dec-18	20-Dec-18	143		:II: RW.1:55: Design/Drawings Revisions
Remaining Level of Effort	Remaining Work	CEN	ITD 4	1 70				© Central 70
Actual Level of Effort	Critical Remaining Work	CEN	IIK/	AL 70				
		Pa	age 132 of	399				Front Range
Actual Work ◆	◆ Milestone		filter: All A					Mobility Group

	Activity Name	Orgl Dur	Rem Dur	Start	Finish	Total Float 2017	2018 2019 2020 2021 2022 2023
						JJ	
W1.55.1490	RW1.55 - Update Special Provisions	5	5	14-Dec-18	20-Dec-18	143	II: RW1,55 - Update Special Provisions
■ W1.55.1500	RW1.55 - RFC Documents	3	3	21-Dec-18	26-Dec-18	143	II: RW1:55;-RFC:Documents
W1.55.1510	RW1.55 - QC / CJV / Interdiscipline	5	5	27-Dec-18	03-Jan-19	143	I RW1.55 - QC / CJV / Interdiscipline
■ W1.55.1540	RW1.55 - Finalize RFC Package	5	5	04-Jan-19	10-Jan-19	143	I RW1.55 - Finalize RFC Package
W1.55.1550	RW1.55 - Release for Construction (RFC) Submittal to CJV	0	0		10-Jan-19	143	◆ RW1.55 - Release for Construction (RFC) Submittal to CJV
W1.55.1560	RW1.55 - CJV Document Processing	5	5	11-Jan-19	17-Jan-19	143	II. RW:1:55 - CJV Dacument Processing
W1.55.1570	RW1.55 - Release for Construction (RFC) Submittal to CDOT	0	0		17-Jan-19	143	RW:1:55 - Release for Construction (RFC) Submittal to CDOT
= W1 FF 1F90	RW1.55 - CDOT Review - RFC	15	15	18-Jan-19	07-Feb-19	140	□ RW1.55 - CDOT Review - RFC
W1.55.1580		15	15			143	
W1.55.1590	RW1.55 - Comment Resolution Meeting		1	08-Feb-19	08-Feb-19	143	RW1.55 - Comment Resolution Meeting
W1.55.1600	RW1.55 - Acceptance	0	0	44 5-1-40	08-Feb-19	143	Pive st. 155 - Acceptance
W1.55.1610	RW1.55 - Final	5	5	11-Feb-19	15-Feb-19	143	I RW1/55 Final
W1.55.1620	RW1.55 - RFC Documents to Field	0	0		15-Feb-19	143	★ RW1,55 + RFC Documents to Field
Area 1 Box Culverts		170	170	02-Nov-17	05-Jul-18	1053	
	ctural Concept Reports / Plans	38	38	02-Nov-17	28-Dec-17	299	
S1.30.01.1020	Area 1 Box Culverts - Conceptual Design / Layout	3	3	02-Nov-17	06-Nov-17	299	Il Area 1 Box Cufverts - Conceptual Design / Layout
S1.30.01.1000	Area 1 Box Culverts - Structural Concept Reports / Plans	37	37	03-Nov-17	28-Dec-17	299	📺 Area 1 Box Culverts - Structural Concept Reports / Plans
S1.30.01.1030	Area 1 Box Culverts - Roadway Alignment / Profile	2	2	03-Nov-17	06-Nov-17	299	I Area 1 Box:Culverts:- Roadway Alignment / Profile:
S1.30.01.1040	Area 1 Box Culverts - Concept Report	5	5	07-Nov-17	13-Nov-17	299	III Area I Box Culverts - Concept Report
S1.30.01.1050	Area 1 Box Culverts - Concept Plans	5	5	07-Nov-17	13-Nov-17	299	III. Ar'ea il Box Culverts - Concept Plans
S1.30.01.1060	Area 1 Box Culverts - Prepare Concept Package	2	2	14-Nov-17	15-Nov-17	299	I. Area 1 Box Culverts - Prepare Concept Package
S1.30.01.1090	Area 1 Box Culverts - QC / CJV / Interdiscipline	5	5	16-Nov-17	22-Nov-17	299	II. Area 1 Box Culverts - QC / CJV / Interdiscipline
S1.30.01.1100	Area 1 Box Culverts - Finalize Structural Concept Reports / Plans	3	3	27-Nov-17	29-Nov-17	299	I Area: 1: Box Culverts - Finalize Structural Concept Reports:/ Plans
S1.30.01.1110	Area 1 Box Culverts - Area 1 Box Culverts - Submit Structural Concept Reports	0	0	-	29-Nov-17	299	♦ Area; 1: Box Culverts - Area 1 Box Culverts - Submit Structural Concept Reports and Plans to CJV
	and Plans to CJV						
S1.30.01.1120	Area 1 Box Culverts - CJV Document Processing	5	5	30-Nov-17	06-Dec-17	299	Area t Bax Culverts - CJV Document Processing
S1.30.01.1130	Area 1 Box Culverts - Submit Structural Concept Reports and Plans to CDOT	0	0		06-Dec-17	299	◆ Area 1 Bdx:Culverts:- Submit Structural:Concept Reports and Plans to CDOT
■ S1.30.01.1140	Area 1 Box Culverts - CDOT Review	15	15	07-Dec-17	28-Dec-17	299	□ Area,1 Box Culverts - CDOT Review
S1.30.01.1150	Area 1 Box Culverts - Comment Resolution Meeting (Optional)	1	1	28-Dec-17	28-Dec-17	299	l Area 1 Box Culverts - Comment Resolution Meeting (Optional)
	3 (- p a)						
Area 1 Box Culverts - Prei	iminary (30% Level) Plan Package	48	48	05-Dec-17	12-Feb-18	1154	
S1.30.10.1015	Area 1 Box Culverts - Preliminary Geotechnical Report	5	5	05-Dec-17	11-Dec-17	1197	II. Area 1 Box Culverts:- Preliminary Geotechnical Report
S1.30.10.1000	Area 1 Box Culverts - 30% Design	33	33	27-Dec-17	12-Feb-18	299	Area 1 Box Culverts - 30% Design
S1.30.10.1010	Area 1 Box Culverts - Preliminary 30% Plan Package	5	5	27-Dec-17	03-Jan-18	299	I Area 1. Box Culverts - Preliminary 30% Plan Package
S1.30.10.1020	Area 1 Box Culverts - 30% Plan Package QC / CJV / Interdiscipline	5	5	04-Jan-18	10-Jan-18	299	1 Area 1 Box/Culverts - 30%/Plan Package QC / CJV//Interdiscipline
31.50.10.1020	Area i box oulverts - 30 /6 i lairi ackage QO / 00 V / litter discipline		3	04-0a11-10	10-5411-10	255	a maca i box duveno -oo 70 naara aaraya aa 7 oo 7 nina aa aacaya aa 7 oo 7 nina aa aa aa aa aa aa aa aa aa aa a
S1.30.10.1050	Area 1 Box Culverts - 30% Plan Package Finalize	3	3	11-Jan-18	15-Jan-18	299	II: Area 1 Box Culverts - 30% Plan Package Finalize:
S1.30.10.1060	Area 1 Box Culverts - Preliminary (30% Level)Plan Package Submittal	0	0		15-Jan-18	299	♦ Area 1 Box Culverts - Préliminary (30% Level) Plan Package Submittal
S1.30.10.1070	Area 1 Box Culverts - 30% CJV Document Processing	5	5	16-Jan-18	22-Jan-18	299	
S1.30.10.1080	Area 1 Box Culverts - Submit Preliminary (30% Level) Plan Package to CDOT	0	0	10 0411 10	22-Jan-18	299	◆ Area 1 Box Culverts - Submit Preliminary (30% Level) Plan Package to GDOT
31.00.10.1000	Thea i box outverts outsimility (00% Level) turn datage to obot		O		22 0011 10	255	V THE SOCIETY CHIMMAN CONTROL
S1.30.10.1090	Area 1 Box Culverts - 30% CDOT Review	15	15	23-Jan-18	12-Feb-18	299	☐ Area 1 Box Guiverts - 30% CDOT Review
S1.30.10.1100	Area 1 Box Culverts - 30% Comment Resolution Meeting (Optional)	1	1	12-Feb-18	12-Feb-18	299	I Area 1 Box Gulverts - 30% Gomment Resolution Meeting (Optional)
0.1361.135	7. Carl 201. Carlotto Corro Commont Hospitalor mostling (Optional)		•	12 : 02 :0	12 : 65 : 6		
Area 1 Box Culverts - Fina	ıl (100% Level) Plan Package	57	57	13-Feb-18	02-May-18	299	
S1.30.20.1000	Area 1 Box Culverts - 100% Design	57	57	13-Feb-18	02-May-18	299	Area 1 Box Culverts: 100% Design
S1.30.20.1010	Area 1 Box Culverts - 100% Roadway Geometry Check	3	3	13-Feb-18	15-Feb-18	299	I. Area 1 Box Culverts - 100% Roadway Geometry Check
S1.30.20.1010	Area 1 Box Culverts - Final Geotechnical Report	5	5	13-Feb-18	19-Feb-18	299	II Area 1 Box Culverts - Final Geotechnical Report
S1.30.20.1020	Area 1 Box Culverts - Prepare 100% Design	10	10	13-Feb-18	26-Feb-18	299	Area 1 Box Culverts - Prepare 100% Design
	·	0		19-1 60-10	26-Feb-18		♦ Area 1 Box Culverts - Internal 60% Design Package
S1.30.20.1040	Area 1 Box Culverts - Internal 60% Design Package	-	0	07 5-6-40		299	
S1.30.20.1050	Area 1 Box Culverts - 100% Independent Design Check	5	5	27-Feb-18	05-Mar-18	299	Area 1 Box Culverts - 100% Independent Design Check
S1.30.20.1060	Area 1 Box Culverts - 100% Comment Resolution Meeting	1	1	06-Mar-18	06-Mar-18	299	Area 1 Box Culverts: - 100% Comment Resolution Meeting
S1.30.20.1070	Area 1 Box Culverts - 100% Design Revisions	3	3	09-Mar-18	13-Mar-18	299	II. Area 1 Box Culverts - 100% Design Revisions
S1.30.20.1080	Area 1 Box Culverts - 100% Drawing Revisions (CADD)	3	3	09-Mar-18	13-Mar-18	299	II Area 1 Box Gulverts - 100% Drawing Revisions (CADD)
S1.30.20.1090	Area 1 Box Culverts - Area 1 Box Culverts - 100% Spedal Provisions	2	2	12-Mar-18	13-Mar-18	299	II. Area 1 Box Gulverts - Area 1 Box Culverts - 100% Special Provisions:
S1.30.20.1100	Area 1 Box Culverts - 100% Plan Package	5	5	14-Mar-18	20-Mar-18	299	II. Area 1 Box Culverts - 100% Plan Package
S1.30.20.1130	Area 1 Box Culverts - 100% QC / CJV / Interdiscipline	5	5	21-Mar-18	27-Mar-18	299	It: Area; 1; Box Culverts : 100%, QC / CJV; / Interdiscipline:
— 01.00.20.1100				00 Mar 10	03-Apr-18	200	
S1.30.20.1140	Area 1 Box Culverts - 100% Final Design	5	5	28-Mar-18	03-Apr-16	299	I Area 1 Box Culverts - 1 00% Final Design

Actual Level of Effort Actual Work

Critical Remaining Work Milestone

CENTRAL 70

Page 133 of 399 TASK filter: All Activities





	Activity Name	J. 3. 2 31	Rem Dur	Start	Finish	Float 201	7 2018 2019 2020 2021 2022 2023
S1.30.20.1150	Area 1 Box Culverts - Submit Final (100% Level) Plan Package to CJV	0	0		03-Apr-18	299	
S1.30.20.1160	Area 1 Box Culverts - 100% CJV Document Processing	5	5	04-Apr-18	10-Apr-18	299	I Area 1 Box/Culverts;-:100% CJV Document Processing
S1.30.20.1170	Area 1 Box Culverts - Novin Bocument 1 rocessing Area 1 Box Culverts - Submit Final (100% Level) Plan Package to CDOT	0	0	04-Api-10	10-Apr-18	299	◆ Area 1 Box:Culverts:-Submit Final (100% Level) Plan Package to CDOT
<u> </u>							
S1.30.20.1180	Area 1 Box Culverts - 100% CDOT Review	15	15	11-Apr-18	01-May-18	299	: Area:1: Box Culverts:- 100% CDOT Review
S1.30.20.1190	Area 1 Box Culverts - 100% Comment Resolution Meeting (Mandatory)	1	1	02-May-18	02-May-18	299	Area:1:Box Culverts:-100% Comment Resolution Meeting (Mandatory)
Area 1 Box Culverts - Re	elease for Construction (RFC)	49	49	26-Apr-18	05-Jul-18	299	
S1.30.30.1010	Area 1 Box Culverts - Release for Construction (RFC)	49	49	26-Apr-18	05-Jul-18	299	Area 1 Box Culverts - Release for Construction (RFC)
S1.30.30.1000	Area 1 Box Culverts - RFC Design/Drawings Revisions	10	10	26-Apr-18	09-May-18	299	🗓 Area 1 Box Culverts - RFC Design/Drawings Revisions
S1.30.30.1020	Area 1 Box Culverts - RFC Update Special Provisions	5	5	03-May-18	09-May-18	299	J Area 1 Box Culverts; -: RFC: Update Special: Provisions;
S1.30.30.1030	Area 1 Box Culverts - RFC Documents	3	3	10-May-18	14-May-18	299	II. Area 1 Box Culverts - RFC Documents
S1.30.30.1060	Area 1 Box Culverts - RFC QC / CJV / Interdiscipline	5	5	15-May-18	21-May-18	299	II. Area 1 Box Culverts - RFC QC / CJV / Interdiscipline
S1.30.30.1070	Area 1 Box Culverts - RFC Finalize RFC Package	5	5	22-May-18	29-May-18	299	II Area:1:Box Culverts- RFC Finalize RFC Package:
S1.30.30.1080	Area 1 Box Culverts - Release for Construction (RFC) Submittal to CJV	0	0		29-May-18	299	. (Area;1:Box Culverts - Release for Construction;(RFC);Submittal to;CJV
S1.30.30.1090	Area 1 Box Culverts - RFC CJV Document Processing	5	5	30-May-18	05-Jun-18	299	Area 1 Box Culverts:- RFC CUV Document Processing
S1.30.30.1100	Area 1 Box Culverts - Release for Construction (RFC) Submittal to CDOT	0	0		05-Jun-18	299	♦ Area 1 Box Culverts:- Release for Construction (RFC) Submittal to CDOT
S1.30.30.1110	Area 1 Box Culverts - RFC CDOT Review	15	15	06-Jun-18	26-Jun-18	299	☐ :Area:1:Box Culverts - RFC CDOT Review
S1.30.30.1120	Area 1 Box Culverts - RFC Comment Resolution Meeting	1	1	27-Jun-18	27-Jun-18	299	I 'Area:1:Box Culverts - RFC Comment Resolution:Meeting
S1.30.30.1130	Area 1 Box Culverts - RFC Acceptance	0	0		27-Jun-18	299	♦ 'Area:1:Box Culverts - RFC Addept ance
S1.30.30.1140	Area 1 Box Culverts - RFC Final	5	5	28-Jun-18	05-Jul-18	299	Area 1 Box Culverts - RFC Final
S1.30.30.1150	Area 1 Box Culverts - RFC Documents to Field	0	0		05-Jul-18	299	♦ Area 1 Box Culverts - RFC Documents to Field
Area 1 Drainage - Pump Sta	ation	217	217	14-May-18	21-Mar-19	119	
Drainage - Pump Station		58	58	14-May-18	03-Aug-18	157	
S1.60.01.1000	Pump Station - Structural Concept Reports / Plans	58	58	14-May-18	03-Aug-18	157	Pump Station - Structural Concept Reports / Plans
S1.60.01.1010	Pump Station - Conceptual Design / Layout	20	20	14-May-18	11-Jun-18	119	📮 Pump Station - Conceptual Design / Layout
S1.60.01.1020	Pump Station - QC / CJV / Interdiscipline	5	5	12-Jun-18	18-Jun-18	119	II: Pump Station - QC / CJV / Interdiscipline:
S1.60.01.1050	Pump Station - Finalize	3	3	19-Jun-18	21-Jun-18	119	II: Pump Station - Finalize
S1.60.01.1060	Pump Station - Drainage Concept Report (30% Level) Plan Package Submittal	0	0		21-Jun-18	119	→ Pump Station - Drainage:Concept Report (30%:Level):Plan Package:Submittal
S1.60.01.1070	Pump Station - CJV Document Processing	5	5	22-Jun-18	28-Jun-18	119	II Pump Station:- CUV Document Processing
S1.60.01.1080	Pump Station - Submit Preliminary (30% Level) Plan Package to CDOT	0	0		28-Jun-18	119	♦ Pump Station - Submit Preliminary (30% Level)Plan Package to CDOT
S1.60.01.1090	Pump Station - CDOT Review	15	15	29-Jun-18	20-Jul-18	119	□ Pump Station - CDOT Review
S1.60.01.1100	Pump Station - Comment Resolution Meeting (Optional)	1	1	20-Jul-18	20-Jul-18	119	I Pump Station - Comment Resolution Meeting (Optional)
S1.60.01.1110	Pump Station - Incorporate / Disposition CDOT Comments	10	10	23-Jul-18	03-Aug-18	157	Pump Station: Incorporate / Disposition CDOT Comments
Drainage - Pump Station	n Preliminary (30% Level) Plan Package	43	43	23-Jul-18	20-Sep-18	119	
S1.60.10.1000	Pump Station - 30% Design	43	43	23-Jul-18	20-Sep-18	119	Pump Station + 30% Design
S1.60.10.1010	Pump Station - Preliminary 30% Plan Package	15	15	23-Jul-18	10-Aug-18	119	□ Pump Station - Preliminary 30% Plan Package
S1.60.10.1020	Pump Station - QC / CJV / Interdiscipline	5	5	13-Aug-18	17-Aug-18	119	I Pump Station - QC / CJV / Interdiscipline
S1.60.10.1050	Pump Station - Finalize	3	3	20-Aug-18	22-Aug-18	119	li Pump Station - Finalize
S1.60.10.1060	Pump Station - Preliminary (30% Level)Plan Package Submittal	0	0		22-Aug-18	119	:
S1.60.10.1070	Pump Station - CJV Document Processing	5	5	23-Aug-18	29-Aug-18	119	It :Pump Station:- CJV Document Processing
S1.60.10.1080	Pump Station - Submit Preliminary (30% Level)Plan Package to CDOT	0	0		29-Aug-18	119	♦ Pump Station:-Submit:Preliminary (30% Level)Plan Package to CDOT
S1.60.10.1090	Pump Station - CDOT Review	15	15	30-Aug-18	20-Sep-18	119	□ Púmp Station ⊦ CDOT Review
S1.60.10.1100	Pump Station - Comment Resolution Meeting (Optional)	1	1	20-Sep-18	· · · · · · · · · · · · · · · · · · ·	119	I Pump Station - Comment Resolution Meeting (Optional)
	n Final (100% Level) Plan Package	82	82	21-Sep-18	18-Jan-19	119	7,1,1
S1.60.20.1000	Pump Station - 100% Design	82	82	21-Sep-18	18-Jan-19	119	Pump \$tation - 100% Design
S1.60.20.1010	Pump Station - Final Geotechnical Report	10	10	21-Sep-18	04-Oct-18	134	::::::::::::::::::::::::::::::::::::::
S1.60.20.1020	Pump Station - Prepare 100 Design	25	25	21-Sep-18	25-Oct-18	119	□: Pump Station - Prepare 100 Design
S1.60.20.1030	Pump Station - Drawing Production (CADD)	20	20	28-Sep-18	25-Oct-18	119	□ Pump Station - Drawing Production (CADD)
S1.60.20.1040	Pump Station - Internal 60% Design Package	0	0		25-Oct-18	119	♦ Pump Station - Internal 60% Design Package
S1.60.20.1050	Pump Station - Independent Design Check	15	15	26-Oct-18	15-Nov-18	119	□: Pump Station - Independent Design Check
S1.60.20.1060	Pump Station - Design Revisions	15	15	05-Nov-18	27-Nov-18	119	☐ Pump Station - Design Revisions
S1.60.20.1070	Pump Station - Drawing Revisions (CADD)	15	15	05-Nov-18	27-Nov-18	119	□ Pump Station - Drawing Revisions (CADD)
S1.60.20.1080	Pump Station - Special Provisions	10	10	12-Nov-18	27-Nov-18	119	□ Pump Station - Special Próvisions
S1.60.20.1090	Pump Station - Comment Resolution Meeting	1	1	16-Nov-18	16-Nov-18	119	II Pump Station - Comment Resolution Meeting

Remaining Level of Effor
Actual Level of Effort

Actual Work

Remaining Work
Critical Remaining Work
Milestone

CENTRAL 70

Page 134 of 399 TASK filter: All Activities





	Activity Name	Orgl Dur	Rem Dur	Start	Finish	Total Float 2017	2018 2019	2020 2021 2022 2023
S1.60.20.1100	Pump Station - 100% Plan Package	5	5	28-Nov-18	04-Dec-18	119	Pump Station: 100	
S1.60.20.1130	Pump Station - QC / CJV / Interdiscipline	5	5	05-Dec-18	11-Dec-18	119	1 Pump Station - QC	/, CJV:/:Interdiscipline
S1.60.20.1140	Pump Station - Final Design	5	5	12-Dec-18	18-Dec-18	119	☐ Pump Station + Fin	al Désign
S1.60.20.1150	Pump Station - Submit Final (100% Level) Plan Package to CJV	0	0		18-Dec-18	119	◆ Pump Station - Sult	omit Final (100% Level) Plan Package to CJV
S1.60.20.1160	Pump Station - CJV Document Processing	5	5	19-Dec-18	26-Dec-18	119	I Pump Station - Cվ	V Þócument Processing;
S1.60.20.1170	Pump Station - Submit Final (100% Level) Plan Package to CDOT	0	0		26-Dec-18	119	🔷 Pump Station - Su	hmit;Final(100%;Level);Plan;Package to CDOT
S1.60.20.1180	Pump Station - CDOT Review	15	15	27-Dec-18	17-Jan-19	119	📮 Pump Station - C	.DOT Review
S1.60.20.1190	Pump Station - Comment Resolution Meeting (Mandatory)	1	1	18-Jan-19	18-Jan-19	119	I։ Pաmp Station - C	omment Resolution Meeting (Mandatory)
Drainage - Pump Station R	Release for Construction (RFC)	49	49	14-Jan-19	21-Mar-19	119		
S1.60.30.1010	Pump Station - Release for Construction (RFC)	49	49	14-Jan-19	21-Mar-19	119	Pump Station	- Release for Construction (RFC)
S1.60.30.1000	Pump Station - Design/Drawings Revisions	10	10	14-Jan-19	25-Jan-19	119	□ Pump Station - D	Design/Drawings Revisions
S1.60.30.1020	Pump Station - Update Special Provisions	5	5	21-Jan-19	25-Jan-19	119		Jpdate Special Provisions
S1.60.30.1030	Pump Station - RFC Documents	3	3	28-Jan-19	30-Jan-19	119	I Pump Station; -∤	
S1.60.30.1060	Pump Station - QC / CJV / Interdiscipline	5	5	31-Jan-19	06-Feb-19	119		QC / CJV:/ Interdiscipliné
S1.60.30.1070	Pump Station - Finalize RFC Package	5	5	07-Feb-19	13-Feb-19	119		Finalize RFC Package
		0	-	07-1 60-19		119		
S1.60.30.1080	Pump Station - Release for Construction (RFC) Submittal to CJV	0	0		13-Feb-19	119	V Fump Station -	Release for Construction (RFC) Submittal to CUV
S1.60.30.1090	Pump Station - CJV Document Processing	5	5	14-Feb-19	20-Feb-19	119	☐ Pump Station -	CJV Document Processing
S1.60.30.1100	Pump Station - Release for Construction (RFC) Submittal to CDOT	0	0		20-Feb-19	119	💠 Pump \$tatjon -	Release for Construction (RFC) Submittal to CDOT
S1.60.30.1110	Pump Station - CDOT Review	15	15	21-Feb-19	13-Mar-19	119	☐ Pump Station	- CDOT Review
S1.60.30.1120	Pump Station - Comment Resolution Meeting	1	1	14-Mar-19	14-Mar-19	119		- Camment Resolution Meeting
S1.60.30.1130	Pump Station - Acceptance	0	0	14-Wai-13	14-Mar-19	119	Pump Station Pump Station	
S1.60.30.1140	Pump Station - Final	5	5	15-Mar-19	21-Mar-19	119	Pump Station	
S1.60.30.1150	Pump Station - RFC Documents to Field	0	0	13-Wai-19	21-Mar-19	119		- RFC Doouments to Field
	Fullip Station - NFC Documents to Field	101	101	11-Feb-19		47	Funip Station	+ MFG Decomens to Field
Area 1 Sound Walls	(4000/ Level) Plan Perlana				02-Jul-19			
Area 1 Sound Walls - Final	, , , , , , , , , , , , , , , , , , , ,	57	57	11-Feb-19	30-Apr-19	47		1 1 1 1 1 1 1 1 1 1 1 1 1 1 1 1 1 1 1
S1.20.20.1000	Area 1 Sound Walls - 100% Design	57	57	11-Feb-19	30-Apr-19	47		und Walls - 100% Design
S1.20.20.1010	Area 1 Sound Walls - Roadway Geometry Check	3	3	11-Feb-19	13-Feb-19	47		Nalls - Roadway Geometry Check
S1.20.20.1020	Area 1 Sound Walls - Final Geotechnical Report	5	5	11-Feb-19	15-Feb-19	47		Nalls - Final Geotechnical Report
S1.20.20.1030	Area 1 Sound Walls - Prepare 100% Design	10	10	11-Feb-19	22-Feb-19	47		Walls - Prepare 100% Design
S1.20.20.1040	Area 1 Sound Walls - Internal 60% Design Package	0	0		22-Feb-19	47		Walls - Internal;60% Design Package
S1.20.20.1050	Area 1 Sound Walls - Independent Design Check	5	5	25-Feb-19	01-Mar-19	47	: ; ; ; ; ; ; ; ; ; ; ; ; ; I ; Area, 1; Sound	Walls - Independent Design Check : : : : : : : : : : : : : : : : : : :
S1.20.20.1060	Area 1 Sound Walls - Comment Resolution Meeting	1	1	04-Mar-19	04-Mar-19	47	i i i i i i i i i i i i i i l Area 1 Sound	Walls - Comment Resolution Meeting
S1.20.20.1070	Area 1 Sound Walls - Design Revisions	3	3	07-Mar-19	11-Mar-19	47	i i i i i i i i i i i i i i i i i I Area 1 Sound	Walls - Design Revisions
S1.20.20.1080	Area 1 Sound Walls - Drawing Revisions (CADD)	3	3	07-Mar-19	11-Mar-19	47		Walls: Drawing Revisions (CADD)
S1.20.20.1090	Area 1 Sound Walls - Special Provisions	2	2	08-Mar-19	11-Mar-19	47	I Area 1 Sound	Walls:-Special Provisions
S1.20.20.1100	Area 1 Sound Walls - 100% Plan Package	5	5	12-Mar-19	18-Mar-19	47	II. Area 1 Sound	f.Walls - 100% Plan Package
S1.20.20.1130	Area 1 Sound Walls - QC / CJV / Interdiscipline	5	5	19-Mar-19	25-Mar-19	47	I Area 1 Sound	d Walls - QC / CJV / Interdiscipline
S1.20.20.1140	Area 1 Sound Walls - Final Design	5	5	26-Mar-19	01-Apr-19	47	🕽 Area 1 Soun	d Walls - Final Design
S1.20.20.1150	Area 1 Sound Walls - Submit Final (100% Level) Plan Package to CJV	0	0		01-Apr-19	47	♦ Area 1 Soun	d Walls - Submit Final;(100% Level) Plan Package to CJV
S1.20.20.1160	Area 1 Sound Walls - CJV Document Processing	5	5	02-Apr-19	08-Apr-19	47	l Area 1 Soun	d Walls;- CJV Document Processing
S1.20.20.1170	Area 1 Sound Walls - Submit Final (100% Level) Plan Package to CDOT	0	0	1	08-Apr-19	47		d Walls:- Submit;Final;(100% Level);Plan;Package to CDO;T
	` , ,				·			
S1.20.20.1180	Area 1 Sound Walls - CDOT Review - 100%	15	15	09-Apr-19	29-Apr-19	47		nd Walls + CDOT Review - 100%
S1.20.20.1190	Area 1 Sound Walls - Comment Resolution Meeting (Mandatory)	1	1	30-Apr-19	30-Apr-19	47	I ¦Area:1;So∟	und Walls - Comment Resolution Meeting (Mandatory)
Area 1 Sound Walls - Relea	ase for Construction (RFC)	49	49	24-Apr-19	02-Jul-19	47		
S1.20.30.1010	Area 1 Sound Walls - Release for Construction (RFC)	49	49	24-Apr-19	02-Jul-19	47	Area 1	Sound Walls - Réléasé for Construction (RFC)
S1.20.30.1000	Area 1 Sound Walls - Design/Drawings Revisions	10	10	24-Apr-19	07-May-19	47		und Walls - Design/Drawings Revisions
\$1.20.30.1020	Area 1 Sound Walls - Update Special Provisions	5	5	01-May-19	07-May-19	47		und Walls - Update Special Provisions
S1.20.30.1030	Area 1 Sound Walls - RFC Documents	3	3	08-May-19	10-May-19	47		und Walls;-:RFC Documents
S1.20.30.1060	Area 1 Sound Walls - QC / CJV / Interdiscipline	5	5	13-May-19	17-May-19	47		und Walls - QC / CJV / Interdiscipline
S1.20.30.1000	Area 1 Sound Walls - Finalize RFC Package	5	5	20-May-19	24-May-19	47		pund Walls - Finalize RFC Package
S1.20.30.1070	Area 1 Sound Walls - Finalize RFC Fackage Area 1 Sound Walls - Release for Construction (RFC) Submittal to CJV	0	0	20-iviay-19	24-May-19	47		pund Walls - Release for Construction (RFC) Submittal to CJV
	<u> </u>			00.11				
S1.20.30.1090	Area 1 Sound Walls - CJV Document Processing	5	5	28-May-19	03-Jun-19	47		ound Walls - CJV Document Processing
S1.20.30.1100	Area 1 Sound Walls - Release for Construction (RFC) Submittal to CDOT	0	0		03-Jun-19	47	♦ Airea 1 S	ound Walls - Release for Construction (RFC) Submittal to CDOT

Actual Level of Effort Actual Work

Critical Remaining Work Milestone

CENTRAL 70

Page 135 of 399 TASK filter: All Activities





	Activity Name	Orgl Dur	Rem Dur	Start	Finish	Total Float 2017	2018 2019 2020 2021 2022 2023
							3
S1.20.30.1110	Area 1 Sound Walls - CDOT Review - RFC	15	15	04-Jun-19	24-Jun-19	47	Area:1 Sound Walls - CDOT Review - RFC:
S1.20.30.1120	Area 1 Sound Walls - Comment Resolution Meeting	1	1	25-Jun-19	25-Jun-19	47	l 'Area:1 Sound: Walls - Comment Resolution Meeting
S1.20.30.1130	Area 1 Sound Walls - Acceptance	0	0		25-Jun-19	47	♦ Area 1 Sound Walls - Acceptance
S1.20.30.1140	Area 1 Sound Walls - Final	5	5	26-Jun-19	02-Jul-19	47	🌡 Arėa 1 Sound Walls - Final
S1.20.30.1150	Area 1 Sound Walls - RFC Documents to Field	0	0		02-Jul-19	47	◆ Area 1 Sound Walls - RF¢ Documents to Field
📥 Area 1 Drainage Weirs and Ga	ates	101	101	28-Jan-19	18-Jun-19	57	
Area 1 Drainage Weirs and	Gates - Final (100% Level) Plan Package	57	57	28-Jan-19	16-Apr-19	57	
S1.40.20.1000	Area 1 Drainage Weirs and Gates - 100% Design	57	57	28-Jan-19	16-Apr-19	57	Area 1 Drainage Weirs and Gates - 100% Design
S1.40.20.1010	Area 1 Drainage Weirs and Gates - 100% Roadway Geometry Check	3	3	28-Jan-19	30-Jan-19	57	I Area 1 Drainage Weirs and Gates - 100% Roadway Geometry Check
S1.40.20.1020	Area 1 Drainage Weirs and Gates - Final Geotechnical Report	5	5	28-Jan-19	01-Feb-19	57	Area 1 Drainage Weirs and Gates - Final Geotechnical Report
S1.40.20.1030	Area 1 Drainage Weirs and Gates - Prepare 100% Design	10	10	28-Jan-19	08-Feb-19	57	Area 1 Drainage Weirs and Gates - Prepare 100% Design
S1.40.20.1030	Area 1 Drainage Weirs and Gates - Internal 60% Design Package	0	0	20-3411-19	08-Feb-19	57	Area 1 Drainage:Weirs and Gates:-Internal 60% Design Package
S1.40.20.1050	Area 1 Drainage Weirs and Gates - 100% Independent Design Check	5	5	11-Feb-19	15-Feb-19	57	I. Area 1 Drainage Weirs and Gates - 100% Independent ⊅esign Check
■ S1.40.20.1060	Area 1 Drainage Weirs and Gates - 100% Comment Resolution Meeting	1	1	18-Feb-19	18-Feb-19	57	I. Area 1 Drainage Weirs and Gates - 100% Comment Resolution Meeting
S1.40.20.1070	Area 1 Drainage Weirs and Gates - 100% Design Revisions	3	3	21-Feb-19	25-Feb-19	57	I Area 1 Drainage Weirs and Gates - 100% Design Revisions
S1.40.20.1080	Area 1 Drainage Weirs and Gates - 100% Drawing Revisions (CADD)	3	3	21-Feb-19	25-Feb-19	57	It∵Area.1;Drainage Weirs and Gates - 100% Drawing Revisions (CADD):
■ S1.40.20.1090	Area 1 Drainage Weirs and Gates - 100% Special Provisions	2	2	22-Feb-19	25-Feb-19	57	It :Area;1;Drainage Weirs and Gates + 100% Special Provisions
S1.40.20.1100	Area 1 Drainage Weirs and Gates - 100% Plan Package	5	5	26-Feb-19	04-Mar-19	57	Area 1: Drainage Weirs and Gates:- 100% Plan Package
S1.40.20.1130	Area 1 Drainage Weirs and Gates - 100% QC / CJV / Interdiscipline	5	5	05-Mar-19	11-Mar-19	57	1 Area 1 Drainage: Weir's and Gates - 100% QC:/ CUV / Interdiscipline
S1.40.20.1140	Area 1 Drainage Weirs and Gates - 100% Final Design	5	5	12-Mar-19	18-Mar-19	57	Area 1 Drainage Weirs and Gates - 100% Final Design
S1.40.20.1150	Area 1 Drainage Weirs and Gates - Submit Final (100% Level) Plan Package to CJV	0	0		18-Mar-19	57	♦ Area i Drainage Weirs and Gates - Submit Final (100% Level) Plan Package to CJV
S1.40.20.1160	Area 1 Drainage Weirs and Gates - 100% CJV Document Processing	5	5	19-Mar-19	25-Mar-19	57	II. Area 1 Dráinage Weirs and Gates - 100% GJV Document Processing
S1.40.20.1170	Area 1 Drainage Weirs and Gates - Submit Final (100% Level) Plan Package to CDOT	0	0		25-Mar-19	57	♦ Area 1 Dráinage Weirs and Gates - Submit Final (100% Level) Plan Package to CDOT
S1.40.20.1180	Area 1 Drainage Weirs and Gates - 100% CDOT Review	15	15	26-Mar-19	15-Apr-19	57	☐ Area 1 Drainage Weirs and Gates - 100% CDOT Review
S1.40.20.1190	Area 1 Drainage Weirs and Gates - 100% Comment Resolution Meeting (Mandatory)	1	1	16-Apr-19	16-Apr-19	57	I. Area 1 Drainage Weirs and Gates -: 100% Comment Resolution Meeting (Иалоаtоту)
Area 1 Drainage Weirs and	Gates - Release for Construction (RFC)	49	49	10-Apr-19	18-Jun-19	57	
S1.40.30.1010	Area 1 Drainage Weirs and Gates - Release for Construction (RFC)	49	49	10-Apr-19	18-Jun-19	57	Area 1 Drainage Weirs and Gates - Release for Construction (RFC)
S1.40.30.1000	Area 1 Drainage Weirs and Gates - RFC Design/Drawings Revisions	10	10	10-Apr-19	23-Apr-19	57	. □: Area 1 Drainage Weirs and Gates - RFC Design/Drawings Revisions
S1.40.30.1020	Area 1 Drainage Weirs and Gates - RFC Update Special Provisions	5	5	17-Apr-19	·	57	. II. 'Area 1 Drainage Weirs and Gates - RFC Update Special Provisions
	· ·			·	· ·		l⊢Area.1.Drainage Weirs and Gates - RFC Documents
S1.40.30.1030	Area 1 Drainage Weirs and Gates - RFC Documents Area 1 Drainage Weirs and Gates - RFC QC / CJV / Interdiscipline	5	3 5	24-Apr-19	26-Apr-19	57 57	I: Area 1: Drainage Weirs and Gates - RFC Documents I: Area 1: Drainage Weirs and Gates - RFC QC / CJV / Interdiscipline
S1.40.30.1060	Area 1 Drainage Weirs and Gates - RFC QC / CJV / Interdiscipline	5	5	29-Apr-19	03-May-19	57	I Area. i. Drainage weirs and Gates - HFC QC / CJV / Interdiscipline
S1.40.30.1070	Area 1 Drainage Weirs and Gates - RFC Finalize RFC Package	5	5	06-May-19	10-May-19	57	1 Area 1 Drainage Weirs and Gates RFC Finalize RFC Package
S1.40.30.1080	Area 1 Drainage Weirs and Gates - Release for Construction (RFC) Submittal to CJV	0	0		10-May-19	57	♦: Area 1 Drainage: Weirs and Gates: -Release for Construction (RFC) Submittal to CJV
S1.40.30.1090	Area 1 Drainage Weirs and Gates - RFC CJV Document Processing	5	5	13-May-19	17-May-19	57	II. Area 1 Drainage Weirs and Gates - RFC CJV Document Processing
S1.40.30.1100	Area 1 Drainage Weirs and Gates - 'Release for Construction (RFC) Submittal to CDOT	0	0		17-May-19	57	♦ Area 1 Drainage Weirsland Gates - 'Release for Construction (RFC) Submittal to CDOT:
S1.40.30.1110	Area 1 Drainage Weirs and Gates - RFC CDOT Review	15	15	20-May-19	10-Jun-19	57	☐: Area 1 Drainage Weirs and Gates -: RFC CDOT Review:
S1.40.30.1120	Area 1 Drainage Weirs and Gates - RFC Comment Resolution Meeting	1	1	11-Jun-19	11-Jun-19	57	I. Area 1 Drainage Weir's and Gates - RFC Comment Resolution Meeting
S1.40.30.1130	Area 1 Drainage Weirs and Gates - RFC Acceptance	0	0		11-Jun-19	57	♦ Area 1 Drainage Weirs and Gates - RFC Acceptance
S1.40.30.1140	Area 1 Drainage Weirs and Gates - RFC Final	5	5	12-Jun-19	18-Jun-19	57	II Area 1 Drainage Weirs and Gates - RFC Final
S1.40.30.1150	Area 1 Drainage Weirs and Gates - RFC Documents to Field	0	0		18-Jun-19	57	♦ Area 1 Drainage Weirs and Gates - RFC Documents to Field
📥 Area 1 Non-Standard Drainag	e Structures	101	101	28-Jan-19	18-Jun-19	57	
	nage Structures - Final (100% Level) Plan Package	57	57	28-Jan-19	16-Apr-19	57	
Area 1 Non-Standard Drain					10.4.10		
S1.50.20.1000	Area 1 Non-Standard Drainage Structures - 100% Design	57	57	28-Jan-19	16-Apr-19	57	Area 1 Non-Standard Drainage Structures - 100% Design

Critical Remaining Work Milestone

CENTRAL 70

Page 136 of 399 TASK filter: All Activities



Activity ID			Activity Name	Orgl Dur	Rem Dur	Start	Finish	Total Float	2017	2018 2019 2020 2021 2022 2023 2024
								Float		-
		S1.50.20.1010	Area 1 Non-Standard Drainage Structures - 100% Roadway Geometry Check	3	3	28-Jan-19	30-Jan-19	57		Area 1 Non-Standard Drainage Structures - 100%: Roadway Geometry Check
ш		S1.50.20.1020	Area 1 Non-Standard Drainage Structures - Final Geotechnical Report	5	5	28-Jan-19	01-Feb-19	57		l Area 1 Non-Standard Drainage Structures - Final Geotechnical Report
ш		S1.50.20.1030	Area 1 Non-Standard Drainage Structures - Prepare 100% Design	10	10	28-Jan-19	08-Feb-19	57		🗓 Area 1 Non-Standard Drainage Structures - Prepare 100% Design
ш		S1.50.20.1040	Area 1 Non-Standard Drainage Structures - Internal 60% Design Package	0	0		08-Feb-19	57		♦ Area 1 Non-Standard Drainage Structures - Internat 60% Design Package
ш		S1.50.20.1050	Area 1 Non-Standard Drainage Structures - 100% Independent Design Check	5	5	11-Feb-19	15-Feb-19	57		II. Area 1 Non-Standard Drainage Structures:- 100% Independent Design Chepk
		S1.50.20.1060	Area 1 Non-Standard Drainage Structures - 100% Comment Resolution Meeting	1	1	18-Feb-19	18-Feb-19	57		Il Area 1 Non-Standard Drainage Structures - 100% Comment Resolution Meeting
ш		S1.50.20.1070	Area 1 Non-Standard Drainage Structures - 100% Design Revisions	3	3	21-Feb-19	25-Feb-19	57		t Area;1:Non-Standard Drainage:Structures - 100% Design:Revisions;
ш		S1.50.20.1080	Area 1 Non-Standard Drainage Structures - 100% Drawing Revisions (CADD)	3	3	21-Feb-19	25-Feb-19	57		t Area:1.Non-Standard Drainage:Structures - 100% Drawing:Revisions (CAD□)
ш		S1.50.20.1090	Area 1 Non-Standard Drainage Structures - 100% Special Provisions	2	2	22-Feb-19	25-Feb-19	57		t :Area;1:Non-Standard Drainage:Structures - 100% Special Provisions
ш		S1.50.20.1100	Area 1 Non-Standard Drainage Structures - 100% Plan Package	5	5	26-Feb-19	04-Mar-19	57		II Area 1 Non⊦Standard Drainage Structures - 100% Plan Package
		S1.50.20.1130	Area 1 Non-Standard Drainage Structures - 100% QC / CJV / Interdiscipline	5	5	05-Mar-19	11-Mar-19	57		1 Area 1 Non-Standard Drainage Structures - 100% QC / CJV / Interdiscipline
ш		S1.50.20.1140	Area 1 Non-Standard Drainage Structures - 100% Final Design	5	5	12-Mar-19	18-Mar-19	57	+ 1- 1- 1- 1- 1	II: Area 1 Non-Standard Drainage Structures:- 100% Final Design
		■ S1.50.20.1150	Area 1 Non-Standard Drainage Structures - Submit Final (100% Level) Plan Package to CJV	0	0		18-Mar-19	57		♦ Area 1 Non-Standard Drainage Structures - Submit Final (100% Level) Plan Package to CJV
		S1.50.20.1160	Area 1 Non-Standard Drainage Structures - 100% CJV Document Processing	5	5	19-Mar-19	25-Mar-19	57		It Area:1 Non-Standard Drainage:Structures -: 100% CJV Document Processing
ш		S1.50.20.1170	Area 1 Non-Standard Drainage Structures - Submit Final (100% Level) Plan Package to CDOT	0	0		25-Mar-19	57		♦ Area:1 Non-Standard Drainage:Structures - Submit Final (100% Level) Plan Package to CDOT
ш		S1.50.20.1180	Area 1 Non-Standard Drainage Structures - 100% CDOT Review	15	15	26-Mar-19	15-Apr-19	57		☐ Area 1 Non-Standard:Drainage Structures - 100% CDOT Review
ш		S1.50.20.1190	Area 1 Non-Standard Drainage Structures - 100% Comment Resolution Meeting (Mandatory)	1	1	16-Apr-19	16-Apr-19	57		il Area 1 Non-Standard Drainage Structures - 100% Comment Resolution Meeting (Mandatory):
		Area 1 Non-Standard Drain	nage Structures - Release for Construction (RFC)	49	49	10-Apr-19	18-Jun-19	57		
		S1.50.30.1010	Area 1 Non-Standard Drainage Structures - Release for Construction (RFC)	49	49	10-Apr-19	18-Jun-19	57		Area 1 Non-Standard Drainage Structures: Release for Construction (RFC)
ш		S1.50.30.1000	Area 1 Non-Standard Drainage Structures - RFC Design/Drawings Revisions	10	10	10-Apr-19	23-Apr-19	57		□ Area 1 Non-Standard Drainage: Structures - RFC Design/Drawings Revisions:
		S1.50.30.1020	Area 1 Non-Standard Drainage Structures - RFC Update Special Provisions	5	5	17-Apr-19	23-Apr-19	57		II: Area 1 Non-Standard Drainage: Structures - RFC: Update Special Provisions
		S1.50.30.1030	Area 1 Non-Standard Drainage Structures - RFC Documents	3	3	24-Apr-19	26-Apr-19	57	- 1- 1- 1- 1- 1	Area 1 Non-Standard Drainage Structures - RFC Documents
		S1.50.30.1060	Area 1 Non-Standard Drainage Structures - RFC QC / CJV / Interdiscipline	5	5	29-Apr-19	03-May-19	57		Area 1 Non-Standard Drainage Structures - RFC QC / CJV / Interdiscipline
		S1.50.30.1070	Area 1 Non-Standard Drainage Structures - RFC Finalize RFC Package	5	5	06-May-19	10-May-19	57		1 Area 1 Non-Standard Drainage Structures - RFC Finalize RFC Package
ш		S1.50.30.1080	Area 1 Non-Standard Drainage Structures - Release for Construction (RFC) Submittal to CJV	0	0		10-May-19	57		◆ Area 1 Non-Standard Drainage Structures - Réléase for Construction (RFC) Submittal to CJV
		S1.50.30.1090	Area 1 Non-Standard Drainage Structures - RFC CJV Document Processing	5	5	13-May-19	17-May-19	57		I Area 1 Non-Standard Drainage Structures:- RFC CJV Dodument Processing
		S1.50.30.1100	Area 1 Non-Standard Drainage Structures - 'Release for Construction (RFC) Submittal to CDOT	0	0		17-May-19	57		♠ Area 1 Non-Standard Drainage Structures: Release for Construction (RFC) Submittal to CDOT
		S1.50.30.1110	Area 1 Non-Standard Drainage Structures - RFC CDOT Review	15	15	20-May-19	10-Jun-19	57		☐ Area 1 Non-Standard Drainage Structures - RFC CDOT Review
		S1.50.30.1120	Area 1 Non-Standard Drainage Structures - RFC Comment Resolution Meeting	1	1	11-Jun-19	11-Jun-19	57		I. Area 1 Non-Standard Drainage Structures - RFC Comment Resolution Meeting
		S1.50.30.1130	Area 1 Non-Standard Drainage Structures - RFC Acceptance	0	0		11-Jun-19	57		◆ Area 1 Non-Standard Drainage Structures - RFC Acceptance
		S1.50.30.1140	Area 1 Non-Standard Drainage Structures - RFC Final	5	5	12-Jun-19	18-Jun-19	57		Area 1 Non-Standard Drainage Structures - RFC Final
		S1.50.30.1150	Area 1 Non-Standard Drainage Structures - RFC Documents to Field	0	0		18-Jun-19	57		♣ Area 1 Non-Standard Drainage Structures:- RFC:Documents to Field
		Area 1 Sign Structures		101	101	19-Dec-18	10-May-19	83		
		Sign Structures - Final (100	,	57	57	19-Dec-18	11-Mar-19	83		
		S1.25.20.1000	Area 1 Signs 100% Design	57	57	19-Dec-18	11-Mar-19	83		Area 1 Signs;100% Design
		S1.25.20.1010	Area 1 Signs - Roadway Geometry Check	3	3	19-Dec-18	21-Dec-18	83		I: Area 1 Signs - Roadway;Gebmetry;Check:
		ining Level of Effect	Domaining Work							
			Remaining Work	CFN	ITR	AL 70				Central 70
	Actual		Critical Remaining Work							Front Range
	Actual	Work ♦ • I	Milestone		age 137 c (filter: All	Activities				Mobility Group
1			l l	., .						INIODITE CIOUD



	Activity Name	Orgl Dur	Rem Dur	Start	Finish	Total	2010
						Float 2017	2018 2019 2020 2021 2022 2023 20
S1.25.20.1020	Area 1 Signs - Final Geotechnical Report	5	5	19-Dec-18	26-Dec-18	83	II: 'Area;1:Signs - Final Geotechnical Report
S1.25.20.1030	Area 1 Signs - Prepare 100% Design	10	10	19-Dec-18	03-Jan-19	83	☐ Area 1 Signs - Prepare 100% Design
S1.25.20.1040	Area 1 Signs - Internal 60% Design Package	0	0		03-Jan-19	83	♦ Area 1 Signs - Internal 60% Design Package
S1.25.20.1050	Area 1 Signs - Independent Design Check	5	5	04-Jan-19	10-Jan-19	83	□ Area 1 Signs:-Independent Design Check
		1	1		11-Jan-19	83	I. Area 1 Signs: - Independent Design Orleck
S1.25.20.1060	Area 1 Signs - Comment Resolution Meeting			11-Jan-19			
S1.25.20.1070	Area 1 Signs - Design Revisions	3	3	16-Jan-19	18-Jan-19	83	II. Area 1 Signs - Design Revisions
S1.25.20.1080	Area 1 Signs - Drawing Revisions (CADD)	3	3	16-Jan-19	18-Jan-19	83	Area 1 Signs - Drawing Revisions (CADD)
S1.25.20.1090	Area 1 Signs - Special Provisions	2	2	17-Jan-19	18-Jan-19	83	II Area 1 Signs ∹Special Provisions
S1.25.20.1100	Area 1 Signs - 100% Plan Package	5	5	21-Jan-19	25-Jan-19	83	II. Area:1 Signs - 100% Plan Package
S1.25.20.1130	Area 1 Signs - QC / CJV / Interdiscipline	5	5	28-Jan-19	01-Feb-19	83	I Area 1 Signs - QC / CJV / Interdiscipline
S1.25.20.1140	Area 1 Signs - Final Design	5	5	04-Feb-19	08-Feb-19	83	I Area 1 Signs;- Final Design
S1.25.20.1150	Area 1 Signs - Submit Final (100% Level) Plan Package to CJV	0	0	011.00.10	08-Feb-19	83	♦ Area 1 Signs:- Submit Final (100% Level) Plan Package to CJV
S1.25.20.1160	Area 1 Signs - CJV Document Processing	5	5	11-Feb-19	15-Feb-19	83	:I Area 1 Signs -: CJV Document: Processing
				11-560-19			
S1.25.20.1170	Area 1 Signs - Submit Final (100% Level) Plan Package to CDOT	0	0		15-Feb-19	83	Area 1 Signs - Submit Final (100% Level) Plan Package to CDOT
S1.25.20.1180	Area 1 Signs - CDOT Review	15	15	18-Feb-19	08-Mar-19	83	☐ Area 1 Signs - CDOT/Review
		10					
S1.25.20.1190	Area 1 Signs - Comment Resolution Meeting (Mandatory)	1	1	11-Mar-19	11-Mar-19	83	I Area 1 Signs - Comment Resolution Meeting (Mandatory)
Sign Structures - Rel	ease for Construction (RFC)	49	49	05-Mar-19	10-May-19	83	
S1.25.30.1010	Area 1 Signs - Release for Construction (RFC)	49	49	05-Mar-19	10-May-19	83	Area 1 Signs - Release for Construction (RFC)
S1.25.30.1000	Area 1 Signs - Design/Drawings Revisions	10	10	05-Mar-19	18-Mar-19	83	II. Area 1 Signs - Design/Drawings Revisions.
S1.25.30.1020	Area 1 Signs - Update Special Provisions	5	5	12-Mar-19	18-Mar-19	83	III Area I Signs - Update Special Provisions
	<u> </u>	3	-			83	I/ Area 1 Signs - RFC Documents
S1.25.30.1030	Area 1 Signs - RFC Documents	-	3	19-Mar-19	21-Mar-19		
S1.25.30.1060	Area 1 Signs - QC / CJV / Interdiscipline	5	5	22-Mar-19	28-Mar-19	83	It Area:1 Signs - QC / CJV / Interdiscipline
S1.25.30.1070	Area 1 Signs - Finalize RFC Package	5	5	29-Mar-19	04-Apr-19	83	I Area 1 Signs - Finalize RFC Package
S1.25.30.1080	Area 1 Signs - Release for Construction (RFC) Submittal to CJV	0	0		04-Apr-19	83	♦ Area 1 Signs - Release for Construction (RFC) Submittal to CJV
S1.25.30.1090	Area 1 Signs - CJV Document Processing	5	5	05-Apr-19	11-Apr-19	83	I Area 1 Signs - CUV Document Processing
S1.25.30.1100	Area 1 Signs - Release for Construction (RFC) Submittal to CDOT	0	0	F	11-Apr-19	83	♦ Area 1 Signs - Release for Construction (RFC) Submittal to CDOT
S1.25.30.1110	Area 1 Signs - CDOT Review	15	15	12-Apr-19	02-May-19	83	. Areal 1: Signs - CDOT Review
	•	13		-	-		
S1.25.30.1120	Area 1 Signs - Comment Resolution Meeting	1	1	03-May-19	03-May-19	83	Aréa 1 Signs - Comment Resolution Meeting
S1.25.30.1130	Area 1 Signs - Acceptance	0	0		03-May-19	83	♦ Area 1 Signs - Acceptance
S1.25.30.1140	Area 1 Signs - Final	5	5	06-May-19	10-May-19	83	Il Area 1 Signs - Final
S1.25.30.1150	Area 1 Signs - RFC Documents to Field	0	0		10-May-19	83	◆ Area 1 Signs - RFC Documents to Field
Area 1 VMS Structures		101	101	19-Dec-18	10-May-19	83	
	al (100% Level) Plan Package	57	57	19-Dec-18	11-Mar-19	83	
S1.26.20.1000	Area 1 VMS Structures - Area1 VMS Structures - 100% Design	57	57	19-Dec-18	11-Mar-19	83	Area 1 VMS Structures - Area1 VMS Structures - 100% Design
S1.26.20.1010	Area 1 VMS Structures - Area1 VMS Structures - Roadway Geometry Check	3	3	19-Dec-18	21-Dec-18	83	I: Area 1 VMS Structures - Area1 VMS Structures - Roadway Geometry Check
	, ,						
S1.26.20.1020	Area 1 VMS Structures - Area1 VMS Structures - Final Geotechnical Report	5	5	19-Dec-18	26-Dec-18	83	II; Area 1 VMS Structures - Area1 VMS Structures - Final Geotechnical Report
S1.26.20.1030	Area 1 VMS Structures - Area1 VMS Structures - Prepare 100% Design	10	10	19-Dec-18	03-Jan-19	83	
S1.26.20.1040	Area 1 VMS Structures - Area1 VMS Structures - Internal 60% Design Package	0	0		03-Jan-19	83	♦ Aręa 1 VMS Structures - Area1 VMS Structures - Internal 60% Design Package
S1.26.20.1050	Area 1 VMS Structures - Area1 VMS Structures - Independent Design Check	5	5	04-Jan-19	10-Jan-19	83	II. Area 1 VMS Structures - Area1 VMS Structures - Independent Design Check
S1.26.20.1060	Area 1 VMS Structures - Area1 VMS Structures - Comment Resolution Meeting	1	1	11-Jan-19	11-Jan-19	83	Il Area 1 VMS Structures - Area1 VMS Structures - Comment Resolution Meeting
S1.26.20.1070	Area 1 VMS Structures - Area1 VMS Structures - Design Revisions	3	3	16-Jan-19	18-Jan-19	83	il Area 1 VMS Structures - Area1 VMS Structures - Design Revisions
S1.26.20.1080	Area 1 VMS Structures - Area1 VMS Structures - Drawing Revisions (CADD)	3	3	16-Jan-19	18-Jan-19	83	I. Area 1 VMS Structures - Area1 VMS Structures - Drawing Revisions (CADD)
S1.26.20.1090	Area 1 VMS Structures - Area1 VMS Structures - Special Provisions	2	2	17-Jan-19	18-Jan-19	83	il Area 1 VMS Structures - Area 1 VMS Structures - Special Provisions
S1.26.20.1100	Area 1 VMS Structures - Area1 VMS Structures - 100% Plan Package	5	5	21-Jan-19	25-Jan-19	83	II. Area 1 VMS Structures - Area1 VMS Structures - 100% Plan Package
S1.26.20.1130	Area 1 VMS Structures - Area1 VMS Structures - QC / CJV / Inter discipline	5	5	28-Jan-19	01-Feb-19	83	I Área 1 VMS Structures - Area1 VMS Structures - QC / ÇJV / Initerctiscip line
S1.26.20.1140	Area 1 VMS Structures - Area1 VMS Structures - Final Design	5	5	04-Feb-19	08-Feb-19	83	I Area 1 VMS Structures - Area1 VMS Structures - Final Design

Critical Remaining Work Milestone

Page 138 of 399 TASK filter: All Activities



	Activity Name	Orgl Dur	Titelli Dui	Start	Finish	Total Float 2017	
— C1 26 20 1150	Area 1 VMS Structures - Area1 VMS Structures - Submit Final (100% Level)		0		08-Feb-19		S J J J J A J A J A J A J A J A
S1.26.20.1150	Plan Package to CJV	0	0		08-Feb-19	83	Area I vivio Structures : Area I vivio Structures : Suomit Final (100%; Leve); Plan Package to CJV
S1.26.20.1160	Area 1 VMS Structures - Area1 VMS Structures - CJV Document Processing	5	5	11-Feb-19	15-Feb-19	83	I. Area 1 VMS Structures - Area1 VMS Structures - CJV Document Processing
S1.26.20.1170	Area 1 VMS Structures - Area1 VMS Structures - Submit Final (100% Level) Plan Package to CDOT	0	0		15-Feb-19	83	♦ Area 1 VMS Structures: Area1 VMS Structures - Submit;Final (100% Level); Flan;Package to CDOT
S1.26.20.1180	Area 1 VMS Structures - Area1 VMS Structures - CDOT Review	15	15	18-Feb-19	08-Mar-19	83	🗓 : Area 1 VMS Structures - Area1: VMS Structures - CDOT Review.
S1.26.20.1190	Area 1 VMS Structures - Area1 VMS Structures - Comment Resolution Meeting (Mandatory)	1	1	11-Mar-19	11-Mar-19	83	il Area 1 VMS Structures - Area1 VMS Structures - Comment Resolution Meeting (Mandatory):
VMS Structures - Release	for Construction (RFC)	49	49	05-Mar-19	10-May-19	83	
S1.26.30.1010	Area 1 VMS Structures - Area1 VMS Structures - Release for Construction (RFC)	49	49	05-Mar-19	10-May-19	83	Area 1 VMS Structures - Area 1 VMS Structures - Release for Construction (RFC):
S1.26.30.1000	Area 1 VMS Structures - Area1 VMS Structures - Design/Drawings Revisions	10	10	05-Mar-19	18-Mar-19	83	10. Area 1 VMS Structures:-Area1 VMS Structures:- Design/Drawings Revisions
S1.26.30.1020	Area 1 VMS Structures - Area1 VMS Structures - Update Special Provisions	5	5	12-Mar-19	18-Mar-19	83	II: Area 1 VMS Structurės:-Area1 VMS Structurės:-Updatė Special Provisions
S1.26.30.1030	Area 1 VMS Structures - Area1 VMS Structures - RFC Documents	3	3	19-Mar-19	21-Mar-19	83	II. Area 1 VMS Structures:-Area1 VMS Structures:- RFC Documents
S1.26.30.1060	Area 1 VMS Structures - Area1 VMS Structures - QC / CJV / Inter discipline	5	5	22-Mar-19	28-Mar-19	83	I Area;1;VMS;Structures - Area1 VMS Structures -;QC /;CJV / Interdiscipline
S1.26.30.1070	Area 1 VMS Structures - Area1 VMS Structures - Finalize RFC Package	5	5	29-Mar-19	04-Apr-19	83	
S1.26.30.1080	Area 1 VMS Structures - Area1 VMS Structures - Release for Construction (RFC) Submittal to CJV	0	0		04-Apr-19	83	◆ : Area 1: VMS Structures - Area1: VMS Structures - Release for Construction RF.C) Submittal to CJV
S1.26.30.1090	Area 1 VMS Structures - Area1 VMS Structures - CJV Document Processing	5	5	05-Apr-19	11-Apr-19	83	II. Area 1 VMS Structures - Area1 VMS Structures - CJV Document Processing
S1.26.30.1100	Area 1 VMS Structures - Area1 VMS Structures - Release for Construction (RFC) Submittal to CDOT	0	0		11-Apr-19	83	♦ Area 1 VMS Structures - Area1 VMS Structures - Release for Construction (RFC) Submittal to CDOT
S1.26.30.1110	Area 1 VMS Structures - Area1 VMS Structures - CDOT Review	15	15	12-Apr-19	02-May-19	83	☐ :Area; 1; VMS Structuries - Area1; VMS Structuries - CDOT Review:
S1.26.30.1120	Area 1 VMS Structures - Area1 VMS Structures - Comment Resolution Meeting	1	1	03-May-19	03-May-19	83	l: Area: 1: VMS Structures - Area1: VMS Structures - Comment Resolution Meeting
S1.26.30.1130	Area 1 VMS Structures - Area1 VMS Structures - Acceptance	0	0		03-May-19	83	♦ Area 1 VMS Structures - Area1 VMS Structures - Acceptance
S1.26.30.1140	Area 1 VMS Structures - Area1 VMS Structures - Final	5	5	06-May-19	10-May-19	83	1 Area 1 VMS Structures - Area1 VMS Structures - Final
S1.26.30.1150	Area 1 VMS Structures - Area1 VMS Structures - RFC Documents to Field	0	0		10-May-19	83	♦ Area 1 VMS Structures - Area1 VMS Structures - RFC Doduments to Field
Area 1 Urban Design / Landsca	aping / Aesthetics	113	113	27-Sep-18	08-Mar-19	0	
📥 A1 Urban Design / Landscap	ping / Aesthetics - Final (100% Level) Plan Package	71	71	27-Sep-18	09-Jan-19	0	
L1.20.20.1000	A1 Urban Design - 100% Design	71	71	27-Sep-18	09-Jan-19	0	A1 Urban Design - 100% Design
L1.20.20.1010	A1 Urban Design 100% - Landscape and Seeding Plans	30	30	27-Sep-18	07-Nov-18	0	🗀 . A1; Urban Design 100%: -Landscape and Seeding Plans
L1.20.20.1020	A1 Urban Design 100% - Irrigation Plans	30	30	27-Sep-18	07-Nov-18	0	🗀 A1: Urban Design 100%: Inrigation Plans
L1.20.20.1030	A1 Urban Design 100% - Draft Specifications	30	30	27-Sep-18	07-Nov-18	0	🔲 A1: Urban Design 100%: Drátí Specifications
L1.20.20.1040	A1 Urban Design 100% - Interdiscipline Coordination	35	35	27-Sep-18	14-Nov-18	0	📖 A1 Urban Design 100% Interdiscipline Coordination
L1.20.20.1050	A1 Urban Design 100% - 100% Plan Package	5	5	08-Nov-18	14-Nov-18	0	II A1 Urban Design 100% -100% Plan Package
L1.20.20.1080	A1 Urban Design 100% - QC / CJV / Interdiscipline	5	5	15-Nov-18	21-Nov-18	0	II: A1 Urban Design 100% - QC / CJV / Interdisciptine
L1.20.20.1090	A1 Urban Design 100% - Final Design	5	5	26-Nov-18	30-Nov-18	0	l A1: Urban Design 100% - Final Design
L1.20.20.1100	A1 Urban Design 100% - Submit Final (100% Level) Plan Package to CJV	0	0		30-Nov-18	0	♦ A1 Urban Design 100% - Submit Final (100% Level) Plan Package to CJV
L1.20.20.1110	A1 Urban Design 100% - CJV Document Processing	5	5	03-Dec-18	07-Dec-18		
L1.20.20.1110	A1 Urban Design 100% - Cov Document Processing A1 Urban Design 100% - Submit Final (100% Level) Plan Package to CDOT	0	0	03-Dec-10	07-Dec-18	0	◆ A1 Urban Design 100%:- Submit Final (100% Level) Plan Package to CDOT
L1.20.20.1130	A1 Urban Design 100% - CDOT Review	15	15	10-Dec-18	31-Dec-18		☐ A1 Urban Design 100% - CDOT Review
L1.20.20.1130	A1 Urban Design 100% - CDOT Review A1 Urban Design 100% - Comment Resolution Meeting (Mandatory)	1	1	02-Jan-19	02-Jan-19	0	A1 Orban Design 100% - CDO1 Review A1 Urban Design 100% - Comment Resolution Meeting (Mandatory)
L1.20.20.1150	A1 Urban Design 100% - CDOT Comment Incorporation / Disposition	5	5	03-Jan-19	09-Jan-19	0	I A1 Urban Design 100% - CDOT Comment Incorporation / Disposition
	· · · · · · · · · · · · · · · · · · ·		49	31-Dec-18	08-Mar-19		b 111 d ban d bban daba. 1838 add add add an an an an an an an an an an an an an
L1.20.30.1010	ping / Aesthetics - Release for Construction (RFC) A1 Urban Design - Release for Construction (RFC)	49 49	49	31-Dec-18	08-Mar-19	0	A1; Urban; Design + Release for Construction; (RFC);
L1.20.30.1000	A1 Urban Design RFC - Design/Drawings Revisions	10	10	31-Dec-18	14-Jan-19	0	A1 Urban Design RFC - Design/Drawings Revisions
L1.20.30.1020	A1 Urban Design RFC - Update Special Provisions	5	5	08-Jan-19	14-Jan-19	0	I A1 Urban Design RFC - Update Special Provisions
L1.20.30.1030	A1 Urban Design RFC - RFC Documents	3	3	15-Jan-19	17-Jan-19	0	I A1 Urban Design RFC - RFC Documents
L1.20.30.1060	A1 Urban Design RFC - QC / CJV / Interdiscipline	5	5	18-Jan-19	24-Jan-19	0	II. A1 Urban Design RFC - QC / QJV / Interdiscipline

◆ Milestone

Actual Work

Page 139 of 399 TASK filter: All Activities



	Activity Name	Orgi Dur	Rem Dur	Start	Finish	Float 2017	2018 2019 2020 2021 2022 2023
= 11 20 20 1070	A1 Lishan Dagian DEC. Finaliza DEC Paakaga			25-Jan-19	31-Jan-19	JJ	S
L1.20.30.1070 L1.20.30.1080	A1 Urban Design RFC - Finalize RFC Package A1 Urban Design RFC - Release for Construction (RFC) Submittal to CJV	5	5	25-Jan-19	31-Jan-19 31-Jan-19	0	A1 Urban Design RFC - Release for Construction (RFC) Submittal to CJV A1 Urban Design RFC - Release for Construction (RFC) Submittal to CJV
L1.20.30.1000	AT Orban Design FFC - Release for Construction (FFC) Submittal to Cov	U	0		31-0411-19		▼ AT OIDAT Design NFG - Netease IOI Construction (NFC) Submittat to 63%
L1.20.30.1090	A1 Urban Design RFC - CJV Document Processing	5	5	01-Feb-19	07-Feb-19	0	I A1: Urban Design RFC + CJV Document Processing
L1.20.30.1100	A1 Urban Design RFC - Release for Construction (RFC) Submittal to CDOT	0	0	0110010	07-Feb-19	0	◆ A1 Urban Design RFC - Release for Construction (RFC) Submittal to CDOT
	The Colour Design in a mission for construction (i.e. of colours)				000.0		
■ L1.20.30.1110	A1 Urban Design RFC - CDOT Review	15	15	08-Feb-19	28-Feb-19	0	: A1: Urbah Design: RFC -: CDOT: Review:
L1.20.30.1120	A1 Urban Design RFC - Comment Resolution Meeting	1	1	01-Mar-19	01-Mar-19	0	I Al Urban Design RFC - Comment Resolution Meeting
L1.20.30.1130	A1 Urban Design RFC - Acceptance	0	0		01-Mar-19	0	♦ A1 Urban Design RFC - Acceptance
L1.20.30.1140	A1 Urban Design RFC - Final RFC Package	5	5	04-Mar-19	08-Mar-19	0	I. A1 Urban Design RFC - Final RFC Package
L1.20.30.1150	A1 Urban Design RFC - RFC Documents to Field	0	0		08-Mar-19	0	♦: A1: Urban; Design RFC - RFC Documents to Field
Area 2		458	458	28-Aug-17	18-Jun-19	153	
Maintenance of Traffic (MOT)		258	258	03-Nov-17	08-Nov-18	210	
	Plan Package	48	48	03-Nov-17	15-Jan-18	112	
M2.11.20.1120	A2 Phase 1 MOT 100%	47	47	03-Nov-17	12-Jan-18	112	1 A2 Phase 1 MOT 100%
M2.11.20.1005	A2 Phase 1 MOT 100% - Prepare 100% MOT Plan	20	20	03-Nov-17	04-Dec-17	112	A2 Phase 1 MOT 100% - Prepare 100% MOT Plan
M2.11.20.1010	A2 Phase 1 MOT 100% - Design Progress Review Meeting	1	1	03-Nov-17	03-Nov-17	127	I A2 Phase 1 MOT 100% - Design Progress Review Meeting
M2.11.20.1020	A2 Phase 1 MOT 100% - Prepare Progress Review Meeting Minutes	4	4	06-Nov-17	09-Nov-17	127	II A2 Phase 1 MOT 100% - Prepare Progress Review Meeting Minutes
M2.11.20.1030	A2 Phase 1 MOT 100% - QC / CJV / Interdiscipline	5	5	05-Dec-17	11-Dec-17	112	II : A2 Phase 1 M여T 100% - QC / CJV / Interdiscipline
M2.11.20.1060	A2 Phase 1 MOT 100% - Finalize 100% MOT Plan	3	3	12-Dec-17	14-Dec-17	112	I. A2 Phase 1 MOT 100% - Finalize 100% MOT Plan
M2.11.20.1070	A2 Phase 1 MOT 100% - 100% MOT Plan Submittal	0	0		14-Dec-17	112	
M2.11.20.1080	A2 Phase 1 MOT 100% - CJV Document Processing	5	5	15-Dec-17	21-Dec-17	112	A2 Phase 1 MOT:100% - CJV Document Processing:
M2.11.20.1090	A2 Phase 1 MOT 100% - Submit 100% MOT to CDOT	0	0		21-Dec-17	112	◆ A2 Phase 1 MOT:100% - Submit 100% MOT to CDOT
M2.11.20.1100	A2 Phase 1 MOT 100% - CDOT Review	15	15	22-Dec-17	15-Jan-18	112	□ A2 Phase 1 MOT 100% - CDOT Review
M2.11.20.1110	A2 Phase 1 MOT 100% - Comment Resolution Meeting (Optional)	1	1	15-Jan-18	15-Jan-18	112	I. A2 Phase 1 MOT 100% - Comment Resolution Meeting (Optional)
Area 2 - Phase 1 MOT Relea	ase for Construction (RFC)	38	38	16-Jan-18	08-Mar-18	112	
M2.11.30.1000	A2 Phase 1 MOT RFC	38	38	16-Jan-18	08-Mar-18	112	📥 A2;Phase;1;MOT RFC
M2.11.30.1010	A2 Phase 1 MOT RFC - Incorporate Comments / Revise MOT Plan (RFC)	5	5	16-Jan-18	22-Jan-18	112	II: A2 Phase 1 MOT RFC - Incorporate Comments / Revise MOT Plan (RFC)
■ M2.11.30.1020	A2 Phase 1 MOT RFC - QC / CJV / Interdiscipline	5	5	23-Jan-18	29-Jan-18	112	II A2:Phase:1:MOT:RFC - QC / CJV/ Interdiscipline
■ M2.11.30.1050	A2 Phase 1 MOT RFC - Finalize MOT Plan (RFC)	3	3	30-Jan-18	01-Feb-18	112	I A2 Pháse 1 MOT RFC - Finalize MOT RIAn (RFC)
M2.11.30.1060	A2 Phase 1 MOT RFC - RFC MOT Plan Submittal	0	0		01-Feb-18	112	♦ A2 Phase 1 MOT RFC - RFC MOT Plan Submittal
M2.11.30.1070	A2 Phase 1 MOT RFC - CJV Document Processing	5	5	02-Feb-18	08-Feb-18	112	II A2 Phase 1 MOT RFC : CJV Document Processing
■ M2.11.30.1080	A2 Phase 1 MOT RFC - Submit RFC MOT Plan to CDOT	0	0		08-Feb-18	112	◆ A2 Phase 1 MOT RFC : Submit RFC MOT Plan to CDOT
M2.11.30.1090	A2 Phase 1 MOT RFC - CDOT Review	15	15	09-Feb-18	01-Mar-18	112	☐ A2 Phase 1 MOT REC - CDOT Review
M2.11.30.1100	A2 Phase 1 MOT RFC - Comment Resolution Meeting (Mandatory)	1	1	01-Mar-18	01-Mar-18	112	I A2 Phase 1 MOT RFC - Comment Resolution Meeting (Mandatory)
M2.11.30.1110	A2 Phase 1 MOT RFC - Acceptance	0	0		01-Mar-18	112	◆ A2 Phase 1 MOT REC - Acceptance
M2.11.30.1120	A2 Phase 1 MOT RFC - Final	5	5	02-Mar-18		112	I A2'Phase 1 MOT RFC - Final
M2.11.30.1130	A2 Phase 1 MOT RFC - RFC Documents to Field / MOT Approval	0	0	oz mai 10	08-Mar-18	112	◆ A2: Phase: 1: MQT RFC - RFC Documents to Field / MQT Approval
Area 2 - Phase 2 MOT 100%	Plan Package	48	48	09-Mar-18	15-May-18	210	
M2.12.20.1120	A2 Phase 2 MOT 100%	48	48	09-Mar-18	15-May-18	210	
M2.12.20.1005	A2 Phase 2 MOT 100% - Prepare 100% MOT Plan	20	20	09-Mar-18	05-Apr-18	210	□ A2:Phase:2:MOT 100% - Prepare:100% MOT Plan
M2.12.20.1010	A2 Phase 2 MOT 100% - Design Progress Review Meeting	1	1	09-Mar-18	09-Mar-18	225	I A2 Phase 2 MOT 100% - Design Progress Review Meeting
M2.12.20.1020	A2 Phase 2 MOT 100% - Prepare Progress Review Meeting Minutes	4	4	12-Mar-18	15-Mar-18	225	I A2 Phase 2 MOT 100% - Prepare Progress Review Meeting Minutes
■ M2.12.20.1030	A2 Phase 2 MOT 100% - QC / CJV / Interdiscipline	5	5	06-Apr-18	12-Apr-18	210	1 A2 Phase 2 MOT 100% - QC / CJV / Interdiscipline
■ M2.12.20.1060	A2 Phase 2 MOT 100% - Finalize 100% MOT Plan	3	3	13-Apr-18	17-Apr-18	210	II, A2 Phase 2 MOT 100% - Finalize 100% MOT Plan
■ M2.12.20.1070	A2 Phase 2 MOT 100% - 100% MOT Plan Submittal	0	0		17-Apr-18	210	◆ A2 Phase 2 MOT :100% - 1:00%;MOT; Plan; Submittal:
■ M2.12.20.1080	A2 Phase 2 MOT 100% - CJV Document Processing	5	5	18-Apr-18	24-Apr-18	210	I: A2 Phase 2 MOT 100% + CJV Document Processing
M2.12.20.1090	A2 Phase 2 MOT 100% - Submit 100% MOT to CDOT	0	0		24-Apr-18	210	♦ A2 Phase 2 MOT 100% - Submit 100% MOT to CDOT
M2.12.20.1100	A2 Phase 2 MOT 100% - CDOT Review	15	15	25-Apr-18	15-May-18	210	□ A2 Phase 2 MOT 100% - CDOT Review
M2.12.20.1110	A2 Phase 2 MOT 100% - Comment Resolution Meeting (Optional)	1	1	15-May-18	15-May-18	210	II. A2 Phase 2 MOT 100% - Comment Resolution Meeting (Optional)
Area 2 - Phase 2 MOT Relea	ase for Construction (RFC)	38	38	16-May-18	10-Jul-18	210	
M2.12.30.1000	A2 Phase 2 MOT RFC -	38	38	16-May-18	10-Jul-18	210	A2 Phase 2 MOT RFC -
M2.12.30.1010	A2 Phase 2 MOT RFCIncorporate Comments / Revise MOT Plan (RFC)	5	5	16-May-18	22-May-18	210	II. A2 Phase 2 MOT RFCIncorporate Comments / Revise MOT Plan (RFC)
M2.12.30.1020	A2 Phase 2 MOT RFC - QC / CJV / Interdiscipline	5	5	23-May-18	30-May-18	210	IL A2 Phase 2 MOT RFC - QC / CJV / Interdiscipline
M2.12.30.1050	A2 Phase 2 MOT RFC - Finalize MOT Plan (RFC)	3	3	31-May-18	-	210	I A2: Phase: 2:MOT RFC - Finalize:MOT Plan (RFC)
					2 : 00 10	-· · <u> </u>	
naining Level of Effort	Remaining Work	CEI	VTP/	AL 70			Central 70
ual Level of Effort	Critical Remaining Work						
	- I	_					
ual Work ♦	Milestone		Page 140 o K filter: All <i>i</i>				Front Range Mobility Group

	Activity Name		Rem Dur		Finish	Total Float	
M2.12.30.1060	A2 Phase 2 MOT RFC - RFC MOT Plan Submittal	0	0	05 1 10	04-Jun-18	210	◆ A2 Phase 2 MOT RFC - RFC MOT Plan Submittal
M2.12.30.1070	A2 Phase 2 MOT RFC - CJV Document Processing	5	5	05-Jun-18	11-Jun-18	210	1 A2 Phase 2 MOT RFC - CJV Document Processing
M2.12.30.1080	A2 Phase 2 MOT RFC - Submit RFC MOT Plan to CDOT	0	0		11-Jun-18	210	A2 Phase 2 MOT RFC - Submit RFC MOT Plan to CDOT
M2.12.30.1090	A2 Phase 2 MOT RFC - CDOT Review	15	15	12-Jun-18	02-Jul-18	210	□ A2 Pháse 2 MOT RFC - CDOT Review
■ M2.12.30.1100	A2 Phase 2 MOT RFC - Comment Resolution Meeting (Mandatory)	1	1	02-Jul-18	02-Jul-18	210	I A2 Phase 2:MOT RFC - Comment Resolution Meeting (Mandatory)
M2.12.30.1110	A2 Phase 2 MOT RFC - Acceptance	0	0		02-Jul-18	210	♦ A2:Phase 2:MOT; RFC - Acceptance:
■ M2.12.30.1120	A2 Phase 2 MOT RFC - Final	5	5	03-Jul-18	10-Jul-18	210	II : A2 Phase: 2 MOT RFC + Final
M2.12.30.1130	A2 Phase 2 MOT RFC - RFC Documents to Field / MOT Approval	0	0		10-Jul-18	210	◆ A2 Phase 2 MOT RFC + RFC Documents to Field / MOT Approval
Area 2 - Phase 3 MOT 100%	Plan Package	48	48	11-Jul-18	17-Sep-18	210	
■ M2.13.20.1000	A2 Phase 3 MOT 100% - MOT Plan - Area 2 100%	48	48	11-Jul-18	17-Sep-18	210	A2 Phase 3 MOT 100% - MOT Plan - Area 2 100%
M2.13.20.1010	A2 Phase 3 MOT 100% - Prepare 100% MOT Plan	20	20	11-Jul-18	07-Aug-18	210	☐ A2: Phase 3 MOT 100% - Prepare 100% MOT Plan
■ M2.13.20.1020	A2 Phase 3 MOT 100% - Design Progress Review Meeting	1	1	11-Jul-18	11-Jul-18	225	I A2 Phase 3 MOT 190% - Design Progress Review Meeting
M2.13.20.1030	A2 Phase 3 MOT 100% - Prepare Progress Review Meeting Minutes	4	4	12-Jul-18	17-Jul-18	225	I: A2 Phase 3 MOT 100% - Prepare Progress Review Meeting Minutes
■ M2.13.20.1040	A2 Phase 3 MOT 100% - QC / CJV / Interdiscipline	5	5	08-Aug-18	14-Aug-18	210	/II A2 Phase 3 MOT 100% - QC / CJV:/ Interdiscipline
M2.13.20.1070	A2 Phase 3 MOT 100% - Finalize 100% MOT Plan	3	3	15-Aug-18	17-Aug-18	210	A2 Phase 3 MOT 100% - Finalize 100% MOT Plan
M2.13.20.1080	A2 Phase 3 MOT 100% - 100% MOT Plan Submittal	0	0	10 7 (49 10	17-Aug-18	210	◆ A2 Phase 3 MOT 100% - 100% MOT Plan Submittal
M2.13.20.1090	A2 Phase 3 MOT 100% - CJV Document Processing	5	5	20-Aug-18	24-Aug-18	210	I A2 Phase 3 MOT 100% - CJV Document Processing
M2.13.20.1100	A2 Phase 3 MOT 100% - G3V Bocument Processing A2 Phase 3 MOT 100% - Submit 100% MOT to CDOT	0	0	20-Aug-10	24-Aug-18	210	◆ A2 Phase 3 MOT 100% - Submit 100% MOT to CDOT
				07 A 10		210	■ A2 Phase 3 MOT 100% - Submit 100% MOT to CDOT
M2.13.20.1110	A2 Phase 3 MOT 100% - CDOT Review	15	15	27-Aug-18	17-Sep-18		
M2.13.20.1120	A2 Phase 3 MOT 100% - Comment Resolution Meeting (Optional)	1	1	17-Sep-18	17-Sep-18	210	I: A2 Phase 3 MOT 100% - Comment Resolution Meeting (Optional)
Area 2 - Phase 3 MOT Relea	se for Construction (RFC)	38	38	18-Sep-18	08-Nov-18	210	
M2.13.30.1000	A2 Phase 3 MOT RFC	38	38	18-Sep-18	08-Nov-18	210	📮 A2 Phase 3 MQT RFC
■ M2.13.30.1010	A2 Phase 3 MOT RFC - Incorporate Comments / Revise MOT Plan (RFC)	5	5	18-Sep-18	24-Sep-18	210	IF A2 Phase 3 MOT RFC - Incorporate Comments / Revise MOT Plan (RFC)
M2.13.30.1020	A2 Phase 3 MOT RFC - QC / CJV / Interdiscipline	5	5	25-Sep-18	01-Oct-18	210	I A2 Phase 3 MOT RFC - QC / ÇJV/ Interdiscipline
M2.13.30.1050	A2 Phase 3 MOT RFC - Finalize MOT Plan (RFC)	3	3	02-Oct-18	04-Oct-18	210) A2 Phase 3 MOT RFC - Finalize MOT Plan (RFC)
M2.13.30.1060	A2 Phase 3 MOT RFC - RFC MOT Plan Submittal	0	0		04-Oct-18	210	♦ A2;Phase;3;MOT; RFC - RFC MOT Plan Submittat
M2.13.30.1070	A2 Phase 3 MOT RFC - CJV Document Processing	5	5	05-Oct-18	11-Oct-18	210	II AZ Phase 3 MOT RFC - CJV Document Processing
M2.13.30.1080	A2 Phase 3 MOT RFC - Submit RFC MOT Plan to CDOT	0	0		11-Oct-18	210	♦ A2 Phase 3 MOT RFC - Submit RFC MOT Plan to CDOT
M2.13.30.1090	A2 Phase 3 MOT RFC - CDOT Review	15	15	12-Oct-18	01-Nov-18	210	☐ A2-Phase 3 MOT RFC - CDOT Review
M2.13.30.1100	A2 Phase 3 MOT RFC - Comment Resolution Meeting (Mandatory)	1	1	01-Nov-18	01-Nov-18	210	I A2:Phase 3:MOT: RFC - Comment Resolution Meeting (Mandatory)
M2.13.30.1110	A2 Phase 3 MOT RFC - Acceptance	0	0		01-Nov-18	210	♦ A2:Phase 3:MOT: RFC - Acceptance
M2.13.30.1120	A2 Phase 3 MOT RFC - Final	5	5	02-Nov-18	08-Nov-18	210	I A2 Phase 3 MOT RFC - Final
M2.13.30.1130	A2 Phase 3 MOT RFC - RFC Documents to Field / MOT Approval	0	0	02 1107 10	08-Nov-18	210	◆ A2 Phase 3 MOT RFC + RFC Documents to Field:/ MOT Approval
Intelligent Transportation Cra	tom (ITC) / Beating his Tell Collection /ETC)	176	176	24-Apr-18	03-Jan-19	169	
Area 2 ITS / ETC Civil	tem (ITS) / Electronic Toll Collection (ETC)	118	118	24-Apr-18	09-Oct-18	193	
	nal (100% Level) Plan Package	66	66	24-Apr-18	26-Jul-18	193	
i2.20.20.1000	ITS and ETC, Civil Design Plans and Details - 100% Design	66	66	24-Apr-18	26-Jul-18	193	ITS and ETC, Civil Design Plans and Details - 100% Design
12.20.20.1010	ITS and ETC, Civil Design Plans and Details - Interdiscipline Coordination	25	25	24-Apr-18	29-May-18	184	ITS and ETC, Civil Design Plans and Details - Intendiscipline Coordination
	D 170 1570 0: 10 : 0: 10 : 1			0.1.1.10	0.11	100	
I 2.20.20.1020	Prepare ITS and ETC, Civil Design Plans and Details	20	20	24-Apr-18	21-May-18	169	□ Prepare ITS; and ETC, Civil Design Plans and Details;
i2.20.20.1030	ITS and ETC, Civil Design Plans and Details - 100% Plan Package	5	5	22-May-18	29-May-18	169	It :ITS and ETC, Civili Design Plans and Details - 100% Plan Package
I 2.20.20.1060	ITS and ETC, Civil Design Plans and Details - QC / CJV / Interdiscipline	5	5	30-May-18	05-Jun-18	169	I :ITS and ETC, Civil Design Plans and Details + QC / CJV /:Interdiscipline
■ I2.20.20.1070	ITS and ETC, Civil Design Plans and Details - Final 100% Design Package	10	10	06-Jun-18	19-Jun-18	169	🗓: JTS;and ETC,;Civil Design;Plans and;Details;- Final;100% Design;Package
i2.20.20.1080	Submit Final ITS and ETC, Civil Design Plans and Details - (100% Level) Plan Package to CJV	0	0		19-Jun-18	169	. Submit:Final:ITS and ETC; Civil:Design Plans and Details - (100% Level) Plan Package to CJV
■ I2.20.20.1090	ITS and ETC, Civil Design Plans and Details - CJV Document Processing	5	5	20-Jun-18	26-Jun-18	193	ß ∶ITS and ETC, Civil Design Plans and Details - CJV Document Processing
■ I2.20.20.1100	ITS and ETC, Civil Design Plans and Details - Submit Final (100% Level) Plan	0	0		26-Jun-18	193	◆ ITS and ETC, Civil Design Plans and Details - Submit Final (100% Level) Plan Package to CDOT
	Package to CDOT	45	45	07 1 10	10 1.110	100	El ITCland FTO Civil Design Plant and Parkin ODOT Builting 4000
i2.20.20.1110	ITS and ETC, Civil Design Plans and Details - CDOT Review - 100%	15	15	27-Jun-18	18-Jul-18	193	☐: ITS and ETC, Civil Design Plans and Details - CDOT: Review + 100%
■ I2.20.20.1120	ITS and ETC, Civil Design Plans and Details - Comment Resolution Meeting (Mandatory)	1	1	19-Jul-18	19-Jul-18	193	IITS and ETC, Civil Design Plans and Details - Comment Resolution Meeting (Mandatory)

Actual Work ♦ Milestone

Page 141 of 399 TASK filter: All Activities





	Activity Name	Orgl Dur	Rem Dur	Start	Finish	Total Float 201	7 201	18 2019 202	20 2021 2022		
	TO A SETO OF TRANSPORT OF TRANS										117
I2.20.20.1130	ITS and ETC, Civil Design Plans and Details - CDOT Comment Incorporation /	5	5	20-Jul-18	26-Jul-18	193	[] [] [] [] [] [] [] [] [] [I ITS and ETC, Civil Design Plans and De	etails - CDOT Comment Incorporation / Disposit	ion	
	Disposition										
	elease for Construction (RFC)	52	52	27-Jul-18	09-Oct-18	193		· <u></u>			
I 2.20.30.1000	ITS and ETC, Civil Design Plans and Details - Release for Construction (RFC)	52	52	27-Jul-18	09-Oct-18	193		IIIS and ETC, Civil Design Plans an	d Details - Release for Construction (RFC)		
■ I2.20.30.1010	ITS and ETC, Civil Design Plans and Details - Civil Design/Drawings Revisions	10	10	27-Jul-18	00 Aug 19	193		ITS and ETC, Civil Design Plans and D	Lethill Civit Doors (Drowland Bouldong		
12.20.30.1010	115 and ETC, Givil Design Plans and Details - Givil Design/Drawlings nevisions	10	10	27-Jul-10	09-Aug-18	193		u i i i 5 and E i C, Civil Design Plans and D	etalis - Civit Design/Dtawings Revisions		
I 2.20.30.1020	ITS and ETC, Civil Design Plans and Details - Update Special Provisions	5	5	03-Aug-18	09-Aug-18	193		I ITS and ETC, Civil Design Plans and D	etails - Undate Special Provisions		
12.20.00.1020	Tro dila Ero, olvii besigni idila bedala opedate opedati rovisions			00 / lag 10	03 7449 10	130		The data Elio, Olvi Bosigii Fatistana B	tais opedic opedia notification		
■ I2.20.30.1030	ITS and ETC, Civil Design Plans and Details - RFC Documents	3	3	10-Aug-18	14-Aug-18	193		I ITS and ETC, Civil Design Plans and D	Details - RFC Documents		
I2.20.30.1060	ITS and ETC, Civil Design Plans and Details - QC / CJV / Interdiscipline	5	5	15-Aug-18	21-Aug-18	193		I ITS and ETC, Civil Design Plans and D	Details - QC / CJV / Interdiscipline		
_											
I 2.20.30.1070	ITS and ETC, Civil Design Plans and Details - Finalize RFC Package	5	5	22-Aug-18	28-Aug-18	193		I ITS and ETC, Civil Design Plans and I	Details - Finalize RFC Package		
■ I2.20.30.1080	ITS and ETC, Civil Design Plans and Details - Release for Construction (RFC)	0	0		28-Aug-18	193		◆ ITS and ETC, Civil Design Plans and I	Details - Release for Construction (RFC) Submi	tta to CJV	
10.00.00.1000	Submittal to CJV			00.1.10	25.0 10	100					
i2.20.30.1090	ITS and ETC, Civil Design Plans and Details - CJV Document Processing	5	5	29-Aug-18	05-Sep-18	193		I ITS and ETC, Civil Design Plans and	Details - CJV Document Processing	: 	
	ITC and ETC. Civil Degion Plans and Details. Palages for Construction (DEC)	0	0		0F Con 10	100		A ITC Add CTO! Civil Decided Plade of the	Details - Release for Construction (RFC) Subm	TODOT:	
■ I2.20.30.1100	ITS and ETC, Civil Design Plans and Details - Release for Construction (RFC) Submittal to CDOT	0	U		05-Sep-18	193		▼115 and ETC, Civil Design Flans and	Details - Release for Construction (RFC) Submi	iliai lo CDO1	- ; ; ;
I 2.20.30.1110	ITS and ETC, Civil Design Plans and Details - CDOT Review - RFC	15	15	06-Sep-18	26-Sep-18	193		☐ ITS and ETC, Civil Design Plans and	1 Details - CDOT Review - REC		
12.25.55.1115	The and 210, on a bodgitt and and botains obstitution. The			00 Cop 10	20 000 10				3,500,000		
■ I2.20.30.1120	ITS and ETC, Civil Design Plans and Details - Comment Resolution Meeting	1	1	27-Sep-18	27-Sep-18	193	*	I ITS and ETC. Civil Design Plans and	Details - Comment Resolution Meeting		1111
_	, 0			'	,						
I2.20.30.1130	ITS and ETC, Civil Design Plans and Details - Acceptance	0	0		27-Sep-18	196		◆ ITS and ETC, Civil Design Plans and	d Details - Acceptance		
i2.20.30.1140	ITS and ETC, Civil Design Plans and Details - CDOT Comment Incorporation /	5	5	28-Sep-18	04-Oct-18	193		I ITS and ETC, Civil Design Plans and	d Details - CDOT Comment Incorporation / Disk	position	
	Disposition										
i2.20.30.1150	ITS and ETC, Civil Design Plans and Details - Final RFC Package	5	5	03-Oct-18	09-Oct-18	193		II ITS and ETC, Civil Design Plans an	d Details - Final RFC Package		
10.00.00.44.00	ITO and ETO. O' II Daving Plant and Data in DEC Daving at the Field				00.0.1.10	100			h billing the both billing to the		
i2.20.30.1160	ITS and ETC, Civil Design Plans and Details - RFC Documents to Field	0	0		09-Oct-18	193		♦ ITS and ETC, Civil Design Plans an	d Details - HFG Documents to Field		
Area 2 ITS / ETC System Des	sign Plane and Nataile	136	136	20-Jun-18	03-Jan-19	169	+	. 4 - 5 - 4 - 4 - 5 - 5 - 4 - 5 - 4 - 5 - 4 - 5 - 4 - 5 - 5			
	Design - Final (100% Level) Plan Package	91	91	20-Jun-18	26-Oct-18	169					
= 12.21.20.1000	ITS System Design Plans / Details, 100% Design	91	91	20-Jun-18	26-Oct-18	169		IT'S System Design Plans / Details,	100% Design		
12.21.20.1020	ITS Network and Splicing Plans, 100%	45	45	20-Jun-18	22-Aug-18	169	: : : : : : : : : : : : : : : <mark>=</mark>	ITS Network and Splicing Plans, 100%			
12.21.20.1030	Cross Sections for ITS and ETC Structures, 100%	45	45	20-Jun-18	22-Aug-18	169		Cross Sections for ITS and ETC Struct			
12.21.20.1040	ITS pole / tower x-sections for CCTV, MVRD, TTL, DSRC poles; RW IS; Env	45	45	20-Jun-18	22-Aug-18	169	4 - 1- 4 - 4 - 1- 4 - 1- 4 - 1- 4 - 1- 1-		MVRD, TTL, DSRC poles; RWIS; Env Friction S	3/d 100%	
12.21.20.1040	Friction Sys. 100%	45	45	20-3011-10	22-Aug-10	109	:::::: "	113 pole i lowel x-sections for OCT v, i	vivite, i i e, boice poles, kw is, chiv i i latori c	bys 10070	
I 2.21.20.1050	Ramp metering equipment and ground mounted cabinet cross sections, 100%	45	45	20-Jun-18	22-Aug-18	169		Ramp metering equipment and ground	d mounted cabinet cross sections, 100%		
_											
■ I2.21.20.1060	Profile Plans for LUS, SMVMS, DMS and VTMS structures, 100%	45	45	20-Jun-18	22-Aug-18	169	: : : : : : : : : : : : :	Profile Plans for LUS, SMVMS, DMS a	ind VTMS structures, 100%		
<u> </u>	CCTV and DSRC Coverage Plans, 100%	45	45	20-Jun-18	22-Aug-18	169		CCTV and DSRC Coverage Plans, 10	φ%::::::::::::::::::::::::::::::::::::		
<u> </u>	Device Orientation Details, 100%	45	45	20-Jun-18	22-Aug-18	169		Device Orientation Details, 100%			
<u> </u>	Supporting Reports and design calculations, 100%	45	45	20-Jun-18	22-Aug-18	169		Supporting Reports and design calcula	tions, 100%		
I 2.21.20.1100	Testing Plan for the Network Design, 100%	45	45	20-Jun-18	22-Aug-18	169		Testing Plan for the Network Design, 1	00%		
i2.21.20.1010	ITS System Design Plans / Details - Interdiscipline Coordination	60	60	27-Jun-18	20-Sep-18	169		ITS System Design Plans / Details - I	nterdiscipline Coordination		
									<u> </u>		
= I2.21.20.1110	ITS System Design Plans / Details - 100% Plan Package	5	5	23-Aug-18	29-Aug-18	169		ITS System Design Plans / Details - 10			
<u> </u>	ITS System Design Plans / Details - QC / CJV / Interdiscipline	5	5	30-Aug-18	06-Sep-18	169	; ; ; ; ; ; ; ; ; ; ; ; ; ; ; ; ; ; ;	I IT\$ System Design Plans / Details - C			
<u> </u>	ITS System Design Plans / Details - Final Design	10	10	07-Sep-18	· ·	169		I ITS System Design Plans / Details - F			
<u> </u>	Submit 100% ITS System Design Plans / Details, to CJV	0	0		20-Sep-18	169		Submit 100% ITS System Design Pla			
i2.21.20.1170	ITS System Design Plans / Details - CJV Document Processing	5	5	21-Sep-18	27-Sep-18	169		ITS System Design Plans / Details -	CJV:Document Processing:		
	0 114000 170 0 1 5 1 5 1 1 1 1 1 1				07.0						
i2.21.20.1180	Submit 100% ITS System Design Plans / Details, to CDOT	0	0	0000	27-Sep-18	169		Submit 100% ITS System Design Pla			
I2.21.20.1190	CDOT Review - 100% ITS System Design Plans / Details	15	15	28-Sep-18	18-Oct-18	169		CDOT Review - 100% ITS System			
i2.21.20.1200	100% ITS System Design Plans / Details - Comment Resolution Meeting (Mandatory)	1	1	19-Oct-18	19-Oct-18	169		I 100% ITS System Design Plans / D	etails - Comment Resolution Meeting (Mandato	רצין אין אין אין אין אין אין אין אין אין א	
10.01.00.1010	. 27	E		22 0~ 10	26 0 4 10	160		I ITC Constant Desired Plant 1 Constant	CDOT Compost Independent of Compost		-
■ I2.21.20.1210	ITS System Design Plans / Details - CDOT Comment Incorporation / Disposition	5	5	22-Oct-18	26-Oct-18	169		Jetails / Details	- CDOT Comment Incorporation / Disposition		
Area 2 ITS / FTC System F	Design - Release for Construction (RFC)	52	52	18-Oct-18	03-Jan-19	169					
	ITS System Design Plans / Details - Release for Construction (RFC)	52	52	18-Oct-18	03-Jan-19 03-Jan-19	169		IT\$ System Design Plans / Det	ails - Release for Construction (REC)	11:::::::::::::::::::::::::::::::::::::	
12.21.00.1000	110 System Design Flans, Details - Helease for Constituction (111 O)	32	J2	10-001-10	00-0411-19	103		, , , , , , , , , , , , , , , , , , ,			
■ I2.21.30.1010	ITS Network and Splicing Plans, RFC	10	10	18-Oct-18	31-Oct-18	169		I ITS Network and Splicing Plans, F	rec	1	-111
		10		10 001-10		100	<u> </u>		<u>" </u>	<u>. . </u>	
ining Level of Effort	Remaining Work							M	, TCOOT		
· ·		CEN	ITRA	AL 70					Central 70		
	Critical Remaining Work							ont Range			
Level of Effort	j	Γ.	age 142 d	of 200		ı	Lrc	nnt Range			



Activity ID		Activity Name	Orgl Dur	Rem Dur	Our Start	Finish	Total	
•							Float 201	7 2018 2019 2020 2021 2022 2023 2024
	■ I2.21.30.1020	Cross Sections for ITS and ETC Structures, RFC	10	10	18-Oct-18	31-Oct-18	169	Cross Sections for IT/S and ET C Structures, RFC
	I2.21.30.1030	ITS pole / tower x-sections for CCTV, MVRD, TTL, DSRC poles; RW IS; Env Friction Sys, RFC	10	10	18-Oct-18	31-Oct-18	169	I :ITS pale /:tower x-sections for CCTV, MVRD,:TTL, DSRC poles; RW IS,; Env Friction Sys, RFC
	I 2.21.30.1040	Ramp metering equipment and ground mounted cabinet cross sections, RFC	10	10	18-Oct-18	31-Oct-18	169	☐ Ramp:metering equipment and ground mounted cabinet cross sections, RFC
	I 2.21.30.1050	Profile Plans for LUS, SMVMS, DMS and VTMS structures, RFC	10	10	18-Oct-18	31-Oct-18	169	☐ Profile: Plans for LUS, SMVMS, DMS and VTMS structures, RFC
	<u> </u>	CCTV and DSRC Coverage Plans, RFC	10	10	18-Oct-18	31-Oct-18	169	□ CCTV and DSRC Coverage Plans, RFC
	I 2.21.30.1070	Device Orientation Details, RFC	10	10	18-Oct-18	31-Oct-18	169	Device Orientation Details, RFC
	<u> </u>	Supporting Reports and design calculations, RFC	10	10	18-Oct-18	31-Oct-18	169	Supporting Reports and design calculations, RFC
	12.21.30.1090 12.21.30.1100	Testing Plan for the Network Design, RFC ITS System Design Plans / Details - Update Special Provisions	10 5	10 5	18-Oct-18 25-Oct-18	31-Oct-18 31-Oct-18	169 169	Testing Plan for the Network Design; RFC If ITS System Design Plans / Details - Update Special Provisions
	12.21.30.1100	11 3 System Design Flans / Details - Opuate Special Flovisions		3	25-001-18	31-00-10	109	II 113 System Design mans / Details - Opdate Special movisions
	<u> </u>	ITS System Design Plans / Details - RFC Documents	3	3	01-Nov-18	05-Nov-18	169	I :IT\$ System Design Plans / Details - RFC Documents
	<u> </u>	ITS System Design Plans / Details - QC / CJV / Interdiscipline	5	5	06-Nov-18	12-Nov-18	169	1 ITS System Design Plans:/ Details:- QC://CJV / Interdiscipline
	<u> </u>	ITS System Design Plans / Details - Finalize RFC Package	5	5	13-Nov-18	19-Nov-18	169	II: ITS: System Design Plans / Details - Finalize RFC Padkage
	12.21.30.1160	ITS System Design Plans / Details - Release for Construction (RFC) Submittal to CJV	0	0		19-Nov-18	169	◆ ITS System Design Plans / Details - Release for Construction (RFC) Submittal to CJV
	i2.21.30.1170	ITS System Design Plans / Details - CJV Document Processing	5	5	20-Nov-18	28-Nov-18	169	II lTS Şystem Deşign Plans / Details - CJV Document Processing
	i2.21.30.1180	ITS System Design Plans / Details - Release for Construction (RFC) Submittal to CDOT	0	0		28-Nov-18	169	♦ ITS Şystem Design Plans / Details - Release for Construction (RFC) Submittal to CDOT
	<u> </u>	ITS System Design Plans / Details - CDOT Review - RFC	15	15	29-Nov-18	19-Dec-18	169	ITS System Design Plans / Details - CDOT Review - RFC
	■ I2.21.30.1200	ITS System Design Plans / Details - Comment Resolution Meeting	1	1	20-Dec-18	20-Dec-18	169	I (TS System Design Plans / Details - Comment Resolution Meeting
	■ I2.21.30.1210	ITS System Design Plans / Details - Acceptance	0	0		20-Dec-18	172	♦ (TS: System Design Plans / Details - Acceptance
	I2.21.30.1220	ITS System Design Plans / Details - CDOT Comment Incorporation / Disposition	5	5	21-Dec-18	28-Dec-18	169	IL ITS System Design Plans / Details - CDOT Comment Incorporation / Disposition
	■ I2.21.30.1230	ITS System Design Plans / Details - Final RFC Package	5	5	27-Dec-18	03-Jan-19	169	I :ITS System:Design Plans / Details - Final RFC Package:
	■ I2.21.30.1240	ITS System Design Plans / Details - RFC Documents to Field	0	0		03-Jan-19	169	♦:ITS System:Design Plans / Details + RFC Documents to Field
	Area 2 Roadway Pavements		121	121	03-Nov-17	26-Apr-18	95	
		OOT Roadway Pavement Design Report	86	86	27-Dec-17	26-Apr-18	95	
	P2.20.30-1000	A2 I70 and CDOT Pavement	86	86	27-Dec-17	26-Apr-18	95	A2 170 and CDOT Pavement - Cross Sections
	P2.20.30-1010 P2.20.30-1020	A2 I70 and CDOT Pavement - Cross Sections A2 I70 and CDOT Pavement - Traffic Counts / Calcs and Assumptions	20	20	27-Dec-17 27-Dec-17	24-Jan-18 24-Jan-18	128 128	A2 170 and CDOT Pavement - Cross Sections A2 170 and CDOT Pavement - Traffic Counts / Calcs and Assumptions
	1 2.20.30-1020	A2 170 and ODOT Favenient - Trainic Counts / Calcs and Assumptions	20	20	27-060-17	24-0411-10	120	B. AZ 170 atd CDC i i avenient i name counts) calculate assumptions.
	P2.20.30-1040	A2 I70 and CDOT Pavement - Material Property Assumptions	20	20	27-Dec-17	24-Jan-18	128	☐ A2 170 and CDOT Pavement - Material Property Assumptions:
	P2.20.30-1030	A2 I70 and CDOT Pavement - Geotech Data / Geotechnical Design Assumptions	20	20	13-Feb-18	12-Mar-18	95	□ : A2 I70 and CDOT Pavement - Geotech Data / Geotechnical Design Assumptions
	P2.20.30-1050	A2 I70 and CDOT Pavement - QC / CJV / Interdiscipline	5	5	13-Mar-18	19-Mar-18	95	II. A2 I70 and CDOT Pavement - QC / CJV / Interdiscipline
	P2.20.30-1080	A2 I70 and CDOT Pavement - Finalize	3	3	20-Mar-18		95	I A2 I70 and CDOT Pavement - Finalize
	P2.20.30-1090	A2 I70 and CDOT Pavement - Draft Pavement Design Report Submittal	0	0		22-Mar-18	95	♦ A2 (70 aṇd CDOT Pavement - Draft Pavement Design Report Submittal
	P2.20.30-1100	A2 I70 and CDOT Pavement - CJV Document Processing	5	5	23-Mar-18	29-Mar-18	95	II A2 I70;and CDOT Pavement - CJV Docµment Processing;
	P2.20.30-1110	A2 I70 and CDOT Pavement - Submit Pavement Design Report to CDOT	0	0		29-Mar-18	95	♦ A2 170;and CDOT Pavement - Submit Pavement Design Report to CDOT
	P2.20.30-1120	A2 170 and CDOT Payement - CDOT Review - RFC	15	15	30-Mar-18	19-Apr-18	95	A2 170 and CDOT Payement - CDOT Review - RFC: A3 170 and CDOT Reviewent - Comment Replication Masting (Options).
	P2.20.30-1130	A2 I70 and CDOT Pavement - Comment Resolution Meeting (Optional)		1	19-Apr-18	19-Apr-18	95	II A2 I70 and CDOT Pavement - Comment Resolution Meeting (Optional)
	P2.20.30-1140	A2 I70 and CDOT Pavement - Comment Incorporation / Dispostion	5	5	20-Apr-18	26-Apr-18	95	It A2 170 and CDOT Pavement - Comment Incorporation / Dispostion
	P2.20.30-1150	A2 I70 and CDOT Pavement - Pavement Design Report Acceptance	0	0		26-Apr-18	95	. ♦ 'A2 170 and CDOT Pavement - Pavement Design Report Acceptance
	📥 Area 2, Local Agency Roadv	ways Pavement Design Report	86	86	27-Dec-17	26-Apr-18	84	
	P2.21.30-1000	A2 Local Agency Roadways Pavement	86	86	27-Dec-17	26-Apr-18	84	A2 Local Agency Roadways Pavement
	P2.21.30-1010	A2 Local Agency Roadways Pavement - Cross Sections	20	20	27-Dec-17	24-Jan-18	117	☐ 'A2 Local'Agency Roadways Pavement - Cross Sections
	P2.21.30-1020	A2 Local Agency Roadways Pavement - Traffic Counts / Calcs and Assumptions	20	20	27-Dec-17	24-Jan-18	117	☐: 'A2 Local'Agency Roadways Pavement:- Traffic Counts:/ Calcs and Assumptions
	P2.21.30-1040	A2 Local Agency Roadways Pavement - Material Property Assumptions	20	20	27-Dec-17	24-Jan-18	117	🔲: 'A2 Local'Agency Roadways Pavement:- Material Property Assumptions
	P2.21.30-1030	A2 Local Agency Roadways Pavement - Geotech Data / Geotechnical Design Assumptions	20	20	13-Feb-18	12-Mar-18	84	📮 : A2 L'ocal Agency:Roadways Pavement - G eotech Data / G eotechnical Design Assumptions:
	P2.21.30-1050	A2 Local Agency Roadways Pavement - QC / CJV / Interdiscipline	5	5	13-Mar-18	19-Mar-18	84	I. A2 Local Agency, Roadway's Pave ment - Q/C://CJV / Interdiscipline
	Remaining Level of Effort	Remaining Work	CEN	ITP	AL 70			© Central 70
	Actual Level of Effort	Critical Remaining Work						
	Actual Work ♦ ◆	Milestone		age 143 c				Front Range
			TASK	ıπer: All	Activities			Mobility Group

/ ID		Activity Name	Orgl Dur	Rem Dur	Start	Finish	Total Float 2017	2018 2019 2020 2021 2022 2023 2024
	— Do o4 oo 4000	AO Local Access Developed Developed Files			00.14	00 May 40		
	P2.21.30-1080	A2 Local Agency Roadways Pavement - Finalize	3	3	20-Mar-18	22-Mar-18	84	I A2 Local Agency Roadways Pavement - Finalize
	P2.21.30-1090	A2 Local Agency Roadways Pavement - Draft Pavement Design Report Submittal	0	0		22-Mar-18	84	♦ A2 Local Agency Roadways Pavement - Draft Pavement Design Report Submittal
	P2.21.30-1100	A2 Local Agency Roadways Pavement - CJV Document Processing	5	5	23-Mar-18	29-Mar-18	84	I A2 Local Agency Roadways Pavement-CJV Document Processing
	. 2.2.165	7 = 200an igono, modana, or aromone cor 2 ocanida en roccosmig			20 11141 10	20 11141 10		
	P2.21.30-1110	A2 Local Agency Roadways Pavement - Submit Pavement Design Report to	0	0		29-Mar-18	84	
		CDOT						
	P2.21.30-1120	A2 Local Agency Roadways Pavement - CDOT Review - RFC	15	15	30-Mar-18	19-Apr-18	84	□: A2 Local Agency Roadways Pavement - CDOT Review - RFC
	P2.21.30-1130	A2 Local Agency Roadways Pavement - Comment Resolution Meeting (Optional)	1	1	19-Apr-18	19-Apr-18	84	I A2 Local Agency Roadway's Pavement - Comment Resolution Meeting (Optional)
			_					
	P2.21.30-1140	A2 Local Agency Roadways Pavement - Comment Incorporation / Dispostion	5	5	20-Apr-18	26-Apr-18	84	
	P2.21.30-1150	A2 Local Agency Roadways Pavement - Pavement Design Report Acceptance	0	0		26-Apr-18	84	. ♦ 'A2 'Local'Agèricy Roadway's Pave'ment'. Pave'ment' Design Réport 'Acceptance
	1 2.21.30-1130	Az Eddar Agendy Hoadways Favernent - Favernent Design Hepot (Acceptance		0		20-Αρι-10	04	→ Az Eudalingency riudaway34 avenieni besigii niepoit Auceptailue
	Area 2. Supplemental Geo	otechnical Investigation Report - I-70 Mainline	53	53	27-Dec-17	12-Mar-18	95	
	P2.01.30-1000	A2 I70 Mainline - Supplemental Geotech Invest Report	53	53	27-Dec-17	12-Mar-18	95	A2 170 Mainline - Supplemental Geotech Invest Report
	P2.01.30-1010	Prepare Draft Supplemental Geotech Invest Report -A1 I70 Mainline	20	20	27-Dec-17	24-Jan-18	95	Prepare Draft Supplemental Geotech Invest Report -A1 170 Mainline
	_							
	P2.01.30-1020	I70 Mainline Supp Geo Rpt - QC / CJV / Interdiscipline	5	5	25-Jan-18	31-Jan-18	95	I :I70 Mainline Supp Geo Rpt - QC / CJV /:Interdiscipline:
	P2.01.30-1050	I70 Mainline Supp Geo Rpt - Finalize	3	3	01-Feb-18	05-Feb-18	95	1 170 Mainline Supp Geo Rpt;- Finalize
	P2.01.30-1060	I70 Mainline Supp Geo Rpt - Draft Pavement Design Report Submittal	0	0		05-Feb-18	95	♦ 170 Mainline Supp Geo Rpt:- Draft Pavement Design Report Submittal
	Book as is=:	TOM IT O O D I OTTO	<u> </u>		00 - 1 1-	10 = 1 1 -		
	P2.01.30-1070	170 Mainline Supp Geo Rpt - CJV Document Processing	5	5	06-Feb-18	12-Feb-18	95	II l70 Mainline Supp∖Geo Rpt - CJV Document Processing
	P2.01.30-1080	170 Mainline Supp Geo Rpt - Submit to CDOT	0	0	10 Feb 10	12-Feb-18	95	
	P2.01.30-1090	I70 Mainline Supp Geo Rpt - CDOT Review I70 Mainline Supp Geo Rpt - Comment Resolution Meeting (Optional)	15	15	13-Feb-18	05-Mar-18	95	□ 170 Mainline Supp Geo Rpt - CDOT Review
	P2.01.30-1100	170 Marrilline Supp Geo Rpt - Comment Resolution Meeting (Optional)	I I	1	05-Mar-18	05-Mar-18	95) 170 Mainline Supp Geo Rpt - Comment Resolution Meeting (Optional)
	P2.01.30-1110	170 Mainline Supp Geo Rpt - Comment Incorporation / Dispostion	5	5	06-Mar-18	12-Mar-18	95	I 170 Mainline Supp Geo Rpt - Comment Incorporation / Dispostion
	1 2.01.00 1110	The Mainting Supples of the Common morphataton / Disposition			oo mar 10	12 10101 10		
	P2.01.30-1120	170 Mainline Supp Geo Rpt - Geotech Invest Report Acceptance	0	0		12-Mar-18	95	♦ 170 Mainline Supp Geo Rpt - Geotech Invest Report Acceptance
	_							
	📥 Area 2, Supplemental Geo	otechnical Investigation Report - CDOT Roadways	53	53	27-Dec-17	12-Mar-18	95	
	P2.02.30-1000	A2 CDOT Roadways - Supplemental Geotech Invest Report	53	53	27-Dec-17	12-Mar-18	95	A2 CDOT Roadways - Supplemental Geotech:Invest Report:
	P2.02.30-1010	Prepare Draft Supplemental Geotech Invest Report -A2 CDOT Roadways	20	20	27-Dec-17	24-Jan-18	95	□ Prepare Draft:Supplemental Geotech Invest Report -A2 CDOT Roadways
			_					
	P2.02.30-1020	A2 CDOT Roadways Supp Geo Rpt - QC / CJV / Interdiscipline	5	5	25-Jan-18	31-Jan-18	95	I :A2:CDOT:Roadways Supp Geo Rpt:- QC /:CJV / Interdiscipline
	P2.02.30-1050	A2 CDOT Roadways Supp Geo Rpt - Finalize	3	3	01-Feb-18	05-Feb-18	95	1 A2 CDOT Roadways Supp Geo Rpt → Finalize
	P2.02.30-1060	A2 CDOT Roadways Supp Geo Rpt - Draft Pavement Design Report Submittal	0	0		05-Feb-18	95	♦ A2 CDOT Roadways Supp Geo Rpt - Draff Pavement Design Report Submittal
	P2.02.30-1070	A2 CDOT Roadways Supp Geo Rpt - CJV Document Processing	5	5	06-Feb-18	12-Feb-18	95	■ A2 CDOT Readways Supp Geo Rpt - CJV Document Processing
	. 102.00 10.0	7 2 2 2 3 7 1 1 Caumayo capp accompt. Con 2 coamont 1 1 coccasing			00.00.00	.2.00.0		
	P2.02.30-1080	A2 CDOT Roadways Supp Geo Rpt - Submit to CDOT	0	0		12-Feb-18	95	♦ A2 CDOT Roadways Supp Geo Rpt - Submit to CDOT
	P2.02.30-1090	A2 CDOT Roadways Supp Geo Rpt - CDOT Review	15	15	13-Feb-18	05-Mar-18	95	🗓 A2 CDOT Roadways Supp Geo Rpti- CDOT Review
	P2.02.30-1100	A2 CDOT Roadways Supp Geo Rpt - Comment Resolution Meeting (Optional)	1	1	05-Mar-18	05-Mar-18	95	J. A2:CDOT: Roadways Supp Geo Rpt:- Comment Resolution: Meeting: (Optional);
	P2.02.30-1110	A2 CDOT Roadways Supp Geo Rpt - Comment Incorporation / Dispostion	5	5	06-Mar-18	12-Mar-18	95	: : : I A2 CDOT Roadways Supp Geo Rpt - Comment; Incorporation:/ Dispostion:
	D0 00 00 1151	MOODOT D. L. O. C. T. C. C. L. C.				10.11		
	P2.02.30-1120	A2 CDOT Roadways Supp Geo Rpt - Geotech Invest Report Acceptance	0	0		12-Mar-18	95	◆ A2 CDOT Roadways Supp Geo Rpt - Geotech Invest Report Acceptance
	Area 2 Sunniemental Goo	otechnical Investigation Report - Local Agency Roadways	53	53	27-Dec-17	12-Mar-18	84	
	P2.03.30-1000	A2 Local Agency Roadways - Supplemental Geotech Invest Report	53	53	27-Dec-17 27-Dec-17	12-Mar-18	84	A2 Local Agency:Roadways - Supplemental Geotech Invest Report
	F 2.03.30-1000	ne Lucaingency incauways - Supplemental Geolean Ilives, Report	33	ევ	21-D80-17	12-1VIa1-10	04	
	P2.03.30-1010	Prepare Draft Supplemental Geotech Invest Report -Local Roadways	20	20	27-Dec-17	24-Jan-18	84	Prepare Draft:Supplemental Geotech Invest Report -Local Roadways
		The second secon						
	P2.03.30-1020	A2 Local Roadways Supp Geo Rpt - QC / CJV / Interdiscipline	5	5	25-Jan-18	31-Jan-18	84	I :A2:Local Rdadways Supp:Geb Rpt - QC /:CJV / Interdiscipline
	P2.03.30-1050	A2 Local Roadways Supp Geo Rpt - Finalize	3	3	01-Feb-18	05-Feb-18	84	1 A2 Local Roadways Supp Geo Rpt - Finalize
	P2.03.30-1060	A2 Local Roadways Supp Geo Rpt - Draft Pavement Design Report Submittal	0	0		05-Feb-18	84	♦ A2 Local Roadways Supp Geo Rpt - Draft Pavement Design Report Submittal
	P2.03.30-1070	A2 Local Roadways Supp Geo Rpt - CJV Document Processing	5	5	06-Feb-18	12-Feb-18	84	II A2 Local Roadways Supp Geo Rpt + CJV Document Processing
	Bo oo oo :	MAL UR II O O RI SI TI 2727				10.5		
	P2.03.30-1080	A2 Local Roadways Supp Geo Rpt - Submit to CDOT	0	0	10 5-1-10	12-Feb-18	84	♦ A2 Local Roadways Supp Geo Rot - Submit to CDOT
	P2.03.30-1090	A2 Local Roadways Supp Geo Rpt - CDOT Review	15	15	13-Feb-18	05-Mar-18	84	□ A2 Local Roadways Supp Geo Rpt - CDOT Review
	P2.03.30-1100	A2 Local Roadways Supp Geo Rpt - Comment Resolution Meeting (Optional)	1	1	05-Mar-18	05-Mar-18	84	J :A2:Local Roadways Supp: Geo Rpt - Comment; Resolution Meeting (Optional)
Dom	naining Level of Effort	Remaining Work						
	· ·		CEV	ITR/	4L 70			Central 70
	ual Level of Effort	Critical Remaining Work		age 144 c				Front Range
Actu	ıal Work ◆	◆ Milestone			Activities			Mobility Group
			1,1011					INICOHILY CHOUD





						Float 20	117
P2.03.30-1110	A2 Local Roadways Supp Geo Rpt - Comment Incorporation / Dispostion	5	5	06-Mar-18	12-Mar-18	84	I A2 Local Roadways Supp Geo Rpt - Comment Incorporation / Dispostion
P2.03.30-1120	A2 Local Roadways Supp Geo Rpt - Geotech Invest Report Acceptance	0	0		12-Mar-18	84	♦ A2 Local Roadways Supp Geo Rpt - Geotech Invest Report Acceptance
Area 2, PCCP Jointing Plar	n. I-70 Mainline	101	101	03-Nov-17	29-Mar-18	115	
P2.70.20-1000	Draft A2 I70 Main line PCCP Jointing Plan	20	20	03-Nov-17	04-Dec-17	115	☐ :Draft A2170 Mainline PCCP, Jointing Plan ;
P2.70.20-1010	A2 Mainline PCCP Jointing Plan - QC / CJV / Interdiscipline	5	5	05-Dec-17	11-Dec-17	115	II A2 Mainline PCCP Jointing Plan - QC / CJV / Interdiscipline
P2.70.20-1040	A2 Mainline PCCP Jointing Plan - Finalize	3	3	12-Dec-17	14-Dec-17	115	II A2 Mainline PCCP Jointing Plan - Finalize
P2.70.20-1050	A2 Mainline PCCP Jointing Plan - Draft A2 Mainline PCCP Jointing Plan Submittal	0	0		14-Dec-17	115	→ A2 Mainline PCCP Jointing Plan - Draft A2 Mainline PCCP Jointing Plan Submittal
P2.70.20-1060	A2 Mainline PCCP Jointing Plan - CJV Document Processing	5	5	15-Dec-17	21-Dec-17	115	II: A2 Mainline PCCP Jointing Plan;- CJV Document Processing
P2.70.20-1070	A2 Mainline PCCP Jointing Plan - Submit Draft A2 Mainline PCCP Jointing Plan to CDOT	0	0		21-Dec-17	115	→ A2 Mainline PCCP Jointing Plan; Submit Draft A2 Mainline PCCP Jointing Plan to CDOT
P2.70.20-1080	A2 Mainline PCCP Jointing Plan - CDOT Review	15	15	22-Dec-17	15-Jan-18	115	□: A2 Mainline PCCP, Jointing, Plan - CDOT Review
P2.70.20-1090	A2 Mainline PCCP Jointing Plan - Comment Resolution Meeting (Optional)	1	1	15-Jan-18	15-Jan-18	115	A2 Mainline PCCP Jointing Plan - Comment Resolution Meeting (Optional)
P2.70.30-1000	A2 Mainline PCCP Jointing Plan - Incorporate Comments / Revise Draft	5	5	16-Jan-18	22-Jan-18	115	II: 'A2 Mainline PCCP Jointing Plan:-Incorporate:Comments / Revise Draft:
P2.70.30-1010	A2 Mainline PCCP Jointing Plan - QC / CJV / Interdiscipline	5	5	23-Jan-18	29-Jan-18	115	II A2:Mainline:PCCP Jointing Plan - QC // CJV:/:Interdiscipline
P2.70.30-1010	A2 Mainline PCCP Jointing Plan - GC / GSV / Interdisopline A2 Mainline PCCP Jointing Plan - Finalize	3	3	30-Jan-18	01-Feb-18	115	AZ:Mainline PCCP Jointing Plan - QC / GJV/ Interdiscipline
P2.70.30-1040	A2 Mainline PCCP Jointing Plan - Draft Final A2 Mainline PCCP Jointing Plan Submittal	0	0	55 0an-10	01-Feb-18	115	→ A2 Mainline PCCP Jointing Plan - Draft Final A2 Mainline PCCP Jointing Plan Submittal
P2.70.30-1060	A2 Mainline PCCP Jointing Plan - CJV Document Processing	5	5	02-Feb-18	08-Feb-18	115	1 A2 Mainline PCCP Jointing Plan - CJV Document Processing
P2.70.30-1070	A2 Mainline PCCP Jointing Plan - Submit Draft Final to CDOT	0	0		08-Feb-18	115	◆ A2 Mainline PCCP Jointing Plan - Submit Draft Final to CDOT
P2.70.30-1080	A2 Mainline PCCP Jointing Plan - CDOT Review	15	15	09-Feb-18	01-Mar-18	115	□ A2 Mainline PCCP Jointing Plan - CDOT Review
P2.70.30-1090	A2 Mainline PCCP Jointing Plan - Comment Resolution Meeting (Optional)	1	1	01-Mar-18	01-Mar-18	115	l A2 Mainline PCCP Jointing Plan - Comment Resolution Meeting (Optional)
P2.70.30-1100	A2 Mainline PCCP Jointing Plan - Incorporate Comments / Revise Final	5	5	02-Mar-18	08-Mar-18	115	1 A2:Mainline:PCCP:Jointing Plan + Incorporate Comments / Revise:Final:
P2.70.30-1110	A2 Mainline PCCP Jointing Plan - Final Plan Submittal	0	0		08-Mar-18	115	♦ A2: Mainline: PCCP: Jointing Plan + Final Plan Submittal:
P2.70.30-1120	A2 Mainline PCCP Jointing Plan - CJV Document Processing	5	5	09-Mar-18	15-Mar-18	115	II A2 Mainline PCCP Jointing Plan - CJV Document Processing
P2.70.30-1130	A2 Mainline PCCP Jointing Plan - Submit Final Plan to CDOT	0	0		15-Mar-18	115	♦ A2 Mainline PCCP Jointing Plan - Submit Final Plan to CDOT
P2.70.30-1140	A2 Mainline PCCP Jointing Plan - CDOT Approval	10	10	16-Mar-18	29-Mar-18	115	II AP Mainline PCCP Jointing Plan - CDOT Approval
P2.70.30-1150	A2 Mainline PCCP Jointing Plan - Approval	0	0		29-Mar-18	115	♦ :A2 Mainline PCCP Jointing Plan -: Approval
	n, CDOT and Local Agency Roadways	101	101	03-Nov-17	29-Mar-18	104	
P2.71.20-1000	Draft A2 CDOT & Local PCCP Jointing Plan	20	20	03-Nov-17	04-Dec-17	104	☐ Draft A2CDOT & Local PCCP Jointing Plan
P2.71.20-1010	A2 CDOT & Local PCCP Jointing Plan - QC / CJV / Interdiscipline	5	5	05-Dec-17	11-Dec-17	104	ILAZ CDOT & Local PGCP Jointing Plan - QC/ CJV / Interdiscipline
P2.71.20-1040	A2 CDOT & Local PCCP Jointing Plan - Finalize	3	3	12-Dec-17	14-Dec-17	104	II. A2 CDOT & Local: PGCP Jointing Plan - Finalize
P2.71.20-1050	A2 CDOT & Local PCCP Jointing Plan - Draft A2 CDOT & Local PCCP Jointing Plan Submittal	0	0	15.5 17	14-Dec-17	104	◆ A2 CDOT & Local: PCCP Jointing:Plan - Draft A2 CDOT & Local PCCP Jointing Plan Submittal
P2.71.20-1060	A2 CDOT & Local PCCP Jointing Plan - CJV Document Processing	5	5	15-Dec-17	21-Dec-17	104	II: A2 CDOT &:Local PCCP Jointing Plan: -:CJV Document Processing
P2.71.20-1070	A2 CDOT & Local PCCP Jointing Plan - Submit Draft A2 CDOT & Local PCCP Jointing Plan to CDOT	0	0		21-Dec-17	104	★ A2 CDOT & Local PCCP Jointing Plan; - Submit Draft A2 CDOT & Local PCCP Jointing Plan to CDOT
P2.71.20-1080	A2 CDOT & Local PCCP Jointing Plan - CDOT Review	15	15	22-Dec-17	15-Jan-18	104	□: A2 CDOT & Local: PCCP Jointing: Plan:- CDOT Review
P2.71.20-1090	A2 CDOT & Local PCCP Jointing Plan - Comment Resolution Meeting (Optional)	1	1	15-Jan-18	15-Jan-18	104	II A2 CDOT & Local: PCCP Jointing Plan - Comment Resolution Meeting (Optional)
P2.71.30-1000	A2 CDOT & Local PCCP Jointing Plan - Incorporate Comments / Revise Draft	5	5	16-Jan-18	22-Jan-18	104	II. A2 CDOT & Local PCCP Jointing Plan - Incorporate Comments / Revise Draft
P2.71.30-1010	A2 CDOT & Local PCCP Jointing Plan - QC / CJV / Interdiscipline	5	5	23-Jan-18	29-Jan-18	104	II: A2;CDOT: & Local: PCCP: Jointing Plan -: QC / CJV: / Interdiscipline:
P2.71.30-1040	A2 CDOT & Local PCCP Jointing Plan - Finalize	3	3	30-Jan-18	01-Feb-18	104	I A2:CDOT & Local PCCP Jointing Plan - Finalize
P2.71.30-1050	A2 CDOT & Local PCCP Jointing Plan - Draft Final A2 CDOT & Local PCCP Jointing Plan Submittal	0	0		01-Feb-18	104	♦ A2 CDOT & Local PCCP Jointing Plan - Draft Final A2 CDOT & Local PCCP Jointing Plan Submittal
P2.71.30-1060	A2 CDOT & Local PCCP Jointing Plan - CJV Document Processing	5	5	02-Feb-18	08-Feb-18	104	N A2 CDOT & Local: PCCP Jointing Plan - CJV Document Processing
P2.71.30-1070	A2 CDOT & Local PCCP Jointing Plan - Submit Draft Final to CDOT	0	0		08-Feb-18	104	♦ A2 CDOT & Local: PCGP Jointing Plan - Submit Draft Final to CDOT
P2.71.30-1080	A2 CDOT & Local PCCP Jointing Plan - CDOT Review	15	15	09-Feb-18	01-Mar-18	104	☐ A2 CDOT & Local PCCP Jointing Plan - CDOT Review
P2.71.30-1090	A2 CDOT & Local PCCP Jointing Plan - Comment Resolution Meeting (Optional)	1	1	01-Mar-18	01-Mar-18	104	l A2 CDOT & Local PCCP Jointing Plan - Comment Resolution Meeting (Optional)
P2.71.30-1100	A2 CDOT & Local PCCP Jointing Plan - Incorporate Comments / Revise Final	5	5	02-Mar-18	08-Mar-18	104	I A2: CDOT & Local: PCCP Jointing Plan - Incorporate Comments / Revise Final
P2.71.30-1110	A2 CDOT & Local PCCP Jointing Plan - Final Plan Submittal	0	0		08-Mar-18	104	♦ A2; CDOT & Local PCCP Jointing Plan - Final Plan Submittal

Critical Remaining Work Milestone

CENTRAL 70

Page 145 of 399 TASK filter: All Activities





	Activity Name	Orgl Dur Rem	Dur Start	Finish	Total Float 20	017 2018 2019 2020 2021 2022 2023
_					1 loat Es	
P2.71.30-1120	A2 CDOT & Local PCCP Jointing Plan - CJV Document Processing	5 5	09-Mar-18	15-Mar-18	104	II. A2 CDOT & Local, PCCP Jointing Plan - CJV Document Processing
P2.71.30-1130	A2 CDOT & Local PCCP Jointing Plan - Submit Final Plan to CDOT	0 0		15-Mar-18	104	♦ A2 CDOT & Local; P¢¢P Jointing Plan - Submit;Final;Plan to ¢DOT
P2.71.30-1140	A2 CDOT & Local PCCP Jointing Plan - CDOT Approval	10 10			104	□ A2 CDOT & Local PCCP Jointing Plan - CDOT Approval
P2.71.30-1150	A2 CDOT & Local PCCP Jointing Plan - Approval	0 0		29-Mar-18	104	♦ :A2:CDO/T:& Local::PCCP Jointing Plan -: Approval
Earthwork / Geotechnical Inve	estigation	395 39 121 12			84	
Pavement G2P.10.1000	Area 2 Pavement - Geotech Fieldwork / Lab Analysis	45 45		-	84	Area 2 Pavement - Geotech Fieldwork / Lab Analysis
G2P.10.1010	Area 2 Pavement - Ceotech Fledwork / Lab Analysis Area 2 Pavement - Encroachment Permit	10 10			84	Area 2 Pavement - Encroachment Permit
G2P.10.1020	Area 2 Pavement - Utility Clearance	5 5			89	Area 2 Pavement - Utility:Clearance:
G2P.10.1030	Area 2 Pavement - Field Exploration	10 10			84	□ Area 2 Pavement - Field Exploration
G2P.10.1040	Area 2 Pavement - Lab Testing	20 20	28-Nov-17	26-Dec-17	84	□ Area 2 Pavement - Lab Testing
G2P.10.1050	Area 2 Pavement - Analysis	20 20	12-Dec-17	10-Jan-18	84	
G2P.10.1060	Area 2 Pavement - Prepare Geotechnical Tech Memo	5 5		26-Dec-17	84	II: Area;2;Pavement -: Prepare; Geptechnical Tech: Memp:
G2P.20.1000	Area 2 Pavement - Pavements Report	76 76		26-Apr-18	84	'Area:2: Pavement - Pavements Report
■ G2P.20.1010	Area 2 Pavement - Prepare Preliminary Draft Pavements Report	15 15	11-Jan-18	31-Jan-18	84	□ Aréa:2 Pavement - Prepare Préliminary Dráft Pavements Report
G2P.20.1040	Area 2 Pavement - QC / CJV / Interdiscipline	5 5	01-Feb-18	07-Feb-18	84	Area 2 Pavement - QC / CJV / Interdiscipline:
G2P.20.1050	Area 2 Pavement - Finalize Draft Pavements Report	5 5			84	Il Area 2 Pavement - Finalize Draft Pavements Report
G2P.20.1060	Area 2 Pavement - Submit Draft Pavements Report to CJV	0 0		14-Feb-18	84	Area 2 Pavement - Submit Draft Pavements Report to CJV
G2P.20.1070	Area 2 Pavement - CJV Document Processing	5 5			84	Area 2:Pavement:-:CJV Document Processing
G2P.20.1080	Area 2 Pavement - Submit Draft Pavements Report to CDOT	0 0		21-Feb-18	84	◆ Area 2 Pavement: - Submit Draft Pavements Report to CDOT
G2P.20.1090 G2P.20.1100	Area 2 Pavement - CDOT Review - Draft Fdn. Report Area 2 Pavement - Comment Resolution Meeting (Optional)	15 15	22-Feb-18 15-Mar-18		84	Area 2 Pavement - CDOT Review - Draft Fdn. Réport Area 2 Pavement - Comment Resolution Meeting (Optional)
G2P.30.1000	Area 2 Pavement - Address CDOT Comments	5 5			84	Area 2 Pavement - Address CDOT Comments
G2P.30.1010	Area 2 Pavement - Finalize Pavements Report	5 5	23-Mar-18	29-Mar-18	84	Area 2 Ravement - Finalize Pavements Report
G2P.30.1040	Area 2 Pavement - QC / CJV / Interdiscipline	5 5			84	D Area 2 Pavement + QC / CJV./Interdiscipline:
G2P.30.1050	Area 2 Pavement - Submit Final Pavements Report to CJV	0 0		05-Apr-18	84	◆ Area 2 Pavement - Submit Final Pavements Report to CJV
G2P.30.1060	Area 2 Pavement - CJV Document Processing	5 5	06-Apr-18	12-Apr-18	84	II Area 2 Pavement - CJV Document Processing
G2P.30.1070	Area 2 Pavement - Submit Final Pavements Report to CDOT	0 0		12-Apr-18	84	♠ Area 2 Pavement - Submit Final Pavements Report to CDOT
G2P.30.1080	Area 2 Pavement - CDOT Review / Acceptance	10 10			84	☐ Area 2 Pavement - CDOT Review / Acceptance
Bridges	has ED Fuit Dawn aven Danies Dask Jalan d DD	395 39			144	
G2.04C.10.1020	Bec EB Exit Ramp over Denver Rock Island RR S2.08.A - Encroachment Permit / Utility Clearance	255 25 10 10			144	0 S2:08:A- Endroachment Permit / Utility Clearance
G2.04C.10.1020	S2.08.A - Geotech Fieldwork / Lab Analysis	35 35		28-Nov-17	144	S2:08.A - Geotech Fieldwork / Lab Analysis
G2.04C.10.1030	S2.08.A - Field Exploration	10 10		20-Oct-17	144	II. S2.08.A - Field Exploration;
G2.04C.10.1040	S2.08.A - Lab Testing	20 20	16-Oct-17	10-Nov-17	144	□ \$2.08:A-:Lab Testing
G2.04C.10.1050	S2.08.A - Analysis	20 20	30-Oct-17	28-Nov-17	144	S2:08.A - Analysis
G2.04C.10.1060	S2.08.A - Prepare Geotechnical Tech Memo	5 5		10-Nov-17	144	II S2.08:A - Prepare G eotechnical Tech Memo
G2.04C.20.1000	S2.08.A - Foundation Report	215 21		<u> </u>	144	S2.08.A- Foundation Report
G2.04C.20.1010	S2.08.A - Prepare Preliminary Draft Foundation Report	15 15			283	□ \$2.08.A - Prepare: Preliminary Draft: Foundation Report:
G2.04C.20.1040	S2.08.A - QC / CJV / Inter discipline	5 5			283	1: S2.08.A - QC / CJV://Interdiscipline
G2.04C.20.1050 G2.04C.20.1060	S2.08.A - Finalize Draft Foundation Report S2.08.A - Submit Draft Foundation Report to CJV	5 5		27-Dec-17 27-Dec-17	283 283	II S2.08.A - Finallize Draft Foundation Report ◆ S2.08.A - Submit Draft Foundation Report to CJV
G2.04C.20.1070	S2.08.A - CJV Document Processing	5 5			283	\$2:08.A-CUV Document Processing
G2.04C.20.1080	S2.08.A - Submit Draft Foundation Report to CDOT	0 0		20-Jul-18	144	◆ \$2.08.A - Submit Draft Foundation Report to CDOT
G2.04C.20.1090	S2.08.A - CDOT Review - Draft Fdn. Report	15 15	23-Jul-18	10-Aug-18	144	□ S2.08.A-:CDOT Review - Draft Fdn. Report
G2.04C.20.1100	S2.08.A - Comment Resolution Meeting (Optional)	1 1	13-Aug-18	13-Aug-18	144	II \$2.08.A - Comment Resolution Meeting (Optional)
G2.04C.30.1000	S2.08.A - Address CDOT Comments	5 5			144	II S2.08.A - Address CDOT Comments
G2.04C.30.1010	S2.08.A - Finalize Foundation Report	5 5			144	II S2.08.A. Finalize Foundation Report
G2.04C.30.1040	S2.08.A - QC / CJV / Interdiscipline	5 5			144	
G2.04C.30.1050	S2.08.A - Submit Final Foundation Report to CJV	0 0		04-Sep-18	144	◆ S2:08.A: Submit! Final Foundation Report to C.W
G2.04C.30.1060	S2.08.A - CJV Document Processing	5 5			144	1 S2.08\A - CJV Dodument Processing
G2.04C.30.1070 G2.04C.30.1080	S2.08.A - Submit Final Foundation Report to CDOT S2.08.A - CDOT Review / Acceptance	0 0		11-Sep-18 25-Sep-18	144	♦ \$2.08;A - Submit Final Founda;tion Report to CDOT □ \$2.08;A - CDOT Review / Acceptance □ \$2.08.A - CDOT Review / Acceptance
S1.19.A - E-17-AFG 170 E	·	198 19		-	100	iu Sz.νο.Α· ζυψ i neview/Acceptatice
G1.12B.10-1000	S1.19.A - Geotech Fieldwork / Lab Analysis	35 35			137	S1;19;A:- Geotech;Fieldwork:/ Lab Analysis;
G1.12B.10-1030	S1.19.A - Field Exploration	10 10			137	D S1.19.A- Field Exploration
G1.12B.10-1040	S1.19.A - Lab Testing	20 20			137	☐ S1.19.A - Lab Testing
G1.12B.10-1050	S1.19.A - Analysis	20 20		06-Apr-18	137	🗖 \$1,19,A- Analysis
G1.12B.10-1060	S1.19.A - Prepare Geotechnical Tech Memo	5 5	19-Mar-18	23-Mar-18	137	II: S1.19.A - Prepare Geotechnical Tech; Memo;
ining Level of Effort	Remaining Work	^C\IT	241 70			
Level of Effort	Critical Remaining Work	CENTI	RAL 70			å ♥ Central 70
	Milestone	Page 14	l6 of 399			Front Range
7 ∀ ∀	VIVIIIESTOTIE	TASK filter:	All Activities			Mobility Group



	Activity Name	Orgl Dur Rem Dur	Start	Finish	Total	217 2010 2010 2000 2000 2000 2000
					Float 2	017 2018 2019 2020 2021 2022 2023 20
G1.12B.20-1000	S1.19.A - Foundation Report	168 168	02-Apr-18	28-Nov-18	100	S1:19.A: Foundation Report
G1.12B.20-1010	S1.19.A - Prepare Preliminary Draft Foundation Report	15 15	02-Apr-18	20-Apr-18	192	□ S1.19.A - Prepare Preliminary, Draft; Foundation; Report
G1.12B.20-1040	S1.19.A - QC / CJV / Interdiscipline	5 5	23-Apr-18	27-Apr-18	192	I S1.19.A-QC / CJV / Inter discoline
G1.12B.20-1050	S1.19.A - Finalize Draft Foundation Report	5 5	30-Apr-18	04-May-18	192	I S1:19:A- Finalize Draft Foundation Report
G1.12B.20-1060	S1.19.A - Submit Draft Foundation Report to CJV	0 0	00 / tp: 10	04-May-18	192	♦ S1,19.A- Submit: Draft Foundation Report to CJV
	·		07 May 19	-		I S1.19.A-∵CJV Document Processing
G1.12B.20-1070	S1.19.A - CJV Document Processing	5 5	07-May-18	11-May-18	192	
G1.12B.20-1080	S1.19.A - Submit Draft Foundation Report to CDOT	0 0		21-Sep-18	100	♦ S1.19.A+ Submit Draft Foundation Report to CDOT
G1.12B.20-1090	S1.19.A - CDOT Review - Draft Fdn. Report	15 15	24-Sep-18	12-Oct-18	100	S1.19.A - CDOT Review - Draft Fdn Report
G1.12B.20-1100	S1.19.A - Comment Resolution Meeting (Optional)	1 1	15-Oct-18	15-Oct-18	100	I \$1,19,4 - Comment Resolution Meeting (Optional)
G1.12B.30-1000	S1.19.A - Address CDOT Comments	5 5	16-Oct-18	22-Oct-18	100	II: S1.19.A - Address CDOT Comments
■ G1.12B.30-1010	S1.19.A - Finalize Foundation Report	5 5	23-Oct-18	29-Oct-18	100	IL S1.19.A. Finalize Foundation Report
■ G1.12B.30-1040	S1.19.A - QC / CJV / Interdiscipline	5 5	30-Oct-18	05-Nov-18	100	I S1:19:A:- QC / CJV / Interdistipline
G1.12B.30-1050	S1.19.A - Submit Final Foundation Report to CJV	0 0		05-Nov-18	100	◆ S1.19;A:- Submit: Final Foundation Report to CUV
G1.12B.30-1060	S1.19.A - CJV Document Processing	5 5	06-Nov-18	12-Nov-18	100	II \$1.19.A - CJV Document Processing
G1.12B.30-1070	S1.19.A - Submit Final Foundation Report to CDOT	0 0	00 1101 10	12-Nov-18	100	◆ S1.19.A - Submit Final Foundation Report to CDCT
G1.12B.30-1080	S1.19.A - CDOT Review / Acceptance	10 10	13-Nov-18	28-Nov-18	100	I S1:19.A; CDOT Review // Acceptance:
	·					B SI-13-A COO I Deview / Acceptance
S1.18.A - E-17-AFF I70 WB		192 192	19-Feb-18	16-Nov-18	106	
G1.12A.10-1000	S1.18.A - Geotech Fieldwork / Lab Analysis	35 35	19-Feb-18	06-Apr-18	143	S1.18.A- Geótech Fieldwork / Lab Anallysis
■ G1.12A.10-1030	S1.18.A - Field Exploration	10 10	19-Feb-18	02-Mar-18	143	🗓 S1:18:A- Field Exploration
☐ G1.12A.10-1040	S1.18.A - Lab Testing	20 20	26-Feb-18	23-Mar-18	143	🗖: S1.18.A Lab Tésting
■ G1.12A.10-1050	S1.18.A - Analysis	20 20	12-Mar-18	06-Apr-18	143	. □ S1:18:A- Analysis:
■ G1.12A.10-1060	S1.18.A - Prepare Geotechnical Tech Memo	5 5	19-Mar-18	23-Mar-18	143	II S1.18.A - Prepare G extechnical Tech Memo:
G1.12A.20-1000	S1.18.A - Foundation Report	162 162	02-Apr-18	16-Nov-18	106	\$1.18.A - Foundation Report
G1.12A.20-1010	S1.18.A - Prepare Preliminary Draft Foundation Report	15 15	02-Apr-18	20-Apr-18	192	☐ S1.18.A - Prepare Preliminary/Draft Foundation Report
G1.12A.20-1040	S1.18.A - QC / CJV / Interdiscipline	5 5	23-Apr-18	27-Apr-18	192	I S1.18.A - QC / CJV / Inter discipline
G1.12A.20-1050	S1.18.A - Finalize Draft Foundation Report	5 5	30-Apr-18	04-May-18	192	I S1:18:A- Finalize Draft Foundation Report
G1.12A.20-1060	S1.18.A - Submit Draft Foundation Report to CJV	0 0	00 /tpi 10	04-May-18	192	◆ S1.18.A. Submit, Draft Foundation Report to C.W
	·		07 May 10			
G1.12A.20-1070	S1.18.A - CJV Document Processing	5 5	07-May-18	11-May-18	192	II \$1.18;A:-CUV Document Processing
G1.12A.20-1080	S1.18.A - Submit Draft Foundation Report to CDOT	0 0		13-Sep-18	106	♦ \$1.18.A - Submit Draft Foundation Report to CDOT
☐ G1.12A.20-1090	S1.18.A - CDOT Review - Draft Fdn. Report	15 15	14-Sep-18	04-Oct-18	106	□ S1;18:A- CDOT Review - Draft Fdn. Report
G1.12A.20-1100	S1.18.A - Comment Resolution Meeting (Optional)	1 1	05-Oct-18	05-Oct-18	106	I S1:18:A:- Comment Resolution: Meeting (Optional):
■ G1.12A.30-1000	S1.18.A - Address CDOT Comments	5 5	08-Oct-18	12-Oct-18	106	ILS1.18.A - Address CD/OT: Comments
G1.12A.30-1010	S1.18.A - Finalize Foundation Report	5 5	15-Oct-18	19-Oct-18	106	IS1.18.A - Finalize Foundation Report
G1.12A.30-1040	S1.18.A - QC / CJV / Interdiscipline	5 5	22-Oct-18	26-Oct-18	106	li S1.18.A-QC / CJV /Interdisapline
G1.12A.30-1050	S1.18.A - Submit Final Foundation Report to CJV	0 0		26-Oct-18	106	♦ S1.18.A. Submit Final Foundation Report to CJV
G1.12A.30-1060	S1.18.A - CJV Document Processing	5 5	29-Oct-18	02-Nov-18	106	I S1:18:A: CJV Document Processing
G1.12A.30-1000	S1.18.A - Submit Final Foundation Report to CDOT	0 0	23 000 10	02-Nov-18	106	◆ S1:18:A: Submiti Final: Foundation Report to CDOT
	1		05 Nov. 10			
G1.12A.30-1080	S1.18.A - CDOT Review / Acceptance	10 10	05-Nov-18	16-Nov-18	106	II: \$1.18.A - CDOT Review / Acceptance
S2.07.A - E-17-AFO I70 EB		269 269	19-Feb-18	11-Mar-19	29	
G2.04B.10.1000	S2.07.A - Geotech Fieldwork / Lab Analysis	35 35	19-Feb-18		141	🔲 S2;07;A- Geotech Fieldwork / Lab Analysis;
G2.04B.10.1030	S2.07.A - Field Exploration	10 10	19-Feb-18	02-Mar-18	141	II (\$2:07 A): Field Exploration
■ G2.04B.10.1040	S2.07.A - Lab Testing	20 20	26-Feb-18	23-Mar-18	141	□ S2.07.A-; Lab Testing
G2.04B.10.1050	S2.07.A - Analysis	20 20	12-Mar-18	06-Apr-18	141	□ S2:07:A- Anallysis
G2.04B.10.1060	S2.07.A - Prepare Geotechnical Tech Memo	5 5	19-Mar-18	23-Mar-18	141	I S2.07.A - Prepare Geotechnical Tech Memo
G2.04B.20.1000	S2.07.A - Foundation Report	239 239	02-Apr-18	11-Mar-19	29	\$2.07;AFoundation Report
G2.04B.20.1010	S2.07.A - Prepare Preliminary Draft Foundation Report	15 15	02-Apr-18	20-Apr-18	192	□ S2.07.A - Prepare Preliminary, Draft; Foundation; Report
G2.04B.20.1040	S2.07.A-11epare 11eliminary brait 10elidation 11eport	5 5	23-Apr-18	27-Apr-18	192	S2.07.A+ QC / CJV / Interdiscipline
	S2.07.A - Go / Go / Interdisapline S2.07.A - Finalize Draft Foundation Report				192	
G2.04B.20.1050	·		30-Apr-18	04-May-18		S2:07.A- Finalize Draft Foundation Report
G2.04B.20.1060	S2.07.A - Submit Draft Foundation Report to CJV	0 0		04-May-18	192	♦ S2.07.A-Submit Draft Foundation Report to CJV
☐ G2.04B.20.1070	S2.07.A - CJV Document Processing	5 5	07-May-18	11-May-18	192	II \$2.07;A-CUV Document Processing
☐ G2.04B.20.1080	S2.07.A - Submit Draft Foundation Report to CDOT	0 0		04-Jan-19	29	◆ \$2.07.A - Submit Draft Foundation Report to CDOT:
■ G2.04B.20.1090	S2.07.A - CDOT Review - Draft Fdn. Report	15 15	07-Jan-19	25-Jan-19	29	☐: S2.07.A; CDOT Review -: Draft Fdn: Report
■ G2.04B.20.1100	S2.07.A - Comment Resolution Meeting (Optional)	1 1	28-Jan-19	28-Jan-19	29	I S2:07.A- Comment Resolution Meeting (Optional)
G2.04B.30.1000	S2.07.A - Address CDOT Comments	5 5	29-Jan-19	04-Feb-19	29	S2:07:A- Address CDOT Comments
G2.04B.30.1010	S2.07.A - Finalize Foundation Report	5 5	05-Feb-19	11-Feb-19	29	1 \$2.07. A - Finalize Foundation Report
G2.04B.30.1040	S2.07.A - QC / CJV / Interdiscipline	5 5	12-Feb-19	18-Feb-19	29	II; S2.07.A - QC / CJV; /Interdiscipline;
G2.04B.30.1050	S2.07.A - Submit Final Foundation Report to CJV	0 0		18-Feb-19	29	◆ S2.07.A - Submit Final Foundation Report to CJV
G2.04B.30.1060	S2.07.A - Submit Final Foundation Report to Cov	5 5	19-Feb-19	25-Feb-19	29	S2.07.A→ CUV Document Processing
	-		19-160-19			:
G2.04B.30.1070	S2.07.A - Submit Final Foundation Report to CDOT	0 0	00 = 1 1	25-Feb-19	29	♦ S2.07.A - Submit Final Foundation Report to CDOT
■ G2.04B.30.1080	S2.07.A - CDOT Review / Acceptance	10 10	26-Feb-19	11-Mar-19	29	□ \$2.07;A-CDOT;Review / Acceptance
	AVAN Overhoo Ctroat	227 227	19-Feb-18	10-Jan-19	71	
S2.10.A - E-17-AFR I70 EB	over Quebec Street	221 221	13-1 60-10	10 0411 13	/ 1	<u> </u>

Actual Level of Effort Critical Remaining Work Actual Work Milestone

Page 147 of 399 TASK filter: All Activities





	Activity Name	Orgl Dur	Rem Dur	Start	Finish	Total	oat 2017 2018 2019 2020 2021 2022 2023 203
						Float	
G2.05B.10.1000	S2.10.A - Geotech Fieldwork / Lab Analysis	35	35	19-Feb-18	06-Apr-18	139	
G2.05B.10.1030	S2.10.A - Field Exploration	10	10	19-Feb-18	02-Mar-18	139	39
G2.05B.10.1040	S2.10.A - Lab Testing	20	20	26-Feb-18	23-Mar-18	139	39 □ S2.10.A- Lab Testing
G2.05B.10.1050	S2.10.A - Analysis	20	20	12-Mar-18	06-Apr-18	139	39 □ S2:10.A- Ahalysis
G2.05B.10.1060	S2.10.A - Prepare Geotechnical Tech Memo	5	5	19-Mar-18	23-Mar-18	139	39 I S2.10.A - Prepare G extechnical Tech Memo
G2.05B.20.1000	S2.10.A - Foundation Report	197	197	02-Apr-18	10-Jan-19	71	71 \$2.10,A-Fpundation Report
G2.05B.20.1010	S2.10.A - Prepare Preliminary Draft Foundation Report	15	15	02-Apr-18	20-Apr-18	180	—— 1
G2.05B.20.1040	S2.10.A - QC / CJV / Interdiscipline	5	5	23-Apr-18	27-Apr-18	180	
G2.05B.20.1050	S2.10.A - Finalize Draft Foundation Report	5	5	30-Apr-18	04-May-18	180	— · · · · · · · · · · · · · · · · · ·
G2.05B.20.1060	S2.10.A - Submit Draft Foundation Report to CJV	0	0		04-May-18	180	
G2.05B.20.1070	S2.10.A - CJV Document Processing	5	5	07-May-18	-	180	
G2.05B.20.1080	S2.10.A - Submit Draft Foundation Report to CDOT	0	0	or may to	16-Oct-18	71	—
G2.05B.20.1090	S2.10.A - CDOT Review - Draft Fdn. Report	15	15	17-Oct-18	06-Nov-18	71	—
G2.05B.20.1100	S2.10.A - Comment Resolution Meeting (Optional)	13	1	07-Nov-18	07-Nov-18	71	— () (
	S2.10.A - Address CDOT Comments	5	5	07-Nov-18		71	
G2.05B.30.1000		7	-		14-Nov-18	71	
G2.05B.30.1010	S2.10.A - Finalize Foundation Report		7	15-Nov-18	27-Nov-18	71	71 II S2:10.A+ Finalize Foundation Report
G2.05B.30.1040	S2.10.A - QC / CJV / Interdiscipline	5	5	28-Nov-18		71	
G2.05B.30.1050	S2.10.A - Submit Final Foundation Report to CJV	0	0		04-Dec-18	71	
G2.05B.30.1060	S2.10.A - CJV Document Processing	15	15	05-Dec-18	26-Dec-18	71	
G2.05B.30.1070	S2.10.A - Submit Final Foundation Report to CDOT	0	0		26-Dec-18	71	
G2.05B.30.1080	S2.10.A - CDOT Review / Acceptance	10	10	27-Dec-18	10-Jan-19	71	71 🗓 \$2,10;A - CDO T;Review / Acceptance
S2.09.A - E-17-AFQ 170 W	/B over Quebec Street	227	227	19-Feb-18	10-Jan-19	71	<mark>71</mark>
G2.05A.10.1000	S2.09.A - Geotech Fieldwork / Lab Analysis	45	45	19-Feb-18	20-Apr-18	129	29 S2.09.A - Geloteich Fieldwork / Lab Anallysis
G2.05A.10.1010	S2.09.A - Encroachment Permit	10	10	19-Feb-18	02-Mar-18	129	129 0 S2;09;A-En¢rdachment Permit
G2.05A.10.1020	S2.09.A - Utility Clearance	10	10	19-Feb-18	02-Mar-18	129	29 10 \$2;09;A- Uţility:(Clearanpe
G2.05A.10.1030	S2.09.A - Field Exploration	10	10	05-Mar-18	16-Mar-18	129	129 II S2.09.A - Field Exploration
G2.05A.10.1040	S2.09.A - Lab Testing	20	20	12-Mar-18	06-Apr-18	129	29 □ S2:09-A- Lab Testing
G2.05A.10.1050	S2.09.A - Analysis	20	20	26-Mar-18	20-Apr-18	129	29
G2.05A.10.1060	S2.09.A - Prepare Geotechnical Tech Memo	5	5	02-Apr-18	06-Apr-18	129	129 S2:09:A- Prepare Geotechnical Tech Memo
G2.05A.20.1000	S2.09.A - Foundation Report	187	187	16-Apr-18	10-Jan-19	71	
G2.05A.20.1010	S2.09.A - Prepare Preliminary Draft Foundation Report	15	15	16-Apr-18	04-May-18	170	
G2.05A.20.1040	S2.09.A - QC / CJV / Interdiscipline	5	5	07-May-18	11-May-18	170	——[[] : : : : : : : : : : : : : : : : : :
G2.05A.20.1050	S2.09.A - Finalize Draft Foundation Report	5	5	14-May-18	18-May-18	170	—
G2.05A.20.1060	S2.09.A - Submit Draft Foundation Report to CJV	0	0	14-Way-10	-	170	
	·	5	-	01 May 10	18-May-18	170	—- : : : : : : : : : : : : : : : : : :
G2.05A.20.1070	S2.09.A - CJV Document Processing		5	21-May-18			
G2.05A.20.1080	S2.09.A - Submit Draft Foundation Report to CDOT	0	0	17.0 . 10	16-Oct-18	71	
G2.05A.20.1090	S2.09.A - CDOT Review - Draft Fdn. Report	15	15	17-Oct-18	06-Nov-18	71	
G2.05A.20.1100	S2.09.A - Comment Resolution Meeting (Optional)	1	1	07-Nov-18	07-Nov-18	71	— ()) ()
G2.05A.30.1000	S2.09.A - Address CDOT Comments	5	5	08-Nov-18	14-Nov-18	71	
G2.05A.30.1010	S2.09.A - Finalize Foundation Report	12	12	15-Nov-18		71	71 D S2,09.A-Finalize Foundation Report
G2.05A.30.1040	S2.09.A - QC / CJV / Interdiscipline	5	5	05-Dec-18	11-Dec-18	71	71 1 \$2.09;A - QC /:CJV / Interdiscipline
G2.05A.30.1050	S2.09.A - Submit Final Foundation Report to CJV	0	0		11-Dec-18	71	—
G2.05A.30.1060	S2.09.A - CJV Document Processing	10	10	12-Dec-18	26-Dec-18	71	71 S2.09.A - CJV. Dooument Processing
G2.05A.30.1070	S2.09.A - Submit Final Foundation Report to CDOT	0	0		26-Dec-18	71	71
G2.05A.30.1080	S2.09.A - CDOT Review / Acceptance	10	10	27-Dec-18	10-Jan-19	71	71 🗓 \$2.09;A-CDOT:Review / Acceptance
S2.01.A - E-17-AFH 170 W	/B over Holly Street	229	229	07-May-18	01-Apr-19	14	14
G2.01.10.1020	S2.01.A - Geotech Fieldwork / Lab Analysis	35	35	07-May-18	25-Jun-18	90	90 E2.01.A-Gedtech Fieldwork / Lab Analysis
G2.01.10.1030	S2.01.A - Field Exploration	5	5	07-May-18	11-May-18	90	90 I \$2.01.A - Field Exploration
G2.01.10.1040	S2.01.A - Lab Testing	20	20	14-May-18	11-Jun-18	90	90 🔲 \$2.01,A-Lab Testing
G2.01.10.1050	S2.01.A - Data Analysis	20	20	29-May-18	25-Jun-18	90	
G2.01.10.1060	S2.01.A - Prepare Geotechnical Tech Memo	5	5	05-Jun-18	11-Jun-18	90	
G2.01.20.1000	S2.01.A - Foundation Report	199	199	19-Jun-18	01-Apr-19	14	
G2.01.20.1010	S2.01.A - Prepare Preliminary Draft Foundation Report	15	15	19-Jun-18	10-Jul-18	137	—
G2.01.20.1040	S2.01.A - QC / CJV / Interdiscipline	5	5	11-Jul-18	17-Jul-18	137	
	·	-					
G2.01.20.1050	S2.01.A - Finalize Draft Foundation Report	5	5	18-Jul-18	24-Jul-18	137	
G2.01.20.1060	S2.01.A - Submit Draft Foundation Report to CJV	0	0	05 1110	24-Jul-18	137	
G2.01.20.1070	S2.01.A - CJV Document Processing	5	5	25-Jul-18	31-Jul-18	137	—
G2.01.20.1080	S2.01.A - Submit Draft Foundation Report to CDOT	0	0		25-Jan-19	14	<u>··</u>
G2.01.20.1090	S2.01.A - CDOT Review - Draft Fdn. Report	15	15	28-Jan-19	15-Feb-19	14	14 D S2.01.A - GDOT Review - Draft Fdn. Report
G2.01.20.1100	S2.01.A - Comment Resolution Meeting (Optional)	1	1	18-Feb-19	18-Feb-19	14	14 I. S2.01.A - Comment Resolution Meeting (Optional)
- CO O1 OO 1000	S2.01.A - Address CDOT Comments	5	5	19-Feb-19	25-Feb-19	14	14 I S2.01.A - Address CDOT Comments
G2.01.30.1000							

Critical Remaining Work Milestone

Page 148 of 399 TASK filter: All Activities





	Activity Name	Orgl Dur		r Start	Finish	Float 2017	2018 2019 2020 2021 2022 2023
G2.01.30.1010	S2.01.A - Finalize Foundation Report	5	5	26-Feb-19	04-Mar-19	14	S2;01:A- Finalize Foundation Report
G2.01.30.1040	S2.01.A - QC / CJV / Interdiscipline	5	5	05-Mar-19	11-Mar-19	14	1 S2.01;A-;QC //CJV / Interdiscipline
G2.01.30.1050	S2.01.A - Submit Final Foundation Report to CJV	0	0		11-Mar-19	14	S2.01,A'- Submit Fin all Foundation Report to CJV
G2.01.30.1060	S2.01.A - CJV Document Processing	5	5	12-Mar-19	18-Mar-19	14	I S2.01.A - CJV Document Processing
	0		0	12-10141-19	18-Mar-19	14	
G2.01.30.1070	S2.01.A - Submit Final Foundation Report to CDOT	0	-	40.1440		14	
G2.01.30.1080	S2.01.A - CDOT Review / Acceptance	10	10	19-Mar-19	01-Apr-19	14	S2:01.A- CDOT Review / Acceptance
S2.03.A - E-17-AFJ 170 WB		239	239	07-May-18	15-Apr-19	4	
G2.02A.10.1000	S2.03.A - Geotech Fieldwork / Lab Analysis	35	35	07-May-18	25-Jun-18	80	S2.03.A - Géotech Fieldwork / Lab Ahallysis
G2.02A.10.1030	S2.03.A - Field Exploration	5	5	07-May-18	11-May-18	80	I \$2.03;A-Field Exploration
G2.02A.10.1040	S2.03.A - Lab Testing	20	20	14-May-18	11-Jun-18	80	□ \$2.03;A - Lab Testing
G2.02A.10.1050	S2.03.A - Data Analysis	20	20	29-May-18	25-Jun-18	80	□ S2.03.A - Data Analysis
G2.02A.10.1060	S2.03.A - Prepare Geotechnical Tech Memo	5	5	05-Jun-18	11-Jun-18	80	1 S2.03.A -: Prepare: G eotechnical Tech: Memo
G2.02A.20.1000	S2.03.A - Foundation Report	209	209	19-Jun-18	15-Apr-19	4	\$2.03;A - Foundation Report
						127	
G2.02A.20.1010	S2.03.A - Prepare Preliminary Draft Foundation Report	15	15	19-Jun-18	10-Jul-18	11-3-3-3-3-3-3	□ S2.03.A- Prepare Preliminary Draft Foundation Report
G2.02A.20.1040	S2.03.A - QC / CJV / Interdiscipline	5	5	11-Jul-18	17-Jul-18	127	;I. \$2.03,A -:QC / CJV:/ Interdiscipline
G2.02A.20.1050	S2.03.A - Finalize Draft Foundation Report	5	5	18-Jul-18	24-Jul-18	127	II. S2.03.A - Finalize Draft Foundation Report
■ G2.02A.20.1060	S2.03.A - Submit Draft Foundation Report to CJV	0	0		24-Jul-18	127	♦ S2.03.A - Submit Draft Foundation Report to C.W
G2.02A.20.1070	S2.03.A - CJV Document Processing	5	5	25-Jul-18	31-Jul-18	127	I S2.03.A- CJV Document Processing
G2.02A.20.1080	S2.03.A - Submit Draft Foundation Report to CDOT	0	0		25-Jan-19	4	◆ S2.03.A - Submit Draft Foundation Report to CDOT
G2.02A.20.1090	S2.03.A - CDOT Review - Draft Fdn. Report	15	15	28-Jan-19	15-Feb-19	4	□ S2.03.A-;CDOT Review; Draft Fdn. Report
G2.02A.20.1100	·	1	10	18-Feb-19	18-Feb-19	<u> </u>	I: S2.03.A - Comment Resolution Meeting (Optional)
	S2.03.A - Comment Resolution Meeting (Optional)					4	
G2.02A.30.1000	S2.03.A - Address CDOT Comments	5	5	19-Feb-19	25-Feb-19	4	I S2.03.A + Address CDOT Comments
G2.02A.30.1010	S2.03.A - Finalize Foundation Report	10	10	26-Feb-19	11-Mar-19	4	S2.03.A - Finalize Foundation Report
■ G2.02A.30.1040	S2.03.A - QC / CJV / Interdiscipline	5	5	12-Mar-19	18-Mar-19	4	II S2.03.A - QC / CJV / In/ter discipline
G2.02A.30.1050	S2.03.A - Submit Final Foundation Report to CJV	0	0		18-Mar-19	4	♦ \$2.03.A - Submit Final Foundation Report to GJV
G2.02A.30.1060	S2.03.A - CJV Document Processing	10	10	19-Mar-19	01-Apr-19	4	S2:03 A- CJV Document Processing
G2.02A.30.1070	S2.03.A - Submit Final Foundation Report to CDOT	0	0		01-Apr-19	4	◆ S2:03.A- Submit Final Foundation Report to CDOT
G2.02A.30.1080	S2.03.A - CDOT Review / Acceptance	10	10	02-Apr-19	15-Apr-19		1 S2.03/A - CDOT Review / Acceptance
	·					4	g 32.03.A - CLO I heview / Acceptance
S2.04.A - E-17-AFK 170 EB		229	229	07-May-18	01-Apr-19	14	
G2.02B.10.1000	S2.04.A - Geotech Fieldwork / Lab Analysis	35	35	07-May-18		90	S2.04.A - Geotech Fieldwork / Lab Anallysis
G2.02B.10.1030	S2.04.A - Field Exploration	10	10	07-May-18	18-May-18	90	II S2.04.A - Field Exploration
■ G2.02B.10.1040	S2.04.A - Lab Testing	20	20	14-May-18	11-Jun-18	90	□ \$2.04;A-;Lab Testing:
G2.02B.10.1050	S2.04.A - Analysis	20	20	29-May-18	25-Jun-18	90	□ S2.04.A - Arialysis
G2.02B.10.1060	S2.04.A - Prepare Geotechnical Tech Memo	5	5	05-Jun-18	11-Jun-18	90	Il \$2.04.A - Prepare G eotechnical Tech Memo
G2.02B.20.1000	S2.04.A - Foundation Report	199	199	19-Jun-18	01-Apr-19	14	S2,04.A- Foundation Report
G2.02B.20.1010	S2.04.A - Prepare Preliminary Draft Foundation Report	15	15	19-Jun-18	10-Jul-18	137	S2.04:A:- Prepare Preliminary Draft Foundation Report
G2.02B.20.1040	, ,	5	5		17-Jul-18	137	II S2.04.A - QC / CJV / Inter discipline
	S2.04.A - QC / CJV / Interdiscipline			11-Jul-18			
G2.02B.20.1050	S2.04.A - Finalize Draft Foundation Report	5	5	18-Jul-18	24-Jul-18	137	I S2.04.A - Finalize Dráft Foundation Report
G2.02B.20.1060	S2.04.A - Submit Draft Foundation Report to CJV	0	0		24-Jul-18	137	👉 S2.04.A - Submit Dráft Foundation Report to CW
G2.02B.20.1070	S2.04.A - CJV Document Processing	5	5	25-Jul-18	31-Jul-18	137	I S2.04.A - CJV Document Processing
G2.02B.20.1080	S2.04.A - Submit Draft Foundation Report to CDOT	0	0		25-Jan-19	14	♦ S2.04.A - Submit Draft Foundation Report to CDOT
G2.02B.20.1090	S2.04.A - CDOT Review - Draft Fdn. Report	15	15	28-Jan-19	15-Feb-19	14	S2.04.A - CDOT Review - Draft Fdh . Report
G2.02B.20.1100	S2.04.A - Comment Resolution Meeting (Optional)	1	1	18-Feb-19	18-Feb-19	14	S2.04.A - Comment Resolution Meeting (Optional)
			-			44	
G2.02B.30.1000	S2.04.A - Address CDOT Comments	5	5	19-Feb-19	25-Feb-19	14	S2.04.A - Address CDOT Comments
G2.02B.30.1010	S2.04.A - Finalize Foundation Report	5	5	26-Feb-19	04-Mar-19	14	\$2:04.A- Finalize Foundation Report
G2.02B.30.1040	S2.04.A - QC / CJV / Interdiscipline	5	5	05-Mar-19	11-Mar-19	14	II S2.04;A-;QC /;CJV;/ Inter discipline
G2.02B.30.1050	S2.04.A - Submit Final Foundation Report to CJV	0	0		11-Mar-19	14	♦ \$2.04.A'- Submit Final Foundation Report to CJV
G2.02B.30.1060	S2.04.A - CJV Document Processing	5	5	12-Mar-19	18-Mar-19	14	II S2.04.A - CJV Document Processing
G2.02B.30.1070	S2.04.A - Submit Final Foundation Report to CDOT	0	0		18-Mar-19	14	♦ S2.04.A - Submit Final Foundation Report to CDOT
G2.02B.30.1080	S2.04.A - CDOT Review / Acceptance	10	10	19-Mar-19	01-Apr-19	14	■ S2:04.A- CDOT Review / Acceptance
	·					9 <u>5</u>	φ ,σ-ν,ιτ, ερεμτινή ,τινομριμίου
	Stapleton over Denver Rock Island RR	158	158	07-May-18		00	CO Of A Castach Fields and Links
G2.03.10.1000	S2.05.A - Geotech Fieldwork / Lab Analysis	35	35	07-May-18		98	S2.05.A - Geotech Fieldwork / Lab Analysis
G2.03.10.1030	S2.05.A - Field Exploration	10	10	07-May-18	18-May-18	98	IB S2.05.A - Field Exploration
G2.03.10.1040	S2.05.A - Lab Testing	20	20	14-May-18	11-Jun-18	98	□ \$2.05;A -Lab Testing
G2.03.10.1050	S2.05.A - Analysis	20	20	29-May-18	25-Jun-18	98	□: S2.05.A - Analysis
G2.03.10.1060	S2.05.A - Prepare Geotechnical Tech Memo	5	5	05-Jun-18	11-Jun-18	98	1 S2.05.A - Prepare G extechnical Tech Memp
G2.03.20.1000	S2.05.A - Foundation Report	128	128	19-Jun-18	19-Dec-18	85	S2.05.A- Foundation Report
	S2.05.A - Prepare Preliminary Draft Foundation Report					137	S2.05.A- Prepare Preliminary Draft Foundation Report
G2.03.20.1010		15	15	19-Jun-18	10-Jul-18	137	
G2.03.20.1040	S2.05.A - QC / CJV / Interdiscipline	5	5	11-Jul-18	17-Jul-18	137	I \$2.05.A - QC / CJV / Inter discipline
G2.03.20.1050	S2.05.A - Finalize Draft Foundation Report	5	5	18-Jul-18	24-Jul-18	137	I. S2.05.A - Finalize Draft Foundation Report ★ S2.05.A - Submit Draft Foundation Report to CV
G2.03.20.1060	S2.05.A - Submit Draft Foundation Report to CJV	0	0	1	24-Jul-18	137	

Actual Level of Effort Actual Work Milestone

Critical Remaining Work

Page 149 of 399 TASK filter: All Activities





	Activity Name	Orgi Bui	Rem Dur	Start	Finish	Total Float 201	7 2018 2019 2020 2021 2022 2023
■ G2.03.20.1070	S2.05.A - CJV Document Processing	5	5	25-Jul-18	31-Jul-18	137	S2.05.A+ CJV Document Processing
G2.03.20.1080	S2.05.A - Submit Draft Foundation Report to CDOT	0	0		12-Oct-18	85	♦ \$2.05.A - Submit Draft Foundation Report to CDOT:
G2.03.20.1090	S2.05.A - CDOT Review - Draft Fdn. Report	15	15	15-Oct-18	02-Nov-18	85	☐ S2:05.A- CDOT Review - Draft Fdn. Report
G2.03.20.1100	S2.05.A - Comment Resolution Meeting (Optional)	1	1	05-Nov-18	05-Nov-18	85	I S2:05:A- Comment Resolution Meeting (Optional)
G2.03.30.1000	S2.05.A - Address CDOT Comments	5	5	06-Nov-18	12-Nov-18	85	II \$2.05.A - Address CDOT Comments
G2.03.30.1010	S2.05.A - Finalize Foundation Report	5	5	13-Nov-18	19-Nov-18	85	II S2.05.A - Finalize Foundation Report
G2.03.30.1040	S2.05.A - QC / CJV / Interdiscipline	5	5	20-Nov-18	28-Nov-18	85	It S2:05.A+ QC / CJV / Interdiscipline:
G2.03.30.1050	S2.05.A - Submit Final Foundation Report to CJV	0	0	20 1101 10	28-Nov-18	85	♦ S2.05.A- Submit Final Foundation Report to CJM
G2.03.30.1060	S2.05.A - CJV Document Processing	5	5	29-Nov-18	05-Dec-18	85	I S2:05:A- CUV Document Processing
G2.03.30.1000		0	0	23-1100-10	05-Dec-18	85	♦ S2:05:A- Submit; Final Foundation Report to CDOT
	S2.05.A - Submit Final Foundation Report to CDOT	-		00 Dec 10			
G2.03.30.1080	S2.05.A - CDOT Review / Acceptance	10	10	06-Dec-18	19-Dec-18	85	II Sz. O.A. COO (neview/ Acceptance
	/B over Denver Rock Island RR	214	214	07-May-18	11-Mar-19	29	
G2.04A.10.1000	S2.06.A - Geotech Fieldwork / Lab Analysis	35	35	07-May-18	25-Jun-18	93	S2.06.A - Geotech Fieldwork / Lab Ahallysis
G2.04A.10.1030	S2.06.A - Field Exploration	10	10	07-May-18	18-May-18	93	ID \$2.06.A - Field Exploration
G2.04A.10.1040	S2.06.A - Lab Testing	20	20	14-May-18	11-Jun-18	93	.□ \$2.06;A-:Lab Testing
G2.04A.10.1050	S2.06.A - Analysis	20	20	29-May-18	25-Jun-18	93	☐: S2.06.A - Analysis
G2.04A.10.1060	S2.06.A - Prepare Geotechnical Tech Memo	5	5	05-Jun-18	11-Jun-18	93	1] \$2.06.A - Prepare G eotechnical Tech Memo
G2.04A.20.1000	S2.06.A - Foundation Report	184	184	19-Jun-18	11-Mar-19	29	\$2.06,A'-Foundation Report
G2.04A.20.1010	S2.06.A - Prepare Preliminary Draft Foundation Report	15	15	19-Jun-18	10-Jul-18	137	🔲 S2.06;A- Prepare Preliminary Draft Fo undation Report
G2.04A.20.1040	S2.06.A - QC / CJV / Interdiscipline	5	5	11-Jul-18	17-Jul-18	137	ILS2.06,A-QC/CJV:/Interdisapline
G2.04A.20.1050	S2.06.A - Finalize Draft Foundation Report	5	5	18-Jul-18	24-Jul-18	137	I S2.06.A. Finalize Draft Foundation Report
G2.04A.20.1060	S2.06.A - Submit Draft Foundation Report to CJV	0	0	10 00: 10	24-Jul-18	137	♦ S2.06.A Submit Draft Folundation Report to CJV
G2.04A.20.1070	S2.06.A - CJV Document Processing	5	5	25-Jul-18	31-Jul-18	137	S2:06.A CJW Document Processing
G2.04A.20.1080	S2.06.A - Submit Draft Foundation Report to CDOT	0	0	25 001 10	04-Jan-19	29	◆ S2.06,A - Submit Draft Foundation Report to CDOT
	·	-		07 lon 10			
G2.04A.20.1090	S2.06.A - CDOT Review - Draft Fdn. Report	15	15	07-Jan-19	25-Jan-19	29	☐ S2.06.A - CDOT Réview - Draft Foin, Report
G2.04A.20.1100	S2.06.A - Comment Resolution Meeting (Optional)	1 -	1	28-Jan-19	28-Jan-19	29	t S2:06.A+ Comment Resolution Meeting (Optional)
G2.04A.30.1000	S2.06.A - Address CDOT Comments	5	5	29-Jan-19	04-Feb-19	29	II S2:06:A- Address CDOT Comments
G2.04A.30.1010	S2.06.A - Finalize Foundation Report	5	5	05-Feb-19	11-Feb-19	29	1 S2.06.A - Finalize Foundation Report
G2.04A.30.1040	S2.06.A - QC / CJV / Interdiscipline	5	5	12-Feb-19	18-Feb-19	29	II S2.06.A - QC / CJV / Interdiscip Ine
G2.04A.30.1050	S2.06.A - Submit Final Foundation Report to CJV	0	0		18-Feb-19	29	♦ S2.06.A - Şubmit Final Foundation Report to G.W
G2.04A.30.1060	S2.06.A - CJV Document Processing	5	5	19-Feb-19	25-Feb-19	29	IL S2:06.A+ CJV Document Processing
G2.04A.30.1070	S2.06.A - Submit Final Foundation Report to CDOT	0	0		25-Feb-19	29	♦ S2.06.A + Submit Final Foundation Report to CDOT
G2.04A.30.1080	S2.06.A - CDOT Review / Acceptance	10	10	26-Feb-19	11-Mar-19	29	□ \$2.06;A-CDOT: Review / Addeptance
S2.02.A - E-17-AFI 170 EB	over Holly Street	186	186	09-Jul-18	01-Apr-19	14	
G2.01B.10.1000	S2.02.A - Geotech Fieldwork / Lab Analysis	35	35	09-Jul-18	24-Aug-18	47	S2.02.A - Geotech Fieldwork / Lab Analysis
G2.01B.10.1030	S2.02.A - Field Exploration	10	10	09-Jul-18	20-Jul-18	47	II S2.02.A - Field Exploration:
G2.01B.10.1040	S2.02.A - Lab Testing	20	20	16-Jul-18	10-Aug-18	47	□ \$2.02.A-:Lab Testing
G2.01B.10.1050	S2.02.A - Analysis	20	20	30-Jul-18	24-Aug-18	47	□ S2.02.A+ Arialysis
G2.01B.10.1060	S2.02.A - Prepare Geotechnical Tech Memo	5	5	06-Aug-18	10-Aug-18	47	I \$2.02.A - Prepare Geotechnical Tech Memo
	•						
G2.01B.20.1000	S2.02.A - Foundation Report	156	156		01-Apr-19	14	S2:02-A- Foundation Report
G2.01B.20.1010	S2.02.A - Prepare Preliminary Draft Foundation Report	15	15	20-Aug-18	10-Sep-18	94	□ \$2.02.A - Preplare Preliminary Draft Foundation Report
G2.01B.20.1040	S2.02.A - QC / CJV / Interdiscipline	5	5	11-Sep-18	17-Sep-18	94	: II: S2.02.A - QC / CJV:/:Interdiscipline
G2.01B.20.1050	S2.02.A - Finalize Draft Foundation Report	5	5	18-Sep-18	24-Sep-18	94	S2.02.A+ Finalize: Draft Foundation Report
G2.01B.20.1060	S2.02.A - Submit Draft Foundation Report to CJV	0	0		24-Sep-18	94	♦ \$2.02.A÷\$ubmit Draft Foundation Report to CJV
■ G2.01B.20.1070	S2.02.A - CJV Document Processing	5	5	25-Sep-18	01-Oct-18	94	I S2.02.A- CJV Document Processing
G2.01B.20.1080	S2.02.A - Submit Draft Foundation Report to CDOT	0	0		25-Jan-19	14	◆ S2.02.A÷ Submit Draft:Foundation Report to CDOT
G2.01B.20.1090	S2.02.A - CDOT Review - Draft Fdn. Report	15	15	28-Jan-19	15-Feb-19	14	☐: S2.02.A - CDOT Review - Draft:Fdn.:Report
G2.01B.20.1100	S2.02.A - Comment Resolution Meeting (Optional)	1	1	18-Feb-19	18-Feb-19	14	II S2.02.A - Comment Resolution Meeting (Optional)
G2.01B.30.1000	S2.02.A - Address CDOT Comments	5	5	19-Feb-19	25-Feb-19	14	S2.02.A+ Address CDOT Comments
G2.01B.30.1010	S2.02.A - Finalize Foundation Report	5	5	26-Feb-19	04-Mar-19	14	🐧 S2:02:A- Finalize Foundation Report
G2.01B.30.1040	S2.02.A - QC / CJV / Interdiscipline	5	5	05-Mar-19	11-Mar-19	14	1 \$2.02;A-;QC /;CJV / Interdiscipline
G2.01B.30.1050	S2.02.A- Submit Final Foundation Report to CJV	0	0	05-Mai-15	11-Mar-19	14	
	·	-		10 May 10			
G2.01B.30.1060	S2.02.A - CJV Document Processing	5	5	12-Mar-19	18-Mar-19	14	II S2.02.A - CJV Document Processing
G2.01B.30.1070	S2.02.A - Submit Final Foundation Report to CDOT	0	0		18-Mar-19	14	♦ S2.02.A - Şubɨnɨt Fin al Fo unda tiön Report to CDOT
G2.01B.30.1080	S2.02.A - CDOT Review / Acceptance	10	10	19-Mar-19	01-Apr-19	14	□ S2;02:A- CDOT Review / Acceptance
📥 Walls		192	192	03-Nov-17	07-Aug-18	178	
W2.01 - Eastbound I-70 to		133	133	03-Nov-17	14-May-18	237	
G2.10A.10.1000	W2.01 - Geotech Fieldwork / Lab Analysis	45	45	03-Nov-17	10-Jan-18	228	W2.01 + Géotech Fieldwork / Lab Ahallysis
G2.10A.10.1010	W2.01 - Encroachment Permit	10	10	03-Nov-17	16-Nov-17	228	1 W2:01 - Encroachment Permit
G2.10A.10.1020	W2.01 - Utility Clearance	10	10	03-Nov-17	16-Nov-17	228	II W2.01 - Utility Clearance
	W2.01 - Field Exploration	10	10	17-Nov-17	04-Dec-17	228	□ W2.01 - Field Exploration
G2.10A.10.1030							

Actual Work

Milestone

Page 150 of 399 TASK filter: All Activities







APPENDIX C

Part 1 of DRAFT PROPOSAL SCHEDULE



G2.10A.10.1040 G2.10A.10.1050 G2.10A.10.1060 G2.10A.20.1000 G2.10A.20.1010 G2.10A.20.1050 G2.10A.20.1050 G2.10A.20.1060 G2.10A.20.1060 G2.10A.20.1080 G2.10A.20.1090 G2.10A.20.1000 G2.10A.30.1000 G2.10A.30.1010 G2.10A.30.1050 G2.10A.30.1050 G2.10A.30.1050 G2.10A.30.1050 G2.10A.30.1050 G2.10A.30.1050 G2.10A.30.1050 G2.10A.30.1050 G2.10A.30.1050 G2.10A.30.1050 G2.10A.30.1050 G2.10B.10.1000 G2.10B.10.1000 G2.10B.10.1010 G2.10B.10.1050 G2.10B.10.1050 G2.10B.10.1050 G2.10B.10.1050 G2.10B.10.1050 G2.10B.10.1050 G2.10B.20.1000 G2.10B.20.1000 G2.10B.20.1010	W2.01 - Lab Testing W2.01 - Analysis W2.01 - Prepare Geotechnical Tech Memo W2.01 - Foundation Report W2.01 - Prepare Preliminary Draft Foundation Report W2.01 - QC / CJV / Interdiscipline W2.01 - Finalize Draft Foundation Report W2.01 - Submit Draft Foundation Report to CJV W2.01 - CJV Document Processing W2.01 - Submit Draft Foundation Report to CDOT W2.01 - Submit Draft Foundation Report to CDOT W2.01 - CDOT Review - Draft Fdn. Report W2.01 - Comment Resolution Meeting (Optional) W2.01 - Address CDOT Comments W2.01 - Finalize Foundation Report W2.01 - QC / CJV / Interdiscipline W2.01 - Submit Final Foundation Report to CJV W2.01 - CJV Document Processing W2.01 - Submit Final Foundation Report to CDOT W2.01 - CDOT Review / Acceptance	20 20 5 93 15 5 0 5 0 15 1 1 5 5 0 5 0 5 0 5 0 5 0	20 20 5 93 15 5 0 5 0 15 1 5	28-Nov-17 12-Dec-17 19-Dec-17 04-Jan-18 04-Jan-18 25-Jan-18 01-Feb-18 08-Feb-18 12-Mar-18 02-Apr-18 03-Apr-18	26-Dec-17 10-Jan-18 26-Dec-17 14-May-18 24-Jan-18 31-Jan-18 07-Feb-18 07-Feb-18 14-Feb-18 09-Mar-18 30-Mar-18 02-Apr-18	228 228 228 228 237 241 241 241 241 241 224 237	17
G2.10A.10.1050 G2.10A.20.1000 G2.10A.20.1010 G2.10A.20.1010 G2.10A.20.1050 G2.10A.20.1060 G2.10A.20.1060 G2.10A.20.1080 G2.10A.20.1090 G2.10A.20.1000 G2.10A.30.1000 G2.10A.30.1010 G2.10A.30.1050 G2.10A.30.1050 G2.10A.30.1060 G2.10A.30.1080 G2.10A.30.1090 G2.10A.30.1090 G2.10A.30.1050 G2.10A.30.1050 G2.10A.30.1050 G2.10A.30.1080 G2.10A.30.1080 G2.10B.10.1000 G2.10B.10.1000 G2.10B.10.1010 G2.10B.10.1010 G2.10B.10.1050 G2.10B.10.1050 G2.10B.10.1050 G2.10B.10.1050 G2.10B.10.1060 G2.10B.10.1060 G2.10B.10.1060 G2.10B.10.1060 G2.10B.20.1000 G2.10B.20.1010	W2.01 - Analysis W2.01 - Prepare Geotechnical Tech Memo W2.01 - Foundation Report W2.01 - Prepare Preliminary Draft Foundation Report W2.01 - QC / CJV / Interdiscipline W2.01 - Finalize Draft Foundation Report to CJV W2.01 - Submit Draft Foundation Report to CJV W2.01 - CJV Document Processing W2.01 - Submit Draft Foundation Report to CDOT W2.01 - CDOT Review - Draft Fdn. Report W2.01 - Comment Resolution Meeting (Optional) W2.01 - Address CDOT Comments W2.01 - Finalize Foundation Report W2.01 - GC / CJV / Interdiscipline W2.01 - Submit Final Foundation Report to CJV W2.01 - CJV Document Processing W2.01 - Submit Final Foundation Report to CDOT W2.01 - Submit Final Foundation Report to CDOT	20 5 93 15 5 5 0 5 0 15 1 5 0 0 5 0 15 5 0 0 5 0 0 15 5 0 0 15 0 0 15 0 0 0 15 0 0 0 0 0 0 0 0 0 0 0 0 0	20 5 93 15 5 0 5 0 15 1 5 5 5	12-Dec-17 19-Dec-17 04-Jan-18 04-Jan-18 25-Jan-18 01-Feb-18 08-Feb-18 12-Mar-18 02-Apr-18 03-Apr-18	10-Jan-18 26-Dec-17 14-May-18 24-Jan-18 31-Jan-18 07-Feb-18 07-Feb-18 14-Feb-18 09-Mar-18 30-Mar-18 02-Apr-18	228 228 228 237 241 241 241 241 241 241 224	□ W2.01 - Lab Testing □ W2.01 - Analysis □ W2.01 - Prepare Geotechnical Tech Me mo □ W2.01 - Prepare Geotechnical Tech Me mo □ W2.01 - Foundation Report □ W2.01 - Prepare Preliminary Draft Foundation Report □ W2.01 - QC /CJV / Interdiscipline □ W2.01 - Submit Draft Foundation Report
G2.10A.10.1050 G2.10A.20.1000 G2.10A.20.1010 G2.10A.20.1040 G2.10A.20.1050 G2.10A.20.1060 G2.10A.20.1070 G2.10A.20.1080 G2.10A.20.1090 G2.10A.20.1000 G2.10A.30.1000 G2.10A.30.1010 G2.10A.30.1050 G2.10A.30.1050 G2.10A.30.1050 G2.10A.30.1060 G2.10A.30.1080 G2.10A.30.1090 G2.10A.30.1090 G2.10A.30.1050 G2.10A.30.1050 G2.10A.30.1050 G2.10A.30.1050 G2.10A.30.1080 G2.10B.10.1000 G2.10B.10.1000 G2.10B.10.1010 G2.10B.10.1010 G2.10B.10.1050 G2.10B.10.1050 G2.10B.10.1050 G2.10B.10.1050 G2.10B.10.1060 G2.10B.10.1060 G2.10B.10.1060 G2.10B.20.1000 G2.10B.20.1010	W2.01 - Analysis W2.01 - Prepare Geotechnical Tech Memo W2.01 - Foundation Report W2.01 - Prepare Preliminary Draft Foundation Report W2.01 - QC / CJV / Interdiscipline W2.01 - Finalize Draft Foundation Report to CJV W2.01 - Submit Draft Foundation Report to CJV W2.01 - CJV Document Processing W2.01 - Submit Draft Foundation Report to CDOT W2.01 - CDOT Review - Draft Fdn. Report W2.01 - Comment Resolution Meeting (Optional) W2.01 - Address CDOT Comments W2.01 - Finalize Foundation Report W2.01 - GC / CJV / Interdiscipline W2.01 - Submit Final Foundation Report to CJV W2.01 - CJV Document Processing W2.01 - Submit Final Foundation Report to CDOT W2.01 - Submit Final Foundation Report to CDOT	20 5 93 15 5 5 0 5 0 15 1 5 0 0 5 0 15 5 0 0 5 0 0 15 5 0 0 15 0 0 15 0 0 0 15 0 0 0 0 0 0 0 0 0 0 0 0 0	20 5 93 15 5 0 5 0 15 1 5 5 5	12-Dec-17 19-Dec-17 04-Jan-18 04-Jan-18 25-Jan-18 01-Feb-18 08-Feb-18 12-Mar-18 02-Apr-18 03-Apr-18	10-Jan-18 26-Dec-17 14-May-18 24-Jan-18 31-Jan-18 07-Feb-18 07-Feb-18 14-Feb-18 09-Mar-18 30-Mar-18 02-Apr-18	228 228 237 241 241 241 241 241 241 224	□ W2.01 - Aralysis □ W2.01 - Prepare Geotechnical Tech Memo □ W2.01 - Foundation Report □ W2.01 - Prepare Preliminary Draft Foundation Report □ W2.01 - QC /CJV / Interdiscipline □ W2.01 - Submit Draft Foundation Report
G2.10A.10.1060 G2.10A.20.1000 G2.10A.20.1010 G2.10A.20.1050 G2.10A.20.1050 G2.10A.20.1060 G2.10A.20.1080 G2.10A.20.1090 G2.10A.30.1000 G2.10A.30.1010 G2.10A.30.1050 G2.10A.30.1050 G2.10A.30.1050 G2.10A.30.1050 G2.10A.30.1050 G2.10A.30.1050 G2.10A.30.1050 G2.10A.30.1050 G2.10A.30.1050 G2.10A.30.1050 G2.10A.30.1050 G2.10A.30.1050 G2.10A.30.1050 G2.10A.30.1050 G2.10A.30.1050 G3.10A.30.1050 G3.10A.30.1050 G3.10B.10.1000 G3.10B.10.1000 G3.10B.10.1000 G3.10B.10.1000 G3.10B.10.1050 G3.10B.10.1050 G3.10B.10.1060 G3.10B.20.1000 G3.10B.20.1000 G3.10B.20.1010	W2.01 - Prepare Geotechnical Tech Memo W2.01 - Foundation Report W2.01 - Prepare Preliminary Draft Foundation Report W2.01 - QC / CJV / Interdiscipline W2.01 - Finalize Draft Foundation Report to CJV W2.01 - Submit Draft Foundation Report to CJV W2.01 - CJV Document Processing W2.01 - Submit Draft Foundation Report to CDOT W2.01 - CDOT Review - Draft Fdn. Report W2.01 - Comment Resolution Meeting (Optional) W2.01 - Address CDOT Comments W2.01 - Finalize Foundation Report W2.01 - QC / CJV / Interdiscipline W2.01 - Submit Final Foundation Report to CJV W2.01 - CJV Document Processing W2.01 - Submit Final Foundation Report to CDOT	5 93 15 5 5 0 5 0 15 1 5 5 0	5 93 15 5 5 0 5 0 15 1 5 5	19-Dec-17 04-Jan-18 04-Jan-18 25-Jan-18 01-Feb-18 08-Feb-18 12-Mar-18 02-Apr-18 03-Apr-18	26-Dec-17 14-May-18 24-Jan-18 31-Jan-18 07-Feb-18 07-Feb-18 14-Feb-18 09-Mar-18 30-Mar-18 02-Apr-18	228 237 241 241 241 241 241 241 224	II W2.01 - Prepare Geotechnical Tech Memo W2.01 - Foundation Report W2.01 - Prepare Preliminary Draft Foundation Report I W2.01 - Prepare Preliminary Draft Foundation Report I W2.01 - Finalize Draft Foundation Report • W2.01 - Submit Draft Foundation Report to CJV
G2.10A.20.1000 G2.10A.20.1010 G2.10A.20.1040 G2.10A.20.1050 G2.10A.20.1060 G2.10A.20.1080 G2.10A.20.1090 G2.10A.30.1000 G2.10A.30.1000 G2.10A.30.1040 G2.10A.30.1050 G2.10A.30.1050 G2.10A.30.1060 G2.10A.30.1060 G2.10A.30.1080 G2.10A.30.1080 G2.10A.30.1080 G2.10A.30.1080 G3.10A.30.1080 G3.10B.10.1000 G3.10B.10.1000 G3.10B.10.1000 G3.10B.10.1000 G3.10B.10.1000 G3.10B.10.1000 G3.10B.10.1000 G3.10B.10.1000 G3.10B.10.1000 G3.10B.10.1000 G3.10B.10.1000 G3.10B.10.1000 G3.10B.10.1000 G3.10B.10.1000 G3.10B.10.1000 G3.10B.10.1000 G3.10B.10.1000 G3.10B.20.1000 G3.10B.20.1000 G3.10B.20.1000 G3.10B.20.1010	W2.01 - Foundation Report W2.01 - Prepare Preliminary Draft Foundation Report W2.01 - QC / CJV / Interdiscipline W2.01 - Finalize Draft Foundation Report W2.01 - Submit Draft Foundation Report to CJV W2.01 - CJV Document Processing W2.01 - Submit Draft Foundation Report to CDOT W2.01 - CDOT Review - Draft Fdn. Report W2.01 - Comment Resolution Meeting (Optional) W2.01 - Address CDOT Comments W2.01 - Finalize Foundation Report W2.01 - QC / CJV / Interdiscipline W2.01 - Submit Final Foundation Report to CJV W2.01 - CJV Document Processing W2.01 - Submit Final Foundation Report to CDOT W2.01 - CDOT Review / Acceptance	93 15 5 5 0 5 0 15 1 1 5 5	93 15 5 0 5 0 15 1 5 5	04-Jan-18 04-Jan-18 25-Jan-18 01-Feb-18 08-Feb-18 12-Mar-18 02-Apr-18 03-Apr-18	14-May-18 24-Jan-18 31-Jan-18 07-Feb-18 07-Feb-18 14-Feb-18 09-Mar-18 30-Mar-18 02-Apr-18	237 241 241 241 241 241 241 224	W2.01 - Foundation Report □: W2.01 - Prepare Preliminary Draft Foundation Report □: W2.01 - QC / CJV / Interdiscipline 1: W2.01 - Finalize Draft Foundation Report ◆: W2.01 - Submit: Draft Foundation Report to CJV
G2.10A.20.1010 G2.10A.20.1040 G2.10A.20.1050 G2.10A.20.1060 G2.10A.20.1080 G2.10A.20.1090 G2.10A.20.1100 G2.10A.30.1000 G2.10A.30.1010 G2.10A.30.1050 G2.10A.30.1050 G2.10A.30.1050 G2.10A.30.1050 G2.10A.30.1050 G2.10A.30.1080 G2.10A.30.1080 G2.10A.30.1080 G2.10B.10.1000 G2.10B.10.1000 G2.10B.10.1000 G2.10B.10.1000 G2.10B.10.1050 G2.10B.10.1050 G2.10B.10.1050 G2.10B.10.1050 G2.10B.10.1050 G2.10B.10.1050 G2.10B.10.1050 G2.10B.10.1050 G2.10B.10.1060 G2.10B.20.1000 G2.10B.20.1010	W2.01 - Prepare Preliminary Draft Foundation Report W2.01 - QC / CJV / Interdiscipline W2.01 - Finalize Draft Foundation Report W2.01 - Submit Draft Foundation Report to CJV W2.01 - CJV Document Processing W2.01 - Submit Draft Foundation Report to CDOT W2.01 - CDOT Review - Draft Fdn. Report W2.01 - COMMENT Resolution Meeting (Optional) W2.01 - Address CDOT Comments W2.01 - Finalize Foundation Report W2.01 - GC / CJV / Interdiscipline W2.01 - Submit Final Foundation Report to CJV W2.01 - CJV Document Processing W2.01 - Submit Final Foundation Report to CDOT W2.01 - CDOT Review / Acceptance	15 5 0 5 0 15 1 5 5 0 5 5	15 5 0 5 0 15 1 5 5	04-Jan-18 25-Jan-18 01-Feb-18 08-Feb-18 12-Mar-18 02-Apr-18 03-Apr-18	24-Jan-18 31-Jan-18 07-Feb-18 07-Feb-18 14-Feb-18 09-Mar-18 30-Mar-18 02-Apr-18	241 241 241 241 241 241 224	☐: W2.01 - Prepare Preliminary Draft Foundation Report I : W2.01 - QC /: CJV / Interdiscipline I : W2.01 - Finalize Draft Foundation:Report ◆: W2.01 - Submit: Draft Foundation:Report to CJV
G2.10A.20.1040 G2.10A.20.1050 G2.10A.20.1060 G2.10A.20.1070 G2.10A.20.1080 G2.10A.20.1100 G2.10A.30.1000 G2.10A.30.1010 G2.10A.30.1040 G2.10A.30.1050 G2.10A.30.1070 G2.10A.30.1070 G2.10A.30.1070 G2.10A.30.1080 G2.10A.30.1080 G2.10B.10.1000 G2.10B.10.1000 G2.10B.10.1000 G2.10B.10.1000 G2.10B.10.1050 G2.10B.10.1050 G2.10B.10.1050 G2.10B.10.1050 G2.10B.10.1050 G2.10B.10.1050 G2.10B.10.1050 G2.10B.10.1050 G2.10B.10.1050 G2.10B.10.1050 G2.10B.10.1060 G2.10B.20.1000 G2.10B.20.1010	W2.01 - QC / CJV / Interdiscipline W2.01 - Finalize Draft Foundation Report W2.01 - Submit Draft Foundation Report to CJV W2.01 - CJV Document Processing W2.01 - Submit Draft Foundation Report to CDOT W2.01 - CDOT Review - Draft Fdn. Report W2.01 - Comment Resolution Meeting (Optional) W2.01 - Address CDOT Comments W2.01 - Finalize Foundation Report W2.01 - QC / CJV / Interdiscipline W2.01 - Submit Final Foundation Report to CJV W2.01 - CJV Document Processing W2.01 - Submit Final Foundation Report to CDOT W2.01 - CDOT Review / Acceptance	5 5 0 5 0 15 1 5 5 5 0	5 0 5 0 15 1 5 5 5	25-Jan-18 01-Feb-18 08-Feb-18 12-Mar-18 02-Apr-18 03-Apr-18	31-Jan-18 07-Feb-18 07-Feb-18 14-Feb-18 09-Mar-18 30-Mar-18 02-Apr-18	241 241 241 241 224	W2.01;-QC /:CJV / Interdiscipline 1 W2.01 - Finalize Draft Foundation:Report ♦ W2.01 - Submit Draft Foundation:Report to CJV
G2.10A.20.1050 G2.10A.20.1060 G2.10A.20.1070 G2.10A.20.1080 G2.10A.20.1100 G2.10A.30.1000 G2.10A.30.1010 G2.10A.30.1050 G2.10A.30.1050 G2.10A.30.1070 G2.10A.30.1080 W2.02 - Eastbound I-70 to Hol G2.10B.10.1000 G2.10B.10.1000 G2.10B.10.1000 G2.10B.10.1050 G2.10B.10.1050 G2.10B.10.1050 G2.10B.10.1050 G2.10B.10.1050 G2.10B.10.1050 G2.10B.10.1050 G2.10B.10.1050 G2.10B.10.1050 G2.10B.10.1060 G2.10B.20.1000 G2.10B.20.1010	W2.01 - Finalize Draft Foundation Report W2.01 - Submit Draft Foundation Report to CJV W2.01 - CJV Document Processing W2.01 - Submit Draft Foundation Report to CDOT W2.01 - CDOT Review - Draft Fdn. Report W2.01 - Comment Resolution Meeting (Optional) W2.01 - Address CDOT Comments W2.01 - Finalize Foundation Report W2.01 - QC / CJV / Interdiscipline W2.01 - Submit Final Foundation Report to CJV W2.01 - CJV Document Processing W2.01 - Submit Final Foundation Report to CDOT W2.01 - CDOT Review / Acceptance	5 0 5 0 15 1 5 5 5 0	5 0 5 0 15 1 5 5 5	01-Feb-18 08-Feb-18 12-Mar-18 02-Apr-18 03-Apr-18	07-Feb-18 07-Feb-18 14-Feb-18 09-Mar-18 30-Mar-18 02-Apr-18	241 241 241 224	1 W2.01 - Finalize Draft Foundation Report ♦ W2.01 - Submit Draft Foundation Report to CJV
G2.10A.20.1060 G2.10A.20.1070 G2.10A.20.1080 G2.10A.20.1090 G2.10A.30.1000 G2.10A.30.1010 G2.10A.30.1040 G2.10A.30.1050 G2.10A.30.1060 G2.10A.30.1080 G2.10A.30.1080 G2.10B.10.1000 G2.10B.10.1000 G2.10B.10.1000 G2.10B.10.1020 G2.10B.10.1030 G2.10B.10.1040 G2.10B.10.1050 G2.10B.10.1050 G2.10B.10.1050 G2.10B.10.1050 G2.10B.10.1050 G2.10B.10.1050 G2.10B.10.1060 G2.10B.20.1000 G2.10B.20.1010	W2.01 - Submit Draft Foundation Report to CJV W2.01 - CJV Document Processing W2.01 - Submit Draft Foundation Report to CDOT W2.01 - CDOT Review - Draft Fdn. Report W2.01 - Comment Resolution Meeting (Optional) W2.01 - Address CDOT Comments W2.01 - Finalize Foundation Report W2.01 - QC / CJV / Interdiscipline W2.01 - Submit Final Foundation Report to CJV W2.01 - CJV Document Processing W2.01 - Submit Final Foundation Report to CDOT W2.01 - CDOT Review / Acceptance	0 5 0 15 1 5 5 5 0	0 5 0 15 1 5 5	08-Feb-18 12-Mar-18 02-Apr-18 03-Apr-18	07-Feb-18 14-Feb-18 09-Mar-18 30-Mar-18 02-Apr-18	241 241 224	♦ W2.01 - Submit :Draft Foundation:Report to CJV
G2.10A.20.1070 G2.10A.20.1080 G2.10A.20.1090 G2.10A.30.1000 G2.10A.30.1010 G2.10A.30.1010 G2.10A.30.1050 G2.10A.30.1050 G2.10A.30.1080 G2.10A.30.1080 W2.02 - Eastbound I-70 to Hol G2.10B.10.1000 G2.10B.10.1010 G2.10B.10.1020 G2.10B.10.1030 G2.10B.10.1040 G2.10B.10.1050 G2.10B.10.1050 G2.10B.10.1050 G2.10B.10.1050 G2.10B.10.1060 G2.10B.20.1000 G2.10B.20.1010	W2.01 - CJV Document Processing W2.01 - Submit Draft Foundation Report to CDOT W2.01 - CDOT Review - Draft Fdn. Report W2.01 - Comment Resolution Meeting (Optional) W2.01 - Address CDOT Comments W2.01 - Finalize Foundation Report W2.01 - QC / CJV / Interdiscipline W2.01 - Submit Final Foundation Report to CJV W2.01 - CJV Document Processing W2.01 - Submit Final Foundation Report to CDOT W2.01 - CDOT Review / Acceptance	5 0 15 1 5 5 5 0	5 0 15 1 5 5	12-Mar-18 02-Apr-18 03-Apr-18	14-Feb-18 09-Mar-18 30-Mar-18 02-Apr-18	241 224	
G2.10A.20.1080 G2.10A.20.1090 G2.10A.30.1000 G2.10A.30.1010 G2.10A.30.1040 G2.10A.30.1050 G2.10A.30.1050 G2.10A.30.1070 G2.10A.30.1080 W2.02 - Eastbound I-70 to Hol G2.10B.10.1000 G2.10B.10.1020 G2.10B.10.1030 G2.10B.10.1040 G2.10B.10.1050 G2.10B.10.1050 G2.10B.10.1050 G2.10B.10.1060 G2.10B.20.1000 G2.10B.20.1010	W2.01 - Submit Draft Foundation Report to CDOT W2.01 - CDOT Review - Draft Fdn. Report W2.01 - Comment Resolution Meeting (Optional) W2.01 - Address CDOT Comments W2.01 - Finalize Foundation Report W2.01 - QC / CJV / Interdiscipline W2.01 - Submit Final Foundation Report to CJV W2.01 - CJV Document Processing W2.01 - Submit Final Foundation Report to CDOT W2.01 - CDOT Review / Acceptance	0 15 1 5 5 5 0	0 15 1 5 5	12-Mar-18 02-Apr-18 03-Apr-18	09-Mar-18 30-Mar-18 02-Apr-18	224	II. W2.01 - ÇJV. Document Processing
G2.10A.20.1090 G2.10A.20.1100 G2.10A.30.1000 G2.10A.30.1010 G2.10A.30.1040 G2.10A.30.1050 G2.10A.30.1050 G2.10A.30.1070 G2.10A.30.1080 W2.02 - Eastbound I-70 to Hol G2.10B.10.1000 G2.10B.10.1020 G2.10B.10.1030 G2.10B.10.1040 G2.10B.10.1050 G2.10B.10.1050 G2.10B.10.1060 G2.10B.20.1000 G2.10B.20.1010 G2.10B.20.1010	W2.01 - CDOT Review - Draft Fdn. Report W2.01 - Comment Resolution Meeting (Optional) W2.01 - Address CDOT Comments W2.01 - Finalize Foundation Report W2.01 - QC / CJV / Interdiscipline W2.01 - Submit Final Foundation Report to CJV W2.01 - CJV Document Processing W2.01 - Submit Final Foundation Report to CDOT W2.01 - CDOT Review / Acceptance	15 1 5 5 5 0 5	15 1 5 5 5	02-Apr-18 03-Apr-18	30-Mar-18 02-Apr-18		
G2.10A.20.1100 G2.10A.30.1000 G2.10A.30.1010 G2.10A.30.1040 G2.10A.30.1050 G2.10A.30.1050 G2.10A.30.1060 G2.10A.30.1080 W2.02 - Eastbound I-70 to Hol G2.10B.10.1000 G2.10B.10.1010 G2.10B.10.1020 G2.10B.10.1030 G2.10B.10.1040 G2.10B.10.1050 G2.10B.10.1050 G2.10B.20.1000 G2.10B.20.1010 G2.10B.20.1010	W2.01 - Comment Resolution Meeting (Optional) W2.01 - Address CDOT Comments W2.01 - Finalize Foundation Report W2.01 - QC / CJV / Interdiscipline W2.01 - Submit Final Foundation Report to CJV W2.01 - CJV Document Processing W2.01 - Submit Final Foundation Report to CDOT W2.01 - CDOT Review / Acceptance	1 5 5 5 0 5	1 5 5 5	02-Apr-18 03-Apr-18	02-Apr-18	237	♦ W2.01 - Şubmit Draft Foundation Report to ФФФТ
G2.10A.30.1000 G2.10A.30.1010 G2.10A.30.1040 G2.10A.30.1050 G2.10A.30.1060 G2.10A.30.1070 G2.10A.30.1080 W2.02 - Eastbound I-70 to Hol G2.10B.10.1000 G2.10B.10.1000 G2.10B.10.1020 G2.10B.10.1030 G2.10B.10.1040 G2.10B.10.1050 G2.10B.10.1050 G2.10B.20.1000 G2.10B.20.1000 G2.10B.20.1010	W2.01 - Address CDOT Comments W2.01 - Finalize Foundation Report W2.01 - QC / CJV / Interdiscipline W2.01 - Submit Final Foundation Report to CJV W2.01 - CJV Document Processing W2.01 - Submit Final Foundation Report to CDOT W2.01 - CDOT Review / Acceptance	5 5 5 0	5 5 5	03-Apr-18	· · · · · · · · · · · · · · · · · · ·		□ W2.01:-CDOT Review - Draft Fdn. Report:
G2.10A.30.1000 G2.10A.30.1010 G2.10A.30.1040 G2.10A.30.1050 G2.10A.30.1060 G2.10A.30.1070 G2.10A.30.1080 W2.02 - Eastbound I-70 to Hol G2.10B.10.1000 G2.10B.10.1010 G2.10B.10.1020 G2.10B.10.1030 G2.10B.10.1040 G2.10B.10.1050 G2.10B.10.1050 G2.10B.10.1060 G2.10B.20.1000 G2.10B.20.1010 G2.10B.20.1010	W2.01 - Address CDOT Comments W2.01 - Finalize Foundation Report W2.01 - QC / CJV / Interdiscipline W2.01 - Submit Final Foundation Report to CJV W2.01 - CJV Document Processing W2.01 - Submit Final Foundation Report to CDOT W2.01 - CDOT Review / Acceptance	5 5 0 5	5 5	· · · · · · · · · · · · · · · · · · ·	· · · · · · · · · · · · · · · · · · ·	237	I :W2.01:-:Comment:Resolution Meeting (Optional)
G2.10A.30.1010 G2.10A.30.1040 G2.10A.30.1050 G2.10A.30.1060 G2.10A.30.1070 G2.10A.30.1080 W2.02 - Eastbound I-70 to Hol G2.10B.10.1000 G2.10B.10.1010 G2.10B.10.1020 G2.10B.10.1030 G2.10B.10.1040 G2.10B.10.1050 G2.10B.10.1060 G2.10B.20.1000 G2.10B.20.1010	W2.01 - Finalize Foundation Report W2.01 - QC / CJV / Interdiscipline W2.01 - Submit Final Foundation Report to CJV W2.01 - CJV Document Processing W2.01 - Submit Final Foundation Report to CDOT W2.01 - CDOT Review / Acceptance	5 5 0 5	5 5	· · · · · · · · · · · · · · · · · · ·		237	I W2.01 - Address CDOT Comments
G2.10A.30.1040 G2.10A.30.1050 G2.10A.30.1060 G2.10A.30.1070 G2.10A.30.1080 W2.02 - Eastbound I-70 to Hol G2.10B.10.1000 G2.10B.10.1010 G2.10B.10.1020 G2.10B.10.1030 G2.10B.10.1040 G2.10B.10.1050 G2.10B.10.1060 G2.10B.20.1000 G2.10B.20.1010	W2.01 - QC / CJV / Interdiscipline W2.01 - Submit Final Foundation Report to CJV W2.01 - CJV Document Processing W2.01 - Submit Final Foundation Report to CDOT W2.01 - CDOT Review / Acceptance	5 0 5	5	10 / (p) 10	16-Apr-18	237	I W2:01 - Finalize Foundation Report
G2.10A.30.1050 G2.10A.30.1060 G2.10A.30.1070 G2.10A.30.1080 W2.02 - Eastbound I-70 to Hol G2.10B.10.1000 G2.10B.10.1010 G2.10B.10.1020 G2.10B.10.1030 G2.10B.10.1040 G2.10B.10.1050 G2.10B.10.1060 G2.10B.20.1000 G2.10B.20.1010	W2.01 - Submit Final Foundation Report to CJV W2.01 - CJV Document Processing W2.01 - Submit Final Foundation Report to CDOT W2.01 - CDOT Review / Acceptance	0 5		17-Apr-18	23-Apr-18	237	II: W2:01 - QC/ CJV / Interdiscipline
G2.10A.30.1060 G2.10A.30.1070 G2.10A.30.1080 W2.02 - Eastbound I-70 to Hol G2.10B.10.1000 G2.10B.10.1010 G2.10B.10.1020 G2.10B.10.1030 G2.10B.10.1040 G2.10B.10.1050 G2.10B.10.1060 G2.10B.20.1000 G2.10B.20.1010 G2.10B.20.1040	W2.01 - CJV Document Processing W2.01 - Submit Final Foundation Report to CDOT W2.01 - CDOT Review / Acceptance	5		17-Apr-10	· · · · · · · · · · · · · · · · · · ·		
G2.10A.30.1070 G2.10A.30.1080 W2.02 - Eastbound I-70 to Hol G2.10B.10.1000 G2.10B.10.1010 G2.10B.10.1030 G2.10B.10.1040 G2.10B.10.1050 G2.10B.10.1060 G2.10B.20.1000 G2.10B.20.1010 G2.10B.20.1040	W2.01 - Submit Final Foundation Report to CDOT W2.01 - CDOT Review / Acceptance		0		23-Apr-18	237	₩2.01 - Submit Final Foundation Report to CJV
G2.10A.30.1080 W2.02 - Eastbound I-70 to Hole G2.10B.10.1000 G2.10B.10.1010 G2.10B.10.1020 G2.10B.10.1030 G2.10B.10.1040 G2.10B.10.1050 G2.10B.10.1060 G2.10B.20.1000 G2.10B.20.1010 G2.10B.20.1040	W2.01 - CDOT Review / Acceptance	0	5	24-Apr-18	30-Apr-18	237	■ W2.01: -CJV Document:Processing
W2.02 - Eastbound I-70 to Hole G2.10B.10.1000 G2.10B.10.1010 G2.10B.10.1020 G2.10B.10.1030 G2.10B.10.1040 G2.10B.10.1050 G2.10B.10.1060 G2.10B.20.1000 G2.10B.20.1010 G2.10B.20.1040	olly Bridge		0		30-Apr-18	237	♦ W2.01 - Submit Final Foundation Report to CDOT
G2.10B.10.1000 G2.10B.10.1010 G2.10B.10.1020 G2.10B.10.1030 G2.10B.10.1040 G2.10B.10.1050 G2.10B.10.1060 G2.10B.20.1000 G2.10B.20.1010 G2.10B.20.1040		10	10	01-May-18	14-May-18	237	□ W2.01 - CDOT Review //Acceptance
G2.10B.10.1010 G2.10B.10.1020 G2.10B.10.1030 G2.10B.10.1040 G2.10B.10.1050 G2.10B.10.1060 G2.10B.20.1000 G2.10B.20.1010 G2.10B.20.1040	W2.02 - Geotech Fieldwork / Lab Analysis	133	133	03-Nov-17	14-May-18	237	
G2.10B.10.1020 G2.10B.10.1030 G2.10B.10.1040 G2.10B.10.1050 G2.10B.10.1060 G2.10B.20.1000 G2.10B.20.1010 G2.10B.20.1040	-	45	45	03-Nov-17	10-Jan-18	254	W2.02 - Gegtech Fieldwork / Lab Analysis
G2.10B.10.1020 G2.10B.10.1030 G2.10B.10.1040 G2.10B.10.1050 G2.10B.10.1060 G2.10B.20.1000 G2.10B.20.1010 G2.10B.20.1040	W2.02 - Encroachment Permit	10	10	03-Nov-17	16-Nov-17	254	I W2.02 - Encroachment Permit
G2.10B.10.1030 G2.10B.10.1040 G2.10B.10.1050 G2.10B.10.1060 G2.10B.20.1000 G2.10B.20.1010 G2.10B.20.1040	W2.02 - Utility Clearance	10	10	03-Nov-17	16-Nov-17	254	W2:02 - Utility Clearance
G2.10B.10.1040 G2.10B.10.1050 G2.10B.10.1060 G2.10B.20.1000 G2.10B.20.1010 G2.10B.20.1040	W2.02 - Field Exploration	10	10	17-Nov-17	04-Dec-17	254	W2.02 - Field Exploration
G2.10B.10.1050 G2.10B.10.1060 G2.10B.20.1000 G2.10B.20.1010 G2.10B.20.1040	·		20			254	
G2.10B.10.1060 G2.10B.20.1000 G2.10B.20.1010 G2.10B.20.1040	W2.02 - Lab Testing	20		28-Nov-17	26-Dec-17		□ W2.02- Lab Testing
G2.10B.20.1000 G2.10B.20.1010 G2.10B.20.1040	W2.02 - Analysis	20	20	12-Dec-17	10-Jan-18	254	□ W2.02 + Analysis
G2.10B.20.1010 G2.10B.20.1040	W2.02 - Prepare Geotechnical Tech Memo	5	5	19-Dec-17	26-Dec-17	267	II. W2.02: Prepare Geotechnical Tech Memo
G2.10B.20.1040	W2.02 - Foundation Report	93	93	04-Jan-18	14-May-18	237	W2.02 - Foundation Report
	W2.02 - Prepare Preliminary Draft Foundation Report	15	15	04-Jan-18	24-Jan-18	254	🕒 W2.02- Prepare Preliminary Draft Foundation Report
G2.10B.20.1050	W2.02 - QC / CJV / Interdiscipline	5	5	25-Jan-18	31-Jan-18	254	I W2.02 - QC / GJV / Interdiscipline
	W2.02 - Finalize Draft Foundation Report	5	5	01-Feb-18	07-Feb-18	254	1 W2.02 - Finalize Draft Foundation Report
■ G2.10B.20.1060	W2.02 - Submit Draft Foundation Report to CJV	0	0	0110010	07-Feb-18	254	◆ W2.02 - Submit Draft Foundation Report to CJV
	·	5	5	08-Feb-18	14-Feb-18	254	- * *
G2.10B.20.1070	W2.02 - CJV Document Processing		-	00-Feb-10			W2.02 - CJV Document Processing
G2.10B.20.1080	W2.02 - Submit Draft Foundation Report to CDOT	0	0		09-Mar-18	237	♦ W2.02 - Şubmit Draft Foundation Report to CDOT
G2.10B.20.1090	W2.02 - CDOT Review - Draft Fdn. Report	15	15	12-Mar-18	30-Mar-18	237	, □ ; W2.02;-; CDOT; Review - Draft Fdn. Report
G2.10B.20.1100	W2.02 - Comment Resolution Meeting (Optional)	1	1	02-Apr-18	02-Apr-18	237	I :W2.02 - Comment Resolution Meeting (Optional)
G2.10B.30.1000	W2.02 - Address CDOT Comments	5	5	03-Apr-18	09-Apr-18	237	■ W2.02 - Address CDOT Comments
G2.10B.30.1010	W2.02 - Finalize Foundation Report	5	5	10-Apr-18	16-Apr-18	237	II W2:02 - Finalize Foundation Report
G2.10B.30.1040	W2.02 - QC / CJV / Interdiscipline	5	5	17-Apr-18	23-Apr-18	237	II: W2.02:- QC:/ CJV / Interdiscipline
G2.10B.30.1050	W2.02 - Submit Final Foundation Report to CJV	0	0		23-Apr-18	237	♦ W2.02:- Submit Final Foundation Report to CJV
G2.10B.30.1060	W2.02 - CJV Document Processing	5	5	24-Apr-18	30-Apr-18	237	W2.02 - CJV Document Processing
	-	0	0	24-Api-10			
G2.10B.30.1070	W2.02 - Submit Final Foundation Report to CDOT		-	04.1440	30-Apr-18	237	♦ W2.02 - Submit Final Foundation Report to CDOT:
G2.10B.30.1080	W2.02 - CDOT Review / Acceptance	10	10	01-May-18	14-May-18	237	□ : W2:02 + CDOT Review / Acceptance
W2.03 - Westbound I-70 from		133	133	03-Nov-17	14-May-18	237	
G2.10C.10.1000	W2.03 - Geotech Fieldwork / Lab Analysis	45	45	03-Nov-17	10-Jan-18	228	W2:03 + Geotech Fieldwork / Lab Analysis
G2.10C.10.1010	W2.03 - Encroachment Permit	10	10	03-Nov-17	16-Nov-17	228	10: W2:03 - Encroachment Permit
G2.10C.10.1020	W2.03 - Utility Clearance	10	10	03-Nov-17	16-Nov-17	228	1 W2:03 - Utility:Clearance
G2.10C.10.1030	W2.03 - Field Exploration	10	10	17-Nov-17	04-Dec-17	228	□ W2.03 - Field Exploration
G2.10C.10.1040	W2.03 - Lab Testing	20	20	28-Nov-17	26-Dec-17	228	□ W2.03-Lab, Testing
G2.10C.10.1050	W2.03 - Analysis	20	20	12-Dec-17	10-Jan-18	228	□ W2.03 - Analysis
G2.10C.10.1060	W2.03 - Prepare Geotechnical Tech Memo	5	5	19-Dec-17	26-Dec-17	228	II W2.03- Prepare Geotechnical Tech Memo
	·	-					W2.03 + Foundation Report
G2.10C.20.1000	W2.03 - Foundation Report	93	93	04-Jan-18	14-May-18	237	-+
G2.10C.20.1010	W2.03 - Prepare Preliminary Draft Foundation Report	15	15	04-Jan-18	24-Jan-18	241	W2.03:- Prepare Preliminary Draft Foundation Report
G2.10C.20.1040	W2.03 - QC / CJV / Interdiscipline	5	5	25-Jan-18	31-Jan-18	241	I √W2.03''QC /-CJV'/ Interdiscipline
G2.10C.20.1050	W2.03 - Finalize Draft Foundation Report	5	5	01-Feb-18	07-Feb-18	241	1 W2.03 - Finalize Draft Foundation Report
■ G2.10C.20.1060	W2.03 - Submit Draft Foundation Report to CJV	0	0		07-Feb-18	241	→ W2.03 - Submit Draft Foundation Report to CJV
G2.10C.20.1070	W2.03 - CJV Document Processing	5	5	08-Feb-18	14-Feb-18	241	: II: W2.03 + CJV. Document Processing:
G2.10C.20.1080	W2.03 - Submit Draft Foundation Report to CDOT	0	0		09-Mar-18	224	♦ W2.03 - Submit Draft Foundation Report to CDOT
G2.10C.20.1090	W2.03 - CDOT Review - Draft Fdn. Report	15	15	12-Mar-18	30-Mar-18	237	□ W2.03 - CDOT Review - Draft Fdn. Report
	·	13	1				W2.03 - Comment Resolution Meeting (Optional)
G2.10C.20.1100	W2.03 - Comment Resolution Meeting (Optional)	· ·	-	02-Apr-18	02-Apr-18	237	
G2.10C.30.1000	W2.03 - Address CDOT Comments	5	5	03-Apr-18	09-Apr-18	237	II: W2.03 - Address CDOT Camments
Remaining Level of Effort Remaining Level of Effort							
Actual Level of Effort Crit	emaining Work	^F'	JTC	AL 70			& ♥ Central 70

Actual Work

◆ Milestone

Page 151 of 399 TASK filter: All Activities





ty ID	Activity Name	Orgl Dur I	Rem Dur	Start	Finish	Total	7 0000 0000 0000 0000
						Float 2017	7 2018 2019 2020 2021 2022 2023 2024
G2.10C.30.1010	W2.03 - Finalize Foundation Report	5	5	10-Apr-18	16-Apr-18	237	□ W2,03 - Finalize Foundation; Report
G2.10C.30.1040	W2.03 - QC / CJV / Interdiscipline	5		17-Apr-18	23-Apr-18	237	II; W2.03;- QC//CJV / Interdiscipline
G2.10C.30.1050	W2.03 - Submit Final Foundation Report to CJV	0	0		23-Apr-18	237	◆ W2.03:- Submit Final Foundation Report to CJV
G2.10C.30.1060	W2.03 - CJV Document Processing	5	-	24-Apr-18	30-Apr-18	237	W2.03 - CJV Document Processing
	W2.03 - Submit Final Foundation Report to CDOT	0	0	24-Αρί-10	30-Apr-18	237	◆ W2.03 - Submit Final Foundation Report to CDOT
G2.10C.30.1070	·		-	01 May 10	· ·		
G2.10C.30.1080	W2.03 - CDOT Review / Acceptance	10		01-May-18	14-May-18	237	□ W2.03 ÷ CDOT Review / Acceptance
W2.04 - Westbound I-70 Wes		133		03-Nov-17	14-May-18	237	
G2.10D.10.1000	W2.04 - Geotech Fieldwork / Lab Analysis	45		03-Nov-17	10-Jan-18	228	W2.04 - Geotech Fieldwork / Lab Ahallysis
G2.10D.10.1010	W2.04 - Encroachment Permit	10	10	03-Nov-17	16-Nov-17	228	□ W2:04 : Encroachment Permit
G2.10D.10.1020	W2.04 - Utility Clearance	10	10	03-Nov-17	16-Nov-17	228	ն՝ W2;04 - Սփilty Clearance։
G2.10D.10.1030	W2.04 - Field Exploration	10	10	17-Nov-17	04-Dec-17	228	□ W/2.04 - Field Exploration:
G2.10D.10.1040	W2.04 - Lab Testing	20	20	28-Nov-17	26-Dec-17	228	□: W2.04:- Lab Testing
G2.10D.10.1050	W2.04 - Analysis	20	20	12-Dec-17	10-Jan-18	228	□ W2.04 - Analysis
G2.10D.10.1060	W2.04 - Prepare Geotechnical Tech Memo	5	5	19-Dec-17	26-Dec-17	228	II W2.04 - Prepare Geotechnical Tech Memo
G2.10D.20.1000	W2.04 - Foundation Report	93	93	04-Jan-18	14-May-18	237	W2.04 - Foundation Report
G2.10D.20.1010	W2.04 - Prepare Preliminary Draft Foundation Report	15		04-Jan-18	24-Jan-18	241	D: W2.04:- Prepare Preliminary Draft Foundation Report
G2.10D.20.1040	W2.04 - QC / CJV / Interdiscipline	5		25-Jan-18	31-Jan-18	241	I :W2.04 - QC /CJV / Interdiscipline
G2.10D.20.1050	·	5	-	01-Feb-18			W2.04 - Finalize Draft Foundation Report
	W2.04 - Finalize Draft Foundation Report			01-60-19	07-Feb-18	241	
G2.10D.20.1060	W2.04 - Submit Draft Foundation Report to CJV	0	0		07-Feb-18	241	♦ W2.04 - Submit Draft Foundation Report to CJV
G2.10D.20.1070	W2.04 - CJV Document Processing	5		08-Feb-18	14-Feb-18	241	I W2.04 - CJV Document Processing:
G2.10D.20.1080	W2.04 - Submit Draft Foundation Report to CDOT	0	0		09-Mar-18	224	♦ W2.04 - Submit Draft Foundation Report to CDOT
G2.10D.20.1090	W2.04 - CDOT Review - Draft Fdn. Report	15	15	12-Mar-18	30-Mar-18	237	□ W2.04;-CDOT;Review - Draft;Fdn. Repdrt
G2.10D.20.1100	W2.04 - Comment Resolution Meeting (Optional)	1	1	02-Apr-18	02-Apr-18	237	l W2.04 - Comment Resolution Meeting (Optional)
G2.10D.30.1000	W2.04 - Address CDOT Comments	5	5	03-Apr-18	09-Apr-18	237	I W2.b4 - Address CDOT Comments
G2.10D.30.1010	W2.04 - Finalize Foundation Report	5	5	10-Apr-18	16-Apr-18	237	II W2:04 - Finalize Foundation Report
G2.10D.30.1040	W2.04 - QC / CJV / Interdiscipline	5	5	17-Apr-18	23-Apr-18	237	II. W2.04 - QC://CJV / Interdiscipline
G2.10D.30.1050	W2.04 - Submit Final Foundation Report to CJV	0	0		23-Apr-18	237	♦ W2.04:- Submit Final Foundation:Report to CJV
G2.10D.30.1060	W2.04 - CJV Document Processing	5	-	24-Apr-18	30-Apr-18	237	I W2.04 - CJV Document Processing
	W2.04 - Submit Final Foundation Report to CDOT	0	0	24-Api-10	· ·	237	
G2.10D.30.1070	·	-		04.1440	30-Apr-18		
G2.10D.30.1080	W2.04 - CDOT Review / Acceptance	10		01-May-18	14-May-18	237	□ W2.04 - CDOT Review /Acceptance
W2.05- Eastbound I-70 from		148		03-Nov-17	05-Jun-18	222	<u> </u>
G2.11A.10.1000	W2.05 - Geotech Fieldwork / Lab Analysis	45	45	03-Nov-17	10-Jan-18	222	W2.05 + Geatech Fieldwork / Lab Analysis
G2.11A.10.1010	W2.05 - Encroachment Permit	10	10	03-Nov-17	16-Nov-17	222	10 W2:05 - Encroachment Permit
G2.11A.10.1020	W2.05 - Utility Clearance	10	10	03-Nov-17	16-Nov-17	222	10 W2¦05 - Սիilify Clearange
G2.11A.10.1030	W2.05 - Field Exploration	10	10	17-Nov-17	04-Dec-17	222	□ W2.05 - Field Exploration
■ G2.11A.10.1040	W2.05 - Lab Testing	20	20	28-Nov-17	26-Dec-17	222	□: W2.05 - Lab Testing
G2.11A.10.1050	W2.05 - Analysis	20	20	12-Dec-17	10-Jan-18	222	□ W2.05 + Analysis
G2.11A.10.1060	W2.05 - Prepare Geotechnical Tech Memo	5	5	19-Dec-17	26-Dec-17	222	II W2.05 - Prepare Geotechnical Tech Memo
G2.11A.20.1000	W2.05 - Foundation Report	108	108	04-Jan-18	05-Jun-18	222	W2.05 - Foundation Report
G2.11A.20.1010	W2.05 - Prepare Preliminary Draft Foundation Report	15		04-Jan-18	24-Jan-18	252	□ W2.05 - Prepare Preliminary Draft Foundation Report
	W2.05 - QC / CJV / Interdiscipline	5		25-Jan-18	31-Jan-18	252	I :W2.05 - QC /:CJV / Interdiscipline
G2.11A.20.1040	·						י היות אור היות אור אור אור אור אור אור אור אור אור אור
G2.11A.20.1050	W2.05 - Finalize Draft Foundation Report	7		01-Feb-18	09-Feb-18	252	1 W2.05 - Finalize Draft Foundation Report
G2.11A.20.1060	W2.05 - Submit Draft Foundation Report to CJV	0	0		09-Feb-18	252	♦ W2.05 - Submit Draft Foundation Report to CUV
G2.11A.20.1070	W2.05 - CJV Document Processing	5	5	12-Feb-18	16-Feb-18	252	II. W2:05 - CJV Document Processing
G2.11A.20.1080	W2.05 - Submit Draft Foundation Report to CDOT	0	0		30-Mar-18	222	♦ W2.05: -Submit Draft Foundation Report to CDOT:
G 2.11A.20.1090	W2.05 - CDOT Review - Draft Fdn. Report	15	15	02-Apr-18	20-Apr-18	222	□: W2:05 - CDOT Review - Draft Fdn: Report
G2.11A.20.1100	W2.05 - Comment Resolution Meeting (Optional)	1	1	23-Apr-18	23-Apr-18	222	I. W2.05:- Comment Resolution: Meeting: (Optional)
G2.11A.30.1000	W2.05 - Address CDOT Comments	5	5	24-Apr-18	30-Apr-18	222	I W2.05 - Address: CDCT: Comments
G2.11A.30.1010	W2.05 - Finalize Foundation Report	5		01-May-18	07-May-18	222	1 W2.05 - Finalize Foundation Report
G2.11A.30.1040	W2.05 - QC / CJV / Interdiscipline	5	-	08-May-18	14-May-18	222	II W2.05 + QC / CJV / Interdiscipline
G2.11A.30.1050	W2.05 - Submit Final Foundation Report to CJV	0	0	JO May 10	14-May-18	222	
	·	-	-	15 May 10	-		■ W2.05 - Submit Final, Politication Report to GdV
G2.11A.30.1060	W2.05 - CJV Document Processing	5		15-May-18	21-May-18	222	······································
G2.11A.30.1070	W2.05 - Submit Final Foundation Report to CDOT	0	0		21-May-18	222	♦ W2:05 - Submit Final Fourtdation Report to CDOT
G2.11A.30.1080	W2.05 - CDOT Review / Acceptance	10		22-May-18	05-Jun-18	222	□ W2.05 - GDOT Review / Acceptance
W2.06 - Eastbound I-70 Holl	· .	148	148	03-Nov-17	05-Jun-18	222	
G2.11B.10.1000	W2.06 - Geotech Fieldwork / Lab Analysis	45	45	03-Nov-17	10-Jan-18	222	, W2.06 - Geotech Fieldwork / Lab Analysis
G2.11B.10.1010	W2.06 - Encroachment Permit	10	10	03-Nov-17	16-Nov-17	222	1 W2:06 - Encroachment: Permit
G2.11B.10.1020	W2.06 - Utility Clearance	10		03-Nov-17	16-Nov-17	222	1 W2:06 - Utility Clearande
G2.11B.10.1030	W2.06 - Field Exploration	10		17-Nov-17	04-Dec-17	222	□ W2.06 - Field Exploration
	W2.06 - Lab Testing	20		28-Nov-17	26-Dec-17	222	□: W2.06 - Lab Testing
- (32 HB III III4II		20	_0	_0 140V 17	20 200-17		
G2.11B.10.1040 G2.11B.10.1050	W2.06 - Analysis	20	20	12-Dec-17	10-Jan-18	222	□ W2.06 - Analysis

Critical Remaining Work Milestone

CENTRAL 70

Page 152 of 399 TASK filter: All Activities





Activity ID	Activity Name	Orgl Dur Rer	m Dur Start	Finish	Total	7 2018 2019 2020 2021 2022 2023 2024
					Float 2017	7 2018 2019 2020 2021 2022 2023 2024
G2.11B.10.1060	W2.06 - Prepare Geotechnical Tech Memo	5	5 19-Dec-17	26-Dec-17	222	I: W2.06:- Prepare Geotechnical Tech Memo
G2.11B.20.1000	W2.06 - Foundation Report		108 04-Jan-18	05-Jun-18	222	W2.06 - Foundation Report
G2.11B.20.1010	W2.06 - Prepare Preliminary Draft Foundation Report		15 04-Jan-18	24-Jan-18	252	□ W2.06:- Prepare Preliminary Draft Foundation Report
G2.11B.20.1040	W2.06 - QC / CJV / Interdiscipline		5 25-Jan-18	31-Jan-18	252	1 W2.06 - QC / CJV / Interdiscipline
G2.11B.20.1050	W2.06 - Finalize Draft Foundation Report	7	7 01-Feb-18	09-Feb-18	252	1 W2.06 - Finalize: Draft Foundation Report
G2.11B.20.1060	W2.06 - Submit Draft Foundation Report to CJV		0	09-Feb-18	252	♦ W2.06 - Submit Draft Foundation Report to CJV
G2.11B.20.1070	W2.06 - CJV Document Processing	-	5 12-Feb-18	16-Feb-18	252	I W2:06 - CJV Dacument Processing
G2.11B.20.1080	W2.06 - Submit Draft Foundation Report to CDOT	-	0	30-Mar-18	222	♦ W2.06-Submit Draft Foundation Report to CDOT
G2.11B.20.1090	W2.06 - CDOT Review - Draft Fdn. Report	-	15 02-Apr-18	20-Apr-18	222	□ W2:06 - CDOT Review - Draft Fdn. Report
G2.11B.20.1100	W2.06 - Comment Resolution Meeting (Optional)		1 23-Apr-18	23-Apr-18	222	I/ W2.06 - Comment Resolution Meeting (Optional)
G2.11B.30.1000	W2.06 - Address CDOT Comments		5 24-Apr-18	30-Apr-18	222	W2.06 - Address; CDQT; Comments
G2.11B.30.1010	W2.06 - Finalize Foundation Report	-	5 01-May-18	07-May-18	222	I W2.06 - Finalize: Foundation Report:
G2.11B.30.1040	W2.06 - QC / CJV / Interdiscipline	-	5 08-May-18	14-May-18	222	II W2.06 - QC / CJV / Interdiscipline
G2.11B.30.1050	W2.06 - Submit Final Foundation Report to CJV	-	0 00-Way-10	14-May-18	222	₩2.06 - Submit Final Foundation Report to CJV
G2.11B.30.1060	W2.06 - GJV Document Processing	-	5 15-May-18		222	■ W2:06 - CJV Document Processing
G2.11B.30.1000	W2.06 - Submit Final Foundation Report to CDOT		0	,	222	W2:06 - Submit; Final Foundation Report to CDOT
	W2.06 - Submit Final Poundation Report to CDO1 W2.06 - CDOT Review / Acceptance		-	21-May-18		W2.06 - CDOT Réview / Acceptance
G2.11B.30.1080	· ·		10 22-May-18	05-Jun-18	222	u w2.05 - CDO1 neview/ Acceptance
W2.07 - Westbound I-70			148 03-Nov-17	05-Jun-18	222	
G2.11C.10.1000	W2.07 - Geotech Fieldwork / Lab Analysis		45 03-Nov-17	10-Jan-18	222	W2.07 - Geotech Fieldwork / Lab Analysis
G2.11C.10.1010	W2.07 - Encroachment Permit		10 03-Nov-17	16-Nov-17	222	W2:07 - Encroachment Permit
G2.11C.10.1020	W2.07 - Utility Clearance		10 03-Nov-17	16-Nov-17	222	W2:07 - Utility Clearance:
G2.11C.10.1030	W2.07 - Field Exploration		10 17-Nov-17	04-Dec-17	222	□ W2.07 - Field Exploration:
G2.11C.10.1040	W2.07 - Lab Testing		20 28-Nov-17	26-Dec-17	222	□ W2.07- Lab Testing
G2.11C.10.1050	W2.07 - Analysis		20 12-Dec-17	10-Jan-18	222	□ W2.07 - Analysis
G2.11C.10.1060	W2.07 - Prepare Geotechnical Tech Memo		5 19-Dec-17	26-Dec-17	222	■ W2.07 - Prepare Geotechnical Tech Memo
G2.11C.20.1000	W2.07 - Foundation Report		108 04-Jan-18	05-Jun-18	222	W2.07 - Foundation; Report
G2.11C.20.1010	W2.07 - Prepare Preliminary Draft Foundation Report		15 04-Jan-18	24-Jan-18	252	□ W2.07 - Prepare Preliminary Draft Foundation Report:
G2.11C.20.1040	W2.07 - QC / CJV / Interdiscipline	-	5 25-Jan-18	31-Jan-18	252	1 W2.07 ∹QC /CJV / Interdiscipline
G2.11C.20.1050	W2.07 - Finalize Draft Foundation Report		7 01-Feb-18	09-Feb-18	252	1 W2.07 - Finalize Draft Foundation Report
G2.11C.20.1060	W2.07 - Submit Draft Foundation Report to CJV		0	09-Feb-18	252	◆ W2.07 - Submit Draft Foundation Report to CJV
G2.11C.20.1070	W2.07 - CJV Document Processing	5	5 12-Feb-18	16-Feb-18	252	I. W2:07 - CJV Dacument Processing
G2.11C.20.1080	W2.07 - Submit Draft Foundation Report to CDOT	0	0	30-Mar-18	222	♦ W2.07: Submit Draft Foundation Report to CDOT:
G2.11C.20.1090	W2.07 - CDOT Review - Draft Fdn. Report	15	15 02-Apr-18	20-Apr-18	222	□ W2;07 - CDOT Review - Draft Fdn: Report:
<u>■</u> G2.11C.20.1100	W2.07 - Comment Resolution Meeting (Optional)	1	1 23-Apr-18	23-Apr-18	222	II W2.07- Comment Resolution Meeting (Optional)
☐ G2.11C.30.1000	W2.07 - Address CDOT Comments	5	5 24-Apr-18	30-Apr-18	222	1 W2.07 - Address QDOT Comments
G2.11C.30.1010	W2.07 - Finalize Foundation Report	5	5 01-May-18	07-May-18	222	I W2.07 - Finalize Foundation Report:
G2.11C.30.1040	W2.07 - QC / CJV / Interdiscipline	5	5 08-May-18	14-May-18	222	II. W2:07 + QC / CJV / Interdiscipline
G2.11C.30.1050	W2.07 - Submit Final Foundation Report to CJV	0	0	14-May-18	222	→ W2.07 - Submit Final Foundation Report to CJV
G2.11C.30.1060	W2.07 - CJV Document Processing	5	5 15-May-18	21-May-18	222	II W2,07 - CJV D¢cument Processing
G2.11C.30.1070	W2.07 - Submit Final Foundation Report to CDOT	0	0	21-May-18	222	★ W2:07 - Submit, Final Foundation Report to CDOT
G2.11C.30.1080	W2.07 - CDOT Review / Acceptance	10	10 22-May-18	05-Jun-18	222	□ W2.07 - CDOT Review / Acceptance
W2.08 - Westbound I-70	Holly off-ramp	148 1	148 03-Nov-17	05-Jun-18	222	
G2.11D.10.1000	W2.08 - Geotech Fieldwork / Lab Analysis	45	45 03-Nov-17	10-Jan-18	222	W2.08 - Geotech Fieldwork / Lab Ahallysis
G2.11D.10.1010	W2.08 - Encroachment Permit	10	10 03-Nov-17	16-Nov-17	222	II W2 08 - Encroachment Permit
G2.11D.10.1020	W2.08 - Utility Clearance		10 03-Nov-17	16-Nov-17	222	II W2:08 - Utility Olearance
G2.11D.10.1030	W2.08 - Field Exploration	10	10 17-Nov-17	04-Dec-17	222	D:W2.08 - Field Exploration:
G2.11D.10.1040	W2.08 - Lab Testing		20 28-Nov-17	26-Dec-17	222	□: W2.08:- Lab Testing
G2.11D.10.1050	W2.08 - Analysis		20 12-Dec-17	10-Jan-18	222	□ W2.08 + Analysis
G2.11D.10.1060	W2.08 - Prepare Geotechnical Tech Memo		5 19-Dec-17	26-Dec-17	222	■ W2.08 - Prepare Geotechnical Tech Memo
G2.11D.20.1000	W2.08 - Foundation Report		108 04-Jan-18	05-Jun-18	222	W2.08 - Foundation Report
G2.11D.20.1010	W2.08 - Prepare Preliminary Draft Foundation Report		15 04-Jan-18	24-Jan-18	252	☐: W2.08:- Prepare Preliminary Draft Foundation Report
G2.11D.20.1040	W2.08 - QC / CJV / Interdiscipline		5 25-Jan-18	31-Jan-18	252	I :W2.08 -;QC /;CJV / Interdiscipline
G2.11D.20.1050	W2.08 - Finalize Draft Foundation Report	-	7 01-Feb-18	09-Feb-18	252	1 W2.08 + Fihalize:Draft Foundation Report
G2.11D.20.1060	W2.08 - Submit Draft Foundation Report to CJV		0	09-Feb-18	252	♦ W2.08 - Şubmit Draft Foundation Report to CJV
G2.11D.20.1070	W2.08 - CJV Document Processing	-	5 12-Feb-18	16-Feb-18	252	I W2:08 - CJV Document Processing
G2.11D.20.1080	W2.08 - Submit Draft Foundation Report to CDOT	-	0	30-Mar-18	222	♦ W2.08;-Submit Draft Foundation Report to CDOT
G2.11D.20.1080	W2.08 - CDOT Review - Draft Fdn. Report	-	15 02-Apr-18	20-Apr-18	222	□ W2:08 - CDOT Review - Draft Fdn: Report:
G2.11D.20.1100	W2.08 - Comment Resolution Meeting (Optional)		1 23-Apr-18	23-Apr-18	222	W2.08:- Comment Resolution Meeting (Optional)
G2.11D.30.1000	W2.08 - Address CDOT Comments		5 24-Apr-18	30-Apr-18	222	1 W2.08 - Addre'ss CDOT Comments
	W2.08 - Finalize Foundation Report	-		07-May-18	222	I W2.08 - Finalize: Foundation Report:
G2.11D.30.1010 G2.11D.30.1040	W2.08 - Finalize Foundation Report W2.08 - QC / CJV / Interdiscipline	5	5 01-May-18 5 08-May-18		222	I W2.08 - Finalize Foundation Report
G2.11D.30.1040	** 2.00 - QO / OUV / IIItel disapilile	J J	UO-IVIAY- 10	17-1VIAY-10	222	
Remaining Level of Effort Actual Level of Effort	Remaining Work Critical Remaining Work	CENT	RAL 70			© Central 70

Critical Remaining Work Milestone

Page 153 of 399 TASK filter: All Activities





bmit Final Foundation Report to CJV V Document Processing bmit Final Foundation Report to CDOT DOT Review / Acceptance Protect Fieldwork / Lab Analysis croachment Permit Ility Clearance Bid Exploration b Testing alysis epare Geotechnical Tech Memo undation Report epare Preliminary Draft Foundation Report DOT CJV / Interdiscipline latize Draft Foundation Report to CJV V Document Processing bmit Draft Foundation Report to CDOT DOT Review - Draft Fdn. Report Imment Resolution Meeting (Optional)	0 5 0 10 192 45 10 10 20 20 5 152 15 5 5	0 5 0 10 192 45 10 10 20 20 5 152 15	15-May-18 22-May-18 03-Nov-17 03-Nov-17 03-Nov-17 17-Nov-17 28-Nov-17 12-Dec-17 19-Dec-17 04-Jan-18	14-May-18 21-May-18 21-May-18 05-Jun-18 07-Aug-18 10-Jan-18 16-Nov-17 16-Nov-17 04-Dec-17 26-Dec-17 10-Jan-18 26-Dec-17	222 222 222 222 217 117 180 180 180 180	S
V Document Processing bmit Final Foundation Report to CDOT DOT Review / Acceptance sotech Fieldwork / Lab Analysis croachment Permit lity Clearance eld Exploration b Testing alysis epare Geotechnical Tech Memo undation Report epare Preliminary Draft Foundation Report C / CJV / Interdiscipline lalize Draft Foundation Report bmit Draft Foundation Report to CJV V Document Processing bmit Draft Foundation Report DOT Review - Draft Fdn. Report Imment Resolution Meeting (Optional)	5 0 10 192 45 10 10 20 20 5 152 15 5 5	5 0 10 192 45 10 10 20 20 5 152	22-May-18 03-Nov-17 03-Nov-17 03-Nov-17 03-Nov-17 17-Nov-17 28-Nov-17 12-Dec-17 19-Dec-17 04-Jan-18	21-May-18 21-May-18 05-Jun-18 07-Aug-18 10-Jan-18 16-Nov-17 16-Nov-17 04-Dec-17 26-Dec-17 10-Jan-18	222 222 222 222 217 117 180 180 180 180	W2.08 - Submit Final Foundation Report to CJV
bmit Final Foundation Report to CDOT DOT Review / Acceptance sotech Fieldwork / Lab Analysis croachment Permit lity Clearance led Exploration b Testing alysis separe Geotechnical Tech Memo undation Report separe Preliminary Draft Foundation Report DOT CJV / Interdiscipline litalize Draft Foundation Report bmit Draft Foundation Report to CJV V Document Processing bmit Draft Foundation Report DOT Review - Draft Fdn. Report Imment Resolution Meeting (Optional)	0 10 192 45 10 10 20 20 5 152 15 5 5	0 10 192 45 10 10 20 20 5 152	22-May-18 03-Nov-17 03-Nov-17 03-Nov-17 03-Nov-17 17-Nov-17 28-Nov-17 12-Dec-17 19-Dec-17 04-Jan-18	21-May-18 05-Jun-18 07-Aug-18 10-Jan-18 16-Nov-17 16-Nov-17 04-Dec-17 26-Dec-17 10-Jan-18	222 222 117 180 180 180 180 180	
POT Review / Acceptance soletech Fieldwork / Lab Analysis croachment Permit lity Clearance led Exploration b Testing alysis epare Geotechnical Tech Memo undation Report epare Preliminary Draft Foundation Report C / CJV / Interdiscipline lalize Draft Foundation Report bmit Draft Foundation Report to CJV V Document Processing bmit Draft Foundation Report DOT Review - Draft Fdn. Report mment Resolution Meeting (Optional)	10 192 45 10 10 10 20 20 5 152 15 5	10 192 45 10 10 10 20 20 5 152	03-Nov-17 03-Nov-17 03-Nov-17 03-Nov-17 17-Nov-17 28-Nov-17 12-Dec-17 19-Dec-17 04-Jan-18	21-May-18 05-Jun-18 07-Aug-18 10-Jan-18 16-Nov-17 16-Nov-17 04-Dec-17 26-Dec-17 10-Jan-18	222 222 117 180 180 180 180 180	
POT Review / Acceptance soletech Fieldwork / Lab Analysis croachment Permit lity Clearance led Exploration b Testing alysis epare Geotechnical Tech Memo undation Report epare Preliminary Draft Foundation Report C / CJV / Interdiscipline lalize Draft Foundation Report bmit Draft Foundation Report to CJV V Document Processing bmit Draft Foundation Report DOT Review - Draft Fdn. Report mment Resolution Meeting (Optional)	192 45 10 10 10 20 20 5 152 15 5	192 45 10 10 10 20 20 5 152	03-Nov-17 03-Nov-17 03-Nov-17 03-Nov-17 17-Nov-17 28-Nov-17 12-Dec-17 19-Dec-17 04-Jan-18	05-Jun-18 07-Aug-18 10-Jan-18 16-Nov-17 16-Nov-17 04-Dec-17 26-Dec-17 10-Jan-18	222 117 180 180 180 180 180	
cotech Fieldwork / Lab Analysis croachment Permit lity Clearance and Exploration b Testing alysis epare Geotechnical Tech Memo undation Report epare Preliminary Draft Foundation Report C / CJV / Interdiscipline litalize Draft Foundation Report bmit Draft Foundation Report to CJV V Document Processing bmit Draft Foundation Report to CDOT DOT Review - Draft Fdn. Report Imment Resolution Meeting (Optional)	192 45 10 10 10 20 20 5 152 15 5	192 45 10 10 10 20 20 5 152	03-Nov-17 03-Nov-17 03-Nov-17 03-Nov-17 17-Nov-17 28-Nov-17 12-Dec-17 19-Dec-17 04-Jan-18	07-Aug-18 10-Jan-18 16-Nov-17 16-Nov-17 04-Dec-17 26-Dec-17 10-Jan-18	117 180 180 180 180 180	W2.10 + Geotech Fieldwork / Lab Analysis I: W2.10 - Encroachment Permit V2.10 - Utility Clearance W2.10 - Field Exploration
croachment Permit lity Clearance led Exploration b Testing aldysis lepare Geotechnical Tech Memo undation Report lepare Preliminary Draft Foundation Report loc / CJV / Interdiscipline ladize Draft Foundation Report to CJV V Document Processing bmit Draft Foundation Report to CDOT loc T Review - Draft Fdn. Report limment Resolution Meeting (Optional)	45 10 10 10 20 20 5 152 15 5	45 10 10 10 20 20 5 152 15	03-Nov-17 03-Nov-17 03-Nov-17 17-Nov-17 28-Nov-17 12-Dec-17 19-Dec-17 04-Jan-18	10-Jan-18 16-Nov-17 16-Nov-17 04-Dec-17 26-Dec-17 10-Jan-18	180 180 180 180 180	10: W2:10 - Encroachment Permit 11: W2:10 - Utility Clearance 10: W2:10 - Field Exploration
croachment Permit lity Clearance led Exploration b Testing aldysis lepare Geotechnical Tech Memo undation Report lepare Preliminary Draft Foundation Report loc / CJV / Interdiscipline ladize Draft Foundation Report to CJV V Document Processing bmit Draft Foundation Report to CDOT loc T Review - Draft Fdn. Report limment Resolution Meeting (Optional)	10 10 10 20 20 5 152 15 5	10 10 10 20 20 5 152	03-Nov-17 03-Nov-17 17-Nov-17 28-Nov-17 12-Dec-17 19-Dec-17 04-Jan-18	16-Nov-17 16-Nov-17 04-Dec-17 26-Dec-17 10-Jan-18	180 180 180 180	10: W2:10 - Encroachment Permit 11: W2:10 - Utility Clearance 10: W2:10 - Field Exploration
lity Clearance led Exploration b Testing aldysis epare Geotechnical Tech Memo undation Report epare Preliminary Draft Foundation Report C / CJV / Interdiscipline ladize Draft Foundation Report bmit Draft Foundation Report to CJV V Document Processing bmit Draft Foundation Report to CDOT DOT Review - Draft Fdn. Report Imment Resolution Meeting (Optional)	10 10 20 20 5 152 15 5	10 10 20 20 5 152 15	03-Nov-17 17-Nov-17 28-Nov-17 12-Dec-17 19-Dec-17 04-Jan-18	16-Nov-17 04-Dec-17 26-Dec-17 10-Jan-18	180 180 180	10 W2:10 - Utility Clearandel 10 W2:10 - Field Exploration
ld Exploration b Testing alysis epare Geotechnical Tech Memo undation Report epare Preliminary Draft Foundation Report c / CJV / Interdiscipline talize Draft Foundation Report bmit Draft Foundation Report to CJV V Document Processing bmit Draft Foundation Report to CDOT DOT Review - Draft Fdn. Report imment Resolution Meeting (Optional)	10 20 20 5 152 15 5	10 20 20 5 152 15	17-Nov-17 28-Nov-17 12-Dec-17 19-Dec-17 04-Jan-18	04-Dec-17 26-Dec-17 10-Jan-18	180 180	□ W2.10 - Field Exploration
b Testing alysis epare Geotechnical Tech Memo undation Report epare Preliminary Draft Foundation Report c / CJV / Interdiscipline talize Draft Foundation Report bmit Draft Foundation Report to CJV V Document Processing bmit Draft Foundation Report to CDOT DOT Review - Draft Fdn. Report imment Resolution Meeting (Optional)	20 20 5 152 15 5 5	20 20 5 152 15	28-Nov-17 12-Dec-17 19-Dec-17 04-Jan-18	26-Dec-17 10-Jan-18	180	
alysis epare Geotechnical Tech Memo undation Report epare Preliminary Draft Foundation Report C / CJV / Interdiscipline talize Draft Foundation Report bmit Draft Foundation Report to CJV V Document Processing bmit Draft Foundation Report to CDOT DOT Review - Draft Fdn. Report imment Resolution Meeting (Optional)	20 5 152 15 5 5	20 5 152 15	12-Dec-17 19-Dec-17 04-Jan-18	10-Jan-18		
epare Geotechnical Tech Memo undation Report epare Preliminary Draft Foundation Report C / CJV / Interdiscipline nalize Draft Foundation Report bmit Draft Foundation Report to CJV V Document Processing bmit Draft Foundation Report to CDOT DOT Review - Draft Fdn. Report mment Resolution Meeting (Optional)	5 152 15 5 5	5 152 15	19-Dec-17 04-Jan-18			□: W2.10:- Lab Testing
undation Report epare Preliminary Draft Foundation Report C / CJV / Interdiscipline lailize Draft Foundation Report bmit Draft Foundation Report to CJV V Document Processing bmit Draft Foundation Report to CDOT DOT Review - Draft Fdn. Report Imment Resolution Meeting (Optional)	152 15 5 5	152 15	04-Jan-18	26-Dec-17	180	□ W2.10 - Analysis
undation Report epare Preliminary Draft Foundation Report C / CJV / Interdiscipline lailize Draft Foundation Report bmit Draft Foundation Report to CJV V Document Processing bmit Draft Foundation Report to CDOT DOT Review - Draft Fdn. Report Imment Resolution Meeting (Optional)	15 5 5	15	04-Jan-18		180	II. W2.10:- Prepare Geotechnical Tech Memo
epare Preliminary Draft Foundation Report C / CJV / Interdiscipline Inalize Draft Foundation Report Institute Draft Foundation Report to CJV V Document Processing Institute Toundation Report to CDOT INDOT Review - Draft Fdn. Report Imment Resolution Meeting (Optional)	15 5 5	15		07-Aug-18	117	W2.10 - Foundation/Report
C / CJV / Interdiscipline nalize Draft Foundation Report bmit Draft Foundation Report to CJV V Document Processing bmit Draft Foundation Report to CDOT DOT Review - Draft Fdn. Report mment Resolution Meeting (Optional)	5 5		04-Jan-18	24-Jan-18	192	W2.10 - Prepare Preliminary Draft Foundation Report
nalize Draft Foundation Report bmit Draft Foundation Report to CJV V Document Processing bmit Draft Foundation Report to CDOT DOT Review - Draft Fdn. Report mment Resolution Meeting (Optional)	5	5			11-1-	
bmit Draft Foundation Report to CJV V Document Processing bmit Draft Foundation Report to CDOT DOT Review - Draft Fdn. Report mment Resolution Meeting (Optional)			25-Jan-18	31-Jan-18	192	I W2.10 - QC / CJV / Interdiscipline
V Document Processing bmit Draft Foundation Report to CDOT DOT Review - Draft Fdn. Report mment Resolution Meeting (Optional)	0	5	01-Feb-18	07-Feb-18	192	::::: 1: W2.10 - Finalize:Draft Foundation:Report::::::::::::::::::::::::::::::::::::
bmit Draft Foundation Report to CDOT OOT Review - Draft Fdn. Report mment Resolution Meeting (Optional)		0		07-Feb-18	192	◆ W2.10 - Submit Draft Foundation:Report to CJV
OOT Review - Draft Fdn. Report mment Resolution Meeting (Optional)	5	5	08-Feb-18	14-Feb-18	192	I W2:10 - CJV Document Processing
OOT Review - Draft Fdn. Report mment Resolution Meeting (Optional)	0	0		01-Jun-18	116	♦ W2.10 - Submit Draft Foundation Report to CDOT
mment Resolution Meeting (Optional)	15	15	04-Jun-18	22-Jun-18	117	□: W2.10 - CDOT Review - Draft Fdn. Report
5 ()	1	1	25-Jun-18	25-Jun-18	117	I: W2.10 - Comment Resolution Meeting (Optional);
dress CDOT Comments	5	5	26-Jun-18	02-Jul-18	117	I W2.10 - Address CDOT Comments
nalize Foundation Report	5	5	03-Jul-18	10-Jul-18	117	W2.10 - Finalize Foundation Report
·						,,,,,,,,,,,,,,,,,,,,,,,,,,,,,,,,,,,,,,
C / CJV / Interdiscipline	5	5	11-Jul-18	17-Jul-18	117	I W2.10 + QC / CJV / Interdiscipline
bmit Final Foundation Report to CJV	0	0		17-Jul-18	117	♦ W2,10 - Submit Final Foundation Report to CJV.
V Document Processing	5	5	18-Jul-18	24-Jul-18	117	I. W2:10 - CJV Þocument Processing
bmit Final Foundation Report to CDOT	0	0		24-Jul-18	117	◆ W2:10 - Submit Final Foundation Report to CDOT
OOT Review / Acceptance	10	10	25-Jul-18	07-Aug-18	117	II W2.10 - CDOT Réview/Acceptárice
<u> </u>	192	192	03-Nov-17	07-Aug-18	178	
otech Fieldwork / Lab Analysis	45	45	03-Nov-17	10-Jan-18	254	W2:11 - Geotech Fieldwork / Lab Analysis
croachment Permit	10	10	03-Nov-17	16-Nov-17	254	W2:11 - Encroachment Permit
lity Clearance	10	10	03-Nov-17	16-Nov-17	254	10: W2:11 - Utility Clearance:
ld Exploration	10	10	17-Nov-17	04-Dec-17	254	□ W2.11:-Field Exploration
o Testing	20	20	28-Nov-17	26-Dec-17	254	□: W2l.11 - Lab Testinġ
alysis	20	20	12-Dec-17	10-Jan-18	254	. □ W2:11 - Analysis
epare Geotechnical Tech Memo	5	5	19-Dec-17	26-Dec-17	268	II, W2.11 - Prepare Geotechnical Tech Memo
undation Report	152	152	04-Jan-18	07-Aug-18	178	W2.11 - Foundation Report
epare Preliminary Draft Foundation Report	15	15	04-Jan-18	24-Jan-18	254	■ W2.11 - Prepare Preliminary Draft Foundation Report
C / CJV / Interdiscipline	5	- 5	25-Jan-18	31-Jan-18	254	I W2.11-QC /CJV / Interdiscipline
•	-					
·			01-Feb-18			I W2.11 - Finalize Draft Foundation Report:
· .						◆ W2.11 - Submit Draft Foundation Report to CJV
V Document Processing	5	5	08-Feb-18	14-Feb-18	254	II: W2.:11 + CJV: Document Processing
bmit Draft Foundation Report to CDOT	0	0		01-Jun-18	178	◆ W2.11 - Submit Draft Foundation Report to CDOT:
OT Review - Draft Fdn. Report	15	15	04-Jun-18	22-Jun-18	178	□ W2.11 - CDOT Review - Draft Fdn. Report
mment Resolution Meeting (Optional)	1	1	25-Jun-18	25-Jun-18	178	I W2.11 - Comment Resolution Meeting (Optional)
dress CDOT Comments	5	5				W2.11:- Address;CDOT;Comments
	-					I W2.11: - Finalize Foundation Report
•	-					
•			I I -Jul- 18			W2:11 - QC / CJV /:Interdiscipline
·	-					♦ W2.11 - Submit Final Foundation Report to CJV
<u> </u>	5	5	18-Jul-18			I. W2;11 - CJV Document Processing
bmit Final Foundation Report to CDOT	0	0		24-Jul-18	178	→ W2;11 - Submit;Final;Foundation Report;to CDOT
OT Review / Acceptance	10	10	25-Jul-18	07-Aug-18	178	II W2.11;-;CDOT Review:/Acceptance
est of DRIR)	192	192	03-Nov-17	07-Aug-18	178	
•					1.0	W2.12 - Geotech Fieldwork / Lab Analysis
•					+1-3-	W2:12 - Encroachment Permit
•					- I i	II: W2:12 - Utility Clearance
eld Exploration		10				
b Testing	20	20	28-Nov-17	26-Dec-17	254	□ W2.12 - Lab Telsting
alysis	20	20	12-Dec-17	10-Jan-18	254	□ W2.12 - Analysis
epare Geotechnical Tech Memo	5	5	19-Dec-17	26-Dec-17	268	II, W2.12 - Prepare Geotechnical Tech Memo
•	-				- 11 1	W2.12 - Foundation; Report
	102	102	J	5. 7 lug 10		
the contract of the contract o	OT Review - Draft Fdn. Report Imment Resolution Meeting (Optional) Idress CDOT Comments Idress CDOT Comments Idress CDOT Comments Idress CDOT Comments Idress CDOT Comments Idress CDOT Comments Idress CDOT Comments Idress CDOT Comments Idress CDOT Idress	omit Draft Foundation Report to CJV / Document Processing / Discourage of Somit Draft Foundation Report to CDOT / Document Processing / Document Foundation Report to CDOT / Document Resolution Meeting (Optional) / Interest CDOT Comments / CJV / Interdiscipline / CJV / Interdiscipline / Document Processing /	Inmit Draft Foundation Report to CJV 0 0 If Document Processing 5 5 Inmit Draft Foundation Report to CDOT 0 0 OT Review - Draft Fdn. Report 15 15 Inment Resolution Meeting (Optional) 1 1 Inment Resolution Meeting (Optional) 1 1 Interest CDOT Comments 5 5 Indication Report 5 5 Interest CDOT Comments 5 5 Indication Report 5 5 Interest CDOT Comments 6 0 Interest CDOT Comments 1 1 1 Interest	Description Description	mit Draft Foundation Report to CJV 0 0 07-Feb-18 / Document Processing 5 5 08-Feb-18 14-Feb-18 / Document Processing 5 5 08-Feb-18 14-Feb-18 omit Draft Foundation Report to CDOT 0 0 01-Jun-18 22-Jun-18 OT Review - Draft Fdn. Report 15 15 04-Jun-18 22-Jun-18 22-Jun-18 Imment Resolution Meeting (Optional) 1 1 25-Jun-18 25-Jun-18 25-Jun-18 20-Jul-18 Idress CDOT Comments 5 5 26-Jun-18 02-Jul-18 02-Jul-18 10-Jul-18 10-Jul-18 10-Jul-18 17-Jul-18 17-Jul-18 17-Jul-18 17-Jul-18 17-Jul-18 17-Jul-18 17-Jul-18 17-Jul-18 24-Jul-18 25-Jul-18 07-Aug-18 30-Nov-17 07-Aug-18 30-Nov-17 07-Aug-18 30-Nov-17	### Draft Foundation Report to CJV

Actual Work

◆ Milestone

Page 154 of 399 TASK filter: All Activities





	Activity Name	Orgi Dui	Rem Dur	Start	Finish	Total	0010 0010 0000 0000 0000
						Float 2017	2018 2019 2020 2021 2022 2023 202
G2.12D.20.1010	W2.12 - Prepare Preliminary Draft Foundation Report	15	15	04-Jan-18	24-Jan-18	254	☐ W2.12:- Prepare Preliminary Draft Foundation Report
G2.12D.20.1040	W2.12 - QC / CJV / Interdiscipline	5	5	25-Jan-18	31-Jan-18	254	I :W2.12 - QC /:CJV / Interdiscipline
G2.12D.20.1050	W2.12 - Finalize Draft Foundation Report	5	5	01-Feb-18	07-Feb-18	254	1 W2.12 - Finalize Draft Foundation Report
G2.12D.20.1060	W2.12 - Submit Draft Foundation Report to CJV	0	0		07-Feb-18	254	◆ W2.12 - Submit 'Draft Foundation Report to CJV
G2.12D.20.1070	W2.12 - CJV Document Processing	5	5	08-Feb-18	14-Feb-18	254	I W2.12 - CJV Document Processing
G2.12D.20.1080	W2.12 - Submit Draft Foundation Report to CDOT	0	0	0010010	01-Jun-18	178	♦ W2.12 - Submit Draft Foundation Report to CDOT
<u> </u>	·	-	15	04-Jun-18		178	
G2.12D.20.1090	W2.12 - CDOT Review - Draft Fdn. Report	15			22-Jun-18		□ W2.12;- CDOT Review + Draft Fdrt. Report
G2.12D.20.1100	W2.12 - Comment Resolution Meeting (Optional)	1 -	1	25-Jun-18	25-Jun-18	178	W2.12 - Comment Resolution Meeting (Optional)
G2.12D.30.1000	W2.12 - Address CDOT Comments	5	5	26-Jun-18	02-Jul-18	178	I W2.12 - Address CDOT Comments
G2.12D.30.1010	W2.12 - Finalize Foundation Report	5	5	03-Jul-18	10-Jul-18	178	II W2.12 - Finalize Foundation Report
G2.12D.30.1040	W2.12 - QC / CJV / Interdiscipline	5	5	11-Jul-18	17-Jul-18	178	IL W2:12 + QC/ CJV / Interdiscipline
G2.12D.30.1050	W2.12 - Submit Final Foundation Report to CJV	0	0		17-Jul-18	178	★ W2:12 + Submit Final Foundation Report to CJV.
G2.12D.30.1060	W2.12 - CJV Document Processing	5	5	18-Jul-18	24-Jul-18	178	II. W2:12 - CJV Document Processing
G2.12D.30.1070	W2.12 - Submit Final Foundation Report to CDOT	0	0		24-Jul-18	178	♦ W2.12 - Submit Final Foundation Report to CDOT
G2.12D.30.1080	W2.12 - CDOT Review / Acceptance	10	10	25-Jul-18	07-Aug-18	178	I W2.12 - CDOT Review:/ Acceptance
W2.13 - Quebec Westbou	·	192	192	03-Nov-17	07-Aug-18	166	
G2.12E.10.1000	W2.13 - Geotech Fieldwork / Lab Analysis	45	45	03-Nov-17	10-Jan-18	229	W2.13 + Geotech Fieldwork / Lab Analysis
G2.12E.10.1010	W2.13 - Encroachment Permit	10	10	03-Nov-17	16-Nov-17	229	W2:13 - Encroachment Permit
G2.12E.10.1020	W2.13 - Utility Clearance	10	10	03-Nov-17	16-Nov-17	229	II W2:13 - Utilify Clearance
G2.12E.10.1030	W2.13 - Field Exploration	10	10	17-Nov-17	04-Dec-17	229	0 W2.13 - Field Exploration
G2.12E.10.1040	W2.13 - Lab Testing	20	20	28-Nov-17	26-Dec-17	229	□: W2.13- Lab Testing
G2.12E.10.1050	W2.13 - Analysis	20	20	12-Dec-17	10-Jan-18	229	□ W2.13 + Analysis
G2.12E.10.1060	W2.13 - Prepare Geotechnical Tech Memo	5	5	19-Dec-17	26-Dec-17	229	II. W.2.13 Prepare Geotechnical Tech Me≀no
G2.12E.20.1000	W2.13 - Foundation Report	152	152	04-Jan-18	07-Aug-18	166	W2.13 - Foundation Report
G2.12E.20.1010	W2.13 - Prepare Preliminary Draft Foundation Report	15	15	04-Jan-18	24-Jan-18	241	W2.13:- Prepare Preliminary Draft Foundation Report
G2.12E.20.1040	W2.13 - QC / CJV / Interdiscipline	5	5	25-Jan-18	31-Jan-18	241	I W2.13 - QC / CJV / Interdiscipline
G2.12E.20.1050	W2.13 - Finalize Draft Foundation Report	5	5	01-Feb-18	07-Feb-18	241	1 W2.13 - Finalize Draft Foundation Report
G2.12E.20.1060	W2.13 - Submit Draft Foundation Report to CJV	0	0	0110010	07-Feb-18	241	◆ W2.13 - Submit 'Draft Foundation Report to CJV
	·	5		08-Feb-18	14-Feb-18	241	
G2.12E.20.1070	W2.13 - CJV Document Processing	-	5	08-Feb-18			I W2.13 - CJV Document Processing
G2.12E.20.1080	W2.13 - Submit Draft Foundation Report to CDOT	0	0		01-Jun-18	165	♦ W2.13 - Submit Draft Foundation Report to CDOT:
G2.12E.20.1090	W2.13 - CDOT Review - Draft Fdn. Report	15	15	04-Jun-18	22-Jun-18	166	□: M2.13:- CDOT;Review - Draft Fdn. Report:
G2.12E.20.1100	W2.13 - Comment Resolution Meeting (Optional)	1	1	25-Jun-18	25-Jun-18	166	W2.13:- Comment Resolution:Meeting:(Optional):
■ GW2.13.1180	W2.13 - Address CDOT Comments	5	5	26-Jun-18	02-Jul-18	166	I W2.13 - Address CDOT Comments
■ GW2.13.1190	W2.13 - Finalize Foundation Report	5	5	03-Jul-18	10-Jul-18	166	I W2.13 - Finalize Foundation Report
■ GW2.13.1200	W2.13 - QC / CJV / Interdiscipline	5	5	11-Jul-18	17-Jul-18	166	I W2:13 - QC/ CJV / Interdiscipline
■ GW2.13.1230	W2.13 - Submit Final Foundation Report to CJV	0	0		17-Jul-18	166	₩2:13 - Submit Final Foundation Report to CJV:
■ GW2.13.1240	W2.13 - CJV Document Processing	5	5	18-Jul-18	24-Jul-18	166	I: W2:13 - CJV Document Processing
GW2.13.1250	W2.13 - Submit Final Foundation Report to CDOT	0	0	10 001 10	24-Jul-18	166	◆ W2:13 - Submiti Final Foundation Report to CDOT
	·			OF 1.1.10		1-1-1	
GW2.13.1260	W2.13 - CDOT Review / Acceptance	10	10	25-Jul-18	07-Aug-18	166	☐ W2.13 - CDOT Réview: / Acceptance
W2.16 - Quebec Eastbour		192	192		07-Aug-18	166	
■ GW2.16.1000	W2.16 - Geotech Fieldwork / Lab Analysis	45	45	03-Nov-17	10-Jan-18	229	W2.16 + Geatech Fieldwork / Lab Analysis
■ GW2.16.1010	W2.16 - Utility Clearance	10	10	03-Nov-17	16-Nov-17	229	11: W2:16 - Utility Clearance:
■ GW2.16.1020	W2.16 - Encroachment Permit	10	10	03-Nov-17	16-Nov-17	229	II W2:16 - Encroachment Permit
■ GW2.16.1030	W2.16 - Field Exploration	10	10	17-Nov-17	04-Dec-17	229	□ W2.16 - Field Exploration
■ GW2.16.1040	W2.16 - Lab Testing	20	20	28-Nov-17	26-Dec-17	229	□ W2.16- Lab Testing
■ GW2.16.1050	W2.16 - Analysis	20	20	12-Dec-17	10-Jan-18	229	□ W2.16 + Analysis
GW2.16.1060	W2.16 - Prepare Geotechnical Tech Memo	5	5	19-Dec-17	26-Dec-17	229	W2.16- Prepare Geotechnical Tech Memo
	W2.16 - Foundation Report	152	152	04-Jan-18	07-Aug-18	166	W2.16 - Foundation Report
GW2.16.1070	·					1-1-1	
GW2.16.1080	W2.16 - Prepare Preliminary Draft Foundation Report	15	15	04-Jan-18	24-Jan-18	241	□ W2.16 Prepare Preliminary Draft Foundation Report
GW2.16.1090	W2.16 - QC / CJV / Interdiscipline	5	5	25-Jan-18	31-Jan-18	241	I ;W2.16 - QC /;QJV / Interdiscipline
■ GW2.16.1120	W2.16 - Finalize Draft Foundation Report	5	5	01-Feb-18	07-Feb-18	241	1: W2.16 - Finalize Draft Foundation:Report
GW2.16.1130	W2.16 - Submit Draft Foundation Report to CJV	0	0		07-Feb-18	241	◆ W2.16 - Submit :Draft Foundation:Report to CJV
GW2.16.1140	W2.16 - CJV Document Processing	5	5	08-Feb-18	14-Feb-18	241	II. W2:16 - CJV Document Processing
GW2.16.1150	W2.16 - Submit Draft Foundation Report to CDOT	0	0		01-Jun-18	165	♦ W2.16 - Submit Draft Foundation Report to CDOT
■ GW2.16.1160	W2.16 - CDOT Review - Draft Fdn. Report	15	15	04-Jun-18	22-Jun-18	166	□ W2.16- CDOT Review - Draft Fdn. Report
■ GW2.16.1170	W2.16 - Comment Resolution Meeting (Optional)	1	1	25-Jun-18	25-Jun-18	166	l, W2.16;- Comment Resolution; Meeting (Optional):
GW2.16.1180	W2.16 - Address CDOT Comments	5	5	26-Jun-18	02-Jul-18	166	W2.16 - Address CDOT Comments
GW2.16.1190	W2.16 - Finalize Foundation Report	5	5	03-Jul-18	10-Jul-18	166	I W2.16 - Finalize Foundation Report
		-				11-1-1	
GW2.16.1200	W2.16 - QC / CJV / Interdiscipline	5	5	11-Jul-18	17-Jul-18	166	IL W2:16 - QC/ CJV / Interdiscipline
GW2.16.1230	W2.16 - Submit Final Foundation Report to CJV	0	0		17-Jul-18	166	₩2:16 - Submit Final Foundation Report to CJV:
GW2.16.1240	W2.16 - CJV Document Processing	5	5	18-Jul-18	24-Jul-18	166	I W2:16 - CJV Document Processing

Critical Remaining Work Milestone

CENTRAL 70

Page 155 of 399 TASK filter: All Activities





						Float 2017	2018 2019 2020 2021 2022 2023
■ GW2.16.1250	W2.16 - Submit Final Foundation Report to CDOT	0	0		24-Jul-18	166	◆ W2:16 - Submit; Final; Foundation :Report to CDOT
GW2.16.1260	W2.16 - CDOT Review / Acceptance	10	10	25-Jul-18	07-Aug-18	166	□ W2.16 - CDOT Review/Acceptance
W2.18 - Quebec (NW Quadr	·	192	192	03-Nov-17	07-Aug-18	178	
GW2.18.1000	W2.18 - Geotech Fieldwork / Lab Analysis	45	45	03-Nov-17	10-Jan-18	254	W2.18 - Geotech Fieldwork / Lab Analysis
GW2.18.1010	W2.18 - Utility Clearance	10	10	03-Nov-17	16-Nov-17	254	W2:18 - Utility Clearance:
			-				
GW2.18.1020	W2.18 - Encroachment Permit	10	10	03-Nov-17	16-Nov-17	254	D: W2:18 - Encroachment Permit
■ GW2.18.1030	W2.18 - Field Exploration	10	10	17-Nov-17	04-Dec-17	254	□ :W2.18 -: Field Exploration:
■ GW2.18.1040	W2.18 - Lab Testing	20	20	28-Nov-17	26-Dec-17	254	□ W2.18- Lab Testing
■ GW2.18.1050	W2.18 - Analysis	20	20	12-Dec-17	10-Jan-18	254	□ W2:18 - Analysis
■ GW2.18.1060	W2.18 - Prepare Geotechnical Tech Memo	5	5	19-Dec-17	26-Dec-17	268	II, W2.18 - Prepare Geotechnical Tech Memo
■ GW2.18.1070	W2.18 - Foundation Report	152	152	04-Jan-18	07-Aug-18	178	W2.18 - Foundation Report
GW2.18.1080	W2.18 - Prepare Preliminary Draft Foundation Report	15	15	04-Jan-18	24-Jan-18	254	M2.18 - Prepare Preliminary Draft Foundation Report
		5	5			254	
GW2.18.1090	W2.18 - QC / CJV / Interdiscipline		-	25-Jan-18	31-Jan-18		I W2.18 - QC / CJV / Interdiscipline
■ GW2.18.1120	W2.18 - Finalize Draft Foundation Report	5	5	01-Feb-18	07-Feb-18	254	J W2.18 - Finalize Draft Foundation Report
■ GW2.18.1130	W2.18 - Submit Draft Foundation Report to CJV	0	0		07-Feb-18	254	♦ W2.18 - Submit: Draft Foµndation Report to C/V
■ GW2.18.1140	W2.18 - CJV Document Processing	5	5	08-Feb-18	14-Feb-18	254	1. W2:18 + CJV Document Processing
■ GW2.18.1150	W2.18 - Submit Draft Foundation Report to CDOT	0	0		01-Jun-18	178	♦ W2.18 - Submit Draft Foundation Report to CDOT
■ GW2.18.1160	W2.18 - CDOT Review - Draft Fdn. Report	15	15	04-Jun-18	22-Jun-18	178	□ W2.18- CDOT Review - Draft Fdri. Report
GW2.18.1170	W2.18 - Comment Resolution Meeting (Optional)	1	1	25-Jun-18	25-Jun-18	178	I W2.18 - Comment Resolution Meeting (Optional)
		5	5				W2.18 - Address CDOT Comments
GW2.18.1180	W2.18 - Address CDOT Comments	-	-	26-Jun-18	02-Jul-18	178	
■ GW2.18.1190	W2.18 - Finalize Foundation Report	5	5	03-Jul-18	10-Jul-18	178	I W2.18 - Finalize Foundation Report
■ GW2.18.1200	W2.18 - QC / CJV / Interdiscipline	5	5	11-Jul-18	17-Jul-18	178	II. W2.18 - QC:/ CJV / Interdiscipline
■ GW2.18.1230	W2.18 - Submit Final Foundation Report to CJV	0	0		17-Jul-18	178	★ W2.18 - Submit Final Foundation Report to CJV.
■ GW2.18.1240	W2.18 - CJV Document Processing	5	5	18-Jul-18	24-Jul-18	178	II W2.18 - CJV Dooument Processing
■ GW2.18.1250	W2.18 - Submit Final Foundation Report to CDOT	0	0		24-Jul-18	178	◆ W2:18 - Submit Final Foundation Report to CDOT
■ GW2.18.1260	W2.18 - CDOT Review / Acceptance	10	10	25-Jul-18	07-Aug-18	178	
W2.09 - Eastbound I-70 from	·	120	120	19-Feb-18	07-Aug-18	149	
					-		
G2.12A.10.1000	W2.09 - Geotech Fieldwork / Lab Analysis	35	35	19-Feb-18	06-Apr-18	150	W2.09 - Geotech Fieldwork / Lab Analysis
G2.12A.10.1030	W2.09 - Field Exploration	10	10	19-Feb-18	02-Mar-18	150	0 W2.09 - Field Exploration
G2.12A.10.1040	W2.09 - Lab Testing	20	20	26-Feb-18	23-Mar-18	150	🔲 W2;09 - Lab Testing
G2.12A.10.1050	W2.09 - Analysis	20	20	12-Mar-18	06-Apr-18	150	□ W2.09 - Analysis
G2.12A.10.1060	W2.09 - Prepare Geotechnical Tech Memo	5	5	19-Mar-18	23-Mar-18	150	II. W2:09 - Prepare Geotechnical Tech Memo
G2.12A.20.1000	W2.09 - Foundation Report	90	90	02-Apr-18	07-Aug-18	149	W2.09 - Foundation Report
	•			· · · · · · · · · · · · · · · · · · ·	-		
G2.12A.20.1010	W2.09 - Prepare Preliminary Draft Foundation Report	15	15	02-Apr-18	20-Apr-18	162	□ W2:09 - Prepare Preliminary Draft Foundation Report
G2.12A.20.1040	W2.09 - QC / CJV / Interdiscipline	5	5	23-Apr-18	27-Apr-18	162	F W2.09 - QC /;QJV / Interdiscipline
G2.12A.20.1050	W2.09 - Finalize Draft Foundation Report	5	5	30-Apr-18	04-May-18	162	I W2.09 - Finalize Draft; Foundation Report:
G2.12A.20.1060	W2.09 - Submit Draft Foundation Report to CJV	0	0		04-May-18	162	◆ W2.09 - Submit Draft Foundation Report to CJV
■ G2.12A.20.1070	W2.09 - CJV Document Processing	5	5	07-May-18	11-May-18	162	I W2.09 - CJV Document Processing
G2.12A.20.1080	W2.09 - Submit Draft Foundation Report to CDOT	0	0		01-Jun-18	148	♦ W2.09 - Submit Draft Foundation Report to CDOT
G2.12A.20.1090	W2.09 - CDOT Review - Draft Fdn. Report	15	15	04-Jun-18		149	D: W2.09 - CDOT Review - Draft Fdn. Report:
		10	10			140	
G2.12A.20.1100	W2.09 - Comment Resolution Meeting (Optional)		<u> </u>	25-Jun-18	25-Jun-18	149	I W2.09 - Comment Resolution Meeting (Optional):
G2.12A.30.1000	W2.09 - Address CDOT Comments	5	5	26-Jun-18	02-Jul-18	149	I W2.09 - Address CDOT Comments
G2.12A.30.1010	W2.09 - Finalize Foundation Report	5	5	03-Jul-18	10-Jul-18	149	II W2.09 - Finalize Foundation Report
G2.12A.30.1040	W2.09 - QC / CJV / Interdiscipline	5	5	11-Jul-18	17-Jul-18	149	II W2.09 - QC/ CJV / Intérdiscipline
G2.12A.30.1050	W2.09 - Submit Final Foundation Report to CJV	0	0		17-Jul-18	149	♦ W2.09 - Şubmit Final Foundation Report to CJV
G2.12A.30.1060	W2.09 - CJV Document Processing	5	5	18-Jul-18	24-Jul-18	149	I W2:09 - CJV Document Processing
G2.12A.30.1070	W2.09 - Submit Final Foundation Report to CDOT	0	0	. 5 521 10	24-Jul-18	149	◆ W2:09 - Submit: Final: Foundation: Report to CDOT
	'		-	25 Jul 10		1	
G2.12A.30.1080	W2.09 - CDOT Review / Acceptance	10	10	25-Jul-18	07-Aug-18	149	□ W2.09 - CDOT Réview./ Acceptarice
Area 2 Box Culverts		106	106	07-May-18	04-Oct-18	83	
G 2.30.1020	Area 2 Box Culverts - Geotech Fieldwork / Lab Analysis	35	35	07-May-18	25-Jun-18	28	🚐 Area 2 Box Culverts - Geotech Fieldwork / Lab Analysis
G2.30.1030	Area 2 Box Culverts - Field Exploration	10	10	07-May-18	18-May-18	28	II. Area 2 Box Culverts - Field Exploration
G2.30.1040	Area 2 Box Culverts - Lab Testing	20	20	14-May-18	11-Jun-18	28	☐ Area 2 Box Culverts - Lab Testing
G2.30.1050	Area 2 Box Culverts - Analysis	20	20	29-May-18	25-Jun-18	28	☐: Area 2 Box Culverts - Analysis
G2.30.1060	Area 2 Box Culverts - Prepare Geotechnical Tech Memo	5	5	05-Jun-18	11-Jun-18	28	Area 2 Box Gulverts - Prépare Geotechnical Te do Memo
	·		70			20	
G2.30.1080	Area 2 Box Culverts - Foundation Report	76	76	19-Jun-18	04-Oct-18	83	Area 2 Box Culverts - Foundation Report
G2.30.1070	Area 2 Box Culverts - Prepare Preliminary Draft Foundation Report	15	15	19-Jun-18	10-Jul-18	80 ; ;	□ Area 2 Box; Culverts; - Prepare Preliminary Draft Foundation Report
G2.30.1110	Area 2 Box Culverts - QC / CJV / Interdiscipline	5	5	11-Jul-18	17-Jul-18	80	II Area 2 Box Culverts -: Q.C. /, CJV:/ Interdiscipline
G2.30.1120	Area 2 Box Culverts - Finalize Draft Foundation Report	5	5	18-Jul-18	24-Jul-18	80	I Area 2 Box Culverts - Finalize Draft Foundation Report
G2.30.1130	Area 2 Box Culverts - Submit Draft Foundation Report to CJV	0	0		24-Jul-18	80	♦ Area 2 Box Culverts - Submit :Draft Foundation Report to CUV
	Area 2 Box Culverts - CJV Document Processing	5	5	25-Jul-18	31-Jul-18	80	Nea 2 Box Culverts - CJV Document Processing
G2.30.1140							

Actual Level of Effort Critical Remaining Work Actual Work Milestone

Page 156 of 399 TASK filter: All Activities





)		Activity Name	Orgl Dur	Rem Dur	Start	Finish	Total	tal
□ G	G2.30.1150	Area 2 Box Culverts - Submit Draft Foundation Report to CDOT	0	0		31-Jul-18	80	
G	G2.30.1160	Area 2 Box Culverts - CDOT Review - Draft Fdn. Report	15	15	01-Aug-18	21-Aug-18	83	83
G	G2.30.1170	Area 2 Box Culverts - Comment Resolution Meeting (Optional)	1	1	22-Aug-18	22-Aug-18	83	83 I. Area 2 Box Culverts - Comment Resolution Meeting (Optional)
G	G2.30.1180	Area 2 Box Culverts - Address CDOT Comments	5	5	23-Aug-18	29-Aug-18	83	83 I Area 2 Box Culverts - Address CDOT Comments
G	G2.30.1190	Area 2 Box Culverts - Finalize Foundation Report	5	5	30-Aug-18	06-Sep-18	83	83 0 1 1 1 1 1 1 1 1 1 1 1 1 1 1 1 1 1 1
G	G2.30.1220	Area 2 Box Culverts - QC / CJV / Interdiscipline	5	5	07-Sep-18	13-Sep-18	83	83 II. Area 2 Box Cutvents - QC / CJV / Interdiscipline
G	G2.30.1230	Area 2 Box Culverts - Submit Final Foundation Report to CJV	0	0		13-Sep-18	83	83
□ G	G2.30.1240	Area 2 Box Culverts - CJV Document Processing	5	5	14-Sep-18	20-Sep-18	83	83 I Area 2 Box Culverts - CJV Document Processing
□ G	G2.30.1250	Area 2 Box Culverts - Submit Final Foundation Report to CDOT	0	0		20-Sep-18	83	83 ◆ Area 2 Box Culverts - Submit Final Foundation Report to CDOT
□ G	G2.30.1260	Area 2 Box Culverts - CDOT Review / Acceptance	10	10	21-Sep-18	04-Oct-18	83	83 II Area 2 Box Culverts - CDOT Review / Acceptance
📮 Drai	inage Weirs and Gates		106	106	07-May-18	04-Oct-18	83	
	G2.40.1020	Area 2 Weirs and Gates - Geotech Fieldwork / Lab Analysis	35	35	07-May-18	25-Jun-18	33	33
	G2.40.1030	Area 2 Weirs and Gates - Field Exploration	10	10	07-May-18	18-May-18	33	
	G2.40.1040	Area 2 Weirs and Gates - Lab Testing	20	20	14-May-18	11-Jun-18	33	
	G2.40.1050	Area 2 Weirs and Gates - Analysis	20	20	29-May-18	25-Jun-18	33	
	G2.40.1060	Area 2 Weirs and Gates - Prepare Geotechnical Tech Memo	5	5	05-Jun-18	11-Jun-18	38	
	G2.40.1080	Area 2 Weirs and Gates - Foundation Report	76	76	19-Jun-18	04-Oct-18	83	———————————————————————————————————————
	G2.40.1070	Area 2 Weirs and Gates - Prepare Preliminary Draft Foundation Report	15	15	19-Jun-18	10-Jul-18	33	
	32.40.1070	Area 2 Weirs and Gales - Frepare Freiinilliary Drait Foundation Report	13	10	19-3011-10	10-301-10	33	13 Li Ai Ed 2 Weils and Cates - Intepare in entiting and confidence in epolitic
	G2.40.1110	Area 2 Weirs and Gates - QC / CJV / Interdiscipline	5	5	11-Jul-18	17-Jul-18	33	33 Area 2 Weirs and Gates - QC / CJV / Interdiscipline
	G2.40.1120	Area 2 Weirs and Gates - Go7 Go7 Interdiscipline Area 2 Weirs and Gates - Finalize Draft Foundation Report	5	5	18-Jul-18	24-Jul-18	33	
		·	0	0	10-301-10		33	
<u> </u>	G2.40.1130	Area 2 Weirs and Gates - Submit Draft Foundation Report to CJV	0	0		24-Jul-18	33	33 ▼ Area 2 Weirs and Gates:- Sugmit, Drait Foundation Report to CuV
	20.40.1140	Area 2 Weirs and Gates - CJV Document Processing		Е	25-Jul-18	01 1.1 10		33 Area: 2 Weirs and Gates - CJV Document Processing
	G2.40.1140 G2.40.1150	3	5	5	25-Jul- 16	31-Jul-18	33 33	
<u> </u>	32.40.1150	Area 2 Weirs and Gates - Submit Draft Foundation Report to CDOT	0	0		31-Jul-18	33	Area 2 weirs and Gates - Submit Prait Foundation Report to GUU1
	22.40.1160	Area 2 Weirs and Gates - CDOT Review - Draft Fdn. Report	15	15	01 Aug 10	21-Aug-18	33	33
	G2.40.1160	'	15	15	01-Aug-18	-		—
<u> </u>	G2.40.1170	Area 2 Weirs and Gates - Comment Resolution Meeting (Optional)	1	1	22-Aug-18	22-Aug-18	33	33 II Area 2 Weirs and Gates - Comment Resolution Meeting (Optional)
	20.40.4100	Area O.W. in and Cates Address ODOT Comments	-	-	00 A 10	00 Ave 10		
	G2.40.1180	Area 2 Weirs and Gates - Address CDOT Comments	5	5	23-Aug-18	29-Aug-18	33	—
	G2.40.1190	Area 2 Weirs and Gates - Finalize Foundation Report	5	5	30-Aug-18	06-Sep-18	33	
	G2.40.1220	Area 2 Weirs and Gates - QC / CJV / Interdiscipline	5	5	07-Sep-18	13-Sep-18	83	
G	G2.40.1230	Area 2 Weirs and Gates - Submit Final Foundation Report to CJV	0	0		13-Sep-18	83	83
			_	_				
	G2.40.1240	Area 2 Weirs and Gates - CJV Document Processing	5	5	14-Sep-18	20-Sep-18	83	
G	G2.40.1250	Area 2 Weirs and Gates - Submit Final Foundation Report to CDOT	0	0		20-Sep-18	83	83
	G2.40.1260	Area 2 Weirs and Gates - CDOT Review / Acceptance	10	10	21-Sep-18	04-Oct-18	83	+ + + + + + + + + + + + + + + + + + +
	n-Standard Drainage Structu		106	106	24-Sep-18	22-Feb-19	40	
_ G	G2.50.1020	Area 2 Non-Standard Drainage Structures - Geotech Fieldwork / Lab Analysis	35	35	24-Sep-18	09-Nov-18	40	40 Area 2 Non-Standard Drainage Structures - Geotech Fieldwork / Lab'Analysis
	22.52.4222	A 011 0: 1 1D : 0: 1 5:115 1 ::	10	40	010 10	25.0		
	G2.50.1030	Area 2 Non-Standard Drainage Structures - Field Exploration	10	10	24-Sep-18	05-Oct-18	40	
	G2.50.1040	Area 2 Non-Standard Drainage Structures - Lab Testing	20	20	01-Oct-18	26-Oct-18	40	<u>···</u>
G	G2.50.1050	Area 2 Non-Standard Drainage Structures - Analysis	20	20	15-Oct-18	09-Nov-18	40	(
G	G2.50.1060	Area 2 Non-Standard Drainage Structures - Prepare Geotechnical Tech Memo	5	5	22-Oct-18	26-Oct-18	45	45
								_ ::::::::::::::::::::::::::::::::::::
<u></u>	G2.50.1080	Area 2 Non-Standard Drainage Structures - Foundation Report	76	76	05-Nov-18	22-Feb-19	40	40 Epoint Area 2 Non-Standard Drainage Structures - Foundation Report
G	G2.50.1070	Area 2 Non-Standard Drainage Structures - Prepare Preliminary Draft	15	15	05-Nov-18	27-Nov-18	40	40 📗 Area 2 Non-Standard Drainage Structures - Prepare Preliminary Draft Foundation Report
		Foundation Report						
G	G2.50.1110	Area 2 Non-Standard Drainage Structures - QC / CJV / Interdiscipline	5	5	28-Nov-18	04-Dec-18	40	40 Area 2 Non-Standard Drainage Structures - QC / CJV /:Interdiscipline
G	G2.50.1120	Area 2 Non-Standard Drainage Structures - Finalize Draft Foundation Report	5	5	05-Dec-18	11-Dec-18	40	40 1 Area 2 Non-Standard Drainage Structures - Finalize Draft Foundation Report
_ G	G2.50.1130	Area 2 Non-Standard Drainage Structures - Submit Draft Foundation Report to	0	0		11-Dec-18	40	40
		CJV						
G	G2.50.1140	Area 2 Non-Standard Drainage Structures - CJV Document Processing	5	5	12-Dec-18	18-Dec-18	40	40 : : : : II. Area 2 Non-Standard Drainage Structures:-: CJV Document Processing
_ G	G2.50.1150	Area 2 Non-Standard Drainage Structures - Submit Draft Foundation Report to	0	0		18-Dec-18	40	40 Structures: Submit Draft Foundation Report to CDOT.
		CDOT						
_ G	G2.50.1160	Area 2 Non-Standard Drainage Structures - CDOT Review - Draft Fdn. Report	15	15	19-Dec-18	10-Jan-19	40	40
_ G	G2.50.1170	Area 2 Non-Standard Drainage Structures - Comment Resolution Meeting	1	1	11-Jan-19	11-Jan-19	40	40 II. Area 2 Non-Standard Drainage Structures - Comment Resolution Meeting (Optional):
		(Optional)						
Remaining Le	evel of Effort	emaining Work						
_		Š	CEN		L 70			Ĉ Central 70
 Actual Level o 	ot ⊢ttort Cr	ritical Remaining Work						

Critical Remaining Work Milestone

Page 157 of 399 TASK filter: All Activities



	Activity Name	Orgl Dur	Ticin Bui	Start	Finish	Total Float 2017	2018 2019 2020 2021 2022 2023
						H-1-1-1-1-1-1-1-1-1-1-1-1-1-1-1-1-1-1-1	
G2.50.1180	Area 2 Non-Standard Drainage Structures - Address C DOT Comments	5	5	14-Jan-19	18-Jan-19	40	I. Area 2 Non-Standard Drainage Structures - Address CDO T Comments
G2.50.1190	Area 2 Non-Standard Drainage Structures - Finalize Foundation Report	5	5	21-Jan-19	25-Jan-19	40	I: Area;2;Non-Standard Drainage;Structures - Finalize Foundation Report
<u> </u>	Area 2 Norr-Standard Drainage Structures - Finalize Foundation Report	5	5	21-Jan-19	25-Jan-19	40	i. Alea, z. Noti-Statida o Diatitage, Structures - Fritalize Foundation Report
G2.50.1220	Area 2 Non-Standard Drainage Structures - QC / CJV / Interdiscipline	5	5	28-Jan-19	01-Feb-19	40	l Area 2 Non-Standard Drainage Structures - QC / CJV/ Interdiscipline:
0.0 50 4000					0.1 = 1.40		
G 2.50.1230	Area 2 Non-Standard Drainage Structures - Submit Final Foundation Report to CJV	0	0		01-Feb-19	40	♦ Area 2 Non-Standard Drainage Structures - Submit Final Foundation Report to CJV
G 2.50.1240	Area 2 Non-Standard Drainage Structures - CJV Document Processing	5	5	04-Feb-19	08-Feb-19	40	I Area 2 Non-Standard Drainage Structures - CJV Document Processing
☐ G2.50.1250	Area 2 Non-Standard Drainage Structures - Submit Final Foundation Report to CDOT	0	0		08-Feb-19	40	Area 2 Non-Standard Drainage Structures - Submit Final Foundation Report to CDOT
G2.50.1260	Area 2 Non-Standard Drainage Structures - CDOT Review / Acceptance	10	10	11-Feb-19	22-Feb-19	40	II; Area;2;Non-Standard Drainage;Structures - CDOT; Review / Acceptance
Sign and VMS Structures		106	106	24-Sep-18	22-Feb-19	40	
G2.25.1020	Area 2 Sign and VMS Structures - Geotech Fieldwork / Lab Analysis	35	35	24-Sep-18	09-Nov-18	31	Area 2 Sign and VMS/Structures - Geotech Flieldwork / Lab Analysis
■ G2.25.1030	Area 2 Sign and VMS Structures - Field Exploration	10	10	24-Sep-18	05-Oct-18	31	D Area 2 Sign and VMS Structures: Field Exploration
G2.25.1040	Area 2 Sign and VMS Structures - Lab Testing	20	20	01-Oct-18	26-Oct-18	31	□ Area 2 Sign and VMS Structures - Lab Testing
■ G2.25.1050	Area 2 Sign and VMS Structures - Analysis	20	20	15-Oct-18	09-Nov-18	31	. □ Area 2 Şign and VMS Structures - Analysis
☐ G2.25.1060	Area 2 Sign and VMS Structures - Prepare Geotechnical Tech Memo	5	5	22-Oct-18	26-Oct-18	118	II. Area 2 Sign and VMS Structures - Prepare Geotechnical Tech Memo
■ G2.25.1080	Area 2 Sign and VMS Structures - Foundation Report	76	76	05-Nov-18	22-Feb-19	40	Area 2 Sign and VMS Structures - Foundation Report
G2.25.1000	Area 2 Sign and VMS Structures - Prepare Preliminary Draft Foundation Report	15	15	05-Nov-18		31	☐ 'Area;2;Sign;and VMS Structures - Prepare Preliminary Draft Foundation Report
	,						
G2.25.1110	Area 2 Sign and VMS Structures - QC / CJV / Interdiscipline	5	5	28-Nov-18	04-Dec-18	31	I Area 2 Sign and VMS Structures⊱ QC / CJV / Interdiscipline
☐ G2.25.1120	Area 2 Sign and VMS Structures - Finalize Draft Foundation Report	5	5	05-Dec-18	11-Dec-18	31	1 Area 2 Sign and VMS:Structures -: Finalize Draft:Foundation Report:
G2.25.1130	Area 2 Sign and VMS Structures - Submit Draft Foundation Report to CJV	0	0		11-Dec-18	31	♦ Area 2 Sign and VMS Structures - Submit Draft Foundation Report to CJV
							S .
G2.25.1140	Area 2 Sign and VMS Structures - CJV Document Processing	5	5	12-Dec-18	18-Dec-18	31	:II: Area 2 Sign and VMS Structures - CJV: Document Processing
G2.25.1150	Area 2 Sign and VMS Structures - Submit Draft Foundation Report to CDOT	0	0		18-Dec-18	31	★ Area 2 Sign and VMS Structures - Submit Draft Foundation Report to CDOT
G2.25.1160	Area 2 Sign and VMS Structures - CDOT Review - Draft Fdn. Report	15	15	19-Dec-18	10-Jan-19	40	☐ Area 2 Sign and VMS Structures - CDOT Review - Draft Fdn. Report
G 2.25.1170	Area 2 Sign and VMS Structures - Comment Resolution Meeting (Optional)	1	1	11-Jan-19	11-Jan-19	40	l Area 2 Sign and VMS Structures - Comment Resolution Meeting (Optional)
G2.25.1180	Area 2 Sign and VMS Structures - Address CD OT Comments	5	5	14-Jan-19	18-Jan-19	40	Area 2 Sign and VMS Structures - Address CDOT Comments
G2.25.1190	Area 2 Sign and VMS Structures - Finalize Foundation Report	5	5	21-Jan-19	25-Jan-19	40	I Area 2 Sign and VMS Structures - Finalize Foundation Report
G2.25.1220	Area 2 Sign and VMS Structures - QC / CJV / Interdiscipline	5	5	28-Jan-19	01-Feb-19	40	I Area 2 Sign and VMS Structures - QC / CJV / Interdiscipline
G2.25.1230	Area 2 Sign and VMS Structures - Submit Final Foundation Report to CJV	0	0		01-Feb-19	40	♦ Area 2 Sign and VMS Structures : Submit Final Foundation Report to CJV
		_					
G2.25.1240	Area 2 Sign and VMS Structures - CJV Document Processing	5	5	04-Feb-19		40	Area 2 Sign and VMS Structures; -'CJV Document Processing Area 2 Sign and VMS Structures; - Submit Final Foundation Report to CDOT
G2.25.1250	Area 2 Sign and VMS Structures - Submit Final Foundation Report to CDOT	0	0		08-Feb-19	40	▼ Area 2 Sign and VMS Structures - Submit Final Foundation Report to CDOT
■ G2.25.1260	Area 2 Sign and VMS Structures - CDOT Review / Acceptance	10	10	11-Feb-19	22-Feb-19	40	II. 'Area;2;Sign and VMS Structures + CDOT Review / Acceptance:
Drainage ☐ Area 2 - I-70 and CDOT Roa	durava Dusinara	286 180	286 180	03-Nov-17 05-Dec-17	20-Dec-18 17-Aug-18	278	
	Roadways Drainage Final (100% Level) Plan Package	124	124	05-Dec-17 05-Dec-17	30-May-18	117	
D2.08.20.1000	Area 2 - 170 & CDOT Rdwys Drainage - 100% Design	124	124	05-Dec-17	30-May-18	117	Area 2 - 170 & CDOT Rowys Drainage - 100% Design
D2.08.20.1010	Area 2 - 170 & CDOT Rdwys Drainage - Prepare 100% Drainage Design	60	60	05-Dec-17	28-Feb-18	145	Area 2 - 170 & CDOT Rdwys Drainage - Prepare 100% Drainage Design
D2.08.20.1020	Area 2 - I70 & CDOT Rdwys Drainage - Drawing Production (CADD)	60	60	05-Dec-17	28-Feb-18	155	:Area;2 -: I70; & CDOT Rdwys Drainage: -: Drawing Production (CADD)
D2.08.20.1030	Area 2 - I70 & CDOT Rdwys Drainage - Special Provisions	20	20	01-Feb-18	28-Feb-18	145	☐ :Area;2 -:I70;& CDOT Rdwys Drainage -:Special Provisions
D2.08.20.1040	Area 2 - I70 & CDOT Rdwys Drainage - 100% Plan Package	5	5	01-Mar-18	07-Mar-18	145	I Area 2 - 170 & CDOT Rdwys Drainage - 100% Plan Package
D2.08.20.1070	Area 2 - I70 & CDOT Rdwys Drainage - QC / CJV / Interdiscipline	5	5	08-Mar-18	14-Mar-18	145	II Area 2 + 170 & CDOT Rdwys Drainage - QC / CJV / Interdiscipline
D2.08.20.1080	Area 2 - I70 & CDOT Rdwys Drainage - Finalize 100% Design	5	5	24-Apr-18	30-Apr-18	117	Area 2 - 170 & CDOT Rdwys Drainage - Finalize 100% Design
D2.08.20.1090	Area 2 - I70 & CDOT Rdwys Drainage - Submit Final (100% Level) Plan Package to CJV	0	0		30-Apr-18	117	. ♦ Area 2 - 170 & CDOT Rowys Drainage - Submit Final (100% Level) Plan Package to CJV
D2.08.20.1100	Area 2 - I70 & CDOT Rdwys Drainage - CJV Document Processing	5	5	01-May-18	07-May-18	117	I Area 2 - 170 & CDOT Rdwys Drainage - CJV Document Processing
	, and the second			,	,		
ciping Level of Effect	Demoising Work						
aining Level of Effort	Remaining Work	CEN	ITR/	AL 70			© Central 70
al Level of Effort	Critical Remaining Work		age 158 o				Front Range
al Work ♦ ♦	Milestone	1.0	290 100 U	. 000		1	TI OTIC MAINE

Activity ID		Activity Name	Orgl Dur	Rem Dui	Start	Finish	Total Float 20	
	D2.08.20.1110	Area 2 - I70 & CDOT Rdwys Drainage - Submit Final (100% Level) Plan Package to CDOT	0	0		07-May-18	117	♦ Area 2 - 170 & CDOT Rdwys;Drainage - Submit Final (100% Level) Plan Package to CDOT
	D2.08.20.1120	Area 2 - I70 & CDOT Rdwys Drainage - CDOT 100% Review	15	15	08-May-18	29-May-18	117	. □ Area,2:-:170;& CDOT Rdwys Drainage -: CDOT; 100% Review
	D2.08.20.1130	Area 2 - I70 & CDOT Rdwys Drainage - Comment Resolution Meeting (Mandatory)	1	1	30-May-18	30-May-18	117	t :Area:2:-170:& CDOT Rdwys Drainage - Comment:Resolution Meeting (Mandatory)
	Area 2 - I-70 and CDOT F	Roadways Drainage Release for Construction (RFC)	61	61	23-May-18	17-Aug-18	175	
	D2.08.30.1010	Area 2 - I70 & CDOT Rdwys Drainage - Release for Construction (RFC)	61	61	23-May-18	17-Aug-18	175	Area 2 - I70 & CDOT Rdwys Drainage - Release for Construction (RFC)
	D2.08.30.1000	Area 2 - I70 & CDOT Rdwys Drainage - Design/Drawings Revisions	10	10	23-May-18	06-Jun-18	117	🗓 Area 2 - 170 & CDOT Rowys Drainage - Design/Drawings Revisions
	D2.08.30.1020	Area 2 - I70 & CDOT Rdwys Drainage - Update Special Provisions	5	5	31-May-18	06-Jun-18	117	II Area 2 - 170 & CDOT Rowys Drainage - ⊎pdate Special Provisions
	D2.08.30.1030	Area 2 - I70 & CDOT Rdwys Drainage - RFC Documents	10	10	07-Jun-18	20-Jun-18	117	1 Area 2 - 170 & CDOT Rowys Drainage - RFC Documents
	D2.08.30.1060	Area 2 - I70 & CDOT Rdwys Drainage - QC / CJV / Interdiscipline	5	5	21-Jun-18	27-Jun-18	117	II Area 2:- 170 & CDOT Rdwys Drainage - QC / CJV / Interdiscipline
	D2.08.30.1070	Area 2 - I70 & CDOT Rdwys Drainage - Finalize RFC Package	10	10	28-Jun-18	12-Jul-18	117	🗓 Area 2 - 170 & CDOT Rdwys Drainage - Finalize RFC Package
	D2.08.30.1080	Area 2 - I70 & CDOT Rdwys Drainage - Release for Construction (RFC) Submittal to CJV	0	0		12-Jul-18	117	◆ Area 2 - 170 & CDOT Rdwys Drainage - Release for Construction (RFC) Submittal to CJV
	D2.08.30.1090	Area 2 - I70 & CDOT Rdwys Drainage - CJV Document Processing	5	5	13-Jul-18	19-Jul-18	117	II: Area 2 - 170 & CDOT Rowys Drainage - CJV Document Processing
	D2.08.30.1100	Area 2 - I70 & CDOT Rdwys Drainage - Release for Construction (RFC) Submittal to CDOT	0	0		19-Jul-18	117	♦ Area 2 - 170 & CDOT Rdwys Drainage - Release for Construction (RF¢); Submittal to СФФТ
	D2.08.30.1110	Area 2 - I70 & CDOT Rdwys Drainage - CDOT RFC Review	15	15	20-Jul-18	09-Aug-18	117	☐ Area 2 - 170 & CDOT Rdwys Drainage - CDOT RFC Review
	D2.08.30.1120	Area 2 - 170 & CDOT Rdwys Drainage - Comment Resolution Meeting	1	1	10-Aug-18	10-Aug-18	175	I Area 2 + I70 & CDOT Rdwys: Drainage + Comment Resolution Meeting
	D2.08.30.1130	Area 2 - 170 & CDOT Rdwys Drainage - Acceptance	0	0		10-Aug-18	175	♦ Area 2 - 170 & CDOT Rdwys Drainage - Acceptance
	D2.08.30.1140	Area 2 - 170 & CDOT Rdwys Drainage - Final	5	5	13-Aug-18	17-Aug-18	175	I: Area 2 - 170 &:CDOT;Rdwys Drainage - Final
	D2.08.30.1150	Area 2 - I70 & CDOT Rdwys Drainage - RFC Documents to Field	0	0	- re ring re	17-Aug-18	175	♦ Area 2 - I70 & CDOT Rdwys Drainage - RFC Documents to Field
	Area 2 - Local Streets Drain	nage	180	180	05-Dec-17	17-Aug-18	117	
	Area 2 - Local Streets Dr	rainage Final (100% Level) Plan Package	124	124	05-Dec-17	30-May-18	129	
	D2.10.20.1000	Area 2 - Local Streets Drainage - 100% Design	124	124	05-Dec-17	30-May-18	129	Area 2:-Local Streets Drainage -: 100% Design:
	D2.10.20.1010	Area 2 - Local Streets Drainage - Prepare 100% Drainage Design	60	60	05-Dec-17	28-Feb-18	157	: Area:2 - Local Streets Drainage - Prepare: 100% Drainage Design
	D2.10.20.1020	Area 2 - Local Streets Drainage - Drawing Production (CADD)	60	60	05-Dec-17	28-Feb-18	167	: Area:2 - Local Streets Drainage - Drawing Production (CADD)
	D2.10.20.1030	Area 2 - Local Streets Drainage - Special Provisions	20	20	01-Feb-18	28-Feb-18	157	日 :Area;2 -;Lpcal Streets Drainage -; Special Provisions:
	D2.10.20.1040	Area 2 - Local Streets Drainage - 100% Plan Package	5	5	01-Mar-18	07-Mar-18	157	Il Aréa 2 - Local Streets:Dráinage - 100% Plan Package
	D2.10.20.1070	Area 2 - Local Streets Drainage - QC / CJV / Interdiscipline	5	5	08-Mar-18	14-Mar-18	157	III Area 2 - Local Streets Drainage - QC / CJV / Interdiscipline
	D2.10.20.1080	Area 2 - Local Streets Drainage - Finalize 100% Design	5	5	24-Apr-18	30-Apr-18	129	1 Aréa 2 - Local Streets Drainage - Finalize 100% Design
	D2.10.20.1090	Area 2 - Local Streets Drainage - Submit Final (100% Level) Plan Package to CJV	0	0		30-Apr-18	129	♦ Aréa:2 - Local Streets Drainage - Submit Final (100% Lével) Plan Package to CJV:
	D2.10.20.1100	Area 2 - Local Streets Drainage - CJV Document Processing	5	5	01-May-18	07-May-18	129	Il: Area 2 - Local Streets; Drainage - CJV: Document Processing;
	D2.10.20.1110	Area 2 - Local Streets Drainage - Submit Final (100% Level) Plan Package to CDOT	0	0		07-May-18	129	♦ Area 2 - Local Streets; Drainage - Submit Final (100%; Level) Plan Package; to CDOT
	D2.10.20.1120	Area 2 - Local Streets Drainage - CDOT 100% Review	15	15	08-May-18	29-May-18	129	. □ Area 2- Local Streets Drainage - CDOT 100% Review
	D2.10.20.1130	Area 2 - Local Streets Drainage - Comment Resolution Meeting (Mandatory)	1	1	30-May-18	30-May-18	129	l: Area 2 - Local Streets Drainage - Comment Resolution Meeting (Mandatory)
	Area 2 - Local Streets Dr	rainage Release for Construction (RFC)	61	61	23-May-18	17-Aug-18	117	
	D2.10.30.1010	Area 2 - Local Streets Drainage - Release for Construction (RFC)	61	61	23-May-18	17-Aug-18	117	Area 2 - Local Streets Drainage - Release for Construction (RFC)
	D2.10.30.1000	Area 2 - Local Streets Drainage - Design/Drawings Revisions	10	10	23-May-18	06-Jun-18	129	Aréa 2 - Local Streets Dráinage - Desigh/Drawings Revisions
	D2.10.30.1020	Area 2 - Local Streets Drainage - Update Special Provisions	5	5	31-May-18	06-Jun-18	129	Aréa 2 - Local Streets: Drainage - Update Spécial Provisions
	D2.10.30.1030	Area 2 - Local Streets Drainage - RFC Documents	3	3	07-Jun-18	11-Jun-18	129	1 Area 2 - Local Streets Drainage - RFC Documents
	D2.10.30.1060	Area 2 - Local Streets Drainage - QC / CJV / Interdiscipline	5	5	12-Jun-18	18-Jun-18	129	I. Area 2 - Local Streets Drainage - QC / CJV / Interdiscipline
	D2.10.30.1070	Area 2 - Local Streets Drainage - Finalize RFC Package	5	5	19-Jun-18	25-Jun-18	129	I: Area 2:- Local Streets Drainage:-Finalize RFC Package:
	D2.10.30.1080	Area 2 - Local Streets Drainage - Release for Construction (RFC) Submittal to CJV	0	0		25-Jun-18	129	◆ Area 2:- Local Streets Drainage:- Release for Construction (RFC) Submittal to CJV
	D2.10.30.1090	Area 2 - Local Streets Drainage - CJV Document Processing	5	5	26-Jun-18	02-Jul-18	129	I : Area: 2 - : Local Streets Drainage - CJV: Document Processing
	D2.10.30.1100	Area 2 - Local Streets Drainage - Release for Construction (RFC) Submittal to CDOT	0	0		02-Jul-18	129	♦ Aréa 2 - Lo¢al Streets Drainage - Release for Construction (RFC) Submittal to CDOT
	D2.10.30.1110	Area 2 - Local Streets Drainage - CDOT RFC Review	15	15	20-Jul-18	09-Aug-18	117	☐ Area 2 - Local Streets Dráinage - CDOT RFC Review
		T						
Re	maining Level of Effort	Remaining Work	CEN	JTP.	AL 70			co ♥ Central 70
Act	ual Level of Effort	Critical Remaining Work						
Act	ual Work 🔷 🔸	▶ Milestone		age 159 (Front Range
	•		TASK	filter: All	Activities			Mobility Group

	Activity Name	Orgl Dur F	. Ioni Dui	Start	Finish	Float 2017	2018 2019 2020 2021 2022 2023
D2.10.30.1120	Area 2 - Local Streets Drainage - Comment Resolution Meeting	1	1	10-Aug-18	10-Aug-18	117	I Area 2 - Local Streets Drainage - Comment Resolution Meeting
D2.10.30.1130	Area 2 - Local Streets Drainage - Acceptance	0	0		10-Aug-18	117	♦ Area 2 - Local Streets Drainage - Acceptance
D2.10.30.1140	Area 2 - Local Streets Drainage - Acceptance Area 2 - Local Streets Drainage - Final	5	5	13-Aug-18	17-Aug-18	117	Area 2 - Local Streets Drainage - Final
D2.10.30.1150	Area 2 - Local Streets Drainage - Timal Area 2 - Local Streets Drainage - RFC Documents to Field	0	0	13-Aug-16	17-Aug-18	117	Area 2 - Local/Streets Drainage - RFC Documents to Field
Area 2 - Interim Drainage Re	· · · · · · · · · · · · · · · · · · ·	116	116	19-Feb-18	01-Aug-18	87	Area 2 - Local Streets whallage - 11 C Documents to held
Area 2 - Interim Drainage Ro		48	48	19-Feb-18	25-Apr-18	97	
D2.01.20.1000	Area 2 - Local Streets Drainage - Area 1 - Interim Drainage Report 100%	48	48	19-Feb-18	25-Apr-18	97	Area;2; -Local Streets Drainage; -Area;1; - Interim Drainage;Report 100%;Submittal
	Submittal			10 1 00 10	20 / (р) 10		
D2.01.20.1010	Area 2 - Interim Drainage Report - Prepare 100% Interim Drainage Report	20	20	19-Feb-18	16-Mar-18	97	📋 Area 2 - Interim Drainage Report - Prepare 100% Interim Drainage Report
D2.01.20.1020	Area 2 - Interim Drainage Report - QC / CJV / Interdiscipline	5	5	19-Mar-18	23-Mar-18	97	I. Area 2 - Interim Drainage Report - QC/CJV / Interdiscipline
D2.01.20.1050	Area 2 - Interim Drainage Report - Finalize	3	3	26-Mar-18	28-Mar-18	97	II Area 2 - Interim Drainage Report - Finalize
D2.01.20.1060	Area 2 - Interim Drainage Report - Draft Drainage Report Submittal	0	0		28-Mar-18	97	♦ 'Area:2'-'Intérim Drainage Report'-'Draft Drainage Report'Submittal
D2.01.20.1070	Area 2 - Interim Drainage Report - CJV Document Processing	5	5	29-Mar-18	04-Apr-18	97	II Area 2 - Interim Drainage Report - CJV Document Processing
D2.01.20.1080	Area 2 - Interim Drainage Report - Submit Draft 100% Interim Drainage Report	0	0		04-Apr-18	97	♦ Area 2 - Interim Drainage Report - Submit Draft 100% Interim Drainage Report to CDOT / COD
D0 01 00 1000	to CDOT / COD	45	1.5	0F A 10	OF Ann 10	97	B Martin Datitud Datitud Datitud Datitud CDOT/CODD Datitud 4000/
D2.01.20.1090	Area 2 - Interim Drainage Report - CDOT / COD Review - 100%	15	15	05-Apr-18	25-Apr-18	97	☐ 'Area:2:- Interim Drainage Report:- CDOT://COD:Review - 100%
D2.01.20.1100	Area 2 - Interim Drainage Report - Comment Resolution Meeting (Optional)	1	1	25-Apr-18	25-Apr-18	97	l Area:2:-Interim Drainage Report:-Comment Resolution Meeting (Optional):
Area 2 - Interim Drainage	Report - RFC Submittal	68	68	26-Apr-18	01-Aug-18	87	
D2.01.30.1000	Area 2 - Interim Drainage Report - Incorporate Comments / Revise Interim Drainage Report	10	10	26-Apr-18	09-May-18	97	🟮 Area 2 - Interim Drainage Report - Incorporate Comments / Revise Interim Drainage Report
D2.01.30.1010	Area 2 - Interim Drainage Report - QC / CJV / Interdiscipline	5	5	10-May-18	16-May-18	97	IL Area 2 - Interim Drainage Report - QC / CJV / Interdiscipline
D2.01.30.1040	Area 2 - Interim Drainage Report - Finalize	3	3	17-May-18	21-May-18	97	I. Area 2 - Interim Drainage Report - Finalize
D2.01.30.1050	Area 2 - Interim Drainage Report - Interim Drainage Report RFC Submittal	0	0		21-May-18	97	♠ Area 2 - Interim Drainage Report - Interim Drainage Report RFC Submittal
				00.14			
D2.01.30.1060	Area 2 - Interim Drainage Report - CJV Document Processing	5	5	22-May-18	29-May-18	97	It :Area;2;-:Interim Drainage Report;-:CJV Document;Processing
D2.01.30.1070	Area 2 - Interim Drainage Report - Submit Draft Final Drainage Report to CDOT / COD	0	0		29-May-18	97	. ♦ Area;2:-Interim Drainage Report:-Submit Draft Final Drainage Report to CDOT:/COD
D2.01.30.1080	Area 2 - Interim Drainage Report - CDOT / COD Review - RFC	15	15	30-May-18	19-Jun-18	97	□: Area 2 - Interim Drainage Report - CDOT / COD Review - RFC
D2.01.30.1090	Area 2 - Interim Drainage Report - Comment Resolution Meeting (Optional)	1	1	19-Jun-18	19-Jun-18	97	I։ Area 2 ։ Interim Drainage Report - Comment Resolution Meeting (Optional)։
D2.01.30.1100	Area 2 - Interim Drainage Report - Incorporate Comments / Revise Interim Drainage Report (RFC)	5	5	20-Jun-18	26-Jun-18	97	lt: Area;2;- Interim Drainage Report;- Incorporate Comments / Revise Interim Drainage Report (RFC)
D2.01.30.1110	Area 2 - Interim Drainage Report - Interim Drainage Report RFC Submittal	0	0		26-Jun-18	97	. ♦ Area;2;- Interim Drainage Report;- Interim Drainage Report; RFC Submittal
D2.01.30.1120	Area 2 - Interim Drainage Report - CJV Document Processing	5	5	27-Jun-18	03-Jul-18	97	☐ : Area 2 -: Interim Drainage: Report -: CJV: Document; Processing: ☐ : Area 2 -: Interim Drainage: Report -: CJV: Document; Processing:
D2.01.30.1130	Area 2 - Interim Drainage Report - Submit Interim Drainage Report (RFC) to	0	0		18-Jul-18	87	📤 Area 2 է Interim Drainage Report է Sübmit Interim Drainage Report (RFC); to CDOT / COD
D2.01.30.1140	CDOT / COD Area 2 - Interim Drainage Report - CDOT / COD Approval - Interim Drainage	10	10	19-Jul-18	01-Aug-18	87	. ☐ :Area 2 -:Interim Drainage:Report -: CDQT; /:QQD Approval -: Interim Drainage:Report;(RF¢);
D2.01.30.1150	Report (RFC) Area 2 - Interim Drainage Report - Interim Drainage Report (RFC) Approval	0	0		01-Aug-18	87	♦ Area 2 - Interim Drainage;Report - Interim Drainage;Report (RFC) Apptoval
Area 2 - Interim Water Quali	ity Panast	106	106	19-Feb-18	18-Jul-18	87	
	uality Report - 100% Submittal	48	48	19-Feb-18	25-Apr-18	87	
D2.02.20.1000	A2 Interim Water Quality - Area 2 - Interim Water Quality Report 100% Submittal	48	48	19-Feb-18	25-Apr-18	87	A2 Interim Water Quality - Area 2 - Interim Water Quality Report 100% Submittal
D2.02.20.1010	A2 Interim Water Quality - Prepare 100% Interim Water Quality Report	20	20	19-Feb-18	16-Mar-18	87	□ A2 Interim Water Quality - Prepare 100% Interim Water Quality Report
D2.02.20.1020	A2 Interim Water Quality - QC / CJV / Interdiscipline	5	5	19-Mar-18	23-Mar-18	87	I. A2 Interim Water Quality - QC / CJV / Interdiscipline
D2.02.20.1050	A2 Interim Water Quality - Finalize	3	3	26-Mar-18	28-Mar-18	87	I A2 Interim Water Quality - Finalize
D2.02.20.1060	A2 Interim Water Quality - Draft Water Quality Report Submittal	0	0		28-Mar-18	87	. ♦ A2 Interim Water Quality - Draft Water Quality Report Submittal
D2.02.20.1070	A2 Interim Water Quality - CJV Document Processing	5	5	29-Mar-18	04-Apr-18	87	🐧 : A2: Interim Water Quality - CJV Document Processing:
D2.02.20.1080	A2 Interim Water Quality - Submit Draft 100% Interim Water Quality Report to	0	0		04-Apr-18	87	♦: A2:Interim Water Quality - Submit Draft:100% Interim:Water Quality:Report to CDOT:/ COD:
D2.02.20.1090	CDOT / COD A2 Interim Water Quality - CDOT / COD Review - 100%	15	15	05-Apr-18	25-Apr-18	87	☐ A2 Interim;Water Quality - CDQT/CQD Review:-100%
		10		00 / ipi 10	/ ipi 10	<u> </u>	יייייייייייייייייייייייייייייייייייייי

Page 160 of 399
TASK filter: All Activities

Actual Work

♦ Milestone



□ D2.02.30.1000 A □ D2.02.30.1010 A □ D2.02.30.1040 A □ D2.02.30.1050 A	A2 Interim Water Quality - Comment Resolution Meeting (Optional) Report - RFC Submittal A2 Interim Water Quality - Incorporate Comments / Revise Interim Water Quality Report	1	1	25-Apr-18	25-Apr-18	87	J S J J J A J J A J J A J J J J J J J S J J J J
D2.02.30.1000 D2.02.30.1010 D2.02.30.1040 D2.02.30.1050 A	A2 Interim Water Quality - Incorporate Comments / Revise Interim Water Quality				_0 / tp: 10	٥, ا	Az internin water adatity - dominient resolution integring (Optional)
D2.02.30.1000 D2.02.30.1010 D2.02.30.1040 D2.02.30.1050 A	A2 Interim Water Quality - Incorporate Comments / Revise Interim Water Quality		F0	00 Amu 10	40 1.40	0.7	······································
D2.02.30.1010 A D2.02.30.1040 A D2.02.30.1050 A		58 10	58 10	26-Apr-18 26-Apr-18	18-Jul-18 09-May-18	87 87	1 A2 Lathrim Water Ouglitis: Incorporate Commonste! Povide lathrim Water Ouglitis Becont
D2.02.30.1040 A D2.02.30.1050 A	ricport	10	10	20-Apr-10	09-1VIAy-10	07	
D2.02.30.1050 A	A2 Interim Water Quality - QC / CJV / Interdiscipline	5	5	10-May-18	16-May-18	87	II: A2 Interim Water Quality: QC://CJV / Interdiscipline
_	A2 Interim Water Quality - Finalize	3	3	17-May-18	21-May-18	87	I: A2 Interim Water Quality:-Finalize
	A2 Interim Water Quality - Interim Water Quality Report RFC Submittal	0	0		21-May-18	87	♦ A2 Interim Water Quality - Interim Water Quality Report RFC Submittal
D2.02.30.1060 A	A2 Interim Water Quality - CJV Document Processing	5	5	22-May-18	29-May-18	87	
	A2 Interim Water Quality - Submit Draft Final Water Quality Report to CDOT /	0	0		29-May-18	87	♦ A2 Interim Water Quality - Submit Draft Final Water Quality Report to CDOT / COD
D2.02.30.1080 A	A2 Interim Water Quality - CDOT / COD Review - RFC	15	15	30-May-18	19-Jun-18	87	☐: A2 Interim Water Quality: -CDOT/ COD Review - R.F.C
D2.02.30.1090 A	A2 Interim Water Quality - Comment Resolution Meeting (Optional)	1	1	19-Jun-18	19-Jun-18	87	I: A2 Interim Water Quality;-;Comment;Resolution Meeting;(Optional);
	A2 Interim Water Quality - Incorporate Comments / Revise Interim Water Quality Report (RFC)	5	5	20-Jun-18	26-Jun-18	87	Il: A2 Interim Water Quality - Incorporate Comments / Revise Interim Water Quality Report (RFC)
	A2 Interim Water Quality - Interim Water Quality Report RFC Submittal	0	0		26-Jun-18	87	♦ :A2 Interim;Water;Quality; Interim Water;Quality Report;RFC;Submittal
D2.02.30.1120 A	A2 Interim Water Quality - CJV Document Processing	5	5	27-Jun-18	03-Jul-18	87	A2:Interim Water Quality - CJV:Document Processing:
	A2 Interim Water Quality - CoV Bocument Frocessing A2 Interim Water Quality - Submit Interim Water Quality Report (RFC) to CDOT	0	0	27-3011-16	03-Jul-18	87	A2:Interint Water, Quality - Cov. Document, Frocessing. A2:Interim Water, Quality - Submit Interim: Water Quality: Report (RFC) to CDOT: / COD:
	COD				00-001-10		Azinterini water adamy radonit merini water adamy report (i ii o) to obori, oob
	A2 Interim Water Quality - CDOT / COD Approval - Interim Water Quality Report (RFC)	10	10	05-Jul-18	18-Jul-18	87	A2 Interim Water Quality: CDOT/ COD:Approval - Interim Water Quality Report (RFC)
D2.02.30.1150 A	A2 Interim Water Quality - Interim Water Quality Report (RFC) Approval	0	0		18-Jul-18	87	♦ A2 Interim Water Quality:- Interim Water Quality Report (RFC) Approval
Area 2 - Temporary Drainage Plans	s - Phase 1	106	106	03-Nov-17	05-Apr-18	92	
Area 2 - Temporary Drainage Pla		48	48	03-Nov-17	15-Jan-18	92	
	A2 Temp Drainage Plans - Area 2 - Temporary Drainage Plans - Phase 1, Stage 1 100% Submittal	48	48	03-Nov-17	15-Jan-18	92	A2 Temp Dráinage Plans - Area 2:- Temporary Drainage Plans - Phase 1, Stage 1 100% Submittal
	A2 Temp Drainage Plans - Prepare 100% Temporary Drainage Plans - Phase 1, Stage 1	20	20	03-Nov-17	04-Dec-17	92	🔲 A2 Temp Drainage Plans - Prepare 100% Temporary Drainage Plans - Phase 1, Stage 1
D2.11.20.1020 A	A2 Temp Drainage Plans - QC / CJV / Interdiscipline	5	5	05-Dec-17	11-Dec-17	92	II. A2 Temp Drainage Plans - QC / CUV / Interdiscipline
	A2 Temp Drainage Plans - Finalize	3	3	12-Dec-17	14-Dec-17	92	II. A2 Temp:Drainage Plans:-Finalize
	A2 Temp Drainage Plans - Temporary Drainage Plans - Phase 1, Stage 1 Submittal	0	0		14-Dec-17	92	À2 Temp Drainage Plans - Temporary Drainage Plans - Phase 1, Stage 1, Submittal
■ D2.11.20.1070 A	A2 Temp Drainage Plans - CJV Document Processing	5	5	15-Dec-17	21-Dec-17	92	II: A2 Temp: Drainage Plans -; CJV Document Processing
	A2 Temp Drainage Plans - Submit Temporary Drainage Plans - Phase 1, Stage 1 to CDOT / COD	0	0		21-Dec-17	92	A2 Tempi Drainage Plans - Submit Temporary Drainage Plans - Phase 1, Stage 1 to CDOT / COD :
D2.11.20.1090 A	A2 Phase 1 Temp Drainage Plans - CDOT / COD Review - 100%	15	15	22-Dec-17	15-Jan-18	92	□: A2 Phase 1 Temp:Drainage Plans:∹CDOT:/ COD; Review - 100%
■ D2.11.20.1100 A	A2 Temp Drainage Plans - Comment Resolution Meeting (Optional)	1	1	15-Jan-18	15-Jan-18	92	II A2 Temp Drainage Plans:-Comment Resolution Meeting (Optional):
A see C. Terrore Business Busi	Phone 4 DEC Culturality I	F0.	F0	40 1 40	05 4 10	00	
Area 2 - Temporary Drainage Pla D2.11.30.1010	ans - Phase 1 - RFC Submittal A2 Temp Drainage Plans - Area 2 - Temporary Drainage Plans - Phase 1, Stage	58 58	58 58	16-Jan-18 16-Jan-18	05-Apr-18 05-Apr-18	92 92	A2:Temp Drainage Plans - Area 2 - Temporary Drainage Plans - Phase 1, Stage 1 RFC Submittal
	1 RFC Submittal	56	36	10-Jan-10	05-Api-16	92	Az remp Dramage Frans FARea 2 + remporary Dramage Frans - Franse 1, Stage 1 in FO Submittal
	A2 Temp Drainage Plans - Incorporate Comments / Revise Temporary Drainage Plans - Phase 1, Stage 1	10	10	16-Jan-18	29-Jan-18	92	□ :A2:Temp Drainage:Plans - Incorporate Comments / Révise Temporary Drainage Plans - Phase 1, Stage 1
■ D2.11.30.1020 A	A2 Temp Drainage Plans - QC / CJV / Interdiscipline	5	5	30-Jan-18	05-Feb-18	92	A2 Temp Drainage Plans - QC / CUV / Interdiscipline
D2.11.30.1050 A	A2 Temp Drainage Plans - Finalize	3	3	06-Feb-18	08-Feb-18	92	II. A2 Temp Drainage Plans-Finalize
	A2 Temp Drainage Plans - Temporary Drainage Plans - Phase 1, Stage 1 RFC Submittal	0	0		08-Feb-18	92	♦ A2 Temp Drainage Plans - Temporary Drainage Plans - Phase 1; Stage 1 RFC Submittal
	A2 Temp Drainage Plans - CJV Document Processing	5	5	09-Feb-18	15-Feb-18	92	■ A2 Temp Drainage Plans - CJV Document Processing
D2.11.30.1080 A	A2 Temp Drainage Plans - Submit Temporary Drainage Plans - Phase 1, Stage 1	0	0		15-Feb-18	92	♦ A2 Temp: Drainage Plans - Submit Temporary Drainage Plans - Phase 1, Stage 1 RFC to CDOT / COD
	RFC to CDOT / COD	15	15	16-Feb-18	08-Mar-18	92	🗎 A2; Temp Drainage Plans - CDOT / COD Review - RFC
	A2 Temp Drainage Plans - CDOT / COD Review - RFC A2 Temp Drainage Plans - Comment Resolution Meeting (Optional)	15 1	10	08-Mar-18	08-Mar-18	92	A2; temp Drainage Hans - CDOT / COD Review - H.C. A2:Temp Drainage Plans - Comment Resolution Meeting (Optional)
_	, ,		<u>'</u>				
-	A2 Temp Drainage Plans - Incorporate Comments / Revise Temp Drainage Plans - Phase 1, Stage 1(RFC)	5	5	09-Mar-18	15-Mar-18	92	II: A2 Temp Drainage Plans:- Inloorporate Comments / Revise Temp Drainage Plans - Phase 1, Stage 1 (RFC)
	A2 Temp Drainage Plans - Temporary Drainage Plans - Phase 1, Stage 1 RFC Submittal	0	0		15-Mar-18	92	♦ A2 Temp:Drainag e Plans:- Temporary Drainage Plans - Phase 1, Stage 1 RFC Submittal
D2.11.30.1130 A	A2 Temp Drainage Plans - CJV Document Processing	5	5	16-Mar-18	22-Mar-18	92	II: A2 Temp Drainage Plans - CJV Document:Processing
maining Level of Effort Rema	aining Work		ITD	ΛΙ 7 Ω			♣♥ Central 70
ual Level of Effort Critica	cal Remaining Work			AL 70			
ual Work ♦ Milest	stone		age 161 c	of 399 Activities			Front Range Mobility Group



	Activity Name	Orgl Dur F	Rem Dur	Start	Finish	Total Float	2017 2018 2019 2020 2021 2022 2023
D2.11.30.1140	A2 Temp Drainage Plans - Submit Temporary Drainage Plans - Phase 1, Stage 1 (RFC) to CDOT / COD	0	0		22-Mar-18	92	
D2.11.30.1150	A2 Temp Drainage Plans - CDOT / COD Approval - Temporary Drainage Plans - Phase 1, Stage 1 (RFC)	10	10	23-Mar-18	05-Apr-18	92	🗓 : A2: Temp Drainage Plans + CDOT / COD Approval - Temporary Drainage: Plans + Phase 1; Stage 1 (RFC)
D2.11.30.1160	A2 Temp Drainage Plans - Area 2 Temporary Drainage Plans - Phase 1, Stage 1 (RFC) Approval	0	0		05-Apr-18	92	♦ A2 Temp Drainage Plans - Area 2 Temporary Drainage Plans - Phase 1 , Stage 1 (RFC) Approval
Area 2 - Temporary Drainag	ge Plans - Phase 2	116	116	09-Jul-18	20-Dec-18	278	
Area 2 - Temporary Drain	inage Plans - Phase 2 - 100% Submittal	58	58	09-Jul-18	27-Sep-18	278	
D2.12.20.1000	A2 Temp Drainage Plans - Area 2 - Temporary Drainage Plans - Phase 2 100% Submittal	58	58	09-Jul-18	27-Sep-18	278	A2 Temp Drainage Plans - Area 2 - Temporary Drainage Plans - Phase 2 100% Submittal
D2.12.20.1010	A2 Temp Drainage Plans - Prepare 100% Temporary Drainage Plans - Phase 2	20	20	09-Jul-18	03-Aug-18	278	☐ A2:Temp Drainage Plans - Prepare 100% Temporary Drainage Plans - Phase 2
D2.12.20.1020	A2 Temp Drainage Plans - QC / CJV / Interdiscipline	5	5	06-Aug-18	10-Aug-18	278	II A2 Temp Drainage Plans - QC:/ CUV / Interdiscipline
D2.12.20.1050	A2 Temp Drainage Plans - Finalize	3	3	13-Aug-18	15-Aug-18	278	I A2 Temp Drainage Plans - Finalize
D2.12.20.1060	A2 Temp Drainage Plans - Temporary Drainage Plans - Phase 2 Submittal	0	0		15-Aug-18	278	♦ A2 Temp Drainagė Plans:- Temporary Drainagė Plans - Phase 2 Submittal
D2.12.20.1070	A2 Temp Drainage Plans - CJV Document Processing	5	5	16-Aug-18	22-Aug-18	278	I. A2 Temp Drainage Plans - CUV Document Processing
D2.12.20.1080	A2 Temp Drainage Plans - Submit Temporary Drainage Plans - Phase 2 to CDOT / COD	0	0		06-Sep-18	278	◆: A2: Temp Dr.ainag e Plans - Submit Temporary Drainage Plans - Phase: 2 to CDOT / COD
D2.12.20.1090	A2 Phase 2 Temp Drainage Plans - CDOT / COD Review - 100%	15	15	07-Sep-18	27-Sep-18	278	l⊒ A2 Phase 2 Temp Drainage Plans - CDOT / COD Review - 100%
D2.12.20.1100	A2 Temp Drainage Plans - Comment Resolution Meeting (Optional)	1	1	27-Sep-18	27-Sep-18	278	t A2 Temp Drainage Plans - Comment Resolution Meeting (Optional)
Area 2 - Temporary Drain	inage Plans - Phase 2 - RFC Submittal	58	58	28-Sep-18	20-Dec-18	278	
D2.12.30.1010	A2 Temp Drainage Plans - Area 2 - Temporary Drainage Plans - Phase 2 RFC Submittal	58	58	28-Sep-18	20-Dec-18	278	A2 Temp Drainage Plans - Area;2 - Temporany Drainage Plans - Phase 2 RF.C Submittal:
D2.12.30.1000	A2 Temp Drainage Plans - Incorporate Comments / Revise Temporary Drainage Plans - Phase 2	10	10	28-Sep-18	11-Oct-18	278	🗓 : A2 Temp Drainage Plans - Intorporate Comments: /:Revise:Temporary Drainage: Plans - Phase 2
D2.12.30.1020	A2 Temp Drainage Plans - QC / CJV / Interdiscipline	5	5	12-Oct-18	18-Oct-18	278	II: A2 Temp: Drainage Plans: -'QC /:CJV / Interdiscipline
D2.12.30.1050	A2 Temp Drainage Plans - Finalize	3	3	19-Oct-18	23-Oct-18	278	Il: A2 Temp Drainage Plans - Finalize
D2.12.30.1060	A2 Temp Drainage Plans - Temporary Drainage Plans - Phase 2 RFC Submittal	0	0		23-Oct-18	278	♦ A2 Temp Drainage Plans - Temporary Drainage Plans - Phase 2 RFC Submittal
D2.12.30.1070	A2 Temp Drainage Plans - CJV Document Processing	5	5	24-Oct-18	30-Oct-18	278	I A2 Temp Drainage Plans - CJV Document Processing
D2.12.30.1080	A2 Temp Drainage Plans - Submit Temporary Drainage Plans - Phase 2 RFC to CDOT / COD	0	0		30-Oct-18	278	♦ A2 Temp Drainage Plans - Submit Temporary Drainage Plans - Phase 2 RFC to CDOT / COD
D2.12.30.1090	A2 Temp Drainage Plans - CDOT / COD Review - RFC	15	15	31-Oct-18	20-Nov-18	278	D: A2 Temp Drainage Plans - CDOT/ COD Review - RFC
D2.12.30.1100	A2 Temp Drainage Plans - Comment Resolution Meeting (Optional)	1	1	20-Nov-18	20-Nov-18	278	I. A2 Temp Drainage Plans - Comment Resolution Meeting (Optional)
D2.12.30.1110	A2 Temp Drainage Plans - Incorporate Comments / Revise Temp Drainage Plans - Phase 2 (RFC)	5	5	21-Nov-18	29-Nov-18	278	I :A2:Temp Drainage:Plans + Incorporate Comments / Revise Temp Drainage:Plans - Phase 2 (RFC)
D2.12.30.1120	A2 Temp Drainage Plans - Temporary Drainage Plans - Phase 2 RFC Submittal	0	0		29-Nov-18	278	♦ A2:Temp Drainage:Plans - Temporary Drainage Plans - Phase 2 RFC Submittat
D2.12.30.1130	A2 Temp Drainage Plans - CJV Document Processing	5	5	30-Nov-18	06-Dec-18	278	II : A2 Temp Drainage Plans : CJV Document Processing
D2.12.30.1140	A2 Temp Drainage Plans - Submit Temporary Drainage Plans - Phase 2 (RFC) to CDOT / COD	0	0	00110110	06-Dec-18	278	♦ A2 Temp Drainage Plans - Sübmit Temporary Drainage:Plans - Phase 2 (RFC) to CDOT / COD
D2.12.30.1150	A2 Temp Drainage Plans - CDOT / COD Approval - Temporary Drainage Plans - Phase 2 (RFC)	10	10	07-Dec-18	20-Dec-18	278	:II: A2 Temp: Drainage Plans - CDOT:/ COD:Approval + Temporary Drainage Plans:- Phase 2 (RFC)
D2.12.30.1160	A2 Temp Drainage Plans - Area 2 Temporary Drainage Plans - Phase 2 (RFC) Approval	0	0		20-Dec-18	278	❤ A2 Temp Dráinage Plans - Area 2 Temp orary Dráinage Plans - Priase 2 (RFC) Approval:
Area 2 Roadway	· · · · · · · · · · · · · · · · · · ·	265	265	28-Aug-17	13-Sep-18	99	
Stapleton Ave North & Sou	uth - Colorado to DRIR	201	201	28-Aug-17	13-Jun-18	163	
	South - Colorado to DRIR - Preliminary (30% Level) Plan Package	80	80	28-Aug-17	21-Dec-17	199	
R2.30.10-1000	Area 2 - Stapleton Ave - Receipt of New Survey Data	0	0		28-Aug-17	36	. ♦ Area 2-Stapleton Ave-Receipt of New Survey Data
R2.30.10-1020	Area 2 - Stapleton Ave - 30% Design	80	80	29-Aug-17	21-Dec-17	199	Area 2 - Stapleton Ave: - 30% Design;
R2.30.10-1010	Area 2 - Stapleton Ave - Horizontal & Vertical Geometry (GAD)	20	20	29-Aug-17	26-Sep-17	36	□: Area:2:- Stapleton Ave:- Horizontal & Vertical Geometry (GAD)
R2.30.10-1030	Area 2 - Stapleton Ave - Stapleton North & South Marking /Signing / Lighting / Signalization	20	20	27-Sep-17	24-Oct-17	155	☐: Area 2:- Stapleton Ave - Stapleton North & South Marking:/\$igning / Lighting / Signalization
R2.30.10-1040	Area 2 - Stapleton Ave - Prepare 100% Stapleton North & South Drainage Design	20	20	27-Sep-17	24-Oct-17	36	□: 'Area:2:- Stapleton Ave:- Prepare:100% Stapleton North & South Drainage Design
R2.30.10-1050	Area 2 - Stapleton Ave - Preliminary 30% Plan Package	20	20	27-Sep-17	24-Oct-17	36	🔲: 'Area;2:- Stapleton Ave:- Preliminary 30% Plan Package
R2.30.10-1060	Area 2 - Stapleton Ave - Proposed Finish Grade Surface	20	20	27-Sep-17	24-Oct-17	36	☐ Area 2:- Stapleton Ave - Proposed Finish Grade Surface
R2.30.10-1070	Area 2 - Stapleton Ave - Cross Sections	20	20	27-Sep-17	24-Oct-17	36	□ Area 2:- Stapleton Ave:- Cross Sections
R2.30.10-1080	Area 2 - Stapleton Ave - QC / CJV / Interdiscipline	5	5	25-Oct-17	31-Oct-17	36	II :Area 2 -: Stapleton Ave -; QC / CJV / Interdiscipline :
maining Level of Effort	Remaining Work						
ual Level of Effort	Critical Remaining Work	CEN	TRA	AL 70			Central 70
	Chilical Remaining Work		ge 162 o				Front Range
al Work ♦ ◆	◆ Milestone			Activities			Mobility Group



	Activity Name	J. g. Dui	Rem Dur	Start	Finish	Float 2017	7 2018 2019 2020 2021 2022 2023 S
R2.30.10-1110	Area 2 - Stapleton Ave - Finalize	10	10	01-Nov-17	14-Nov-17	36	D: Area 2 - Stapleton Ave - Finalize
R2.30.10-1120	Area 2 - Stapleton Ave - Preliminary (30% Level) Plan Package Submittal	0	0		14-Nov-17	36	♦ Area 2 - Stapleton Ave - Preliminary (30% Level) Plan Package Submittal:
■ R2.30.10-1130	Area 2 - Stapleton Ave - Stapleton North & South ITS Civil	20	20	15-Nov-17	14-Dec-17	120	☐ : Area 2 - Stapleton Ave - Stapleton North & South ITS Civil
R2.30.10-1140	Area 2 - Stapleton Ave - CJV Document Processing	5	5	15-Nov-17	21-Nov-17	115	Area 2 - Stapleton Ave - CJV Document Processing
R2.30.10-1150	Area 2 - Stapleton Ave - Submit Preliminary (30% Level) Plan Package to CDOT	-	0	10 1101 17	21-Nov-17	115	♦ Area 2 - Stapleton Ave - Submit Preliminary (30% Level)Plan Package to CDOT
R2.30.10-1160	Area 2 - Stapleton Ave - CDOT Review - 30%	15	15	22-Nov-17	14-Dec-17	115	□ Area 2 - Stapleton Ave - CDOT Review - 30%
R2.30.10-1100	Area 2 - Stapleton Ave - Comment Resolution Meeting (Optional)	1	1	14-Dec-17	14-Dec-17	115	I : Area 2 - Stapleton Ave - Comment Resolution Meeting (Optional)
112.00.10 1170	7100 2 Stapictor/We Comment resolution Westing (Optional)		•	14 000 17	14 000 17		
R2.30.10-1180	Area 2 - Stapleton Ave - Comment Incorporation / Dispostion	5	5	15-Dec-17	21-Dec-17	199	II. Area 2 - Stapleton Ave - Comment Incorporation / Dispostion
	h - Colorado to DRIR - Final (100% Level) Plan Package	102	102	15-Nov-17	11-Apr-18	163	
R2.30.20-1000	Area 2 - Stapleton Ave - 100% Design	102	102	15-Nov-17	11-Apr-18	163	Area 2 ÷ Stapleton Ave + 100% Design
R2.30.20-1010	Area 2 - Stapleton Ave - Drawing Production (CADD)	50	50	15-Nov-17	29-Jan-18	174	:Area:2:-:Stapleton Ave -: Drawing Production (CADD)
R2.30.20-1020	Area 2 - Stapleton Ave - Typica I Sections	20	20	15-Nov-17	14-Dec-17	120	🔲 : Area 2 - Stapleton Ave - Typical Sections
R2.30.20-1030	Area 2 - Stapleton Ave - Roadway Plans	20	20	01-Dec-17	29-Dec-17	174	☐ Area 2:- Stapleton Ave - Roadway Plans
R2.30.20-1040	Area 2 - Stapleton Ave - Ramps and Intersections	15	15	15-Dec-17	08-Jan-18	174	□ Area 2 - Stapleton Ave - Ramps and Intersections:
R2.30.20-1050	Area 2 - Stapleton Ave - Grading Plans	15	15	02-Jan-18	22-Jan-18	174	☐: 'Area 2:- Stapleton Ave:- Grading Plans
R2.30.20-1060	Area 2 - Stapleton Ave - Final Location of Guide Signs	0	0		08-Jan-18	189	♦ Area 2 - Stapleton Ave - Final Location of Guide Signs
R2.30.20-1070	Area 2 - Stapleton Ave - Special Provisions	10	10	09-Jan-18	22-Jan-18	179	🗓 ʿArea 2:- Stapleton Ave:- Special Provisions
R2.30.20-1080	Area 2 - Stapleton Ave - Wall Layout Plans	5	5	23-Jan-18	29-Jan-18	174	. II Area;2 - Stapleton Ave - Wall;Layout;Plans
R2.30.20-1090	Area 2 - Stapleton Ave - Details	5	5	23-Jan-18	29-Jan-18	174	II Area;2 - Stapleton Ave - Details
R2.30.20-1100	Area 2 - Stapleton Ave - Specifications	5	5	23-Jan-18	29-Jan-18	174	. II Area;2 -: Stapleton Ave -: Specifications:
R2.30.20-1110	Area 2 - Stapleton Ave - Testing and Inspection Program	5	5	23-Jan-18	29-Jan-18	174	I Area 2 - Stapleton Ave - Testing and Inspection Program
R2.30.20-1120	Area 2 - Stapleton Ave - Final Location of Retaining Walls	0	0		29-Jan-18	174	♦ Area 2 - Stapleton Ave - Final Location of Retaininng Walls
R2.30.20-1130	Area 2 - Stapleton Ave - Final Location of Sound Walls	0	0		29-Jan-18	174	♦ Area 2 - Stapleton Ave - Final Location of Sound Walls
R2.30.20-1140	Area 2 - Stapleton Ave - 100% Plan Package	10	10	30-Jan-18	12-Feb-18	174	Area 2 - Stapleton Ave - 100% Plan Package
R2.30.20-1170	Area 2 - Stapleton Ave - QC / CJV / Interdiscipline	5	5	13-Feb-18	19-Feb-18	174	II. Area 2:- Stapleton Ave:- QC:/ CJV / Interdiscipline
R2.30.20-1180	Area 2 - Stapleton Ave - Finalize 100% Design	5	5	20-Feb-18	26-Feb-18	174	II Area:2 - Stapleton Ave - Finalize 100% Design
R2.30.20-1190	Area 2 - Stapleton Ave - Submit Final (100% Level) Plan Package to CJV	0	0		26-Feb-18	174	♠ Area 2 - Stapleton Ave - Submit Final (100% Level) Plan Package to CJV
R2.30.20-1200	Area 2 - Stapleton Ave - CJV Document Processing	5	5	27-Feb-18	05-Mar-18	174	I Area 2 - Stapleton Ave - CJV Document Processing
R2.30.20-1210	Area 2 - Stapleton Ave - Submit Final (100% Level) Plan Package to CDOT	0	0	27 1 00 10	20-Mar-18	163	Area 2 - Stapleton Ave - Submit; Final; (100% Level); Plan Package to CDOT:
R2.30.20-1220	Area 2 - Stapleton Ave - CDOT Review - 100%	15	15	21-Mar-18	10-Apr-18	163	🗓 : Area 2 - Stapleton:Ave - CDOT Review - 100%
R2.30.20-1230	Area 2 - Stapleton Ave - Comment Resolution Meeting (Mandatory)	1	1	11-Apr-18	11-Apr-18	163	:I : Area 2 - Stapleton Ave - Comment Resplution Meeting (Mandatory):
Stapleton Ave North & South	h - Colorado to DRIR - Release for Construction (RFC)	49	49	05-Apr-18	13-Jun-18	163	
R2.30.30-1000	Area 2 - Stapleton Ave - Release for Construction (RFC)	49	49	05-Apr-18	13-Jun-18	163	Arba 2 - Stapleton Ave - Release for Construction (RRC)
R2.30.30-1010	Area 2 - Stapleton Ave - Design/Drawings Revisions	10	10	05-Apr-18	18-Apr-18	163	🖫 Area 2 - Stapleton Ave - Design/Drawings Revisions
R2.30.30-1020	Area 2 - Stapleton Ave - Update Special Provisions	5	5	12-Apr-18	18-Apr-18	163	II. Area 2 - Stapleton Ave Update Special Provisions
R2.30.30-1030	Area 2 - Stapleton Ave - RFC Documents	3	3	19-Apr-18	23-Apr-18	163	II. Area 2:- Stapleton Ave:- RFC Documents:
R2.30.30-1060	Area 2 - Stapleton Ave - QC Support	5	5	24-Apr-18	30-Apr-18	163	II Area 2 - Stapleton Ave - QC Support
R2.30.30-1070	Area 2 - Stapleton Ave - Finalize RFC Package	5	5	01-May-18	07-May-18	163	II Area 2 - Stapleton Ave - Finalize RFC Package
R2.30.30-1080	Area 2 - Stapleton Ave - Release for Construction (RFC) Submittal to CJV	0	0		07-May-18	163	◆ Area 2 - Stapleton Ave - Release for Construction (RFC) Submittal to CJV
R2.30.30-1090	Area 2 - Stapleton Ave - CJV Document Processing	5	5	08-May-18	14-May-18	163	II Area 2 - Stapleton Ave - CJV Document Processing
R2.30.30-1100	Area 2 - Stapleton Ave - Release for Construction (RFC) Submittal to CDOT	0	0		14-May-18	163	Area 2 - Stapleton Ave - Release for Construction (RFC) Submittal to CDOT
R2.30.30-1110	Area 2 - Stapleton Ave - CDOT Review - RFC	15	15	15-May-18	05-Jun-18	163	☐ Area 2 - Stapleton Ave - CDOT Review - RFC
R2.30.30-1110	Area 2 - Stapleton Ave - Comment Resolution Meeting	1	1	06-Jun-18	06-Jun-18	163	I Area 2 - Stapleton Ave - Comment Resolution Meeting
R2.30.30-1120	Area 2 - Stapleton Ave - Comment Resolution Meeting Area 2 - Stapleton Ave - Acceptance	0	0	00-0011-10	06-Jun-18	163	♦ Area 2 - Stapleton Ave - Gorillient Resolution Meeting
R2.30.30-1130	Area 2 - Stapleton Ave - Acceptance Area 2 - Stapleton Ave - Final RFC Package	5	5	07-Jun-18	13-Jun-18	163	
R2.30.30-1140	Area 2 - Stapleton Ave - Final Arc Package Area 2 - Stapleton Ave - RFC Documents to Field	0	0	01-Juli-10	13-Jun-18	163	Area 2 - Stapleton Ave - Final RFC Package Area 2 - Stapleton Ave - RFC Documents to Field
Area 2 Mainline Roadway Packa	· ·	218	218	03-Nov-17	13-Jun-18 13-Sep-18	78	▼ ALCA 4 T DIAMICIONAVE TINI & DUMINENIS IU FIEU
-	age ockage - Final (100% Level) Plan Package	174	174	03-Nov-17	13-Sep-16 12-Jul-18	78	
R2.10.20-1000	Area 2 - Mainline Roadway - 100% Design	174	174	03-Nov-17	12-Jul-18	78	Area 2 - Mainline Roadway - 100% Design
R2.10.20-1000	Area 2 - Mainline Roadway - Too% Design Area 2 - Mainline Roadway - Typical Sections				31-Jan-18	86	Area; 2 - Mainline Roadway - Typical Sections:
R2.10.20-1020 R2.10.20-1010	Area 2 - Mainline Roadway - Typical Sections Area 2 - Mainline Roadway - Drawing Production (CADD)	130	130	03-Nov-17	21-May-18	78	Area:2 - Mainline:Roadway - Typical Sections: Area 2 - Mainline Roadway - Drawing Production (CADD)
		130	130 40	15-Nov-17	14-Feb-18	86	Area 2 - Mainline Roadway - Drawing Production (CADD)
R2.10.20-1030	Area 2 - Mainline Roadway - Roadway Plans	40		19-Dec-17		00	на Агеа 2 - Маілііле Ноафway - Ноафway Plans На Агеа 2 - Mainline Roadway - Ramps and Intersections
R2.10.20-1040	Area 2 - Mainline Roadway - Ramps and Intersections	40	40	01-Feb-18	28-Mar-18 25-Apr-18	00	Area;2;-:Mainline;Roadway - Ramips and intersections: Area;2;-:Mainline;Roadway - Grading Plans;
R2.10.20-1050	Area 2 - Mainline Roadway - Grading Plans	30	30	15-Mar-18			

Actual Work ◆ Milestone

Page 163 of 399 TASK filter: All Activities





		Activity Name	Orgl Dur	Rem Dur	Start	Finish	Total
	R2.10.20-1070	Area 2 - Mainline Roadway - Special Provisions	20	20	29-Mar-18	25-Apr-18	96 Area:2:- Mainline:Roadway - Special Provisions
	R2.10.20-1080	Area 2 - Mainline Roadway - Wall Layout Plans	20	20	12-Apr-18	09-May-18	86 🗎 Area 2 - Mairlline Roadway - Wall Layout Plans
	R2.10.20-1090	Area 2 - Mainline Roadway - Details	20	20	12-Apr-18	09-May-18	86
	R2.10.20-1100	Area 2 - Mainline Roadway - Specifications	20	20	12-Apr-18	09-May-18	86 Area 2 - Mainline Roadway - Specifications
	R2.10.20-1110	Area 2 - Mainline Roadway - Testing and Inspection Program	20	20	12-Apr-18	09-May-18	86 Area 2 - Mainline Roadway - Testing and Inspection Program
	R2.10.20-1060	Area 2 - Mainline Roadway - Final Location of Guide Signs	0	0		26-Apr-18	95 ; ♦ 'Area;2;- Mainline;Roadway + Final Location of; Guide; Signs
	R2.10.20-1120	Area 2 - Mainline Roadway - Final Location of Retaining Walls	0	0		09-May-18	86 . Area 2 - Mainline Roadway: Final Location of Retaining Walls
		Thou 2 Manimo Housing, Think 2004, 61 Housing Hand				oo may to	
	R2.10.20-1130	Area 2 - Mainline Roadway - Final Location of Sound Walls	0	0		09-May-18	86
	R2.10.20-1140	Area 2 - Mainline Roadway - 100% Plan Package	5	5	22-May-18	29-May-18	78 II Area 2:- Mainline Roadway - 100% Plan Package
	R2.10.20-1170	Area 2 - Mainline Roadway - QC / CJV / Interdiscipline	5	5	30-May-18	05-Jun-18	78 I Area 2 - Mainline Roadway - QC / CJV / Interdiscipline
	R2.10.20-1180	Area 2 - Mainline Roadway - Finalize 100% Design	5	5	06-Jun-18	12-Jun-18	78 1 Area 2 - Mainline Roadway - Finalize 100% Design
	R2.10.20-1190	Area 2 - Mainline Roadway - Submit Final (100% Level) Plan Package to CJV	0	0	00 0011 10	12-Jun-18	78
	112.10.20-1130	Alea 2 - Mailline Hoadway - Submit Final (100% Level) Flam Fackage to Sov				12-0011-10	70
H	R2.10.20-1200	Area 2 - Mainline Roadway - CJV Document Processing	5	5	13-Jun-18	19-Jun-18	78 ;II: Area 2: Mainline Roadway - CJV:Document Processing
	R2.10.20-1210	Area 2 - Mainline Roadway - Submit Final (100% Level) Plan Package to CDOT	0	0	10 0011 10	19-Jun-18	78 Area 2 - Mainline Roadway - Submit Final (100% Level) Plan Package:td CDOT
	M2.10.20-1210	Alea 2 - Maillille Hodoway - Submit Final (100% Level) Flan Fackage to GDOT	0	0		19-3011-16	70 Alea 2 - Walline Hoduway - Gubhik Filial (100% Level) Flam Fathage it GDO1
	R2.10.20-1220	Area 2 - Mainline Roadway - CDOT Review - 100%	15	15	20-Jun-18	11-Jul-18	78
			1	1		12-Jul-18	**************************************
	R2.10.20-1230	Area 2 - Mainline Roadway - Comment Resolution Meeting (Mandatory)	' '	'	12-Jul-18	12-Jul- 10	78 Area 2 - Mainline Roadway - Comment Resolution Meeting (Mandatory)
Н	Aros 2 Mainline Posdway	Package - Release for Construction (RFC)	49	49	06-Jul-18	13-Sep-18	78
П		Area 2 - Mainline Roadway - Release for Construction (RFC)				•	78 Area 2 - Mainline Roadway - Release for Construction (RFC)
	R2.10.30-1000	, , ,	49	49	06-Jul-18	13-Sep-18	
	R2.10.30-1010	Area 2 - Mainline Roadway - Design/Drawings Revisions	10	10	06-Jul-18	19-Jul-18	
	R2.10.30-1020	Area 2 - Mainline Roadway - Update Special Provisions	5	5	13-Jul-18	19-Jul-18	78
	R2.10.30-1030	Area 2 - Mainline Roadway - RFC Documents	3	3	20-Jul-18	24-Jul-18	78 I. Area 2 - Mainline Roadway - RFC Documents
	R2.10.30-1060	Area 2 - Mainline Roadway - QC Support	5	5	25-Jul-18	31-Jul-18	78 I Area:2:-Mainline:Roadway - QC:Support:
	R2.10.30-1070	Area 2 - Mainline Roadway - Finalize RFC Package	5	5	01-Aug-18	07-Aug-18	78 I Aréa 2 - Mainline Roadway - Finalize RFC Package
	R2.10.30-1080	Area 2 - Mainline Roadway - Release for Construction (RFC) Submittal to CJV	0	0		07-Aug-18	78
	R2.10.30-1090	Area 2 - Mainline Roadway - CJV Document Processing	5	5	08-Aug-18	14-Aug-18	78 II. Area 2 - Mainline Roadway - CJV Document Processing
	R2.10.30-1100	Area 2 - Mainline Roadway - Release for Construction (RFC) Submittal to CDOT	0	0		14-Aug-18	78
	R2.10.30-1110	Area 2 - Mainline Roadway - CDOT Review - RFC	15	15	15-Aug-18	05-Sep-18	78 D Area 2 - Mainline Roadway - CDOT Review - RFC
	R2.10.30-1120	Area 2 - Mainline Roadway - Comment Resolution Meeting	1	1	06-Sep-18	06-Sep-18	78 1 Area 2 - Mainline Roadway - Comment Resolution Meeting
	R2.10.30-1130	Area 2 - Mainline Roadway - Acceptance	0	0		06-Sep-18	78 ♦ Aréa 2 - Mainline Roadway - Acceptance
	R2.10.30-1140	Area 2 - Mainline Roadway - Final RFC Package	5	5	07-Sep-18	13-Sep-18	78 I Area 2 Mainline Roadway Final RFC Package
	R2.10.30-1150	Area 2 - Mainline Roadway - RFC Documents to Field	0	0		13-Sep-18	78 ♦ Area 2 - Mainline Roadway - RFC Documents to Field
4	Area 2 Local Roadway Pack	age	210	210	03-Nov-17	31-Aug-18	70
П	Area 2 Local Roadway Pa	ackage - Final (100% Level) Plan Package	166	166	03-Nov-17	29-Jun-18	70
	R2.20.20-1000	Area 2 - Local Roadways - 100% Design	166	166	03-Nov-17	29-Jun-18	70 Area 2:- Local Roadways + 100% Design
	R2.20.20-1020	Area 2 - Local Roadways - Typical Sections	60	60	03-Nov-17	31-Jan-18	70 Area 2 - Local Roadways - Typical Sections
	R2.20.20-1010	Area 2 - Local Roadways - Drawing Production (CADD)	114	114	15-Nov-17	27-Apr-18	78 Area 2: Local Roadways - Drawing Production (CADD)
Н	R2.20.20-1010	Area 2 - Local Roadways - Brawling Froduction (CABB) Area 2 - Local Roadways - Roadway Plans	40		19-Dec-17	14-Feb-18	70 Area 2 - Local Roadways - Roadway Plans
				40			
	R2.20.20-1040	Area 2 - Local Roadways - Ramps and Intersections	40	40	01-Feb-18	28-Mar-18	70 Area 2 - Local Roadways - Ramps and Intersections
	R2.20.20-1050	Area 2 - Local Roadways - Grading Plans	30	30	15-Mar-18	25-Apr-18	70 Area 2:- Local Roadways - Grading Plans
	R2.20.20-1060	Area 2 - Local Roadways - Final Location of Guide Signs	0	0		28-Mar-18	100
	R2.20.20-1070	Area 2 - Local Roadways - Special Provisions	20	20	29-Mar-18	25-Apr-18	80 🔲 'Area 2'- Local Roadways - Special Provisions
	R2.20.20-1080	Area 2 - Local Roadways - Wall Layout Plans	20	20	12-Apr-18	09-May-18	70 Area 2 - Local Roadways - Wall Layout Plans
	R2.20.20-1090	Area 2 - Local Roadways - Details	20	20	12-Apr-18	09-May-18	70 Area 2 - Local Roadways - Details
	R2.20.20-1100	Area 2 - Local Roadways - Specifications	20	20	12-Apr-18	09-May-18	70 🔲 Area 2 - Local Roadways - Specifications
	R2.20.20-1110	Area 2 - Local Roadways - Testing and Inspection Program	20	20	12-Apr-18	09-May-18	70
	R2.20.20-1120	Area 2 - Local Roadways - Final Location of Retaining Walls	0	0		09-May-18	70 ♦ Area 2 - Local Roadways - Final Location of Retaining Walls
	_						
	R2.20.20-1130	Area 2 - Local Roadways - Final Location of Sound Walls	0	0		09-May-18	70 ♦ Area 2 - Local Roadways - Final Location of Sound Walls
	R2.20.20-1140	Area 2 - Local Roadways - 100% Plan Package	5	5	10-May-18	16-May-18	70 II. Area 2 - Local Roadways: 100% Plan Package
	R2.20.20-1170	Area 2 - Local Roadways - QC / CJV / Interdiscipline	5	5	17-May-18	23-May-18	70 II: 'Area 2 - Local Roadways - QC / CJV:/ Interdiscipline
	R2.20.20-1180	Area 2 - Local Roadways - Finalize 100% Design	5	5	24-May-18	31-May-18	70 II Area 2 - Lodal Roadways - Finallize 100% Design
	R2.20.20-1190	Area 2 - Local Roadways - Submit Final (100% Level) Plan Package to CJV	0	0	ay 10	31-May-18	70
	I 12.20.20-1130	7 10 4 2 Local Hoadways - Oublink I mail (100 / 6 Level) I lain I ackage to Cov				01-iviay-10	1 Δ
	R2.20.20-1200	Area 2 - Local Roadways - CJV Document Processing	5	5	01-Jun-18	07-Jun-18	70 I Area 2 - Local Readways - CJV Document Processing
	R2.20.20-1210	Area 2 - Local Roadways - Submit Final (100% Level) Plan Package to CDOT	0	0	01 0011 10	07-Jun-18	70
	I 12.20.20-1210	7 11 04 2 - Local Hoadways - Submit I mai (100 / 2 Level) Fidit Fackage (0 CDO I				07-0011-10	, ο

Critical Remaining Work Milestone

Page 164 of 399 TASK filter: All Activities





ivity ID	Activity Name	Orgl Dur	Rem Dur	Start	Finish	Total Float 201	017 2018 2019 2020 2021 2022 2023 2024
							777 - 2018 - 2019 - 2029 - 2024 777 - 787 - 787 - 787 - 787 - 787 - 787 - 787 - 787 - 787 - 787 - 787 - 787 - 787 - 787 - 787 - 787 - 787 - 78
R2.20.20-1220	O Area 2 - Local Roadways - CDOT Review - 100%	15	15	08-Jun-18	28-Jun-18	70	: D : Area:2:- Local Roadways - CDOT Review -: 100%:
R2.20.20-1230	O Area 2 - Local Roadways - Comment Resolution Meeting (Mandatory)	1	1	29-Jun-18	29-Jun-18	70	t Area 2:- Local Roadways - Comment Resolution Meeting (Mandatory):
Area 2 Local Ro	padway Package - Release for Construction (RFC)	49	49	25-Jun-18	31-Aug-18	70	
R2.20.30-1000		49	49	25-Jun-18	31-Aug-18	70	Area 2 - Local Roadways - Release for Construction (RFC)
R2.20.30-1010		10	10	25-Jun-18	09-Jul-18	70	Area 2 - Local Roadways - Design/Drawings Revisions
R2.20.30-1020	, , ,	5	5	02-Jul-18	09-Jul-18	70	Area 2 - Local Roadways - Update Special Provisions
R2.20.30-1030		3	3	10-Jul-18	12-Jul-18	70	II. Area 2 - Local Roadways - RFC Documents
R2.20.30-1060	· · · · · · · · · · · · · · · · · · ·	5	5	13-Jul-18	19-Jul-18	70	II. Area 2 - Local Roadways - QC Support
R2.20.30-1000	7 11	5	5	20-Jul-18	26-Jul-18	70	Area 2 - Local Roadways - Finalize: RFC Package
R2.20.30-1080	, ,	0	0	20-001-10	26-Jul-18	70	→ Area 2: Local Roadways - Release for Construction (RFC) Submittal to CUV
= P0 00 00 100	O Area O Level Deadure C IV/ Decurrent December	-	-	07 1.110	00 4 10	70	
R2.20.30-1100		5	5	27-Jul-18	02-Aug-18 02-Aug-18	70 70	Area 2 - Local Roadways - CJV Document Processing: Area 2 - Local Roadways - Release for Construction (RFC) Submittal to CDOT:
- Bo oo oo 4440	00070 : 000	4.5	4.5	00.4.10	00.4.40		
R2.20.30-1110	·	15	15	03-Aug-18	23-Aug-18	70	☐: Area 2:- Local Roadways - CDOT Review - RFC
R2.20.30-1120		1	1	24-Aug-18	24-Aug-18	70	
R2.20.30-1130	·	0	0		24-Aug-18	70	◆ 'Area 2:- Local Roadways - Acceptance:
R2.20.30-1140	, ,	5	5	27-Aug-18	31-Aug-18	70	I Area 2 - Lo¢al Roadways - Final RFC Package
R2.20.30-1150	0 Area 2 - Local Roadways - RFC Documents to Field	0	0		31-Aug-18	70	♦ Area 2 - Local Roadways - RFC Documents to Field
Area 2 - Pavement Ma	arkings, Signalization and Lighting	116	116	14-Sep-18	28-Feb-19	134	
Area 2 - Pavement	t Markings, Signalization and Lighting - Final (100% Level) Plan Package	71	71	14-Sep-18	26-Dec-18	134	
■ T2.20.20.1000	Area 2 Markings, Signalization - 100% Design	71	71	14-Sep-18	26-Dec-18	134	Area 2 Markings, Signalization - 1/00% Design
T2.20.20.1010	Area 2 Markings, Signalization - Interdiscipline Coordination	35	35	14-Sep-18	01-Nov-18	134	🗀 Aréa 2 Markings, Signalization - Interdiscipline Coordination
T2.20.20.1020	Area 2 Markings, Signalization - Permanent Lighting Plans	30	30	14-Sep-18	25-Oct-18	134	🗀 Area 2 Markings, Signalization - Permanent Lighting Plans
T2.20.20.1030	Area 2 Markings, Signalization - Signing	30	30	14-Sep-18	25-Oct-18	134	□ Area;2: Markings, Signalization - Signing
T2.20.20.1040	Area 2 Markings, Signalization - Pavement Marking Plans	30	30	14-Sep-18	25-Oct-18	134	□ Area;2; Markings, Signalization - Payement Marking Plans
T2.20.20.1050	Area 2 Markings, Signalization - Permanent Traffic Signalization Plans	30	30	14-Sep-18	25-Oct-18	134	☐ Area:2: Markings, Signalization - Permanent Traffic Signalization: Plans
T2.20.20.1060	Area 2 Markings, Signalization - Permanent Ramp Meter Plans	30	30	14-Sep-18	25-Oct-18	139	☐: 'Area;2;Markings, Signalization -: Permanent Ramp Meter Plans;
T2.20.20.1070	Area 2 Markings, Signalization - Permanent Ramp Metering Timing Plans	30	30	14-Sep-18	25-Oct-18	134	Area 2 Markings, Signalization - Permanent Ramp Metering Timing Plans
12.20.20.1070	Area 2 Markings, oignaileation - Ferniahent Hamp Metering himing Fairs	30	30	14-0ер-10	25-00:10	104	
T2.20.20.1080	Area 2 Markings, Signalization - Permanent Traffic Signal Timing Plans	30	30	14-Sep-18	25-Oct-18	139	☐ Area 2 Markings, Signalization - Permanent Traffic Signal Timing Plans
T2.20.20.1090	Area 2 Markings, Signalization - Lighting Design, Materials, Elec Calcs	30	30	14-Sep-18	25-Oct-18	139	🗀 Area 2 Markings, Signalization - Lighting Design, Materials, Elec Calcs
T2.20.20.1100	Area 2 Markings, Signalization - 100% Plan Package	5	5	26-Oct-18	01-Nov-18	134	
T2.20.20.1110	Area 2 Markings, Signalization - QC / CJV / Interdiscipline	5	5	02-Nov-18	08-Nov-18	134	Area 2 Markings, Signalization - QC / CJV / Interdiscipline
T2.20.20.1120	Area 2 Markings, Signalization - Final Design	5	5	09-Nov-18	15-Nov-18	134	
T2.20.20.1130	Area 2 Markings, Signalization - Submit Final (100% Level) Plan Package to CJV		0		15-Nov-18	134	♦ Area 2 Markings, Signalization:-:Submit Final (100% Level) Plan Package to;CJV
■ T2.20.20.1140	Area 2 Markings, Signalization - CJV Document Processing	5	5	16-Nov-18	26-Nov-18	134	I Area;2; Markings, Signalization - CJV Document Processing
T2.20.20.1150	Area 2 Markings, Signalization - GSV Education Processing Area 2 Markings, Signalization - Submit Final (100% Level) Plan Package to CDOT	0	0	10-1107-18	26-Nov-18	134	
— To 00 00 1100	1 2	45	15	07 Nov. 10	17 D 10	104	
T2.20.20.1160 T2.20.20.1170	Area 2 Markings, Signalization - CDOT Review Area 2 Markings, Signalization - Comment Resolution Meeting (Mandatory)	15	15	27-Nov-18 18-Dec-18	17-Dec-18 18-Dec-18	134 134	Area 2 Markings, Signalization - CDOT; Review Area 2 Markings, Signalization - Comment Resolution Neeting (Mandatory)
T2.20.20.1180	Area 2 Markings, Signalization - CDOT Comment Incorporation / Disposition	5	5	19-Dec-18	26-Dec-18	134	II: Area 2:Markings, Signalization - CDOT Comment Incorporation / Disposition
Argo 2 Povernout	t Markings, Signalization and Lighting - Release for Construction (RFC)	52	52	17-Dec-18	28-Feb-19	134	
	Area 2 Markings, Signalization - Release for Construction (RFC)					134	Arga 2 Markings Cignolization Delegas for Constitution (DEC)
T2.20.30.1010	Area 2 iviai kirigs, Signaiization - nelease ior Construction (nrc)	52	52	17-Dec-18	28-Feb-19	134	Area 2 Markings, Signalization - Release for Construction (RFC)
T2.20.30.1000	Area 2 Markings, Signalization - Design/Drawings Revisions	10	10	17-Dec-18	31-Dec-18	134	☐ Area 2 Markings, Signalization - Design/Drawings Revisions
T2.20.30.1020	Area 2 Markings, Signalization - Update Special Provisions	5	5	24-Dec-18	31-Dec-18	134	Area 2 Markings, Signalization - Update Special Provisions
T2.20.30.1030	Area 2 Markings, Signalization - RFC Documents	3	3	02-Jan-19	04-Jan-19	134	Area 2 Markings, Signalization - RFC Documents
T2.20.30.1030	Area 2 Markings, Signalization - Tri O Documents Area 2 Markings, Signalization - QC / CJV / Interdiscipline	5	5	07-Jan-19	11-Jan-19	134	1 Area 2 Markings, Signalization - QC://CUV / Interdiscipline
T2.20.30.1040	Area 2 Markings, Signalization - GC / GSV / Interdiscipline	5	5	14-Jan-19	18-Jan-19	134	I Area 2 Markings, Signalization - Finalize RFC Package
T2.20.30.1060	Area 2 Markings, Signalization - Release for Construction (RFC) Submittal to	0	0	14-0411-13	18-Jan-19	134	→ Area 2 Markings, Signalization - Release for Construction (RFC) Submittal to C.V
	CJV	_	_	0.1	05.1.15		
T2.20.30.1070	Area 2 Markings, Signalization - CJV Document Processing	5	5	21-Jan-19	25-Jan-19	134	li Area 2 Markings, Signalization - GJV Document Processing
T2.20.30.1080	Area 2 Markings, Signalization - Release for Construction (RFC) Submittal to CDOT	0	0		25-Jan-19	134	♦ Area 2 Markings, Signalization - Release for Construction (RFC) Submitta(to CDOT
T2.20.30.1090	Area 2 Markings, Signalization - CDOT Review	15	15	28-Jan-19	15-Feb-19	134	D. Area 2 Markings, Signalization - CDOT Review
Remaining Level of Effort	Remaining Work	CEN	JTD	AI 70			© Central 70
Actual Level of Effort	Critical Remaining Work	CEI	NIK	AL 70		,	
Actual Work	♦ Milestone	Pa	age 165 d	of 399		ļ	Front Range
Actual WOIN	▼ VIIIGOLUIG	TASK	filter: All	Activities]	Mobility Group





)		Activity Name	Orgl Dur	Rem Dur	Start	Finish	Total Float 20	017 2018 2019 2020 2021 2022 2023 2024
	T2.20.30.1100	Area 2 Markings, Signalization - Comment Resolution Meeting	1	1	18-Feb-19	18-Feb-19	134	l: Area 2 Markings, Signalization: -: Comment: Resolution Meeting:
	T2.20.30.1110	Area 2 Markings, Signalization - Acceptance	0	0		18-Feb-19	137	Area 2 Markings, Signalization - Acceptance
	T2.20.30.1120	Area 2 Markings, Signalization - CDOT Comment Incorporation / Disp	position 5	5	19-Feb-19	25-Feb-19	134	II. Area:2 Markings, Signalization - CDOT Comment Incorporation / Disposition
	T2.20.30.1130	Area 2 Markings, Signalization - Final RFC Package	5	5	22-Feb-19	28-Feb-19	134	Area 2 Markings, Signalization - Final RFC Package
	T2.20.30.1140	Area 2 Markings, Signalization - RFC Documents to Field	0	0		28-Feb-19	134	
	Area 2 Structures		410	410	06-Nov-17	18-Jun-19	57	
	Area 2 Bridges		370	370	06-Nov-17	22-Apr-19	97	
		lebec EB Exit Ramp over Denver Rock Island RR	244	244	06-Nov-17	22-Oct-18	223	
		B Exit Ramp over Denver Rock Island RR - Structural Concept Reports /		66	06-Nov-17		182	
	S2.08A.1000	S2.08.A - Quebec EB, DRIR - Structural Concept Reports / Plans	66	66	06-Nov-17	09-Feb-18	182	\$2.08;A - Quebec EB; DR IR - Structural Concept Reports / Plans
	S2.08A.1010	S2.08.A - Quebec EB, DRIR - Roadway Alignment / Profile	2	2	06-Nov-17	07-Nov-17	208	il S2:08:A- Quebec EB, DRIR - Roadway Alignment / Profile
	S2.08A.1020	S2.08.A - Quebec EB, DRIR - Preliminary Geotechnical Report	5	5	06-Nov-17	10-Nov-17	144	II \$2.08;A - Quebec EB; DRIR - Preliminary Geotechnica(Report
	S2.08A.1030	S2.08.A - Quebec EB, DRIR - Conceptual Design / Layout	10	10	06-Nov-17	17-Nov-17	144	III S2.08.A - Quebec EB, DRIR: Qonce ptual Design/ Layout
	S2.08A.1040	S2.08.A - Quebec EB, DRIR - Concept Report	5	5	20-Nov-17	28-Nov-17	144	I S2;08.A; Quebec EB, DRIR - Cancept Report
	S2.08A.1050	S2.08.A - Quebec EB, DRIR - Concept Plans	5	5	20-Nov-17	28-Nov-17	144	I S2:08:A+ Queblec EB, DRIR - Concept Plans
	S2.08A.1060	S2.08.A - Quebec EB, DRIR - Prepare Concept Package	2	2	29-Nov-17	30-Nov-17	144	I S2:08.A Quebec EB, DRIR - Prepare Concept Package
	S2.08A.1090	S2.08.A - Quebec EB, DR IR - QC / CJV / Inter disapline	5	5	01-Dec-17	07-Dec-17	185	1 S2.08:A- Quebec EB, DRIR - QC / CJV / Interdisapline
	S2.08A.1100	S2.08.A - Quebec EB, DR IR - Finalize Structural Concept Reports / P	lans 3	3	08-Dec-17	12-Dec-17	185	IL \$2.08.A - Quebec EB; DRIR - Finalize Structural Concept Reports / Plans
Н	S2.08A.1110	S2.08.A - Quebec EB, DRIR - Submit Structural Concept Reports and	d Plans to 0	0		12-Dec-17	185	♦ \$2.08,A - Quebec:EB, DR IR - Submit Structural Concept Reports and Plans to CJV
		CJV						
	S2.08A.1120	S2.08.A - Quebec EB, DRIR - CJV Document Processing	5	5	13-Dec-17	19-Dec-17	203	II S2.08.A - Quebec EB, DRIR - CUV Document:Processing
	S2.08A.1130	S2.08.A - Quebec EB, DR IR - Submit Structural Concept Reports and CDOT	d Plans to 0	0		19-Jan-18	182	♦ S2.08.A - Quebec EB, DR IR - Submit Structural Con cept Reports and Plans to CΦΦT
	S2.08A.1140	S2.08.A - Quebec EB, DRIR - CDOT Review - Structural Concept	15	15	22-Jan-18	09-Feb-18	182	□ \$2.08:A - Quebec EB; DRIR - CDOT Review - Structural Concept
	S2.08A.1150	S2.08.A - Quebec EB, DR IR - Comment Resolution Meeting (Optional	ıl) 1	1	09-Feb-18	09-Feb-18	182	I \$2.08:A - Quebec EB; DRIR - Comment Resolution; Meeting (Optional):
	S2.08.A - Quebec EB	Exit Ramp over Denver Rock Island RR - Preliminary (30% Level) Plan	Package 66	66	06-Nov-17	09-Feb-18	144	
	S2.08A.2000	S2.08.A - Quebec EB, DRIR - 30% Design	66	66	06-Nov-17	09-Feb-18	144	\$2.08.A - Queb & EB, DR IR - 30% Design
П	S2.08A.2010	S2.08.A - Quebec EB, DR IR - Preliminary 30% Plan Package	17	17	06-Nov-17	30-Nov-17	144	:□ S2:08.A - Québec EB, DRIR - Prelimina ty:30 % Plan Package
	S2.08A.2020	S2.08.A - Quebec EB, DR IR - QC / CJV / Inter discipline	5	5	01-Dec-17	07-Dec-17	144	🗓 S2.08;A:- Queblec EB, DR IR - QC / CJV / Interdisapline:
	S2.08A.2050	S2.08.A - Quebec EB, DR IR - Finalize	24	24	08-Dec-17	12-Jan-18	144	I□ \$2.08,A - Quebec EB, DR IR - Finalize
	S2.08A.2060	S2.08.A - Quebec EB, DR IR - Preliminary (30% Lev el) Plan Package S	Submittal 0	0		12-Jan-18	144	♦ \$2.08;A - Quebec EB; DRIR - Preliminary (30% Lev.el)Plan Package Submittal
	S2.08A.2070	S2.08.A - Quebec EB, DRIR - CJV Document Processing	5	5	15-Jan-18	19-Jan-18	144	II. S2.08.A-Quebec.EB, DRIR-CUV Document Processing
	S2.08A.2080	S2.08.A - Quebec EB, DR IR - Submit Pre liminary (30% Level)Plan Pa	ackage to 0	0		19-Jan-18	144	♦ S2.08.A - Quebec EB, DR IR - Submit Preliminary (30% Level)Plan Package to CDOT
	S2.08A.2090	S2.08.A - Quebec EB, DRIR - CDOT Review - 30%	15	15	22-Jan-18	09-Feb-18	144	□ \$2.08;A - Quebec EB; DR IR - CD OT Review - 30%
	S2.08A.2100	S2.08.A - Quebec EB, DRIR - Comment Resolution Meeting (Optiona		1	09-Feb-18	09-Feb-18	144	II \$2.08.A - Quebec EB, DR IR - Comment Resolution Meeting (Optional)
	_		,					,
	S2.08.A - Quebec EB	B Exit Ramp over Denver Rock Island RR - Final (100% Level) Plan Packa	age 129	129	12-Feb-18	13-Aug-18	223	
	S2.08A.3000	S2.08.A - Quebec EB, DRIR - 100% Design	129	129	12-Feb-18	13-Aug-18	223	\$2.08\A - Queb ec EB DR IR - 100% Design
	S2.08A.3010	S2.08.A - Quebec EB, DRIR - Roadway Geometry Check	3	3	12-Feb-18	14-Feb-18	144	II \$2.08.A - Quebec EB, DRIR - Roadway Geometry Check
	S2.08A.3020	S2.08.A - Quebec EB, DRIR - Final Geotechnical Report	10	10	15-Feb-18	28-Feb-18	154	III S2.08.A - Quebec EB, DRIR - Final Geotechnical Report
	S2.08A.3030	S2.08.A - Quebec EB, DRIR - Superstructure Design	25	25	15-Feb-18	21-Mar-18	144	声: S2.08.А Quebec EB, DR IR; - Super structure Design;
	S2.08A.3040	S2.08.A - Quebec EB, DRIR - Substructure Design	20	20	15-Feb-18	14-Mar-18	149	🗖 \$2.08.А - Queb ec EB, DR IR : Substructur e Design
	S2.08A.3050	S2.08.A - Quebec EB, DRIR - Foundation Design	20	20	15-Feb-18	14-Mar-18	149	□ \$2.08.A - QuebecEB, DRIR - Foundation Design
	S2.08A.3060	S2.08.A - Quebec EB, DRIR - Drawing Production (CADD)	20	20	22-Feb-18	21-Mar-18	144	📮 S2.08.A - Quebec EB, DR IR: -Dráwing; Próduction (CA/DD)
	S2.08A.3070	S2.08.A - Quebec EB, DRIR - Internal 60% Design Package	0	0		21-Mar-18	144	♦ \$2.08.A - Quebec EB, DR IR:-!internal 60% Design Package
	S2.08A.3080	S2.08.A - Quebec EB, DRIR - Independent Design Check	10	10	22-Mar-18	04-Apr-18	144	🗓 S2:08.A- Quebec EB, DRIR - Independent Design Check
	S2.08A.3090	S2.08.A - Quebec EB, DRIR - Drawing Revisions (CADD)	15	15	23-Mar-18	12-Apr-18	144	🗓 \$2.08:А - Quebec;EB, DR IR : Drawing Revisions (CADD)
	S2.08A.3100	S2.08.A - Quebec EB, DRIR - Design Revisions	15	15	23-Mar-18	12-Apr-18	144	📮 \$2.08;A - Quebec;EB; DR IR : De sign:Revisions
	S2.08A.3110	S2.08.A - Quebec EB, DRIR - Special Provisions	10	10	30-Mar-18	12-Apr-18	144	🗓 Ş2.08:A-'Quebéc'EB; DRIR'- Special Provision's
	S2.08A.3120	S2.08.A - Quebec EB, DRIR - Comment Resolution Meeting	1	1	05-Apr-18	05-Apr-18	144) S2;08:A- Quebec EB, DRIR - Comment Resolution Meeting
	S2.08A.3130	S2.08.A - Quebec EB, DRIR - Final Bridge Drainage Memo	3	3	10-Apr-18	12-Apr-18	149	II \$2.08.A - Quebec EB, DR IR : Final Bridge Drainage Memo
	S2.08A.3140	S2.08.A - Quebec EB, DRIR - 100% Plan Package	5	5	13-Apr-18	19-Apr-18	144	: II: S2.08.A - Quebec EB, DRIR: -: 100% Plan Pack age:
	S2.08A.3170	S2.08.A - Quebec EB, DR IR - QC / CJV / Interdiscipline	5	5	20-Apr-18	26-Apr-18	144	If S2:08.A+ Quelb'ec EB, DRIR - QC / CJV:/ Inter discipline
	S2.08A.3180	S2.08.A - Quebec EB, DRIR - Final De sign	5	5	27-Apr-18	03-May-18	144	î S2¦08.A- Quệbe EB, DRIR - Final Design
	Remaining Level of Effort	Remaining Work	- -					
	•	· ·	CFI		AL 70			© Central 70
	Actual Level of Effort	Critical Remaining Work						Front Range
A	Actual Work •	◆ Milestone		age 166 o (filter: All				
			I ASP	. inter: All	Activities			Mobility Group

Activity ID

	Activity Name	Orgi Dur	Rem Du	ır Start	Finish	Float 2017	2018 2019 2020 2021 2022 2023 S J J J J J J J
S2.08A.3190	S2.08.A - Quebec EB, DRIR - Submit Final (100% Level) Plan Package to CJV	0	0		03-May-18	144	◆ S2:08:A- Quebec EB, DRIR - Submit Final (100% Level) Plan Package to CJV
S2.08A.3200	S2.08.A - Quebec EB, DR IR - CJV Document Processing	4	1	04-May-18	09-May-18	144	I S2.08;A:- Quebec EB, DRIR : CJV, Document Processing;
S2.08A.3200	S2.08.A - Quebec EB, DRIR - Submit Final (100% Level) Plan Package to	0	0	04-Way-16	20-Jul-18	144	S2.08.A - Quebec EB, DR IR: - Submit Final (100% Level) Plan Package to CDOT
S2.00A.3210	CDOT				20-001-10	''''	
S2.08A.3220	S2.08.A - Quebec EB, DRIR - CDOT Review - 100%	15	15	23-Jul-18	10-Aug-18	223	☐ : \$2.08:AQueb ec EB; DR IR + CDOT :Review - 1:00%;
S2.08A.3230	S2.08.A - Quebec EB, DRIR - Comment Resolution Meeting (Mandatory)	1	1	13-Aug-18	13-Aug-18	223	I \$2.08.A - Quebec EB; DRIR - Comment Resolution Meeting (Mandatory)
S2 08 A - Ouebec ER Exit I	Ramp over Denver Rock Island RR - Release for Construction (RFC)	54	54	07 Aug 18	22-Oct-18	223	
S2.08A.4000	S2.08.A - Quebec EB, DR IR - Release for Construction (RFC)	54	54	07-Aug-18	22-Oct-18	223	S2.08.A - Quebec EB, DR IR - Release for Construction (RFC)
S2.08A.4010	S2.08.A - Quebec EB, DR IR - De sign/Drawings Revisions	10	10	07-Aug-18	20-Aug-18	223	□ S2.08.A - Queb'ec EB, DR IR - De'sig n'D rawin gs Revisions
S2.08A.4020	S2.08.A - Quebec EB, DRIR - Update Special Provisions	5	5	14-Aug-18		223	II. S2.08.A - Quebec EB, DRIR - Update Special Provisions
S2.08A.4030	S2.08.A - Quebec EB, DRIR - RFC Documents	3	3	21-Aug-18		223	I S2.08.A - Quebec EB, DRIR - RFC Documents;
S2.08A.4060	S2.08.A - Quebec EB, DRIR - QC / CJV / Interdiscipline	5	5	24-Aug-18		223	I S2:08.A:- Québec EB, DRIR - QC / CJV./ Interdiscipline
S2.08A.4070	S2.08.A - Quebec EB, DRIR - Finalize RFC Package	10	10	31-Aug-18	-	223	□ \$2.08.A - Quebec EB, DRIR - Finalize RFC Package
S2.08A.4080	S2.08.A - Quebec EB, DRIR - Release for Construction (RFC) Submittal to CJV	0	0		14-Sep-18	223	♦ \$2.08.A - Queb ec EB, DRIR - Re lease for Construction (RFC) Submittal to CJV
S2.08A.4090	S2.08.A - Quebec EB, DRIR - CJV Document Processing	5	5	17-Sep-18	· ·	223	II S2.08.A+ Quebec EB, DRIR - GJV Document Processing
S2.08A.4100	S2.08.A - Quebec EB, DRIR - Release for Construction (RFC) Submittal to CDOT	0	0		21-Sep-18	223	◆ S2.08.A+ Quebec EB, DR R-Release for Construction (RFC) Submittal to CDOT
S2.08A.4110	S2.08.A - Quebec EB, DRIR - CDOT Review - RFC	15	15	24-Sep-18	12-Oct-18	223	D S2.08;A - Quebec EB; DR IR - CDOT Review - RFC
S2.08A.4120	S2.08.A - Quebec EB, DRIR - Comment Resolution Meeting	1	1	15-Oct-18	15-Oct-18	223	I S2.08.A - Quebec; EB; DRIR - Comment Resolution Meeting
S2.08A.4130	S2.08.A - Quebec EB, DRIR - Acceptance	0	0	10 000 10	15-Oct-18	223	♦ \$2.08.A - Quebec;EB; DRIR; Acceptance
S2.08A.4140	S2.08.A - Quebec EB, DRIR - Final	5	5	16-Oct-18	22-Oct-18	223	S2.08.A - Quebec EB, DR IR - Final
S2.08A.4150	S2.08.A - Quebec EB, DRIR - RFC Documents to Field	0	0	10 001 10	22-Oct-18	223	♦ S2.08.A - Quebec EB, DR IR: - RFC Doaments to Field
\$2.07.A - E-17-AFO 170 EB ov		221	221	07-May-18		120	
	ver Rock Island RR - Structural Concept Reports / Plans	58	58	,	27-Jul-18	81	
S2.07A.1000	S2.07.A - I70 EB, DRIR - Structural Concept Reports / Plans	58	58	07-May-18		81	S2.07.A + 170 EB, DRIR + Structural Concept Reports / Plains
S2.07A.1010	S2.07.A - I70 EB, DRIR - Roadway Alignment / Profile	2	2	07-May-18	-	94	: S2.07:A:-170:EB, DRIR:- Roadway Alignment / Profile:
S2.07A.1020	S2.07.A - I70 EB, DRIR - Preliminary Geotechnical Report	5	5	07-May-18		106	I S2.07(A-170) EB, DRIR: Preliminary Gledtechnical Report
S2.07A.1030	S2.07.A - I70 EB, DRIR - Conceptual Design / Layout	10	10	07-May-18	18-May-18	94	□ S2.07.A - I70 EB, DRIR - Conceptual Design / Layout
S2.07A.1040	S2.07.A - I70 EB, DRIR - Concept Report	5	5	21-May-18	-	94	II S2.07.A+170 EB, DRIR - Concept Report
S2.07A.1040 S2.07A.1050	S2.07.A - I70 EB, DRIR - Concept Plans	5	5	21-May-18	25-May-18	94	I. S2.07.A + 170 EB, DRIR - Concept Plans
S2.07A.1040 S2.07A.1050 S2.07A.1060	S2.07.A - I70 EB, DRIR - Concept Plans S2.07.A - I70 EB, DRIR - Prepare Concept Package	5 2	5 2	21-May-18 29-May-18	25-May-18 30-May-18	94 94	II: S2.07.A+170 EB, DRIR - Concept Plans II: S2.07.A-170 EB, DRIR - Prepare Concept Package:
S2.07A.1040 S2.07A.1050 S2.07A.1060 S2.07A.1090	S2.07.A - I70 EB, DRIR - Concept Plans S2.07.A - I70 EB, DRIR - Prepare Concept Package S2.07.A - I70 EB, DRIR - QC / CJV / Interdiscipline	5 2 5	5 2 5	21-May-18 29-May-18 31-May-18	25-May-18 30-May-18 06-Jun-18	94	I: S2.07.A+170 EB, DRIR - Concept Plans t: S2.07.A-170 EB, DRIR - Prepare Concept Package: [] S2.07.A-170 EB, DRIR - QC:/ CUV / Interdiscipline
S2.07A.1040 S2.07A.1050 S2.07A.1060	S2.07.A - I70 EB, DRIR - Concept Plans S2.07.A - I70 EB, DRIR - Prepare Concept Package	5 2	5 2	21-May-18 29-May-18	25-May-18 30-May-18	94 94	II: S2.07.A+170 EB; DRIR + Concept Plans: II: S2.07.A+170 EB; DRIR + Prepare Concept Package:
S2.07A.1040 S2.07A.1050 S2.07A.1060 S2.07A.1090	S2.07.A - I70 EB, DRIR - Concept Plans S2.07.A - I70 EB, DRIR - Prepare Concept Package S2.07.A - I70 EB, DRIR - QC / CJV / Interdiscipline	5 2 5	5 2 5	21-May-18 29-May-18 31-May-18	25-May-18 30-May-18 06-Jun-18	94 94	I: S2.07.A+170 EB, DRIR - Concept Plans: i: S2.07.A-170 EB, DRIR - Prepare Concept Package: []: S2.07.A-170 EB, DRIR - QC:/:CJV/ Interdiscipline
S2.07A.1040 S2.07A.1050 S2.07A.1060 S2.07A.1090 S2.07A.1100	S2.07.A - I70 EB, DRIR - Concept Plans S2.07.A - I70 EB, DRIR - Prepare Concept Package S2.07.A - I70 EB, DRIR - QC / CJV / Interdiscipline S2.07.A - I70 EB, DRIR - Finalize Structural Concept Reports / Plans S2.07.A - I70 EB, DRIR - Submit Structural Concept Reports and Plans to CJV	5 2 5 3	5 2 5 3	21-May-18 29-May-18 31-May-18 07-Jun-18	25-May-18 30-May-18 06-Jun-18 11-Jun-18	94 94 94 94 94	II S2.07.A÷ 170 EB, DRIR - Concept Plans II S2.07.A÷ 170 EB, DRIR + Prepare Concept Package: II S2.07.A÷ 170 EB, DRIR + Prepare Concept Package: II S2.07.A→ 170 EB, DRIR → QC / CJV / Interdiscipline II S2.07.A→ 170 EB, DRIR → Finalize Structural Concept Reports / Plans S2.07.A→ 170 EB, DRIR → Submit Structural Concept Reports and Plans to CJV
S2.07A.1040 S2.07A.1050 S2.07A.1060 S2.07A.1090 S2.07A.1100	S2.07.A - I70 EB, DRIR - Concept Plans S2.07.A - I70 EB, DRIR - Prepare Concept Package S2.07.A - I70 EB, DRIR - QC / CJV / Interdiscipline S2.07.A - I70 EB, DRIR - Finalize Structural Concept Reports / Plans	5 2 5 3	5 2 5 3	21-May-18 29-May-18 31-May-18	25-May-18 30-May-18 06-Jun-18 11-Jun-18	94 94 94 94	II S2.07.A+ I70 EB, DRIR - Concept Plans II S2.07.A+ I70 EB, DRIR + Prepare Concept Package: II S2.07.A- I70 EB, DRIR - CC/ CUV/ Interdiscipline II S2.07.A- I70 EB, DRIR - Innalize Structural Concept Reports / Plans
S2.07A.1040 S2.07A.1050 S2.07A.1060 S2.07A.1090 S2.07A.1100 S2.07A.1110	S2.07.A - I70 EB, DRIR - Concept Plans S2.07.A - I70 EB, DRIR - Prepare Concept Package S2.07.A - I70 EB, DRIR - QC / CJV / Interdiscipline S2.07.A - I70 EB, DRIR - Finalize Structural Concept Reports / Plans S2.07.A - I70 EB, DRIR - Submit Structural Concept Reports and Plans to CJV S2.07.A - I70 EB, DRIR - CJV Document Processing	5 2 5 3 0	5 2 5 3 0	21-May-18 29-May-18 31-May-18 07-Jun-18	25-May-18 30-May-18 06-Jun-18 11-Jun-18 11-Jun-18	94 94 94 94 94	II S2.07.A. 170 EB, DRIR - Concept Plans II S2.07.A. 170 EB, DRIR - Prepare Concept Package: II S2.07.A. 170 EB, DRIR - Prepare Concept Package: II S2.07.A. 170 EB, DRIR - QC:/ CJV / Interdiscipline II S2.07.A - 170 EB, DRIR - Finalize Structural Concept Reports / Plans S2.07.A - 170 EB, DRIR - Submit Structural Concept Reports and Plans to CJV II S2.07.A - 170 EB, DRIR - CJV Do tume nt Processing
S2.07A.1040 S2.07A.1050 S2.07A.1060 S2.07A.1090 S2.07A.1100 S2.07A.1110 S2.07A.1110	S2.07.A - I70 EB, DRIR - Concept Plans S2.07.A - I70 EB, DRIR - Prepare Concept Package S2.07.A - I70 EB, DRIR - QC / CJV / Interdiscipline S2.07.A - I70 EB, DRIR - Finalize Structural Concept Reports / Plans S2.07.A - I70 EB, DRIR - Submit Structural Concept Reports and Plans to CJV S2.07.A - I70 EB, DRIR - CJV Document Processing S2.07.A - I70 EB, DRIR - Submit Structural Concept Reports and Plans to CDOT	5 2 5 3 0 5 0	5 2 5 3 0	21-May-18 29-May-18 31-May-18 07-Jun-18	25-May-18 30-May-18 06-Jun-18 11-Jun-18 11-Jun-18 18-Jun-18 06-Jul-18	94 94 94 94 94	II S2.07.A - 170 EB, DRIR - Concept Plans II S2.07.A - 170 EB, DRIR - Prepare Concept Package; II S2.07.A - 170 EB, DRIR - QC:/ CUV / Interdiscipline II S2.07.A - 170 EB, DRIR - QC:/ CUV / Interdiscipline II S2.07.A - 170 EB, DRIR - Finalize Structural Concept Reports / Plans S2.07.A - 170 EB, DRIR - Submit Structural Concept Reports and Plans to CJV II S2.07.A - 170 EB, DRIR - CJV Document Processing S2.07.A - 170 EB, DRIR - Submit Structural Concept Reports and Plans to CDOT
S2.07A.1040 S2.07A.1050 S2.07A.1060 S2.07A.1090 S2.07A.1100 S2.07A.1110 S2.07A.1120 S2.07A.1130 S2.07A.1140 S2.07A.1150	S2.07.A- I70 EB, DRIR - Concept Plans S2.07.A- I70 EB, DRIR - Prepare Concept Package S2.07.A- I70 EB, DRIR - QC / CJV / Interdiscipline S2.07.A- I70 EB, DRIR - Finalize Structural Concept Reports / Plans S2.07.A- I70 EB, DRIR - Submit Structural Concept Reports and Plans to CJV S2.07.A- I70 EB, DRIR - CJV Document Processing S2.07.A- I70 EB, DRIR - Submit Structural Concept Reports and Plans to CDOT S2.07.A- I70 EB, DRIR - CDOT Review - Structural Concept S2.07.A- I70 EB, DRIR - CDOT Review - Structural Concept	5 2 5 3 0 5 0 15	5 2 5 3 0 5 0	21-May-18 29-May-18 31-May-18 07-Jun-18 12-Jun-18 09-Jul-18	25-May-18 30-May-18 06-Jun-18 11-Jun-18 11-Jun-18 18-Jun-18 06-Jul-18 27-Jul-18	94 94 94 94 94 94 81 81	IL S2.07.A - 170 EB, DRIR - Concept Plans IL S2.07.A - 170 EB, DRIR - Prepare Concept Package: IL S2.07.A - 170 EB, DRIR - QC:/ CUV / Interdiscipline IL S2.07.A - 170 EB, DRIR - QC:/ CUV / Interdiscipline IL S2.07.A - 170 EB, DRIR - Finalize Structural Concept Reports / Plans S2.07.A - 170 EB, DRIR - Submit Structural Concept Reports and Plans to CJV IL S2.07.A - 170 EB, DRIR - CJV Do pument Processing S2.07.A - 170 EB, DRIR - Submit Structural Concept Reports and Plans to CDOT IL S2.07.A - 170 EB, DRIR - Submit Structural Concept Reports and Plans to CDOT
S2.07A.1040 S2.07A.1050 S2.07A.1060 S2.07A.1090 S2.07A.1100 S2.07A.1110 S2.07A.1110 S2.07A.1120 S2.07A.1130 S2.07A.1140 S2.07A.1150 S2.07A.1150	S2.07.A- I70 EB, DRIR - Concept Plans S2.07.A- I70 EB, DRIR - Prepare Concept Package S2.07.A- I70 EB, DRIR - QC / CJV / Interdiscipline S2.07.A- I70 EB, DRIR - Finalize Structural Concept Reports / Plans S2.07.A- I70 EB, DRIR - Submit Structural Concept Reports and Plans to CJV S2.07.A- I70 EB, DRIR - CJV Document Processing S2.07.A- I70 EB, DRIR - Submit Structural Concept Reports and Plans to CDOT S2.07.A- I70 EB, DRIR - CDOT Review - Structural Concept S2.07.A- I70 EB, DRIR - CDOT Review - Structural Concept S2.07.A- I70 EB, DRIR - Comment Resolution Meeting (Optional)	5 2 5 3 0 5 0 15	5 2 5 3 0 5 0 15	21-May-18 29-May-18 31-May-18 07-Jun-18 12-Jun-18 09-Jul-18 27-Jul-18	25-May-18 30-May-18 06-Jun-18 11-Jun-18 11-Jun-18 18-Jun-18 06-Jul-18 27-Jul-18 27-Jul-18	94 94 94 94 94	I S2.07.A - 170 EB, DRIR - Concept Plans I S2.07.A - 170 EB, DRIR - Prepare Concept Package: I S2.07.A - 170 EB, DRIR - QC:/ CJV / Interdiscipline I S2.07.A - 170 EB, DRIR - QC:/ CJV / Interdiscipline I S2.07.A - 170 EB, DRIR - Submit Structural Concept Reports / Plans S2.07.A - 170 EB, DRIR - Submit Structural Concept Reports and Plans to CJV I S2.07.A - 170 EB, DRIR - CJV Do cument Processing S2.07.A - 170 EB, DRIR - Submit Structural Concept Reports and Plans to CDOT I S2.07.A - 170 EB, DRIR - CDOT Review - Structural Concept I S2.07.A - 170 EB, DRIR - CDOT Review - Structural Concept I S2.07.A - 170 EB, DRIR - CDOT Review - Structural Concept I S2.07.A - 170 EB, DRIR - COmment Resolution Meeting (Optional)
S2.07A.1040 S2.07A.1050 S2.07A.1060 S2.07A.1090 S2.07A.1100 S2.07A.1110 S2.07A.1120 S2.07A.1130 S2.07A.1140 S2.07A.1150 S2.07A.1150 S2.07A.2000	S2.07.A- I70 EB, DRIR - Concept Plans S2.07.A- I70 EB, DRIR - Prepare Concept Package S2.07.A- I70 EB, DRIR - Prepare Concept Package S2.07.A- I70 EB, DRIR - QC / CJV / Interdiscipline S2.07.A- I70 EB, DRIR - Finalize Structural Concept Reports / Plans S2.07.A- I70 EB, DRIR - Submit Structural Concept Reports and Plans to CJV S2.07.A- I70 EB, DRIR - CJV Document Processing S2.07.A- I70 EB, DRIR - Submit Structural Concept Reports and Plans to CDOT S2.07.A- I70 EB, DRIR - CDOT Review - Structural Concept S2.07.A- I70 EB, DRIR - COMMENT Resolution Meeting (Optional) Ver Rock Island RR - Preliminary (30% Level) Plan Package S2.07.A- I70 EB, DRIR - 30% Design	5 2 5 3 0 5 0 15 1	5 2 5 3 0 5 0 15	21-May-18 29-May-18 31-May-18 07-Jun-18 12-Jun-18 09-Jul-18 27-Jul-18 20-Jun-18	25-May-18 30-May-18 06-Jun-18 11-Jun-18 11-Jun-18 18-Jun-18 06-Jul-18 27-Jul-18 27-Jul-18	94 94 94 94 94 94 81 81	I S2.07.A - I70 EB, DRIR - Concept Plans I S2.07.A - I70 EB, DRIR - Prepare Concept Package: I S2.07.A - I70 EB, DRIR - QC//CJV/Interdiscipline I S2.07.A - I70 EB, DRIR - QC//CJV/Interdiscipline I S2.07.A - I70 EB, DRIR - Submit Structural Concept Reports / Plans S2.07.A - I70 EB, DRIR - Submit Structural Concept Reports and Plans to CJV I S2.07.A - I70 EB, DRIR - CJV/Do pument Processing S2.07.A - I70 EB, DRIR - Submit Structural Concept Reports and Plans to CDOT I S2.07.A - I70 EB, DRIR - CDOT Review - Structural Concept I S2.07.A - I70 EB, DRIR - Comment Resolution Meeting (Optional)
S2.07A.1040 S2.07A.1050 S2.07A.1060 S2.07A.1090 S2.07A.1100 S2.07A.1110 S2.07A.1120 S2.07A.1130 S2.07A.1140 S2.07A.1150 S2.07A.1150 S2.07A.2000 S2.07A.2010	S2.07.A - I70 EB, DRIR - Concept Plans S2.07.A - I70 EB, DRIR - Prepare Concept Package S2.07.A - I70 EB, DRIR - Prepare Concept Package S2.07.A - I70 EB, DRIR - QC / CJV / Interdiscipline S2.07.A - I70 EB, DRIR - Finalize Structural Concept Reports / Plans S2.07.A - I70 EB, DRIR - Submit Structural Concept Reports and Plans to CJV S2.07.A - I70 EB, DRIR - CJV Document Processing S2.07.A - I70 EB, DRIR - Submit Structural Concept Reports and Plans to CDOT S2.07.A - I70 EB, DRIR - CDOT Review - Structural Concept S2.07.A - I70 EB, DRIR - Comment Resolution Meeting (Optional) Ver Rock Island RR - Preliminary (30% Level) Plan Package S2.07.A - I70 EB, DRIR - 30% Design S2.07.A - I70 EB, DRIR - Preliminary 30% Plan Package	5 2 5 3 0 5 0 15 1 58 58 30	5 2 5 3 0 5 0 15 1 1 58 58 30	21-May-18 29-May-18 31-May-18 07-Jun-18 12-Jun-18 09-Jul-18 27-Jul-18 20-Jun-18 20-Jun-18	25-May-18 30-May-18 06-Jun-18 11-Jun-18 11-Jun-18 18-Jun-18 06-Jul-18 27-Jul-18 27-Jul-18 11-Sep-18 11-Sep-18 01-Aug-18	94 94 94 94 94 94 81 81	I S2.07.A - 170 EB, DRIR - Concept Plans I S2.07.A - 170 EB, DRIR - Prepare Concept Package: I S2.07.A - 170 EB, DRIR - QC:/ CJV / Interdiscipline I S2.07.A - 170 EB, DRIR - QC:/ CJV / Interdiscipline I S2.07.A - 170 EB, DRIR - Submit Structural Concept Reports / Plans S2.07.A - 170 EB, DRIR - Submit Structural Concept Reports and Plans to CJV I S2.07.A - 170 EB, DRIR - CJV Do ownent Processing S2.07.A - 170 EB, DRIR - Submit Structural Concept Reports and Plans to CDOT S2.07.A - 170 EB, DRIR - CDOT Review - Structural Concept S2.07.A - 170 EB, DRIR - Comment Resolution Meeting (Optional)
S2.07A.1040 S2.07A.1050 S2.07A.1060 S2.07A.1090 S2.07A.1100 S2.07A.1110 S2.07A.1120 S2.07A.1130 S2.07A.1140 S2.07A.1150 S2.07A.2000 S2.07A.2000 S2.07A.2000 S2.07A.2020	S2.07.A - I70 EB, DRIR - Concept Plans S2.07.A - I70 EB, DRIR - Prepare Concept Package S2.07.A - I70 EB, DRIR - Prepare Concept Package S2.07.A - I70 EB, DRIR - GC / CJV / Interdiscipline S2.07.A - I70 EB, DRIR - Finalize Structural Concept Reports / Plans S2.07.A - I70 EB, DRIR - Submit Structural Concept Reports and Plans to CJV S2.07.A - I70 EB, DRIR - CJV Document Processing S2.07.A - I70 EB, DRIR - Submit Structural Concept Reports and Plans to CDOT S2.07.A - I70 EB, DRIR - CDOT Review - Structural Concept S2.07.A - I70 EB, DRIR - Comment Resolution Meeting (Optional) Ver Rock Island RR - Preliminary (30% Level) Plan Package S2.07.A - I70 EB, DRIR - OW Design S2.07.A - I70 EB, DRIR - Preliminary 30% Plan Package S2.07.A - I70 EB, DRIR - Preliminary 30% Plan Package S2.07.A - I70 EB, DRIR - QC / CJV / Interdiscipline	5 2 5 3 0 5 0 15 1 58 58 30 5	5 2 5 3 0 5 0 15 1 1 58 58 30 5	21-May-18 29-May-18 31-May-18 07-Jun-18 12-Jun-18 09-Jul-18 27-Jul-18 20-Jun-18 20-Jun-18 20-Jun-18	25-May-18 30-May-18 06-Jun-18 11-Jun-18 11-Jun-18 18-Jun-18 06-Jul-18 27-Jul-18 27-Jul-18 11-Sep-18 11-Sep-18 01-Aug-18 08-Aug-18	94 94 94 94 94 94 81 81	I S2.07.A-170 EB, DRIR - Concept Plans, I S2.07.A-170 EB, DRIR - Prepare Concept Package; I S2.07.A-170 EB, DRIR - QC:/:CJV Interdiscipline I S2.07.A-170 EB, DRIR - GC:/:CJV Interdiscipline I S2.07.A-170 EB, DRIR - Submit Structural Concept Reports / Plans S2.07.A-170 EB, DRIR - QJV:Do oument Processing S2.07.A-170 EB, DRIR - Submit Structural Concept Reports and Plans to CJV I S2.07.A-170 EB, DRIR - Submit Structural Concept Reports and Plans to CDOT S2.07.A-170 EB, DRIR - Submit Structural Concept Reports and Plans to CDOT S2.07.A-170 EB, DRIR - CDOT Review - Structural Concept S2.07.A-170 EB, DRIR - Comment Resolution Meeting (Optional) S2.07.A-170 EB, DRIR - Comment Resolution Meeting (Optional) S2.07.A-170 EB, DRIR - Preliminary 30% Plan Package I S2.07.A-170 EB, DRIR - Preliminary 30% Plan Package
S2.07A.1040 S2.07A.1050 S2.07A.1060 S2.07A.1090 S2.07A.1100 S2.07A.1110 S2.07A.1120 S2.07A.1130 S2.07A.1140 S2.07A.1150 S2.07A.1150 S2.07A.2000 S2.07A.2010	S2.07.A - I70 EB, DRIR - Concept Plans S2.07.A - I70 EB, DRIR - Prepare Concept Package S2.07.A - I70 EB, DRIR - Prepare Concept Package S2.07.A - I70 EB, DRIR - QC / CJV / Interdiscipline S2.07.A - I70 EB, DRIR - Finalize Structural Concept Reports / Plans S2.07.A - I70 EB, DRIR - Submit Structural Concept Reports and Plans to CJV S2.07.A - I70 EB, DRIR - CJV Document Processing S2.07.A - I70 EB, DRIR - Submit Structural Concept Reports and Plans to CDOT S2.07.A - I70 EB, DRIR - CDOT Review - Structural Concept S2.07.A - I70 EB, DRIR - Comment Resolution Meeting (Optional) Ver Rock Island RR - Preliminary (30% Level) Plan Package S2.07.A - I70 EB, DRIR - 30% Design S2.07.A - I70 EB, DRIR - Preliminary 30% Plan Package	5 2 5 3 0 5 0 15 1 58 58 30	5 2 5 3 0 5 0 15 1 1 58 58 30	21-May-18 29-May-18 31-May-18 07-Jun-18 12-Jun-18 09-Jul-18 27-Jul-18 20-Jun-18 20-Jun-18	25-May-18 30-May-18 06-Jun-18 11-Jun-18 11-Jun-18 18-Jun-18 06-Jul-18 27-Jul-18 27-Jul-18 11-Sep-18 11-Sep-18 01-Aug-18	94 94 94 94 94 94 81 81	I S2.07.A - I70 EB, DRIR - Concept Plans I S2.07.A - I70 EB, DRIR - Prepare Concept Package: I S2.07.A - I70 EB, DRIR - QC / CUV / Interdiscipline I S2.07.A - I70 EB, DRIR - QC / CUV / Interdiscipline I S2.07.A - I70 EB, DRIR - GD / Cuv / Interdiscipline S2.07.A - I70 EB, DRIR - Submit Structural Concept Reports and Plans to CJV I S2.07.A - I70 EB, DRIR - CJV Do pument Processing S2.07.A - I70 EB, DRIR - Submit Structural Concept Reports and Plans to CD T S2.07.A - I70 EB, DRIR - CD T Review - Structural Concept I S2.07.A - I70 EB, DRIR - CD T Review - Structural Concept S2.07.A - I70 EB, DRIR - Comment Resolution Meeting (Optional) S2.07.A - I70 EB, DRIR - Comment Resolution Meeting (Optional)
S2.07A.1040 S2.07A.1050 S2.07A.1060 S2.07A.1090 S2.07A.1100 S2.07A.1110 S2.07A.1120 S2.07A.1130 S2.07A.1150 S2.07A.1150 S2.07A.2000 S2.07A.2000 S2.07A.2000 S2.07A.2000 S2.07A.2050 S2.07A.2060	S2.07.A - I70 EB, DRIR - Concept Plans S2.07.A - I70 EB, DRIR - Prepare Concept Package S2.07.A - I70 EB, DRIR - QC / CJV / Interdiscipline S2.07.A - I70 EB, DRIR - Finalize Structural Concept Reports / Plans S2.07.A - I70 EB, DRIR - Submit Structural Concept Reports and Plans to CJV S2.07.A - I70 EB, DRIR - CJV Document Processing S2.07.A - I70 EB, DRIR - Submit Structural Concept Reports and Plans to CDOT S2.07.A - I70 EB, DRIR - CDOT Review - Structural Concept S2.07.A - I70 EB, DRIR - COMMENT Resolution Meeting (Optional) Ver Rock Island RR - Preliminary (30% Level) Plan Package S2.07.A - I70 EB, DRIR - Preliminary 30% Plan Package S2.07.A - I70 EB, DRIR - QC / CJV / Interdiscipline S2.07.A - I70 EB, DRIR - Finalize S2.07.A - I70 EB, DRIR - Preliminary (30% Level) Plan Package Submittal	5 2 5 3 0 5 0 15 1 58 58 30 5 3 0	5 2 5 3 0 5 0 15 1 1 58 58 30 5 3	21-May-18 29-May-18 31-May-18 07-Jun-18 12-Jun-18 27-Jul-18 20-Jun-18 20-Jun-18 20-Jun-18 02-Aug-18 09-Aug-18	25-May-18 30-May-18 06-Jun-18 11-Jun-18 11-Jun-18 18-Jun-18 06-Jul-18 27-Jul-18 27-Jul-18 11-Sep-18 11-Sep-18 01-Aug-18 08-Aug-18 13-Aug-18	94 94 94 94 94 94 81 81	I. S2.07.A-170 EB, DRIR - Concept Plans; I. S2.07.A-170 EB, DRIR - Prepare Concept Package; II. S2.07.A-170 EB, DRIR - QC//CJV / Interdiscipline II. S2.07.A-170 EB, DRIR - Gn/dize Structural Concept Reports / Plans S2.07.A-170 EB, DRIR - Submit Structural Concept Reports and Plans to CJV II. S2.07.A-170 EB, DRIR - CJV/Do oument Processing S2.07.A-170 EB, DRIR - Submit Structural Concept Reports and Plans to CDOT II. S2.07.A-170 EB, DRIR - Submit Structural Concept Reports and Plans to CDOT III. S2.07.A-170 EB, DRIR - CDOT Review - Structural Concept (S2.07.A-170 EB, DRIR - Comment Resolution Meeting (Optional)) S2.07.A-170 EB, DRIR - Preliminary 30% Plan Package II. S2.07.A-170 EB, DRIR - Preliminary 30% Plan Package II. S2.07.A-170 EB, DRIR - Preliminary 30% Level) Plan Package Submittal
S2.07A.1040 S2.07A.1050 S2.07A.1060 S2.07A.1090 S2.07A.1100 S2.07A.1110 S2.07A.1120 S2.07A.1130 S2.07A.1150 S2.07A.1150 S2.07A.2000 S2.07A.2000 S2.07A.2000 S2.07A.2000 S2.07A.2050 S2.07A.2060	S2.07.A - I70 EB, DRIR - Concept Plans S2.07.A - I70 EB, DRIR - Prepare Concept Package S2.07.A - I70 EB, DRIR - QC / CJV / Interdiscipline S2.07.A - I70 EB, DRIR - Finalize Structural Concept Reports / Plans S2.07.A - I70 EB, DRIR - Submit Structural Concept Reports and Plans to CJV S2.07.A - I70 EB, DRIR - CJV Document Processing S2.07.A - I70 EB, DRIR - Submit Structural Concept Reports and Plans to CDOT S2.07.A - I70 EB, DRIR - CDOT Review - Structural Concept S2.07.A - I70 EB, DRIR - COMMENT Resolution Meeting (Optional) Ver Rock Island RR - Preliminary (30% Level) Plan Package S2.07.A - I70 EB, DRIR - Preliminary 30% Plan Package S2.07.A - I70 EB, DRIR - QC / CJV / Interdiscipline S2.07.A - I70 EB, DRIR - Finalize S2.07.A - I70 EB, DRIR - Preliminary (30% Level) Plan Package Submittal S2.07.A - I70 EB, DRIR - Preliminary (30% Level) Plan Package Submittal	5 2 5 3 0 5 0 15 1 58 58 30 5 3 0	5 2 5 3 0 5 0 15 1 1 58 58 30 5 3 0 5 5 5 5 5 5 5 5 5 5 5 5 5 5 5	21-May-18 29-May-18 31-May-18 07-Jun-18 12-Jun-18 09-Jul-18 27-Jul-18 20-Jun-18 20-Jun-18 20-Jun-18	25-May-18 30-May-18 06-Jun-18 11-Jun-18 11-Jun-18 18-Jun-18 06-Jul-18 27-Jul-18 27-Jul-18 11-Sep-18 01-Aug-18 08-Aug-18 13-Aug-18 13-Aug-18	94 94 94 94 94 94 81 81	I. S2.07.A - 170 EB, DRIR - Concept Plans; I. S2.07.A - 170 EB, DRIR - Prepare Concept Package; II. S2.07.A - 170 EB, DRIR - QC/ CJV / Interdiscipline II. S2.07.A - 170 EB, DRIR - GIV Do currie It Processing S2.07.A - 170 EB, DRIR - Submit Structural Concept Reports and Plans to CJV II. S2.07.A - 170 EB, DRIR - CJV Do currie It Processing S2.07.A - 170 EB, DRIR - Submit Structural Concept Reports and Plans to CDO T II. S2.07.A - 170 EB, DRIR - Submit Structural Concept Reports and Plans to CDO T III. S2.07.A - 170 EB, DRIR - CDO T Review - Structural Concept; S2.07.A - 170 EB, DRIR - Comment Resolution Meeting (Optional) S2.07.A - 170 EB, DRIR - Pretiminary 30% Plan Package II. S2.07.A - 170 EB, DRIR - Pretiminary 30% Plan Package II. S2.07.A - 170 EB, DRIR - Finalize S2.07.A - 170 EB, DRIR - Finalize S2.07.A - 170 EB, DRIR - Finalize S2.07.A - 170 EB, DRIR - Finalize S2.07.A - 170 EB, DRIR - Finalize S2.07.A - 170 EB, DRIR - Finalize S2.07.A - 170 EB, DRIR - Finalize S2.07.A - 170 EB, DRIR - Finalize S2.07.A - 170 EB, DRIR - Finalize S2.07.A - 170 EB, DRIR - Finalize S2.07.A - 170 EB, DRIR - Finalize S2.07.A - 170 EB, DRIR - Finalize
S2.07A.1040 S2.07A.1050 S2.07A.1060 S2.07A.1090 S2.07A.1100 S2.07A.1110 S2.07A.1120 S2.07A.1130 S2.07A.1150 S2.07A.1150 S2.07A.2000 S2.07A.2000 S2.07A.2000 S2.07A.2000 S2.07A.2050 S2.07A.2060	S2.07.A - I70 EB, DRIR - Concept Plans S2.07.A - I70 EB, DRIR - Prepare Concept Package S2.07.A - I70 EB, DRIR - QC / CJV / Interdiscipline S2.07.A - I70 EB, DRIR - Finalize Structural Concept Reports / Plans S2.07.A - I70 EB, DRIR - Submit Structural Concept Reports and Plans to CJV S2.07.A - I70 EB, DRIR - CJV Document Processing S2.07.A - I70 EB, DRIR - Submit Structural Concept Reports and Plans to CDOT S2.07.A - I70 EB, DRIR - CDOT Review - Structural Concept S2.07.A - I70 EB, DRIR - COMMENT Resolution Meeting (Optional) Ver Rock Island RR - Preliminary (30% Level) Plan Package S2.07.A - I70 EB, DRIR - Preliminary 30% Plan Package S2.07.A - I70 EB, DRIR - QC / CJV / Interdiscipline S2.07.A - I70 EB, DRIR - Finalize S2.07.A - I70 EB, DRIR - Preliminary (30% Level) Plan Package Submittal	5 2 5 3 0 5 0 15 1 58 58 30 5 3 0	5 2 5 3 0 5 0 15 1 1 58 58 30 5 3	21-May-18 29-May-18 31-May-18 07-Jun-18 12-Jun-18 27-Jul-18 20-Jun-18 20-Jun-18 20-Jun-18 02-Aug-18 09-Aug-18	25-May-18 30-May-18 06-Jun-18 11-Jun-18 11-Jun-18 18-Jun-18 06-Jul-18 27-Jul-18 27-Jul-18 11-Sep-18 11-Sep-18 01-Aug-18 08-Aug-18 13-Aug-18	94 94 94 94 94 94 81 81	I. S2.07.A-170 EB, DRIR - Concept Plans; I. S2.07.A-170 EB, DRIR - Prepare Concept Package; II. S2.07.A-170 EB, DRIR - DC//CJV / Interdiscipline II. S2.07.A-170 EB, DRIR - Finalize Structural Concept Reports / Plans S2.07.A-170 EB, DRIR - Submit Structural Concept Reports and Plans to CJV II. S2.07.A-170 EB, DRIR - CJV/Do oument Processing S2.07.A-170 EB, DRIR - Submit Structural Concept Reports and Plans to CDOT II. S2.07.A-170 EB, DRIR - Submit Structural Concept Reports and Plans to CDOT III. S2.07.A-170 EB, DRIR - CDOT Review - Structural Concept; (S2.07.A-170 EB, DRIR - Comment Resolution Meeting (Optional) S2.07.A-170 EB, DRIR - Preliminary 30% Plan Package II. S2.07.A-170 EB, DRIR - Preliminary 30% Plan Package II. S2.07.A-170 EB, DRIR - Preliminary 30% Level) Plan Package Submittal S2.07.A-170 EB, DRIR - Preliminary (30% Level) Plan Package Submittal
S2.07A.1040 S2.07A.1050 S2.07A.1060 S2.07A.1090 S2.07A.1100 S2.07A.1110 S2.07A.1120 S2.07A.1130 S2.07A.1150 S2.07A.1150 S2.07A.2000 S2.07A.2000 S2.07A.2000 S2.07A.2000 S2.07A.2050 S2.07A.2060	S2.07.A - I70 EB, DRIR - Concept Plans S2.07.A - I70 EB, DRIR - Prepare Concept Package S2.07.A - I70 EB, DRIR - QC / CJV / Interdiscipline S2.07.A - I70 EB, DRIR - Finalize Structural Concept Reports / Plans S2.07.A - I70 EB, DRIR - Submit Structural Concept Reports and Plans to CJV S2.07.A - I70 EB, DRIR - CJV Document Processing S2.07.A - I70 EB, DRIR - Submit Structural Concept Reports and Plans to CDOT S2.07.A - I70 EB, DRIR - CDOT Review - Structural Concept S2.07.A - I70 EB, DRIR - COMMENT Resolution Meeting (Optional) Ver Rock Island RR - Preliminary (30% Level) Plan Package S2.07.A - I70 EB, DRIR - Preliminary 30% Plan Package S2.07.A - I70 EB, DRIR - QC / CJV / Interdiscipline S2.07.A - I70 EB, DRIR - Finalize S2.07.A - I70 EB, DRIR - Preliminary (30% Level) Plan Package Submittal S2.07.A - I70 EB, DRIR - Preliminary (30% Level) Plan Package Submittal	5 2 5 3 0 5 0 15 1 58 58 30 5 3 0	5 2 5 3 0 5 0 15 1 1 58 58 30 5 3 0 5 5 5 5 5 5 5 5 5 5 5 5 5 5 5	21-May-18 29-May-18 31-May-18 07-Jun-18 12-Jun-18 09-Jul-18 27-Jul-18 20-Jun-18 20-Jun-18 20-Jun-18 02-Aug-18 09-Aug-18	25-May-18 30-May-18 06-Jun-18 11-Jun-18 11-Jun-18 18-Jun-18 06-Jul-18 27-Jul-18 27-Jul-18 11-Sep-18 01-Aug-18 08-Aug-18 13-Aug-18 13-Aug-18	94 94 94 94 94 94 81 81	I. S2.07.A - 170 EB, DRIR - Concept Plans I. S2.07.A - 170 EB, DRIR - Prepare Concept Package: II. S2.07.A - 170 EB, DRIR - DC/ CJV / Interdiscipline II. S2.07.A - 170 EB, DRIR - DC/ CJV / Interdiscipline II. S2.07.A - 170 EB, DRIR - Submit Structural Concept Reports / Plans S2.07.A - 170 EB, DRIR - CJV/Document Processing II. S2.07.A - 170 EB, DRIR - Submit Structural Concept Reports and Plans to CJV II. S2.07.A - 170 EB, DRIR - Submit Structural Concept Reports and Plans to CDQ T III. S2.07.A - 170 EB, DRIR - Submit Structural Concept Reports and Plans to CDQ T III. S2.07.A - 170 EB, DRIR - COOT Review - Structural Concept II. S2.07.A - 170 EB, DRIR - Comment Resolution Meeting (Optional) S2.07.A - 170 EB, DRIR - Preliminary 30% Plan Package II. S2.07.A - 170 EB, DRIR - Finalize S2.07.A - 170 EB, DRIR - Finalize S2.07.A - 170 EB, DRIR - Finalize S2.07.A - 170 EB, DRIR - Freliminary (30% Level) Plan Package Submittal
S2.07A.1040 S2.07A.1050 S2.07A.1060 S2.07A.1090 S2.07A.1100 S2.07A.1110 S2.07A.1110 S2.07A.1120 S2.07A.1130 S2.07A.1150 S2.07A.1150 S2.07A.2000 S2.07A.2000 S2.07A.2000 S2.07A.2000 S2.07A.2000 S2.07A.2000 S2.07A.2080	S2.07.A - I70 EB, DRIR - Concept Plans S2.07.A - I70 EB, DRIR - Prepare Concept Package S2.07.A - I70 EB, DRIR - Prepare Concept Package S2.07.A - I70 EB, DRIR - GC / GJV / Interdiscipline S2.07.A - I70 EB, DRIR - Finalize Structural Concept Reports / Plans S2.07.A - I70 EB, DRIR - Submit Structural Concept Reports and Plans to CJV S2.07.A - I70 EB, DRIR - GJV Document Processing S2.07.A - I70 EB, DRIR - Submit Structural Concept Reports and Plans to CDOT S2.07.A - I70 EB, DRIR - CDOT Review - Structural Concept S2.07.A - I70 EB, DRIR - Comment Resolution Meeting (Optional) Ver Rock Island RR - Preliminary (30% Level) Plan Package S2.07.A - I70 EB, DRIR - Preliminary 30% Plan Package S2.07.A - I70 EB, DRIR - QC / GJV / Interdiscipline S2.07.A - I70 EB, DRIR - Finalize S2.07.A - I70 EB, DRIR - Preliminary (30% Level) Plan Package Submittal S2.07.A - I70 EB, DRIR - Preliminary (30% Level) Plan Package Submittal S2.07.A - I70 EB, DRIR - CJV Document Processing S2.07.A - I70 EB, DRIR - Submit Preliminary (30% Level) Plan Package to CDOT	5 2 5 3 0 5 0 15 1 1 58 58 30 5 3 0	5 2 5 3 0 5 0 15 1 1 58 58 30 5 3 0	21-May-18 29-May-18 31-May-18 07-Jun-18 12-Jun-18 27-Jul-18 20-Jun-18 20-Jun-18 20-Jun-18 02-Aug-18 09-Aug-18	25-May-18 30-May-18 06-Jun-18 11-Jun-18 11-Jun-18 18-Jun-18 06-Jul-18 27-Jul-18 27-Jul-18 11-Sep-18 11-Sep-18 01-Aug-18 08-Aug-18 13-Aug-18 13-Aug-18 20-Aug-18	94 94 94 94 94 94 81 81	I. S2.07.A.: I70 EB; DRIR - Concept Plans; I. S2.07.A.: I70 EB; DRIR - Prepare Concept Package; II. S2.07.A.: I70 EB; DRIR - GC: / CJV / Interdiscipline II. S2.07.A.: I70 EB; DRIR - GL: Structural Concept Reports / Plans S2.07.A.: I70 EB; DRIR - Submit Structural Concept Reports and Plans to CJV II. S2.07.A.: I70 EB; DRIR - GJV/Document Processing S2.07.A.: I70 EB; DRIR - Submit Structural Concept Reports and Plans to CJV II. S2.07.A.: I70 EB; DRIR - Submit Structural Concept Reports and Plans to CDOT III. S2.07.A.: I70 EB; DRIR - CDOT Review - Structural Concept: II. S2.07.A.: I70 EB; DRIR - Comment Resolution Meeting (Optional) S2.07.A.: I70 EB; DRIR - Submit Resolution Meeting (Optional) S2.07.A.: I70 EB; DRIR - GC: / CJV / Interdiscipline II. S2.07.A.: I70 EB; DRIR - GC: / CJV / Interdiscipline II. S2.07.A.: I70 EB; DRIR - GC: / CJV / Interdiscipline II. S2.07.A.: I70 EB; DRIR - GC: / CJV / Interdiscipline II. S2.07.A.: I70 EB; DRIR - GC: / CJV / Interdiscipline II. S2.07.A.: I70 EB; DRIR - GC: / CJV / Interdiscipline II. S2.07.A.: I70 EB; DRIR - GC: / CJV / Interdiscipline II. S2.07.A.: I70 EB; DRIR - GC: / CJV / Interdiscipline II. S2.07.A.: I70 EB; DRIR - GC: / CJV / Interdiscipline
S2.07A.1040 S2.07A.1050 S2.07A.1060 S2.07A.1090 S2.07A.1100 S2.07A.1110 S2.07A.1120 S2.07A.1130 S2.07A.1140 S2.07A.1150 S2.07A.2000 S2.07A.2000 S2.07A.2000 S2.07A.2000 S2.07A.2000 S2.07A.2000 S2.07A.2000 S2.07A.2000 S2.07A.2000 S2.07A.2000 S2.07A.2000 S2.07A.2000 S2.07A.2000 S2.07A.2000 S2.07A.2000	S2.07.A- I70 EB, DRIR - Concept Plans S2.07.A- I70 EB, DRIR - Prepare Concept Package S2.07.A- I70 EB, DRIR - Prepare Concept Package S2.07.A- I70 EB, DRIR - GC / GJV / Interdiscipline S2.07.A- I70 EB, DRIR - Finalize Structural Concept Reports / Plans S2.07.A- I70 EB, DRIR - Submit Structural Concept Reports and Plans to CJV S2.07.A- I70 EB, DRIR - GJV Document Processing S2.07.A- I70 EB, DRIR - Submit Structural Concept Reports and Plans to CDOT S2.07.A- I70 EB, DRIR - CDOT Review - Structural Concept S2.07.A- I70 EB, DRIR - Comment Resolution Meeting (Optional) Ver Rock Island RR - Preliminary (30% Level) Plan Package S2.07.A- I70 EB, DRIR - Preliminary 30% Plan Package S2.07.A- I70 EB, DRIR - Preliminary 30% Plan Package S2.07.A- I70 EB, DRIR - Finalize S2.07.A- I70 EB, DRIR - Preliminary (30% Level) Plan Package Submittal S2.07.A- I70 EB, DRIR - Preliminary (30% Level) Plan Package Submittal S2.07.A- I70 EB, DRIR - Submit Preliminary (30% Level) Plan Package to CDOT S2.07.A- I70 EB, DRIR - Submit Preliminary (30% Level) Plan Package to CDOT S2.07.A- I70 EB, DRIR - CDOT Review - 30% S2.07.A- I70 EB, DRIR - COMMENT Resolution Meeting (Optional)	5 2 5 3 0 5 0 15 1 58 58 30 5 3 0 5 0	5 2 5 3 0 5 0 5 0 15 1 1 58 58 30 5 3 0 5 0	21-May-18 29-May-18 31-May-18 07-Jun-18 12-Jun-18 09-Jul-18 27-Jul-18 20-Jun-18 20-Jun-18 02-Aug-18 09-Aug-18 14-Aug-18 21-Aug-18 11-Sep-18	25-May-18 30-May-18 06-Jun-18 11-Jun-18 11-Jun-18 18-Jun-18 06-Jul-18 27-Jul-18 27-Jul-18 11-Sep-18 01-Aug-18 08-Aug-18 13-Aug-18 20-Aug-18 20-Aug-18 11-Sep-18 11-Sep-18	94 94 94 94 94 81 81 81 81 81 81 81 81 81 81	I. S2.07.A.: I70 EB, DRIR - Concept Plans II. S2.07.A.: I70 EB, DRIR - Prepare Correct Package: II. S2.07.A.: I70 EB, DRIR - QC:/CJV / Interdiscipline III. S2.07.A.: I70 EB, DRIR: - GUV Document Processing S2.07.A.: I70 EB, DRIR: - Submit Structural Concept Reports and Plans to CJV II. S2.07.A.: I70 EB, DRIR: - GUV Document Processing S2.07.A.: I70 EB, DRIR: - Submit Structural Concept Reports and Plans to CDOT III. S2.07.A.: I70 EB, DRIR: - Submit Structural Concept: Reports and Plans to CDOT III. S2.07.A.: I70 EB, DRIR: - CDOT Review - Structural Concept: (S2.07.A.: I70 EB, DRIR: - COmment Resolution Meeting (Optional) S2.07.A.: I70 EB, DRIR: - Submit Preliminary 30% Plan Package II. S2.07.A.: I70 EB, DRIR: - GUV Document Processing S2.07.A.: I70 EB, DRIR: - GUV Document Processing S2.07.A.: I70 EB, DRIR: - Freliminary (30% Level) Plan Package Submittal S2.07.A.: I70 EB, DRIR: - Freliminary (30% Level) Plan Package to CDOT: S2.07.A.: I70 EB, DRIR: - CUV Document Processing S2.07.A.: I70 EB, DRIR: - CUV Document Processing S2.07.A.: I70 EB, DRIR: - CUV Document Processing S2.07.A.: I70 EB, DRIR: - CUV Document Processing S2.07.A.: I70 EB, DRIR: - CUV Document Processing S2.07.A.: I70 EB, DRIR: - CUV Document Processing
S2.07A.1040 S2.07A.1050 S2.07A.1060 S2.07A.1090 S2.07A.1100 S2.07A.1110 S2.07A.1120 S2.07A.1130 S2.07A.1140 S2.07A.1150 S2.07A.2000 S2.07A.2000 S2.07A.2000 S2.07A.2000 S2.07A.2000 S2.07A.2000 S2.07A.2000 S2.07A.2000 S2.07A.2000 S2.07A.2000 S2.07A.2000 S2.07A.2000 S2.07A.2000 S2.07A.2000 S2.07A.2000	S2.07.A - I70 EB, DRIR - Concept Plans S2.07.A - I70 EB, DRIR - Prepare Concept Package S2.07.A - I70 EB, DRIR - Prepare Concept Package S2.07.A - I70 EB, DRIR - GC / GJV / Interdiscipline S2.07.A - I70 EB, DRIR - Finalize Structural Concept Reports / Plans S2.07.A - I70 EB, DRIR - Submit Structural Concept Reports and Plans to CJV S2.07.A - I70 EB, DRIR - GJV Document Processing S2.07.A - I70 EB, DRIR - Submit Structural Concept Reports and Plans to CDOT S2.07.A - I70 EB, DRIR - CDOT Review - Structural Concept S2.07.A - I70 EB, DRIR - Comment Resolution Meeting (Optional) Ver Rock Island RR - Preliminary (30% Level) Plan Package S2.07.A - I70 EB, DRIR - Preliminary 30% Plan Package S2.07.A - I70 EB, DRIR - QC / GJV / Interdiscipline S2.07.A - I70 EB, DRIR - Finalize S2.07.A - I70 EB, DRIR - Preliminary (30% Level) Plan Package Submittal S2.07.A - I70 EB, DRIR - CJV Document Processing S2.07.A - I70 EB, DRIR - Submit Preliminary (30% Level) Plan Package to CDOT S2.07.A - I70 EB, DRIR - Submit Preliminary (30% Level) Plan Package to CDOT	5 2 5 3 0 5 0 15 1 1 58 58 30 5 3 0	5 2 5 3 0 5 0 15 1 1 58 58 30 5 3 0	21-May-18 29-May-18 31-May-18 07-Jun-18 12-Jun-18 09-Jul-18 27-Jul-18 20-Jun-18 20-Jun-18 20-Jun-18 09-Aug-18 14-Aug-18 11-Sep-18	25-May-18 30-May-18 06-Jun-18 11-Jun-18 11-Jun-18 18-Jun-18 06-Jul-18 27-Jul-18 27-Jul-18 11-Sep-18 01-Aug-18 08-Aug-18 13-Aug-18 20-Aug-18 20-Aug-18 11-Sep-18 11-Sep-18	94 94 94 94 94 94 81 81	I. S2.07.A.: I70 EB, DRIR - Concept Plans II. S2.07.A.: I70 EB, DRIR - Prepare Correct Package: II. S2.07.A.: I70 EB, DRIR - IQC://CJV/ Interdiscipline III. S2.07.A.: I70 EB, DRIR: - Gubrit Structural Concept Reports / Plans S2.07.A.: I70 EB, DRIR: - Submit Structural Concept Reports and Plans to CJV II. S2.07.A.: I70 EB, DRIR: - GJV/Document Processing S2.07.A.: I70 EB, DRIR: - Submit Structural Concept: Reports and Plans to CDOT III. S2.07.A.: I70 EB, DRIR: - CDOT Review - Structural Concept: III. S2.07.A.: I70 EB, DRIR: - CDOT Review - Structural Concept: III. S2.07.A.: I70 EB, DRIR: - COmment Resolution Meeting (Optional) S2.07.A.: I70 EB, DRIR: - COMMent Resolution Meeting (Optional) S2.07.A.: I70 EB, DRIR: - GUV/Duv/ Interdiscipline II. S2.07.A.: I70 EB, DRIR: - GUV/Duv/ Interdiscipline II. S2.07.A.: I70 EB, DRIR: - Freilminary 30% Level) Plan Package Submittal II. S2.07.A.: I70 EB, DRIR: - CUV/Document Processing S2.07.A.: I70 EB, DRIR: - CUV/Document Processing S2.07.A.: I70 EB, DRIR: - CUV/Document Processing S2.07.A.: I70 EB, DRIR: - CUV/Document Processing S2.07.A.: I70 EB, DRIR: - CUV/Document Processing S2.07.A.: I70 EB, DRIR: - CUV/Document Processing S2.07.A.: I70 EB, DRIR: - CUV/Document Processing S2.07.A.: I70 EB, DRIR: - CUV/Document Processing

♦ Milestone

Actual Work

Page 167 of 399 TASK filter: All Activities



Activity ID		Activity Name	Orgl Dur	Rem Dur	Start	Finish	Total Float 20	2018 2019 2020	2021 2022 2023 2024
							Float 20		
	S2.07A.3010	S2.07.A - I70 EB, DRIR - Road way Geometry Check	3	3	24-Sep-18	26-Sen-18	29	\$2.07.A+170 EB, DRIR + Roadway Ge	
	S2.07A.3020	S2.07.A - I70 EB, DRIR - Final Geotechnical Report	10	10	27-Sep-18	10-Oct-18	39	S2.07.A - I70 EB, DRIR - Final Geote	
			25		· ·		29		
	S2.07A.3030	S2.07.A - I70 EB, DRIR - Superstructure Design		25	27-Sep-18	31-Oct-18		S2:07.A- 170 EB, DRIR - Su perstruc	
	S2.07A.3040	S2.07.A - I70 EB, DRIR - Substructure Design	20	20	27-Sep-18	24-Oct-18	34	S2.07.A+170 EB DRIR - Substructu	1-1-1-1-4-1-1-1-1-1-1-1-1-1-1-1-1-1-1-1
	S2.07A.3050	S2.07.A - I70 EB, DRIR - Foundation Design	20	20	27-Sep-18	24-Oct-18	34	S2.07.A 70 EB DRIR Foundation	
	S2.07A.3060	S2.07.A - I70 EB, DRIR - Drawing Production (CADD)	20	20	04-Oct-18	31-Oct-18	29	S2,07.A-170 EB, DRIR - Drawing P	roduction:(CADD):
	S2.07A.3070	S2.07.A - I70 EB, DRIR - Internal 60% Design Package	0	0		31-Oct-18	29	S2:07:A-170 EB, DRIR - Internal 60	%¦Design Package: ::::::::::::::
	S2.07A.3080	S2.07.A - I70 EB, DRIR - Independent Design Check	10	10	01-Nov-18	14-Nov-18	29	1 \$2.07.A - 170 EB, DRIR - Independ	ent Design Check
	S2.07A.3090	S2.07.A - I70 EB, DRIR - Drawing Revisions (CADD)	15	15	02-Nov-18	26-Nov-18	29	S2.07.A-170 EB, DRIR - Drawing	Revisions (C'ADD)
	S2.07A.3100	S2.07.A - I70 EB, DRIR - Design Revisions	15	15	02-Nov-18	26-Nov-18	29	S2.07.A - 170 EB, DRIR - Design R	1_t1_t1_t1
	S2.07A.3110	S2.07.A - I70 EB, DRIR - Special Provisions	10	10	09-Nov-18	26-Nov-18	29	□ S2.07.A + 170 EB, DRIR + Special F	
	S2.07A.3120	S2.07.A - I70 EB, DRIR - Comment Resolution Meeting	1	1	15-Nov-18	15-Nov-18	29	II: \$2.07.A - I70 EB, DRIR - Comment	
	S2.07A.3130	S2.07.A - I70 EB, DRIR - Final Bridge Drainage Memo	3	3	20-Nov-18	26-Nov-18	34	: I S2.07.A-170 EB, DRIR - Final Brid	MITTER TAXABLE TERRET TERRET TERRET TERRET TERRET TERRET TERRET TERRET TERRET TERRET TERRET TERRET TERRET TERRET
	S2.07A.3140	S2.07.A - I70 EB, DRIR - 100% Plan Package	5	5	27-Nov-18	03-Dec-18	29		an Package
	S2.07A.3170	S2.07.A - I70 EB, DRIR - QC / CJV / Interdiscipline	5	5	04-Dec-18	10-Dec-18	29	1 \$2.07 A - 170 EB, DRIR - QO / QJ	V ∤ Interdiscipline
	S2.07A.3180	S2.07.A - I70 EB, DRIR - Final Design	5	5	11-Dec-18	17-Dec-18	29	1 S2.07.A - 170 EB, DRIR - Final De	asian
	S2.07A.3190	S2.07.A - I70 EB, DRIR - Submit Final (100% Level) Plan Pack age to CJV	0	0		17-Dec-18	29		Final (100% Léviel) Plan Package to CJV
	<u> </u>	52.07.7 17 6 2.2, 25 m C		Ü		17 200 10			
	S2.07A.3200	S2.07.A - 170 EB, DRIR - CJV Document Processing	5	5	18-Dec-18	24-Dec-18	29	II: S2.07.A+ I70 EB; DRIR + CJV Do	Valinted of Drindoholida
					10-060-10				
	S2.07A.3210	S2.07.A - I70 EB, DRIR - Submit Final (100% Level) Plan Package to CDOT	0	0		24-Dec-18	29		Final (100% Level) Plan Package to CDOT
		0.00							
	S2.07A.3220	S2.07.A - I70 EB, DRIR - CDOT Review - 100%	15	15	26-Dec-18	16-Jan-19	120	□ S2.07.A - I70 EB, DRIR - CDO	
	S2.07A.3230	S2.07.A - I70 EB, DRIR - Comment Resolution Meeting (Mandatory)	1	1	17-Jan-19	17-Jan-19	120	: : : : : : : : : : : : : : : : : : :	hent Resolution Meeting (Mandatory)
	S2.07.A - I70 EB over Den	ver Rock Island RR - Release for Construction (RFC)	49	49	11-Jan-19	20-Mar-19	120		
	S2.07A.4000	S2.07.A - I70 EB, DRIR - Release for Construction (RFC)	49	49	11-Jan-19	20-Mar-19	120	\$2.07.A - 170 EB, DRIR - Re	elease for Construction (RFC)
	S2.07A.4010	S2.07.A - I70 EB, DRIR - Design/Drawings Revisions	10	10	11-Jan-19	24-Jan-19	120	□ S2.07.A + I70 EB DRIR + Desig	n/Drawing's Revisions
	S2.07A.4020	S2.07.A - I70 EB, DRIR - Update Special Provisions	5	5	18-Jan-19	24-Jan-19	120	I S2.07.A + I70 EB, DRIR + Upda	
			3	3	25-Jan-19	29-Jan-19	120		
	S2.07A.4030	S2.07.A - I70 EB, DRIR - RFC Documents	-					I S2.07.A - I70 EB, DRIR - RFC	
	S2.07A.4060	S2.07.A - I70 EB, DRIR - QC / CJV / Interdiscipline	5	5	30-Jan-19	05-Feb-19	120	\$2.07.A-170.EB.DRIR-QC/	
	S2.07A.4070	S2.07.A - I70 EB, DRIR - Finalize RFC Package	5	5	06-Feb-19	12-Feb-19	120	I \$2.07 A - 170 EB, DRIR - Fina	ize RFC Package
	S2.07A.4080	S2.07.A - I70 EB, DRIR - Release for Construction (RFC) Submittal to CJV	0	0		12-Feb-19	120	◆ \$2.07 A - 170 EB, DRIR - Rete	ase for Construction (RFC) Submittal to CJV:
	S2.07A.4090	S2.07.A - I70 EB, DRIR - CJV Do cument Processing	5	5	13-Feb-19	19-Feb-19	120	II S2.07.A - 170 EB, DRIR - CJV	Dopument Processing
	S2.07A.4100	S2.07.A - I70 EB, DRIR - Release for Construction (RFC) Submittal to CD OT	0	0		19-Feb-19	120		ease for Construction (RFC) Submittal to CDOT
	G2.077 1100	SELOTAT TO EB, Britis Tiologo for Congression (111 C) Cabinities & CB C1		Ü		10 1 00 10	120		
	S2.07A.4110	S2.07.A - I70 EB, DRIR - CDOT Review - RFC	15	15	20-Feb-19	12-Mar-19	120	S2.07.A-170.EB, DRIR:-CD	MOTI Patrible DEC
		·							
	S2.07A.4120	S2.07.A - I70 EB, DRIR - Comment Resolution Meeting	1	1	13-Mar-19	13-Mar-19	120	: : : : : : : : : : : : : : : : : : :	
	S2.07A.4130	S2.07.A - I70 EB, DRIR - Acceptance	0	0		13-Mar-19	120	♦ \$2.07.A-170 EB, DRIR-Ad	1-1-1-1-1-1-1-1-1-1-1-1-1-1-1-1-1-1-1-
	S2.07A.4140	S2.07.A - I70 EB, DRIR - Final	5	5	14-Mar-19	20-Mar-19	120	;;;;;;;;;;;;;;;;;;;;;;;;;;;;;;;;;;;;;	na(, , , , , , , , , , , , , , , , , , ,
	S2.07A.4150	S2.07.A - I70 EB, DRIR - RFC Documents to Field	0	0		20-Mar-19	120		C Dacuments to Field
	S1.18.A - E-17-AFF 170 WB o	over Dahlia Street	151	151	07-May-18	10-Dec-18	190		
		nlia Street - Structural Concept Reports / Plans	49	49	07-May-18	16-Jul-18	112		
	S1.18A-1020	S1.18.A - I70 WB ov er Dahlia - Preliminary Ge ote chnical Report	5	5	07-May-18	11-May-18	108	I \$1.18.A - 170 WB over Dahlia - Preliminary Ge	orte minical Remorti
	G1:10/(1020	OT. 10.71 170 VVB OV CI Barria Treinfillary dedicambarricport		0	07 May 10	11 May 10	100	The state of the s	ACCOMMON TOPOTE
	- 01 104 1000	C1 10 A 170 MD aver Dablia Charateral Consent Departs / Diago	47	47	00 May 10	40 1.140	110		1. (.) (.) (.) (.) (.) (.) (.) (.) (.) (.
	S1.18A-1000	S1.18.A - I70 WB over Dahlia - Structural Concept Reports / Plans	47	47	09-May-18	16-Jul-18	112	\$1.18.A - 170 WB over Dahlia - Structural	Concept Reports/ Hans
	04 404 4046	04 40 A 170 M/D Public Po 1 Ali 177 Mil			00.14	40.14 :-		المناف ال	
	S1.18A-1010	S1.18.A - I70 WB ov er Dahlia - Roadway Alignment / Profile	2	2	09-May-18	10-May-18	106	I \$1.18 A - 170 WB over Dahlia - Roadway Aligr	ment/Profile
	S1.18A-1030	S1.18.A - I70 WB over Dahlia - Conceptual Design / Layout	10	10	09-May-18	22-May-18	106		
	S1.18A-1040	S1.18.A - I70 WB over Dahlia - Concept Report	5	5	23-May-18	30-May-18	106		prt::::::::::::::::::::::::::::::
	S1.18A-1050	S1.18.A - I70 WB ov er Dahlia - Concept Plans	5	5	23-May-18	30-May-18	106	I S1 18 A - 170 WB over Dahlia - Concept Plan	S::::::
	S1.18A-1060	S1.18.A - I70 WB ov er Dahlia - Prepare Concept Package	2	2	31-May-18	01-Jun-18	106	I :S1:18.A: I70 WB over Dahlia - Prepare Con	
	S1.18A-1090	S1.18.A - I70 WB over Dahlia - QC / CJV / Interdiscipline	5	5	04-Jun-18	08-Jun-18	106	1 \$1.18.A'- 170 WB over Dahlia - QC / CJW / Ir	
		·	-						· · · · · · · · · · · · · · · · · · ·
	S1.18A-1100	S1.18.A - I70 WB ov er Dahlia - Finalize Structural Concept Reports / Plans	3	3	11-Jun-18	13-Jun-18	106	I \$1.18 A - 170 WB over Dahlia - Finalize Stru	surar concept neputs/ rians
	04 404 4440	C4 40 A 170 MD aver Deblie Colores Colored Col				10 1 10	400		
	S1.18A-1110	S1.18.A - I70 WB over Dahlia - Submit Structural Concept Reports and Plans to	0	0		13-Jun-18	106	S1.18 A - 170 WB over Dahlia - Submit Struc	aurai Concept Reports and Hans 10 CJV
		CJV							
	S1.18A-1120	S1.18.A - I70 WB over Dahlia - CJV Document Processing	5	5	14-Jun-18	20-Jun-18	114	I S1.18.A - I70 WB over Dahlia - C.W Docum	
	S1.18A-1130	S1.18.A - I70 WB ov er Dahlia - Submit Structural Concept Reports and Plans to	0	0		22-Jun-18	112	♦ S1.18.A - 170 WB ov er Dahlja - Submit Stru	ctural Concept Reports and Plans to CDOT :
		CDOT							::::::::::::::::::::::::::::::::::::::
	S1.18A-1140	S1.18.A - I70 WB ov er Dahlia - CDOT Review - Structural Concept	15	15	25-Jun-18	16-Jul-18	112	S1.18.A - I70 WB over Dahlia - CDOT Re	view - Structural Concept
	<u> </u>								
					1		ш.		· · · · · · · · · · · · · · · · · · ·
Remaining	Level of Effort Re	emaining Work	^	ITC 4	A 1 7^				A 10007
•			CEN	HKA	AL 70				Central 70
Actual Leve	ei of Ettort Ci	ritical Remaining Work						Front Range	
Actual Wor	rk ♦ Mi	lilestone		age 168 o					
			TASK	filter: All	Activities			Mobility Group	
								· ·	

						Float	at 2017 2018 2019 2020 2021 2022 2023
S1.18A-1150	S1.18.A - I70 WB ov er Dahlia - Comment Resolution Meeting (Optional)	1	1	16-Jul-18	16-Jul-18	112	
		·	·				
	Oahlia Street - Preliminary (30% Level) Plan Package	47	47	09-May-18		128	=
S1.18A-2000	S1.18.A - I70 WB over Dahlia - 30% Design	47 17	47 17	09-May-18		128	<u></u>
S1.18A-2010	S1.18.A - I70 WB ov er Dahlia - Preliminary 30% Plan Package	17	17	09-May-18	01-Jun-18	130	U ST. 16.A- 170 WB OVEL Datilia - Prelimitary 30% Pan Fackage
S1.18A-2020	S1.18.A - I70 WB ov er Dahlia - QC / CJV / Interdiscipline	5	5	04-Jun-18	08-Jun-18	130	80
S1.18A-2050	S1.18.A - I70 WB ov er Dahlia - Finalize	3	3	11-Jun-18	13-Jun-18	130	30 I \$1.18.A-170 WB over Dahlia - Finalize
S1.18A-2060	S1.18.A - I70 WB ov er Dahlia - Preliminary (30% Level)Plan Package Submittal	0	0		13-Jun-18	130	30
		_	_				
S1.18A-2070	S1.18.A - I70 WB over Dahlia - CJV Document Processing	5	5	14-Jun-18		130	
S1.18A-2080	S1.18.A - I70 WB over Dahlia - Submit Preliminary (30% Level) Plan Package to CDOT	0	0		22-Jun-18	128	28
S1.18A-2090	S1.18.A - I70 WB ov er Dahlia - C DOT Review - 30%	15	15	25-Jun-18	16-Jul-18	128	28
S1.18A-2100	S1.18.A - I70 WB ov er Dahlia - Comment Resolution Meeting (Optional)	1	1	16-Jul-18	16-Jul-18	128	—
_	Dahlia Street - Final (100% Level) Plan Package	80	80	14-Jun-18		190	■
S1.18A-3000	S1.18.A - I70 WB over Dahlia - 100% Design	80	80	14-Jun-18	_	190	
S1.18A-3010	S1.18.A - I70 WB over Dahlia - Roadway Geometry Check	3	3	14-Jun-18	18-Jun-18	106	
S1.18A-3020 S1.18A-3030	S1.18.A - I70 WB over Dahlia - Final Geotechnical Report S1.18.A - I70 WB over Dahlia - Superstructure Design	10 25	10 25	14-Jun-18 19-Jun-18	27-Jun-18 24-Jul-18	119 106	
S1.18A-3040	S1.18.A-170 WB over Dahlia - Substructure Design	20	20	19-Jun-18	17-Jul-18	111	=
S1.18A-3050	S1.18.A - I70 WB over Dahlia - Foundation Design	20	20	19-Jun-18	17-Jul-18	111	—
S1.18A-3060	S1.18.A - I70 WB over Dahlia - Drawing Production (CADD)	20	20	26-Jun-18	24-Jul-18	106	
_							
S1.18A-3070	S1.18.A - I70 WB ov er Dahlia - Interna I 60% Design Package	0	0		24-Jul-18	106	06 S1.18.A-170 WB¦ov er Dahlia- Internal 60% Design Package
— C1 10A 0000	C1 10 A 170 WD avery Debtie Independent Design Obselv	10	10	05 1.140	07 A 10	100	
S1.18A-3080 S1.18A-3090	S1.18.A - I70 WB ov er Dahlia - Independent Design Check S1.18.A - I70 WB ov er Dahlia - Drawing Revisions (CADD)	10 15	10 15	25-Jul-18 26-Jul-18	07-Aug-18 15-Aug-18	106 106	
S1.18A-3100	S1.18.A - 170 WB over Dahlia - Design Revisions	15	15	26-Jul-18	15-Aug-18	106	— 11 : : : : : : : : : : : : : : : : : :
S1.18A-3110	S1.18.A - I70 WB over Dahlia - Special Provisions	10	10	02-Aug-18		106	🖟
S1.18A-3120	S1.18.A - I70 WB ov er Dahlia - Comment Resolution Meeting	1	1	08-Aug-18		106	─
S1.18A-3130	S1.18.A - I70 WB ov er Dahlia - Fina I Bridge Drain age Memo	3	3	13-Aug-18		111	-
S1.18A-3140	S1.18.A - I70 WB ov er Dahlia - 100% Plan Package	5	5	16-Aug-18		106	
S1.18A-3170	S1.18.A - I70 WB ov er Dahlia - QC / CJV / Interdiscipline	5 5	5	23-Aug-18		106	
S1.18A-3180 S1.18A-3190	S1.18.A - I70 WB ov er Dahlia - Final Design S1.18.A - I70 WB ov er Dahlia - Submit Final (100% Level) Plan Package to CJV	0	0	30-Aug-18	06-Sep-18 06-Sep-18	106 106	—II
31.10A-3190	31.10.A-170 WB 0V & Dallia - Sublilit Filla (100 % Level) Flatif ackage to GOV	0	0		00-Зер-10	100	o o o o o o o o o o o o o o o o o o o
S1.18A-3200	S1.18.A - I70 WB ov er Dahlia - CJV Document Processing	5	5	07-Sep-18	13-Sep-18	106	06
S1.18A-3210	S1.18.A - I70 WB over Dahlia - Submit Final (100% Level) Plan Package to	0	0		13-Sep-18	106	06 S1.18.A - 170 WB over Dahlia - Submit Final (100 % Level) Plan Package to CDOT
	CDOT			_			_ ::::::::::::::::::::::::::::::::::::
S1.18A-3220	S1.18.A - I70 WB ov er Dahlia - C DOT Review - 100%	15	15	14-Sep-18		190	
S1.18A-3230	S1.18.A - I70 WB over Dahlia - Comment Resolution Meeting (Mandatory)	1	1	05-Oct-18	05-Oct-18	190	1 S1:18:A- 170:WB over Dahlia - Comment Resolution Meeting (Mandatory)
S1.18.A - I70 WB over D	Dahlia Street - Release for Construction (RFC)	49	49	01-Oct-18	10-Dec-18	190	o l
S1.18A-4000	S1.18.A - I70 WB ov er Dahlia - Release for Construction (RFC)	49	49	01-Oct-18		190	
							_
S1.18A-4010	S1.18.A - I70 WB ov er Dahlia - Design/Drawings Revisions	10	10	01-Oct-18	12-Oct-18	190	
S1.18A-4020 S1.18A-4030	S1.18.A - I70 WB ov er Dahlia - Update Special Provisions S1.18.A - I70 WB ov er Dahlia - RFC Documents	5 3	5 3	08-Oct-18 15-Oct-18	12-Oct-18 17-Oct-18	190 190	
S1.18A-4060	S1.18.A - 170 WB over Dahlia - APC Documents S1.18.A - 170 WB over Dahlia - QC / C.W / Interdiscipline	5	5	18-Oct-18	24-Oct-18	190	─ ┃
S1.18A-4070	S1.18.A-170 WB over Dahlia - Finalize RFC Package	5	5	25-Oct-18		190	— <mark> </mark>
S1.18A-4080	S1.18.A - I70 WB over Dahlia - Release for Construction (RFC) Submittal to CJV	0	0		31-Oct-18	190	
S1.18A-4090	S1.18.A - I70 WB over Dahlia - CJV Document Processing	5	5	01-Nov-18		190	
S1.18A-4100	S1.18.A - I70 WB over Dahlia - Release for Construction (RFC) Submittal to CDOT	0	0		07-Nov-18	190	S1:18:A-:170 WB over Dahlia - Release for Construction (RFC) Submitted to CDOT
■ S1.18A-4110	S1.18.A - I70 WB ov er Dahlia - C DOT Review - RFC	15	15	08-Nov-18	30-Nov-18	190	□ S1:18.A I70 WB over Dahlia - C.DO.T.Review - RFC
S1.18A-4110	S1.18.A-170 WB over Dahlia - Comment Resolution Meeting	1	1	03-Nov-18		190	
S1.18A-4130	S1.18.A - I70 WB ov er Dahlia - Acceptance	0	0		03-Dec-18	190	— <mark> </mark>
S1.18A-4140	S1.18.A - I70 WB ov er Dahlia - Fina I	5	5	04-Dec-18	10-Dec-18	190	00 10 S1.18∖A'-170∖WBoverDahlia-Final

Orgl Dur Rem Dur Start Finish Total

Rema Actual

Actual Work

Activity ID

◆ Milestone

Page 169 of 399 TASK filter: All Activities



	Activity Name	J. g. 2 al	Rem Dur	Start	Finish	Total Float	2017 JJ S	2018 2019 2020 2021 2022 2023
S1.18A-4150	S1.18.A - I70 WB over Dahlia - RFC Documents to Field	0	0		10-Dec-18	190	144 13	♦ S1.18;A-:I70;WB over Dahlia + RFC Documents to Field:
S1.19.A - E-17-AFG 170 EE	B over Dahlia Street	159	159	09-May-18	24-Dec-18	135		
	ahlia Street - Structural Concept Reports / Plans	47	47	09-May-18		106		
S1.19A-1000	S1.19.A - I70 EB over Dahlia - Structural Concept Reports / Plans	47	47	09-May-18	16-Jul-18	106		\$1.19.A - 170 EB over Dahlia - Structural Concept Reports / Plans
S1.19A-1010	S1.19.A - I70 EB over Dahlia - Roadway Alignment / Profile	2	2	09-May-18	10-May-18	100		I \$1.19.A - I70 EB over Dahlia - Roadway Alignment / Profile
S1.19A-1020	S1.19.A - I70 EB over Dahlia - Preliminary Geotechnica I Report	5	5	09-May-18	15-May-18	100		ill \$1.19.A - 170 EB over Dahlia - Preliminary Geotechnical Report
■ S1.19A-1030	S1.19.A - I70 EB over Dahlia - Conceptual Design / Layout	10	10	09-May-18	22-May-18	100		□ S1.19.A-170 EB over Dahlia - Conceptual Design / Layout
S1.19A-1030	S1.19.A-170 EB over Dahlia - Concept Report	5	5	23-May-18	-	100		IL S1:19.A- 170 EB over Dahlia - Concept Report
S1.19A-1050	S1.19.A-170 EBover Dahlia - Concept Plans	5	5	23-May-18	-	100	1111	I S1:19.A+ 170 EBover Dahlia + Concept Report
S1.19A-1050	S1.19.A-170 EBover Dahlia - Concept Flackage	2	2	31-May-18	-	100		I S1:19:A- 170 EBover Dahlia - Prepare Concept Package
S1.19A-1000	S1.19.A-170 EBover Dahlia - Trepare Concept Fackage S1.19.A-170 EBover Dahlia - QC / CJV / Interdiscipline	5	5	04-Jun-18	08-Jun-18	100		I \$1.19.A-170 EBover Dahlia - QC / CJV / Interdisophine
S1.19A-1100	S1.19.A-170 EBover Dahlia - GC/ GSV/ liner dscpline S1.19.A-170 EBover Dahlia - Finalize Structural Concept Reports/ Plans	3	3	11-Jun-18	13-Jun-18	100		I \$1.19:A-17:0 EBover Dahlia: -Enalize Structural Concept Reports/ Plans
31.13A-1100	31.19.A-170 EBOVET Datilla - Filialize Structural Concept Nepotts/Frans	3	3	11-5011-16	13-3411-16	100		1; \$1; (3;A-1)(0; Eq.(ve); Datitia; -1; Intalize \$0; Columbia; \$0)(Dept.) reprofits/(1)alis
S1.19A-1110	S1.19.A - I70 EB over Dahlia - Submit Structural Concept Reports and Plans to	0	0		13-Jun-18	100	1111	♦ \$1.19;A-I70 EBover Dahlia;-:Submit Structural Concept Reports and Plans to CJV
	CJV				10 00.1 10		1111	
S1.19A-1120	S1.19.A - I70 EB over Dahlia - CJV Document Processing	5	5	14-Jun-18	20-Jun-18	108		III S1.19.A - I70 ÈB over Dahlia - CJV Document Proœssing
S1.19A-1130	S1.19.A - I70 EB over Dahlia - Submit Structural Concept Reports and Plans to	0	0		22-Jun-18	106		♦ S1.19.A - 170 EB over Dahlia - Submit Structural Concept Reports and Plans to CDOT
_	CDOT							
S1.19A-1140	S1.19.A - I70 EB over Dahlia - CDOT Review - Structural Concept	15	15	25-Jun-18	16-Jul-18	106		☐ S1.19.A-;170 EB over Dahlia -;CDOT Review - Structural Concept
							1111	
S1.19A-1150	S1.19.A - I70 EB over Dahlia - Comment Resolution Meeting (Optional)	1	1	16-Jul-18	16-Jul-18	106		\$1.19.4- 170 EB over Dahtia - Comment Resolution Meeting (Optional);
	ahlia Street - Preliminary (30% Level) Plan Package	46	46	09-May-18	13-Jul-18	123	1111	
S1.19A-2000	S1.19.A - I70 EB over Dahlia - 30% Design	46	46	09-May-18	13-Jul-18	123	1111	
S1.19A-2010	S1.19.A - I70 EB over Dahlia - Preliminary 30% Plan Package	17	17	09-May-18	01-Jun-18	125		□ S1,19.A-I70 EBover Dahlia - Preliminary 30% Plant Package
— 04 40A 0000	04 40 A 170 FB P. I.F. 00 / 0 W/ I.H f. :: F.			04 1 40	00 1 10	405		
S1.19A-2020	S1.19.A - I70 EB over Dahlia - QC / CJV / Interdiscipline	5	5	04-Jun-18	08-Jun-18	125	1111	I S1.19/A-170 EBoverDahlla - QC /CJV / Interdisopline
S1.19A-2050	S1.19.A - I70 EB over Dahlia - Finalize	3	3	11-Jun-18	13-Jun-18	125	1111	\$1.19 A-170 EB over Dahlia - Finalize
S1.19A-2060	S1.19.A - I70 EB over Dahlia - Preliminary (30% Lev el)Plan Package Sub mittal	0	0		13-Jun-18	125		♦ \$1.19;A - 170 EB over Dahlia - Preliminary (30% Level) Plan Package Submittal
■ S1.19A-2070	S1.19.A - I70 EB over Dahlia - CJV Document Processing	5	5	14-Jun-18	20-Jun-18	125		□ S1.19.A - I70 EB over Dahlia - CJV Document Processing
	S1.19.A-170 EB over Dahlia - Cov Document Froessing S1.19.A-170 EB over Dahlia - Submit Preliminary (30% Level) Plan Package to	0	0	14-3011-10		123		S1.19.A-170 EB over Dahlia - Submit Preliminary (30% Level) Plan Package to CDOT
S1.19A-2080	CDOT	0	U		22-Jun-18	123		Si.:19.A-170 Eb over Daniia - Subtilit Pre intilitary (50% Level) Fran Fackage (0,CDO 1)
■ S1.19A-2090	S1.19.A - I70 EB over Dahlia - CDOT Review - 30%	14	14	25-Jun-18	13-Jul-18	123		☐ : \$1:.19:A - 170 EB over Dahlia; - CDOT Review - 30%
S1.19A-2100	S1.19.A - I70 EB over Dahlia - Comment Resolution Meeting (Optional)	1	1	13-Jul-18	13-Jul-18	123		S1.19.A - 170 EB over Dahlla: - Comment Resolution; Meeting; (Optional);
	у по по по по по по по по по по по по по				10 00 10			
S1.19.A - I70 EB over Da	ahlia Street - Final (100% Level) Plan Package	86	86	14-Jun-18	15-Oct-18	135		
S1.19A-3000	S1.19.A - I70 EB over Dahlia - 100% Design	86	86	14-Jun-18	15-Oct-18	135		S1.19.A - I70 EB over Dahlia - 100% Design
S1.19A-3010	S1.19.A - I70 EB over Dahlia - Roadway Geometry Check	3	3	14-Jun-18	18-Jun-18	100		I S1.19.A - 170 EB over Dahlia - Roadway Geometry Check
S1.19A-3020	S1.19.A - I70 EB over Dahlia - Final Geotechnical Report	10	10	14-Jun-18	27-Jun-18	113		🗓 St.19.A i 170 EB over Dahlia i Final Geotechnical Report
S1.19A-3030	S1.19.A - I70 EB over Dahlia - Superstructure Design	25	25	19-Jun-18	24-Jul-18	100	1111	. ☐: S1.19.A-; l70 ĒB over Dahlia - Superstructure; Design
S1.19A-3040	S1.19.A - I70 EB over Dahlia - Substructure Design	20	20	19-Jun-18	17-Jul-18	105	1111	🗎 St. 19.A - 170 EB over Dahlia - Substructure Design
S1.19A-3050	S1.19.A - I70 EB over Dahlia - Foundation Design	20	20	19-Jun-18	17-Jul-18	105		🗎 \$1.19.A - I70 EB over Dahlia - Foundation Design
S1.19A-3060	S1.19.A - I70 EB over Dahlia - Drawing Production (CADD)	20	20	26-Jun-18	24-Jul-18	100		□ S1.19.A - I70 EB over Dahlia - Drawing Production (CADD)
S1.19A-3070	S1.19.A - I70 EB over Dahlia - Internal 60% Design Package	0	0		24-Jul-18	100		♦ S1.19.A - 170 EB over Dahlia - Internal 60% Design Package
							1111	
S1.19A-3080	S1.19.A - I70 EB over Dahlia - Independent Design Check	10	10	25-Jul-18	07-Aug-18	100		🟮 S1;19.A- I70 EBover;Dahlia - Independent Design Check
S1.19A-3090	S1.19.A - I70 EB over Dahlia - Drawing Revisions (CADD)	15	15	26-Jul-18	15-Aug-18	100		🗖 Ś1:19;A-170, EB over, Dahlia;-;Drawing;Revisions;(CADD);
S1.19A-3100	S1.19.A - I70 EB over Dahlia - Design Revisions	15	15	26-Jul-18	15-Aug-18	100		□ S1.19:A-I70 EB over Dahlia:-Design Revisions
S1.19A-3110	S1.19.A - I70 EB over Dahlia - Special Provisions	10	10	02-Aug-18	15-Aug-18	100		10 S1.19.A - 170 EB over Dahlia - Special Provisions
S1.19A-3120	S1.19.A - I70 EB over Dahlia - Comment Resolution Meeting	1	1	08-Aug-18		100		I S1:19.A-170 EB over Dahlia - Comment Resolution Meeting
S1.19A-3130	S1.19.A - I70 EB over Dahlia - Final Bridg e Drainage Memo	3	3	13-Aug-18	15-Aug-18	100		I, \$1, 19, A - 170 EB over Dahlia: - Final Bridge Drainage Memo
S1.19A-3140	S1.19.A - I70 EB over Dahlia - 100% Plan Package	5	5	16-Aug-18	22-Aug-18	100		I; S1.19.A - 170 EB over Dahlia - 100% Plan Package
S1.19A-3170	S1.19.A - I70 EB over Dahlia - QC / CJV / Inter discipline	5	5	23-Aug-18	29-Aug-18	100		lt:S:1:19.A+170 EBover Dahlia + QC / CJV /∶Interdiscipline
S1.19A-3180	S1.19.A - I70 EB over Dahlia - Final Design	11	11	30-Aug-18	14-Sep-18	100		🔲 \$1.19.A - I70 EB over Dahlia - Final Design
S1.19A-3190	S1.19.A - I70 EB over Dahlia - Submit Final (100% Level) Plan Package to CJV	0	0		14-Sep-18	100		♦ \$1.19.A - 170 EB over Dahlia - Submit Final (100% Level) Plan Package to CJV
	S1.19.A - I70 EB over Dahlia - CJV Document Processing	5	5	17-Sep-18		100		II; S1.19.A+I70 EB over Dahlia - CJV Document Processing
S1.19A-3200	S1.19.A - I70 EB over Dahlia - Submit Final (100% Level) Plan Package to	0	0		21-Sep-18	100		
S1.19A-3200 S1.19A-3210								
S1.19A-3210	CDOT						1111	
		15	15	24-Sep-18	12-Oct-18	135		🗓 \$1:19:A-170 EBover Dahlja:-CDOT Review - 100%

Rem Actua Actual Work

Activity ID

◆ Milestone

Page 170 of 399 TASK filter: All Activities





	Activity Name	Orgi Dul	Rem Dur	Start	Finish	Total Float	2017 2018 2019 2020 2021 2022 2023 J J J J J J J J J J
S1.19A-3230	S1.19.A - I70 EB over Dahlia - Comment Resolution Meeting (Mandatory)	1	1	15-Oct-18	15-Oct-18	135	
- C1 10 A 170 EB ever D	ahlia Street - Release for Construction (RFC)	53	53	09-Oct-18	24-Dec-18	135	
S1.19.A - 170 EB OVER D	S1.19.A - I70 EB over Dahlia - Release for Construction (RFC)	53	53	09-Oct-18	24-Dec-18	135	S1.:19.A+ I70 EB over Dahlia + Release for Construction (RFC)
G1.13/1 4000	OT. 15.7 TO EBOVOT Buttild Trestade for Contain action (The Cy	30	30	03 001 10	24 000 10	100	
S1.19A-4010	S1.19.A - I70 EB over Dahlia - Design/Drawings Revisions	10	10	09-Oct-18	22-Oct-18	135	□ S1.19.A - I70 EB over Dahlia - De sig n/Drawings R evisions
S1.19A-4020	S1.19.A - I70 EB over Dahlia - Update Special Provisions	5	5	16-Oct-18	22-Oct-18	135	II: S1.19.A - 170 EB över Dahlia - Update Special Provisions
S1.19A-4030	S1.19.A - I70 EB over Dahlia - RFC Documents	3	3	23-Oct-18	25-Oct-18	135	I S1.19.A+170 EB över Dahlia + RFC Doduments
S1.19A-4060	S1.19.A - I70 EB over Dahlia - QC / CJV / Interdiscipline	5	5	26-Oct-18	01-Nov-18	135	I S1;19:A- 170 EBoyer Dahlia - QC / CJV / Interdiscoline
S1.19A-4070	S1.19.A - I70 EBover Dahlia - Finalize RFC Package	9	9	02-Nov-18	14-Nov-18	135	D \$1.19.A-170 EB over Dahlia - Finalize RFC Package
S1.19A-4080	S1.19.A - I70 EB over Dahlia - Release for Construction (RFC) Submittal to CJV	0	0		14-Nov-18	135	♦ \$1.19.A - 170 EB over Dahlia - Release for Construction (RFC) Submittal to CJV
S1.19A-4090	S1.19.A - I70 EB over Dahlia - CJV Document Processing	5	5	15-Nov-18	21-Nov-18	135	I S1.19.A - 170 EB over Dahlia - CJV Document Processing
S1.19A-4100	S1.19.A - I70 EB over Dahlia - Release for Construction (RFC) Submittal to	0	0	.0.101	21-Nov-18	135	\$ S1.19.A-170 EB over Dahlia - Release for Construction (RFC) Submittal to CDOT
	CDOT						
S1.19A-4110	S1.19.A - I70 EB over Dahlia - CDOT Review - RFC	15	15	26-Nov-18	14-Dec-18	135	□ \$1.19.A - 170 EB over Dahlia - CDOT Review - RFC
S1.19A-4120	S1.19.A - I70 EB over Dahlia - Comment Resolution Meeting	1	1	17-Dec-18	17-Dec-18	135	I S1.19.A - 170 EB over Dahlia - Gomment Resolution Meeting
S1.19A-4130	S1.19.A - I70 EB over Dahlia - Acceptance	0	0		17-Dec-18	135	♦ \$1.19.A - 170 EB over Dahlia - Acceptance
S1.19A-4140	S1.19.A - I70 EB over Dahlia - Final	5	5	18-Dec-18	24-Dec-18	135	II S1.19.A- 170 EB over Dahlia - Final
S1.19A-4150	S1.19.A - I70 EB over Dahlia - RFC Documents to Field	150	0	08-Jun-18	24-Dec-18	135	♦ S1.19.A- 170 EB over Dahlia - RFC Documents to Field
S2.10.A - E-17-AFR 170 EI	DEB over Quebec Street - Structural Concept Reports / Plans	45	150 45		11-Jan-19 10-Aug-18	168 89	
S2.10A.1000	S2.10.A - I70 EB. Quebec - Structural Concept Reports / Plans	45	45	08-Jun-18	10-Aug-18	89	S2.10;A-170;EB, Quebec - Structural Concept Reports/ Plans
<u> </u>				00 00	107.09.10		And And And And And And And Andrews and An
S2.10A.1010	S2.10.A - I70 EB, Quebec - Roadway Alignment / Profile	2	2	08-Jun-18	11-Jun-18	71	I \$2.10,A-170 EB, Québec + Road way Alignment / Profile
S2.10A.1020	S2.10.A - I70 EB, Quebec - Preliminary Geotechnical Report	5	5	08-Jun-18	14-Jun-18	81	:I \$2:10;A-170;EB, Quebec + Preliminary;Geptechnical Report
	00 40 A 170 FB O alter Occasil al Decise (Least	10	10	00 1 10	04 1 40	71	
S2.10A.1030 S2.10A.1040	S2.10.A - I70 EB, Quebec - Conceptual Design / Layout S2.10.A - I70 EB, Quebec - Concept Report	10 5	10 5	08-Jun-18 22-Jun-18	21-Jun-18 28-Jun-18	71	.0; S2.10.A→170 E.B.; Quebec; Conceptual Design / Layqut It: S2.10.A→170 E.B.; Quebec; Concept; Repart
S2.10A.1040	S2.10.A-170 EB, Quebec - Concept Report	5	5	22-Jun-18	28-Jun-18	71	I S2.10.A→ 170 EB, Quebec: - Concept Report
S2.10A.1060	S2.10.A - I70 EB, Quebec - Prepare Concept Package	2	2	29-Jun-18	02-Jul-18	71	S2:10.A - 170 EB, Quebec - Prepare Concept Package
S2.10A.1090	S2.10.A - I70 EB, Quebec - QC / CJV / Interdiscipline	5	5	03-Jul-18	10-Jul-18	71	II S2.10;A-170;EB, Quebec, -QC / CJV/ Interdiscipline
S2.10A.1100	S2.10.A - I70 EB, Quebec - Finalize Structural Concept Reports / Plans	3	3	11-Jul-18	13-Jul-18	71	\$2.10:A:-170 EB, Quebec - Finalize Structural Concept Reports / Plans
_							
S2.10A.1110	S2.10.A - I70 EB, Quebec - Submit Structural Concept Reports and Plans to CJV	0	0		13-Jul-18	71	♦ \$2.10:A-170 EB, Quebec - Submit Structural Concept Reports and Plans to CJV
S2.10A.1120	S2.10.A - I70 EB, Quebec - CJV Document Processing	5	5	16-Jul-18	20-Jul-18	89	I S2.10.A -; I70 E.B.; Quebec ; CJV Dacument Processing
S2.10A.1120	S2.10.A-170 EB, Quebec - Cov Document Frocessing S2.10.A-170 EB, Quebec - Submit Structural Concept Reports and Plans to	0	0	10-301-10	20-Jul-18	89	S2.10.A - 170 E.B. Quiedec - SubmittStructural Concept Reports and Plans to CDOT
<u> </u>	CDOT				20 001 10	03	2. 10.74 To E.B. Sea doc Committee admit on optimapore and main a food of
S2.10A.1140	S2.10.A - I70 EB, Quebec - CDOT Review - Structural Concept	15	15	23-Jul-18	10-Aug-18	89	☐ : \$2.10:A-170 EB, Quebec - CDOT Review - Structural Concept
S2.10A.1150	S2.10.A - I70 EB, Quebec - Comment Resolution Meeting (Optional)	1	1	10-Aug-18	10-Aug-18	89	I S2.10:A-I70/EB, Quebec - Comment Resolution Meeting (Optional)
S2.10.A - E-17-AFR 170	EB over Quebec Street - Preliminary (30% Level) Plan Package	45	45	08-Jun-18	10-Aug-18	95	
S2.10A.2000	S2.10.A - I70 EB, Quebec - 30% De sign	45	45	08-Jun-18	10-Aug-18	95	S2.10.A-170 EB, Quebec - 30% Delsign
S2.10A.2010	S2.10.A - I70 EB, Quebec - Preliminary 30% Plan Package	17	17	08-Jun-18	02-Jul-18	95	□ S2:10.A- [70 EB; Quebec - Preliminary 30% Plan Package
S2.10A.2020	S2.10.A - I70 EB, Quebec - QC / CJV / Interdiscipline	5	5	03-Jul-18	10-Jul-18	95	II \$2,10,A-170,EB, Quebec - QG / CJV/ Interdiscipline
S2.10A.2050	S2.10.A - I70 EB, Quebec - Finalize	3	3	11-Jul-18	13-Jul-18	95	I \$2.10.A-170 EB, Quebec - Finalize
S2.10A.2060	S2.10.A - I70 EB, Quebec - Preliminary (30% Level) Plan Package Submittal	0	0		13-Jul-18	95	♦ \$2.10.A-170 EB, Quebec - Preliminary (30% Level) Plan Package Submittal
S2.10A.2070	S2.10.A - I70 EB, Quebec - CJV Document Processing	5	5	16-Jul-18	20-Jul-18	95	II: S2.10.A -∤170 E.B.; Quebec - CJV Document Processing;
S2.10A.2080	S2.10.A - I70 EB, Quebec - Submit Preliminary (30% Level)Plan Package to	0	0	10 001 10	20-Jul-18	95	S2.10.A - 170 EB, Queblec - Submit Preliminary (30% Level) Plan Package to CDOT
	CDOT						
S2.10A.2090	S2.10.A - I70 EB, Quebec - CDOT Review - 30%	15	15	23-Jul-18	10-Aug-18	95	☐ : \$2.10,A-170 EB, Québec - CDOT Réview - 30%
S2.10A.2100	S2.10.A - I70 EB, Quebec - Comment Resolution Meeting (Optional)	1	1	10-Aug-18	10-Aug-18	95	I \$2.10.A-170 EB, Quebec - Comment Resolution Meeting (Optional)
	EB over Quebec Street - Final (100% Level) Plan Package	82	82	16-Jul-18	07-Nov-18	168	CO 10 A 170 ED Duchos 1000/ Platins
S2.10A.3000 S2.10A.3010	S2.10.A - I70 EB, Quebec - 100% Design S2.10.A - I70 EB, Quebec - Roadway Geometry Check	82	82	16-Jul-18 16-Jul-18	07-Nov-18 18-Jul-18	168 71	S2:10;A'-170;EB; Quiebec - 100% Design; 1: S2:10:A - 170;EB; Quiebec - Road way, Geometry Check
S2.10A.3010	S2.10.A - 170 EB, Quebec - Roadway Geometry Check S2.10.A - 170 EB, Quebec - Final Geotechnical Report	10	10	16-Jul-18	27-Jul-18	84	I. S2.10.А - 170 E.b., Quebec - Float way, Geometry Chebx
S2.10A.3030	S2.10.A - I70 EB, Quebec - Superstructure Design	25	25	19-Jul-18	22-Aug-18	71	S2.10.A - I70 E.B. Quebec - Superstructure Design
S2.10A.3040	S2.10.A - I70 EB, Quebec - Substructure Design	20	20	19-Jul-18	15-Aug-18	76	S2.10,A-170 EB, Quebec - Substructure Design
S2.10A.3050	S2.10.A - I70 EB, Quebec - Foundation Design	20	20	19-Jul-18	15-Aug-18	76	□ \$2.10;A-170 EB, Quebe¢-Foundation Design
	·						

♦ Milestone

Actual Work

Page 171 of 399 TASK filter: All Activities



	Activity Name	Orgl Dur	Rem Du	r Start	Finish	Float 20	
S2.10A.3060	S2.10.A - I70 EB, Quebec - Drawing Production (CADD)	20	20	26-Jul-18	22-Aug-18	71	JJ S J J J J A J J A J J A J J A J J J J
S2.10A.3070	S2.10.A - I70 EB, Quebec - Internal 60% Design Package	0	0	20 00. 10	22-Aug-18	71	◆ S2.10.A + I70 EB, Quebec - Internal 60% Design Package
S2.10A.3080	S2.10.A - I70 EB, Quebec - Independent Design Check	10	10	23-Aug-18	-	71	□ S2:10.A-170 EB, Quebec - Independent Design Check
S2.10A.3090	S2.10.A - I70 EB, Quebec - Drawing Revisions (CADD)	15	15	24-Aug-18		71	□ S2.10.A - I70 EB, Quebec - Drawing Revisions (C'ADD)
S2.10A.3100	S2.10.A - I70 EB, Quebec - Design Revisions	15	15	24-Aug-18		71	□ S2.10.A - 170 EB, Quebec - Design Revisions
S2.10A.3110	S2.10.A - I70 EB, Quebec - Special Provisions	10	10	31-Aug-18		71	□ S2.10.A - 170 EB. Quebec - Special Provisions
S2.10A.3110	S2.10.A - 170 EB, Quebec - Special 110 visions S2.10.A - 170 EB, Quebec - Comment Resolution Meeting	10	1	07-Sep-18		71	S2.10:A-170:EB, Quebec - Comment Resolution Meeting
		-	_	· · · · · · · · · · · · · · · · · · ·			
S2.10A.3130	S2.10.A - I70 EB, Quebec - Fin al Bridge Drainage Memo	3	3	12-Sep-18		76 71	II S2.10.A - 170 EB, Quebec - Final Bridge Drainage Memo
S2.10A.3140	S2.10.A - I70 EB, Quebec - 100% Plan Package	5	5	17-Sep-18	21-Sep-18		II S2.10.A - 170 EB, Qu'ebec - 100% Plan Package
S2.10A.3170	S2.10.A - I70 EB, Quebec - QC / CJV / Interdiscipline	5	5	24-Sep-18	28-Sep-18	71	I S2.10.A- (70 EB, Quebec; -QC /;QJV / Interdiscipline
S2.10A.3180	S2.10.A - I70 EB, Quebec - Final Design	7	7	01-Oct-18	09-Oct-18	71	D \$2,10.A - 170 EB, Quebec - Final Design
S2.10A.3190	S2.10.A - I70 EB, Quebec - Submit Final (100% Level) Plan Package to CJV	0	0		09-Oct-18	71	♦ \$2.10.A - I70 EB, Quebec - Submit Final (100% Leviet) Plan Package to CJV
S2.10A.3200	S2.10.A - I70 EB, Quebec - CJV Document Processing	5	5	10-Oct-18	16-Oct-18	71	II: S2.10.A - 170 EB, Quebec - CJV Document Processing
S2.10A.3210	S2.10.A - I70 EB, Quebec - Submit Final (100% Level) Plan Package to CDOT	0	0		16-Oct-18	71	♦ S2.10.A - 170 EB, Quebec - Submit Final (100% Level) Plan Package to CDOT
S2.10A.3220	S2.10.A - I70 EB, Quebec - CDOT Review - 100%	15	15	17-Oct-18	06-Nov-18	168	□ S2(10)A'-170/EB; Quebèc'CDOT Review - 100%
S2.10A.3230	S2.10.A - I70 EB, Quebec - Comment Resolution Meeting (Mandatory)	1	1	07-Nov-18	07-Nov-18	168	I \$2.10,A-170,EB, Quebec - Comment Resolution Meeting (Mandatory)
- S2 10 A F 17 AFR I	170 EB over Quebec Street - Release for Construction (RFC)	48	48	01-Nov-18	11-Jan-19	168	
S2.10A-4000	S2.10.A - I70 EB, Quebec - Release for Construction (RFC)	48	48	01-Nov-18		168	\$2.10;A - 170;EB; Quebec - Release for Construction (RFC)
S2.10A.4010	S2.10.A - I70 EB, Quebec - Design/Drawings Revisions	10	10	01-Nov-18	14-Nov-18	168	II \$2.10.A-170 EB, Quebec - Design/Drawings Revisions
S2.10A.4020	S2.10.A - I70 EB, Quebec - Update Special Provisions	5	5	08-Nov-18	14-Nov-18	168	I S2.10.A - 170 EB, Quebec + Update Special Provisions
S2.10A.4030	S2.10.A - I70 EB, Quebec - RFC Documents	3	3	15-Nov-18		168	I: S2.10.A+I70 EB, Quebec - RFC Documents
S2.10A.4060	S2.10.A - I70 EB, Quebec - QC / CJV / Interdiscipline	5	5	20-Nov-18	28-Nov-18	168	
S2.10A.4070	S2.10.A - I70 EB, Quebec - Finalize RFC Package	5	5	29-Nov-18	05-Dec-18	168	I S2:10.A-170 EB; Quebeo - Finalize RF C På ok age:
S2.10A.4080	S2.10.A - I70 EB, Quebec - Release for Construction (RFC) Submittal to CJV	0	0		05-Dec-18	168	♦ S2:10:A-170 EB; Quebec - Release for Construction (RFC) Submittal to CJV
S2.10A.4090	S2.10.A - I70 EB, Quebec - CJV Document Processing	4	4	06-Dec-18	11-Dec-18	168	II \$2.10;A - 170 EB, Quebec - CJV/Document Processing
S2.10A.4100	S2.10.A - I70 EB, Quebec - Release for Construction (RFC) Submittal to CDOT	0	0		11-Dec-18	168	♦ S2.10;A - I70 EB, Quebec - Release for Construction (RFC) Submittal to CDOT
S2.10A.4110	S2.10.A - I70 EB, Quebec - CDOT Review - RFC	15	15	12-Dec-18	03-Jan-19	168	☐ ;S2;10;A-170 EB; Quebec - CDOT; Review - RFC
S2.10A.4110	S2.10.A-170 EB, Quebec - Comment Resolution Meeting		1		03-Jan-19 04-Jan-19	168	J S2.10:A-170 EB; Quebec - Comment Resolution Meeting
		1		04-Jan-19			
S2.10A.4130	S2.10.A - I70 EB, Quebec - Acceptance	0	0		04-Jan-19	168	♦ S2.10.A- 170 EB, Quebec - Acceptance S2.10.A- 170 EB, Quebec - Acceptance S2.10.A- 170
S2.10A.4140	S2.10.A - I70 EB, Quebec - Final	5	5	07-Jan-19	11-Jan-19	168	1 S2.10:A - 170 EB, Québec - Final
S2.10A.4150	S2.10.A - I70 EB, Quebec - RFC Documents to Field	0	0		11-Jan-19	168	♦; \$2.10;A-:170;EB; Quebec - RFC Documents to Field
	WB over Quebec Street	151	151	08-Jun-18	14-Jan-19	167	
	170 WB over Quebec Street - Structural Concept Reports / Plans	53	53		22-Aug-18	81	
S2.09A.1000	S2.09.A - I70 WB, Quebe c - Structural Concept Reports / Plans	53	53	08-Jun-18	22-Aug-18	81	S2.09.A - 170 WB; Quebèc - Structural Concept Reports / Plans
S2.09A.1010	S2.09.A - I70 WB, Quebec - Roadway Alignment / Profile	2	2	08-Jun-18	11-Jun-18	71	II \$2.09.A-170 WB, Quebec- Roadway Alighment / Profile:
S2.09A.1020	S2.09.A - I70 WB, Quebe c - Preliminary Geotechnical Report	5	5	08-Jun-18	14-Jun-18	81	ILS2.09:A-170 WB, Quebe c-Preliminary Geotechnical Report
S2.09A.1030	S2.09.A - I70 WB, Quebe c - Conceptual Design / Layout	10	10	08-Jun-18	21-Jun-18	71	II. S2.09.A - I70 WB, Q ⊎ebę́q - Conceptual Design / Layout
S2.09A.1040	S2.09.A - I70 WB, Quebec - Concept Report	5	5	22-Jun-18	28-Jun-18	71	I S2.09.A-170 WB, Quebec- Concept Report
S2.09A.1050	S2.09.A - I70 WB, Quebec - Concept Plans	5	5	22-Jun-18	28-Jun-18	71	It S2.09.A + 170 WB, Quebec - Concept Plans
S2.09A.1060	S2.09.A - 170 WB, Quebec - Concept Flans S2.09.A - 170 WB, Quebec - Prepare Concept Package	2	2	29-Jun-18	02-Jul-18	71	S2:09.A+170 WB, Quebec+ Prepare Concept Package
S2.09A.1000	S2.09.A - 170 WB, Quebec - 17-pare Curicept rackage	5	5	03-Jul-18	10-Jul-18	71	I S2.09.A-170 WB, Quebec- QC//CJV / Interdiscipline
S2.09A.1090 S2.09A.1100	S2.09.A - 170 WB, Quebe c - QC/ C3V/ Interdiscipline S2.09.A - 170 WB, Quebe c - Finalize Structural Concept Reports / Plans	3	3	11-Jul-18	13-Jul-18	71	S2.09.A-170 WB, Quebe C- GC/ Co V/ Interdiscipline
S2.09A.1110	S2.09.A - I70 WB, Quebe c - Submit Structural Concept Reports and Plans to CJV	0	0		13-Jul-18	71	♦ \$2.09;A,-170 WB, Quebec-Submit Structural Concept Reports and Plans to CJV
S2.09A.1120	S2.09.A - 170 WB, Quebec - CJV Document Processing	5	5	16-Jul-18	20-Jul-18	89	II S2.09.A - 170 WB, Quebe o - CUV Document Processing
S2.09A.1130	S2.09.A - I70 WB, Quebe c - Submit Structural Concept Reports and Plans to	0	0		20-Jul-18	89	♦ \$2.09.A - 170 WB, Quebe q - Sulbmit Structural Concept Reports and Plans to CDOT
S2.09A.1140	CDOT S2.09.A - I70 WB, Quebe c - CDOT Review - Structural Concept	15	15	23-Jul-18	10-Aug-18	89	□ \$2.09;A-170;WB;Quebec-CDOT Review - Structural Concept
J2.03A.1140	02.00.A-170 WD, Quebec- ODO I Heview - otitudulai Colleept	13	10	20-001-10	10-Aug-10	09	φ , γε, φο, η - 1, φ, γγ ρ , φ αφορείο - Συρυ η η τεγισμη - φιτιφεμπεί φονίφεμε
S2.09A.1150	S2.09.A - I70 WB, Quebec - Comment Resolution Meeting (Optional)	1	1	10-Aug-18	10-Aug-18	89	I \$2.09;A-170;WB,;Quebec-Comment Resolution Meeting (Optional)
S2.09.A - E-17-AFQ	170 WB over Quebec Street - Preliminary (30% Level) Plan Package	45	45	08-Jun-18	10-Aug-18	95	
S2.09A.2000	S2.09.A - I70 WB, Quebec - 30% Design	45	45	08-Jun-18	10-Aug-18	95	\$2.09:A-170;WB,;Quebec: 30% Design
S2.09A.2010	S2.09.A - I70 WB, Quebec - Preliminary 30% Plan Package	17	17	08-Jun-18	02-Jul-18	95	. ☐ S2:09.A÷ 170 WB, Quebec - Preliminary 30% Plan Package
aining Level of Effort	Remaining Work	^	ITD	A1 70			A see Construct 70
al Level of Effort	■ Critical Remaining Work			AL 70			Ĉ ♥ Central 70
al Work 🔷	◆ Milestone		age 172				Front Range
		TASK	ιπer: All	I Activities			Mobility Group





	Activity Name	Orgi Dui	Rem Dur	Start	Finish	Float 20			2018 2019 2020 2021 2022 2023
S2.09A.2020	S2.09.A - 170 WB, Quebec - QC / CJV / Interdiscipline	5	5	03-Jul-18	10-Jul-18	95	17 17	1411	1; \$2.09;A: 170;WB,;Quebec; QC;/ CJV / Interdiscipline
S2.09A.2050	S2.09.A - I70 WB, Quebec - Finalize	3	3	11-Jul-18	13-Jul-18	95			II \$2.09:A-I7α WB, Quebec- Finalize
S2.09A.2060	S2.09.A - I70 WB, Quebec - Preliminary (30% Level) Plan Pack age Submittal	0	0		13-Jul-18	95			♦ \$2.09.A-170 WB, Quebec- Preliminary (30% Level) Plan Package Submittal
S2.09A.2070	S2.09.A - 170 WB, Quebec - CJV Do au ment Processing	5	5	16-Jul-18	20-Jul-18	95			II: S2.09.A - I70 WB, Quebe o - CJV Do cume ht Processing
S2.09A.2070	S2.09.A-170 WB, Quebec-Submit Preliminary (30% Level) Plan Package to	0	0	10-301-10	20-Jul-18	95			S2.09.A-170 WB, Quebec-Submit Preliminary (30% Level) Plan Package to CDOT
32.09A.2000	CDOT	0	U		20-Jul- 10	95			▼ 52.99.A-110 WB; Quebeo-Subilit Freilimilary (30% Leve) Flair Fackage to CDO1
S2.09A.2090	S2.09.A - I70 WB, Quebec - CDOT Review - 30%	15	15	23-Jul-18	10-Aug-18	95			🗓 \$2.09!A-170 WB, Quebeci- CDOT Review - 30%
S2.09A.2100	S2.09.A - I70 WB, Quebec - Comment Resolution Meeting (Optional)	1	1	10-Aug-18	10-Aug-18	95			I \$2.09;A-:170;WB,;Quebec-Comment Resolution Meeting (Optional)
S2.09.A - E-17-AFQ 170	0 WB over Quebec Street - Final (100% Level) Plan Package	80	80	16-Jul-18	05-Nov-18	167			
S2.09A.3000	S2.09.A - I70 WB, Quebec - 100% Design	80	80	16-Jul-18	05-Nov-18	167			S2,09,A-17,0,WB,Quebec+10,0%Design
S2.09A.3010	S2.09.A - I70 WB, Quebec - Roadway Geometry Check	3	3	16-Jul-18	18-Jul-18	71			II: S2.09.A - I70 WB, Quebéd - Road way 'Ge om et ity Check'
S2.09A.3020	S2.09.A - I70 WB, Quebe c - Final Geotechnical Report	10	10	16-Jul-18	27-Jul-18	84			I S2.09.A + I70 WB, Quebe ċ - Final Géotechnical Report
S2.09A.3030	S2.09.A - I70 WB, Quebec - Superstructure Design	25	25	19-Jul-18	22-Aug-18	71			□ S2.09.A - 170 WB, Quebe c - Superstructure Design
S2.09A.3040	S2.09.A - I70 WB, Quebec - Substructure Design	20	20	19-Jul-18	15-Aug-18	76	{- - - - - -		□ S2.09.A-170 WB, Quebec-Substructure Design
S2.09A.3050	S2.09.A - I70 WB, Quebec - Foundation Design	20	20	19-Jul-18	15-Aug-18	76			□ \$2.09.A - 170 WB, Quebec- Foundation Design
S2.09A.3060						71			☐; S2.09.A - 170 WB, Quebec - Drawing Production (CADD)
	S2.09.A - I70 WB, Quebec - Drawing Production (CADD)	20	20	26-Jul-18	22-Aug-18				.
S2.09A.3070	S2.09.A - I70 WB, Quebec - Internal 60% Design Package	0	0		22-Aug-18	71			♦ S2.09.A-I70 WB, Quebec-Internal 60% Design Package
S2.09A.3080	S2.09.A - I70 WB, Quebec - Independent Design Check	10	10	23-Aug-18	06-Sep-18	71			🛘 S2:09:A-170 WB, Quebec+ Independent Design Check
S2.09A.3090	S2.09.A - I70 WB, Quebe c - Drawing Revisions (CADD)	15	15	24-Aug-18	14-Sep-18	71			🗓 \$2.09.А-170 WB, Quebec- Drawing Revisions (САФО)
S2.09A.3100	S2.09.A - I70 WB, Quebe c - Design Revisions	15	15	24-Aug-18	14-Sep-18	71			□ \$2.09.A - 170 WB, Quebec-: Design Revisions:
S2.09A.3110	S2.09.A - I70 WB, Quebe c - Special Provisions	10	10	31-Aug-18	14-Sep-18	71			□ \$2.09.A - 170 WB, Quebe ci- Special Provisions
S2.09A.3120	S2.09.A - I70 WB, Quebec - Comment Resolution Meeting	1	1	07-Sep-18	07-Sep-18	71			I S2.09;A-I70;WB,Quebec-Comment Resolution;Meeting
S2.09A.3130	S2.09.A - I70 WB, Quebec - Final Bridge Drainage Memo	3	3	12-Sep-18	14-Sep-18	76			IL \$2.09.A → I70 WB, Quebec → Final Bridge Drainage Memo
S2.09A.3140	S2.09.A - I70 WB, Quebe c - 100% Plan Package	5	5	17-Sep-18	<u> </u>	71			II; S2.09.A-170 WB; Quebec-100% Plan Package
S2.09A.3170	S2.09.A - I70 WB, Quebec - QC / CJV / Interdiscipline	5	5	24-Sep-18	28-Sep-18	71			I S2.09.A- 170 WB, Quebec - QC / CJV / Interdiscipline
S2.09A.3180	S2.09.A - I70 WB, Quebec - Final Design	5	5	01-Oct-18	05-Oct-18	71			S2:09.A-170.WB, Quebec+ Final Design
				01-00-10		71			
S2.09A.3190	S2.09.A - I70 WB, Quebec - Submit Final (100% Level) Plan Package to CJV	0	0		05-Oct-18	/ 1			♦ S2:09:A-170:WB, Quebec+ Submit Final (100% Level) Plan Package to CJV
S2.09A.3200	S2.09.A - 170 WB, Quebec - CJV Document Processing	5	5	08-Oct-18	12-Oct-18	71			II S2.09.A-170 WB, Quebec-CJV Dodument Processing
S2.09A.3210	S2.09.A - I70 WB, Quebec - Submit Final (100% Level) Plan Package to CDOT	0	0		12-Oct-18	71			◆: \$2.09.A - 170 WB, Q uebec: Submit Final (100% Level) Plan Package to CDOT
		•	-						
S2.09A.3220	S2.09.A - I70 WB, Quebec - CDOT Review - 100%	15	15	15-Oct-18	02-Nov-18	167			☐ S2:09:A- I70 WB, Quebec - CDOT Review - 100%
S2.09A.3230	S2.09.A - I70 WB, Quebec - Comment Resolution Meeting (Mandatory)	1	1	05-Nov-18	05-Nov-18	167			S2:09:A-170 WB, Quebec - Comment Resolution Meeting (Mandatory)
	,								
S2.09.A - E-17-AFQ 170 S2.09A.4000	0 WB over Quebec Street - Release for Construction (RFC) S2.09.A - I70 WB, Quebec - Release for Construction (RFC)	51 51	51 51	30-Oct-18 30-Oct-18	14-Jan-19 14-Jan-19	167 167			\$2.09.A - 170 WB . Quebec:- Release for Construction (RFC)
32.03A.4000	52.53.A-176 WD, Quebec- Helease for Cornal detion (111 O)	31	31	30-00-10	14-0411-15	107			
S2.09A.4010	S2.09.A - I70 WB, Quebe c - Design/Dr awings Re visions	10	10	30-Oct-18	12-Nov-18	167			🗓 ; \$2.09.A - 170, WB ; Quebec - Design/Drawings/Revisions
S2.09A.4020	S2.09.A - I70 WB, Quebe c - Update Special Provisions	5	5	06-Nov-18	12-Nov-18	167			1 \$2.09.4 - 170 WB, Quebec - Update Special Provisions
S2.09A.4030	S2.09.A - I70 WB, Quebe c - RFC Documents	3	3	13-Nov-18	15-Nov-18	167			I \$2.09.A - I70 WB, Quebec - RFC Documents
S2.09A.4060	S2.09.A - I70 WB, Quebec - QC / CJV / Interdiscipline	5	5	16-Nov-18	26-Nov-18	167			■ S2.09.A-170 WB, Quebec-QC / CJV/Interdiscipline:
S2.09A.4070	S2.09.A - I70 WB, Quebec - Finalize RFC Package	10	10	27-Nov-18	10-Dec-18	167			D S2.09:A-170:WB, Quebec-Finalize RFC Package
S2.09A.4080	S2.09.A - I70 WB, Quebec - Release for Construction (RFC) Submittal to CJV	0	0		10-Dec-18	167	- - - - - - - - - - - - - - - - - - -		◆ \$2.09;A - I70;WB;Q uebec:- Release for Construction (RFC); Submittal to CJV:
	· · ·								
S2.09A.4090	S2.09.A - I70 WB, Quebec - CJV Document Processing	4	4	11-Dec-18	14-Dec-18	167			1 S2.09.A-170 WB, Quebe c-CJV Document Processing
S2.09A.4100	S2.09.A - I70 WB, Quebec - Release for Construction (RFC) Submittal to CDOT	0	0		14-Dec-18	167			◆ \$2.09.A - 170 WB, Quebe c - Release for Construction (RFC) Submittal to CDOT
S2.09A.4110	S2.09.A - I70 WB, Quebec - CDOT Review - RFC	13	13	17-Dec-18	04-Jan-19	167			S2.09:A-170:WB,Quebec; CDOT Review - RFC
		10	10			167			
S2.09A.4120	S2.09.A - I70 WB, Quebe c - Comment Resolution Meeting	1	1	07-Jan-19	07-Jan-19				1 S2.09/A-170/WB, Quebec - Comment Resolution Meeting
S2.09A.4130	S2.09.A - I70 WB, Quebe c - Acceptance	0	0	00 1 1-	07-Jan-19	167			♦ \$2.09.A-170.WB, Quebec Acceptance
S2.09A.4140	S2.09.A- I70 WB, Quebec- Final	5	5	08-Jan-19	14-Jan-19	167			I \$2.09.A - I70 WB, Quebec - Final
S2.09A.4150	S2.09.A - I70 WB, Quebec - RFC Documents to Field	0	0		14-Jan-19	167			.::::: ♦ \$2.09.A - 170 WB; Quebec; -: RFC Documents to Field:
	h Stapleton over Denver Rock Island RR	151	151	08-Jun-18	14-Jan-19	153			
S2.05.A - North Staplet S2.05A.1000	ton over Denver Rock Island RR - Structural Concept Reports / Plans S2.05.A - N. Stapleton, DRIR - Structural Concept Reports / Plans	45 45	45 45	08-Jun-18 08-Jun-18	10-Aug-18 10-Aug-18	103			\$2.05.A-N. Stapleton, DRIR-Structural Concept Reports/ Plans
<u> </u>									
S2.05A.1010	S2.05.A - N. Stapleton, DRIR - Roadway Alignment / Profile	2	2	08-Jun-18	11-Jun-18	98			I \$2.05.A - N. Stapleton, DRIR - Roadway Alignment / Profile
<u> </u>	S2.05.A - N. Stapleton, DRIR - Preliminary Geote chnical Report	5	5	08-Jun-18	14-Jun-18	95			I \$2.05; A - N. Stapleton, DRIR - Preliminary Geotechnical Report
S2.05A.1020									
S2.05A.1020									
	S2.05.A - N. Stapleton, DRIR - Conceptual Design / Layout S2.05.A - N. Stapleton, DRIR - Concept Report	10 5	10 5	08-Jun-18 22-Jun-18	21-Jun-18 28-Jun-18	85 85			II S2.05.A - N. Stapleton, DRIR - Conceptual Design / Layout II S2.05.A - N. Stapleton, DRIR - Concept Report

Page 173 of 399 TASK filter: All Activities





Activity Name	J Grigi Bul	Rem Dui	r Start	Finish	Float 20		2018	2019	2020	2021	2022		2023
S2.05A.1050 S2.05.A - N. Stapleton, DRIR - Concept Plans	5	5	22-Jun-18	28-Jun-18	85 J	<u> </u>		J A J J A A + N : Stap leton; D B			AJJA	TITL.	JJ.
S2.05.A. 10.50 S2.05.A. N. Stapleton, DRIR - Prepare Concept Package	2	2	29-Jun-18	02-Jul-18	85				IR - Prepare Concept Packa				
	5				85								111
S2.05A.1090 S2.05.A - N. Stapleton, DRIR - QC / CJV / Interdiscipline S2.05A.1100 S2.05.A - N. Stapleton, DRIR - Finalize Structural Concept Reports / Plans	3	5 3	03-Jul-18 11-Jul-18	10-Jul-18 13-Jul-18	85				RIB - QC / CJV / Interdiscipline RIB - Finalize Structural Conc				
2.00A. 1100 Sapidon, Drint - Finanze Structural Concept neports / Fians	3	3	11-001-10	13-341-16			92.00	in Stapicion, Di	tirit - i ilianze Siruciurai Conc	princeports, mans			
S2.05A.1110 S2.05.A - N. Stapleton, DRIR - Submit Structural Concept Reports and Plans to CJV	0	0		13-Jul-18	85		\$2.05	A - N. Stapleton, Di	RIP - Submit Structural Conce	pt Reports and Pla	ns to CUV		
S2.05A.1120 S2.05.A - N. Stapleton, DRIR - CJV Document Processing	5	5	16-Jul-18	20-Jul-18	103		I S2.0	5.A - N. Stapleton, D	RIR - CJV Document Process	ng		-1-1-1-1-1-1	-1-1-1
S2.05A.1130 S2.05.A - N. Stapleton, DRIR - Submit Structural Concept Reports and Plans to	0	0		20-Jul-18	103				RIR - Submit Structural Conce		ns to CDOT		
CDOT								1 1 1 1 1 1 1 1 1 1 1 1 1 1 1 1 1 1 1 1					
S2.05A.1140 S2.05.A - N. Stapleton, DRIR - CDOT Review - Structural Concept	15	15	23-Jul-18	10-Aug-18	103		\$2.	05.A - N. Stapleton, I	DRIR - CDOT Review - Struc	ural Concept			
S2.05A-1150 S2.05.A - N. Stapleton, DRIR - Comment Resolution Meeting (Optional)	1	1	10-Aug-18	10-Aug-18	103		1 \$2.	05 A - N. Stapleton, I	DRIR - Comment Resolution I	Meeting (Optional)			
05.A - North Stapleton over Denver Rock Island RR - Preliminary (30% Level) Plan Package	45	45	08-Jun-18	10-Aug-18	109								
S2.05A.2000 S2.05.A - N. Stapleton, DRIR - 30% Design	45	45	08-Jun-18	10-Aug-18	109	-	= \$2.	05,A - N. Stapleton, I	DRIR - 30% Design			1-1-1-1-1-1-	- + - + - ;
S2.05A.2010 S2.05.A - N. Stapleton, DRIR - Preliminary 30% Plan Package	17	17	08-Jun-18	02-Jul-18	109				IR - Preliminary 30% Plan Pa	ck age			
S2.05A.2020 S2.05.A - N. Stapleton, DRIR - QC / CJV / Interdiscipline	5	5	03-Jul-18	10-Jul-18	109				RIR - QC / CJV / Interdisapline	'			
S2.05.A - N. Stapleton, DRIR - Finalize	3	3	11-Jul-18	13-Jul-18	109			S.A N. Stapleton, DI					
S2.05A.2060 S2.05.A - N. Stapleton, DRIR - Preliminary (30% Level) Plan Package Submittal	0	0		13-Jul-18	109		\$2.0	A - N. Stapleton, Di	RIR - Preliminary (30% Level)	Plan Package Sub	mittal		
S2.05A.2070 S2.05.A - N. Stapleton, DRIR - CJV Document Processing	5	5	16-Jul-18	20-Jul-18	109	- - - - - - - - - -	1 S2 0	5.A - N. Stapleton D	RIR - CJV Document Process	na			-1-1-
S2.05A.2080 S2.05.A - N. Stapleton, DRIR - Submit Preliminary (30% Level) Plan Package to	0	0	2 22. 10	20-Jul-18	109				RIR - Submit Pre iminary (30%		ge to CDOT		. ! ! !
CDOT													
S2.05A.2090 S2.05.A - N. Stapleton, DRIR - CDO T Review - 30%	15	15	23-Jul-18	10-Aug-18	109		1 1 1 1 T 1 1 1		ORIR - CDOT Review - 30%				
S2.05A.2100 S2.05.A - N. Stapleton, DRIR - Comment Resolution Meeting (Optional)	1	1	10-Aug-18	10-Aug-18	109		1 \$2.	05.A - N. Stapleton, I	ORIR - Comment Resolution I	Meeting (Optional)			
05.A - North Stapleton over Denver Rock Island RR - Final (100% Level) Plan Package	80	80	16-Jul-18	05-Nov-18	153								
S2.05A.3000 S2.05.A - N. Stapleton, DRIR - 100% Design	80	80	16-Jul-18	05-Nov-18	153	- + +		S2.05.A - N. Staple	ton, DRIR: -:100% Design:		i - i - i - i - i - i - i - i - i - i -		1-7
S2.05A.3010 S2.05.A - N. Stapleton, DRIR - Roadway Geometry Check	3	3	16-Jul-18	18-Jul-18	85		S2.0	5.A - N. Stapleton, D	RIR - Roadway Geometry Ch	eck			1 1
S2.05A.3020 S2.05.A - N. Stapleton, DRIR - Final Geotechnical Report	10	10	16-Jul-18	27-Jul-18	98				RIR - Final Geotechnical Rep				11
S2.05A.3030 S2.05.A - N. Stapleton, DRIR - Superstructure Design	25	25	19-Jul-18	22-Aug-18	85				DRIR - Superstructure Design				
S2.05A.3040 S2.05.A - N. Stapleton, DRIR - Substructure Design	20	20	19-Jul-18	15-Aug-18	90				DRIR - Substructure Design				
S2.05A.3050 S2.05.A - N. Stapleton, DRIR - Foundation Design	20	20	19-Jul-18	15-Aug-18	90				DRIR - Foundation Design			tiriirini	-1-1
S2.05A.3060 S2.05.A - N. Stapleton, DRIR - Drawing Production (CADD)	20	20	26-Jul-18	22-Aug-18	85				DRIR - Drawing Production (יאס אר			Ш
S2.05A.3070 S2.05.A - N. Stapleton, DRIR - Internal 60% Design Package	0	0	20 001 10	22-Aug-18	85				DRIR - Internal 60% Design F				
20 05 A. N. Grader - DDID Jada and at Daring Obach	40	40	00 1 10	00.0	0.5					01-1-4-1			
S2.05.A.3080 S2.05.A. N. Stapleton, DRIR - Independent Design Check	10	10	23-Aug-18		85				DRIR - Independent Design				
S2.05A.3090 S2.05.A - N. Stapleton, DRIR - Drawing Revisions (CADD)	15	15	24-Aug-18	14-Sep-18	85				ı, DRIR - Drawing Revisions (JAUU)	{-}- }- -	1	
S2.05A.3100 S2.05.A - N. Stapleton, DRIR - Design Revisions	15	15	24-Aug-18	· ·	85		1 1 1 1 1 1 1 1		, DRIR - Design Revisions				
S2.05A.3110 S2.05.A - N. Stapleton, DRIR - Special Provisions	10	10	31-Aug-18	· · · · · · · · · · · · · · · · · · ·	85				, DRIR - Special Provisions				
S2.05A.3120 S2.05.A - N. Stapleton, DRIR - Comment Resolution Meeting	1	1	07-Sep-18	· ·	85				, DRIR - Comment Resolution				
S2.05A.3130 S2.05.A - N. Stapleton, DRIR - Final Bridge Drainage Memo	3	3	12-Sep-18	14-Sep-18	90				ı, DRIR - Final Bridge Drain aç				
S2.05A.3140 S2.05.A - N. Stapleton, DRIR - 100% Plan Package	5	5	17-Sep-18	·	85				n, DRIR - 100% Plan Package			1-	
S2.05A.3170 S2.05.A - N. Stapleton, DRIR - QC / CJV / Interdiscipline	5	5	24-Sep-18	28-Sep-18	85				n, DRIR - QC / CJV / Interdis	ipline:::::			. 1 1
S2.05.A.3180 S2.05.A - N. Stapleton, DRIR - Final Design	5	5	01-Oct-18	05-Oct-18	85				n, DRIR:-:Final Design				
S2.05A.3190 S2.05.A - N. Stapleton, DRIR - Submit Final (100% Level) Plan Package to CJV	0	0		05-Oct-18	85			S2.05.A - N. Stapleto	n, DRIR - Submit Final (100%	Level) Plan Packa	ge to CJV		
S2.05A.3200 S2.05.A - N. Stapleton, DRIR - CJV Document Processing	5	5	08-Oct-18	12-Oct-18	85			\$2.05.A - N. Stapleto	n, DRIR - CJV Document Pro	cessing			
S2.05A.3210 S2.05.A - N. Stapleton, DRIR - Submit Final (100% Level) Plan Package to	0	0		12-Oct-18	85				n, DRIR - Submit Final (100%		ge to CDOT		
CDOT												1	1.1.
S2.05A.3220 S2.05.A - N. Stapleton, DRIR - CDOT Review - 100%	15	15	15-Oct-18	02-Nov-18	153				ton, DRIR - CDOT Review -				
S2.05A.3230 S2.05.A - N. Stapleton, DRIR - Comment Resolution Meeting (Mandatory)	1	1	05-Nov-18	05-Nov-18	153			S2 05 A - N. Staple	ton, DRIR - Comment Resolu	ion Meeting (Mand	latory)		
05.A - North Stapleton over Denver Rock Island RR - Release for Construction (RFC)	51	51	30-Oct-18	14-Jan-19	153							[::::::	
S2.05A-4010 S2.05.A - N. Stapleton, DRIR - Release for Construction (RFC)	51	51	30-Oct-18	14-Jan-19	153			\$2.05.A - N. St	apleton, DRIR - Release for C	anstruction (RFC)			
22 05 A N. Charleton DDID. Dodge/Drawing Davidson	10	10	20 00 40	10 Nov. 10	150			60.05 4 14 05	ton DDID Door -/D	Potrioina			
							DETERMENT OF DED	E - 1- 1 - E - 1 - 1 - E - 1 - 1 - 1 - 1				1-1-1-1-1-1-	
		3											
· · ·		-											
S2.05A.4070 S2.05.A - N. Stapleton, DRIR - Finalize RFC Package	10	10	27-Nov-18		153				oleton, DRIR - Finalize RFC P				
S2.05A.4010 S2.05.A - N. Stapleton, DRIR - Release for Construction (RFC) S2.05A.4000 S2.05.A - N. Stapleton, DRIR - Design/Drawings Revisions S2.05A.4020 S2.05.A - N. Stapleton, DRIR - Update Special Provisions S2.05A.4030 S2.05.A - N. Stapleton, DRIR - RFC Documents S2.05A.4060 S2.05.A - N. Stapleton, DRIR - QC / CJV / Interdiscipline	51 10 5 3 5 10	51 10 5 3 5 10	30-Oct-18 30-Oct-18 06-Nov-18 13-Nov-18 16-Nov-18	14-Jan-19 12-Nov-18 12-Nov-18 15-Nov-18 26-Nov-18	153 153 153 153 153			\$2.05.A - N. Staple \$2.05.A - N. Staple \$2.05.A - N. Staple \$2.05.A - N. Staple	aton, DRIR - Design/Drawings aton, DRIR - Update Special F aton, DRIR - RFC Doduments aton, DRIR - QC/CJV/Inter uleton, DRIR - Finalize RFC/P	Revisions rovisions disapline			

Actual Work

◆ Milestone

Page 174 of 399 TASK filter: All Activities



	Activity Name	Orgl Dur	Rem Dur	Start	Finish	Total Float	017	2018 2019 2020 2021 2022 2023
						Float		
S2.05A.4080	S2.05.A - N. Stapleton, DRIR - Release for Construction (RFC) Submittal to CJV	0	0		10-Dec-18	153	1-11-11	◆ \$2.05;A - N. Stapleton, DRJR - Release for Construction (RFC) Submittal to CJV
- 20.054.4000	OO OF A N. C. L. DRID ON D			11.5	11.5			II S2.05.A - N. Stapleton, DRIR - CJV Document Processing
S2.05A.4090	S2.05.A - N. Stapleton, DRIR - CJV Document Processing	4	4	11-Dec-18	14-Dec-18	153		
S2.05A.4100	S2.05.A - N. Stapleton, DRIR - Release for Construction (RFC) Submittal to CDOT	0	0		14-Dec-18	153		♦ \$2.05.A-N. Stapleton, DRIR - Release for Construction (RFC) Submittal to CDOT
S2.05A.4110	S2.05.A - N. Stapleton, DRIR - CDOT Review - RFC	13	13	17-Dec-18	04-Jan-19	153		S2.05:A-N: Stapleton, DRIR-CDOT.Review: RFC
S2.05A.4110	S2.05.A - N. Stapleton, DRIR - Comment Resolution Meeting	1	1	07-Jan-19	04-Jan-19 07-Jan-19	153		1 S2.05.A- N. Stapleton, DRIR - Comment Resolution Meeting
		0		07-Jan-19		153		S2.05.A-N. Stapleton, DRIR-Acceptance
S2.05A.4130	S2.05.A - N. Stapleton, DRIR - Acceptance	5	0	00 lan 10	07-Jan-19	153		
S2.05A.4140 S2.05A.4150	S2.05.A - N. Stapleton, DRIR - Final S2.05.A - N. Stapleton, DRIR - RFC Documents to Field	0	5	08-Jan-19	14-Jan-19	153		I \$2.05.A - N. Stapleton, DRIR - Final ◆ \$2.05.A - N. Stapleton, DRIR - RFC Documents to Field
	1 .	-	0	10 km 10	14-Jan-19	101		S2.03.A-N. Sapisot, Dain - and Double tisto need
	WB over Denver Rock Island RR	204	204	12-Jun-18	01-Apr-19			
	Denver Rock Island RR - Structural Concept Reports / Plans S2.06.A - I70 WB, DRIR - Structural Concept Reports / Plans	45 45	45		31-Aug-18	87 87		COOR A 170 M/D DDID' Chi. High! Connect! Decembly Dines
S2.06A.1000	52.06.A-170 Wb, Dhin - Sirudurai Concept Reports / Plans	45	45	29-Jun-18	31-Aug-18	0/		S2:06.A-170 WB, DRIR-Structural Concept Reports/ Plans
S2.06A.1010	S2.06.A - I70 WB, DRIR - Roadway Alignment / Profile	2	2	29-Jun-18	02-Jul-18	63		I S2:06.A- 170 WB, DRIR - Roadway Alignment / Profile
\$2.06A.1020	S2.06.A - I70 WB, DRIR - Preliminary Geotechnical Report	5	5	29-Jun-18	06-Jul-18	75		1 S2:06:A- 170:WB, DRIR - Preliminary Geotechnical Report
S2.06A.1030	S2.06.A - I70 WB, DRIR - Conceptual Design / Layout	10	10	29-Jun-18	13-Jul-18	63		S2.06;A-:170, WB, DRIR + Conceptual Design / Layout
S2.06A.1040	S2.06.A - I70 WB, DRIR - Concept Report	5	5	16-Jul-18	20-Jul-18	63		S2.06.A-170 WB, DRIR - Concept;Report
S2.06A.1050	S2.06.A - I70 WB, DRIR - Concept Plans	5	5	16-Jul-18	20-Jul-18	63		S2.06.A-I70 WB, DRIR - Concept Plans
S2.06A.1060	S2.06.A - 170 WB, DRIR - Prepare Concept Package	2	2	23-Jul-18	24-Jul-18	63		I S2.06.A-170 WB, DRIR - Prepare Concept Package
S2.06A.1090	S2.06.A-170 WB, DRIR - QC / CJV / Interdiscipline	5	5	25-Jul-18	31-Jul-18	63		S2.06.A-170 WB, DRIRI QC / CJV / Interdiscipline
S2.06A.1100	S2.06.A - 170 WB, DRIR - Finalize Structural Concept Reports / Plans	3	3	01-Aug-18	03-Aug-18	63		S2:06:A-170 WB, DRIR - Finalize Structural Concept Reports / Plans
32.00A.1100	32.00.A-170 Wb, Drift - I maize Structural Concept reports / Flans	3	3	01-Aug-18	03-Aug-10	03		1.42.00.A: 770 W.B., Dittit - Tillelize Studied Chicagon 6/1 in 15
S2.06A.1110	S2.06.A - I70 WB, DRIR - Submit Structural Concept Reports and Plans to CJV	0	0		03-Aug-18	63		♦ S2:06.A; J70 WB, DRIR - Submit Structural Concept Reports and Plans to CJV
G2.3671.1110	02.00.71 170 WB, BTITT COMMITTED CONCEPT TO PORTS and Than 3 to 000				00 / lag 10	00		y (2-33), 73 H3, 34 H3, 34 H3, 4 H
S2.06A.1120	S2.06.A - I70 WB, DRIR - CJV Document Processing	5	5	06-Aug-18	10-Aug-18	87		IL \$2.06;A-:170,WB,DRIR - CJV;Document Processing
S2.06A.1130	S2.06.A - I70 WB, DRIR - Submit Structural Concept Reports and Plans to	0	0		10-Aug-18	87		S2.06:A-: 70:WB,DRIR - Submit Structural Concept Reports and Plans to CDOT
_ =====================================	CDOT	•	-		To thing to			
S2.06A.1140	S2.06.A - I70 WB, DRIR - CDOT Review - Structural Concept	15	15	13-Aug-18	31-Aug-18	87		S2:06:A- J70 WB, DRIR - CDOT Review - Structural Concept
	·			_				
S2.06A.1150	S2.06.A - I70 WB, DRIR - Comment Resolution Meeting (Optional)	1	1	31-Aug-18	31-Aug-18	87		I S2:06.A- 170 WB, DRIR - Comment Resolution Meeting (Optional)
	Denver Rock Island RR - Preliminary (30% Level) Plan Package	58	58	12-Jun-18	31-Aug-18	87		
S2.06A.2000	S2.06.A - I70 WB, DRIR - 30% Design	58	58	12-Jun-18	31-Aug-18	87		S2:06.A- 170 WB, DRIR - 30% Debign
S2.06A.2010	S2.06.A - I70 WB, DRIR - Preliminary 30% Plan Package	30	30	12-Jun-18	24-Jul-18	87		S2.06.A - 170 WB, DRIR - Preliminary 30% Plan Package
S2.06A.2020	S2.06.A - I70 WB, DRIR - QC / CJV / Interdiscipline	5	5	25-Jul-18	31-Jul-18	87		I S2.06.A-170 WB, DRIR - QC / QJV / Interdiscipline
S2.06A.2050	S2.06.A - I70 WB, DRIR - Finalize	3	3	01-Aug-18	03-Aug-18	87		I S2:06.A-170 WB, DRIR - Finalize:
S2.06A.2060	S2.06.A - I70 WB, DRIR - Preliminary (30% Level)Plan Package Submittal	0	0		03-Aug-18	87		♦ S2:06.A: 170 WB, DRIR - Préliminary (30% Level) Plan Package: Submittal
S2.06A.2070	S2.06.A - I70 WB, DRIR - CJV Document Processing	5	5	06-Aug-18	10-Aug-18	87		II \$2.06:A'-:170;WB,;DRIR - CJV;Document Processing
S2.06A.2080	S2.06.A - 170 WB, DRIR - Submit Preliminary (30% Level) Plan Package to	0	0	00-Aug-18	10-Aug-18	87		♦ \$2.06;A-170;WB,DRIR - Submit Preliminary (/30% Level)Plan Pabkage to CDOT
32.00A.2080	CDOT	0	U		10-Aug-16	01		• 32.00:A-170 WB, Drift - Subtilit Fiellishinally (30 % Level) Flats Fackage (0.000)
S2.06A.2090	S2.06.A - I70 WB, DRIR - CDOT Review - 30%	15	15	13-Aug-18	31-Aug-18	87		□ S2:06.A- 170 WB, DRIR - CDOT Review - 30%
S2.06A.2100	S2.06.A - I70 WB, DRIR - Comment Resolution Meeting (Optional)	1	1		31-Aug-18	87		I S2:06.A- 170 WB, DRIR - Comment Resolution Meeting (Optional)
32.00A.2100	32.00.A-170 Wb, Drift - Comment Nesolution Meeting (Optional)		'	31-Aug-16	31-Aug-10	67		Continued in the solution in the solution in the sure (Continued in the sure (Continued in the sure
S2.06.A - I70 WB over	Denver Rock Island RR - Final (100% Level) Plan Package	87	87	24-Sep-18	28-Jan-19	101		
S2.06A.3000	S2.06.A - I70 WB, DRIR - 100% Design	87	87	24-Sep-18	28-Jan-19	101		S2.06.A- 170 WB, DRIR - 100% Design
S2.06A.3010	S2.06.A - I70 WB, DRIR - Roadway Geometry Check	3	3	24-Sep-18	26-Sep-18	29		l S2.06.A- 170 MB; DRIR: Roadway Geometry Check
S2.06A.3020	S2.06.A - I70 WB, DRIR - Final G eotechnical Report	10	10	27-Sep-18	10-Oct-18	39		□ \$2.06.A - 170 WB, DRIR - Final Gedtechnical Report
S2.06A.3030	S2.06.A - I70 WB, DRIR - Superstructure Design	25	25	27-Sep-18	31-Oct-18	29		S2:06:A- I70 WB, DRIR - Superstructure Design
S2.06A.3040	S2.06.A - I70 WB, DRIR - Substructure Design	20	20	27-Sep-18	24-Oct-18	34		□ S2.06.A-170 WB, DRIR - Substructure Design
S2.06A.3050	S2.06.A - I70 WB, DRIR - Foundation Design	20	20	27-Sep-18	24-Oct-18	34		□ S2.06.A+170 WB, DRIR - Foundation Design
S2.06A.3060	S2.06.A - I70 WB, DRIR - Drawing Production (CADD)	20	20	04-Oct-18	31-Oct-18	29		S2:06:A- 170 WB, DRIR -: Drawing Production (CAD:D)
\$2.06A.3070	S2.06.A - I70 WB, DRIR - Internal 60% Design Pack age	0	0	1	31-Oct-18	29		♦ S2:06:A- 170 WB, DRIR: - Internal 60% Design: Package
S2.06A.3080	S2.06.A - I70 WB, DRIR - Independent Design Check	10	10	01-Nov-18	14-Nov-18	29		D S2.06.A-170 WB, DRIR - Independent Design Check
S2.06A.3090	S2.06.A - I70 WB, DRIR - Drawing Revisions (CADD)	15	15	02-Nov-18	26-Nov-18	29		S2.06.A - I70 WB, DRIR - Drawing Revisions (CADD)
\$2.06A.3100	S2.06.A - I70 WB, DRIR - Design Revisions	15	15	02-Nov-18		29		S2.06.A- (70 WB, DRIR; - Design Revisions;
\$2.06A.3110	S2.06.A - I70 WB, DRIR - Special Provisions	10	10	09-Nov-18	26-Nov-18	29		□ S2.06.A+170 WB, DRIR; -Special Provisions
S2.06A.3120	S2.06.A - I70 WB, DRIR - Comment Resolution Meeting	1	1	15-Nov-18	15-Nov-18	29		S2.06.A - I70 WB, DRIR - Comment Resolution Meeting
S2.06A.3130	S2.06.A-170 WB, DRIR - Final Bridge Drainage Memo	3	3	20-Nov-18	26-Nov-18	34		I S2.06.A-170 WB, DRIR:- Final Bridge Drainage Memo
S2.06A.3140	S2.06.A-170 WB, DRIR - Final Bruge Drainage Wellb	5	5	27-Nov-18		29		S2:06.A-170 WB, DRIR - 100% Plan Package
S2.06A.3170	S2.06.A-170 WB, DRIR - 100% Flattrackage	5	5	04-Dec-18	10-Dec-18	29		1 \$2.06.A-170.WB, DRIR - QC/CJV/Interdiscipline
S2.06A.3170 S2.06A.3180	S2.06.A - 170 WB, DRIR - QC / C3V / Interdiscipline S2.06.A - 170 WB, DRIR - Final Design	12	12	11-Dec-18	27-Dec-18	29 29		ji: 52.06.A+170.WB;,DRIR;-;Final;Design
■ 02.00A.3100	OE.00.7-110 WD, DITTE I IIIAI DESIGN	14	12	11-060-10	71-D€0-10	23	+++++	יום" סביסטיטי גיס גיים" היויוו יוייו וומיותפספונו
	T							· · · · · · · · · · · · · · · · · · ·
emaining Level of Effort	Remaining Work	OE!	ITD 4	NI 70				A contral 70
emaining Level of Effort tual Level of Effort	Remaining Work Critical Remaining Work			AL 70				Ĉ ♥ Central 70
tual Level of Effort			ITRA age 175 o					Front Range



	Activity Name	Orgl Dur	110 2 a	r Start	Finish	Float 2017	2018 2019 2020 2021 2022
S2.06A.3190	S2.06.A - I70 WB, DRIR - Submit Final (100% Level) Plan Package to CJV	0	0		27-Dec-18	29	S
			_				
S2.06A.3200	S2.06.A - 170 WB, DRIR - CJV Document Processing	5	5	28-Dec-18	04-Jan-19	29	\$ \$2.06;A-170;WB,DRIR - CUV:Dopument;Processing
S2.06A.3210	S2.06.A - I70 WB, DRIR - Submit Final (100% Level) Plan Package to CDOT	0	0		04-Jan-19	29	♦ \$2.06:A-170 WB, DRIR - Submit Final (100% Level) Plan Package to CDOT
S2.06A.3220	S2.06.A - I70 WB, DRIR - CDOT Review - 100%	15	15	07-Jan-19	25-Jan-19	101	☐: S2.06.A + I70 WB, DRIR: - CDOT: Review - 100%
S2.06A.3230	S2.06.A- I70 WB, DRIR - Comment Resolution Mee ting (Mandatory)	1	1	28-Jan-19	28-Jan-19	101	I S2.06.A - I70 WB, DRIR - Comment Resolution Meeting (Mandatory)
S2.06.A - I70 WB over D	enver Rock Island RR - Release for Construction (RFC)	50	50	22-Jan-19	01-Apr-19	101	
S2.06A.4010	S2.06.A - I70 WB, DRIR - Release for Construction (RFC)	50	50	22-Jan-19	01-Apr-19	101	S2:06.A- 170 WB, DRIR - Release for Construction (RFC)
S2.06A.4000	S2.06.A - I70 WB, DRIR - Design/Dr awings Revisions	10	10	22-Jan-19	04-Feb-19	101	D \$2:06;A-170;WB, DRIR - Design/Drawings Revisions
S2.06A.4020	S2.06.A - I70 WB, DRIR - Update Special Provisions	5	5	29-Jan-19	04-Feb-19	101	I \$2:06;A-170;WB, DRIR - Update Special Provisions
S2.06A.4030	S2.06.A - I70 WB, DRIR - RFC Documents	3	3	05-Feb-19	07-Feb-19	101	1 \$2.06.A-170.WB, DRIR - RFC Documents
S2.06A.4060	S2.06.A - I70 WB, DRIR - QC / CJV / Interdiscipline	5	5	08-Feb-19	14-Feb-19	101	II S2.06.A - 170 WB, DRIR - QC:/ CJV / Interdiscipline
S2.06A.4070	S2.06.A - I70 WB, DRIR - Finalize RFC Package	6	6	15-Feb-19	22-Feb-19	101	I/ S2.06.A - I70 W/B, DRIR - Finalize RFC Package
S2.06A.4080	S2.06.A - I70 WB, DRIR - Release for Construction (RFC) Submittal to CJV	0	0	1010010	22-Feb-19	101	♦ S2.06.A - 170 WB, DRIR - Release for Construction (RFC) Submittal to CJV
= C0.00A.4000	CO OC A 170 MID DDID CIV Deciment Dresses			0F Fab 10	04 May 40	101	
S2.06A.4090	S2.06.A - 170 WB, DRIR - CJV Document Processing	5	5	25-Feb-19		101	S2:06.A- 170 WB, DRIR - QJV Document Processing S2:06.A- 170 WB, DRIR - Release for Construction (RFC) Submittal to CDO Output
S2.06A.4100	S2.06.A - I70 WB, DRIR - Release for Construction (RFC) Submittal to CDOT	0	0		01-Mar-19	101	▼ S2:06.A-170 WB, DRIN: - Helease for Construction (RFC) Sudmittat to CDO
S2.06A.4110	S2.06.A - I70 WB, DRIR - CDOT Review - RFC	15	15	04-Mar-19	22-Mar-19	101	☐: \$2.06.A - 170 WB; DRIR:- CDOT:Review - RFC
S2.06A.4120	S2.06.A - I70 WB, DRIR - Comment Resolution Meeting	1	1	25-Mar-19	25-Mar-19	101	I S2.06.A + 170 WB, DRIR: - Comment Resolution Meeting
S2.06A.4130	S2.06.A - I70 WB, DRIR - Acceptance	0	0		25-Mar-19	101	♦ S2.06.A - I70 WB, DRIR - Acceptance
S2.06A.4140	S2.06.A - I70 WB, DRIR - Final	5	5	26-Mar-19	01-Apr-19	101	0 S2,06.A-170 WB, DRIR - Final
S2.06A.4150	S2.06.A - I70 WB, DRIR - RFC Documents to Field	0	0		01-Apr-19	101	♦ \$2,06.A- 170 WB, DR(R - RFC Documents to Field
2.04.A - E-17-AFK 170 EE	3 over Monaco Street	190	190	17-Jul-18	15-Apr-19	68	
S2.04.A - E-17-AFK 170	EB over Monaco Street - Structural Concept Reports / Plans	45	45	17-Jul-18	18-Sep-18	69	
S2.04A.1000	S2.04.A - I70 EB, Monaco - Structural Concept Reports / Plans	45	45	17-Jul-18	18-Sep-18	69	S2.04.A - 170 EB, Mohaco - Structural Concept Réports / Plans
S2.04A.1010	S2.04.A - I70 EB, Monaco - Roadway Alignment / Profile	2	2	17-Jul-18	18-Jul-18	51	II S2.04.A ∹ I70 E.B, Mo haco - Road way Alignment / Profile
S2.04A.1020	S2.04.A - I70 EB, Monaco - Pre liminary Geotechnical Report	5	5	17-Jul-18	23-Jul-18	61	II S2.04.A - 170 EB, Monaco - Preliminary, Geotechnical Report
	00044 170 50 44 00 44 10 44	- 10	10	47.1.140	00 1140		
S2.04A.1030	S2.04.A - I70 EB, Monaco - Conceptual Design / Layout	10	10	17-Jul-18	30-Jul-18	51	□ S2.04.A-170 EB; Monaco - Conceptual Design / Layout
S2.04A.1040	S2.04.A - I70 EB, Monaco - Concept Report	5	5	31-Jul-18	06-Aug-18	51	II :\$2;0,4;A:-1,70;EB, Monaco;-:Concept Report
S2.04A.1050	S2.04.A - I70 EB, Monaco - Concept Plans	5	5	31-Jul-18	06-Aug-18	51	II :\$2;0,4;A:-1,70;EB, Monaco; - Concept Plans
S2.04A.1060	S2.04.A - I70 EB, Monaco - Prepare Concept Package	2	2	07-Aug-18	08-Aug-18	51	I S2:04-A-170:EB Moraco - Pre pare:Concept Package
S2.04A.1090	S2.04.A - I70 EB, Monaco - QC / CJV / Interdiscipline	5	5	09-Aug-18	15-Aug-18	51	II \$2.04.A - 170 EB, Monaco + QC / CJV / Interdiscipline
S2.04A.1100	S2.04.A - I70 EB, Monaco - Finalize Structural Concept Reports / Plans	3	3	16-Aug-18	20-Aug-18	51	I S2.04.A - 170 EB, Monaco - Finalize Structural Concept Reports / Plans
S2.04A.1110	S2.04.A - I70 EB, Monaco - Submit Structural Concept Reports and Plans to CJV	0	0		20-Aug-18	51	♦ S2.04.A - 170 E.B. Monaco - Submit Structural Concept Reports and Plans to CJV
S2.04A.1120	S2.04.A - 170 EB, Monaco - CJV Document Processing	5	5	21-Aug-18	27-Aug-18	69	
S2.04A.1130	S2.04.A - 170 EB, Monaco - Submit Structural Concept Reports and Plans to	0	0	217.0910	27-Aug-18	69	♦ S2.04.A - I70 EB, Monaco: Submit Structural Concept; Reports; and Plans to CD OT
02.04A.1130	CDOT	0			27-Aug-10	03	
S2.04A.1140	S2.04.A - I70 EB, Monaco - CDOT Review - Structural Concept	15	15	28-Aug-18	18-Sep-18	69	□: S2:04.A-:170 EB, Monaco - CDOT Review - Structural;Concept;
S2.04A.1150	S2.04.A - I70 EB, Monaco - Comment Resolution Meeting (Optional)	1	1	18-Sep-18	18-Sep-18	69	II. S2.04.A - I70 EB, Monaco - Comment Resolution Meeting (Optional)
S2 04 A - E-17-AEK 170	EB over Monaco Street - Preliminary (30% Level) Plan Package	45	45	17-Jul-18	18-Sep-18	75	
S2.04A.2000	S2.04.A - I70 EB, Monaco - 30% Design	45	45	17-Jul-18	18-Sep-18	75	S2.04.A-170 EB, Monaco - 30% Design
S2.04A.2000	S2.04.A-170 EB, Monaco - Preliminary 30% Plan Package	17	17	17-Jul-18	08-Aug-18	75	S2:04:A-170 EB, Moraco - Preiminary 30% Plan Package:
		5	5	09-Aug-18		75	S2.04.A-170 EB, Mohaco + QC / CJV / Interdiscipline
S2.04A.2020	S2.04.A - I70 FB, Monaco - QC / CJV / Interdiscipline				15-Aug-18	75	
S2.04A.2050	S2.04.A - 170 EB, Monaco - Finalize	3	3	16-Aug-18	20-Aug-18	/5	S2.04.A-170 EB, Monaco - Finalize
S2.04A.2060	S2.04.A - I70 EB, Monaco - Preliminary (30% Level) Plan Package Submittal	0	0		20-Aug-18	75	→ S2.04.A - 170 EB, Monaco - Pre Iminary (30% Level) Plan Package Submittal
S2.04A.2070	S2.04.A - I70 EB, Monaco - CJV Document Processing	5	5	21-Aug-18	27-Aug-18	75	II, S2,04.A-170 EB, Monaco,-CJV Document Processing
S2.04A.2080	S2.04.A - I70 EB, Monaco - Submit Preliminary (30% Level) Plan Package to	0	0		27-Aug-18	75	♦ S2.04.A - 170 EB, Monaco:- Submit Preliminary (30% Level) Plan Package to CDOT
S2.04A.2090	CDOT S2.04.A - 170 EB, Monaco - CDOT Review - 30%	15	1.5	28-Aug-18	18-Sep-18	75	☐: S2.04.A-: 170 EB. Monaco : CDOT Review -: 30%
S2.04A.2090 S2.04A.2100	S2.04.A - 170 EB, Monaco - CDOT Review - 30% S2.04.A - 170 EB, Monaco - Comment Resolution Meeting (Optional)	15	15 1	28-Aug-18 18-Sep-18	18-Sep-18 18-Sep-18	75 75	S2.04.A-170 EB, Monaco - CDOT Review - 30%
					·		
S2.04.A - E-17-AFK I70	EB over Monaco Street - Final (100% Level) Plan Package	83	83	12-Oct-18	11-Feb-19	68	\$2.04.A - I70 EB, Monaco + 100% Design
	S2.04.A - 170 EB, Monaco - 100% Design	83	83	12-Oct-18	11-Feb-19	681	1.52.04.A=170.EB_Monaco + 100%(Lesion 1.11111111111111111111111111111111111

Page 176 of 399 TASK filter: All Activities

Actual Work

♦ Milestone





	\$2.04A.3010 \$2.04A.3020 \$2.04A.3030 \$2.04A.3040 \$2.04A.3050 \$2.04A.3060 \$2.04A.3070 \$2.04A.3090 \$2.04A.3100 \$2.04A.3110 \$2.04A.3120 \$2.04A.3120 \$2.04A.3140 \$2.04A.3170 \$2.04A.3180 \$2.04A.3190 \$2.04A.3190 \$2.04A.3200	S2.04.A - I70 EB, Monaco - Roadway Geometry Check S2.04.A - I70 EB, Monaco - Final Geotechnical Report S2.04.A - I70 EB, Monaco - Superstructure Design S2.04.A - I70 EB, Monaco - Substructure Design S2.04.A - I70 EB, Monaco - Foundation Design S2.04.A - I70 EB, Monaco - Drawing Production (CADD) S2.04.A - I70 EB, Monaco - Internal 60% Design Package S2.04.A - I70 EB, Monaco - Independent Design Check S2.04.A - I70 EB, Monaco - Drawing Revisions (CADD) S2.04.A - I70 EB, Monaco - Drawing Revisions (CADD) S2.04.A - I70 EB, Monaco - Design Revisions S2.04.A - I70 EB, Monaco - Special Provisions S2.04.A - I70 EB, Monaco - Comment Resolution Meeting S2.04.A - I70 EB, Monaco - Final Bridge Drainage Memo S2.04.A - I70 EB, Monaco - I00% Plan Package S2.04.A - I70 EB, Monaco - CO / CJV / Interdiscipline S2.04.A - I70 EB, Monaco - Submit Final (100% Lev el) Plan Package to CJV S2.04.A - I70 EB, Monaco - CJV Document Processing S2.04.A - I70 EB, Monaco - Submit Final (100% Lev el) Plan Package to C DOT S2.04.A - I70 EB, Monaco - CDOT Review - 100% S2.04.A - I70 EB, Monaco - CDOT Review - 100% S2.04.A - I70 EB, Monaco - CDOT Review - 100% S2.04.A - I70 EB, Monaco - CDOT Review - 100% S2.04.A - I70 EB, Monaco - Release for Construction (RFC) S2.04.A - I70 EB, Monaco - Design/Drawings Revisions S2.04.A - I70 EB, Monaco - Design/Drawings Revisions	3 10 25 20 20 20 0 10 15 15 10 1 3 5 5 5 0 0 15 1 5 10 1 5 5 5 10 10 10 15 15 10 10 10 10 10 10 10 10 10 10 10 10 10	3 10 25 20 20 20 0 10 15 15 10 1 1 3 5 5 5 0 0 15 15 10 1 1 1 1 1 1 1 1 1 1	12-Oct-18 17-Oct-18 17-Oct-18 17-Oct-18 17-Oct-18 17-Oct-18 24-Oct-18 24-Oct-18 26-Nov-18 26-Nov-18 03-Dec-18 07-Dec-18 12-Dec-18 12-Dec-18 02-Jan-19 14-Jan-19 11-Feb-19 05-Feb-19		14 24 14 19 19 14 14 14 14 14 14 14 14 14 14 14 14 14		2018
	\$2.04A.3020 \$2.04A.3030 \$2.04A.3040 \$2.04A.3050 \$2.04A.3060 \$2.04A.3070 \$2.04A.3090 \$2.04A.3100 \$2.04A.3120 \$2.04A.3120 \$2.04A.3130 \$2.04A.3140 \$2.04A.3170 \$2.04A.3190 \$2.04A.3190 \$2.04A.3200	S2.04.A - 170 EB, Monaco - Final Geotechnical Report S2.04.A - 170 EB, Monaco - Superstructure Design S2.04.A - 170 EB, Monaco - Substructure Design S2.04.A - 170 EB, Monaco - Foundation Design S2.04.A - 170 EB, Monaco - Drawing Production (CADD) S2.04.A - 170 EB, Monaco - Internal 60% Design Package S2.04.A - 170 EB, Monaco - Independent Design Check S2.04.A - 170 EB, Monaco - Drawing Revisions (CADD) S2.04.A - 170 EB, Monaco - Design Revisions S2.04.A - 170 EB, Monaco - Design Revisions S2.04.A - 170 EB, Monaco - Special Provisions S2.04.A - 170 EB, Monaco - Comment Resolution Meeting S2.04.A - 170 EB, Monaco - Final Bridge Drainage Memo S2.04.A - 170 EB, Monaco - 100% Plan Package S2.04.A - 170 EB, Monaco - QC / CJV / Interdiscipline S2.04.A - 170 EB, Monaco - Submit Final (100% Level) Plan Package to CJV S2.04.A - 170 EB, Monaco - Submit Final (100% Level) Plan Package to CJV S2.04.A - 170 EB, Monaco - CDOT Review - 100% S2.04.A - 170 EB, Monaco - CDOT Review - 100% S2.04.A - 170 EB, Monaco - CDOT Review - 100% S2.04.A - 170 EB, Monaco - CDOT Review - 100% S2.04.A - 170 EB, Monaco - Release for Construction (RFC) S2.04.A - 170 EB, Monaco - Design/Drawings Revisions S2.04.A - 170 EB, Monaco - Design/Drawings Revisions S2.04.A - 170 EB, Monaco - Release for Construction (RFC)	10 25 20 20 20 0 10 15 15 10 1 3 5 5 5 0 0 15 1 1 5 1 5	10 25 20 20 20 0 10 15 15 10 1 3 5 5 0 5 0 15 15 10 1 3 5 5 5 10 10 10 10 10 10 10 10 10 10	17-Oct-18 17-Oct-18 17-Oct-18 17-Oct-18 17-Oct-18 24-Oct-18 24-Oct-18 26-Nov-18 26-Nov-18 03-Dec-18 07-Dec-18 12-Dec-18 17-Dec-18 24-Dec-18 02-Jan-19 14-Jan-19 11-Feb-19 05-Feb-19	30-Oct-18 20-Nov-18 13-Nov-18 13-Nov-18 20-Nov-18 20-Nov-18 20-Nov-18 06-Dec-18 14-Dec-18 14-Dec-18 07-Dec-18 21-Dec-18 31-Dec-18 08-Jan-19 08-Jan-19 08-Feb-19 11-Feb-19	14 24 14 19 19 14 14 14 14 14 14 14 14 14 14 14 14 14		
	\$2.04A.3020 \$2.04A.3030 \$2.04A.3040 \$2.04A.3050 \$2.04A.3060 \$2.04A.3070 \$2.04A.3090 \$2.04A.3100 \$2.04A.3120 \$2.04A.3120 \$2.04A.3130 \$2.04A.3140 \$2.04A.3170 \$2.04A.3190 \$2.04A.3190 \$2.04A.3200	S2.04.A - 170 EB, Monaco - Final Geotechnical Report S2.04.A - 170 EB, Monaco - Superstructure Design S2.04.A - 170 EB, Monaco - Substructure Design S2.04.A - 170 EB, Monaco - Foundation Design S2.04.A - 170 EB, Monaco - Drawing Production (CADD) S2.04.A - 170 EB, Monaco - Internal 60% Design Package S2.04.A - 170 EB, Monaco - Independent Design Check S2.04.A - 170 EB, Monaco - Drawing Revisions (CADD) S2.04.A - 170 EB, Monaco - Design Revisions S2.04.A - 170 EB, Monaco - Design Revisions S2.04.A - 170 EB, Monaco - Special Provisions S2.04.A - 170 EB, Monaco - Comment Resolution Meeting S2.04.A - 170 EB, Monaco - Final Bridge Drainage Memo S2.04.A - 170 EB, Monaco - 100% Plan Package S2.04.A - 170 EB, Monaco - QC / CJV / Interdiscipline S2.04.A - 170 EB, Monaco - Submit Final (100% Level) Plan Package to CJV S2.04.A - 170 EB, Monaco - Submit Final (100% Level) Plan Package to CJV S2.04.A - 170 EB, Monaco - CDOT Review - 100% S2.04.A - 170 EB, Monaco - CDOT Review - 100% S2.04.A - 170 EB, Monaco - CDOT Review - 100% S2.04.A - 170 EB, Monaco - CDOT Review - 100% S2.04.A - 170 EB, Monaco - Release for Construction (RFC) S2.04.A - 170 EB, Monaco - Design/Drawings Revisions S2.04.A - 170 EB, Monaco - Design/Drawings Revisions S2.04.A - 170 EB, Monaco - Release for Construction (RFC)	25 20 20 20 0 10 15 15 10 1 3 5 5 5 0 5 0	25 20 20 20 0 10 15 15 10 1 3 5 5 5 0 0 15 1 1 1 1 1 1 1 1 1 1 1 1 1	17-Oct-18 17-Oct-18 17-Oct-18 17-Oct-18 24-Oct-18 24-Oct-18 26-Nov-18 26-Nov-18 03-Dec-18 07-Dec-18 12-Dec-18 17-Dec-18 24-Dec-18 02-Jan-19 14-Jan-19 11-Feb-19 05-Feb-19	20-Nov-18 13-Nov-18 13-Nov-18 20-Nov-18 20-Nov-18 20-Nov-18 06-Dec-18 14-Dec-18 14-Dec-18 07-Dec-18 14-Dec-18 21-Dec-18 31-Dec-18 08-Jan-19 08-Jan-19 08-Feb-19 11-Feb-19	14 19 19 14 14 14 14 14 14 19 14 14 14 14 14 14 14 68 68		□ S2.04.A - I70 EB, Mohaco - Substructure Design □ S2.04.A - I70 EB, Mohaco - Substructure Design □ S2.04.A - I70 EB, Mohaco - Foundation, Design □ S2.04.A - I70 EB, Mohaco - Drawing Production (CADD) ◆ S2.04.A - I70 EB, Mohaco - Internal 60% Design Package □ S2.04.A - I70 EB, Mohaco - Internal 60% Design Package □ S2.04.A - I70 EB, Mohaco - Internal 60% Design Package □ S2.04.A - I70 EB, Mohaco - Drawing Révisions (CADD) □ S2.04.A - I70 EB, Mohaco - Drawing Révisions (CADD) □ S2.04.A - I70 EB, Mohaco - Design Revisions □ S2.04.A - I70 EB, Mohaco - Design Revisions □ S2.04.A - I70 EB, Mohaco - Special Provisions □ S2.04.A - I70 EB, Mohaco - Final Bridge Drainage Memo □ S2.04.A - I70 EB, Mohaco - Final Bridge Drainage Memo □ S2.04.A - I70 EB, Mohaco - Final Design ◆ S2.04.A - I70 EB, Mohaco - Submit Final (100% Level) Plan Package to CJV □ S2.04.A - I70 EB, Mohaco - Submit Final (100% Level) Plan Package to CJV
	\$2.04A.3030 \$2.04A.3040 \$2.04A.3050 \$2.04A.3060 \$2.04A.3070 \$2.04A.3090 \$2.04A.3100 \$2.04A.3120 \$2.04A.3120 \$2.04A.3140 \$2.04A.3170 \$2.04A.3190 \$2.04A.3190 \$2.04A.3200	S2.04.A - 170 EB, Monaco - Superstructure Design S2.04.A - 170 EB, Monaco - Substructure Design S2.04.A - 170 EB, Monaco - Foundation Design S2.04.A - 170 EB, Monaco - Drawing Production (CADD) S2.04.A - 170 EB, Monaco - Internal 60% Design Package S2.04.A - 170 EB, Monaco - Independent Design Check S2.04.A - 170 EB, Monaco - Drawing Revisions (CADD) S2.04.A - 170 EB, Monaco - Design Revisions S2.04.A - 170 EB, Monaco - Design Revisions S2.04.A - 170 EB, Monaco - Special Provisions S2.04.A - 170 EB, Monaco - Comment Resolution Meeting S2.04.A - 170 EB, Monaco - Final Bridge Drainage Memo S2.04.A - 170 EB, Monaco - 100% Plan Package S2.04.A - 170 EB, Monaco - QC / CJV / Interdiscipline S2.04.A - 170 EB, Monaco - Submit Final (100% Level) Plan Package to CJV S2.04.A - 170 EB, Monaco - CJV Document Processing S2.04.A - 170 EB, Monaco - Submit Final (100% Level) Plan Package to C DOT S2.04.A - 170 EB, Monaco - CDOT Review - 100% S2.04.A - 170 EB, Monaco - CDOT Review - 100% S2.04.A - 170 EB, Monaco - CDOT Review - 100% S2.04.A - 170 EB, Monaco - CDOT Review - 100% S2.04.A - 170 EB, Monaco - CDOT Review - 100% S2.04.A - 170 EB, Monaco - CDOT Review - 100% S2.04.A - 170 EB, Monaco - CDOT Review - 100% S2.04.A - 170 EB, Monaco - CDOT Review - 100% S2.04.A - 170 EB, Monaco - CDOT Review - 100% S2.04.A - 170 EB, Monaco - CDOT Review - 100% S2.04.A - 170 EB, Monaco - CDOT Review - 100% S2.04.A - 170 EB, Monaco - CDOT Review - 100% S2.04.A - 170 EB, Monaco - Release for Construction (RFC)	20 20 20 0 10 15 15 10 1 3 5 5 5 0 5 0 15 1 15 1	20 20 20 0 10 15 15 10 1 3 5 5 5 0 5 0	17-Oct-18 17-Oct-18 17-Oct-18 24-Oct-18 24-Oct-18 26-Nov-18 26-Nov-18 03-Dec-18 07-Dec-18 12-Dec-18 12-Dec-18 02-Jan-19 14-Jan-19 11-Feb-19 05-Feb-19	13-Nov-18 13-Nov-18 20-Nov-18 20-Nov-18 20-Nov-18 06-Dec-18 14-Dec-18 14-Dec-18 14-Dec-18 21-Dec-18 31-Dec-18 31-Dec-18 08-Jan-19 08-Jan-19 18-Jan-19 18-Jan-19 11-Feb-19	19 19 14 14 14 14 14 14 19 14 14 14 14 14 14 14 68 68		□ S2.04.A - I70 EB, Mohaco - Substructure Design □ S2.04.A - I70 EB, Mohaco - Substructure Design □ S2.04.A - I70 EB, Mohaco - Foundation, Design □ S2.04.A - I70 EB, Mohaco - Drawing Production (CADD) ◆ S2.04.A - I70 EB, Mohaco - Internal 60% Design Package □ S2.04.A - I70 EB, Mohaco - Internal 60% Design Package □ S2.04.A - I70 EB, Mohaco - Internal 60% Design Package □ S2.04.A - I70 EB, Mohaco - Drawing Révisions (CADD) □ S2.04.A - I70 EB, Mohaco - Drawing Révisions (CADD) □ S2.04.A - I70 EB, Mohaco - Design Revisions □ S2.04.A - I70 EB, Mohaco - Design Revisions □ S2.04.A - I70 EB, Mohaco - Special Provisions □ S2.04.A - I70 EB, Mohaco - Final Bridge Drainage Memo □ S2.04.A - I70 EB, Mohaco - Final Bridge Drainage Memo □ S2.04.A - I70 EB, Mohaco - Final Design ◆ S2.04.A - I70 EB, Mohaco - Submit Final (100% Level) Plan Package to CJV □ S2.04.A - I70 EB, Mohaco - Submit Final (100% Level) Plan Package to CJV
	\$2.04A.3040 \$2.04A.3050 \$2.04A.3060 \$2.04A.3070 \$2.04A.3080 \$2.04A.3100 \$2.04A.3110 \$2.04A.3120 \$2.04A.3120 \$2.04A.3140 \$2.04A.3170 \$2.04A.3190 \$2.04A.3190 \$2.04A.3200	S2.04.A - I70 EB, Monaco - Substructure Design S2.04.A - I70 EB, Monaco - Foundation Design S2.04.A - I70 EB, Monaco - Drawing Production (CADD) S2.04.A - I70 EB, Monaco - Internal 60% Design Package S2.04.A - I70 EB, Monaco - Independent Design Check S2.04.A - I70 EB, Monaco - Drawing Revisions (CADD) S2.04.A - I70 EB, Monaco - Design Revisions S2.04.A - I70 EB, Monaco - Special Provisions S2.04.A - I70 EB, Monaco - Special Provisions S2.04.A - I70 EB, Monaco - Final Bridge Drainage Memo S2.04.A - I70 EB, Monaco - Final Bridge Drainage Memo S2.04.A - I70 EB, Monaco - Independent Package S2.04.A - I70 EB, Monaco - OC / CJV / Interdiscipline S2.04.A - I70 EB, Monaco - Submit Final (100% Level) Plan Package to CJV S2.04.A - I70 EB, Monaco - Submit Final (100% Level) Plan Package to CJV S2.04.A - I70 EB, Monaco - Submit Final (100% Level) Plan Package to CDOT S2.04.A - I70 EB, Monaco - CDOT Review - 100% S2.04.A - I70 EB, Monaco - CDOT Review - 100% S2.04.A - I70 EB, Monaco - CDOT Review - 100% S2.04.A - I70 EB, Monaco - CDOT Review - 100% S2.04.A - I70 EB, Monaco - Release for Construction (RFC) S2.04.A - I70 EB, Monaco - Design/Drawings Revisions S2.04.A - I70 EB, Monaco - Design/Drawings Revisions S2.04.A - I70 EB, Monaco - Release for Construction (RFC)	20 20 20 0 10 15 15 10 1 3 5 5 5 0 5 0 15 1 15 1	20 20 20 0 10 15 15 10 1 3 5 5 5 0 5 0	17-Oct-18 17-Oct-18 17-Oct-18 24-Oct-18 24-Oct-18 26-Nov-18 26-Nov-18 03-Dec-18 07-Dec-18 12-Dec-18 12-Dec-18 02-Jan-19 14-Jan-19 11-Feb-19 05-Feb-19	13-Nov-18 13-Nov-18 20-Nov-18 20-Nov-18 20-Nov-18 06-Dec-18 14-Dec-18 14-Dec-18 14-Dec-18 21-Dec-18 31-Dec-18 31-Dec-18 08-Jan-19 08-Jan-19 18-Jan-19 18-Jan-19 11-Feb-19	19 14 14 14 14 14 14 19 14 14 14 14 14 14 14 14 68 68		□ \$2.04.A - 170 EB, Monaco - Substructure Design □ \$2.04.A - 170 EB, Monaco - Foundation Design □ \$2.04.A - 170 EB, Monaco - Drawing Production (CADD): S2.04.A - 170 EB, Monaco - Internal 60% Design Package: □ \$2.04.A - 170 EB, Monaco - Internal 60% Design Package: □ \$2.04.A - 170 EB, Monaco - Drawing Revisions (CADD): □ \$2.04.A - 170 EB, Monaco - Drawing Revisions (CADD): □ \$2.04.A - 170 EB, Monaco - Design Revisions: □ \$2.04.A - 170 EB, Monaco - Special Provisions: □ \$2.04.A - 170 EB, Monaco - Special Provisions: □ \$2.04.A - 170 EB, Monaco - Final Bridge Drainage Memo: □ \$2.04.A - 170 EB, Monaco - 100% Plan Package □ \$2.04.A - 170 EB, Monaco - Final Design ■ \$2.04.A - 170 EB, Monaco - Submit Final (100% Level) Plan Package to CJV: □ \$2.04.A - 170 EB, Monaco - Submit Final (100% Level) Plan Package to CJV: □ \$2.04.A - 170 EB, Monaco - Submit Final (100% Level) Plan Package to CJV: □ \$2.04.A - 170 EB, Monaco - Submit Final (100% Level) Plan Package to CDOT
	\$2.04A.3050 \$2.04A.3060 \$2.04A.3070 \$2.04A.3080 \$2.04A.3100 \$2.04A.3110 \$2.04A.3120 \$2.04A.3130 \$2.04A.3140 \$2.04A.3170 \$2.04A.3190 \$2.04A.3190 \$2.04A.3200	S2.04.A - I70 EB, Monaco - Foundation Design S2.04.A - I70 EB, Monaco - Drawing Production (CADD) S2.04.A - I70 EB, Monaco - Internal 60% Design Package S2.04.A - I70 EB, Monaco - Independent Design Check S2.04.A - I70 EB, Monaco - Drawing Revisions (CADD) S2.04.A - I70 EB, Monaco - Design Revisions S2.04.A - I70 EB, Monaco - Special Provisions S2.04.A - I70 EB, Monaco - Comment Resolution Meeting S2.04.A - I70 EB, Monaco - Final Bridge Drainage Memo S2.04.A - I70 EB, Monaco - Inal Bridge Drainage Memo S2.04.A - I70 EB, Monaco - Inal Design S2.04.A - I70 EB, Monaco - GC / CJV / Interdiscipline S2.04.A - I70 EB, Monaco - Submit Final (100% Lev el) Plan Package to CJV S2.04.A - I70 EB, Monaco - Submit Final (100% Lev el) Plan Package to CJV S2.04.A - I70 EB, Monaco - Submit Final (100% Lev el) Plan Package to CDOT S2.04.A - I70 EB, Monaco - CDOT Review - 100% S2.04.A - I70 EB, Monaco - CDOT Review - 100% S2.04.A - I70 EB, Monaco - CONT Review - 100% S2.04.A - I70 EB, Monaco - CONT Review - 100% S2.04.A - I70 EB, Monaco - CONT Review - 100% S2.04.A - I70 EB, Monaco - CONT Review - 100% S2.04.A - I70 EB, Monaco - CONT Review - 100% S2.04.A - I70 EB, Monaco - CONT Review - 100% S2.04.A - I70 EB, Monaco - CONT Review - 100% S2.04.A - I70 EB, Monaco - CONT Review - 100% S2.04.A - I70 EB, Monaco - Release for Construction (RFC) S2.04.A - I70 EB, Monaco - Design/Drawings Revisions S2.04.A - I70 EB, Monaco - Update Special Provisions S2.04.A - I70 EB, Monaco - RFC Documents	20 20 0 10 15 15 10 1 3 5 5 5 0 5 0 15 1 1 5	20 20 0 10 15 15 10 1 3 5 5 5 0 5 0	17-Oct-18 24-Oct-18 24-Oct-18 21-Nov-18 26-Nov-18 26-Nov-18 03-Dec-18 07-Dec-18 12-Dec-18 12-Dec-18 02-Jan-19 14-Jan-19 11-Feb-19 05-Feb-19	13-Nov-18 20-Nov-18 20-Nov-18 06-Dec-18 14-Dec-18 14-Dec-18 14-Dec-18 07-Dec-18 21-Dec-18 31-Dec-18 08-Jan-19 08-Jan-19 18-Jan-19 08-Feb-19 11-Feb-19	14 14 14 14 14 14 19 14 14 14 14 14 14 14 14 68 68		□ \$2.04.A - 170 EB, Monaco - Proundațion Design □ \$2.04.A - 170 EB, Monaco - Drawing Production (CADD) ◆ \$2.04.A - 170 EB, Monaco - Internat 60% Design Package □ \$2.04.A - 170 EB, Monaco - Internat 60% Design Package □ \$2.04.A - 170 EB, Monaco - Drawing Revisions (CADD) □ \$2.04.A - 170 EB, Monaco - Drawing Revisions (CADD) □ \$2.04.A - 170 EB, Monaco - Design Revisions □ \$2.04.A - 170 EB, Monaco - Special Provisions □ \$2.04.A - 170 EB, Monaco - Comment Resolution Meeting □ \$2.04.A - 170 EB, Monaco - Final Bridge Drainage Memo □ \$2.04.A - 170 EB, Monaco - 100% Plan Package □ \$2.04.A - 170 EB, Monaco - 100% Plan Package □ \$2.04.A - 170 EB, Monaco - 500 Million Meeting □ \$2.04.A - 170 EB, Monaco - 100% Plan Package □ \$2.04.A - 170 EB, Monaco - 500 Million Meeting
	\$2.04A.3060 \$2.04A.3070 \$2.04A.3080 \$2.04A.3090 \$2.04A.3100 \$2.04A.3120 \$2.04A.3120 \$2.04A.3140 \$2.04A.3170 \$2.04A.3180 \$2.04A.3190 \$2.04A.3200 \$2.04A.3210 \$2.04A.3230 \$2.04A.3230 \$2.04A.4010 \$2.04A.4000 \$2.04A.4020 \$2.04A.4030	S2.04.A - I70 EB, Monaco - Drawing Production (CADD) S2.04.A - I70 EB, Monaco - Internal 60% Design Package S2.04.A - I70 EB, Monaco - Independent Design Check S2.04.A - I70 EB, Monaco - Drawing Revisions (CADD) S2.04.A - I70 EB, Monaco - Design Revisions S2.04.A - I70 EB, Monaco - Special Provisions S2.04.A - I70 EB, Monaco - Comment Resolution Meeting S2.04.A - I70 EB, Monaco - Final Bridge Drainage Memo S2.04.A - I70 EB, Monaco - Inal Bridge Drainage Memo S2.04.A - I70 EB, Monaco - Inal Design S2.04.A - I70 EB, Monaco - GC / CJV / Interdiscipline S2.04.A - I70 EB, Monaco - Submit Final (100% Level) Plan Package to CJV S2.04.A - I70 EB, Monaco - CJV Document Processing S2.04.A - I70 EB, Monaco - Submit Final (100% Level) Plan Package to C DOT S2.04.A - I70 EB, Monaco - CDOT Review - 100% S2.04.A - I70 EB, Monaco - CDOT Review - 100% S2.04.A - I70 EB, Monaco - Comment Resolution Meeting (Mandatory) EB over Monaco Street - Release for Construction (RFC) S2.04.A - I70 EB, Monaco - Design/Drawings Revisions S2.04.A - I70 EB, Monaco - Update Special Provisions S2.04.A - I70 EB, Monaco - RFC Documents	20 0 10 15 15 10 1 3 5 5 5 0 5 0 15 15 10 1 3 5 5 5 10 1 1 1 1 1 1 1 1 1 1 1 1 1	20 0 10 15 15 10 1 3 5 5 5 0 0 15 1 1	24-Oct-18 21-Nov-18 26-Nov-18 26-Nov-18 03-Dec-18 07-Dec-18 12-Dec-18 17-Dec-18 24-Dec-18 02-Jan-19 14-Jan-19 11-Feb-19 05-Feb-19	20-Nov-18 20-Nov-18 06-Dec-18 14-Dec-18 14-Dec-18 14-Dec-18 07-Dec-18 14-Dec-18 21-Dec-18 31-Dec-18 08-Jan-19 08-Jan-19 18-Jan-19 18-Jan-19 11-Feb-19	14 14 14 14 14 19 14 14 14 14 14 14 68 68		□ S2.04.A - 170 EB, Monaco - Drawing Production (CADD) S2.04.A - 170 EB, Monaco - Internal 60% Design Package □ S2.04.A - 170 EB, Monaco - Internal 60% Design Package □ S2.04.A - 170 EB, Monaco - Drawing Revisions (CADD) □ S2.04.A - 170 EB, Monaco - Design Revisions (CADD) □ S2.04.A - 170 EB, Monaco - Design Revisions □ S2.04.A - 170 EB, Monaco - Special Provisions □ S2.04.A - 170 EB, Monaco - Final Bridge Drainage Memo □ S2.04.A - 170 EB, Monaco - Hook Plan Package □ S2.04.A - 170 EB, Monaco - Hook Plan Package □ S2.04.A - 170 EB, Monaco - Hook Plan Package □ S2.04.A - 170 EB, Monaco - Submit Final (100% Level) Plan Package to CJV □ S2.04.A - 170 EB, Monaco - Submit Final (100% Level) Plan Package to CJV
	\$2.04A.3070 \$2.04A.3080 \$2.04A.3090 \$2.04A.3100 \$2.04A.3110 \$2.04A.3120 \$2.04A.3130 \$2.04A.3140 \$2.04A.3170 \$2.04A.3180 \$2.04A.3190 \$2.04A.3200 \$2.04A.3210 \$2.04A.3230 \$2.04A.3230 \$2.04A.4010 \$2.04A.4000 \$2.04A.4000 \$2.04A.4030	S2.04.A - I70 EB, Monaco - Internal 60% Design Package S2.04.A - I70 EB, Monaco - Independent Design Check S2.04.A - I70 EB, Monaco - Drawing Revisions (CADD) S2.04.A - I70 EB, Monaco - Design Revisions S2.04.A - I70 EB, Monaco - Special Provisions S2.04.A - I70 EB, Monaco - Comment Resolution Meeting S2.04.A - I70 EB, Monaco - Final Bridge Drainage Memo S2.04.A - I70 EB, Monaco - Inal Bridge Drainage Memo S2.04.A - I70 EB, Monaco - Inal Bridge Drainage Memo S2.04.A - I70 EB, Monaco - GC / CJV / Interdiscipline S2.04.A - I70 EB, Monaco - Final Design S2.04.A - I70 EB, Monaco - Submit Final (100% Level) Plan Package to CJV S2.04.A - I70 EB, Monaco - CJV Document Processing S2.04.A - I70 EB, Monaco - Submit Final (100% Level) Plan Package to CDOT S2.04.A - I70 EB, Monaco - CDOT Review - 100% S2.04.A - I70 EB, Monaco - CDOT Review - 100% S2.04.A - I70 EB, Monaco - Comment Resolution Meeting (Mandatory) EB over Monaco Street - Release for Construction (RFC) S2.04.A - I70 EB, Monaco - Design/Drawings Revisions S2.04.A - I70 EB, Monaco - Update Special Provisions S2.04.A - I70 EB, Monaco - RFC Documents	0 10 15 15 10 1 3 5 5 5 0 5 0 15 1 1 5	0 10 15 15 10 1 3 5 5 5 0 5 0	21-Nov-18 26-Nov-18 26-Nov-18 03-Dec-18 07-Dec-18 12-Dec-18 12-Dec-18 24-Dec-18 02-Jan-19 14-Jan-19 21-Jan-19 11-Feb-19 05-Feb-19	20-Nov-18 06-Dec-18 14-Dec-18 14-Dec-18 14-Dec-18 07-Dec-18 14-Dec-18 21-Dec-18 31-Dec-18 08-Jan-19 08-Jan-19 18-Jan-19 08-Feb-19 11-Feb-19	14 14 14 14 14 19 14 14 14 14 14 14 68 68		S2.04.A - 170 EB, Monaco - Internal 60% Design Package □ S2.04.A - 170 EB, Monaco - Independent Design Check □ S2.04.A - 170 EB, Monaco - Drawing Revisions (CADD) □ S2.04.A - 170 EB, Monaco - Design Revisions □ S2.04.A - 170 EB, Monaco - Design Revisions □ S2.04.A - 170 EB, Monaco - Special Provisions □ S2.04.A - 170 EB, Monaco - Comment Resolution Meeting □ S2.04.A - 170 EB, Monaco - Final Bridge Drainage Memo □ S2.04.A - 170 EB, Monaco - 100% Plan Package □ S2.04.A - 170 EB, Monaco - 100% Plan Package □ S2.04.A - 170 EB, Monaco - GC//CJV/Interdiscipline □ S2.04.A - 170 EB, Monaco - Submit Final (100% Level) Plan Package to CJV □ S2.04.A - 170 EB, Monaco - CJV Document Processing ■ S2.04.A - 170 EB, Monaco - Submit Final (100% Level) Plan Package to CDOT
	\$2.04A.3080 \$2.04A.3090 \$2.04A.3100 \$2.04A.3110 \$2.04A.3120 \$2.04A.3130 \$2.04A.3140 \$2.04A.3170 \$2.04A.3180 \$2.04A.3190 \$2.04A.3200 \$2.04A.3210 \$2.04A.3210 \$2.04A.3230 \$2.04A.4010 \$2.04A.4000 \$2.04A.4000 \$2.04A.4020 \$2.04A.4030	S2.04.A - I70 EB, Monaco - Independent Design Check S2.04.A - I70 EB, Monaco - Drawing Revisions (CADD) S2.04.A - I70 EB, Monaco - Design Revisions S2.04.A - I70 EB, Monaco - Special Provisions S2.04.A - I70 EB, Monaco - Comment Resolution Meeting S2.04.A - I70 EB, Monaco - Final Bridge Drainage Memo S2.04.A - I70 EB, Monaco - Inal Bridge Drainage Memo S2.04.A - I70 EB, Monaco - QC / CJV / Interdiscipline S2.04.A - I70 EB, Monaco - Final Design S2.04.A - I70 EB, Monaco - Submit Final (100% Level) Plan Package to CJV S2.04.A - I70 EB, Monaco - CJV Document Processing S2.04.A - I70 EB, Monaco - Submit Final (100% Level) Plan Package to CDOT S2.04.A - I70 EB, Monaco - Submit Final (100% Level) Plan Package to CDOT S2.04.A - I70 EB, Monaco - CDOT Review - 100% S2.04.A - I70 EB, Monaco - Comment Resolution Meeting (Mandatory) EB over Monaco Street - Release for Construction (RFC) S2.04.A - I70 EB, Monaco - Design/Drawings Revisions S2.04.A - I70 EB, Monaco - Update Special Provisions S2.04.A - I70 EB, Monaco - RFC Documents	15 15 10 1 3 5 5 5 0 5 0 15 1	10 15 15 10 1 1 3 5 5 5 0 5 0	26-Nov-18 26-Nov-18 03-Dec-18 07-Dec-18 12-Dec-18 17-Dec-18 24-Dec-18 02-Jan-19 14-Jan-19 11-Feb-19 05-Feb-19	06-Dec-18 14-Dec-18 14-Dec-18 14-Dec-18 07-Dec-18 14-Dec-18 21-Dec-18 31-Dec-18 08-Jan-19 08-Jan-19 18-Jan-19 08-Feb-19 11-Feb-19	14 14 14 14 14 19 14 14 14 14 14 14 68 68		□ S2.04;A-I70 EB, Monaco - Independent Design Check □ S2.04;A-I70 EB, Monaco - Drawing Revisions (C:ADD) □ S2.04;A-I70 EB, Monaco - Design Revisions □ S2.04;A-I70 EB, Monaco - Design Revisions □ S2.04;A-I70 EB, Monaco - Special Provisions □ S2.04;A-I70 EB, Monaco - Comment Resolution Meeting □ S2.04;A-I70 EB, Monaco - Final Bridge Drainage Memo □ S2.04;A-I70 EB, Monaco - I00% Plan Package □ S2.04;A-I70 EB, Monaco - I00% Plan Package □ S2.04;A-I70 EB, Monaco - GC//CJV/Interdiscipline □ S2.04;A-I70 EB, Monaco - Submit Final (100% Level) Plan Package to CJV □ S2.04;A-I70 EB, Monaco - CJV Document Processing ● S2.04;A-I70 EB, Monaco - Submit Final (100% Level) Plan Package to CDOT
	\$2.04A.3090 \$2.04A.3100 \$2.04A.3110 \$2.04A.3120 \$2.04A.3130 \$2.04A.3140 \$2.04A.3170 \$2.04A.3180 \$2.04A.3190 \$2.04A.3200 \$2.04A.3210 \$2.04A.3210 \$2.04A.3230 \$2.04A.4010 \$2.04A.4000 \$2.04A.4020 \$2.04A.4030	S2.04.A - I70 EB, Monaco - Drawing Revisions (CADD) S2.04.A - I70 EB, Monaco - Design Revisions S2.04.A - I70 EB, Monaco - Special Provisions S2.04.A - I70 EB, Monaco - Comment Resolution Meeting S2.04.A - I70 EB, Monaco - Final Bridge Drainage Memo S2.04.A - I70 EB, Monaco - I00% Plan Package S2.04.A - I70 EB, Monaco - QC / CJV / Interdiscipline S2.04.A - I70 EB, Monaco - Final Design S2.04.A - I70 EB, Monaco - Submit Final (100% Level) Plan Package to CJV S2.04.A - I70 EB, Monaco - CJV Document Processing S2.04.A - I70 EB, Monaco - Submit Final (100% Level) Plan Package to CDOT S2.04.A - I70 EB, Monaco - CDOT Review - 100% S2.04.A - I70 EB, Monaco - CDOT Review - 100% S2.04.A - I70 EB, Monaco - Comment Resolution Meeting (Mandatory) EB over Monaco Street - Release for Construction (RFC) S2.04.A - I70 EB, Monaco - Design/Drawings Revisions S2.04.A - I70 EB, Monaco - Update Special Provisions S2.04.A - I70 EB, Monaco - RFC Documents	15 15 10 1 3 5 5 5 0 5 0 15 1	15 15 10 1 3 5 5 5 0 0 15 1	26-Nov-18 26-Nov-18 03-Dec-18 07-Dec-18 12-Dec-18 17-Dec-18 24-Dec-18 02-Jan-19 14-Jan-19 11-Feb-19 05-Feb-19	14-Dec-18 14-Dec-18 14-Dec-18 07-Dec-18 14-Dec-18 21-Dec-18 31-Dec-18 08-Jan-19 08-Jan-19 18-Jan-19 08-Feb-19 11-Feb-19	14 14 14 14 19 14 14 14 14 14 14 68 68		□ \$2.04.A - 170 EB, Monaco - Drawing Revisions (CADD) □ \$2.04.A - 170 EB, Monaco - Design Revisions □ \$2.04.A - 170 EB, Monaco - Special Provisions; □ \$2.04.A - 170 EB, Monaco - Comment Resolution Meeting □ \$2.04.A - 170 EB, Monaco - Final Bridge Drainage Memo □ \$2.04.A - 170 EB, Monaco - 100% Plan Package □ \$2.04.A - 170 EB, Monaco - 100% Plan Package □ \$2.04.A - 170 EB, Monaco - GC/ CUV / Interdiscipline □ \$2.04.A - 170 EB, Monaco - Submit Final (100% Level) Plan Package to CUV □ \$2.04.A - 170 EB, Monaco - CUV Document Processing ■ \$2.04.A - 170 EB, Monaco - Submit Final (100% Level) Plan Package to CDOT
	\$2.04A.3100 \$2.04A.3110 \$2.04A.3120 \$2.04A.3130 \$2.04A.3140 \$2.04A.3170 \$2.04A.3180 \$2.04A.3190 \$2.04A.3200 \$2.04A.3210 \$2.04A.3210 \$2.04A.3230 \$2.04A.4010 \$2.04A.4000 \$2.04A.4030	S2.04.A - I70 EB, Monaco - Design Revisions S2.04.A - I70 EB, Monaco - Special Provisions S2.04.A - I70 EB, Monaco - Comment Resolution Meeting S2.04.A - I70 EB, Monaco - Final Bridge Drainage Memo S2.04.A - I70 EB, Monaco - I00% Plan Package S2.04.A - I70 EB, Monaco - QC / CJV / Interdiscipline S2.04.A - I70 EB, Monaco - Final Design S2.04.A - I70 EB, Monaco - Submit Final (100% Level) Plan Package to CJV S2.04.A - I70 EB, Monaco - CJV Document Processing S2.04.A - I70 EB, Monaco - Submit Final (100% Level) Plan Package to CDOT S2.04.A - I70 EB, Monaco - Submit Final (100% Level) Plan Package to CDOT S2.04.A - I70 EB, Monaco - CDOT Review - 100% S2.04.A - I70 EB, Monaco - Comment Resolution Meeting (Mandatory) EB over Monaco Street - Release for Construction (RFC) S2.04.A - I70 EB, Monaco - Design/Drawings Revisions S2.04.A - I70 EB, Monaco - Update Special Provisions S2.04.A - I70 EB, Monaco - RFC Documents	15 10 1 3 5 5 5 0 5 0 15 1	15 10 1 3 5 5 5 0 5 0 15 1	26-Nov-18 03-Dec-18 07-Dec-18 12-Dec-18 17-Dec-18 24-Dec-18 02-Jan-19 14-Jan-19 21-Jan-19 11-Feb-19 05-Feb-19	14-Dec-18 14-Dec-18 07-Dec-18 14-Dec-18 21-Dec-18 31-Dec-18 08-Jan-19 08-Jan-19 18-Jan-19 18-Jan-19 11-Feb-19	14 14 14 19 14 14 14 14 14 14 68 68		□ \$2.04;A-170;EB, Monaco - Design Revisions □ \$2.04;A-170;EB, Monaco - Special Provisions; □ \$2.04;A-170;EB, Monaco - Comment Resolution Meeting □ \$2.04;A-170;EB, Monaco - Final Bridge Drainage Memo □ \$2.04;A-170;EB, Monaco - 100% Plan Package □ \$2.04;A-170;EB, Monaco - QC/;QJV/Interdiscipline □ \$2.04;A-170;EB, Monaco - Final Design ◆ \$2.04;A-170;EB, Monaco - Submit Final (100% Level) Plan Package to CJV. □ \$2.04;A-170;EB, Monaco - CJV Document Processing ◆ \$2.04;A-170;EB, Monaco - Submit Final (100% Level) Plan Package to CDOT
	\$2.04A.3110 \$2.04A.3120 \$2.04A.3130 \$2.04A.3140 \$2.04A.3170 \$2.04A.3180 \$2.04A.3190 \$2.04A.3200 \$2.04A.3210 \$2.04A.3220 \$2.04A.3230 \$2.04A.4010 \$2.04A.4000 \$2.04A.4000 \$2.04A.4020 \$2.04A.4030	S2.04.A - I70 EB, Monaco - Special Provisions S2.04.A - I70 EB, Monaco - Comment Resolution Meeting S2.04.A - I70 EB, Monaco - Final Bridge Drainage Memo S2.04.A - I70 EB, Monaco - 100% Plan Package S2.04.A - I70 EB, Monaco - QC / CJV / Interdiscipline S2.04.A - I70 EB, Monaco - Final Design S2.04.A - I70 EB, Monaco - Submit Final (100% Lev el) Plan Package to CJV S2.04.A - I70 EB, Monaco - CJV Document Processing S2.04.A - I70 EB, Monaco - Submit Final (100% Lev el) Plan Package to CDOT S2.04.A - I70 EB, Monaco - Submit Final (100% Lev el) Plan Package to CDOT S2.04.A - I70 EB, Monaco - CDOT Review - 100% S2.04.A - I70 EB, Monaco - Comment Resolution Meeting (Mandatory) EB over Monaco Street - Release for Construction (RFC) S2.04.A - I70 EB, Monaco - Design/Drawings Revisions S2.04.A - I70 EB, Monaco - Update Special Provisions S2.04.A - I70 EB, Monaco - RFC Documents	10 1 3 5 5 5 0 5 0 15 1 5 0	10 1 3 5 5 5 0 5 0 15 1	03-Dec-18 07-Dec-18 12-Dec-18 17-Dec-18 24-Dec-18 02-Jan-19 14-Jan-19 21-Jan-19 11-Feb-19 05-Feb-19	14-Dec-18 07-Dec-18 14-Dec-18 21-Dec-18 31-Dec-18 08-Jan-19 08-Jan-19 18-Jan-19 18-Jan-19 11-Feb-19	14 14 19 14 14 14 14 14 14 14 68 68		I S2.04.A - 170 EB, Monaco - Special Provisions. I S2.04.A - 170 EB, Monaco - Comment Resolution Meeting I S2.04.A - 170 EB, Monaco - Final Bridge Drainage Memo I S2.04.A - 170 EB, Monaco - 100% Plan Package I S2.04.A - 170 EB, Monaco - QC / QJV / Interdiscipline I S2.04.A - 170 EB, Monaco - Final Design ◆ S2.04.A - 170 EB, Monaco - Submit Final (100% Level) Plan Package to CJV I S2.04.A - 170 EB, Monaco - CJV Document Processing ◆ S2.04.A - 170 EB, Monaco - Submit Final (100% Level) Plan Package to CJV
	\$2.04A.3120 \$2.04A.3130 \$2.04A.3140 \$2.04A.3170 \$2.04A.3180 \$2.04A.3190 \$2.04A.3200 \$2.04A.3210 \$2.04A.3220 \$2.04A.3230 \$2.04A.4010 \$2.04A.4000 \$2.04A.4000 \$2.04A.4020 \$2.04A.4030	S2.04.A - I70 EB, Monaco - Comment Resolution Meeting S2.04.A - I70 EB, Monaco - Final Bridge Drainage Memo S2.04.A - I70 EB, Monaco - 100% Plan Package S2.04.A - I70 EB, Monaco - QC / CJV / Interdiscipline S2.04.A - I70 EB, Monaco - Final Design S2.04.A - I70 EB, Monaco - Submit Final (100% Level) Plan Package to CJV S2.04.A - I70 EB, Monaco - CJV Document Processing S2.04.A - I70 EB, Monaco - Submit Final (100% Level) Plan Package to CDOT S2.04.A - I70 EB, Monaco - Submit Final (100% Level) Plan Package to CDOT S2.04.A - I70 EB, Monaco - CDOT Review - 100% S2.04.A - I70 EB, Monaco - Comment Resolution Meeting (Mandatory) EB over Monaco Street - Release for Construction (RFC) S2.04.A - I70 EB, Monaco - Design/Drawings Revisions S2.04.A - I70 EB, Monaco - Update Special Provisions S2.04.A - I70 EB, Monaco - RFC Documents	1 3 5 5 5 0 5 0 15 1 50	1 3 5 5 5 0 0 5 0 15 1	07-Dec-18 12-Dec-18 17-Dec-18 24-Dec-18 02-Jan-19 14-Jan-19 21-Jan-19 11-Feb-19 05-Feb-19	07-Dec-18 14-Dec-18 21-Dec-18 31-Dec-18 08-Jan-19 08-Jan-19 18-Jan-19 18-Jan-19 11-Feb-19 11-Feb-19	14 19 14 14 14 14 14 14 14 68 68		S2.04;A- 170;EB, Monaco - Comment Resolution Meeting S2.04;A- 170;EB, Monaco - Final Bridge Drainage Memo S2.04;A- 170;EB, Monaco - 100% Plan Package If S2.04;A- 170;EB, Monaco - 100% Plan Package If S2.04;A- 170;EB, Monaco - GC/;CJV/Interdiscipline If S2.04;A- 170;EB, Monaco - Final Design S2.04;A- 170;EB, Monaco - Submit Final (100% Level) Plan Package to CJV If S2.04;A- 170;EB, Monaco - CJV Document Processing S2.04;A- 170;EB, Monaco - CJV Document Processing S2.04;A- 170;EB, Monaco - CJV Document Processing S2.04;A- 170;EB, Monaco - CJV Document Processing S2.04;A- 170;EB, Monaco - CJV Document Processing S2.04;A- 170;EB, Monaco - CJV Document Processing S2.04;A- 170;EB, Monaco - CJV Review - 100% Plan Package to CDOT Section Salama Package Salama Packag
	\$2.04A.3130 \$2.04A.3140 \$2.04A.3170 \$2.04A.3180 \$2.04A.3190 \$2.04A.3200 \$2.04A.3210 \$2.04A.3220 \$2.04A.3230 \$2.04A.4010 \$2.04A.4010 \$2.04A.4000 \$2.04A.4020 \$2.04A.4030	S2.04.A - I70 EB, Monaco - Final Bridge Drainage Memo S2.04.A - I70 EB, Monaco - 100% Plan Package S2.04.A - I70 EB, Monaco - QC / CJV / Interdiscipline S2.04.A - I70 EB, Monaco - Final Design S2.04.A - I70 EB, Monaco - Submit Final (100% Level) Plan Package to CJV S2.04.A - I70 EB, Monaco - CJV Document Processing S2.04.A - I70 EB, Monaco - Submit Final (100% Level) Plan Package to CDOT S2.04.A - I70 EB, Monaco - CDOT Review - 100% S2.04.A - I70 EB, Monaco - CODT Review - 100% S2.04.A - I70 EB, Monaco - Comment Resolution Meeting (Mandatory) EB over Monaco Street - Release for Construction (RFC) S2.04.A - I70 EB, Monaco - Design/Drawings Revisions S2.04.A - I70 EB, Monaco - Update Special Provisions S2.04.A - I70 EB, Monaco - RFC Documents	3 5 5 5 0 5 0 5 0 15 1	3 5 5 5 0 5 0 15 1	12-Dec-18 17-Dec-18 24-Dec-18 02-Jan-19 14-Jan-19 21-Jan-19 11-Feb-19 05-Feb-19	14-Dec-18 21-Dec-18 31-Dec-18 08-Jan-19 08-Jan-19 18-Jan-19 18-Jan-19 18-Jan-19 11-Feb-19	19 14 14 14 14 14 14 14 68 68		I \$2.04.A - 170 EB, Monaco - Final Bridge Drainage: Memo II \$2.04.A - 170 EB, Monaco - 100% Plan Package II \$2.04.A - 170 EB, Monaco - QC / QUV / Interdiscipline II \$2.04.A - 170 EB, Monaco - Final Design ◆ \$2.04.A - 170 EB, Monaco - Submit Final (100% Level) Plan Package to CUV II \$2.04.A - 170 EB, Monaco - CUV Document Processing ◆ \$2.04.A - 170 EB, Monaco - Submit Final (100% Level) Plan Package to CUV II \$2.04.A - 170 EB, Monaco - Submit Final (100% Level) Plan Package to CUV
	\$2.04A.3140 \$2.04A.3170 \$2.04A.3180 \$2.04A.3190 \$2.04A.3200 \$2.04A.3210 \$2.04A.3220 \$2.04A.3230 \$2.04A.4010 \$2.04A.4000 \$2.04A.4020 \$2.04A.4030	S2.04.A - I70 EB, Monaco - 100% Plan Package S2.04.A - I70 EB, Monaco - QC / CJV / Interdiscipline S2.04.A - I70 EB, Monaco - Final Design S2.04.A - I70 EB, Monaco - Submit Final (100% Level) Plan Package to CJV S2.04.A - I70 EB, Monaco - CJV Document Processing S2.04.A - I70 EB, Monaco - Submit Final (100% Level) Plan Package to CDOT S2.04.A - I70 EB, Monaco - CDOT Review - 100% S2.04.A - I70 EB, Monaco - CDOT Review - 100% S2.04.A - I70 EB, Monaco - Comment Resolution Meeting (Mandatory) EB over Monaco Street - Release for Construction (RFC) S2.04.A - I70 EB, Monaco - Design/Drawings Revisions S2.04.A - I70 EB, Monaco - Update Special Provisions S2.04.A - I70 EB, Monaco - RFC Documents	5 5 5 0 5 0 15 1 50 50	5 5 5 0 5 0 15 1	17-Dec-18 24-Dec-18 02-Jan-19 14-Jan-19 21-Jan-19 11-Feb-19 05-Feb-19	21-Dec-18 31-Dec-18 08-Jan-19 08-Jan-19 18-Jan-19 18-Jan-19 08-Feb-19 11-Feb-19	14 14 14 14 14 14 14 68 68		S2.04.A - 170 EB, Monaco - 100% Plan Package S2.04.A - 170 EB, Monaco - QC / QUV / Interdiscipline S2.04.A - 170 EB, Monaco - Fin al Design S2.04.A - 170 EB, Monaco - Submit Final (100% Level) Plan Package to CUV S2.04.A - 170 EB, Monaco - CUV Document Processing S2.04.A - 170 EB, Monaco - Submit Final (100% Level) Plan Package to CUV S2.04.A - 170 EB, Monaco - Submit Final (100% Level) Plan Package to CUV S2.04.A - 170 EB, Monaco - CUV Review - 100% S2.04.A - 170 EB, Monaco - CUV Review - 100% S2.04.A - 170 EB, Monaco - CUV Review - 100% S2.04.A - 170 EB, Monaco - CUV Review - 100% S2.04.A - 170 EB, Monaco - CUV Review - 100% S2.04.A - 170 EB, Monaco - CUV Review - 100% S2.04.A - 170 EB, Monaco - CUV Review - 100% S2.04.A - 170 EB, Monaco - CUV Review - 100% S2.04.A - 170 EB, Monaco - CUV Review - 100% S2.04.A - 170 EB, Monaco - CUV Review - 100%
	\$2.04A.3170 \$2.04A.3180 \$2.04A.3190 \$2.04A.3200 \$2.04A.3210 \$2.04A.3220 \$2.04A.3230 \$2.04A.4010 \$2.04A.4000 \$2.04A.4020 \$2.04A.4030	S2.04.A - I70 EB, Monaco - QC / CJV / Interdiscipline S2.04.A - I70 EB, Monaco - Final Design S2.04.A - I70 EB, Monaco - Submit Final (100% Level) Plan Package to CJV S2.04.A - I70 EB, Monaco - CJV Document Processing S2.04.A - I70 EB, Monaco - Submit Final (100% Level) Plan Package to CDOT S2.04.A - I70 EB, Monaco - CDOT Review - 100% S2.04.A - I70 EB, Monaco - Comment Resolution Meeting (Mandatory) EB over Monaco Street - Release for Construction (RFC) S2.04.A - I70 EB, Monaco - Design/Drawings Revisions S2.04.A - I70 EB, Monaco - Update Special Provisions S2.04.A - I70 EB, Monaco - RFC Documents	5 5 0 5 0 15 1 50 50	5 5 0 5 0 15 1 50 50	24-Dec-18 02-Jan-19 14-Jan-19 21-Jan-19 11-Feb-19 05-Feb-19	31-Dec-18 08-Jan-19 08-Jan-19 18-Jan-19 18-Jan-19 08-Feb-19 11-Feb-19	14 14 14 14 14 14 68 68		 I. \$2.04.A - 170 EB, Monaco - QC / CUV / Interdiscipline I. \$2.04.A - 170 EB, Monaco - Fin al Design ◆ \$2.04.A - 170 EB, Monaco - Submit Final (100% Level) Plan Pack age to CUV I. \$2.04.A - 170 EB, Monaco - CUV Document Processing ◆ \$2.04.A - 170 EB, Monaco - Submit Final (100% Level) Plan Pack age to CDOT □ \$2.04.A - 170 EB, Monaco - CDOT Review - 100%
	\$2.04A.3180 \$2.04A.3190 \$2.04A.3200 \$2.04A.3210 \$2.04A.3220 \$2.04A.3230 \$2.04A.4010 \$2.04A.4000 \$2.04A.4020 \$2.04A.4030	S2.04.A - I70 EB, Monaco - Final Design S2.04.A - I70 EB, Monaco - Submit Final (100% Level) Plan Package to C.JV S2.04.A - I70 EB, Monaco - CJV Document Processing S2.04.A - I70 EB, Monaco - Submit Final (100% Level) Plan Package to CDOT S2.04.A - I70 EB, Monaco - CDOT Review - 100% S2.04.A - I70 EB, Monaco - Comment Resolution Meeting (Mandatory) EB over Monaco Street - Release for Construction (RFC) S2.04.A - I70 EB, Monaco - Pelease for Construction (RFC) S2.04.A - I70 EB, Monaco - Design/Drawings Revisions S2.04.A - I70 EB, Monaco - Update Special Provisions S2.04.A - I70 EB, Monaco - RFC Documents	5 0 5 0 15 1 50 50	5 0 5 0 15 1 50 50	02-Jan-19 14-Jan-19 21-Jan-19 11-Feb-19 05-Feb-19	08-Jan-19 08-Jan-19 18-Jan-19 18-Jan-19 08-Feb-19 11-Feb-19	14 14 14 14 68 68		1 \$2.04;A -
	\$2.04A.3190 \$2.04A.3200 \$2.04A.3210 \$2.04A.3220 \$2.04A.3230 \$2.04A.4010 \$2.04A.4000 \$2.04A.4020 \$2.04A.4030	S2.04.A - I70 EB, Monaco - Submit Final (100% Level) Plan Package to CJV S2.04.A - I70 EB, Monaco - CJV Document Processing S2.04.A - I70 EB, Monaco - Submit Final (100% Level) Plan Package to CDOT S2.04.A - I70 EB, Monaco - CDOT Review - 100% S2.04.A - I70 EB, Monaco - Comment Resolution Meeting (Mandatory) EB over Monaco Street - Release for Construction (RFC) S2.04.A - I70 EB, Monaco - Release for Construction (RFC) S2.04.A - I70 EB, Monaco - Design/Drawings Revisions S2.04.A - I70 EB, Monaco - Update Special Provisions S2.04.A - I70 EB, Monaco - RFC Documents	5 0 15 1 1 50 50	0 5 0 15 1 50 50	14-Jan-19 21-Jan-19 11-Feb-19 05-Feb-19	08-Jan-19 18-Jan-19 18-Jan-19 08-Feb-19 11-Feb-19	14 14 68 68		
	\$2.04A.3200 \$2.04A.3210 \$2.04A.3220 \$2.04A.3230 \$2.04A.4010 \$2.04A.4000 \$2.04A.4020 \$2.04A.4030	S2.04.A - I70 EB, Monaco - CJV Document Processing S2.04.A - I70 EB, Monaco - Submit Final (100% Lev el) Plan Package to CDOT S2.04.A - I70 EB, Monaco - CDOT Review - 100% S2.04.A - I70 EB, Monaco - Comment Resolution Meeting (Mandatory) EB over Monaco Street - Release for Construction (RFC) S2.04.A - I70 EB, Monaco - Release for Construction (RFC) S2.04.A - I70 EB, Monaco - Design/Drawings Revisions S2.04.A - I70 EB, Monaco - Update Special Provisions S2.04.A - I70 EB, Monaco - RFC Documents	5 0 15 1 50 50	5 0 15 1 50 50	21-Jan-19 11-Feb-19 05-Feb-19 05-Feb-19	18-Jan-19 18-Jan-19 08-Feb-19 11-Feb-19	14 14 68 68		II S2.04.A - 170 EB, Monaco - CJV Document Processing S2.04.A - 170 EB, Monaco - Submit Final (100% Level) Plain Package to CDOT S2.04.A - 170 EB, Monaco - CDOT Review - 100% □ \$2.04.A - 170 EB, Monaco - CDOT Review - 100%
	\$2.04A.3210 \$2.04A.3220 \$2.04A.3230 \$2.04.A - E-17-AFK 170 \$2.04A.4010 \$2.04A.4000 \$2.04A.4020 \$2.04A.4030	S2.04.A - I70 EB, Monaco - Submit Final (100% Level) Plan Package to CDOT S2.04.A - I70 EB, Monaco - CDOT Review - 100% S2.04.A - I70 EB, Monaco - Comment Resolution Meeting (Mandatory) EB over Monaco Street - Release for Construction (RFC) S2.04.A - I70 EB, Monaco - Release for Construction (RFC) S2.04.A - I70 EB, Monaco - Design/Drawings Revisions S2.04.A - I70 EB, Monaco - Update Special Provisions S2.04.A - I70 EB, Monaco - RFC Documents	0 15 1 50 50	0 15 1 50 50	21-Jan-19 11-Feb-19 05-Feb-19 05-Feb-19	18-Jan-19 08-Feb-19 11-Feb-19	68 68		S2.04.A - 170 EB, Monaco - Submit Final (100% Level) Plain Package to CDOT S2.04.A - 170 EB, Monaco - CDOT Review - 100%
	\$2.04A.3210 \$2.04A.3220 \$2.04A.3230 \$2.04.A - E-17-AFK 170 \$2.04A.4010 \$2.04A.4000 \$2.04A.4020 \$2.04A.4030	S2.04.A - I70 EB, Monaco - Submit Final (100% Level) Plan Package to CDOT S2.04.A - I70 EB, Monaco - CDOT Review - 100% S2.04.A - I70 EB, Monaco - Comment Resolution Meeting (Mandatory) EB over Monaco Street - Release for Construction (RFC) S2.04.A - I70 EB, Monaco - Release for Construction (RFC) S2.04.A - I70 EB, Monaco - Design/Drawings Revisions S2.04.A - I70 EB, Monaco - Update Special Provisions S2.04.A - I70 EB, Monaco - RFC Documents	0 15 1 50 50	0 15 1 50 50	21-Jan-19 11-Feb-19 05-Feb-19 05-Feb-19	18-Jan-19 08-Feb-19 11-Feb-19	68 68		S2.04.A - 170 EB, Monaco - Submit Final (100% Level) Plain Package to CDOT S2.04.A - 170 EB, Monaco - CDOT Review - 100%
	\$2.04A.3220 \$2.04A.3230 \$2.04A.4010 \$2.04A.4000 \$2.04A.4020 \$2.04A.4030	S2.04.A - I70 EB, Monaco - CDOT Review - 100% S2.04.A - I70 EB, Monaco - Comment Resolution Meeting (Mandatory) EB over Monaco Street - Release for Construction (RFC) S2.04.A - I70 EB, Monaco - Release for Construction (RFC) S2.04.A - I70 EB, Monaco - Design/Drawings Revisions S2.04.A - I70 EB, Monaco - Update Special Provisions S2.04.A - I70 EB, Monaco - RFC Documents	15 1 50 50	15 1 50	11-Feb-19 05-Feb-19 05-Feb-19	08-Feb-19 11-Feb-19 15-Apr-19	68 68		□ \$2,04.A-170 EB, Monaco - CDOT Review - 100%
	\$2.04A.3230 \$2.04.A - E-17-AFK 170 \$2.04A.4010 \$2.04A.4000 \$2.04A.4020 \$2.04A.4030	S2.04.A - I70 EB, Monaco - Comment Resolution Meeting (Mandatory) EB over Monaco Street - Release for Construction (RFC) S2.04.A - I70 EB, Monaco - Release for Construction (RFC) S2.04.A - I70 EB, Monaco - Design/Drawings Revisions S2.04.A - I70 EB, Monaco - Update Special Provisions S2.04.A - I70 EB, Monaco - RFC Documents	50 50 10	50 50	11-Feb-19 05-Feb-19 05-Feb-19	11-Feb-19 15-Apr-19	68		·
	\$2.04A.3230 \$2.04.A - E-17-AFK 170 \$2.04A.4010 \$2.04A.4000 \$2.04A.4020 \$2.04A.4030	S2.04.A - I70 EB, Monaco - Comment Resolution Meeting (Mandatory) EB over Monaco Street - Release for Construction (RFC) S2.04.A - I70 EB, Monaco - Release for Construction (RFC) S2.04.A - I70 EB, Monaco - Design/Drawings Revisions S2.04.A - I70 EB, Monaco - Update Special Provisions S2.04.A - I70 EB, Monaco - RFC Documents	50 50 10	50 50	11-Feb-19 05-Feb-19 05-Feb-19	11-Feb-19 15-Apr-19	68		·
	S2.04.A - E-17-AFK 170 S2.04A.4010 S2.04A.4000 S2.04A.4020 S2.04A.4030	EB over Monaco Street - Release for Construction (RFC) S2.04.A - I70 EB, Monaco - Release for Construction (RFC) S2.04.A - I70 EB, Monaco - Design/Drawings Revisions S2.04.A - I70 EB, Monaco - Update Special Provisions S2.04.A - I70 EB, Monaco - RFC Documents	50 50	50	05-Feb-19 05-Feb-19	15-Apr-19			
	\$2.04A.4010 \$2.04A.4000 \$2.04A.4020 \$2.04A.4030	S2.04.A - I70 EB, Monaco - Release for Construction (RFC) S2.04.A - I70 EB, Monaco - Design/Drawings Revisions S2.04.A - I70 EB, Monaco - Update Special Provisions S2.04.A - I70 EB, Monaco - RFC Documents	50 10	50	05-Feb-19				1. 65.04.7 - 1/0 ED Monard - Milling III Les Mallon Meaning (Malandarol X)
	\$2.04A.4010 \$2.04A.4000 \$2.04A.4020 \$2.04A.4030	S2.04.A - I70 EB, Monaco - Release for Construction (RFC) S2.04.A - I70 EB, Monaco - Design/Drawings Revisions S2.04.A - I70 EB, Monaco - Update Special Provisions S2.04.A - I70 EB, Monaco - RFC Documents	50 10	50	05-Feb-19		68		
	S2.04A.4000 S2.04A.4020 S2.04A.4030	S2.04.A - I70 EB, Monaco - Design/Drawings Revisions S2.04.A - I70 EB, Monaco - Update Special Provisions S2.04.A - I70 EB, Monaco - RFC Documents	10				68		\$2.04;A-170;EB, Monaco - Release for Construction (RFC)
	S2.04A.4020 S2.04A.4030	S2.04.A - I70 EB, Monaco - Update Special Provisions S2.04.A - I70 EB, Monaco - RFC Documents		10	0== : ::				
	S2.04A.4030	S2.04.A - I70 EB, Monaco - Update Special Provisions S2.04.A - I70 EB, Monaco - RFC Documents	5		05-Feb-19	18-Feb-19	68		☐ S2.04.A-170 EB, Monaco - Design/Drawings Revisions
		S2.04.A - I70 EB, Monaco - RFC Documents		5	12-Feb-19	18-Feb-19	68		II S2.04.A-170 EB, Monaco - Update Special Provisions
		·	3	3	19-Feb-19	21-Feb-19	68		I: S2.04.A - 170 EB Monaco - RFC Documents
		S2.04.A - I70 EB, Monaco - QC / CJV / Interdiscipline	5	5	22-Feb-19	28-Feb-19	68		S2:04:A- I70 EB; Monado - QC://CJV / Interdiscipline
	S2.04A.4070	S2.04.A - 170 EB, Monaco - Finalize RF C Pack age	6	6	01-Mar-19	08-Mar-19	68		I S2:04:A-170 EB, Monaco - Finalize RF C Package
	S2.04A.4080	S2.04.A - 170 EB, Monaco - Release for Construction (RFC) Submittal to CJV	0	0	01-Mai-13	08-Mar-19	68		♦ \$2.04;A-170 EB; Monaco - Release for Construction (RFC) Submittal to CJV
	32.04A.4000	S2.04.A-170 EB, Worldoo - Nelease for Construction (Tit C) Submitta to CSV	U	0		00-Wai-19	00		▼ φz.υ+,γ- τ/ο z.u, γιντιαφο - ποιραφειφι φοιλειτιαφιστία το βιντιαμία το βν
	S2.04A.4090	S2.04.A - I70 EB, Monaco - CJV Document Processing	5	5	11-Mar-19	15-Mar-19	68		I \$2.04.A-170, EB, Monaco - CUV Document Processing
	S2.04A.4100	S2.04.A - I70 EB, Monaco - Release for Construction (RFC) Submittal to CDOT	0	0		15-Mar-19	68		◆ \$2.04.A-170 EB. Monaco + Release for Construction (RFC) Submittal to CDOT
	SE.0 17 1. 1100	SELOTIVE TO EE, MATRICO TRIBUDA TO CONTRIBUTION (THE O) COMMITTED TO				10 11101			
	S2.04A.4110	S2.04.A - I70 EB, Monaco - CDOT Review - RFC	15	15	18-Mar-19	05-Apr-19	68	4-1-64-1-64-1-64-	□ S2.04:A-170;EB; Monaco - CDOT; Review - RFC
	S2.04A.4120	S2.04.A - I70 EB, Monaco - Comment Resolution Meeting	1	1	08-Apr-19	08-Apr-19	68		S2.04.A:-170;EB; Moraco:-Comment:Resolution Meeting
	S2.04A.4130	S2.04.A - 170 EB, Monaco - Acceptance	0	0	00 7 (01 10	08-Apr-19	68		◆ S2.04.A:- 170 EB; Moraco: - Acceptance:
	S2.04A.4140	S2.04.A - 170 EB, Monaco - Final	5	5	09-Apr-19	· ·	68		I \$2.04.A - 170 EB, Monaco - Final
	S2.04A.4150	S2.04.A - 170 EB, Monaco - RFC Documents to Field	0	0	03-Api-13	· · · · · · · · · · · · · · · · · · ·	68		◆ \$2.04.A - 170 EB, Monaco + RFC Documents to Field
	2.02.A - E-17-AFI I70 EB	·	183	183	23-Jul-18	15-Apr-19 10-Apr-19	105	4-1-4-1-1-1-1-1-1-1-1-1-1-1-1-1-1-1-1-1	S4.04.A-170 Et Munero - hr o pocuments to ried
		EB over Holly Street - Structural Concept Reports / Plans	45	45	23-Jul-18	24-Sep-18	55		
	S2.02A.1000	S2.02.A - 170 EB, Holly - Structural Concept Reports / Plans	45	45	23-Jul-18	24-Sep-18	55		S2.02.A + 170 EB, Holly - Structural Concept Reports / Plans
_	GE:0271:1000	SEISEN IN CES, FRAILY CHARGE CONTROPORTO / FRAILO	10	10	20 00. 10	21 000 10			
	S2.02A.1010	S2.02.A - I70 EB, Holly - Roadway Alignment / Profile	2	2	23-Jul-18	24-Jul-18	47		li S2.02.A - I70 EB, Holly:-Roadway Alighment / Profile
	S2.02A.1030	S2.02.A - 170 EB, Holly - Conceptual Design / Layout	10	10	23-Jul-18	03-Aug-18	47		S2:02.A- 170 EB; Holly - Conceptual Design / Layout
	S2.02A.1020	S2.02.A - 170 EB, Holly - Pre liminary Geotechnical Report	5	5	06-Aug-18	10-Aug-18	47		I \$2,02;A-I70;EB, Holly - Pre Iminary; Geotechnical Report
	S2.02A.1040	S2.02.A - 170 EB, Holly - Concept Report	5	5	06-Aug-18	10-Aug-18	47		I \$2,02.A-170.EB, Holly - Concept Report
	S2.02A.1040	S2.02.A - 170 EB, Holly - Concept Plans	5	5	06-Aug-18	10-Aug-18	47		II S2.02:A-I70:EB, Holly - Concept Plans
	S2.02A.1050	S2.02.A - 170 EB, Holly - Concept Package	2	2	13-Aug-18	14-Aug-18	47		I \$2.02.A-I70 EB, Hölly - Prepare Concept Package
			5	5			47		
	S2.02A.1090	S2.02.A - 170 EB, Holly - QC / CJV / Interdiscipline	-	-	15-Aug-18	21-Aug-18	47	4-	II S2.02.A-I70 E.B. Holly- QC/ CUV / Interdiscipline
	S2.02A.1100	S2.02.A - I70 EB, Holly - Finalize Structural Concept Reports / Plans	3	3	22-Aug-18	24-Aug-18	47		II S2.02.A+170 EB, Holly: -Finalize Structural Concept Reports / Plans
	S2.02A.1110	S2.02.A - I70 EB, Holly - Submit Structural Concept Reports and Plans to CJV	0	0		24-Aug-18	47		♦ S2.02.A- 170 EB. Holly - Submit Structural Concept Reports and Plans to CJV
	02.02A.1110	52.02.A-1/0 LB, Holly - Submit Structural Concept neports and Fights to Cov	U	U		24-Aug-10	47		. ★ ot·ot·ot·v. un this contribution of the standard of the
	S2.02A.1120	S2.02.A - I70 EB, Holly - CJV Document Processing	5	5	27-Aug-18	31-Aug-18	55		I S2:02.A- I70 EB; Holly - CJV Document Processing
	S2.02A.1120	S2.02.A - 170 EB, Holly - Submit Structural Concept Reports and Plans to CDOT	0	0	21-Aug-10	31-Aug-18	55		S2,02.A-170 EB, Holly -Submit Structural Concept Reports and Plans to CDOT
	UL.ULM.110U	52.52.7-170 EB, Tony - Submit Structura Tourcept neports and Flans 10 CDOT	U	U		31-Aug-10	33		· · · · · ▲ · · de· · ot· · · · · · · · · · · · · · · · ·
	S2.02A.1140	S2.02.A - I70 EB, Holly - CDOT Review - Structural Concept	15	15	04-Sep-18	24-Sep-18	55		☐ S2.02.A+ I70 EB. Holly:-CDOT Review + Structural Concept
-	<u> </u>	SE.SE.M. 170 EB, TISHY - ODO I Hernew - Structural Concept	13	13	0+-0ch-10	24-06p-10	33		B DE 94-41 TO E B, I DIB - O DO I I TONGW TO BUCK OF DUILDON

Remaining Level of Effort

Actual Level of Effort

Actual Work

Remaining Work
Critical Remaining Work

Milestone

CENTRAL 70

Page 177 of 399 TASK filter: All Activities





	Activity Name	Orgi Dur	Rem Dur	Start	Finish	Total Float 2017		2018 2019 2020 2021 2022 2023 1 1 1 1 1 1 1 1 1 1 1 1 1 1 1 1 1 1 1
S2.02A.1150	S2.02.A - I70 EB, Holly - Comment Resolution Meeting (Optional)	1	1	24-Sep-18	24-Sep-18	55	1111111	I. S2.02.A+170 EB, Holly:- Comment Resolution; Meeting (Optional)
S2.02.A - F-17-AFL I7	70 EB over Holly Street - Preliminary (30% Level) Plan Package	43	43	25-Jul-18	24-Sep-18	56		
S2.02A.2000	S2.02.A - 170 EB, Holly - 30% Design	43	43	25-Jul-18	24-Sep-18	56		S2.02.A+ I70 EB, Holly: -30% Design
S2.02A.2010	S2.02.A - I70 EB, Holly - Preliminary 30% Plan Package	15	15	25-Jul-18	14-Aug-18	56		□ S2.02\A-\170 EB, Holly - Pre/minary 30% Plan Package
S2.02A.2020	S2.02.A - I70 EB, Holly - QC / CJV / Interdiscipline	5	5	15-Aug-18		56		II S2.02.A - I70 EB, Holly:- QC://CUV / Interdiscipline
S2.02A.2050	S2.02.A - I70 EB, Holly - Finalize	3	3	22-Aug-18		56		II S2.02.A+ t70 EB, Hotty: -Finalize
S2.02A.2060	S2.02.A - I70 EB, Holly - Preliminary (30% Level)Plan Package Submittal	0	0		24-Aug-18	56		♦ S2.02.A - 170 EB, Holly: -Preliminary (30% Level) Plan Package Submittal
■ S2.02A.2070	S2.02.A - I70 EB, Holly - CJV Document Processing	5	5	27-Aug-18	31-Aug-18	56		I S2,02.A- I70 EB; Holly - CJV Document Processing
S2.02A.2080	S2.02.A - I70 EB, Holly - Submit Preliminary (30% Level)Plan Package to CDOT	0	0		31-Aug-18	56		♦ S2:02.A:- 170 EB; Holly - Sub mit Preliminary (30% Level)Plan Package to CDOT
■ S2.02A.2090	S2.02.A - I70 EB, Holly - CDOT Review - 30%	15	15	04-Sep-18	24-Sep-18	56		III S2.02.A + 170 EB, Holly! - CDOT Review + 30%
S2.02A.2100	S2.02.A - I70 EB, Holly - Comment Resolution Meeting (Optional)	1	1	24-Sep-18	24-Sep-18	56		S2.02.A+170 EB, Holly:-Comment Resolution Meeting (Optional)
S2.02.A - E-17-AFI 17	70 EB over Holly Street - Final (100% Level) Plan Package	80	80	12-Oct-18	06-Feb-19	105		
S2.02A.3000	S2.02.A - I70 EB, Holly - 100% Design	80	80	12-Oct-18	06-Feb-19	105		\$2:02;A'- 170;EB, Holly - 1,00%;Design
S2.02A.3010	S2.02.A - I70 EB, Holly - Roadway Geometry Check	3	3	12-Oct-18	16-Oct-18	14		III \$2.02.A - 170 €B. Holly:- Rpadway Geometry Check
S2.02A.3020	S2.02.A - I70 EB, Holly - Final Geotechnical Report	10	10	12-Oct-18	25-Oct-18	27		□ S2.02.A + l/70 EB, Hotty - Final Geotechnical Report
S2.02A.3030	S2.02.A - I70 EB, Holly - Superstructure Design	25	25	17-Oct-18	20-Nov-18	14		□: S2.02.A÷170 EB, Holly:-Superstructure Design
S2.02A.3040	S2.02.A - I70 EB, Holly - Substructure Design	20	20	17-Oct-18	13-Nov-18	19		□ \$2.02.A -170 EB, Holly - Substructure Design
S2.02A.3050	S2.02.A - I70 EB, Holly - Foundation Design	20	20	17-Oct-18	13-Nov-18	19		📮 \$2.02.A - 170 EB, Holly - Foundation Design
S2.02A.3060	S2.02.A - I70 EB, Holly - Drawing Production (CADD)	20	20	24-Oct-18	20-Nov-18	14		📋 S2.02.A - 170 EB, Holly:- Drawing Production (CADD)
S2.02A.3070	S2.02.A - I70 EB, Holly - Internal 60% Design Package	0	0		20-Nov-18	14		
S2.02A.3080	S2.02.A - I70 EB, Holly - Independent Design Check	10	10	21-Nov-18	06-Dec-18	14		🗓 S2.02:A-170:EB, Holly + Independent Design Check:
S2.02A.3090	S2.02.A - I70 EB, Holly - Drawing Revisions (CADD)	15	15	26-Nov-18	14-Dec-18	14		🔲 \$2.02.A - 170 EB, Holly - Drawing Revision's (CADD)
S2.02A.3120	S2.02.A - I70 EB, Holly - Design Revisions	15	15	26-Nov-18	14-Dec-18	14		🔲 \$2.02.A - 170 E.B. Holly - Design Revisions
S2.02A.3130	S2.02.A - I70 EB, Holly - Special Provisions	10	10	03-Dec-18	14-Dec-18	14		II \$2.02.A - 170 EB, Holly - Special Provisions
S2.02A.3100	S2.02.A - I70 EB, Holly - Comment Resolution Meeting	1	1	07-Dec-18	07-Dec-18	14		I \$2,02;A-170;EB, Holly - Comment Resolution Meeting
S2.02A.3110	S2.02.A - I70 EB, Holly - Final Bridge Drainage Memo	3	3	12-Dec-18	14-Dec-18	19		II S2.02.A - 170 EB, Holly - Final Bridge Drainage Memo
S2.02A.3140	S2.02.A - I70 EB, Holly - 100% Plan Package	5	5	17-Dec-18	21-Dec-18	14		S2.02.A+ I70 EB, Hollyi-100% Plan Package
S2.02A.3170	S2.02.A - I70 EB, Holly - QC / CJV / Interdiscipline	5	5	24-Dec-18	31-Dec-18	14		II S2,02.A- 170 EB, Holly - QC / CJV / Interdiscipline
S2.02A.3180	S2.02.A - 170 EB, Holly - Final Design	5	5	02-Jan-19	08-Jan-19	14		II : \$2.02;A - 170 EB, Holly : Final Design
S2.02A.3190	S2.02.A - I70 EB, Holly - Submit Final (100% Level) Plan Package to CJV	0	0	02 dan 13	08-Jan-19	14		♦ \$2.02,A - 170,EB, Holly - Submit Final (1:00%; Level) Plan Package to CtW
S2.02A.3200	S2.02.A - 170 EB, Holly - CJV Document Processing	5	5	09-Jan-19	15-Jan-19	14	-	:II:S2.02.A∹170 E.B. Holly: C.W Document Processing
S2.02A.3210	S2.02.A - I70 EB, Holly - Submit Final (100% Level) Plan Package to CDOT	0	0		15-Jan-19	14		♦ S2.02.A - I70 EB, Holly - Submit Final (100% Level): Plan Package to CDOT:
S2.02A.3220	S2.02.A - I70 EB, Holly - CDOT Review - 100%	15	15	16-Jan-19	05-Feb-19	105		□ \$2:02;A:- 170;E:B; Hdlly + C.DOT Réview;-:100%
S2.02A.3230	S2.02.A - I70 EB, Holly - Comment Resolution Meeting (Mandatory)	1	1	06-Feb-19		105		II S2.02.A - 170 EB, Hollý - Comment Resolution Meeting (Mandatory)
S2.02.A - E-17-AFI 17	70 EB over Holly Street - Release for Construction (RFC)	50	50	31-Jan-19	10-Apr-19	105		
S2.02A.4010	S2.02.A - I70 EB, Holly - Release for Construction (RFC)	50	50	31-Jan-19	10-Apr-19	105	1 1 1 1 1 1 1 1 1	\$2.02.A-170 EB, Holly - Release for Construction (RFC)
S2.02A.4000	S2.02.A - I70 EB, Holly - Design/Drawings Revisions	10	10	31-Jan-19	13-Feb-19	105		□ S2.02.A-:170 EB. Holly:- Design/Drawings Revisions
S2.02A.4020	S2.02.A - 170 EB, Holly - Update Special Provisions	5	5	07-Feb-19	13-Feb-19	105		I S2.02.A - 170 EB. Holly - Update Special Provisions
S2.02A.4030	S2.02.A - I70 EB, Holly - RFC Documents	3	3	14-Feb-19	18-Feb-19	105		II. S2.02.A - I70 EB, Holly! - R.F.C.Documents
S2.02A.4060	S2.02.A - I70 EB, Holly - QC / CJV / Interdiscipline	5	5	19-Feb-19	25-Feb-19	105		I S2.02.A + I70 EB, Holly -QC /CJV / Interdiscipline
S2.02A.4070	S2.02.A - 170 EB, Holly - Grove Trica discipline	6	6	26-Feb-19		105		I S2:02:A-170 EB; Holly - Finalize RFC Package
S2.02A.4080	S2.02.A - 170 EB, Holly - Release for Construction (RFC) Submittal to CJV	0	0	23 . 05 . 10	05-Mar-19	105		S2;02:A- 170 EB; Holly - Release for Construction (RFC) Submittal to CJV
S2.02A.4090	S2.02.A - I70 EB, Holly - CJV Document Processing	5	5	06-Mar-19	12-Mar-19	105		II \$2.02;A-170;EB, Holly - C.W Document Processing
S2.02A.4100	S2.02.A - I70 EB, Holly - Release for Construction (RFC) Submittal to CDOT	0	0		12-Mar-19	105		♦ \$2.02:A∹I70:EB, Holly ⊦ Release for Construction (RFC) Submittal to CDOT
S2.02A.4110	S2.02.A - I70 EB, Holly - CDOT Review - RFC	15	15	13-Mar-19	02-Apr-19	105		□ :S2;02.A;- J70;EB;; Holly - CDOT; Review;- :RFC;
S2.02A.4110	S2.02.A - 170 EB, Holly - Comment Resolution Meeting	1	1	03-Apr-19	02-Apr-19	105		1 S2:02:A- 170 EB; Holly - Comment: Resolution Meeting
S2.02A.4120 S2.02A.4130	S2.02.A - 170 EB, Holly - Acceptance	0	0	00-Abi-19	03-Apr-19	105		♦ S2:02:A- 170 EB, Holly - Acceptance
S2.02A.4130 S2.02A.4140	S2.02.A - 170 EB, Holly - Acceptance	5	5	04-Apr-19	10-Apr-19	105		▼ .52:.02:A- 170 EB, Holly - Acceptance:
S2.02A.4140	S2.02.A - 170 EB, Holly - RFC Documents to Field	0		04-7bi-18	<u>-</u>			· · · · · · · · · · · · · · · · · · ·
■ 3∠.U∠A.413U	•	191	191	23-Jul-18	10-Apr-19 22-Apr-19	105 80		♦ \$2.02;A-:170;EB, Holly - RFC Documents to Field
	WB over Holly Street 170 WB over Holly Street - Structural Concept Reports / Plans	45	45	23-Jul-18 23-Jul-18	22-Apr-19 24-Sep-18	55	+++++++	
S2.01.A - E-17-AFH 170			45	23-Jul-18 23-Jul-18	24-Sep-18 24-Sep-18	55		S2.01.A - I70 WB, Hollý - Structural Concept Reports / Plans
S2.01.A - E-17-AFH 170	S2.01.A - I70 WB, Holly - Structural Concept Reports / Plans	45	45					
S2.01.A - E-17-AFH 170 S2.01.A - E-17-AFH I		2	2	23-Jul-18	24-Jul-18	47		ll S2.01.A - I70 WB, Hollỳ - Road way Alignment / Profile
S2.01.A - E-17-AFH 170 S2.01.A - E-17-AFH 1	S2.01.A - I70 WB, Holly - Structural Concept Reports / Plans	2	2		24-Jul-18	47		
S2.01.A - E-17-AFH 170 S2.01.A - E-17-AFH 1 S2.01A.1000 S2.01A.1010	S2.01.A - I70 WB, Holly - Structural Concept Reports / Plans S2.01.A - I70 WB, Holly - Roadway Alignment / Profile	cen	2 NTR	AL 70	24-Jul-18	47	<u> </u>	€ Central 70
\$2.01.A - E-17-AFH 170 \$2.01.A - E-17-AFH 1 \$2.01A.1000 \$2.01A.1010 maining Level of Effort tual Level of Effort	S2.01.A - I70 WB, Holly - Structural Concept Reports / Plans S2.01.A - I70 WB, Holly - Roadway Alignment / Profile Remaining Work	cen	2	AL 70	24-Jul-18	47	,	

	Activity Name	Orgl Dur Re	tem Dur	Start	Finish	Float	2017	311	2018 2019 2020 2021 2022 2023 20
S2.01A.1020	S2.01.A - I70 WB, Holly - Preliminary Geotechnical Report	5	5	23-Jul-18	27-Jul-18	57		1 	I S2.01.A + I70 WB, Holly + Preliminary G eotechnical Report:
S2.01A.1030	S2.01.A - I70 WB, Holly - Conceptual Design / Layout	10	10	23-Jul-18	03-Aug-18	47			I S2:01.A-170 WB, Holly - Conceptual Design / Layout
S2.01A.1040	S2.01.A - I70 WB, Holly - Concept Report	5	5	06-Aug-18	10-Aug-18	47			I S2.01.A-170.WB, Holly: Concept Report
S2.01A.1050	S2.01.A - I70 WB, Holly - Concept Plans	5	5	06-Aug-18	10-Aug-18	47			I \$2.01.A-170.WB, Holly-Concept Plans
S2.01A.1060	S2.01.A - I70 WB, Holly - Prepare Concept Package	2	2	13-Aug-18	_	47		1111	I \$2.01; A - 170 WB, Holly - Prepare Concept Package
S2.01A.1090	S2.01.A - I70 WB, Holly - QC / CJV / Interdiscipline	5	5	15-Aug-18	21-Aug-18	47			II. S2.01, A - 170 WB, Hally - QC / CJV//Interdiscipline
S2.01A.1100	S2.01.A - I70 WB, Holly - Finalize Structural Concept Reports / Plans	3	3	22-Aug-18	-	47	-11 : : :		II: S2.01.A+ I70 W.B, Holly - Finalize: Structural Concept:Reports / Plans:
S2.01A.1110	S2.01.A - I70 WB, Holly - Submit Structural Concept Reports and Plans to CJV	0	0		24-Aug-18	47			. ♦ S2.01.A - 170 W.B., Holly - Submit Structural Concept Reports and Plans to CJV
= C2.01A.1120	CO O1 A 170 WD Holly. C IV Do game at Processing	E		07 Aug 10	01 Aug 10				L COOM N. 170 MD. Halla, CAV Backetet Breaketsine
S2.01A.1120	S2.01.A - I70 WB, Holly - CJV Document Processing	5	5	27-Aug-18		55	- 1 1 1	1111	I S2:01.A- 170 WB, Holly - CJV Document Processing
S2.01A.1130	S2.01.A - I70 WB, Holly - Submit Structural Concept Reports and Plans to CDOT	0	0		31-Aug-18	55	' <u> </u>		♦ S2:01.A- I70 WB, Holly - SubmitiStructural Concept Reports and Plans to CDOT
S2.01A.1140	S2.01.A - I70 WB, Holly - CDOT Review - Structural Concept	15	15	04-Sep-18	24-Sep-18	55			□ S2.01.A→170 WB, Hóllý - CDOT Réview - Structurál Concept
S2.01A.1150	S2.01.A - I70 WB, Holly - Comment Resolution Meeting (Optional)	1	1	24-Sep-18	24-Sep-18	55			li S2.01.A - I70 WB, Hóllý - Comment Resolution Meeting (Optional)
52.01.A - E-17-AFH	I70 WB over Holly Street - Preliminary (30% Level) Plan Package	42	42	25-Jul-18	21-Sep-18	57	1		
S2.01A.2000	S2.01.A - I70 WB, Holly - 30% Design	42	42	25-Jul-18	21-Sep-18	57	1 1 1 1	1111	🚃 S2.01.A-l70 WB, Holly-30% Desigh
S2.01A.2010	S2.01.A - I70 WB, Holly - Preliminary 30% Plan Package	15	15	25-Jul-18	14-Aug-18	57	1 1 1 1	1111	🔲 \$2.01,A-170 WB,HollyPreliminary 80% Plan Package:
S2.01A.2020	S2.01.A - I70 WB, Holly - QC / CJV / Interdiscipline	5	5	15-Aug-18	21-Aug-18	57	1 1 1 1		II: S2.01; A-I 170 WB, Hally - QC / CJV//Interdiscipline
S2.01A.2050	S2.01.A - I70 WB, Holly - Finalize	3	3	22-Aug-18	24-Aug-18	57			II. S2.01.A ∔ l70 WB, Holly → Finalize!
S2.01A.2060	S2.01.A - I70 WB, Holly - Preliminary (30% Level) Plan Package Submittal	0	0		24-Aug-18	57			♦ S2.01.A÷ l70 WB, Holly - Preliminary (30% Level) Plan Package Submittal
- CO 01A 0070	CO O1 A 170 M/D Holly, CIV Do gyma at Drococcing	E	_	07 Aug 10	01 Aug 10	F7	.		L COON M. 170 MMD. Hallis, COMP. Made with Dischart of the line.
S2.01A.2070	S2.01.A - I70 WB, Holly - CJV Document Processing	5	5	27-Aug-18	-	57	- 1 1 1		I S2:01.A- 170 WB, Holly - CJV Document Processing
S2.01A.2080	S2.01.A - I70 WB, Holly - Submit Preliminary (30% Level)Plan Package to CDOT	0	0		31-Aug-18	57			♦ S2:01.A- I70 WB, Holly - Submit-Preliminary (30% Level)Plan Package to CDOT
S2.01A.2090	S2.01.A - I70 WB, Holly - CDOT Review - 30%	14	14	04-Sep-18	21-Sep-18	57	1		☐ S2.01.A+I70 WB; Holly - CDOT Réview-30%
S2.01A.2100	S2.01.A - I70 WB, Holly - Comment Resolution Meeting (Optional)	1	1	21-Sep-18	21-Sep-18	57			II: S2.01.A - I70 WB; Holly - Comment Resolution Meeting (Optional)
	170 WB over Holly Street - Final (100% Level) Plan Package	88	88	12-Oct-18		80	-		
S2.01A.3000	S2.01.A - I70 WB, Holly - 100% Design	88	88	12-Oct-18	18-Feb-19	80	-1 1 1 1	1111	S2.01.A - 170 WB, Hally - 100% Design;
S2.01A.3010	S2.01.A - I70 WB, Holly - Road way Ge ometry Check	3	3	12-Oct-18	16-Oct-18	14	1 1 1		::::::::::::::::::::::::::::::::::::::
S2.01A.3020	S2.01.A - I70 WB, Holly - Final Ge of echnical Report	10	10	12-Oct-18	25-Oct-18	27		1111	III: S2.01.A+ 170 WB, Hóllý - Finial Geotechnidal Report
S2.01A.3030	S2.01.A - I70 WB, Holly - Superstructure Design	25	25	17-Oct-18	20-Nov-18	14	Lili		📮 S2.01.A-170 WB; Hollly - Superstructure Design
S2.01A.3040	S2.01.A - I70 WB, Holly - Substructure Design	20	20	17-Oct-18	13-Nov-18	19			申 \$2,01,A-170,WB,Holly,-Substructure Design:
S2.01A.3050	S2.01.A - I70 WB, Holly - Foundation Design	20	20	17-Oct-18	13-Nov-18	19		1111	🖨 \$2.01.A-170,WB,Holly:-Foundation Design
S2.01A.3060	S2.01.A - I70 WB, Holly - Drawing Production (CADD)	20	20	24-Oct-18	20-Nov-18	14			☐ S2.01.A→170 WB, Holly - Drawing Production (CADD)
S2.01A.3070	S2.01.A - I70 WB, Holly - Internal 60% Design Package	0	0		20-Nov-18	14			♦ S2.01.A - I70 WB, Holly - Internal 60% Design Package
S2.01A.3080	S2.01.A - I70 WB, Holly - Independent Design Check	10	10	21-Nov-18	06-Dec-18	14			🖟 \$2.01;A-170;WB,Holly-Independent Design Check
S2.01A.3090	S2.01.A - I70 WB, Holly - Drawing Revisions (CADD)	15	15	26-Nov-18	14-Dec-18	14			🗓 \$2.01, A - 170, WB, Holly - Drawing Revisions (CADD):
S2.01A.3120	S2.01.A - I70 WB, Holly - Design Revisions	15	15	26-Nov-18	14-Dec-18	14			D S2.01,A-170 WB, Holly- Design Revisions
S2.01A.3130	S2.01.A - I70 WB, Holly - Special Provisions	10	10	03-Dec-18	14-Dec-18	14		1111	II S2.01.A - I70 WB, Holly - Special Provisions
S2.01A.3100	S2.01.A - I70 WB, Holly - Comment Resolution Meeting	1	1	07-Dec-18	07-Dec-18	14	- 1 1 1		II S2.01:AII70:WB, Holly:-Comment Resolution Meeting
S2.01A.3110	S2.01.A - I70 WB, Holly - Final Bridge Drainage Memo	3	3	12-Dec-18	14-Dec-18	19			I \$2.01,A - I70 WB, Holly - Final Bridge Drainage Memo
S2.01A.3140	S2.01.A - I70 WB, Holly - 100% Plan Package	5	5	17-Dec-18	21-Dec-18	14			II S2.01.A- I70 WB, Holly - 100% Plan Package
S2.01A.3170	S2.01.A- I70 WB, Holly - QC / CJV / Interdiscipline	5	5	24-Dec-18	31-Dec-18	14			(L S2.01.A-170 WB, Holly + QC// CUV/Interdiscipline)
S2.01A.3180	S2.01.A - I70 WB, Holly - Final Design	13	13	02-Jan-19	18-Jan-19	14			□; S2.01.A - I70 WB, Holly, - Fin at Design
S2.01A.3190	S2.01.A - I70 WB, Holly - Submit Final (100% Level) Plan Package to CJV	0	0	02 0dii 10	18-Jan-19	14	-1 1 1 1		♦ S2.01.A - 170 WB, Holly - Submit Final (100% Léviel) Plan Package to CJV
- 00 04 A 0000	CO OA A IZOMO IIII. ONVO A A IZOMO III.	_	-	04 1 40	05 1 40	- 4	-		NO DA NICIPALISMO HIGH HIGH CONTRACTOR OF THE CO
S2.01A.3200 S2.01A.3210	S2.01.A - I70 WB, Holly - CJV Document Processing S2.01.A - I70 WB, Holly - Submit Final (100% Level) Plan Package to CDOT	5 0	5 0	21-Jan-19	25-Jan-19 25-Jan-19	14	1-1-1-1		I S2.01.A - I70 WB, Holly - CJV Document Processing ◆ S2.01.A - I70 WB, Holly - Submit Final (100% Level) Plan Package to CDOT
		1-	45	00 1 10					
S2.01A.3220 S2.01A.3230	S2.01.A - I70 WB, Holly - CDOT Review - 100% S2.01.A - I70 WB, Holly - Comment Resolution Meeting (Mandatory)	15	15 1	28-Jan-19 18-Feb-19	15-Feb-19 18-Feb-19	80	-11 : : :		□ \$2.01.A - 170 WB, Holly - CDOT Review - 100% I \$2.01.A - 170 WB, Holly - Comment Resolution Meeting (Mandatory)
S2.01.A - F-17-AFH	170 WB over Holly Street - Release for Construction (RFC)	50	50	12-Feb-19	22-Apr-19	80			
S2.01A.4010	S2.01.A - I70 WB, Holly - Release for Construction (RFC)		50	12-Feb-19		80	-		S2.01.A-170 WB; Hally - Release for Construction (RFC)
S2.01A.4000	S2.01.A - 170 WB, Holly - Design/Drawings Revisions	10	10	12-Feb-19		80			II S2.01.A+ I70 WB, Holly + Design/Drawings Revisions
S2.01A.4000	S2.01.A - 170 WB, Holly - Design blawing shevisions	5	5	19-Feb-19	25-Feb-19 25-Feb-19	80			S2.01.A+170 Wb, Holly - Design Drawings nevisions
			3			80	- 1 1 1		· · · · · · · · · · · · · · · · · · ·
S2.01A.4030	S2.01.A - I70 WB, Holly - RFC Documents	3	٥ E	26-Feb-19	28-Feb-19		-1 : : :		I S2:01.A-I70 WB, Holly - RFC Doduments
S2.01A.4060	S2.01.A - I70 WB, Holly - QC / CJV / Interdiscipline	5	5	01-Mar-19	07-Mar-19	80	-11 : : :		II S2:01,A-170,WB,Holly-QC/QUV/Interdiscipline
S2.01A.4070	S2.01.A - I70 WB, Holly - Finalize RFC Package	6	6	08-Mar-19	15-Mar-19	80		1111	II; \$2.01; A - 170; WB; Holly, -; Finalize RFC; Package;
g Level of Effort vel of Effort	■ Remaining Work ■ Critical Remaining Work	CENT	TRA	AL 70					Ĉ ♥ Central 70
			e 179 of						Front Range
rk •	◆ Milestone	TASK filt							Mobility Group
			-				1		THE STATE OF THE S



	Activity Name	Orgi Dur	Rem Dur	Start	Finish	Float	2017		2018 2019 2020 2021 2022 2023 2
S2.01A.4080	S2.01.A - I70 WB, Holly - Release for Construction (RFC) Submittal to CJV	0	0		15-Mar-19	80		ПЛ	
32.01A.4000	Sz. ST.A - 176 W.B., Floriy - Flete ase for Contaction (Fit C) Submitta to Cov				13-Iviai-13				Section 1 to 30 state of the section of the section of the section (section
S2.01A.4090	S2.01.A - I70 WB, Holly - CJV Do cument Processing	5	5	18-Mar-19	22-Mar-19	80	11		Il: S2.01.A+170 WB; Holly + CJV:Dokument Processing
S2.01A.4100	S2.01.A - I70 WB, Holly - Release for Construction (RFC) Submittal to CDOT	0	0		22-Mar-19	80	1		♦ S2.01.A÷170 WB, Holly - Release for Construction (RFC) Submittal to CDOT
S2.01A.4110	S2.01.A - I70 WB, Holly - CDOT Review - RFC	15	15	25-Mar-19	12-Apr-19	80	1		□ \$2.01;A-;I70;WB,;Holly,-;CDQT;Review;-RFC
S2.01A.4120	S2.01.A - I70 WB, Holly - Comment Resolution Meeting	1	1	15-Apr-19	15-Apr-19	80	ı <mark>.</mark>		II S2.01;A - I70 WB, Holly - Comment Resolution Meeting
S2.01A.4130	S2.01.A - I70 WB, Holly - Acceptance	0	0	·	15-Apr-19	80			♦ \$2.01;A - I70 WB, Holly - Acceptance
S2.01A.4140	S2.01.A - I70 WB, Holly - Final	5	5	16-Apr-19	22-Apr-19	80	1 1 1 1 1 1		I, S2.01.A-170 WB, Holly - Final
S2.01A.4150	S2.01.A - I70 WB, Holly - RFC Documents to Field	0	0		22-Apr-19	80	1 1 1 1 1 1		♦ S2.01.A - 170 WB, Hally - RFC Dacuments:to Field
S2.03.A - E-17-AFJ	I70 WB over Monaco Street	191	191	23-Jul-18	22-Apr-19	63	1 : : : : :		
S2.03.A - E-17-AF	FJ 170 WB over Monaco Street - Structural Concept Reports / Plans	45	45	23-Jul-18	24-Sep-18	55	<u>, </u>		
S2.03A.1000	S2.03.A - I70 WB, Monaco - Structural Concept Reports / Plans	45	45	23-Jul-18	24-Sep-18	55			S2.03.A - 170 WB; Monaco - Structural Concept Reports / Plans
■ S2.03A.1010	S2.03.A - I70 WB, Monaco - Roadway Alignment / Profile	2	2	23-Jul-18	24-Jul-18	50	1 : : : : : '		I/ S2.03.A - I70 WB, Monaco - Road way Alignment / Profile
S2.03A.1020	S2.03.A - I70 WB, Monaco - Preliminary Geotechnical Report	5	5	23-Jul-18	27-Jul-18	47			I S2.03.A- 170 WB, Monaco - Preliminary Geotechnical Report
							1 : : : : :		
S2.03A.1030	S2.03.A - I70 WB, Monaco - Conceptual Design / Layout	10	10	23-Jul-18	03-Aug-18	37	ı <mark>.</mark>		. 10 S2;03.A;)70 WB, Monaco - Conoeptual Design / Layout
S2.03A.1040	S2.03.A - I70 WB, Monaco - Concept Report	5	5	06-Aug-18	10-Aug-18	37			II \$2.03:A-:170:WB,Monaco - Concept:Report:
S2.03A.1050	S2.03.A - I70 WB, Monaco - Concept Plans	5	5	06-Aug-18	10-Aug-18	37	1 1 1 1 1 1		II \$2.03;A-:170;WB,Monaco Concept;Plans
S2.03A.1060	S2.03.A - I70 WB, Monaco - Prepare Concept Package	2	2	13-Aug-18	14-Aug-18	37	1		II \$2.03,A-170 WB, Monaco Prepare Concept Package
S2.03A.1090	S2.03.A - I70 WB, Monaco - QC / CJV / Interdiscipline	5	5	15-Aug-18	21-Aug-18	37			II; S2.03.A-I70 WB;Monaco - QC/ CJV/ Interdiscipline
S2.03A.1100	S2.03.A - I70 WB, Monaco - Finalize Structural Concept Reports / Plans	3	3	22-Aug-18	24-Aug-18	37			II S2.03.A-170 WB, Monaco - Finalize Structural Concept Reports / Plans
S2.03A.1110	S2.03.A - I70 WB, Monaco - Submit Structural Concept Reports and Plans to CJV	0	0		24-Aug-18	37			♦ S2.03.A- 170 WB, Monaco - Submit Structural Concept Reports and Plans to CuV
■ S2.03A.1120	S2.03.A - I70 WB, Monaco - CJV Do cument Processing	5	5	27-Aug-18	31-Aug-18	55	1		I S2:03:A- 170 WB, Mohaco - CJV Do;ou ment Processing
S2.03A.1130	S2.03.A - I70 WB, Monaco - Submit Structural Concept Reports and Plans to CDOT	0	0		31-Aug-18	55			♦ S2:03.A- J70 WB, Monaco - Submit Structural Concept Reports and Plans to CDOT
S2.03A.1140	S2.03.A - I70 WB, Monaco - CDOT Review - Structural Concept	15	15	04-Sep-18	24-Sep-18	55			□: S2.03.A + I70 WB; Monaco -: CDOT; Review - Structural Concept
S2.03A.1150	S2.03.A - I70 WB, Monaco - Comment Resolution Meeting (Optional)	1	1	24-Sep-18	24-Sep-18	55			I. S2.03.A - I70 WB, Monaco - Comment Resolution Meeting (Optional)
	FJ 170 WB over Monaco Street - Preliminary (30% Level) Plan Package	44	44	23-Jul-18	21-Sep-18	62	4-4-4-4	+	
S2.03A.2000	S2.03.A - I70 WB, Monaco - 30% De sign	44	44	23-Jul-18	21-Sep-18	62	ı <mark>.</mark>		S2.03.A ÷ 170 WB; Monaco: -: 30%; Design
S2.03A.2010	S2.03.A - I70 WB, Monaco - Preliminary 30% Plan Package	17	17	23-Jul-18	14-Aug-18	62	ı <mark>.</mark>		☐ \$2.03,A-:170 WB,Monaco:- Preliminary 30% Plan Package:
S2.03A.2020	S2.03.A - I70 WB, Monaco - QC / CJV / Interdiscipline	5	5	15-Aug-18	21-Aug-18	62	11 1 1 1 1 1		II; S2.03.A - I70 WB; Monaco - QC/; CJV/ Interdiscipline
S2.03A.2050	S2.03.A - I70 WB, Monaco - Finalize	3	3	22-Aug-18	24-Aug-18	62	1		II, S2.03.A-170 WB, Monaco - Finalize
S2.03A.2060	S2.03.A - I70 WB, Monaco - Preliminary (30% Level) Plan Package Submittal	0	0		24-Aug-18	62			♦ S2.03.A÷ 170 WB, Monacq - Preliminary (30% Level) Plan Package Submittal
■ S2.03A.2070	S2.03.A - I70 WB, Monaco - CJV Do cument Processing	5	5	27-Aug-18	31-Aug-18	62	1	11111	I S2:03.A; 170 WB, Monaco - CJV, Dojoument Processing
S2.03A.2080	S2.03.A - I70 WB, Monaco - Submit Preliminary (30% Lev el) Plan Package to CDOT	0	0		31-Aug-18	62			♦ S2:03.A⊱ 170 WB, Monaco - Submit Preliminary (30% Level) Plan Package to CDOT
■ S2.03A.2090	S2.03.A - I70 WB, Monaco - CDOT Review - 30%	14	14	04-Sep-18	21-Sep-18	62	ı <mark>.</mark>		☐: S2.03.A + I70 WB, Monaco - CDOT, Review - 30%
S2.03A.2100	S2.03.A - I70 WB, Monaco - Comment Resolution Meeting (Optional)	1	1	21-Sep-18	21-Sep-18	62			Il S2.03.A - I70 WB, Monaco - Comment Resolutión Meeting (Optional)
S2.03.A - E-17-AF	FJ 170 WB over Monaco Street - Final (100% Level) Plan Package	88	88	12-Oct-18	18-Feb-19	63	<u> </u>		
S2.03A.3000	S2.03.A - I70 WB, Monaco - 100% Design	88	88	12-Oct-18	18-Feb-19	63			S2.03.A - 170 WB ; Monaço - 100% Design
S2.03A.3010	S2.03.A - I70 WB, Monaco - Roadway Geometry Check	3	3	12-Oct-18	16-Oct-18	4			II: S2.03.A-170 WB; Monaco; Roadway Geometry Check:
S2.03A.3020	S2.03.A - I70 WB, Monaco - Final Geotechnical Report	10	10	12-Oct-18	25-Oct-18	17			II. S2.03.A+170 WB, Monaco - Final Geotechnical Report
S2.03A.3030	S2.03.A - I70 WB, Monaco - Superstructure Design	25	25	17-Oct-18	20-Nov-18	4			S2.03.A - I70 WB, Monaco: - Superstructure Design:
S2.03A.3040	S2.03.A - I70 WB, Monaco - Substructure Design	20	20	17-Oct-18	13-Nov-18	9			S2.03.A-170 WB, Monaco:- Substructure Design
S2.03A.3050	S2.03.A - I70 WB, Monaco - Foundation Design	20	20	17-Oct-18	13-Nov-18	9	1 1 1 1 1 1	$\begin{array}{cccccccccccccccccccccccccccccccccccc$	□ \$2.03.A-I70 WB, Monaco-Foundation Design
S2.03A.3060	S2.03.A - I70 WB, Monaco - Drawing Production (CAD D)	20	20	24-Oct-18	20-Nov-18	4			S2.03.A - I70 WB, Monaço - Drawing Production (CADD)
S2.03A.3070	S2.03.A - I70 WB, Monaco - Internal 60% Design Package	0	0		20-Nov-18	4			◆ S2.03.A - I70 WB, Monaco: - Internal 60% Design: Package
S2.03A.3080	S2.03.A-170 WB, Monaco - Independent Design Check	10	10	21-Nov-18	06-Dec-18	1			□ S2.03.A-170 WB, Monaco - Independent Design Check
S2.03A.3090	S2.03.A-170 WB, Monaco - Interpendent Design Check S2.03.A-170 WB, Monaco - Drawing Revisions (CADD)	15	15	26-Nov-18		1			□ S2.03.A - 170 WB, Monado - Drawing Revisions (CADD)
S2.03A.3090 S2.03A.3100	S2.03.A-170 WB, Monaco - Drawing Revisions	15	15	26-Nov-18			d	1-1-1-1-1	S2.03.A-170 WB, Monaco- Design Revisions
S2.03A.3100 S2.03A.3110	S2.03.A-170 WB, Monaco - Design Revisions S2.03.A-170 WB, Monaco - Special Provisions	10	10	03-Dec-18	14-Dec-18	4			S2.03.A-170 WB, Monago: Special Provisions S2.03.A-170 WB, Monago: Special Provisions
		10	10			4			
S2.03A.3120	S2.03.A - I70 WB, Monaco - Comment Resolution Meeting	1		07-Dec-18	07-Dec-18	4			I \$2.03.A 170.WB Monaco - Comment Resolution Meeting
S2.03A.3130	S2.03.A - I70 WB, Monaco - Final Bridge Drainage Memo	3	3	12-Dec-18	14-Dec-18	9			II S2.03.A - I70 WB, Monado: - Final; Bridge; Drainag e Memo
S2.03A.3140	S2.03.A - I70 WB, Monaco - 100% Plan Package	5	5	17-Dec-18	21-Dec-18	4			II S2.03.A - I70 WB, Monaco - 100% Plan Package
S2.03A.3170	S2.03.A - I70 WB, Monaco - QC / CJV / Interdiscipline	5	5	24-Dec-18	31-Dec-18	4	11111	<u> </u>	【 S2;03.A; (70 WB, Monaco ; QC / CJV / Interdiscipline ;
Remaining Level of Effort	Remaining Work	CEN	JTR/	AL 70					© Central 70
Actual Level of Effort	Critical Remaining Work								
Actual Work	◆ Milestone		age 180 of						Front Range
•		TASK	K filter: All A	Activities					Mobility Group



	Activity Name	Orgi Dur	Rem Dur	r Start	Finish	Float 2017	2018 2019 2020 2021 2022 2023 3
S2.03A.3180	S2.03.A - I70 WB, Monaco - Final Design	13	13	02-Jan-19	18-Jan-19	4	3 4
S2.03A.3190	S2.03.A - I70 WB, Monaco - Submit Final (100% Level) Plan Package to CJV	0	0		18-Jan-19	4	S2.03.A - 170 WB, Monaco: - Su bmit Final (100% Level) Plan Pack age to CJV
S2.03A.3200	S2.03.A - I70 WB, Monaco - CJV Do cument Processing	5	5	21-Jan-19	25-Jan-19	4	II: S2.03.A + I70 WB, Monaco - CJV:Do bument: Processing
S2.03A.3210	S2.03.A - I70 WB, Monaco - Submit Final (100% Level) Plan Package to CDOT	0	0		25-Jan-19	4	. ♦ S2.03.A - I70 WB, Monaco - Submit Final (100% Level) Plan Package to CDOT
— 00 00 A 0000	00 00 A 170 WP Marris ODOT Paris 4000/	45	4.5	00 1 40	45 5 1 40	00	
S2.03A.3220	S2.03.A - I70 WB, Monaco - CDOT Review - 100%	15	15	28-Jan-19	15-Feb-19	63	S2.03.A -170 WB, Monado: CDOT Review - 100%
S2.03A.3230	S2.03.A - I70 WB, Monaco - Comment Resolution Meeting (Mandatory)	'	'	18-Feb-19	18-Feb-19	63	I S2.03.A - I70 WB, Monaco - Comment Resolutión Meeting (Mandatory)
S2.03.A - E-17-AFJ 170	WB over Monaco Street - Release for Construction (RFC)	50	50	12-Feb-19	22-Apr-19	63	
S2.03A.4010	S2.03.A - I70 WB, Monaco - Release for Construction (RFC)	50	50	12-Feb-19		63	S2.03.A - 170 WB; Monaco - Release for Construction (RFC)
	, , , , , , , , , , , , , , , , , , , ,						
S2.03A.4000	S2.03.A - 170 WB, Monaco - Design/Drawings Revisions	10	10	12-Feb-19	25-Feb-19	63	
S2.03A.4020	S2.03.A - I70 WB, Monaco - Update Special Provisions	5	5	19-Feb-19	25-Feb-19	63	lt: S2:,03.A + 170 W.B., M.pnaco -: Update Special Provisions
S2.03A.4030	S2.03.A - I70 WB, Monaco - RFC Documents	3	3	26-Feb-19	28-Feb-19	63	I S2:03.A+ I70 WB, Mohaco + RFC Documents
S2.03A.4060	S2.03.A - I70 WB, Monaco - QC / CJV / Interdiscipline	5	5	01-Mar-19	07-Mar-19	63	I S2.03;A-170;WB,Mohaco - QC//CJV/Interdiscipline
S2.03A.4070	S2.03.A- I70 WB, Monaco - Finalize RFC Package	6	6	08-Mar-19	15-Mar-19	63	II \$2.03.A - I70 WB, Monaco - Finalize RFC Pack age
S2.03A.4080	S2.03.A - I70 WB, Monaco - Release for Construction (RFC) Submittal to CJV	0	0		15-Mar-19	63	◆ \$2.03,A - 170, WB, Monaco - Release for Construction (RFC) \$ubmittal to CJV
= CO 00A 4000	CO OO A 170 WP Marross CIV Do average Decreasion			10 May 10	00 May 10		
S2.03A.4090	S2.03.A - I70 WB, Monaco - CJV Do cument Processing S2.03.A - I70 WB, Monaco - Release for Construction (RFC) Submittal to CDOT	5	0	18-Mar-19	22-Mar-19 22-Mar-19	63	I. S2.03.A - I70 WB; Monaco - CJV/Do cument Processing ◆ S2.03.A - I70 WB; Monaco - Release for Construction (RFC) Submittal to CDOT
S2.03A.4100	S2.03.A-1/0 WB, Monaco - Release for Construction (RFC) Submittal to CDOT	0	0		22-Mar-19	63	S2.03.A-170 WB, Monaco; - Helease tor Gonstruction (HFC) Submittal to CDO1
S2.03A.4110	S2.03.A - I70 WB. Monaco - CDOT Review - RFC	15	15	25-Mar-19	12-Apr-19	63	□ \$2.03:A - I70 WB;Monaco; CDOT Review + RFC
S2.03A.4120	S2.03.A - I70 WB, Monaco - Comment Resolution Meeting	1	1	15-Apr-19	15-Apr-19	63	\$2.03;A - 170; WB ; Monaco ; - Comment Resolution; Meeting;
S2.03A.4130	S2.03.A - I70 WB, Monaco - Acceptance	0	0	10745. 10	15-Apr-19	63	S2.03.A - 170 WB, Monaco - Acceptance
S2.03A.4140	S2.03.A - I70 WB, Monaco - Final	5	5	16-Apr-19	22-Apr-19	63	S2.03.A - 170 WB, Monaco - Final
S2.03A.4150	S2.03.A - I70 WB, Monaco - RFC Documents to Field	0	0		22-Apr-19	63	♦ S2.03.A - 170 WB, Monaco - RFC Documents to Field
Area 2 Walls		220	220	19-Dec-17	29-Oct-18	218	
W2.01 - Eastbound I-70 to	Holly off-ramp	156	156	01-Feb-18	11-Sep-18	198	
W2.01 - Eastbound I-70	to Holly off-ramp - Structural Concept Reports / Plans	42	42	01-Feb-18	30-Mar-18	198	
W 2.01.1020	W2.01 - Structural Concept Reports / Plans	42	42	01-Feb-18	30-Mar-18	198	☐ W2.01 - Structural Concept Reports / Plans
W 2.01.1000	W2.01 - Preliminary Geotechnical Report	5	5	01-Feb-18	07-Feb-18	198	1 W2.01 - Preliminary Geotechnical Report
■ W2.01.1030	W2.01 - Roadway Alignment / Profile	2	2	01-Feb-18	02-Feb-18	201	J. W2.01 - Roadway Alignment / Profile
W 2.01.1010	W2.01 - Conceptual Design / Layout	3	3	05-Feb-18	07-Feb-18	198	II W2.01 - Conceptual Design / Layout
W 2.01.1040	W2.01 - Concept Plans	5	5	08-Feb-18	14-Feb-18	198	I W2.01 - Cóncept Plans
W2.01.1050	W2.01 - Concept Report	5	5	08-Feb-18	14-Feb-18	198	I W2.01 - Concept Report
W2.01.1060	W2.01 - Prepare Concept Package	2	2	15-Feb-18	16-Feb-18	198	I W2:01 - Preparé Concept Package
<u></u> ₩2.01.1070	W2.01 - QC / CJV / Interdiscipline	5	5	19-Feb-18	23-Feb-18	198	t W2,01 QC,/;CJV / Interdiscipline
■ W2.01.1100	W2.01 - Finalize Structural Concept Reports / Plans	5	5	26-Feb-18	02-Mar-18	198	I W2.01 - Finalize Structural Concept Reports / Plans
■ W2.01.1110	W2.01 - Submit Structural Concept Reports and Plans to CJV	0	0		02-Mar-18	198	♦ W2.01 - Submit Structural Concept Reports and Plans to CJV
— W0 01 11 10	WO 04 C N/ Decomposit Discossion			05 May 10	00 May 10	100	1.100
W2.01.1140	W2.01 - CJV Document Processing	5	5	05-Mar-18	09-Mar-18	198	1 W2.01 - CJV Dobument Processing
W 2.01.1170	W2.01 - Submit Structural Concept Reports and Plans to CDOT	0	0		09-Mar-18	198	♦ W2.01 - Submit Structural Concept Reports and Plans to CDOT
■ W2.01.1180	W2.01 - CDOT Review	15	15	12-Mar-18	30-Mar-18	198	□ W2.01CDOT Review
W2.01.1100 W2.01.1240	W2.01 - Obo Theview W2.01 - Comment Resolution Meeting (Optional)	1	1	30-Mar-18	30-Mar-18	198	(W2.01 - Comment Resolution Meeting (Optional)
	to Holly off-ramp - Preliminary (30% Level) Plan Package	35	35	12-Feb-18		207	ייין דין אין אין אין אין אין אין אין אין אין א
■ W2.01.1210	W2.01 - 30% Design	35	35	12-Feb-18	30-Mar-18	207	W2.01:-30% Design
W2.01.1220	W2.01 - Preliminary 30% Plan Package	5	5	12-Feb-18	16-Feb-18	207	W2:01 - Preliminary 30% Plan Package
W2.01.1270	W2.01 - QC / CJV / Interdiscipline	5	5	19-Feb-18	23-Feb-18	207	F W2.01 - QC / CJV / Interdiscipline
W2.01.1280	W2.01 - Finalize	5	5	26-Feb-18	02-Mar-18	207	0 W2.01 - Finalize
W2.01.1290	W2.01 - Preliminary (30% Level)Plan Package Submittal	0	0		02-Mar-18	207	♦ W2.01: - Preliminary (30% Level) Plan Package Submittal
■ W2.01.1300	W2.01 - CJV Document Processing	5	5	05-Mar-18	09-Mar-18	207	1 W2.01 + CJV:Document Processing
W2.01.1310	W2.01 - Submit Preliminary (30% Level)Plan Package to CDOT	0	0		09-Mar-18	207	♦ W2.01 - Submit Preliminary (30% Lével)Plan Packagé to CDOT
_							
	W2.01 - CDOT Review - 30%	15	15	12-Mar-18	30-Mar-18	207	□ W2.01 - CDOT Review - 30%
■ W2.01.1320	W2.01 - Comment Resolution Meeting (Optional)	1	1	30-Mar-18	30-Mar-18	207	(W2.01 - Comment Resolution Meeting (Optional)
₩2.01.1320 ₩2.01.1350	VV2.01 Comment resolution weeting (Optional)		00	05-Mar-18	09-Jul-18	198	
W2.01.1350	to Holly off-ramp - Final (100% Level) Plan Package	89	89				
W2.01.1350		89 89	89	05-Mar-18	09-Jul-18	198	: W2.01 - 100%;Design
W2.01.1350 W2.01 - Eastbound I-70	W2.01 - Final Geotechnical Report				09-Jul-18 09-Mar-18	198 208	1 W2.01 - Final Geotechnical Report
W2.01.1350 W2.01 - Eastbound I-70 W2.01.1120	to Holly off-ramp - Final (100% Level) Plan Package W2.01 - 100% Design	89		05-Mar-18	09-Jul-18		

Actual Work ◆ Milestone

Page 181 of 399 TASK filter: All Activities





Activity ID		Activity Name	Orgl Dur	Rem Dur	Start	Finish	Total Float	Total
■ W2	2.01.1190	W2.01 - Internal 60% Design Package	0	0		30-Mar-18	198	
	2.01.1200	W2.01 - Independent Design Check	5	5	02-Apr-18	06-Apr-18	198	
	2.01.1230	W2.01 - Comment Resolution Meeting	1	1	09-Apr-18	09-Apr-18	198	——
	2.01.1330	W2.01 - Drawing Revisions (CADD)	3	3	12-Apr-18	16-Apr-18	198	
	2.01.1340	W2.01 - Design Revisions	3	3	12-Apr-18	16-Apr-18	198	
	2.01.1360	W2.01 - Special Provisions	2	2	13-Apr-18	16-Apr-18	198	—
	2.01.1370	W2.01 - 100% Plan Package	5	5	17-Apr-18	23-Apr-18	198	
₩2	2.01.1380	W2.01 - QC / CJV / Interdiscipline	5	5	24-Apr-18	30-Apr-18	198	198 I W2.01-QC / GJV / Interdiscipline
■ W2	2.01.1410	W2.01 - Final Design	5	5	01-May-18	07-May-18	198	198 I W2.01 → Final Design
□ W2	2.01.1420	W2.01 - Submit Final (100% Level) Plan Package to CJV	0	0		07-May-18	198	198 ♦ W2.01 - Şubmit Final (100% Level) Plan Package to CJV
■ W2	2.01.1430	W2.01 - CJV Document Processing	5	5	08-May-18	14-May-18	198	198 II W2.01 - CJV Dacument Processing
□ W2	2.01.1440	W2.01 - Submit Final (100% Level) Plan Package to CDOT	0	0		15-Jun-18	198	198
■ W2	2.01.1450	W2.01 - CDOT Review - 100%	14	14	18-Jun-18	06-Jul-18	198	198
■ W2	2.01.1480	W2.01 - Comment Resolution Meeting (Mandatory)	1	1	09-Jul-18	09-Jul-18	198	198 I W2.01 - Comment Resolution Meeting (Mandatory)
W2.01	I - Eastbound I-70 to	o Holly off-ramp - Release for Construction (RFC)	50	50	02-Jul-18	11-Sep-18	198	198
₩ 2	2.01.1460	W2.01 - Release for Construction (RFC)	50	50	02-Jul-18	11-Sep-18	198	198 W2.01 - Release for, Construction (RFC)
■ W2	2.01.1470	W2.01 - Design/Drawings Revisions	10	10	02-Jul-18	16-Jul-18	198	198 D W2.01 - Design/Drawings Revisions
■ W2	2.01.1490	W2.01 - Update Special Provisions	5	5	10-Jul-18	16-Jul-18	198	198 II W2.01 - Update Special Provisions
_ W2	2.01.1500	W2.01 - RFC Documents	3	3	17-Jul-18	19-Jul-18	198	198 II W2;01 - RF¢ Do¢uments II W2;01 - RF¢ Do¢uments
_ W2	2.01.1510	W2.01 - QC / CJV / Interdiscipline	5	5	20-Jul-18	26-Jul-18	198	
W2	2.01.1540	W2.01 - Finalize RFC Package	5	5	27-Jul-18	02-Aug-18	198	198 0 W2.01: Finalize RFC Package
□ W2	2.01.1550	W2.01 - Release for Construction (RFC) Submittal to CJV	0	0		02-Aug-18	198	198
W2	2.01.1560	W2.01 - CJV Document Processing	6	6	03-Aug-18	10-Aug-18	198	198 II W2.01 - CJV Document Processing
■ W2	2.01.1570	W2.01 - Release for Construction (RFC) Submittal to CDOT	0	0		10-Aug-18	198	198
W2	2.01.1580	W2.01 - CDOT Review - RFC	15	15	13-Aug-18	31-Aug-18	198	198 📗 W2-01: -GDOT Review - RFC
□ W2	2.01.1590	W2.01 - Comment Resolution Meeting	1	1	04-Sep-18	04-Sep-18	198	
□ W2	2.01.1600	W2.01 - Acceptance	0	0		04-Sep-18	198	198
□ W2	2.01.1610	W2.01 - Final	5	5	05-Sep-18	11-Sep-18	198	198 1 W2.01 - Final
■ W2	2.01.1620	W2.01 - RFC Documents to Field	0	0		11-Sep-18	198	198
<u>-</u> W2.02 - E	Eastbound I-70 to H	lolly Bridge	156	156	01-Feb-18	11-Sep-18	252	<mark>252</mark>
		o Holly Bridge - Structural Concept Reports / Plans	42	42		30-Mar-18	252	
	2.02.1020	W2.02 - Structural Concept Reports / Plans	42	42	01-Feb-18	30-Mar-18	252	
	2.02.1000	W2.02 - Preliminary Geotechnical Report	5	5	01-Feb-18	07-Feb-18	237	
	2.02.1010	W2.02 - Conceptual Design / Layout	3	3	05-Feb-18	07-Feb-18	237	
	2.02.1030	W2.02 - Roadway Alignment / Profile	2	2	05-Feb-18	06-Feb-18	245	
	2.02.1040	W2.02 - Concept Plans	5	5	08-Feb-18	14-Feb-18	237	
	2.02.1050	W2.02 - Concept Report	5	5	08-Feb-18	14-Feb-18	237	——
	2.02.1060	W2.02 - Prepare Concept Package	2	2	15-Feb-18	16-Feb-18	237	
	2.02.1070	W2.02 - QC / CJV / Interdiscipline	5	5	19-Feb-18	23-Feb-18	252	
	2.02.1100	W2.02 - Finalize Structural Concept Reports / Plans	5	5	26-Feb-18	02-Mar-18	252	
■ W2	2.02.1110	W2.02 - Submit Structural Concept Reports and Plans to CJV	0	0		02-Mar-18	252	252 ♦ W2.02 - Submit Structural Concept Reports and Plans to CJV
■ W2	2.02.1140	W2.02 - CJV Document Processing	5	5	05-Mar-18	09-Mar-18	252	252 1 W2.02 - CJV:Document Processing
	2.02.1170	W2.02 - Submit Structural Concept Reports and Plans to CDOT	0	0	00 Mai 10	09-Mar-18	252	
VV2	1.02.1170	W 2.02 - Gubriili Giractural Goncept rieports and rilans to GDO r				03-Wai-10	252	
■ W2	2.02.1180	W2.02 - CDOT Review	15	15	12-Mar-18	30-Mar-18	252	252
	2.02.1240	W2.02 - Comment Resolution Meeting (Optional)	1	1	30-Mar-18	30-Mar-18	252	
		o Holly Bridge - Preliminary (30% Level) Plan Package	35	35		30-Mar-18	261	
	2.02.1210	W2.02 - 30% Design	35	35	12-Feb-18	30-Mar-18	261	261 W2.02-30% Design
□ W2	2.02.1220	W2.02 - Preliminary 30% Plan Package	5	5	12-Feb-18	16-Feb-18	237	
■ W2	2.02.1270	W2.02 - QC / CJV / Interdiscipline	5	5	19-Feb-18	23-Feb-18	237	237 It W2.02: -QC: /CJV / Interdiscipline
■ W2	2.02.1280	W2.02 - Finalize	5	5	26-Feb-18	02-Mar-18	237	237 I W2.02 - Finalize
■ W2	2.02.1290	W2.02 - Preliminary (30% Level)Plan Package Submittal	0	0		02-Mar-18	237	237 ♦ W2.02 - Préliminary (30% Levél)Pfan Package Submittal
■ W2	2.02.1300	W2.02 - CJV Document Processing	5	5	05-Mar-18	09-Mar-18	237	
	2.02.1310	W2.02 - Submit Preliminary (30% Level) Plan Package to CDOT	0	0		09-Mar-18	237	237
_ W2	2.02.1320	W2.02 - CDOT Review - 30%	15	15	12-Mar-18	30-Mar-18	261	261 🛮 🖟 W 2.02 - CDOT Review - 30%
	2.02.1350	W2.02 - Comment Resolution Meeting (Optional)	1	1	30-Mar-18		261	
		o Holly Bridge - Final (100% Level) Plan Package	89	89	05-Mar-18		252	
	2.02.1120	W2.02 - 100% Design	89	89	05-Mar-18	09-Jul-18	252	
	2.02.1150	W2.02 - Final Geotechnical Report	5	5	05-Mar-18	09-Mar-18	262	
W2	2.02.1160	W2.02 - Roadway Geometry Check	3	3	05-Mar-18	07-Mar-18	262	262 J. W2.02 - Roadway;Gepmetry;Check:
Remaining Level of E	-ffort R	Remaining Work						
_			CEN	NTRA	AL 70			Central 70
Actual Level of Effort		Critical Remaining Work		age 182 c				Front Range
Actual Work	◆	filestone		filter: All				Mobility Group
			17.01					Mobility Group

Activity ID		Activity Name	Orgl Dur	Rem Dur	Start	Finish	Total Float	2017	7 2018 2019 2020 2021 2022 2023 2024
							Float	2017 1.11.11	7 2018 2019 2020 2021 2022 2023 2024 [3] [4] [
	W2.02.1130	W2.02 - Prepare 100% Design	10	10	19-Mar-18	30-Mar-18	252		[] W2.02:-Prepare:100% Design:
	W2.02.1190	W2.02 - Internal 60% Design Package	0	0	13 10141 10	30-Mar-18	252	1 1 1	♦ W2.02:-Internal 60% Design Package:
		0 0	-		00 1 10				·
	W2.02.1200	W2.02 - Independent Design Check	5	5	02-Apr-18	06-Apr-18	252	111	I W2.02 - Independent Design Check
	W2.02.1230	W2.02 - Comment Resolution Meeting	1	1	09-Apr-18	09-Apr-18	252	111	1 W2.02 - Comment Resolution Meeting
	W2.02.1330	W2.02 - Drawing Revisions (CADD)	3	3	12-Apr-18	16-Apr-18	252		I. W2;02 - Đṛawing Revisions (CADD)
	W 2.02.1340	W2.02 - Design Revisions	3	3	12-Apr-18	16-Apr-18	252		;I. W2;02 - Design Revisions
	W 2.02.1360	W2.02 - Special Provisions	2	2	13-Apr-18	16-Apr-18	252		I W2:02 - Special Provisions
	■ W2.02.1370	W2.02 - 100% Plan Package	5	5	17-Apr-18	23-Apr-18	252	1 1 1	II. W2.02:-100% Plan Package
	W2.02.1380	W2.02 - QC / CJV / Interdiscipline	5	5	24-Apr-18	30-Apr-18	252		I W2.02 - QC / CJV / Interdiscipline
	W2.02.1410	W2.02 - Final Design	5	5	01-May-18	07-May-18	252		II W2.02 - Final Design
	W2.02.1410	W2.02 - Submit Final (100% Level) Plan Package to CJV	0	0	OT Way 10	07-May-18	252	1 1 1	₩2.02 - Submit Final (100% Level) Plan Package to CJV
		, ,		-	00 May 10	-		111	
	W2.02.1430	W2.02 - CJV Document Processing	5	5	08-May-18	14-May-18	252		II W2.02 + CJV. Document Processing
	W2.02.1440	W2.02 - Submit Final (100% Level) Plan Package to CDOT	0	0		15-Jun-18	252		
	W2.02.1450	W2.02 - CDOT Review - 100%	14	14	18-Jun-18	06-Jul-18	252		□ W2.02 - CDOT Réview- 100%
	W 2.02.1480	W2.02 - Comment Resolution Meeting (Mandatory)	1	1	09-Jul-18	09-Jul-18	252	111	I W2.02 - Çomment Resolution Meeting (Mandatory)
	W2.02 - Eastbound I-70	to Holly Bridge - Release for Construction (RFC)	50	50	02-Jul-18	11-Sep-18	252		
	W 2.02.1460	W2.02 - Release for Construction (RFC)	50	50	02-Jul-18	11-Sep-18	252		W2.02 - Release for Construction (RFC)
	W 2.02.1470	W2.02 - Design/Drawings Revisions	10	10	02-Jul-18	16-Jul-18	252	1 1 1	II W2.02 - Design/Drawings Revisions
	W2.02.1490	W2.02 - Update Special Provisions	5	5	10-Jul-18	16-Jul-18	252		II W2.02 - Update Special Provisions
	W2.02.1500	W2.02 - RFC Documents	3	3	17-Jul-18	19-Jul-18	252		I W2:02 - RFC Documents
				5					
	W2.02.1510	W2.02 - QC / CJV / Interdiscipline	5	-	20-Jul-18	26-Jul-18	252	111	II W2.02;- QC /CJV / Interdiscipline
	W2.02.1540	W2.02 - Finalize RFC Package	5	5	27-Jul-18	02-Aug-18	252		■ W2.02 - Finalize RFC Package
	W 2.02.1550	W2.02 - Release for Construction (RFC) Submittal to CJV	0	0		02-Aug-18	252		♦ W2.02 - Release for Construction (RFC) Submittal to CJV
	W 2.02.1560	W2.02 - CJV Document Processing	6	6	03-Aug-18	10-Aug-18	252	1 1 1	1 W2.02 - ÇJV Document Processing
	W 2.02.1570	W2.02 - Release for Construction (RFC) Submittal to CDOT	0	0		10-Aug-18	252		◆ W2.02 - Release for Construction (RFC) Submittal to CDOT
	W2.02.1580	W2.02 - CDOT Review - RFC	15	15	13-Aug-18	31-Aug-18	252		☐ W2.02 - CDOT Review - RFC
	W2.02.1590	W2.02 - Comment Resolution Meeting	1	1	04-Sep-18	04-Sep-18	252	1 1 1	1 W2.02 - Comment Resolution Meeting
	W2.02.1600		0	0	04-0ер-10				·
		W2.02 - Acceptance			05.0 40	04-Sep-18	252		◆ W2.02 - Acceptance
	W2.02.1610	W2.02 - Final	5	5	05-Sep-18	11-Sep-18	252	1 1 1	1 W2.02 - Final
	W 2.02.1620	W2.02 - RFC Documents to Field	0	0		11-Sep-18	252		♦ W2.02 - RFC Documents to Field:
	W2.03 - Westbound I-70 fi	rom Holly on-ramp	156	156	01-Feb-18	11-Sep-18	198		
	W2.03 - Westbound I-7	0 from Holly on-ramp - Structural Concept Reports / Plans	42	42	01-Feb-18	30-Mar-18	198		
	W 2.03.1020	W2.03 - Structural Concept Reports / Plans	42	42	01-Feb-18	30-Mar-18	198	1111	
	W2.03.1000	W2.03 - Preliminary Geotechnical Report	5	5	01-Feb-18	07-Feb-18	198	1 1 1	N W2.03 - Preliminary Geotechnical Report
	W2.03.1030	W2.03 - Roadway Alignment / Profile	2	2	01-Feb-18	02-Feb-18	201	1 1 1	J W2.03 - Roadway Alignment / Profile
			3		05-Feb-18	07-Feb-18	198	1 1 1	
	W2.03.1010	W2.03 - Conceptual Design / Layout		3					I W2.03 - Conceptual Design / Layout
	W2.03.1040	W2.03 - Concept Plans	5	5	08-Feb-18	14-Feb-18	198		II. W2.03 - Concept Plans
	W2.03.1050	W2.03 - Concept Report	5	5	08-Feb-18	14-Feb-18	198		II. W2.03 - Concept Report
	W 2.03.1060	W2.03 - Prepare Concept Package	2	2	15-Feb-18	16-Feb-18	198		I W2;08 - Preparé Concept Package
	W 2.03.1070	W2.03 - QC / CJV / Interdiscipline	5	5	19-Feb-18	23-Feb-18	198		II W2.03;-QC / CJV / Interdiscipline
	■ W2.03.1100	W2.03 - Finalize Structural Concept Reports / Plans	5	5	26-Feb-18	02-Mar-18	198	1 1 1	II ;W2.03 - Finialize Structural Concept Reports / Plans
	W2.03.1110	W2.03 - Submit Structural Concept Reports and Plans to CJV	0	0		02-Mar-18	198		♦:W2.03 -: Submit Structural Concept Reports and Plans to CJV
	- 11219011119	WE so a commercial consopting of the control of the				02			
	W 2.03.1140	W2.03 - CJV Document Processing	5	5	05-Mar-18	09-Mar-18	198	1-1-1-1	1 W2.03 + CJV Document Processing
		W2.03 - Submit Structural Concept Reports and Plans to CDOT	0	0	03-IVIAI-10	09-Mar-18	198		• W2.03 - Submit Structural Concept Reports and Plans to CDOT
	W 2.03.1170	W2.03 - Submit Structural Concept Reports and Plans to CDOT	U	U		09-Mar-16	196		▼ W2.03 - Submit Suddural Concept Reports and Frans to CDOT
	- MO 00 1100	WO OO COOT Deview	45	15	10 May 10	00 May 10	100		F WG 60 CDOT B-Like.
	W2.03.1180	W2.03 - CDOT Review	15	15	12-Mar-18	30-Mar-18	198	111	□ W2.03:-CDOT:Review
	W2.03.1240	W2.03 - Comment Resolution Meeting (Optional)	1	1	30-Mar-18	30-Mar-18	198	1 1 1	(ˈW2.03Comment Resolution Meeting (Optional)
		0 from Holly on-ramp - Preliminary (30% Level) Plan Package	35	35		30-Mar-18	207		
	W 2.03.1210	W2.03 - 30% Design	35	35	12-Feb-18	30-Mar-18	207	111	
	W2.03.1220	W2.03 - Preliminary 30% Plan Package	5	5	12-Feb-18	16-Feb-18	207		I. W2:03 - Preliminary 30% Plan Package
	■ W2.03.1270	W2.03 - QC / CJV / Interdiscipline	5	5	19-Feb-18	23-Feb-18	207		W2.03'- QC / CJV / Interdiscipline
	W2.03.1280	W2.03 - Finalize	5	5	26-Feb-18	02-Mar-18	207		🗓 W2.03 - Finalize
	W2.03.1290	W2.03 - Preliminary (30% Level)Plan Package Submittal	0	0		02-Mar-18	207		
			-		05 Mar. 10				
	W2.03.1300	W2.03 - CJV Document Processing	5	5	05-Mar-18	09-Mar-18	207		I W2.03 - CJV Dopument Processing
	W 2.03.1310	W2.03 - Submit Preliminary (30% Level) Plan Package to CDOT	0	0		09-Mar-18	207		♦: W2.03 - Submit Preliminary (30% Level) Plan Package to CDOT
								1 1 1	
	W2.03.1320	W2.03 - CDOT Review - 30%	15	15	12-Mar-18	30-Mar-18	207		ID: W2.03;-:CDOT; Review - 30%
	W 2.03.1350	W2.03 - Comment Resolution Meeting (Optional)	1	11	30-Mar-18	30-Mar-18	207		W2.03:-Comment:Resolution Meeting (Optional)
	W2.03 - Westbound I-7	0 from Holly on-ramp - Final (100% Level) Plan Package	89	89	05-Mar-18	09-Jul-18	198		
	■ W2.03.1120	W2.03 - 100% Design	89	89	05-Mar-18	09-Jul-18	198		W2.03 - 100% Design
	W2.03.1150	W2.03 - Final Geotechnical Report	5	5	05-Mar-18	09-Mar-18	208	1 1 1	1 W2.03 - Final Geotechnical Report
					35a. 15	33ai 10		4	The state of the s
Remain	ning Level of Effort	Remaining Work	^		A 1				COOT 1
	•		CEI	VIR/	AL 70				Central 70
Actual L	Level of Effort	Critical Remaining Work							Front Range
Actual V	Work ◆ ◆	Milestone		age 183 o					
			TASK	K filter: All	ACTIVITIES				Mobility Group

Activity ID		Activity Name	Orgl Dur	Rem Dur	Start	Finish	Total Float	2017	2018 2019 2020 2021 2022 2023 2024
	W2.03.1160	W2.03 - Roadway Geometry Check	3	3	05-Mar-18	07-Mar-18	208	144 13	1: W2.03 - Roadway:Geometry:Check;
	W2.03.1130	W2.03 - Prepare 100% Design	10	10	19-Mar-18	30-Mar-18	198		I W2.03;-Prepare 100% Design
	W2.03.1190	W2.03 - Internal 60% Design Package	0	0		30-Mar-18	198		♦ W2.03:-Internal 60% Design Package
	W2.03.1200	W2.03 - Independent Design Check	5	5	02-Apr-18	06-Apr-18	198		I W2.03 - Independent Design Check
	W2.03.1230	W2.03 - Comment Resolution Meeting	1	1	09-Apr-18	09-Apr-18	198		I W2.03 - Comment Resolution Meeting
	W2.03.1330	W2.03 - Drawing Revisions (CADD)	3	3	12-Apr-18	16-Apr-18	198	1 1 1 1	II. W2;03 : Drawing Revisions (CADD)
	W 2.03.1340	W2.03 - Design Revisions	3	3	12-Apr-18	16-Apr-18	198	1 1 1 1	W2:03 - Design Revisions
	W 2.03.1360	W2.03 - Special Provisions	2	2	13-Apr-18	16-Apr-18	198		W2:03 - Special Provisions
	W 2.03.1370	W2.03 - 100% Plan Package	5	5	17-Apr-18	23-Apr-18	198		II W2.03-100% Plan Package
	W 2.03.1380	W2.03 - QC / CJV / Interdiscipline	5	5	24-Apr-18	30-Apr-18	198		1 ;W/2.03 ;∹QC /;CJV / (nterdisciplinė
	W 2.03.1410	W2.03 - Final Design	5	5	01-May-18	07-May-18	198		II :W2.03 - Final Design
	W2.03.1420	W2.03 - Submit Final (100% Level) Plan Package to CJV	0	0		07-May-18	198		
	W2.03.1430	W2.03 - CJV Document Processing	5	5	08-May-18	14-May-18	198		II: W2.03 + CJV Ddcument Processing
	W2.03.1440	W2.03 - Submit Final (100% Level) Plan Package to CDOT	0	0		15-Jun-18	198		♦ W2:03 - \$ubmit Final (100% Level) Plan Package to CDOT
	W2.03.1450	W2.03 - CDOT Review - 100%	14	14	18-Jun-18	06-Jul-18	198		□ :W2.03 -:CDOT:Review: :100%
	W2.03.1480	W2.03 - Comment Resolution Meeting (Mandatory)	1	1	09-Jul-18	09-Jul-18	198		::::::::::::::::::::::::::::::::::::::
		I-70 from Holly on-ramp - Release for Construction (RFC)	50	50	02-Jul-18		198		
	W2.03.1460	W2.03 - Release for Construction (RFC)	50	50	02-Jul-18	11-Sep-18	198		W2.03 - Reléase for Construction (RFC)
	W2.03.1470	W2.03 - Design/Drawings Revisions	10	10	02-Jul-18	16-Jul-18	198		□ W2.03 + Design/Drawings Revisions
	W2.03.1490	W2.03 - Update Special Provisions	5	5	10-Jul-18	16-Jul-18	198		II. W2.03 - Update Special Provisions
	W2.03.1500	W2.03 - RFC Documents	3	3	17-Jul-18	19-Jul-18	198		I W2:03 - RFC Documents
	W2.03.1510	W2.03 - QC / CJV / Interdiscipline W2.03 - Finalize RFC Package	5	5	20-Jul-18	26-Jul-18	198		W2.03:-QC /CJV / Interdiscipline
	W2.03.1540 W2.03.1550	W2.03 - Finalize RFC Fackage W2.03 - Release for Construction (RFC) Submittal to CJV	5	5 0	27-Jul-18	02-Aug-18	198 198		W2.03 - Finalize RFC Package W2.03 - Release for Construction (RFC) Submittal to CJV
	W2.03.1560	W2.03 - CJV Document Processing	6	6	03-Aug-18	02-Aug-18 10-Aug-18	198		■ W2.03 - CJV Document Processing
	W2.03.1570	W2.03 - Release for Construction (RFC) Submittal to CDOT	0	0	03-Aug-16	10-Aug-18	198		
	W2.03.1580	W2.03 - CDOT Review - RFC	15	15	13-Aug-18	31-Aug-18	198	1 1 1 1	■ W2.03 - CDOT Review - RFC ■ W2.03 - CDOT Review - RFC
	W2.03.1590	W2.03 - Comment Resolution Meeting	1	1	04-Sep-18	04-Sep-18	198		1 W2.03 - Comment Resolution Meeting
	W2.03.1600	W2.03 - Acceptance	0	0	04 OCP 10	04-Sep-18	198		◆ W2.03 - Acceptance
	W2.03.1610	W2.03 - Final	5	5	05-Sep-18	11-Sep-18	198		1 W2.03 - Final
	W2.03.1620	W2.03 - RFC Documents to Field	0	0	00 000 .0	11-Sep-18	198		♦ W2.03 + RFC Documents to Field
	W2.04 - Westbound I-70		156	156	01-Feb-18	11-Sep-18	198		
		I-70 West of Holly Bridge - Structural Concept Reports / Plans	42	42		30-Mar-18	198		
	W2.04.1020	W2.04 - Structural Concept Reports / Plans	42	42	01-Feb-18	30-Mar-18	198		W2.04 - Structural Concept Reports / Plans
	W2.04.1000	W2.04 - Preliminary Geotechnical Report	5	5	01-Feb-18	07-Feb-18	198		I W2.04 - Preliminary Geotechnical Report
	W 2.04.1010	W2.04 - Conceptual Design / Layout	3	3	05-Feb-18	07-Feb-18	198	1 1 1 1	:::: : W2.04 - Conceptual Design /: Layout
	W 2.04.1030	W2.04 - Roadway Alignment / Profile	2	2	05-Feb-18	06-Feb-18	206		: W2.04 - Rdadway Alignment / Profile
	W 2.04.1040	W2.04 - Concept Plans	5	5	08-Feb-18	14-Feb-18	198		II W2:04 - Concept Plans
	W 2.04.1050	W2.04 - Concept Report	5	5	08-Feb-18	14-Feb-18	198		11 W2.04 - Concept Report
	W 2.04.1060	W2.04 - Prepare Concept Package	2	2	15-Feb-18	16-Feb-18	198		II; W2;04 - Prepare Concept Package;
	W 2.04.1070	W2.04 - QC / CJV / Interdiscipline	5	5	19-Feb-18	23-Feb-18	198		It :W2.04;- QC;/:CJV / Interdiscipline
	W 2.04.1100	W2.04 - Finalize Structural Concept Reports / Plans	5	5	26-Feb-18	02-Mar-18	198		II : W2.04 -: Finalize Structural Concept Reports / Plans
	W 2.04.1110	W2.04 - Submit Structural Concept Reports and Plans to CJV	0	0		02-Mar-18	198		♦ W2.04 - Submit Structural Concept Reports and Plans to CJV
			_						
	W2.04.1140	W2.04 - CJV Document Processing	5	5	05-Mar-18	09-Mar-18	198		1 W2.04 - CJV Document Processing
	■ W2.04.1170	W2.04 - Submit Structural Concept Reports and Plans to CDOT	0	0		09-Mar-18	198		♦ W2.04 - Şubmit Structural Concept Reports and Plans to CDOT
	W2.04.1180	W2.04 - CDOT Review	15	15	12-Mar-18	30-Mar-18	198	1 1 1 1	□ W2.04:-CDOT Review
	W2.04.1180 W2.04.1240	W2.04 - Comment Resolution Meeting (Optional)	1	10	30-Mar-18		198		(W2.04 - Comment Resolution Meeting (Optional)
		I-70 West of Holly Bridge - Preliminary (30% Level) Plan Package	35	35		30-Mar-18	209		(W2.94 - Contribution (widefully) (Optional)
	W2.04 - Westbound 1	W2.04 - 30% Design	35	35	12-Feb-18	30-Mar-18	209		W2.04;-30% Design;
	W2.04.1210	W2.04 - 90% Besign W2.04 - Preliminary 30% Plan Package	5	5	12-Feb-18	16-Feb-18	209		II. W2:04:- Preliminary 30% Plan Package
	W2.04.1270	W2.04 - QC / CJV / Interdiscipline	5	5	19-Feb-18	23-Feb-18	209		■ W2.04 - QC / CJV / Interdiscipline
	W2.04.1270	W2.04 - GO / OUV / Interdiscipline	5	5	26-Feb-18	02-Mar-18	209		■ W2.04 - Finalize
	W2.04.1290	W2.04 - Preliminary (30% Level)Plan Package Submittal	0	0	20 1 00 10	02-Mar-18	209		♦ W2.04 - Preliminary (30% Level)Plan Package Submittal
	W2.04.1300	W2.04 - CJV Document Processing	5	5	05-Mar-18	09-Mar-18	209		1 W2.04 - CJV: Document Processing:
	W2.04.1310	W2.04 - Submit Preliminary (30% Level)Plan Package to CDOT	0	0	JUNION TO	09-Mar-18	209		₩2.04 - Submit Preliminary (30% Level)Plan Package to CDOT
						11 10			
	■ W2.04.1320	W2.04 - CDOT Review - 30%	15	15	12-Mar-18	30-Mar-18	209		■ W2.04:-CDOT/Review - 30%
	W2.04.1350	W2.04 - Comment Resolution Meeting (Optional)	1	1	30-Mar-18		209		W2.04 - Comment Resolution Meeting (Optional)
		I-70 West of Holly Bridge - Final (100% Level) Plan Package	89	89	05-Mar-18		198		
	W 2.04.1120	W2.04 - 100% Design	89	89	05-Mar-18	09-Jul-18	198		W2.04 - 100% Design
	maining Laurel of Effect	Demoirie Warl	·						
	maining Level of Effort	Remaining Work	CEN	JTR	AL 70				Ĉ Central 70
Actu	ual Level of Effort	Critical Remaining Work							
Actu	ual Work $lack$	◆ Milestone		age 184 (Front Range
			IASK	. mter. All	Activities				Mobility Group

	Activity Name	Orgl Dur	Rem Dui	Start	Finish	Total Float 20	17 2018 2019 2020 2021 2022 2023
W 2.04.1150	W2.04 - Final Geotechnical Report	5	5	05-Mar-18	09-Mar-18	208	1: W2.04 - Final Geotechnicat Report:
W 2.04.1160	W2.04 - Roadway Geometry Check	3	3	05-Mar-18	07-Mar-18	208	1:W2.04 -: Roadway:Gebmetry:Check
W2.04.1130	W2.04 - Prepare 100% Design	10	10	19-Mar-18	30-Mar-18	198	ß :W2.04: Prepare:100% Design
W2.04.1190	W2.04 - Internal 60% Design Package	0	0		30-Mar-18	198	♦ W2.04:-Internal 60% Design Package
W2.04.1200	W2.04 - Independent Design Check	5	5	02-Apr-18	06-Apr-18	198	I W2.04 - Independent Design Check
W2.04.1230	W2.04 - Comment Resolution Meeting	1	1	09-Apr-18	09-Apr-18	198	W2.04 - Camment Resolution Meeting
W2.04.1330	W2.04 - Drawing Revisions (CADD)	3	3	12-Apr-18	16-Apr-18	198	II. W2:04 - Drawing Revisions (CADD)
W2.04.1340	W2.04 - Design Revisions	3	3	12-Apr-18	16-Apr-18	198	II W2:04 - Design Revisions
W2.04.1360	W2.04 - Special Provisions	2	2	· · ·		198	I W2:04 - Special Provisions
	·			13-Apr-18	16-Apr-18		
W2.04.1370	W2.04 - 100% Plan Package	5	5	17-Apr-18	23-Apr-18	198	II W2.04- 100% Plan Package
W2.04.1380	W2.04 - QC / CJV / Interdiscipline	5	5	24-Apr-18	30-Apr-18	198	I W2.04,∹QC / CJV / Interdiscipline
W2.04.1410	W2.04 - Final Design	5	5	01-May-18	07-May-18	198	U:W2.04 - Final Design
W 2.04.1420	W2.04 - Submit Final (100% Level) Plan Package to CJV	0	0		07-May-18	198	♦ W2.04 - Submit Final (100% Léviel) Plan Package to CJV.
W 2.04.1430	W2.04 - CJV Document Processing	5	5	08-May-18	14-May-18	198	II W2.04 - CJV Document Processing
W 2.04.1440	W2.04 - Submit Final (100% Level) Plan Package to CDOT	0	0		15-Jun-18	198	♥ W2;04 - Submit Final:(100% Level):Plan:Package to CDOT
W 2.04.1450	W2.04 - CDOT Review - 100%	14	14	18-Jun-18	06-Jul-18	198	□ W2.04 - CDOT Réview: 100%
W 2.04.1480	W2.04 - Comment Resolution Meeting (Mandatory)	1	1	09-Jul-18	09-Jul-18	198	I W2.04 - Comment Resolution Meeting (Mandatory)
W2.04 - Westbound I-	70 West of Holly Bridge - Release for Construction (RFC)	50	50	02-Jul-18	11-Sep-18	198	· · · · · · · · · · · · · · · · · · ·
W2.04.1460	W2.04 - Release for Construction (RFC)	50	50	02-Jul-18	11-Sep-18	198	W2.04 - Réléase for Construction (RFC)
W2.04.1470	W2.04 - Design/Drawings Revisions	10	10	02-Jul-18	16-Jul-18	198	□ W2.04 - Design/Drawings Revisions
W2.04.1470 W2.04.1490	W2.04 - Design/Drawings nevisions W2.04 - Update Special Provisions	5	5	10-Jul-18	16-Jul-18	198	W2.04 - Design/Drawings Nevisions W2.04 - Update Special Provisions
	·		-				
W2.04.1500	W2.04 - RFC Documents	3	3	17-Jul-18	19-Jul-18	198	I W2:04 - RFC Documents
W2.04.1510	W2.04 - QC / CJV / Interdiscipline	5	5	20-Jul-18	26-Jul-18	198	
W2.04.1540	W2.04 - Finalize RFC Package	5	5	27-Jul-18	02-Aug-18	198	↑ W2.04 - Finalize RFC Padkage
W 2.04.1550	W2.04 - Release for Construction (RFC) Submittal to CJV	0	0		02-Aug-18	198	♦ W2.04 - Release for Construction (RFC) Submittal to C↓V
W 2.04.1560	W2.04 - CJV Document Processing	6	6	03-Aug-18	10-Aug-18	198	10 W2.04 ; CJV;Document Processing
W 2.04.1570	W2.04 - Release for Construction (RFC) Submittal to CDOT	0	0		10-Aug-18	198	₩2.04 - Release for Construction (RFC) Submittal to CDOT
W2.04.1580	W2.04 - CDOT Review - RFC	15	15	13-Aug-18	31-Aug-18	198	□ W2.04 - CDOT Review - RFC
W2.04.1590	W2.04 - Comment Resolution Meeting	1	1	04-Sep-18	04-Sep-18	198	l W2.04 - Comment Resolution Meeting
W2.04.1600	W2.04 - Acceptance	0	0		04-Sep-18	198	♦ W2.04 - Acceptance
W2.04.1610	W2.04 - Final	5	5	05-Sep-18	11-Sep-18	198	1 W2.04 - Final
	W2.04 - RFC Documents to Field		-	03-0ep-10	· ·		
					11 Con 10	100	
W2.04.1620		0	0	10.5 17	11-Sep-18	198	♦ W2.04 ÷ RFC Documents to Field
W2.05- Eastbound I-70 f	rom Holly Bridge	153	153	19-Dec-17	25-Jul-18	231	♥ W2.04 ÷ RFC Documents to Field:
W2.05- Eastbound I-70 f W2.05- Eastbound I-7	rom Holly Bridge 70 from Holly Bridge - Structural Concept Reports / Plans	153 42	153 42	19-Dec-17	25-Jul-18 16-Feb-18	231 222	
W2.05- Eastbound I-70 f W2.05- Eastbound I-7 W2.05. 1020	rom Holly Bridge 70 from Holly Bridge - Structural Concept Reports / Plans W2.05 - Structural Concept Reports / Plans	153 42 42	153 42 42	19-Dec-17 19-Dec-17	25-Jul-18 16-Feb-18 16-Feb-18	231 222 222	: W2;05 - Structural Concept Reports / Plans
W2.05- Eastbound I-70 f W2.05- Eastbound I-7 W2.05.1020 W2.05.1000	To from Holly Bridge TO from Holly Bridge - Structural Concept Reports / Plans W2.05 - Structural Concept Reports / Plans W2.05 - Preliminary Geotechnical Report	153 42 42 42 5	153 42 42 5	19-Dec-17 19-Dec-17 19-Dec-17	25-Jul-18 16-Feb-18 16-Feb-18 26-Dec-17	231 222 222 222	W2;05 - Structural Concept Reports / Plans II: W2:05 - Preliminary Geotechnical Report
W2.05- Eastbound I-70 f W2.05- Eastbound I-7 W2.05.1020 W2.05.1000 W2.05.1010	W2.05 - Conceptual Design / Layout	153 42 42 5 3	153 42 42 5 3	19-Dec-17 19-Dec-17 19-Dec-17 21-Dec-17	25-Jul-18 16-Feb-18 16-Feb-18 26-Dec-17 26-Dec-17	231 222 222 222 222 222	I—I: W2;05 - Structural Concept Reports / Plans II: W2.05 - Preliminary Geotechnical Report II: W2.05 - Conceptual Design / Layout
W2.05- Eastbound I-70 f W2.05- Eastbound I-7 W2.05.1020 W2.05.1000	From Holly Bridge 70 from Holly Bridge - Structural Concept Reports / Plans W2.05 - Structural Concept Reports / Plans W2.05 - Preliminary Geotechnical Report W2.05 - Conceptual Design / Layout W2.05 - Roadway Alignment / Profile	153 42 42 42 5	153 42 42 5	19-Dec-17 19-Dec-17 19-Dec-17	25-Jul-18 16-Feb-18 16-Feb-18 26-Dec-17 26-Dec-17 22-Dec-17	231 222 222 222 222 222 230	W2;05: Structural Concept Reports / Plans II: W2:05:- Preliminary Geotechnical Report II: W2:05:- Conceptual Design / Layout II: W2:05:- Roadway Alignment / Profile
W2.05- Eastbound I-70 f W2.05- Eastbound I-7 W2.05.1020 W2.05.1000 W2.05.1010	W2.05 - Conceptual Design / Layout	153 42 42 5 3	153 42 42 5 3	19-Dec-17 19-Dec-17 19-Dec-17 21-Dec-17	25-Jul-18 16-Feb-18 16-Feb-18 26-Dec-17 26-Dec-17	231 222 222 222 222 222	W2;05: Structural Concept Reports / Plans II: W2:05: Preliminary Geotechnical Report II: W2:05: Conceptual Design / Layout II: W2:05: Roadway Alignment / Profile II: W2:05: Concept Plans
W2.05- Eastbound I-70 f W2.05- Eastbound I-70 W2.05- 1020 W2.05.1000 W2.05.1010 W2.05.1030	From Holly Bridge 70 from Holly Bridge - Structural Concept Reports / Plans W2.05 - Structural Concept Reports / Plans W2.05 - Preliminary Geotechnical Report W2.05 - Conceptual Design / Layout W2.05 - Roadway Alignment / Profile	153 42 42 5 3	153 42 42 42 5 3	19-Dec-17 19-Dec-17 19-Dec-17 21-Dec-17 21-Dec-17	25-Jul-18 16-Feb-18 16-Feb-18 26-Dec-17 26-Dec-17 22-Dec-17	231 222 222 222 222 222 230	W2;05: Structural Concept Reports / Plans II: W2:05: Preliminary Geotechnical Report II: W2:05: Conceptual Design / Layout II: W2:05: Roadway Alignment / Profile
W2.05- Eastbound I-70 f W2.05- Eastbound I-70 f W2.05- Eastbound I-70 f W2.05.1020 W2.05.1000 W2.05.1010 W2.05.1030 W2.05.1040	From Holly Bridge 70 from Holly Bridge - Structural Concept Reports / Plans W2.05 - Structural Concept Reports / Plans W2.05 - Preliminary Geotechnical Report W2.05 - Conceptual Design / Layout W2.05 - Roadway Alignment / Profile W2.05 - Concept Plans	153 42 42 5 3	153 42 42 5 3 2 5	19-Dec-17 19-Dec-17 19-Dec-17 21-Dec-17 21-Dec-17 27-Dec-17	25-Jul-18 16-Feb-18 16-Feb-18 26-Dec-17 26-Dec-17 22-Dec-17 03-Jan-18	231 222 222 222 222 222 230 222	W2;05: Structural Concept Reports / Plans II: W2:05: Preliminary Geotechnical Report II: W2:05: Conceptual Design / Layout II: W2:05: Roadway Alignment / Profile II: W2:05: Concept Plans
W2.05- Eastbound I-70 f W2.05- Eastbound I-70 f W2.05- Eastbound I-70 f W2.05.1020 W2.05.1000 W2.05.1010 W2.05.1030 W2.05.1040 W2.05.1050 W2.05.1060	From Holly Bridge 70 from Holly Bridge - Structural Concept Reports / Plans W2.05 - Structural Concept Reports / Plans W2.05 - Preliminary Geotechnical Report W2.05 - Conceptual Design / Layout W2.05 - Roadway Alignment / Profile W2.05 - Concept Plans W2.05 - Concept Report W2.05 - Prepare Concept Package	153 42 42 5 3 2 5 5	153 42 42 5 3 2 5	19-Dec-17 19-Dec-17 19-Dec-17 21-Dec-17 21-Dec-17 27-Dec-17 27-Dec-17 04-Jan-18	25-Jul-18 16-Feb-18 16-Feb-18 26-Dec-17 26-Dec-17 22-Dec-17 03-Jan-18 03-Jan-18	231 222 222 222 222 230 222 222 222 222	W2:05:- Structural Concept Reports / Plans II: W2:05:- Preliminary Geotechnical Report II: W2:05:- Conceptual Design / Layout II: W2:05:- Roadway Alignment // Profile: II: W2:05:- Concept Plans II: W2:05:- Concept Report II: W2:05:- Prepare Concept Rackage
W2.05- Eastbound I-70 f W2.05- Eastbound I-70 f W2.05- I020 W2.05.1000 W2.05.1010 W2.05.1030 W2.05.1040 W2.05.1050 W2.05.1060 W2.05.1070	From Holly Bridge 70 from Holly Bridge - Structural Concept Reports / Plans W2.05 - Structural Concept Reports / Plans W2.05 - Preliminary Geotechnical Report W2.05 - Conceptual Design / Layout W2.05 - Roadway Alignment / Profile W2.05 - Concept Plans W2.05 - Concept Report W2.05 - Prepare Concept Package W2.05 - QC / CJV / Interdiscipline	153 42 42 5 3 2 5	153 42 42 5 3 2 5 5 5	19-Dec-17 19-Dec-17 19-Dec-17 21-Dec-17 21-Dec-17 27-Dec-17 27-Dec-17 04-Jan-18 08-Jan-18	25-Jul-18 16-Feb-18 16-Feb-18 26-Dec-17 26-Dec-17 22-Dec-17 03-Jan-18 03-Jan-18 05-Jan-18 12-Jan-18	231 222 222 222 222 230 222 222 222 222 222	W2:05:- Structural Concept Reports / Plans II: W2:05:- Preliminary Geotechnical Report II: W2:05:- Conceptual Design / Layout II: W2:05:- Roadway Alignment / Profile: II: W2:05:- Concept Plans II: W2:05:- Concept Report II: W2:05:- Prepare Concept Package II: W2:05:- QC / CJV / Interdiscipline:
W2.05- Eastbound I-70 f W2.05- Eastbound I-70 f W2.05- I020 W2.05.1000 W2.05.1010 W2.05.1030 W2.05.1040 W2.05.1050 W2.05.1060 W2.05.1070 W2.05.1100	From Holly Bridge 70 from Holly Bridge - Structural Concept Reports / Plans W2.05 - Structural Concept Reports / Plans W2.05 - Preliminary Geotechnical Report W2.05 - Conceptual Design / Layout W2.05 - Roadway Alignment / Profile W2.05 - Concept Plans W2.05 - Concept Report W2.05 - Prepare Concept Package W2.05 - QC / CJV / Interdiscipline W2.05 - Finalize Structural Concept Reports / Plans	153 42 42 5 3 2 5 5 5 2 5 5	153 42 42 5 3 2 5 5 5 2 5 5	19-Dec-17 19-Dec-17 19-Dec-17 21-Dec-17 21-Dec-17 27-Dec-17 27-Dec-17 04-Jan-18	25-Jul-18 16-Feb-18 16-Feb-18 26-Dec-17 26-Dec-17 22-Dec-17 03-Jan-18 03-Jan-18 05-Jan-18 12-Jan-18	231 222 222 222 222 230 222 222 222 222 222	W2:05:- Structural Concept Reports / Plans W2:05:- Preliminary Geotechnical Report W2:05:- Conceptual Design / Layout W2:05:- Roadway Alignment // Profile W2:05:- Concept Plans W2:05:- Concept Report W2:05:- Prepare Concept Package W2:05:- Frepare Concept Package W2:05:- Finalize Structural Concept Reports // Plans
W2.05- Eastbound I-70 f W2.05- Eastbound I-70 f W2.05- I020 W2.05.1000 W2.05.1010 W2.05.1030 W2.05.1040 W2.05.1050 W2.05.1060 W2.05.1070	From Holly Bridge 70 from Holly Bridge - Structural Concept Reports / Plans W2.05 - Structural Concept Reports / Plans W2.05 - Preliminary Geotechnical Report W2.05 - Conceptual Design / Layout W2.05 - Roadway Alignment / Profile W2.05 - Concept Plans W2.05 - Concept Report W2.05 - Prepare Concept Package W2.05 - QC / CJV / Interdiscipline	153 42 42 5 3 2 5 5 5	153 42 42 5 3 2 5 5 5 2 5	19-Dec-17 19-Dec-17 19-Dec-17 21-Dec-17 21-Dec-17 27-Dec-17 27-Dec-17 04-Jan-18 08-Jan-18	25-Jul-18 16-Feb-18 16-Feb-18 26-Dec-17 26-Dec-17 22-Dec-17 03-Jan-18 03-Jan-18 05-Jan-18 12-Jan-18	231 222 222 222 222 230 222 222 222 222 222	W2;05:- Structural Concept Reports / Plans II: W2:05:- Prefiminary Geotechnical Report II: W2:05:- Conceptual Design / Layout II: W2:05:- Roadway Alignment // Profile II: W2:05:- Concept Plans II: W2:05:- Concept Report II: W2:05:- Prepare: Concept Package II: W2:05:- QC / CJV / Interdiscipline:
W2.05- Eastbound I-70 f W2.05- Eastbound I-70 f W2.05- 1020 W2.05.1000 W2.05.1010 W2.05.1030 W2.05.1040 W2.05.1050 W2.05.1060 W2.05.1060 W2.05.1100 W2.05.1110	From Holly Bridge 70 from Holly Bridge - Structural Concept Reports / Plans W2.05 - Structural Concept Reports / Plans W2.05 - Preliminary Geotechnical Report W2.05 - Conceptual Design / Layout W2.05 - Roadway Alignment / Profile W2.05 - Concept Plans W2.05 - Concept Report W2.05 - Prepare Concept Package W2.05 - QC / CJV / Interdiscipline W2.05 - Finalize Structural Concept Reports / Plans W2.05 - Submit Structural Concept Reports and Plans to CJV	153 42 42 5 3 2 5 5 5 2 5 5	153 42 42 5 3 2 5 5 5 2 5 5 0	19-Dec-17 19-Dec-17 19-Dec-17 21-Dec-17 21-Dec-17 27-Dec-17 27-Dec-17 04-Jan-18 08-Jan-18 15-Jan-18	25-Jul-18 16-Feb-18 16-Feb-18 26-Dec-17 26-Dec-17 03-Jan-18 03-Jan-18 05-Jan-18 12-Jan-18 19-Jan-18	231 222 222 222 230 222 222 222 222	W2;05:- Structural Concept Reports / Plans: □: W2:05:- Prefiminary Geotechnical Report □: W2:05:- Conceptual Design / Layout □: W2:05:- Roadway Alignment / Profile: □: W2:05:- Concept Plans □: W2:05:- Concept Report □: W2:05:- Concept Report □: W2:05:- Prepare: Concept Package □: W2:05:- Frepare: Concept Package □: W2:05:- Finalize Structural Concept Reports / Plans □: W2:05:- Submit:Structural Concept Reports and Plans to CJV
W2.05- Eastbound I-70 f W2.05- Eastbound I-70 f W2.05- I020 W2.05.1000 W2.05.1010 W2.05.1030 W2.05.1040 W2.05.1050 W2.05.1060 W2.05.1070 W2.05.1110 W2.05.1110	From Holly Bridge 70 from Holly Bridge - Structural Concept Reports / Plans W2.05 - Structural Concept Reports / Plans W2.05 - Preliminary Geotechnical Report W2.05 - Conceptual Design / Layout W2.05 - Roadway Alignment / Profile W2.05 - Concept Plans W2.05 - Concept Report W2.05 - Prepare Concept Package W2.05 - QC / CJV / Interdiscipline W2.05 - Finalize Structural Concept Reports / Plans W2.05 - Submit Structural Concept Reports and Plans to CJV W2.05 - CJV Document Processing	153 42 42 5 3 2 5 5 5 2 5 5 0	153 42 42 5 3 2 5 5 5 2 5 5 0	19-Dec-17 19-Dec-17 19-Dec-17 21-Dec-17 21-Dec-17 27-Dec-17 27-Dec-17 04-Jan-18 08-Jan-18	25-Jul-18 16-Feb-18 16-Feb-18 26-Dec-17 26-Dec-17 22-Dec-17 03-Jan-18 03-Jan-18 12-Jan-18 19-Jan-18 19-Jan-18	231 222 222 222 230 222 222 222 222	W2;05:- Structural Concept Reports / Plans □: W2:05:- Prefiminary Geotechnical Report □: W2:05:- Conceptual Design / Layout □: W2:05:- Roadway Alignment / Profile □: W2:05:- Concept Plans □: W2:05:- Concept Report □: W2:05:- Concept Report □: W2:05:- Prepare Concept Package □: W2:05:- Frepare Concept Package □: W2:05:- Finalize Structural Concept Reports / Plans □: W2:05:- Submit:Structural Concept Reports and Plans to CJV □: W2:05:- CJV Document Processing
W2.05- Eastbound I-70 f W2.05- Eastbound I-70 f W2.05- 1020 W2.05.1000 W2.05.1010 W2.05.1030 W2.05.1040 W2.05.1050 W2.05.1060 W2.05.1060 W2.05.1100 W2.05.1110	From Holly Bridge 70 from Holly Bridge - Structural Concept Reports / Plans W2.05 - Structural Concept Reports / Plans W2.05 - Preliminary Geotechnical Report W2.05 - Conceptual Design / Layout W2.05 - Roadway Alignment / Profile W2.05 - Concept Plans W2.05 - Concept Report W2.05 - Prepare Concept Package W2.05 - QC / CJV / Interdiscipline W2.05 - Finalize Structural Concept Reports / Plans W2.05 - Submit Structural Concept Reports and Plans to CJV	153 42 42 5 3 2 5 5 5 2 5 5	153 42 42 5 3 2 5 5 5 2 5 5 0	19-Dec-17 19-Dec-17 19-Dec-17 21-Dec-17 21-Dec-17 27-Dec-17 27-Dec-17 04-Jan-18 08-Jan-18 15-Jan-18	25-Jul-18 16-Feb-18 16-Feb-18 26-Dec-17 26-Dec-17 03-Jan-18 03-Jan-18 05-Jan-18 12-Jan-18 19-Jan-18	231 222 222 222 230 222 222 222 222	W2;05 - Structural Concept Reports / Plans W2:05 - Prefiminary Geotechnical Report W2:05 - Conceptual Design / Layout W2:05 - Roadway Alignment / Profile W2:05 - Goncept Plans W2:05 - Concept Report W2:05 - Concept Report W2:05 - Prepare Concept Plackage W2:05 - Frepare Concept Report W2:05 - Finalize Structural Concept Reports / Plans W2:05 - Submit Structural Concept Reports and Plans to CJV
W2.05- Eastbound I-70 f W2.05- Eastbound I-70 f W2.05.1020 W2.05.1000 W2.05.1010 W2.05.1030 W2.05.1040 W2.05.1050 W2.05.1060 W2.05.1070 W2.05.1100 W2.05.1110 W2.05.1110	From Holly Bridge 70 from Holly Bridge - Structural Concept Reports / Plans W2.05 - Structural Concept Reports / Plans W2.05 - Preliminary Geotechnical Report W2.05 - Conceptual Design / Layout W2.05 - Roadway Alignment / Profile W2.05 - Concept Plans W2.05 - Concept Report W2.05 - Prepare Concept Package W2.05 - QC / CJV / Interdiscipline W2.05 - Finalize Structural Concept Reports / Plans W2.05 - Submit Structural Concept Reports and Plans to CJV W2.05 - CJV Document Processing W2.05 - Submit Structural Concept Reports and Plans to CDOT	153 42 42 5 3 2 5 5 5 2 5 5 0	153 42 42 5 3 2 5 5 5 2 5 5 0	19-Dec-17 19-Dec-17 19-Dec-17 21-Dec-17 21-Dec-17 27-Dec-17 27-Dec-17 04-Jan-18 08-Jan-18 15-Jan-18	25-Jul-18 16-Feb-18 16-Feb-18 26-Dec-17 26-Dec-17 22-Dec-17 03-Jan-18 05-Jan-18 12-Jan-18 19-Jan-18 19-Jan-18 26-Jan-18	231 222 222 222 230 222 222 222 222	W2:05 - Structural Concept Reports / Plans I: W2:05 - Preliminary Geotechnical Report I: W2:05 - Conceptual Design / Layout I: W2:05 - Roadway Alignment / Profile I: W2:05 - Goncept Plans I: W2:05 - Concept Report I: W2:05 - Prepare: Concept Package I: W2:05 - Prepare: Concept Package I: W2:05 - COV CJV / Interdiscipline: I: W2:05 - Finalize Structural Concept Reports / Plans W2:05 - Submit Structural Concept Reports and Plans to CJV I: W2:05 - CJV Document Processing W2:05 - Submit Structural Concept Reports and Plans to CDOT
W2.05- Eastbound I-70 f	From Holly Bridge 70 from Holly Bridge - Structural Concept Reports / Plans W2.05 - Structural Concept Reports / Plans W2.05 - Preliminary Geotechnical Report W2.05 - Conceptual Design / Layout W2.05 - Roadway Alignment / Profile W2.05 - Concept Plans W2.05 - Concept Report W2.05 - Concept Report W2.05 - Prepare Concept Package W2.05 - QC / CJV / Interdiscipline W2.05 - Finalize Structural Concept Reports / Plans W2.05 - Submit Structural Concept Reports and Plans to CJV W2.05 - CJV Document Processing W2.05 - Submit Structural Concept Reports and Plans to CDOT W2.05 - CDOT Review	153 42 42 5 3 2 5 5 5 2 5 5 0	153 42 42 5 3 2 5 5 5 2 5 5 0	19-Dec-17 19-Dec-17 19-Dec-17 21-Dec-17 21-Dec-17 27-Dec-17 27-Dec-17 04-Jan-18 08-Jan-18 15-Jan-18	25-Jul-18 16-Feb-18 16-Feb-18 26-Dec-17 26-Dec-17 22-Dec-17 03-Jan-18 05-Jan-18 12-Jan-18 19-Jan-18 19-Jan-18 26-Jan-18 26-Jan-18	231 222 222 222 230 222 222 222 222	W2.05 - Structural Concept Reports / Plans W2.05 - Preliminary Geotechnical Report W2.05 - Conceptual Design / Layout W2.05 - Roadway Alignment / Profile W2.05 - Goncept Plans W2.05 - Concept Plans W2.05 - Concept Report W2.05 - Concept Report W2.05 - Prepare Concept Package W2.05 - Prepare Concept Reports / Plans W2.05 - Finalize Structural Concept Reports / Plans W2.05 - Submit Structural Concept Reports and Plans to CJV W2.05 - CJV Dodument Processing W2.05 - Submit Structural Concept Reports and Plans to CDOT W2.05 - CDOT Review
W2.05- Eastbound I-70 f W2.05- Eastbound I-70 f W2.05-1020 W2.05.1000 W2.05.1010 W2.05.1030 W2.05.1040 W2.05.1050 W2.05.1060 W2.05.1070 W2.05.1100 W2.05.1110 W2.05.1110 W2.05.1140 W2.05.1170 W2.05.1180 W2.05.11240	From Holly Bridge 70 from Holly Bridge - Structural Concept Reports / Plans W2.05 - Structural Concept Reports / Plans W2.05 - Preliminary Geotechnical Report W2.05 - Conceptual Design / Layout W2.05 - Roadway Alignment / Profile W2.05 - Concept Plans W2.05 - Concept Report W2.05 - Prepare Concept Package W2.05 - QC / CJV / Interdiscipline W2.05 - Finalize Structural Concept Reports / Plans W2.05 - Submit Structural Concept Reports and Plans to CJV W2.05 - CJV Document Processing W2.05 - Submit Structural Concept Reports and Plans to CDOT W2.05 - CDOT Review W2.05 - Comment Resolution Meeting (Optional)	153 42 42 5 3 2 5 5 5 2 5 5 0	153 42 42 5 3 2 5 5 5 2 5 5 0	19-Dec-17 19-Dec-17 19-Dec-17 21-Dec-17 21-Dec-17 27-Dec-17 27-Dec-17 04-Jan-18 08-Jan-18 15-Jan-18 22-Jan-18	25-Jul-18 16-Feb-18 16-Feb-18 26-Dec-17 26-Dec-17 22-Dec-17 03-Jan-18 05-Jan-18 12-Jan-18 19-Jan-18 19-Jan-18 26-Jan-18 26-Jan-18 16-Feb-18	231 222 222 222 230 222 222 222 222	W2:05 - Structural Concept Reports / Plans I: W2:05 - Preliminary Geotechnical Report I: W2:05 - Conceptual Design / Layout I: W2:05 - Roadway Alignment / Profile I: W2:05 - Goncept Plans I: W2:05 - Concept Report I: W2:05 - Prepare Concept Package I: W2:05 - Prepare Concept Package I: W2:05 - COV CJV / Interdiscipline: I: W2:05 - Submit Structural Concept Reports / Plans W2:05 - Submit Structural Concept Reports and Plans to CJV I: W2:05 - CJV Document Processing W2:05 - Submit Structural Concept Reports and Plans to CDOT
W2.05- Eastbound I-70 f	From Holly Bridge 70 from Holly Bridge - Structural Concept Reports / Plans W2.05 - Structural Concept Reports / Plans W2.05 - Preliminary Geotechnical Report W2.05 - Conceptual Design / Layout W2.05 - Roadway Alignment / Profile W2.05 - Concept Plans W2.05 - Concept Report W2.05 - Prepare Concept Package W2.05 - Prepare Concept Package W2.05 - Gorden Report W2.05 - Finalize Structural Concept Reports / Plans W2.05 - Submit Structural Concept Reports and Plans to CJV W2.05 - CJV Document Processing W2.05 - Submit Structural Concept Reports and Plans to CDOT W2.05 - CDOT Review W2.05 - Comment Resolution Meeting (Optional) 70 from Holly Bridge - Preliminary (30% Level) Plan Package	153 42 42 5 3 2 5 5 2 5 0 5 0	153 42 42 5 3 2 5 5 5 2 5 5 0	19-Dec-17 19-Dec-17 19-Dec-17 21-Dec-17 21-Dec-17 27-Dec-17 04-Jan-18 08-Jan-18 15-Jan-18 22-Jan-18 29-Jan-18	25-Jul-18 16-Feb-18 16-Feb-18 26-Dec-17 26-Dec-17 22-Dec-17 03-Jan-18 05-Jan-18 12-Jan-18 19-Jan-18 19-Jan-18 26-Jan-18 26-Jan-18 16-Feb-18 16-Feb-18	231 222 222 222 230 222 222 222 222 222 222	W2:05 - Structural Concept Reports / Plans W2:05 - Preliminary Geotechnical Report W2:05 - Conceptual Design / Layout W2:05 - Roadway Alignment / Profile W2:05 - Roadway Alignment / Profile W2:05 - Concept Report W2:05 - Concept Report W2:05 - Prepare Concept Package W2:05 - Prepare Concept Reports W2:05 - Finalize Structural Concept Reports / Plans W2:05 - Submit Structural Concept Reports and Plans to CJV W2:05 - CJV Decument Processing W2:05 - Submit Structural Concept Reports and Plans to CDOT W2:05 - CDOT Review W2:05 - Comment Resolution Meeting (Optional)
W2.05- Eastbound I-70 W2.05- Eastbound I-70 W2.05.1020 W2.05.1000 W2.05.1010 W2.05.1030 W2.05.1040 W2.05.1050 W2.05.1060 W2.05.1070 W2.05.1100 W2.05.1110 W2.05.1170 W2.05.1170 W2.05.1180 W2.05.1240 W2.05.1240 W2.05.1210	From Holly Bridge 70 from Holly Bridge - Structural Concept Reports / Plans W2.05 - Structural Concept Reports / Plans W2.05 - Preliminary Geotechnical Report W2.05 - Conceptual Design / Layout W2.05 - Roadway Alignment / Profile W2.05 - Concept Plans W2.05 - Concept Report W2.05 - Prepare Concept Package W2.05 - QC / CJV / Interdiscipline W2.05 - Finalize Structural Concept Reports / Plans W2.05 - Submit Structural Concept Reports and Plans to CJV W2.05 - CJV Document Processing W2.05 - Submit Structural Concept Reports and Plans to CDOT W2.05 - CDOT Review W2.05 - Comment Resolution Meeting (Optional) 70 from Holly Bridge - Preliminary (30% Level) Plan Package W2.05 - 30% Design	153 42 42 5 3 2 5 5 5 2 5 5 0	153 42 42 5 3 2 5 5 5 2 5 5 0	19-Dec-17 19-Dec-17 19-Dec-17 21-Dec-17 21-Dec-17 27-Dec-17 27-Dec-17 04-Jan-18 08-Jan-18 15-Jan-18 22-Jan-18 29-Jan-18 16-Feb-18 29-Dec-17	25-Jul-18 16-Feb-18 16-Feb-18 26-Dec-17 26-Dec-17 22-Dec-17 03-Jan-18 05-Jan-18 12-Jan-18 19-Jan-18 26-Jan-18 26-Jan-18 16-Feb-18 16-Feb-18 16-Feb-18	231 222 222 222 230 222 222 222 222 222 222	W2.05 - Structural Concept Reports / Plans: I: W2.05 - Preliminary Geotechnical Report I: W2.05 - Conceptual Design / Layout I: W2.05 - Roadway Alignment / Profile I: W2.05 - Concept Plans: I: W2.05 - Concept Plans: I: W2.05 - Concept Report I: W2.05 - Prepare Concept Package I: W2.05 - Prepare Concept Reports / Plans I: W2.05 - Finalize Structural Concept Reports / Plans W2.05 - Submit Structural Concept Reports and Plans to CJV I: W2.05 - CJV Document Processing W2.05 - Submit Structural Concept Reports and Plans to CDOT I: W2.05 - CDOT Review I: W2.05 - COmment Resolution Meeting (Optional)
W2.05- Eastbound I-70 f	From Holly Bridge 70 from Holly Bridge - Structural Concept Reports / Plans W2.05 - Structural Concept Reports / Plans W2.05 - Preliminary Geotechnical Report W2.05 - Conceptual Design / Layout W2.05 - Roadway Alignment / Profile W2.05 - Concept Plans W2.05 - Concept Report W2.05 - Prepare Concept Package W2.05 - Prepare Concept Package W2.05 - Gorden Report W2.05 - Finalize Structural Concept Reports / Plans W2.05 - Submit Structural Concept Reports and Plans to CJV W2.05 - CJV Document Processing W2.05 - Submit Structural Concept Reports and Plans to CDOT W2.05 - CDOT Review W2.05 - Comment Resolution Meeting (Optional) 70 from Holly Bridge - Preliminary (30% Level) Plan Package	153 42 42 5 3 2 5 5 2 5 0 5 0	153 42 42 5 3 2 5 5 5 2 5 5 0	19-Dec-17 19-Dec-17 19-Dec-17 21-Dec-17 21-Dec-17 27-Dec-17 04-Jan-18 08-Jan-18 15-Jan-18 22-Jan-18 29-Jan-18	25-Jul-18 16-Feb-18 16-Feb-18 26-Dec-17 26-Dec-17 22-Dec-17 03-Jan-18 05-Jan-18 12-Jan-18 19-Jan-18 19-Jan-18 26-Jan-18 26-Jan-18 16-Feb-18 16-Feb-18	231 222 222 222 230 222 222 222 222 222 222	W2:05 - Structural Concept Reports / Plans W2:05 - Preliminary Geotechnical Report W2:05 - Conceptual Design / Layout W2:05 - Roadway Alignment / Profile W2:05 - Goncept Plans W2:05 - Concept Report W2:05 - Concept Report W2:05 - Prepare Concept Package W2:05 - Prepare Concept Reports W2:05 - Finalize Structural Concept Reports / Plans W2:05 - Submit Structural Concept Reports and Plans to CJV W2:05 - CJV Decument Processing W2:05 - Submit Structural Concept Reports and Plans to CDOT W2:05 - CDOT Review W2:05 - Comment Resolution Meeting (Optional)
W2.05- Eastbound I-70 W2.05- Eastbound I-70 W2.05.1020 W2.05.1000 W2.05.1010 W2.05.1030 W2.05.1040 W2.05.1050 W2.05.1060 W2.05.1070 W2.05.1100 W2.05.1110 W2.05.1170 W2.05.1170 W2.05.1180 W2.05.1240 W2.05.1240 W2.05.1210	From Holly Bridge 70 from Holly Bridge - Structural Concept Reports / Plans W2.05 - Structural Concept Reports / Plans W2.05 - Preliminary Geotechnical Report W2.05 - Conceptual Design / Layout W2.05 - Roadway Alignment / Profile W2.05 - Concept Plans W2.05 - Concept Report W2.05 - Prepare Concept Package W2.05 - QC / CJV / Interdiscipline W2.05 - Finalize Structural Concept Reports / Plans W2.05 - Submit Structural Concept Reports and Plans to CJV W2.05 - CJV Document Processing W2.05 - Submit Structural Concept Reports and Plans to CDOT W2.05 - CDOT Review W2.05 - Comment Resolution Meeting (Optional) 70 from Holly Bridge - Preliminary (30% Level) Plan Package W2.05 - 30% Design	153 42 42 5 3 2 5 5 2 5 0 15 1 35 35	153 42 42 5 3 2 5 5 5 2 5 5 0 15 1 35 35	19-Dec-17 19-Dec-17 19-Dec-17 21-Dec-17 21-Dec-17 27-Dec-17 27-Dec-17 04-Jan-18 08-Jan-18 15-Jan-18 22-Jan-18 29-Jan-18 16-Feb-18 29-Dec-17	25-Jul-18 16-Feb-18 16-Feb-18 26-Dec-17 26-Dec-17 22-Dec-17 03-Jan-18 05-Jan-18 12-Jan-18 19-Jan-18 26-Jan-18 26-Jan-18 16-Feb-18 16-Feb-18 16-Feb-18	231 222 222 222 230 222 222 222 222 222 222	W2.05 - Structural Concept Reports / Plans I: W2.05 - Preliminary Geotechnical Report I: W2.05 - Conceptual Design / Layout I: W2.05 - Roadway Alignment / Profile I: W2.05 - Concept Plans I: W2.05 - Concept Report I: W2.05 - Prepare Concept Reckage I: W2.05 - Prepare Concept Reckage I: W2.05 - Finalize Structural Concept Reports / Plans W2.05 - Submit Structural Concept Reports and Plans to CJV I: W2.05 - CJV Decument Processing W2.05 - Submit Structural Concept Reports and Plans to CDOT I: W2.05 - CDOT Review I: W2.05 - CDOT Review I: W2.05 - COmment Resolution Meeting (Optional)
W2.05- Eastbound I-70 W2.05- Eastbound I-70 W2.05.1020 W2.05.1000 W2.05.1010 W2.05.1030 W2.05.1040 W2.05.1050 W2.05.1050 W2.05.1060 W2.05.1070 W2.05.1110 W2.05.1110 W2.05.1170 W2.05.1180 W2.05.1240 W2.05.1210 W2.05.1220	From Holly Bridge 70 from Holly Bridge - Structural Concept Reports / Plans W2.05 - Structural Concept Reports / Plans W2.05 - Preliminary Geotechnical Report W2.05 - Conceptual Design / Layout W2.05 - Roadway Alignment / Profile W2.05 - Concept Plans W2.05 - Concept Report W2.05 - Prepare Concept Package W2.05 - Prepare Concept Package W2.05 - Finalize Structural Concept Reports / Plans W2.05 - Submit Structural Concept Reports and Plans to CJV W2.05 - CJV Document Processing W2.05 - Submit Structural Concept Reports and Plans to CDOT W2.05 - CDOT Review W2.05 - Comment Resolution Meeting (Optional) 70 from Holly Bridge - Preliminary (30% Level) Plan Package W2.05 - Preliminary 30% Plan Package	153 42 42 5 3 2 5 5 2 5 0 15 1 35 35 5 5	153 42 42 5 3 2 5 5 5 0 5 0 15 1 35 35 5	19-Dec-17 19-Dec-17 19-Dec-17 21-Dec-17 21-Dec-17 27-Dec-17 27-Dec-17 04-Jan-18 08-Jan-18 15-Jan-18 22-Jan-18 29-Jan-18 16-Feb-18 29-Dec-17 29-Dec-17	25-Jul-18 16-Feb-18 16-Feb-18 26-Dec-17 26-Dec-17 22-Dec-17 03-Jan-18 05-Jan-18 12-Jan-18 19-Jan-18 26-Jan-18 26-Jan-18 16-Feb-18 16-Feb-18 16-Feb-18 16-Feb-18 16-Feb-18	231 222 222 230 222 222 222 222 222 222 222	W2:05 : Structural Concept Reports / Plans I: W2:05 : Preliminary Geotechnical Report I: W2:05 : Conceptual Design / Layout I: W2:05 : Roadway Alignment / Profile I: W2:05 : Concept Plans I: W2:05 : Concept Report I: W2:05 : Prepare Concept Report I: W2:05 : Prepare Concept Package I: W2:05 : Finalize Structural Concept Reports / Plans W2:05 : Submit Structural Concept Reports and Plans to CJV I: W2:05 : Submit Structural Concept Reports and Plans to CJV I: W2:05 : Submit Structural Concept Reports and Plans to CDOT I: W2:05 : CDOT Review I: W2:05 : CDOT Review I: W2:05 : Comment Resolution Meeting (Optional) I: W2:05 : 30% Design I: W2:05 : Preliminary 30% Plan Påckage
W2.05- Eastbound I-70 W2.05- Eastbound I-70 W2.05.1020 W2.05.1000 W2.05.1010 W2.05.1030 W2.05.1040 W2.05.1050 W2.05.1050 W2.05.1060 W2.05.1070 W2.05.1100 W2.05.1110 W2.05.1140 W2.05.1170 W2.05.1120 W2.05.1240 W2.05.1210 W2.05.1220 W2.05.1270 W2.05.1280	W2.05 - Structural Concept Reports / Plans W2.05 - Structural Concept Reports / Plans W2.05 - Preliminary Geotechnical Report W2.05 - Conceptual Design / Layout W2.05 - Roadway Alignment / Profile W2.05 - Concept Plans W2.05 - Concept Report W2.05 - Concept Report W2.05 - Prepare Concept Package W2.05 - Prepare Concept Report Reports / Plans W2.05 - Finalize Structural Concept Reports / Plans W2.05 - Submit Structural Concept Reports and Plans to CJV W2.05 - CJV Document Processing W2.05 - Submit Structural Concept Reports and Plans to CDOT W2.05 - CDOT Review W2.05 - Comment Resolution Meeting (Optional) Ofrom Holly Bridge - Preliminary (30% Level) Plan Package W2.05 - Preliminary 30% Plan Package W2.05 - QC / CJV / Interdiscipline W2.05 - Finalize	153 42 42 5 5 3 2 5 5 2 5 0 15 1 35 35 5 5 5 5	153 42 42 5 3 2 5 5 5 0 5 0 15 1 35 35 5 5	19-Dec-17 19-Dec-17 19-Dec-17 21-Dec-17 21-Dec-17 27-Dec-17 27-Dec-17 04-Jan-18 08-Jan-18 15-Jan-18 22-Jan-18 29-Jan-18 29-Dec-17 29-Dec-17 08-Jan-18	25-Jul-18 16-Feb-18 16-Feb-18 26-Dec-17 26-Dec-17 22-Dec-17 03-Jan-18 05-Jan-18 12-Jan-18 19-Jan-18 26-Jan-18 26-Jan-18 16-Feb-18 16-Feb-18 16-Feb-18 16-Feb-18 16-Feb-18 16-Feb-18 19-Jan-18	231 222 222 230 222 222 222 222 222 222 222	W2:05 - Structural Concept Reports / Plans I: W2:05 - Preliminary Geotechnical Report I: W2:05 - Conceptual Design / Layout I: W2:05 - Roadway Alighment / Profile I: W2:05 - Goncept Plans I: W2:05 - Concept Report I: W2:05 - Concept Report I: W2:05 - Frepare Concept Package I: W2:05 - Prepare Concept Reckage I: W2:05 - Finalize Structural Concept Reports / Plans ▼ W2:05 - Finalize Structural Concept Reports and Plans to CJV I: W2:05 - CJV Dooument Processing ▼ W2:05 - Submit Structural Concept Reports and Plans to CDOT I: W2:05 - CDOT Review I: W2:05 - Comment Resolution Meeting (Optional) I: W2:05 - Preliminary 30% Plan Package I: W2:05 - Preliminary 30% Plan Package I: W2:05 - Freliminary 30% Plan Package I: W2:05 - Finalize
W2.05- Eastbound I-70 f	From Holly Bridge 70 from Holly Bridge - Structural Concept Reports / Plans W2.05 - Structural Concept Reports / Plans W2.05 - Preliminary Geotechnical Report W2.05 - Conceptual Design / Layout W2.05 - Roadway Alignment / Profile W2.05 - Concept Plans W2.05 - Concept Plans W2.05 - Concept Report W2.05 - Prepare Concept Package W2.05 - QC / CJV / Interdiscipline W2.05 - Finalize Structural Concept Reports / Plans W2.05 - Submit Structural Concept Reports and Plans to CJV W2.05 - CJV Document Processing W2.05 - Submit Structural Concept Reports and Plans to CDOT W2.05 - CDOT Review W2.05 - CDOT Review W2.05 - Coment Resolution Meeting (Optional) 70 from Holly Bridge - Preliminary (30% Level) Plan Package W2.05 - QC / CJV / Interdiscipline W2.05 - Finalize W2.05 - Preliminary (30% Level) Plan Package Submittal	153 42 42 42 5 5 3 2 5 5 0 15 1 35 35 5 5 0 0	153 42 42 5 3 2 5 5 5 0 15 1 35 35 5 5 0	19-Dec-17 19-Dec-17 19-Dec-17 21-Dec-17 21-Dec-17 27-Dec-17 27-Dec-17 04-Jan-18 15-Jan-18 22-Jan-18 29-Jan-18 16-Feb-18 29-Dec-17 29-Dec-17 08-Jan-18 15-Jan-18	25-Jul-18 16-Feb-18 16-Feb-18 26-Dec-17 26-Dec-17 22-Dec-17 03-Jan-18 05-Jan-18 12-Jan-18 19-Jan-18 26-Jan-18 16-Feb-18 16-Feb-18 16-Feb-18 16-Feb-18 16-Feb-18 16-Feb-18 19-Jan-18 19-Jan-18 19-Jan-18	231 222 222 230 222 222 222 222 222 222 222	W2.05 - Structural Concept Reports / Plans W2.05 - Preliminary Geotechnical Report W2.05 - Concept and Design / Layout W2.05 - Roadway Alighment / Profile W2.05 - Goncept Plans W2.05 - Concept Report W2.05 - Concept Report W2.05 - Prepare Concept Package W2.05 - Prepare Concept Package W2.05 - Finalize Structural Concept Reports / Plans W2.05 - Finalize Structural Concept Reports and Plans to GJV W2.05 - Submit Structural Concept Reports and Plans to GJV W2.05 - CDV Document Processing W2.05 - Submit Structural Goncept Reports and Plans to CDOT W2.05 - CDOT Review W2.05 - CDOT Review W2.05 - Preliminary 30% Plan Package W2.05 - Preliminary 30% Plan Package W2.05 - Finalize W2.05 - Preliminary (30% Level) Plan Package Submittat
W2.05- Eastbound I-70 f	From Holly Bridge 70 from Holly Bridge - Structural Concept Reports / Plans W2.05 - Structural Concept Reports / Plans W2.05 - Preliminary Geotechnical Report W2.05 - Conceptual Design / Layout W2.05 - Roadway Alignment / Profile W2.05 - Concept Plans W2.05 - Concept Report W2.05 - Concept Report W2.05 - Prepare Concept Package W2.05 - QC / CJV / Interdiscipline W2.05 - Finalize Structural Concept Reports / Plans W2.05 - Submit Structural Concept Reports and Plans to CJV W2.05 - CJV Document Processing W2.05 - Submit Structural Concept Reports and Plans to CDOT W2.05 - CDOT Review W2.05 - CDOT Review W2.05 - Comment Resolution Meeting (Optional) 70 from Holly Bridge - Preliminary (30% Level) Plan Package W2.05 - QC / CJV / Interdiscipline W2.05 - Finalize W2.05 - Preliminary (30% Level) Plan Package Submittal W2.05 - CJV Document Processing	153 42 42 42 5 5 3 2 5 5 0 15 1 35 35 5 5 0 5 5 5 5 5 5 5 5 5 5 5 5 5 5	153 42 42 5 3 2 5 5 5 0 15 1 35 5 5 0 5 5 0 5 5 6 7 8 8 9 9 9 9 9 9 9 9 9 9 9 9 9	19-Dec-17 19-Dec-17 19-Dec-17 21-Dec-17 21-Dec-17 27-Dec-17 27-Dec-17 04-Jan-18 08-Jan-18 15-Jan-18 22-Jan-18 29-Jan-18 29-Dec-17 29-Dec-17 08-Jan-18	25-Jul-18 16-Feb-18 16-Feb-18 26-Dec-17 26-Dec-17 22-Dec-17 03-Jan-18 05-Jan-18 12-Jan-18 19-Jan-18 26-Jan-18 16-Feb-18 16-Feb-18 16-Feb-18 16-Feb-18 16-Feb-18 19-Jan-18 19-Jan-18 19-Jan-18 19-Jan-18 19-Jan-18 19-Jan-18	231 222 222 230 222 222 222 222 222 222 222	W2,05 Structural Concept Reports / Plans W2,05 Prefiminary Geotechnical Report W2,05 Conceptual Design / Layout W2,05 Roadway Alignment / Profile W2,05 Concept Plans W2,05 Concept Plans W2,05 Concept Plans W2,05 Concept Plans W2,05 Concept Plackage W2,05 Concept Plackage W2,05 Prepare Concept Plackage W2,05 Finalize Structural Concept Reports / Plans W2,05 Submit Structural Concept Reports and Plans to CJV W2,05 Submit Structural Concept Reports and Plans to CJV W2,05 Submit Structural Concept Reports and Plans to CDOT W2,05 Submit Structural Concept Reports and Plans to CDOT W2,05 CDOT Review W2,05 CDOT Review W2,05 Comment Resolution Meeting (Optional)
W2.05- Eastbound I-70 f	From Holly Bridge 70 from Holly Bridge - Structural Concept Reports / Plans W2.05 - Structural Concept Reports / Plans W2.05 - Preliminary Geotechnical Report W2.05 - Conceptual Design / Layout W2.05 - Roadway Alignment / Profile W2.05 - Concept Plans W2.05 - Concept Plans W2.05 - Concept Report W2.05 - Prepare Concept Package W2.05 - QC / CJV / Interdiscipline W2.05 - Finalize Structural Concept Reports / Plans W2.05 - Submit Structural Concept Reports and Plans to CJV W2.05 - CJV Document Processing W2.05 - Submit Structural Concept Reports and Plans to CDOT W2.05 - CDOT Review W2.05 - CDOT Review W2.05 - Coment Resolution Meeting (Optional) 70 from Holly Bridge - Preliminary (30% Level) Plan Package W2.05 - QC / CJV / Interdiscipline W2.05 - Finalize W2.05 - Preliminary (30% Level) Plan Package Submittal	153 42 42 42 5 3 2 5 5 2 5 0 15 1 35 35 5 5 5 0 0	153 42 42 5 3 2 5 5 5 0 15 1 35 35 5 5 0	19-Dec-17 19-Dec-17 19-Dec-17 21-Dec-17 21-Dec-17 27-Dec-17 27-Dec-17 04-Jan-18 15-Jan-18 22-Jan-18 29-Jan-18 16-Feb-18 29-Dec-17 29-Dec-17 08-Jan-18 15-Jan-18	25-Jul-18 16-Feb-18 16-Feb-18 26-Dec-17 26-Dec-17 22-Dec-17 03-Jan-18 05-Jan-18 12-Jan-18 19-Jan-18 26-Jan-18 16-Feb-18 16-Feb-18 16-Feb-18 16-Feb-18 16-Feb-18 16-Feb-18 19-Jan-18 19-Jan-18 19-Jan-18	231 222 222 230 222 222 222 222 222 222 222	W2.05 - Structural Concept Reports / Plans W2.05 - Preliminary Geotechnical Report W2.05 - Concept and Design / Layout W2.05 - Roadway Alignment / Profile W2.05 - Goncept Plans W2.05 - Concept Report W2.05 - Concept Report W2.05 - Preliminary (30% Level) Plans W2.05 - Finalize Structural Concept Reports / Plans W2.05 - Finalize Structural Concept Reports / Plans W2.05 - Submit Structural Concept Reports and Plans to GJV W2.05 - Submit Structural Concept Reports and Plans to GJV W2.05 - CDV Document Processing W2.05 - CDV T Review W2.05 - Preliminary 30% Plan Package W2.05 - Preliminary 30% Plan Package Submittat W2.05 - Preliminary (30% Level) Plan Package Submittat
W2.05- Eastbound I-70 W2.05- Eastbound I-70 W2.05-1020 W2.05.1000 W2.05.1010 W2.05.1030 W2.05.1050 W2.05.1050 W2.05.1060 W2.05.1070 W2.05.1110 W2.05.1110 W2.05.1170 W2.05.1170 W2.05.1120 W2.05.1240 W2.05.1220 W2.05.1220 W2.05.1220 W2.05.1220 W2.05.1280 W2.05.1300 W2.05.1310 W2.05.1310	W2.05 - Structural Concept Reports / Plans W2.05 - Roadway Alignment / Profile W2.05 - Concept Report W2.05 - Concept Report W2.05 - Concept Report W2.05 - Concept Plans W2.05 - Concept Plans W2.05 - Concept Plans W2.05 - Concept Report W2.05 - Prepare Concept Package W2.05 - Prepare Concept Package W2.05 - Finalize Structural Concept Reports / Plans W2.05 - Submit Structural Concept Reports and Plans to CJV W2.05 - CJV Document Processing W2.05 - Submit Structural Concept Reports and Plans to CDOT W2.05 - CDOT Review W2.05 - CDOT Review W2.05 - Comment Resolution Meeting (Optional) Ofrom Holly Bridge - Preliminary (30% Level) Plan Package W2.05 - QC / CJV / Interdiscipline W2.05 - Preliminary 30% Plan Package W2.05 - Preliminary 30% Plan Package W2.05 - Preliminary (30% Level) Plan Package W2.05 - Preliminary (30% Level) Plan Package Submittal W2.05 - CJV Document Processing W2.05 - Submit Preliminary (30% Level) Plan Package to CDOT	153 42 42 5 5 3 2 5 5 0 15 1 35 35 5 5 0 5 0 5 0 5 0 5 0 5 0 5 0 6 6 7 7 8 7 8 7 8 8 8 8 8 8 8 8 8 8 8 8	153 42 42 5 3 2 5 5 5 0 5 0 15 1 35 5 5 0 5 5 0 5 0 5 0 5 0 0 0 0 0 0 0 0 0 0 0 0 0	19-Dec-17 19-Dec-17 19-Dec-17 21-Dec-17 21-Dec-17 27-Dec-17 27-Dec-17 04-Jan-18 08-Jan-18 15-Jan-18 29-Jan-18 29-Jan-18 29-Dec-17 29-Dec-17 29-Dec-17 08-Jan-18 15-Jan-18	25-Jul-18 16-Feb-18 16-Feb-18 26-Dec-17 26-Dec-17 22-Dec-17 03-Jan-18 05-Jan-18 12-Jan-18 19-Jan-18 26-Jan-18 16-Feb-18 16-Feb-18 16-Feb-18 16-Feb-18 12-Jan-18	231 222 222 222 230 222 222 222 222 222 222	W2.05 - Structural Concept Reports / Plans W2.05 - Preliminary Geotechnical Report W2.05 - Preliminary Geotechnical Report W2.05 - Roadway Alignment / Profile W2.05 - Roadway Alignment / Profile W2.05 - Concept Plans W2.05 - Concept Report W2.05 - Concept Report W2.05 - Concept Report W2.05 - Prepare Concept Package W2.05 - Prepare Concept Reports / Plans W2.05 - Finalize Structural Concept Reports / Plans W2.05 - Finalize Structural Concept Reports and Plans to CJV W2.05 - Submit Structural Concept Reports and Plans to CJV W2.05 - CJV Document Processing W2.05 - Submit Structural Concept Reports and Plans to CDOT W2.05 - CDOT Review W2.05 - CDOT Review W2.05 - CDOT Review W2.05 - Preliminary 30% Plan Package W2.05 - Preliminary 30% Plan Package W2.05 - Finalize W2.05 - Finalize W2.05 - CJV Document Processing W2.05 - Submit Preliminary (30% Level) Plan Package to CDOT
W2.05- Eastbound I-70 f	W2.05 - CDOT Review W2.05 - Convent Resolution Meeting (Optional) W2.05 - Comment Resolution Plan Package W2.05 - Comment Resolution Plan Resolution Plan Package	153 42 42 42 5 5 3 2 5 5 0 15 1 35 35 5 5 0 5 5 5 5 5 5 5 5 5 5 5 5 5 5	153 42 42 5 3 2 5 5 5 0 15 1 35 5 5 0 5 5 0 5 5 6 7 8 8 9 9 9 9 9 9 9 9 9 9 9 9 9	19-Dec-17 19-Dec-17 19-Dec-17 21-Dec-17 21-Dec-17 27-Dec-17 27-Dec-17 04-Jan-18 08-Jan-18 15-Jan-18 29-Jan-18 29-Jan-18 29-Dec-17 29-Dec-17 29-Dec-17 08-Jan-18 15-Jan-18	25-Jul-18 16-Feb-18 16-Feb-18 26-Dec-17 26-Dec-17 22-Dec-17 03-Jan-18 05-Jan-18 12-Jan-18 19-Jan-18 26-Jan-18 16-Feb-18 16-Feb-18 16-Feb-18 12-Jan-18 12-Jan-18 16-Feb-18	231 222 222 222 230 222 222 222 222 222 222	W2.05 - Structural Concept Reports / Plans: W2.05 - Preliminary Geotechnical Report W2.05 - Conceptual Design / Layout W2.05 - Roadway Alignment / Profile W2.05 - Goncept Plans: W2.05 - Goncept Report W2.05 - Goncept Report W2.05 - Prepare Concept Package W2.05 - Prepare Concept Report W2.05 - Finalize Structural Concept Reports / Plans W2.05 - Finalize Structural Concept Reports And Plans to GJV W2.05 - Submit Structural Concept Reports and Plans to GJV W2.05 - Submit Structural Concept Reports and Plans to GJV W2.05 - Submit Structural Goncept Reports and Plans to CDGT W2.05 - Submit Structural Goncept Reports and Plans to CDGT W2.05 - CJV Decument Processing W2.05 - CDGT Review W2.05 - Preliminary 30% Plan Package W2.05 - Preliminary 30% Plan Package W2.05 - Finalize W2.05 - Finalize W2.05 - Finalize W2.05 - Finalize W2.05 - CJV Decument Processing
W2.05- Eastbound I-70 W2.05- Incomplete	W2.05 - Submit Structural Concept Reports / Plans W2.05 - Submit Structural Concept Reports / Plans W2.05 - Preliminary Geotechnical Report W2.05 - Roadway Alignment / Profile W2.05 - Concept Plans W2.05 - Concept Plans W2.05 - Concept Report W2.05 - Prepare Concept Package W2.05 - QC / CJV / Interdiscipline W2.05 - Submit Structural Concept Reports / Plans W2.05 - Submit Structural Concept Reports and Plans to CJV W2.05 - CJV Document Processing W2.05 - Submit Structural Concept Reports and Plans to CDOT W2.05 - CDOT Review W2.05 - Comment Resolution Meeting (Optional) W0.05 - Preliminary (30% Level) Plan Package W2.05 - QC / CJV / Interdiscipline W2.05 - Preliminary (30% Level) Plan Package W2.05 - Preliminary (30% Level) Plan Package W2.05 - Preliminary (30% Level) Plan Package W2.05 - Submit Preliminary (30% Level) Plan Package Submittal W2.05 - CJV Document Processing W2.05 - CJV Document Processing W2.05 - CDOT Review - 30% W2.05 - CDOT Review - 30% W2.05 - Comment Resolution Meeting (Optional)	153 42 42 42 5 3 2 5 5 5 0 15 1 35 35 5 5 0 15 1 15 1 15 1	153 42 42 5 3 2 5 5 5 0 5 0 15 1 35 5 5 0 15 1 15 1	19-Dec-17 19-Dec-17 19-Dec-17 21-Dec-17 21-Dec-17 27-Dec-17 27-Dec-17 04-Jan-18 08-Jan-18 15-Jan-18 29-Jan-18 29-Jan-18 29-Dec-17	25-Jul-18 16-Feb-18 16-Feb-18 26-Dec-17 26-Dec-17 22-Dec-17 03-Jan-18 05-Jan-18 19-Jan-18 19-Jan-18 26-Jan-18 16-Feb-18 16-Feb-18 16-Feb-18 19-Jan-18 19-Jan-18 19-Jan-18 16-Feb-18 16-Feb-18 16-Feb-18 16-Feb-18 16-Feb-18 16-Feb-18 16-Feb-18	231 222 222 222 230 222 222 222 222 222 222	W2.05 - Structural Concept Reports / Plans W2.05 - Preliminary Geotechnical Report W2.05 - Preliminary Geotechnical Report W2.05 - Roadway Alignment / Profile W2.05 - Roadway Alignment / Profile W2.05 - Concept Plans W2.05 - Concept Report W2.05 - Concept Report W2.05 - Concept Report W2.05 - Prepare Concept Package W2.05 - Prepare Concept Reports / Plans W2.05 - Finalize Structural Concept Reports / Plans W2.05 - Finalize Structural Concept Reports and Plans to CJV W2.05 - Submit Structural Concept Reports and Plans to CJV W2.05 - CJV Document Processing W2.05 - Submit Structural Concept Reports and Plans to CDOT W2.05 - CDOT Review W2.05 - CDOT Review W2.05 - CDOT Review W2.05 - Preliminary 30% Plan Package W2.05 - Preliminary 30% Plan Package W2.05 - Finalize W2.05 - Finalize W2.05 - CJV Document Processing W2.05 - Submit Preliminary (30% Level) Plan Package to CDOT
W2.05- Eastbound I-70 W2.05- Incomplete	W2.05 - CDOT Review W2.05 - Convent Resolution Meeting (Optional) W2.05 - Comment Resolution Plan Package W2.05 - Comment Resolution Plan Resolution Plan Package	153 42 42 5 5 3 2 5 5 0 15 1 35 35 5 5 0 5 0 5 0 5 0 5 0 5 0 5 0 6 6 7 7 8 7 8 7 8 8 8 8 8 8 8 8 8 8 8 8	153 42 42 5 3 2 5 5 5 0 5 0 15 1 35 5 5 0 15 1 15 1	19-Dec-17 19-Dec-17 19-Dec-17 21-Dec-17 21-Dec-17 27-Dec-17 27-Dec-17 04-Jan-18 08-Jan-18 15-Jan-18 29-Jan-18 29-Jan-18 29-Dec-17	25-Jul-18 16-Feb-18 16-Feb-18 26-Dec-17 26-Dec-17 22-Dec-17 03-Jan-18 05-Jan-18 12-Jan-18 19-Jan-18 26-Jan-18 16-Feb-18 16-Feb-18 16-Feb-18 12-Jan-18 12-Jan-18 16-Feb-18	231 222 222 222 230 222 222 222 222 222 222	W2.05 - Structural Concept Reports / Plans W2.05 - Preliminary Geotechnical Report W2.05 - Conceptual Design / Layout W2.05 - Roadway Alignment / Profile W2.05 - Goncept Plans W2.05 - Goncept Report W2.05 - Goncept Report W2.05 - Prepare Concept Package W2.05 - Prepare Concept Reports W2.05 - Finalize Structural Concept Reports / Plans W2.05 - Finalize Structural Concept Reports and Plans to GJV W2.05 - Submit Structural Concept Reports and Plans to GJV W2.05 - Submit Structural Concept Reports and Plans to GJV W2.05 - Submit Structural Concept Reports and Plans to CDOT W2.05 - CJV Document Processing W2.05 - CJV Document Resolution Meeting (Optional) W2.05 - Preliminary 30% Plan Package W2.05 - Preliminary (30% Level) Plan Package Submittat W2.05 - Finalize W2.05 - CJV Document Processing W2.05 - CJV Document Processing
W2.05- Eastbound I-70 f	W2.05 - CJV Document Processing W2.05 - Submit Structural Concept Reports / Plans W2.05 - CJV Document Resolution Meeting (Optional) W2.05 - CDOT Review W2.05 - Government (Optional) W2.05 - CJV Document Processing W2.05 - Concept Report W2.05 - Concept Report W2.05 - CJV Document Processing W2.05 - CJV Document Processing W2.05 - CJV Document Processing W2.05 - CJV Document Processing W2.05 - CJV Document Processing W2.05 - CJV Document Processing W2.05 - CJV Document Processing W2.05 - CJV Document Processing W2.05 - CJV Document Processing W2.05 - CJV Document Processing W2.05 - CJV Document Processing W2.05 - CDOT Review W2.05 - CJV Document Processing W2.05 - CDOT Review W2.05 - Solomit Structural Concept Reports and Plans to CDOT W2.05 - Solomit Structural Concept Reports and Plans to CDOT W2.05 - CDOT Review W2.05 - CDOT Review W2.05 - Solomit Preliminary (30% Level) Plan Package W2.05 - Solomit Preliminary (30% Level) Plan Package Submittal W2.05 - CJV Document Processing W2.05 - CJV Document Processing W2.05 - CJV Document Processing W2.05 - CDOT Review - 30% W2.05 - CDOT Review - 30% W2.05 - CDOT Review - 30% W2.05 - Comment Resolution Meeting (Optional)	153 42 42 42 5 3 2 5 5 0 5 0 15 1 35 35 5 5 0 15 1 35 1 35	153 42 42 5 3 2 5 5 5 0 5 0 15 1 35 5 5 0 15 1 35 5 5 6 6	19-Dec-17 19-Dec-17 19-Dec-17 21-Dec-17 21-Dec-17 27-Dec-17 27-Dec-17 04-Jan-18 08-Jan-18 15-Jan-18 29-Jan-18 29-Jan-18 29-Dec-17	25-Jul-18 16-Feb-18 16-Feb-18 26-Dec-17 26-Dec-17 22-Dec-17 03-Jan-18 05-Jan-18 19-Jan-18 19-Jan-18 26-Jan-18 16-Feb-18 16-Feb-18 16-Feb-18 19-Jan-18 19-Jan-18 19-Jan-18 16-Feb-18 16-Feb-18 16-Feb-18 16-Feb-18 16-Feb-18 16-Feb-18 16-Feb-18	231 222 222 222 230 222 222 222 222 222 222	
W2.05- Eastbound I-70 f	W2.05 - Concept Reports / Plans W2.05 - Government Processing W2.05 - Submit Structural Concept Reports / Plans W2.05 - Concept Plans W2.05 - Concept Plans W2.05 - Concept Plans W2.05 - Concept Plans W2.05 - Concept Plans W2.05 - Concept Plans W2.05 - Concept Plans W2.05 - Concept Plans W2.05 - Prepare Concept Plans W2.05 - Prepare Concept Plans W2.05 - Prepare Structural Concept Reports / Plans W2.05 - Submit Structural Concept Reports and Plans to CJV W2.05 - Submit Structural Concept Reports and Plans to CJV W2.05 - CJV Document Processing W2.05 - Submit Structural Concept Reports and Plans to CDOT W2.05 - CDOT Review W2.05 - Comment Resolution Meeting (Optional) W2.05 - 30% Design W2.05 - Preliminary (30% Level) Plan Package W2.05 - Preliminary (30% Plan Package W2.05 - Preliminary (30% Level) Plan Package W2.05 - Preliminary (30% Level) Plan Package W2.05 - CJV Document Processing W2.05 - Submit Preliminary (30% Level) Plan Package Submittal W2.05 - CJV Document Processing W2.05 - Submit Preliminary (30% Level) Plan Package to CDOT W2.05 - CDOT Review - 30% W2.05 - Comment Resolution Meeting (Optional) Plan Package Pl	153 42 42 42 5 3 2 5 5 0 5 0 15 1 35 35 5 5 0 15 1 35 1 35	153 42 42 5 3 2 5 5 5 0 5 0 15 1 35 5 5 0 15 1 35 5 5 6 6	19-Dec-17 19-Dec-17 19-Dec-17 21-Dec-17 21-Dec-17 27-Dec-17 27-Dec-17 04-Jan-18 08-Jan-18 15-Jan-18 29-Jan-18 29-Jan-18 29-Dec-17	25-Jul-18 16-Feb-18 16-Feb-18 26-Dec-17 26-Dec-17 22-Dec-17 03-Jan-18 05-Jan-18 19-Jan-18 19-Jan-18 26-Jan-18 16-Feb-18 16-Feb-18 16-Feb-18 19-Jan-18 19-Jan-18 19-Jan-18 16-Feb-18 16-Feb-18 16-Feb-18 16-Feb-18 16-Feb-18 16-Feb-18 16-Feb-18	231 222 222 222 230 222 222 222 222 222 222	W2.05 - Structural Concept Reports / Plans: W2.05 - Preliminary Geotechnical Report W2.05 - Conceptual Design / Layout W2.05 - Roadway Alignment / Profile W2.05 - Goncept Plans: W2.05 - Goncept Report W2.05 - Goncept Report W2.05 - Preparte Concept Package W2.05 - Preparte Concept Package W2.05 - Finalize Structural Concept Reports / Plans W2.05 - Finalize Structural Concept Reports / Plans W2.05 - Submit Structural Concept Reports and Plans to CJV W2.05 - Submit Structural Concept Reports and Plans to CDOT W2.05 - Submit Structural Concept Reports and Plans to CDOT W2.05 - Submit Structural Concept Reports and Plans to CDOT W2.05 - CJV Decument Processing W2.05 - CDOT Review W2.05 - Preliminary 30% Plan Package W2.05 - Preliminary 30% Plan Package W2.05 - Finalize W2.05 - Finalize W2.05 - Finalize W2.05 - Finalize W2.05 - CJV Decument Processing
W2.05- Eastbound I-70 f	W2.05 - CJV Document Processing W2.05 - Submit Structural Concept Reports / Plans W2.05 - CJV Document Resolution Meeting (Optional) W2.05 - CDOT Review W2.05 - Government (Optional) W2.05 - CJV Document Processing W2.05 - Concept Report W2.05 - Concept Report W2.05 - CJV Document Processing W2.05 - CJV Document Processing W2.05 - CJV Document Processing W2.05 - CJV Document Processing W2.05 - CJV Document Processing W2.05 - CJV Document Processing W2.05 - CJV Document Processing W2.05 - CJV Document Processing W2.05 - CJV Document Processing W2.05 - CJV Document Processing W2.05 - CJV Document Processing W2.05 - CDOT Review W2.05 - CJV Document Processing W2.05 - CDOT Review W2.05 - Solomit Structural Concept Reports and Plans to CDOT W2.05 - Solomit Structural Concept Reports and Plans to CDOT W2.05 - CDOT Review W2.05 - CDOT Review W2.05 - Solomit Preliminary (30% Level) Plan Package W2.05 - Solomit Preliminary (30% Level) Plan Package Submittal W2.05 - CJV Document Processing W2.05 - CJV Document Processing W2.05 - CJV Document Processing W2.05 - CDOT Review - 30% W2.05 - CDOT Review - 30% W2.05 - CDOT Review - 30% W2.05 - Comment Resolution Meeting (Optional)	153 42 42 5 3 2 5 5 5 0 15 1 35 35 5 5 0 15 1 35 5 0 15 1 66 CEN	153 42 42 5 3 2 5 5 5 0 15 1 35 5 0 15 1 35 5 0 15 1 66	19-Dec-17 19-Dec-17 19-Dec-17 19-Dec-17 21-Dec-17 21-Dec-17 27-Dec-17 27-Dec-17 04-Jan-18 08-Jan-18 15-Jan-18 29-Jan-18 29-Jan-18 29-Dec-17 29-Dec-17 29-Dec-17 08-Jan-18 15-Jan-18 29-Jan-18 29-Jan-18	25-Jul-18 16-Feb-18 16-Feb-18 26-Dec-17 26-Dec-17 22-Dec-17 03-Jan-18 05-Jan-18 19-Jan-18 19-Jan-18 26-Jan-18 16-Feb-18 16-Feb-18 16-Feb-18 19-Jan-18 19-Jan-18 19-Jan-18 16-Feb-18 16-Feb-18 16-Feb-18 16-Feb-18 16-Feb-18 16-Feb-18 16-Feb-18	231 222 222 222 230 222 222 222 222 222 222	W2.05 - Structural Concept Reports / Plans
W2.05- Eastbound I-70 W2.05- Eastbound I-70 W2.05.1020 W2.05.1000 W2.05.1010 W2.05.1030 W2.05.1050 W2.05.1050 W2.05.1060 W2.05.1100 W2.05.1110 W2.05.1140 W2.05.1140 W2.05.1120 W2.05.1220 W2.05.1220 W2.05.1280 W2.05.1290 W2.05.1300 W2.05.1320 W2.05.1350 W2.05- Eastbound I-70 W2.05- I350 W2.05- Eastbound I-70 W2.05- I350 W2.05- Eastbound I-70 W2.05- I350 W2.05- Eastbound I-70 W2.05- Eastbound I-70	W2.05 - Concept Reports / Plans W2.05 - Government Processing W2.05 - Submit Structural Concept Reports / Plans W2.05 - Concept Plans W2.05 - Concept Plans W2.05 - Concept Plans W2.05 - Concept Plans W2.05 - Concept Plans W2.05 - Concept Plans W2.05 - Concept Plans W2.05 - Concept Plans W2.05 - Prepare Concept Plans W2.05 - Prepare Concept Plans W2.05 - Prepare Structural Concept Reports / Plans W2.05 - Submit Structural Concept Reports and Plans to CJV W2.05 - Submit Structural Concept Reports and Plans to CJV W2.05 - CJV Document Processing W2.05 - Submit Structural Concept Reports and Plans to CDOT W2.05 - CDOT Review W2.05 - Comment Resolution Meeting (Optional) W2.05 - 30% Design W2.05 - Preliminary (30% Level) Plan Package W2.05 - Preliminary (30% Plan Package W2.05 - Preliminary (30% Level) Plan Package W2.05 - Preliminary (30% Level) Plan Package W2.05 - CJV Document Processing W2.05 - Submit Preliminary (30% Level) Plan Package Submittal W2.05 - CJV Document Processing W2.05 - Submit Preliminary (30% Level) Plan Package to CDOT W2.05 - CDOT Review - 30% W2.05 - Comment Resolution Meeting (Optional) Plan Package Pl	153 42 42 5 5 3 2 5 5 5 0 15 1 35 35 5 5 0 15 1 35 5 0 5 0 15 1 66 CEN	153 42 42 5 3 2 5 5 5 0 15 1 35 5 0 15 1 35 5 0 15 1 36 1 42 42 42 5 42 42 5 42 42 5 42 42 42 42 42 42 42 42 42 42 42 42 42	19-Dec-17 19-Dec-17 19-Dec-17 19-Dec-17 21-Dec-17 21-Dec-17 27-Dec-17 27-Dec-17 04-Jan-18 08-Jan-18 15-Jan-18 29-Jan-18 29-Jan-18 29-Dec-17 29-Dec-17 29-Dec-17 08-Jan-18 15-Jan-18 29-Jan-18 29-Jan-18	25-Jul-18 16-Feb-18 16-Feb-18 26-Dec-17 26-Dec-17 22-Dec-17 03-Jan-18 05-Jan-18 19-Jan-18 19-Jan-18 26-Jan-18 16-Feb-18 16-Feb-18 16-Feb-18 19-Jan-18 19-Jan-18 19-Jan-18 16-Feb-18 16-Feb-18 16-Feb-18 16-Feb-18 16-Feb-18 16-Feb-18 16-Feb-18	231 222 222 222 230 222 222 222 222 222 222	

Activity ID		Activity Name	Orgl [Our Rem	Dur Start	Finish	Total			
							Float 20		31111	2018 2019 2020 2021 2022 2023 2024
■ w	/2.05.1120	W2.05 - 100% Design	66	66	22-Jan-18	23-Apr-18	238	40 13		W2.05:- 100% Design:
■ W	/2.05.1150	W2.05 - Final Geotechnical Report	5	5	22-Jan-18	26-Jan-18	232			It :W2.05:-:Final;Gebtechnical Report:
■ W	/2.05.1160	W2.05 - Roadway Geometry Check	3	3	22-Jan-18	24-Jan-18	232		1 1 1	W2.05:- Roadway Geometry Check
w W	/2.05.1130	W2.05 - Prepare 100% Design	10	10	05-Feb-18	16-Feb-18	222			II W2:05 - Prepare 100% Design
w W	/2.05.1190	W2.05 - Internal 60% Design Package	0	0		16-Feb-18	222		11111	♦ W2:05 - Internal 60% Design Package:
_ w	/2.05.1200	W2.05 - Independent Design Check	5	5	19-Feb-18	23-Feb-18	222			I W2.05:-Independent Design Check
<u></u> w	/2.05.1230	W2.05 - Comment Resolution Meeting	1	1	26-Feb-18	26-Feb-18	222			I :W2.05 -:Comment;Resolution Meeting;
_ w	/2.05.1330	W2.05 - Drawing Revisions (CADD)	3	3	01-Mar-18	05-Mar-18	222			I :W2.05 - Drawing Revisions (CADD):
_ w	/2.05.1340	W2.05 - Design Revisions	3	3	01-Mar-18		222			I W2.05 - Design Revisions
	/2.05.1360	W2.05 - Special Provisions	2	2			222		4-1-1-1	} W2.05 - Special Provisions
	/2.05.1370	W2.05 - 100% Plan Package	5	5			222			I : W2.05 - 100% :Plan :Package:
	/2.05.1380	W2.05 - QC / CJV / Interdiscipline	5	5			222			I: W2:05 - QC:/ CJV /: Interdiscipline:
	/2.05.1410	W2.05 - Final Design	5	5			222			I W2.05:- Final Design
	/2.05.1420	W2.05 - Submit Final (100% Level) Plan Package to CJ		0		26-Mar-18	222			♦ W2.05:- Submit Final (100% Level) Plan Package to CJV
	/2.05.1430	W2.05 - CJV Document Processing	4	4			222		$-\frac{1}{4} - \frac{1}{4} - \frac{1}{4} - \frac{1}{4} - \frac{1}{4}$	I W2.05CJV Document Processing
	/2.05.1440	W2.05 - Submit Final (100% Level) Plan Package to CD		0		30-Mar-18	222			♦ :W2.05;-:Submit Final (:100% Level) Plan Package to;CDOT;
	/2.05.1450	W2.05 - CDOT Review - 100%	15				238			□ W2:05 - CDOT Review - 100%
	/2.05.1480	W2.05 - Comment Resolution Meeting (Mandatory)	1	1	23-Apr-18		238			I W2.05:- Comment Resolution Meeting (Mandatory)
	/2.05.1460	m Holly Bridge - Release for Construction (RFC) W2.05 - Release for Construction (RFC)	65				231			W2.05 Release for Construction (RFC)
	/2.05.1460 /2.05.1470	W2.05 - Release for Construction (RFC) W2.05 - Design/Drawings Revisions	65				231			□ : W2.05 - Release for Construction (RFC)
	/2.05.1490	W2.05 - Design/Brawings Nevisions W2.05 - Update Special Provisions	5	5			243			W2.05 - Jesigh Provisions:
	/2.05.1490 /2.05.1500	W2.05 - Opdate Special Provisions W2.05 - RFC Documents	8	8			238			W2:05 - RFC Doduments
	/2.05.1510	W2.05 - QC / CJV / Interdiscipline	5			-	238			I W2.05 - QC / CJV / Interdiscipline
	/2.05.1540	W2.05 - Finalize RFC Package	10		, -		231			□ W2:05 - Finalize RFC Package
	/2.05.1550	W2.05 - Release for Construction (RFC) Submittal to CJ		0		19-Jun-18	231			◆ W2,05 - Release for Construction (RFC) Submittal to CJV
	/2.05.1560	W2.05 - CJV Document Processing	5	5			231			IL W2.05; -CJV Document Processing
	/2.05.1570	W2.05 - Release for Construction (RFC) Submittal to CE	OT 0	0		26-Jun-18	231			♦ W2.05 - Release for Construction (RFC) Submittal to CDQT
	/2.05.1580	W2.05 - CDOT Review - RFC	14	14	27-Jun-18		231			□ W2.05 - CDOT Review - RFC
w w	/2.05.1590	W2.05 - Comment Resolution Meeting	1	1	18-Jul-18	18-Jul-18	231			I. W2:05 - Comment Resolution Meeting:
w w	/2.05.1600	W2.05 - Acceptance	0	0		18-Jul-18	231	1-1-1-		♦ W2:05 - Acceptance
■ W	/2.05.1610	W2.05 - Final	5	5	19-Jul-18	25-Jul-18	231			. () . W2.05;- Final
■ W	/2.05.1620	W2.05 - RFC Documents to Field	0	0		25-Jul-18	231			. ♦ .W2.05:- RFC Documents to Field
W2.06 -	- Eastbound I-70 Holly	Street on-ramp	146	14	6 19-Dec-17	16-Jul-18	292			
W2.0	06 - Eastbound I-70 Ho	olly Street on-ramp - Structural Concept Reports / Pla	1S 42	42	2 19-Dec-17	16-Feb-18	222		111111	
<u></u> w	/2.06.1020	W2.06 -Structural Concept Reports / Plans	42	42	2 19-Dec-17	16-Feb-18	222			W2:06:-Structural;Concept Reports://Plans
<u></u> — w	/2.06.1000	W2.06 -Preliminary Geotechnical Report	5	5	19-Dec-17	26-Dec-17	222			W2.06:-Preliminary:Geotechnical Report
_ w	/2.06.1010	W2.06 -Conceptual Design / Layout	3	3	21-Dec-17	_	222		1 1 1 1 1	W2.06'-Conceptual Design / Layout
	/2.06.1030	W2.06 -Roadway Alignment / Profile	2	2			230			W2;06 - Roadway, Alignment / Profile
	/2.06.1040	W2.06 -Concept Plans	5	5	27-Dec-17		222		-1-1-1-1-1	W2.06 -Concept Plans
	/2.06.1050	W2.06 -Concept Report	5	5	27-Dec-17		222			W2.06 -Concept:Report
	/2.06.1060	W2.06 -Prepare Concept Package	2				222			W2.06 -Prepare Concept Package
	/2.06.1070	W2.06 -QC / CJV / Interdiscipline	5	5			222		1 1 1 1 1	I W2.06 +QC / CJV / Interdiscipline
	/2.06.1100	W2.06 -Finalize Structural Concept Reports / Plans	5	5			222			I W2.06 - Finalize Structural Concept Reports / Plans
- W	/2.06.1110	W2.06 -Submit Structural Concept Reports and Plans to	CJV 0	0		19-Jan-18	222			♦ W2,06-Submit Structural Concept Reports and Plans to CuV
S W	/2.06.1140	W2.06 -CJV Document Processing	5	5	22-Jan-18	26-Jan-18	222			I W2.06;-CJV Document Processing
	/2.06.1170	W2.06 -Submit Structural Concept Reports and Plans to		0		26-Jan-18	222		i i i i i	W2.06;-Submit Structural Concept Reports and Plans to CDOT: ■ W2.06;-Submit Structural Concept Reports and Plans to CDOT:
- ··	72.00.1170	W2.00 - Submit Structural Concept Neports and Flans to	CDC1 0	0		20-Jan-10	222		11117	▼ , w.z., uo, - Suurinii, Sit uutui ai Spiricepit, nepui is atiu i, ianis io, u.b.u.i.
■ W	/2.06.1180	W2.06 -CDOT Review	15	15	5 29-Jan-18	16-Feb-18	222		11111	□ W2:06-CDOT Review
w w	/2.06.1240	W2.06 -Comment Resolution Meeting (Optional)	1	1	16-Feb-18		222		11111	I W2:06 - Comment Resolution Meeting (Optional)
		olly Street on-ramp - Preliminary (30% Level) Plan Paci	cage 35	35						
	/2.06.1210	W2.06 -30% Design	35	35	29-Dec-17		231	1-1-1-		■ W2:06-30% Design
	/2.06.1220	W2.06 -Preliminary 30% Plan Package	5	5			231			W2.06 -Preliminary 30% Plan Package
■ W	/2.06.1270	W2.06 -QC / CJV / Interdiscipline	5	5	08-Jan-18	12-Jan-18	231		111111	I W2.06 ;QC / CJV / Interdiscipline
- W	/2.06.1280	W2.06 -Finalize	5	5	15-Jan-18	19-Jan-18	231			II. W2\06-Finalize\
w W	/2.06.1290	W2.06 -Preliminary (30% Level)Plan Package Submittal	0	0		19-Jan-18	231			♦ W2\06 - Preliminary (30% Level) Plan Package Submittal
	/2.06.1300	W2.06 -CJV Document Processing	5	5	22-Jan-18	26-Jan-18	231			
□ W	/2.06.1310	W2.06 -Submit Preliminary (30% Level)Plan Package to	CDOT 0	0		26-Jan-18	231		4	♦ W2.06-Submit Preliminary (30% Level) Plan Package to CDOT
										. In 1972, 1972, 2072, 2074, 2074, 2074, 2074, 2074, 2074, 2074, 2074, 2074, 2074, 2074, 2074, 2074, 2074, 2074
	/2.06.1320	W2.06 -CDOT Review	15	15			231			□ W2:06-CDOT Review
w W	/2.06.1350	W2.06 -Comment Resolution Meeting (Optional)	1	1	16-Feb-18	16-Feb-18	231	111	<u> </u>	II. W2:06 - Comment Resolution Meeting (Optional)
Remaining Level of	Effort Re	emaining Work				<u></u> -				(501)
			CE	:NTI	RAL 70					Central 70
Actual Level of Effor		itical Remaining Work			36 of 399					Front Range
Actual Work	◆ Mile	lestone	TA	-	All Activities					Mobility Group
								Ш		Moshing Group

	Activity Name	Orgl Dur	Rem Dur	Start	Finish	Total Float 2017	7 2018 2019 2020 2021 2022 2023 207
W2.06 - Eastbound I-	70 Holly Street on-ramp - Final (100% Level) Plan Package	66	66	22-Jan-18	23-Apr-18	292	<u> </u>
W 2.06.1120	W2.06 -100% Design	66	66	22-Jan-18	23-Apr-18	292	W2.06:-100%;Design
W 2.06.1150	W2.06 -Final Geotechnical Report	5	5	22-Jan-18	26-Jan-18	232	I W2.06-Final Geotechnical Report
W 2.06.1160	W2.06 -Roadway Geometry Check	3	3	22-Jan-18	24-Jan-18	232	I W2.06-Roadway Geometry Check
W 2.06.1130	W2.06 -Prepare 100% Design	10	10	05-Feb-18	16-Feb-18	222	II. W2:06-Prepare 100%:Design
W 2.06.1190	W2.06 -Internal 60% Design Package	0	0		16-Feb-18	222	♦ W2:06 : Internal 60%; Design Package
W 2.06.1200	W2.06 -Independent Design Check	5	5	19-Feb-18	23-Feb-18	222	I W2.06-Independent Design Check
W2.06.1230	W2.06 -Comment Resolution Meeting	1	1	26-Feb-18	26-Feb-18	222	■ W2.06 - Comment Resolution Meeting
W2.06.1330	W2.06 -Drawing Revisions (CADD)	3	3	01-Mar-18	05-Mar-18	222	I W2.06 - Drawing Revisions (CADD)
■ W2.06.1340	W2.06 -Design Revisions	3	3	01-Mar-18	05-Mar-18	222	I W2.06 -Design;Revisións;
W2.06.1360	W2.06 -Special Provisions	2	2	02-Mar-18	05-Mar-18	222	J W2.06 - Special Provisions
■ W2.06.1370	W2.06 -100% Plan Package	5	5	06-Mar-18	12-Mar-18	222	: I : W2.06 ÷100% Plan Package
W2.06.1380	W2.06 -QC / CJV / Interdiscipline	5	5	13-Mar-18	19-Mar-18	222	II. W2:06 -QC / CJV//Interdiscipline
■ W2.06.1410	W2.06 -Final Design	5	5	20-Mar-18	26-Mar-18	222	I. W2.06Final Design
W2.06.1420	W2.06 -Submit Final (100% Level) Plan Package to CJV	0	0		26-Mar-18	222	. ♦ W2:06-\$ubmit Final (100%;Level) Plan Package to CJV
W 2.06.1430	W2.06 -CJV Document Processing	4	4	27-Mar-18	30-Mar-18	222	■ W2.06-CJV Dacument Processing
W 2.06.1440	W2.06 -Submit Final (100% Level) Plan Package to CDOT	0	0		30-Mar-18	222	. W2.06;-Submit Final;(100%;Level);Plan;Package to CDOT:
W2.06.1450	W2.06 - CDOT Review - 100%	15	15	02-Apr-18	20-Apr-18	292	□ W2.06 - CDOT Review - 100%
W2.06.1480	W2.06 -Comment Resolution Meeting (Mandatory)	1	1	23-Apr-18	23-Apr-18	292	I W2:06-Comment Resolution Meeting (Mandatory)
	70 Holly Street on-ramp - Release for Construction (RFC)	58	58	24-Apr-18	16-Jul-18	292	
W2.06.1460	W2.06 -Release for Construction (RFC)	58	58	24-Apr-18	16-Jul-18	292	W2.06 -Release for Construction (RFC)
W2.06.1470	W2.06 -Design/Drawings Revisions	10	10	24-Apr-18	07-May-18	292	□ W2.06 -Design/Drawings Revisions
W2.06.1490	W2.06 -Update Special Provisions	5	5	24-Apr-18	30-Apr-18	297	W2.06 - Update Special Provisions
W2.06.1500	W2.06 -RFC Documents	8	8	08-May-18	17-May-18	292	□ W2:06 -RFC Documents
W2.06.1510	W2.06 -QC / CJV / Interdiscipline	5	5	18-May-18	24-May-18	292	II W2,06-QC / CJV / Interdiscipline
W2.06.1540	W2.06 - Finalize RFC Package	10	10	25-May-18	08-Jun-18	292	
■ W2.06.1550	W2.06 -Release for Construction (RFC) Submittal to CJV	0	0		08-Jun-18	292	W2.06 -Release for Construction (RFC) Submittal to CJV.
W2.06.1560	W2.06 -CJV Document Processing	5	5	11-Jun-18	15-Jun-18	292	II W2:06 -CJV Document Processing
W2.06.1570	W2.06 -Release for Construction (RFC) Submittal to CDOT	0	0		15-Jun-18	292	➤ W2:06 -Release for Construction (RFC) Submittal to CDOT
W2.06.1580	W2.06 CDOT Review - RFC	14	14	18-Jun-18	06-Jul-18	292	□ W2.06 CDOT Review - RFC
W2.06.1590	W2.06 -Comment Resolution Meeting	1	1	09-Jul-18	09-Jul-18	292	I W2.06 -Comment Resolution Meeting:
W2.06.1600	W2.06 -Acceptance	0	0		09-Jul-18	292	♦ W2.06 -Acceptance:
W2.06.1610	W2.06 -Final	5	5	10-Jul-18	16-Jul-18	292	II W2.06 +Final
W2.06.1620	W2.06 -RFC Documents to Field	0	0	10.0	16-Jul-18	292	
W2.07 - Westbound I-70	to nony Briage	146	146	19-Dec-17	16-Jul-18	292	
WO 07 We still some it	70 to Halle Bridge Observed Consent Broads / Bloom	10	40	10 Dec 17	10 Fab 10	000	
	-70 to Holly Bridge - Structural Concept Reports / Plans	42	42	19-Dec-17	16-Feb-18	222	WG/07/ Structural/Concest Booker/ Plans
W2.07.1020	W2.07 -Structural Concept Reports / Plans	42	42	19-Dec-17	16-Feb-18	222	W2:07 - Structural: Concept Reports: / Plans
W2.07.1020 W2.07.1000	W2.07 -Structural Concept Reports / Plans W2.07 -Preliminary Geotechnical Report	42 5	42 5	19-Dec-17 19-Dec-17	16-Feb-18 26-Dec-17	222 222	W2.07 - Preliminary Geotechnical Report
W2.07.1020 W2.07.1000 W2.07.1030	W2.07 -Structural Concept Reports / Plans W2.07 -Preliminary Geotechnical Report W2.07 -Roadway Alignment / Profile	42 5 2	42 5 2	19-Dec-17 19-Dec-17 19-Dec-17	16-Feb-18 26-Dec-17 20-Dec-17	222 222 232	II W2.07 -Preliminary Geotechnical Report II W2.07 -Roadway Alignment / Profile
W2.07.1020 W2.07.1000 W2.07.1030 W2.07.1010	W2.07 -Structural Concept Reports / Plans W2.07 -Preliminary Geotechnical Report W2.07 -Roadway Align ment / Profile W2.07 -Conceptual Design / Layout	42 5 2 3	42 5 2 3	19-Dec-17 19-Dec-17 19-Dec-17 21-Dec-17	16-Feb-18 26-Dec-17 20-Dec-17 26-Dec-17	222 222 232 222	II W2.07 - Preliminary Geotechnical Report II W2.07 - Roadway Alignment / Profile II W2.07 - Conceptual Design / Layout
W2.07.1020 W2.07.1000 W2.07.1030 W2.07.1010 W2.07.1040	W2.07 -Structural Concept Reports / Plans W2.07 -Preliminary Geotechnical Report W2.07 -Roadway Alignment / Profile W2.07 -Conceptual Design / Layout W2.07 -Concept Plans	42 5 2 3 5	42 5 2 3 5	19-Dec-17 19-Dec-17 19-Dec-17 21-Dec-17 27-Dec-17	16-Feb-18 26-Dec-17 20-Dec-17 26-Dec-17 03-Jan-18	222 222 232 222 222	II W2.07 - Preliminary Geotechnical Report II W2.07 - Roadway Alignment / Profile II W2.07 - Conceptual Design / Layout II W2.07 - Concept Plans
W2.07.1020 W2.07.1000 W2.07.1030 W2.07.1010 W2.07.1040 W2.07.1050	W2.07 -Structural Concept Reports / Plans W2.07 -Preliminary Geotechnical Report W2.07 -Roadway Alignment / Profile W2.07 -Conceptual Design / Layout W2.07 -Concept Plans W2.07 -Concept Report	42 5 2 3 5 5	42 5 2 3 5 5	19-Dec-17 19-Dec-17 19-Dec-17 21-Dec-17 27-Dec-17 27-Dec-17	16-Feb-18 26-Dec-17 20-Dec-17 26-Dec-17 03-Jan-18 03-Jan-18	222 222 232 222 222 222	I W2.07 - Preliminary Geotechnical Report I W2.07 - Roadway Alignment / Profile I W2.07 - Conceptual Design / Layout I W2.07 - Concept Plans I W2.07 - Concept Report
W2.07.1020 W2.07.1000 W2.07.1030 W2.07.1010 W2.07.1040 W2.07.1050 W2.07.1060	W2.07 -Structural Concept Reports / Plans W2.07 -Preliminary Geotechnical Report W2.07 -Roadway Alignment / Profile W2.07 -Conceptual Design / Layout W2.07 -Concept Plans W2.07 -Concept Report W2.07 -Prepare Concept Package	42 5 2 3 5 5 5	42 5 2 3 5 5 5	19-Dec-17 19-Dec-17 19-Dec-17 21-Dec-17 27-Dec-17 27-Dec-17 04-Jan-18	16-Feb-18 26-Dec-17 20-Dec-17 26-Dec-17 03-Jan-18 03-Jan-18 05-Jan-18	222 222 232 222 222 222 222 222	
W2.07.1020 W2.07.1000 W2.07.1030 W2.07.1010 W2.07.1040 W2.07.1050 W2.07.1060 W2.07.1070	W2.07 -Structural Concept Reports / Plans W2.07 -Preliminary Geotechnical Report W2.07 -Roadway Alignment / Profile W2.07 -Conceptual Design / Layout W2.07 -Concept Plans W2.07 -Concept Report W2.07 -Prepare Concept Package W2.07 -QC / CJV / Interdiscipline	42 5 2 3 5 5 5 2	42 5 2 3 5 5 5 2	19-Dec-17 19-Dec-17 19-Dec-17 21-Dec-17 27-Dec-17 27-Dec-17 04-Jan-18 08-Jan-18	16-Feb-18 26-Dec-17 20-Dec-17 26-Dec-17 03-Jan-18 03-Jan-18 05-Jan-18 12-Jan-18	222 222 232 222 222 222 222 222 222	
W2.07.1020 W2.07.1000 W2.07.1030 W2.07.1010 W2.07.1040 W2.07.1050 W2.07.1060 W2.07.1070 W2.07.1100	W2.07 -Structural Concept Reports / Plans W2.07 -Preliminary Geotechnical Report W2.07 -Roadway Alignment / Profile W2.07 -Conceptual Design / Layout W2.07 -Concept Plans W2.07 -Concept Report W2.07 -Prepare Concept Package W2.07 -QC / CJV / Interdiscipline W2.07 -Finalize Structural Concept Reports / Plans	42 5 2 3 5 5 2 5 5	42 5 2 3 5 5 5 2 2 5	19-Dec-17 19-Dec-17 19-Dec-17 21-Dec-17 27-Dec-17 27-Dec-17 04-Jan-18	16-Feb-18 26-Dec-17 20-Dec-17 26-Dec-17 03-Jan-18 03-Jan-18 05-Jan-18 12-Jan-18	222 222 232 222 222 222 222 222 222 222	W2.07 - Preliminary: Geotechnical Report W2.07 - Roadway: Alignime int / Profile W2.07 - Conceptual Design / Layout W2.07 - Concept: Plans W2.07 - Concept: Plans W2.07 - Concept: Report W2.07 - Prepare Concept: Package W2.07 - Prepare Co
W2.07.1020 W2.07.1000 W2.07.1030 W2.07.1010 W2.07.1040 W2.07.1050 W2.07.1060 W2.07.1070	W2.07 -Structural Concept Reports / Plans W2.07 -Preliminary Geotechnical Report W2.07 -Roadway Alignment / Profile W2.07 -Conceptual Design / Layout W2.07 -Concept Plans W2.07 -Concept Report W2.07 -Prepare Concept Package W2.07 -QC / CJV / Interdiscipline	42 5 2 3 5 5 5 2	42 5 2 3 5 5 5 2	19-Dec-17 19-Dec-17 19-Dec-17 21-Dec-17 27-Dec-17 27-Dec-17 04-Jan-18 08-Jan-18	16-Feb-18 26-Dec-17 20-Dec-17 26-Dec-17 03-Jan-18 03-Jan-18 05-Jan-18 12-Jan-18	222 222 232 222 222 222 222 222 222	
W2.07.1020 W2.07.1000 W2.07.1030 W2.07.1010 W2.07.1040 W2.07.1050 W2.07.1060 W2.07.1070 W2.07.1110	W2.07 -Structural Concept Reports / Plans W2.07 -Preliminary Geotechnical Report W2.07 -Roadway Alignment / Profile W2.07 -Conceptual Design / Layout W2.07 -Concept Plans W2.07 -Concept Report W2.07 -Prepare Concept Package W2.07 -QC / CJV / Interdiscipline W2.07 -Finalize Structural Concept Reports / Plans W2.07 -Submit Structural Concept Reports and Plans to CJV	42 5 2 3 5 5 2 5 5	42 5 2 3 5 5 2 5 5 0	19-Dec-17 19-Dec-17 19-Dec-17 21-Dec-17 27-Dec-17 27-Dec-17 04-Jan-18 08-Jan-18 15-Jan-18	16-Feb-18 26-Dec-17 20-Dec-17 26-Dec-17 03-Jan-18 03-Jan-18 12-Jan-18 19-Jan-18	222 222 232 222 222 222 222 222 222 222	
W2.07.1020 W2.07.1000 W2.07.1030 W2.07.1010 W2.07.1040 W2.07.1050 W2.07.1060 W2.07.1070 W2.07.1100 W2.07.1110	W2.07 -Structural Concept Reports / Plans W2.07 -Preliminary Geotechnical Report W2.07 -Roadway Alignment / Profile W2.07 -Conceptual Design / Layout W2.07 -Concept Plans W2.07 -Concept Report W2.07 -Prepare Concept Package W2.07 -QC / CJV / Interdiscipline W2.07 -Finalize Structural Concept Reports / Plans W2.07 -Submit Structural Concept Reports and Plans to CJV W2.07 -CJV Document Processing	42 5 2 3 5 5 5 2 5 5	42 5 2 3 5 5 5 2 2 5	19-Dec-17 19-Dec-17 19-Dec-17 21-Dec-17 27-Dec-17 27-Dec-17 04-Jan-18 08-Jan-18	16-Feb-18 26-Dec-17 20-Dec-17 26-Dec-17 03-Jan-18 03-Jan-18 05-Jan-18 12-Jan-18 19-Jan-18	222 222 232 222 222 222 222 222 222 222	
W2.07.1020 W2.07.1000 W2.07.1030 W2.07.1010 W2.07.1040 W2.07.1050 W2.07.1060 W2.07.1070 W2.07.1110	W2.07 -Structural Concept Reports / Plans W2.07 -Preliminary Geotechnical Report W2.07 -Roadway Alignment / Profile W2.07 -Conceptual Design / Layout W2.07 -Concept Plans W2.07 -Concept Report W2.07 -Prepare Concept Package W2.07 -QC / CJV / Interdiscipline W2.07 -Finalize Structural Concept Reports / Plans W2.07 -Submit Structural Concept Reports and Plans to CJV	42 5 2 3 5 5 2 5 5 0	42 5 2 3 5 5 2 5 5 0	19-Dec-17 19-Dec-17 19-Dec-17 21-Dec-17 27-Dec-17 27-Dec-17 04-Jan-18 08-Jan-18 15-Jan-18	16-Feb-18 26-Dec-17 20-Dec-17 26-Dec-17 03-Jan-18 03-Jan-18 12-Jan-18 19-Jan-18	222 222 232 222 222 222 222 222 222 222	
W2.07.1020 W2.07.1000 W2.07.1030 W2.07.1010 W2.07.1040 W2.07.1050 W2.07.1060 W2.07.1070 W2.07.1100 W2.07.1110	W2.07 -Structural Concept Reports / Plans W2.07 -Preliminary Geotechnical Report W2.07 -Roadway Alignment / Profile W2.07 -Conceptual Design / Layout W2.07 -Concept Plans W2.07 -Concept Report W2.07 -Prepare Concept Package W2.07 -QC / CJV / Interdiscipline W2.07 -Finalize Structural Concept Reports / Plans W2.07 -Submit Structural Concept Reports and Plans to CJV W2.07 -CJV Document Processing	42 5 2 3 5 5 2 5 5 0	42 5 2 3 5 5 2 5 5 0	19-Dec-17 19-Dec-17 19-Dec-17 21-Dec-17 27-Dec-17 27-Dec-17 04-Jan-18 08-Jan-18 15-Jan-18	16-Feb-18 26-Dec-17 20-Dec-17 26-Dec-17 03-Jan-18 03-Jan-18 05-Jan-18 12-Jan-18 19-Jan-18	222 222 232 222 222 222 222 222 222 222	
W2.07.1020 W2.07.1000 W2.07.1030 W2.07.1010 W2.07.1040 W2.07.1050 W2.07.1060 W2.07.1070 W2.07.1110 W2.07.1110 W2.07.1110	W2.07 -Structural Concept Reports / Plans W2.07 -Preliminary Geotechnical Report W2.07 -Roadway Alignment / Profile W2.07 -Conceptual Design / Layout W2.07 -Concept Plans W2.07 -Concept Report W2.07 -Prepare Concept Package W2.07 -QC / CJV / Interdiscipline W2.07 -Finalize Structural Concept Reports / Plans W2.07 -Submit Structural Concept Reports and Plans to CJV W2.07 -CJV Document Processing W2.07 -Submit Structural Concept Reports and Plans to CDOT	42 5 2 3 5 5 2 5 5 0	42 5 2 3 5 5 2 5 5 0	19-Dec-17 19-Dec-17 19-Dec-17 21-Dec-17 27-Dec-17 27-Dec-17 04-Jan-18 08-Jan-18 15-Jan-18	16-Feb-18 26-Dec-17 20-Dec-17 26-Dec-17 03-Jan-18 03-Jan-18 12-Jan-18 19-Jan-18 19-Jan-18	222 222 232 222 222 222 222 222 222 222	W2:07:-Preliminary:Geotechnical Report
W2.07.1020 W2.07.1000 W2.07.1030 W2.07.1010 W2.07.1040 W2.07.1050 W2.07.1060 W2.07.1070 W2.07.1100 W2.07.1110 W2.07.1110 W2.07.1140 W2.07.1170 W2.07.1180 W2.07.1240	W2.07 -Structural Concept Reports / Plans W2.07 -Preliminary Geotechnical Report W2.07 -Roadway Alignment / Profile W2.07 -Conceptual Design / Layout W2.07 -Concept Plans W2.07 -Concept Report W2.07 -Prepare Concept Package W2.07 -QC / CJV / Interdiscipline W2.07 -Finalize Structural Concept Reports / Plans W2.07 -Submit Structural Concept Reports and Plans to CJV W2.07 -CJV Document Processing W2.07 -Submit Structural Concept Reports and Plans to CDOT W2.07 -CDOT Review W2.07 -CDOT Review W2.07 -Comment Resolution Meeting (Optional)	42 5 2 3 5 5 2 5 5 0	42 5 2 3 5 5 2 5 5 0	19-Dec-17 19-Dec-17 19-Dec-17 21-Dec-17 27-Dec-17 27-Dec-17 04-Jan-18 08-Jan-18 15-Jan-18	16-Feb-18 26-Dec-17 20-Dec-17 26-Dec-17 03-Jan-18 03-Jan-18 12-Jan-18 19-Jan-18 19-Jan-18 26-Jan-18 26-Jan-18	222 222 232 222 222 222 222 222 222 222	
W2.07.1020 W2.07.1000 W2.07.1030 W2.07.1010 W2.07.1040 W2.07.1050 W2.07.1060 W2.07.1070 W2.07.1100 W2.07.1110 W2.07.1110 W2.07.1140 W2.07.1170 W2.07.1180 W2.07.1240	W2.07 -Structural Concept Reports / Plans W2.07 -Preliminary Geotechnical Report W2.07 -Roadway Alignment / Profile W2.07 -Conceptual Design / Layout W2.07 -Concept Plans W2.07 -Concept Report W2.07 -Prepare Concept Package W2.07 -QC / CJV / Interdiscipline W2.07 -Finalize Structural Concept Reports / Plans W2.07 -Submit Structural Concept Reports and Plans to CJV W2.07 -CJV Document Processing W2.07 -Submit Structural Concept Reports and Plans to CDOT W2.07 -CDOT Review	42 5 2 3 5 5 5 2 5 5 0	42 5 2 3 5 5 2 5 5 0 5 0	19-Dec-17 19-Dec-17 19-Dec-17 21-Dec-17 27-Dec-17 27-Dec-17 04-Jan-18 08-Jan-18 15-Jan-18 22-Jan-18	16-Feb-18 26-Dec-17 20-Dec-17 26-Dec-17 03-Jan-18 03-Jan-18 12-Jan-18 19-Jan-18 19-Jan-18 26-Jan-18 26-Jan-18	222 222 232 222 222 222 222 222 222 222	W2.07 - Preliminary: Geotechnical Report W2.07 - Roadway: Alignment / Profile W2.07 - Conceptual Design / Layout W2.07 - Concept: Plans
W2.07.1020 W2.07.1000 W2.07.1030 W2.07.1010 W2.07.1040 W2.07.1050 W2.07.1060 W2.07.1070 W2.07.1100 W2.07.1110 W2.07.1140 W2.07.1170 W2.07.1170 W2.07.1180 W2.07.1240 W2.07- Westbound I	W2.07 -Structural Concept Reports / Plans W2.07 -Preliminary Geotechnical Report W2.07 -Roadway Alignment / Profile W2.07 -Conceptual Design / Layout W2.07 -Concept Plans W2.07 -Concept Report W2.07 -Prepare Concept Package W2.07 -QC / CJV / Interdiscipline W2.07 -Finalize Structural Concept Reports / Plans W2.07 -Submit Structural Concept Reports and Plans to CJV W2.07 -CJV Document Processing W2.07 -Submit Structural Concept Reports and Plans to CDOT W2.07 -CDOT Review W2.07 -Comment Resolution Meeting (Optional)	42 5 2 3 5 5 5 2 5 5 0 5 0	42 5 2 3 5 5 5 2 5 0 5 0	19-Dec-17 19-Dec-17 19-Dec-17 21-Dec-17 27-Dec-17 27-Dec-17 04-Jan-18 08-Jan-18 15-Jan-18 22-Jan-18	16-Feb-18 26-Dec-17 20-Dec-17 26-Dec-17 03-Jan-18 03-Jan-18 12-Jan-18 19-Jan-18 19-Jan-18 19-Jan-18 19-Jan-18 16-Feb-18	222 222 232 222 222 222 222 222 222 222	
W2.07.1020 W2.07.1000 W2.07.1030 W2.07.1010 W2.07.1040 W2.07.1050 W2.07.1060 W2.07.1070 W2.07.1100 W2.07.1110 W2.07.1140 W2.07.1170 W2.07.1180 W2.07.1240 W2.07-Westbound I	W2.07 -Structural Concept Reports / Plans W2.07 -Preliminary Geotechnical Report W2.07 -Roadway Alignment / Profile W2.07 -Conceptual Design / Layout W2.07 -Concept Plans W2.07 -Concept Report W2.07 -Prepare Concept Package W2.07 -QC / CJV / Interdiscipline W2.07 -Finalize Structural Concept Reports / Plans W2.07 -Submit Structural Concept Reports and Plans to CJV W2.07 -CJV Document Processing W2.07 -Submit Structural Concept Reports and Plans to CDOT W2.07 -CDOT Review W2.07 -Comment Resolution Meeting (Optional) -70 to Holly Bridge - Preliminary (30% Level) Plan Package W2.07 -30% Design	42 5 2 3 5 5 5 2 5 5 0 5 0 15 1 35 35 35	42 5 2 3 5 5 5 2 5 0 5 0	19-Dec-17 19-Dec-17 21-Dec-17 27-Dec-17 27-Dec-17 04-Jan-18 08-Jan-18 15-Jan-18 22-Jan-18 29-Jan-18	16-Feb-18 26-Dec-17 20-Dec-17 26-Dec-17 03-Jan-18 03-Jan-18 12-Jan-18 19-Jan-18 19-Jan-18 26-Jan-18 16-Feb-18 16-Feb-18 16-Feb-18	222 222 232 222 222 222 222 222	W2.07 - Preliminary: Geotechnical Report W2.07 - Roadway: Alignment / Profile W2.07 - Conceptual Design / Layout W2.07 - Concept: Plans
W2.07.1020 W2.07.1000 W2.07.1030 W2.07.1010 W2.07.1040 W2.07.1050 W2.07.1060 W2.07.1070 W2.07.1100 W2.07.1110 W2.07.1110 W2.07.1140 W2.07.1170 W2.07.1240 W2.07.1240 W2.07.1220	W2.07 -Structural Concept Reports / Plans W2.07 -Preliminary Geotechnical Report W2.07 -Roadway Alignment / Profile W2.07 -Conceptual Design / Layout W2.07 -Concept Plans W2.07 -Concept Report W2.07 -Prepare Concept Package W2.07 -QC / CJV / Interdiscipline W2.07 -Finalize Structural Concept Reports / Plans W2.07 -Submit Structural Concept Reports and Plans to CJV W2.07 -CJV Document Processing W2.07 -Submit Structural Concept Reports and Plans to CDOT W2.07 -CDOT Review W2.07 -CDOT Review W2.07 -Comment Resolution Meeting (Optional) -70 to Holly Bridge - Preliminary (30% Level) Plan Package W2.07 -Preliminary 30% Plan Package	42 5 2 3 5 5 5 6 7 9 9 15 1 35 35 5 5 6 7 8 9 9 9 9 9 9 9 9 9 9 9 9 9	42 5 2 3 5 5 5 2 5 0 5 0 15 1 35 35 5 5	19-Dec-17 19-Dec-17 19-Dec-17 21-Dec-17 27-Dec-17 27-Dec-17 04-Jan-18 08-Jan-18 15-Jan-18 22-Jan-18 29-Jan-18 16-Feb-18 29-Dec-17 29-Dec-17	16-Feb-18 26-Dec-17 20-Dec-17 26-Dec-17 03-Jan-18 03-Jan-18 12-Jan-18 19-Jan-18 19-Jan-18 26-Jan-18 16-Feb-18 16-Feb-18 16-Feb-18 16-Feb-18 05-Jan-18	222 222 232 222 222 222 222 222	II W2.07 - Preliminary Geotechnical Report II W2.07 - Roadway Alignment / Profile II W2.07 - Conceptual Design / Layout II W2.07 - Concept Plans II W2.07 - Concept Report II W2.07 - Prepare Concept Package II W2.07 - Prepare Concept Report II W2.07 - Finalize Structural Concept Reports / Plans II W2.07 - Finalize Structural Concept Reports and Plans to CJV II W2.07 - CJV Document Processing II W2.07 - Submit Structural Concept Reports and Plans to CDOT II W2.07 - CDOT Review II W2.07 - Comment Resolution Meeting (Optional) II W2.07 - Preliminary 30% Plan Package
W2.07.1020 W2.07.1000 W2.07.1030 W2.07.1010 W2.07.1040 W2.07.1050 W2.07.1060 W2.07.1070 W2.07.1100 W2.07.1110 W2.07.1140 W2.07.1170 W2.07.1240 W2.07.1240 W2.07.1210 W2.07.1220 W2.07.1270	W2.07 -Structural Concept Reports / Plans W2.07 -Preliminary Geotechnical Report W2.07 -Roadway Alignment / Profile W2.07 -Conceptual Design / Layout W2.07 -Concept Plans W2.07 -Concept Report W2.07 -Prepare Concept Package W2.07 -QC / CJV / Interdiscipline W2.07 -Finalize Structural Concept Reports / Plans W2.07 -Submit Structural Concept Reports and Plans to CJV W2.07 -CJV Document Processing W2.07 -Submit Structural Concept Reports and Plans to CDOT W2.07 -CDOT Review W2.07 -CDOT Review W2.07 -Comment Resolution Meeting (Optional) -70 to Holly Bridge - Preliminary (30% Level) Plan Package W2.07 -Preliminary 30% Plan Package W2.07 -Preliminary 30% Plan Package	42 5 2 3 5 5 5 6 0 5 0 15 1 35 35 5 5	42 5 2 3 5 5 5 6 0 15 1 35 35 5 5	19-Dec-17 19-Dec-17 19-Dec-17 21-Dec-17 27-Dec-17 27-Dec-17 04-Jan-18 08-Jan-18 15-Jan-18 22-Jan-18 29-Jan-18 16-Feb-18 29-Dec-17 29-Dec-17 08-Jan-18	16-Feb-18 26-Dec-17 20-Dec-17 26-Dec-17 03-Jan-18 03-Jan-18 12-Jan-18 19-Jan-18 19-Jan-18 26-Jan-18 16-Feb-18 16-Feb-18 16-Feb-18 16-Feb-18 16-Feb-18 16-Fab-18 16-Fab-18	222 222 232 222 222 222 222 222	II W2:07 - Preliminary: Geotechnical Report II W2:07 - Readway: Alignment: / Profile II W2:07 - Conceptual Design / Layout II W2:07 - Concept: Plans II W2:07 - Concept: Report II W2:07 - Prepare Concept: Package II W2:07 - Prepare Concept: Reports / Plans II W2:07 - Finalize: Structural Concept: Reports / Plans W2:07 - Submit Structural Concept Reports and Plans to CJV II W2:07 - CJV Document Processing: W2:07 - Submit Structural Concept: Reports and Plans to CDOT II W2:07 - CDOT Review: II W2:07 - Comment Resolution Meeting (Optional) II W2:07 - Preliminary 30% Plan Package II W2:07 - QC / GJV / Interdiscipline
W2.07.1020 W2.07.1000 W2.07.1030 W2.07.1010 W2.07.1040 W2.07.1050 W2.07.1060 W2.07.1070 W2.07.1100 W2.07.1110 W2.07.1140 W2.07.1170 W2.07.120 W2.07.1220 W2.07.1220 W2.07.1280	W2.07 -Structural Concept Reports / Plans W2.07 -Preliminary Geotechnical Report W2.07 -Roadway Alignment / Profile W2.07 -Conceptual Design / Layout W2.07 -Concept Plans W2.07 -Concept Report W2.07 -Prepare Concept Package W2.07 -QC / CJV / Interdiscipline W2.07 -Finalize Structural Concept Reports / Plans W2.07 -Submit Structural Concept Reports and Plans to CJV W2.07 -CJV Document Processing W2.07 -Submit Structural Concept Reports and Plans to CDOT W2.07 -CDOT Review W2.07 -Comment Resolution Meeting (Optional) -70 to Holly Bridge - Preliminary (30% Level) Plan Package W2.07 -Preliminary 30% Plan Package W2.07 -QC / CJV / Interdiscipline W2.07 -Finalize	42 5 2 3 5 5 5 6 0 5 0 15 1 35 35 5 5 5 0	42 5 2 3 5 5 5 0 5 0 15 1 35 35 5 5 5 5 6 7 8 8 9 9 9 9 9 9 9 9 9 9 9 9 9	19-Dec-17 19-Dec-17 19-Dec-17 21-Dec-17 27-Dec-17 27-Dec-17 04-Jan-18 08-Jan-18 15-Jan-18 22-Jan-18 29-Jan-18 16-Feb-18 29-Dec-17 29-Dec-17 08-Jan-18	16-Feb-18 26-Dec-17 20-Dec-17 26-Dec-17 03-Jan-18 03-Jan-18 12-Jan-18 19-Jan-18 19-Jan-18 26-Jan-18 16-Feb-18 16-Feb-18 16-Feb-18 16-Feb-18 16-Feb-18 11-Jan-18 11-Jan-18	222 222 232 222 222 222 222 222	II W2.07 - Preliminary Geotechnical Report II W2.07 - Roadway Alignment / Profile II W2.07 - Conceptual Design / Layout II W2.07 - Concept Plans II W2.07 - Concept Plans II W2.07 - Concept Report II W2.07 - Prepare Concept Package II W2.07 - Prepare Concept Package II W2.07 - Finalize Structural Concept Reports / Plans ▼ W2.07 - Finalize Structural Concept Reports and Plans to CJV II W2.07 - Submit Structural Concept Reports and Plans to CDOT II W2.07 - CDOT Review II W2.07 - CDOT Review II W2.07 - Comment Resolution Meeting (Optional) □ W2.07 - Preliminary 30% Plan Package II W2.07 - Preliminary 30% Plan Package II W2.07 - GO / CJV / Interdiscipline II W2.07 - Finalize
W2.07.1020 W2.07.1000 W2.07.1030 W2.07.1010 W2.07.1040 W2.07.1050 W2.07.1060 W2.07.1070 W2.07.1100 W2.07.1110 W2.07.1140 W2.07.1170 W2.07.1240 W2.07.1240 W2.07.1220 W2.07.1220 W2.07.1220 W2.07.1290 W2.07.1290 W2.07.1300	W2.07 -Structural Concept Reports / Plans W2.07 -Preliminary Geotechnical Report W2.07 -Roadway Alignment / Profile W2.07 -Conceptual Design / Layout W2.07 -Concept Plans W2.07 -Concept Report W2.07 -Prepare Concept Package W2.07 -QC / CJV / Interdiscipline W2.07 -Finalize Structural Concept Reports / Plans W2.07 -Submit Structural Concept Reports and Plans to CJV W2.07 -CJV Document Processing W2.07 -Submit Structural Concept Reports and Plans to CDOT W2.07 -CDOT Review W2.07 -CDOT Review W2.07 -Comment Resolution Meeting (Optional) -70 to Holly Bridge - Preliminary (30% Level) Plan Package W2.07 -QC / CJV / Interdiscipline W2.07 -Preliminary (30% Level) Plan Package W2.07 -Preliminary (30% Level) Plan Package	42 5 2 3 5 5 5 0 5 0 15 1 35 35 5 5 0	42 5 2 3 5 5 5 6 0 15 1 35 35 5 5 0	19-Dec-17 19-Dec-17 19-Dec-17 21-Dec-17 27-Dec-17 27-Dec-17 04-Jan-18 08-Jan-18 15-Jan-18 22-Jan-18 29-Jan-18 16-Feb-18 29-Dec-17 29-Dec-17 08-Jan-18 15-Jan-18	16-Feb-18 26-Dec-17 20-Dec-17 26-Dec-17 03-Jan-18 03-Jan-18 12-Jan-18 19-Jan-18 19-Jan-18 26-Jan-18 16-Feb-18 16-Feb-18 16-Feb-18 16-Feb-18 11-Jan-18 11-Jan-18 11-Jan-18 11-Jan-18 11-Jan-18 11-Jan-18 11-Jan-18 11-Jan-18	222 222 232 222 222 222 222 222	I W2.07 - Preliminary Geotechnical Report W2.07 - Roadway-Alignment / Profile W2.07 - Conceptual Design / Layout W2.07 - Concept Plans W2.07 - Concept Plans W2.07 - Concept Report W2.07 - Prepare Concept Plackage W2.07 - Prepare Concept Plackage W2.07 - Prepare Concept Reports / Plans W2.07 - Finalize Structural Concept Reports of Plans W2.07 - Finalize Structural Concept Reports and Plans to CJV W2.07 - CJV Document Processing W2.07 - Submit Structural Concept Reports and Plans to CDOT W2.07 - CDOT Review W2.07 - CDOT Review W2.07 - Comment Resolution Meeting (Optional) W2.07 - Optiment Resolution Meeting (Optional) W2.07 - Preliminary 30% Plan Package W2.07 - Preliminary 30% Plan Package W2.07 - Preliminary (30% Level) Plan Package Submittal W2.07 - Preliminary (30% Level) Plan Package Submittal
W2.07.1020 W2.07.1000 W2.07.1030 W2.07.1010 W2.07.1040 W2.07.1050 W2.07.1060 W2.07.1070 W2.07.1100 W2.07.1110 W2.07.1140 W2.07.1170 W2.07.120 W2.07.1220 W2.07.1220 W2.07.1280 W2.07.1290	W2.07 -Structural Concept Reports / Plans W2.07 -Preliminary Geotechnical Report W2.07 -Roadway Alignment / Profile W2.07 -Conceptual Design / Layout W2.07 -Concept Plans W2.07 -Concept Plans W2.07 -Prepare Concept Package W2.07 -QC / CJV / Interdiscipline W2.07 -Finalize Structural Concept Reports / Plans W2.07 -Submit Structural Concept Reports and Plans to CJV W2.07 -CJV Document Processing W2.07 -Submit Structural Concept Reports and Plans to CDOT W2.07 -CDOT Review W2.07 -Comment Resolution Meeting (Optional) -70 to Holly Bridge - Preliminary (30% Level) Plan Package W2.07 -QC / CJV / Interdiscipline W2.07 -Finalize W2.07 -Preliminary (30% Level) Plan Package Submittal	42 5 2 3 5 5 5 0 5 0 15 1 35 35 5 5 0 5 0 15 15 10 15 10 15 10 15 15 15 15 15 15 15 15 15 15	42 5 2 3 5 5 5 6 0 15 1 35 35 5 5 0 15 15 10 15 15 15 15 15 15 15 15 15 15	19-Dec-17 19-Dec-17 19-Dec-17 21-Dec-17 27-Dec-17 27-Dec-17 04-Jan-18 08-Jan-18 15-Jan-18 22-Jan-18 29-Jan-18 16-Feb-18 29-Dec-17 29-Dec-17 08-Jan-18 15-Jan-18	16-Feb-18 26-Dec-17 20-Dec-17 26-Dec-17 03-Jan-18 03-Jan-18 12-Jan-18 19-Jan-18 19-Jan-18 26-Jan-18 16-Feb-18 16-Feb-18 16-Feb-18 16-Feb-18 11-Jan-18 11-Jan-18 11-Jan-18 11-Jan-18 11-Jan-18 11-Jan-18 11-Jan-18 11-Jan-18	222 222 232 222 222 222 222 222	II W2:07 - Preliminary Geotechnical Report II W2:07 - Roadway-Alignment / Profile II W2:07 - Conceptual Design / Layout II W2:07 - Concept Plans II W2:07 - Concept Plans II W2:07 - Concept Plans II W2:07 - Concept Plackage II W2:07 - Prepare Concept Plackage II W2:07 - Finalize Structural Concept Reports II W2:07 - Finalize Structural Concept Reports and Plans to CJV II W2:07 - CJV Document Processing W2:07 - CJV Document Processing W2:07 - Submit Structural Concept Reports and Plans to CDOT II W2:07 - CDOT Review: II W2:07 - COmment Resolution Meeting (Optional) W2:07 - Preliminary 30% Plan Package II W2:07 - Preliminary 30% Plan Package II W2:07 - Preliminary (30% Level) Plan Package Submittal W2:07 - Preliminary (30% Level) Plan Package Submittal
W2.07.1020 W2.07.1000 W2.07.1030 W2.07.1010 W2.07.1040 W2.07.1050 W2.07.1060 W2.07.1070 W2.07.1100 W2.07.1110 W2.07.1140 W2.07.1170 W2.07.1240 W2.07.1240 W2.07.1220 W2.07.1220 W2.07.1220 W2.07.1290 W2.07.1290 W2.07.1300	W2.07 -Structural Concept Reports / Plans W2.07 -Preliminary Geotechnical Report W2.07 -Roadway Alignment / Profile W2.07 -Conceptual Design / Layout W2.07 -Concept Plans W2.07 -Concept Report W2.07 -Prepare Concept Package W2.07 -QC / CJV / Interdiscipline W2.07 -Finalize Structural Concept Reports / Plans W2.07 -Submit Structural Concept Reports and Plans to CJV W2.07 -CJV Document Processing W2.07 -Submit Structural Concept Reports and Plans to CDOT W2.07 -CDOT Review W2.07 -CDOT Review W2.07 -Comment Resolution Meeting (Optional) -70 to Holly Bridge - Preliminary (30% Level) Plan Package W2.07 -QC / CJV / Interdiscipline W2.07 -Preliminary (30% Level) Plan Package W2.07 -Preliminary (30% Level) Plan Package	42 5 2 3 5 5 5 0 5 0 15 1 35 35 5 5 0 5 0 15 15 10 15 10 15 10 15 15 15 15 15 15 15 15 15 15	42 5 2 3 5 5 5 6 0 15 1 35 35 5 5 0 15 15 10 15 15 15 15 15 15 15 15 15 15	19-Dec-17 19-Dec-17 19-Dec-17 21-Dec-17 27-Dec-17 27-Dec-17 04-Jan-18 08-Jan-18 15-Jan-18 22-Jan-18 29-Jan-18 16-Feb-18 29-Dec-17 29-Dec-17 08-Jan-18 15-Jan-18	16-Feb-18 26-Dec-17 20-Dec-17 26-Dec-17 03-Jan-18 03-Jan-18 12-Jan-18 19-Jan-18 19-Jan-18 26-Jan-18 16-Feb-18 16-Feb-18 16-Feb-18 16-Feb-18 11-Jan-18 11-Jan-18 11-Jan-18 11-Jan-18 11-Jan-18 11-Jan-18 11-Jan-18 11-Jan-18	222 222 232 222 222 222 222 222	II W2:07 - Preliminary Geotechnical Report II W2:07 - Roadway-Alignment / Profile II W2:07 - Conceptual Design / Layout II W2:07 - Concept Plans II W2:07 - Concept Plans II W2:07 - Concept Report II W2:07 - Prepare Concept Report II W2:07 - Finalize Structural Concept Reports / Plans II W2:07 - Finalize Structural Concept Reports and Plans to CJV II W2:07 - CJV Document Processing W2:07 - CJV Document Processing W2:07 - Submit Structural Concept Reports and Plans to CDCT II W2:07 - CDCT Review: II W2:07 - Comment Resolution Meeting (Optional) W2:07 - Preliminary 30% Plan Package II W2:07 - Preliminary (30% Level) Plan Package Submittal W2:07 - Preliminary (30% Level) Plan Package Submittal W2:07 - CJV Document Processing
W2.07.1020 W2.07.1000 W2.07.1000 W2.07.1030 W2.07.1010 W2.07.1050 W2.07.1050 W2.07.1070 W2.07.1100 W2.07.1110 W2.07.1110 W2.07.1140 W2.07.1170 W2.07.1240 W2.07.1220 W2.07.1220 W2.07.1220 W2.07.1290 W2.07.1300 W2.07.1310 W2.07.1320	W2.07 -Structural Concept Reports / Plans W2.07 -Preliminary Geotechnical Report W2.07 -Roadway Alignment / Profile W2.07 -Conceptual Design / Layout W2.07 -Concept Plans W2.07 -Concept Report W2.07 -Prepare Concept Package W2.07 -QC / CJV / Interdiscipline W2.07 -Finalize Structural Concept Reports / Plans W2.07 -Submit Structural Concept Reports and Plans to CJV W2.07 -CJV Document Processing W2.07 -Submit Structural Concept Reports and Plans to CDOT W2.07 -CDOT Review W2.07 -Comment Resolution Meeting (Optional) -70 to Holly Bridge - Preliminary (30% Level) Plan Package W2.07 -Preliminary 30% Plan Package W2.07 -Preliminary (30% Level) Plan Package W2.07 -Preliminary (30% Level) Plan Package Submittal W2.07 -Frinalize W2.07 -Submit Preliminary (30% Level) Plan Package to CDOT	42 5 2 3 5 5 5 6 0 5 0 15 1 35 35 5 5 0 15 1 35 5 6 7 8 9 9 9 9 9 9 9 9 9 9 9 9 9	42 5 2 3 5 5 5 0 5 0 15 1 35 35 5 5 0 15 1 35 5 5 0 15 1 1 1 1 1 1 1 1 1 1 1 1 1	19-Dec-17 19-Dec-17 19-Dec-17 21-Dec-17 27-Dec-17 27-Dec-17 04-Jan-18 08-Jan-18 15-Jan-18 22-Jan-18 29-Jan-18 29-Dec-17 29-Dec-17 08-Jan-18 15-Jan-18 29-Jan-18	16-Feb-18 26-Dec-17 20-Dec-17 26-Dec-17 03-Jan-18 03-Jan-18 12-Jan-18 19-Jan-18 26-Jan-18 16-Feb-18 16-Feb-18 16-Feb-18 119-Jan-18	222 222 232 222 222 222 222 222	II W2.07 - Preliminary Geotechnical Report II W2.07 - Roadway Alignment / Profile II W2.07 - Conceptual Design / Layout II W2.07 - Concept Report II W2.07 - Concept Report II W2.07 - Prepare Concept Package II W2.07 - Prepare Concept Package II W2.07 - Prepare Structural Concept Reports / Plans V2.07 - Finalize Structural Concept Reports and Plans to CJV II W2.07 - CJV Document Processing V2.07 - Submit Structural Concept Reports and Plans to CDOT II W2.07 - CDOT Review II W2.07 - Cdmintent Resolution Meeting (Optional) II W2.07 - Preliminary 30% Plan Package II W2.07 - Preliminary 30% Plan Package II W2.07 - Preliminary 30% Level) Plan Package Submittal II W2.07 - Preliminary (30% Level) Plan Package to CDOT II W2.07 - Preliminary (30% Level) Plan Package to CDOT
W2.07.1020 W2.07.1000 W2.07.1030 W2.07.1010 W2.07.1040 W2.07.1050 W2.07.1060 W2.07.1070 W2.07.1100 W2.07.1110 W2.07.1110 W2.07.1120 W2.07.1220 W2.07.1220 W2.07.1220 W2.07.1290 W2.07.1310 W2.07.1320 Remaining Level of Effort	W2.07 -Structural Concept Reports / Plans W2.07 -Preliminary Geotechnical Report W2.07 -Roadway Alignment / Profile W2.07 -Conceptual Design / Layout W2.07 -Concept Plans W2.07 -Concept Plans W2.07 -Prepare Concept Package W2.07 -QC / CJV / Interdiscipline W2.07 -Finalize Structural Concept Reports / Plans W2.07 -Submit Structural Concept Reports and Plans to CJV W2.07 -CJV Document Processing W2.07 -Submit Structural Concept Reports and Plans to CDOT W2.07 -CDOT Review W2.07 -Comment Resolution Meeting (Optional) -70 to Holly Bridge - Preliminary (30% Level) Plan Package W2.07 -QC / CJV / Interdiscipline W2.07 -Preliminary (30% Level) Plan Package W2.07 -Preliminary (30% Level) Plan Package Submittal W2.07 -Preliminary (30% Level) Plan Package to CDOT W2.07 -Submit Preliminary (30% Level) Plan Package to CDOT	42 5 2 3 5 5 5 6 0 5 0 15 1 35 35 5 5 0 15 1 35 5 6 7 8 9 9 9 9 9 9 9 9 9 9 9 9 9	42 5 2 3 5 5 5 0 5 0 15 1 35 35 5 5 0 15 1 35 5 5 0 15 1 1 1 1 1 1 1 1 1 1 1 1 1	19-Dec-17 19-Dec-17 19-Dec-17 21-Dec-17 27-Dec-17 27-Dec-17 04-Jan-18 08-Jan-18 15-Jan-18 22-Jan-18 29-Jan-18 29-Dec-17 29-Dec-17 29-Dec-17 08-Jan-18 15-Jan-18	16-Feb-18 26-Dec-17 20-Dec-17 26-Dec-17 03-Jan-18 03-Jan-18 12-Jan-18 19-Jan-18 26-Jan-18 16-Feb-18 16-Feb-18 16-Feb-18 119-Jan-18	222 222 232 222 222 222 222 222	I W2.07 - Preliminary/ Geotechnical Report I W2.07 - Roadway Alignment / Profile I W2.07 - Conceptual Design / Layout I W2.07 - Conceptual Design / Layout I W2.07 - Concept: Report I W2.07 - Prepare Concept: Report I W2.07 - Prepare Concept: Report W2.07 - Prepare Concept: Report W2.07 - Prepare Concept: Reports / Plans W2.07 - Finalize Structural Concept Reports / Plans W2.07 - Submit Structural Concept Reports and Plans to CJV I W2.07 - CJV Document Processing W2.07 - Submit Structural Concept Reports and Plans to CDOT I W2.07 - COOT Review I W2.07 - Comment Resolution Meeting (Optional) W2.07 - Preliminary 30% Plan Package I W2.07 - Preliminary 30% Plan Package I W2.07 - Preliminary 30% Level) Plan Package Submittal V2.07 - Preliminary 30% Level) Plan Package Submittal V2.07 - Submit Preliminary 30% Level) Plan Package to CDOT
W2.07.1020 W2.07.1000 W2.07.1030 W2.07.1010 W2.07.1040 W2.07.1050 W2.07.1050 W2.07.1070 W2.07.1110 W2.07.1110 W2.07.1170 W2.07.1210 W2.07.1220 W2.07.1220 W2.07.1220 W2.07.1220 W2.07.1220 W2.07.1220 W2.07.1230 W2.07.1320 W2.07.1320 W2.07.1320 Remaining Level of Effort Catual Level of Effort Catual Level of Effort W2.07.1000 W2.07.1320 W2.	W2.07 -Structural Concept Reports / Plans W2.07 -Preliminary Geotechnical Report W2.07 -Roadway Alignment / Profile W2.07 -Conceptual Design / Layout W2.07 -Concept Plans W2.07 -Concept Report W2.07 -Prepare Concept Package W2.07 -QC / CJV / Interdiscipline W2.07 -Finalize Structural Concept Reports / Plans W2.07 -Submit Structural Concept Reports and Plans to CJV W2.07 -CJV Document Processing W2.07 -Submit Structural Concept Reports and Plans to CDOT W2.07 -CDOT Review W2.07 -Comment Resolution Meeting (Optional) -70 to Holly Bridge - Preliminary (30% Level) Plan Package W2.07 -Preliminary 30% Plan Package W2.07 -Preliminary (30% Level) Plan Package W2.07 -Preliminary (30% Level) Plan Package Submittal W2.07 -Frinalize W2.07 -Submit Preliminary (30% Level) Plan Package to CDOT	42 5 2 3 5 5 5 6 0 5 0 15 1 35 35 5 5 0 0 15 1 35 5 5 6 7 8 9 9 1 1 1 1 1 1 1 1 1 1 1 1 1	42 5 2 3 5 5 5 0 5 0 15 1 35 35 5 5 0 15 1 35 5 5 0 15 1 1 1 1 1 1 1 1 1 1 1 1 1	19-Dec-17 19-Dec-17 19-Dec-17 21-Dec-17 27-Dec-17 27-Dec-17 04-Jan-18 08-Jan-18 15-Jan-18 22-Jan-18 29-Jan-18 29-Jan-18 29-Dec-17 29-Dec-17 08-Jan-18 15-Jan-18 22-Jan-18	16-Feb-18 26-Dec-17 20-Dec-17 26-Dec-17 03-Jan-18 03-Jan-18 12-Jan-18 19-Jan-18 26-Jan-18 16-Feb-18 16-Feb-18 16-Feb-18 119-Jan-18	222 222 232 222 222 222 222 222	II W2.07 - Preliminary Geotechnical Report II W2.07 - Roadway Alignment / Profile II W2.07 - Conceptual Design / Layout II W2.07 - Concept Report II W2.07 - Concept Report II W2.07 - Prepare Concept Package II W2.07 - Prepare Concept Package II W2.07 - Prepare Structural Concept Reports / Plans V2.07 - Finalize Structural Concept Reports and Plans to CJV II W2.07 - CJV Document Processing V2.07 - Submit Structural Concept Reports and Plans to CDOT II W2.07 - CDOT Review II W2.07 - Cdmintent Resolution Meeting (Optional) II W2.07 - Preliminary 30% Plan Package II W2.07 - Preliminary 30% Plan Package II W2.07 - Preliminary 30% Level) Plan Package Submittal II W2.07 - Preliminary (30% Level) Plan Package to CDOT II W2.07 - Preliminary (30% Level) Plan Package to CDOT

Activity ID		Activity Name	Orgl Dur	Rem Dur	Start	Finish	Total Float 20		2018 2019 2020 2021 2022 2023 2024
	- WO 07 10F0	WO 07 Comment Book tion Marking (Online)		4	10 Feb 10	10 Fab 10		J S	
	W2.07.1350	W2.07 -Comment Resolution Meeting (Optional)	66	66	22-Jan-18	16-Feb-18 23-Apr-18	231 292		I: W2:07 - Camment Resolution Meeting (Optional)
	W2.07 - Westbound I	-70 to Holly Bridge - Final (100% Level) Plan Package W2.07 -100% Design	66	66	22-Jan-18	23-Apr-18	292		W2.07:-100% Design
	W2.07.1120 W2.07.1150	W2.07 - Final Geotechnical Report	5	5	22-Jan-18	26-Jan-18	232		W2.07-Final Geotechnical Report
	W2.07.1160	W2.07 - Roadway Geometry Check	3	3	22-Jan-18	24-Jan-18	232		I/ W2.07 -Roadway Geometry Check
	W2.07.1130	W2.07 - Propage 100% Design	10	10	05-Feb-18	16-Feb-18	222	1111	II. W.2.07 - Prepare 100% Design
	W2.07.1190	W2.07 -Internal 60% Design Package	0	0	00 1 00 10	16-Feb-18	222		★ W2:07 - Internal 60% Design Package
	W2.07.1200	W2.07 -Independent Design Check	5	5	19-Feb-18	23-Feb-18	222		■ W2.07i-Independent Design Check
	W2.07.1230	W2.07 -Comment Resolution Meeting	1	1	26-Feb-18	26-Feb-18	222		I W2.07 - Comment Resolution Meeting
	W2.07.1330	W2.07 -Drawing Revisions (CADD)	3	3	01-Mar-18	05-Mar-18	222		W2.07 - Drawing Revisions (CADD)
	W2.07.1340	W2.07 -Design Revisions	3	3	01-Mar-18	05-Mar-18	222		W2.07 - Design Revisions
	W2.07.1360	W2.07 -Special Provisions	2	2	02-Mar-18	05-Mar-18	222		1:W2.07-Special Provisions
	W 2.07.1370	W2.07 -100% Plan Package	5	5	06-Mar-18	12-Mar-18	222		W2.07 -100% Plan Package
	W 2.07.1380	W2.07 -QC / CJV / Interdiscipline	5	5	13-Mar-18	19-Mar-18	222		I W2:07 -QC / CJV / Interdiscipline
	W 2.07.1410	W2.07 -Final Design	5	5	20-Mar-18	26-Mar-18	222		I W2.07-Final Design
	W 2.07.1420	W2.07 -Submit Final (100% Level) Plan Package to CJV	0	0		26-Mar-18	222		
	W 2.07.1430	W2.07 -CJV Document Processing	4	4	27-Mar-18	30-Mar-18	222		L:W2.07;-CJV Document Processing
	W 2.07.1440	W2.07 -Submit Final (100% Level) Plan Package to CDOT	0	0		30-Mar-18	222		♦ W2.07:-Submit Final (100% Level) Plan Package to CDOT
	W 2.07.1450	W2.07 - CDOT Review - 100%	15	15	02-Apr-18	20-Apr-18	292		□ W2:07 - CDOT Review - 100%
	W 2.07.1480	W2.07 -Comment Resolution Meeting (Mandatory)	1	1	23-Apr-18	23-Apr-18	292		II W2.07-Comment Resolution Meeting (Mandatory)
	W2.07 - Westbound I	-70 to Holly Bridge - Release for Construction (RFC)	58	58	24-Apr-18	16-Jul-18	292		
	W2.07.1460	W2.07 -Release for Construction (RFC)	58	58	24-Apr-18	16-Jul-18	292		W2.07 +Release for Construction (RFC)
	W 2.07.1470	W2.07 -Design/Drawings Revisions	10	10	24-Apr-18	07-May-18	292		□ W2.07 -Design/Drawings Revisions
	W 2.07.1490	W2.07 -Update Special Provisions	5	5	24-Apr-18	30-Apr-18	297		W2.07 - Update Special Provisions
	W2.07.1500	W2.07 -RFC Documents	8	8	08-May-18	17-May-18	292		II W2:07 -RFC Documents:
	W2.07.1510	W2.07 -QC / CJV / Interdiscipline	5	5	18-May-18	24-May-18	292		II; W2,Q7;-QC / C↓V / Interdiscipline
	W2.07.1540	W2.07 -Finalize RFC Package	10	10	25-May-18	08-Jun-18	292	- +	🗓 W2.07 -Finalize RFC Package
	W2.07.1550	W2.07 -Release for Construction (RFC) Submittal to CJV	0	0		08-Jun-18	292		♦ W2.07 -Release for Construction (RFC) Submittal to CJV
	W2.07.1560	W2.07 -CJV Document Processing	5	5	11-Jun-18	15-Jun-18	292		II W2:07 -GJV Document Processing
	W2.07.1570	W2.07 -Release for Construction (RFC) Submittal to CDOT	0	0		15-Jun-18	292		♦ W2,07 - Release for Construction (RFC) Submittal to CDOT
	W2.07.1580	W2.07 - CDOT Review - RFC	14	14	18-Jun-18	06-Jul-18	292		□ W2.07-;CDOT Review⊱RFC
	W2.07.1590	W2.07 -Comment Resolution Meeting	1	1	09-Jul-18	09-Jul-18	292		1 W2.07 -Comment Resolution Meeting
	W2.07.1600	W2.07 -Acceptance	0	0		09-Jul-18	292		◆ W2.07 -Acdeptance
	W2.07.1610	W2.07 -Final	5	5	10-Jul-18	16-Jul-18	292		10 W2:07 ;Firial
	W 2.07.1620	W2.07 -RFC Documents to Field	0	0		16-Jul-18	292		♦ W2.07 -RFC Documents to Field
	W2.08 - Westbound I-70	Holly off-ramp	146	146	19-Dec-17	16-Jul-18	292		
		-70 Holly off-ramp - Structural Concept Reports / Plans	42	42	19-Dec-17	16-Feb-18	222	-+	
	W2.08.1020	W2.08 -Structural Concept Reports / Plans	42	42	19-Dec-17	16-Feb-18	222		W2:08 - Structural Concept Reports / Plans
	W2.08.1000	W2.08 - Preliminary Geotechnical Report	5	5	19-Dec-17	26-Dec-17	222		II W2.08 - Preliminary Geotechnical Report
	W2.08.1010	W2.08 - Conceptual Design / Layout	3	3	21-Dec-17		222	-	II W2.08 - Conceptual Design / Layout
	W2.08.1030	W2.08 -Roadway Align ment / Profile	2	2	21-Dec-17	22-Dec-17	230		I, W2:08:RoadwayAlignment/ Profile
	W2.08.1040	W2.08 - Concept Plans	5	5	27-Dec-17	03-Jan-18	222		I W2.08 -Condept Plans
	W2.08.1050	W2.08 - Concept Report	5	5	27-Dec-17	03-Jan-18	222		[W2.08 -Condept Report
	W2.08.1060	W2.08 - Prepare Concept Package	2	2	04-Jan-18	05-Jan-18	222		I W2.08 -Prepare Concept Package
	W2.08.1070	W2.08 -QC / CJV / Interdiscipline	5	5	08-Jan-18	12-Jan-18	222		I W2.08 QC / CJV / Interdiscipline
	W2.08.1100	W2.08 - Finalize Structural Concept Reports / Plans	5	5	15-Jan-18	19-Jan-18	222		I, W2:08 - Finalize Structural Concept Reports / Plans
	■ W2.08.1110	W2.08 -Submit Structural Concept Reports and Plans to CJV	0	0		19-Jan-18	222		♠ W2:08 - Submit Structural Concept Reports and Plans to CJV
	= W0 00 11 10	WO OO O IV Designment Dissessing	-		00 lan 10	00 lan 10	000		1 MO OO ON Decimal Dec
	W2.08.1140	W2.08 -CJV Document Processing	5	5	22-Jan-18	26-Jan-18	222		W2.08:-CJV Dacument Processing:
	W 2.08.1170	W2.08 -Submit Structural Concept Reports and Plans to CDOT	0	0		26-Jan-18	222		♦ W2.08:-Submit Structural Concept Reports and Plans to CDOT
	■ W2.08.1180	W2.08 -CDOT Review	15	15	29-Jan-18	16-Feb-18	222		□: W2:08-CDOT Réview:
	W2.08.1180 W2.08.1240	W2.08 - Comment Resolution Meeting (Optional)	10	10	16-Feb-18	16-Feb-18	222		W2:08 - Comment Resolution Meeting (Optional)
		-70 Holly off-ramp - Preliminary (30% Level) Plan Package	35	35	29-Dec-17	16-Feb-18	231		Tractor gottiment resolution meeting (optional)
	W2.08 - Westboulld I	W2.08 -30% Design	35	35	29-Dec-17 29-Dec-17	16-Feb-18	231		₩2.08 - 30% Design
	W2.08.1210 W2.08.1220	W2.08 - Preliminary 30% Plan Package	5	5	29-Dec-17 29-Dec-17	05-Jan-18	231		I W2.08 -Preliminary 30% Plan Package
	W2.08.1220 W2.08.1270	W2.08 -QC / CJV / Interdiscipline	5	5	08-Jan-18	12-Jan-18	231		II W2.08 -QC / GJV / Interdiscipline
	W2.08.1270 W2.08.1280	W2.08 - Finalize	5	5	15-Jan-18	19-Jan-18	231		W2.08 -Finalize
	W2.08.1280 W2.08.1290	W2.08 -Preliminary (30% Level)Plan Package Submittal	0	0	10 0011-10	19-Jan-18	231		• W2:08 - Priliminary (30% Level)Plan Package Submittal
	W2.08.1300	W2.08 -CJV Document Processing	5	5	22-Jan-18	26-Jan-18	231		
	W2.08.1300 W2.08.1310	W2.08 -CJV Document Processing W2.08 -Submit Preliminary (30% Level)Plan Package to CDOT	0	0	22-Jaii- 10	26-Jan-18 26-Jan-18	231		W2.08:-Cov Document Processing: W2.08:-Submit Preliminary (30%:Level)Plan Package to CDOT:
	WZ.UO.131U	**2.00 -30011111 161111111aly (30% Level)Flatt Fackage to CDOT	0	U		20-Jail-10	231		TALES OF STANDING FOR THE INTERIOR OF THE STANDING OF THE STA
							<u> </u>	1111	
Remai	ning Level of Effort	Remaining Work	CEN	TD /	AL 70				Ĉ ♥ Central 70
Actual	Level of Effort	Critical Remaining Work	CEN	I I TAF	AL /U				
Actual		◆ Milestone	Pag	ge 188 of	f 399				Front Range
Actual			TASK f	filter: All A	Activities				Mobility Group

						Float 201		2018	2019	2020		2021	2022	ПЛ	2023	П
W2.08.1320	W2.08 -CDOT Review	15	15	29-Jan-18	16-Feb-18	231		■ W2.08 -CDOT Rev								
W2.08.1350	W2.08 -Comment Resolution Meeting (Optional)	1	1	16-Feb-18	16-Feb-18	231		I W2.08 -Camment I	esolution Meeting (C	Optional)						
W2.08 - Westbound I-70	0 Holly off-ramp - Final (100% Level) Plan Package	66	66	22-Jan-18	23-Apr-18	292										
W 2.08.1120	W2.08 -100% Design	66	66	22-Jan-18	23-Apr-18	292		W2.08-100% [esign							
W 2.08.1150	W2.08 -Final Geotechnical Report	5	5	22-Jan-18	26-Jan-18	232		W2.08 - Final Geotec	nnical Report							
W 2.08.1160	W2.08 -Roadway Geometry Check	3	3	22-Jan-18	24-Jan-18	232		W2.08 -Roadway Ge	ometry Check							
■ W2.08.1130	W2.08 -Prepare 100% Design	10	10	05-Feb-18	16-Feb-18	222		■ W2:08 -Prepare 10	% Design							
■ W2.08.1190	W2.08 -Internal 60% Design Package	0	0		16-Feb-18	222		♦ W2:08 -Internal 60								
■ W2.08.1200	W2.08 -Independent Design Check	5	5	19-Feb-18	23-Feb-18	222		W2.08 - Independe	t Design Check							
■ W2.08.1230	W2.08 -Comment Resolution Meeting	1	1	26-Feb-18	26-Feb-18	222		W2.08 -Comment	Resolution Meeting							
W2.08.1330	W2.08 -Drawing Revisions (CADD)	3	3	01-Mar-18	05-Mar-18	222		W2.08 - Drawing F	evisions (CADD)							
W2.08.1340	W2.08 -Design Revisions	3		01-Mar-18	05-Mar-18	222		W2.08 -Design Re								
W2.08.1360	W2.08 -Special Provisions	2	2	02-Mar-18	05-Mar-18	222		1 W2.08 -Special Pr								
W2.08.1370	W2.08 -100% Plan Package	5		06-Mar-18	12-Mar-18	222	1-1-1-1-1-1	W2.08 -100% Pla								1 - 1
W2.08.1380	W2.08 -QC / CJV / Interdiscipline	5		13-Mar-18	19-Mar-18	222		I W2.08 -Q¢/¢JV								
W2.08.1410	W2.08 -Final Design	5		20-Mar-18	26-Mar-18	222		W2.08 - Final Des								
W2.08.1420	W2.08 -Submit Final (100% Level) Plan Package to CJV	0	0	Lo Mai To	26-Mar-18	222		◆ W2.08 - Submit F	"	n Package to	CIV					
W2.08.1430	W2.08 -CJV Document Processing	4	-	27-Mar-18	30-Mar-18	222		W2.08 -CJV Doc		arr askago to						
W2.08.1440	W2.08 -Submit Final (100% Level) Plan Package to CDOT	0	0	27-Wai-10	30-Mar-18	222	. 1 - 1 - 1 - 1 - 1	◆ W2.08 -Submit F		n Package to	CDOT					-
W2.08.1450	W2.08 - CDOT Review - 100%	15	-	02-Apr-18	20-Apr-18	292		■ W2.08 - CDOT		arraye te	CDO					
W2.08.1480	W2.08 - Comment Resolution Meeting (Mandatory)	13		23-Apr-18	23-Apr-18	292			nt Resolution Meetin	a (Mandatory	, i i i i i i i i					
	0 Holly off-ramp - Release for Construction (RFC)	58		24-Apr-18	16-Jul-18	292		, , , i, ,v,z,.vo,-ççii)ii,ie	it i'idabihtibiti Medili	y (ivialidatoly	1					1
W2.08 - Westbound 1-70	W2.08 - Release for Construction (RFC)	58		24-Apr-18	16-Jul-18	292		W/2 ng -Ba	ease for Constructio	n (REC)					. ! ! ! ! ! !	1
W2.08.1470	W2.08 - Design/Drawings Revisions	10		24-Apr-18	07-May-18	292			Drawings Revisions	1-1-1-1-1-1-1						-
W2.08.1490	W2.08 - Update Special Provisions	5		24-Apr-18	30-Apr-18	297		111111111111	Special Provisions							į
	W2.08 -RFC Documents	8		08-May-18	17-May-18	297		1 W2.08 - RFC								Ì
W2.08.1500		5				292			JV / Interdiscipline							1
W2.08.1510	W2.08 -QC / CJV / Interdiscipline	-		18-May-18	24-May-18											1
W2.08.1540	W2.08 - Finalize RFC Package	10		25-May-18	08-Jun-18	292		-1	ze RFC Package							-
W2.08.1550	W2.08 -Release for Construction (RFC) Submittal to CJV	0	0	44 1 40	08-Jun-18	292			se for Construction	4 1 1 4 1 1 1 1	παι το Ουν					1
W2.08.1560	W2.08 -CJV Document Processing	5		11-Jun-18	15-Jun-18	292			Document Processin	~ : : : : : :		_!				1
W2.08.1570	W2.08 -Release for Construction (RFC) Submittal to CDOT	0	0		15-Jun-18	292			ase for Construction	11111111	ittal to CDO I	'				1
W2.08.1580	W2.08 - CDOT Review - RFC	14		18-Jun-18	06-Jul-18	292			DOT Review - RFC							
W2.08.1590	W2.08 -Comment Resolution Meeting	1		09-Jul-18	09-Jul-18	292			nment Resolution Mo	eeting						1.
W 2.08.1600	W2.08 -Acceptance	0	0		09-Jul-18	292		◆ W2.08 -Ac								1
W 2.08.1610	W2.08 -Final	5	5	10-Jul-18	16-Jul-18	292		I W2.08 -Fir								-
W 2.08.1620	W2.08 -RFC Documents to Field	0	0		16-Jul-18	292			C Documents to Fiel	d : : : : : :						-
W2.09 - Eastbound I-70 fro		130		26-Apr-18	29-Oct-18	122										
	from Monaco Bridge - Structural Concept Reports / Plans	41		26-Apr-18	22-Jun-18	122			1-1-1-1-1-1						1.
W2.09.1020	W2.09 -Structural Concept Reports / Plans	41		26-Apr-18	22-Jun-18	122			tural Concept Repo							
W 2.09.1000	W2.09 -Preliminary Geotechnical Report	5		26-Apr-18	02-May-18	122			ary Geotechnical Re	1 1 1 1 1 1 1 1						-
■ W2.09.1030	W2.09 -Roadway Alignment / Profile	2		26-Apr-18	·	125		W2.09:-Roadw	y Alignment / Profile							-
W 2.09.1010	W2.09 -Conceptual Design / Layout	3		30-Apr-18	02-May-18	122			tual Design / Layout							
W 2.09.1040	W2.09 -Concept Plans	5	5	03-May-18	09-May-18	122			-1			_				1
W 2.09.1050	W2.09 -Concept Report	5	5	03-May-18	09-May-18	122		■ W2.09 -Conce	t Report							1
W 2.09.1060	W2.09 -Prepare Concept Package	2	2	10-May-18	11-May-18	122			Concept Package							1
W 2.09.1070	W2.09 -QC / CJV / Interdiscipline	5	5	14-May-18	18-May-18	122			JV / Interdiscipline							1
W 2.09.1100	W2.09 -Finalize Structural Concept Reports / Plans	4	4	21-May-18	24-May-18	122			e Structural Concep							1
W 2.09.1110	W2.09 -Submit Structural Concept Reports and Plans to CJV	0	0		24-May-18	122		₩2.09 -Subh	t Structural Concept	Reports and	Plans to CJV	/				1
														44444		1 -
W 2.09.1140	W2.09 -CJV Document Processing	5	5	25-May-18	01-Jun-18	122	11111		ocument Processing	9						-
W 2.09.1170	W2.09 -Submit Structural Concept Reports and Plans to CDOT	0	0		01-Jun-18	122		♦ W2.09 -Subn	it Structural Concept	Reports and	Plans to CD	OT				
																-
W 2.09.1180	W2.09 -CDOT Review	15	15	04-Jun-18	22-Jun-18	122		□ W2.09-¢D	T Review							1
W 2.09.1240	W2.09 -Comment Resolution Meeting (Optional)	1		22-Jun-18	22-Jun-18	122		I W2.09-¢or	ment Resolution Me	eting (Option	al)					1
W2.09 - Eastbound I-70	from Monaco Bridge - Preliminary (30% Level) Plan Package	34		07-May-18	22-Jun-18	131						<u>. i i i i i i i</u>			<u> </u>	i.
W 2.09.1210	W2.09 -30% Design	34	34	07-May-18	22-Jun-18	131	1 1 1 1	W2.09-30%			1 1 1 1 1 1 1					i
W2.09.1220	W2.09 - Preliminary 30% Plan Package	5	5	07-May-18	11-May-18	131		W2.09 -Prelim	nary 30% Plan Pack	age						
W 2.09.1270	W2.09 -QC / CJV / Interdiscipline	5	5	14-May-18	18-May-18	131			JV / Interdiscipline							-
	W2.09 -Finalize	4	4	21-May-18	24-May-18	131		W2.09-Finali	e : : : : : : : : : : : : : : : : : :							-
W 2.09.1280	W2.09 -Preliminary (30% Level)Plan Package Submittal	0	0	-	24-May-18	131			inary (30% Level) Pla	an Package S	Submittal					-
W2.09.1280 W2.09.1290						11-3-	The section	DO FOR DO FOR DO FOR DO DO FOR DO		T - C - T - T - C - T - T - C			a e a e e a e e e e é e é e é e é e é e		. no no robini di	т -
	W2.09 -CJV Document Processing	5	5	25-May-18	01-Jun-18	131	11111	W2.09-CJV	ocument Processing	a	1111111			3 1 3 3 3 3		-

Actual Level of Effort Actual Work

Critical Remaining Work Milestone

Page 189 of 399 TASK filter: All Activities





	Activity Name	Orgl Dur	Rem Dur	Start	Finish	Float 2017	2018 2019 2020 2021 2022 2023 2
W 2.09.1310	W2.09 -Submit Preliminary (30% Level)Plan Package to CDOT	0	0		01-Jun-18	131	◆ W2.09 -Submit; Preliminary (30%; Level) Plan Package to CDOT
W2.09.1320	W2.09 -CDOT Review	15	15	04-Jun-18	22-Jun-18	131	□; W2.09;-CDOT Review;
W2.09.1350	W2.09 -Comment Resolution Meeting (Optional)	1	1	22-Jun-18	22-Jun-18	131	li: W2.09:-Comment Resolution Meeting (Optional)
	-70 from Monaco Bridge - Final (100% Level) Plan Package	65	65		27-Aug-18	122	
W2.09.1120	W2.09 -100% Design	65	65	25-May-18		122	W2.09-100% Design
W 2.09.1150	W2.09 -Final Geotechnical Report	5	5	25-May-18	01-Jun-18	132	II :W2.09 -Final Geotechnical Report
W 2.09.1160	W2.09 -Roadway Geometry Check	3	3	25-May-18	30-May-18	132	lt: W2.09;-Roadway Geometry Check
W 2.09.1130	W2.09 -Prepare 100% Design	10	10	11-Jun-18	22-Jun-18	122	II: W2.09:-Prepare 100%: Design
W 2.09.1190	W2.09 -Internal 60% Design Package	0	0		22-Jun-18	122	. ♦ W2.09:-Internal:60% Design Package
W 2.09.1200	W2.09 -Independent Design Check	5	5	25-Jun-18	29-Jun-18	122	F WY2.09:-Independent Design Check
W2.09.1230	W2.09 -Comment Resolution Meeting	1	1	02-Jul-18	02-Jul-18	122	I :W2.09 - Comment Resolution Meeting
W2.09.1330	W2.09 -Drawing Revisions (CADD)	3	3	06-Jul-18	10-Jul-18	122	I W2.09 -Drawing Revisions (CADD)
W 2.09.1340	W2.09 - Design Revisions	3	3	06-Jul-18	10-Jul-18	122	1 W2.09 -Design Revisions
W 2.09.1360	W2.09 -Special Provisions	2	2	09-Jul-18	10-Jul-18	122	W2.09 -Special Provisions
W2.09.1370	W2.09 -100% Plan Package	5	5	11-Jul-18	17-Jul-18	122	IL W2.09 -100% Plan Package
W2.09.1380	W2.09 -QC / CJV / Interdiscipline	5	5	18-Jul-18	24-Jul-18	122	II W2:09 -QC / CJV / Interdiscipline
W2.09.1410	W2.09 -Final Design	5	5	25-Jul-18	31-Jul-18	122	I W2.09 -Final Design:
W2.09.1420	W2.09 -Submit Final (100% Level) Plan Package to CJV	0	0	04.440	31-Jul-18	122	♦ W2.09:-Submit Final (100% Level) Plan Package to CJV
W2.09.1430	W2.09 - CJV Document Processing	3	3	01-Aug-18	03-Aug-18	122	W2.09 - CUV Document Processing
W2.09.1440	W2.09 -Submit Final (100% Level) Plan Package to CDOT W2.09 - CDOT Review - 100%	0	15	06-Aug-18	03-Aug-18 24-Aug-18	122 122	♦ W2.09 - Submit Final (100% Level) Plan Package to CDOT □ W2.09 - CDOT Review - 100%
W2.09.1450 W2.09.1480	W2.09 - Comment Resolution Meeting (Mandatory)	15	15		24-Aug-18 27-Aug-18	122	t: W2.09:-Comment Resolution Meeting (Mandatory);
	-70 from Monaco Bridge - Release for Construction (RFC)	49	49		29-Oct-18	122	t ,wz.ua,-poninient nesolutori wiesting (wandatory).
W2.09 - Eastbound W2.09.1460	W2.09 - Release for Construction (RFC)	49	49	21-Aug-18 21-Aug-18	29-Oct-18	122	W2.09 - Release for Construction (RFC)
W2.09.1470	W2.09 - Design/Drawings Revisions	10	10	21-Aug-18	04-Sep-18	122	□ W2.09 -Design/Drawings Revisions
W2.09.1490	W2.09 - Update Special Provisions	5	5	28-Aug-18	04-Sep-18	122	W2.09 -Update Special Provisions:
W2.09.1500	W2.09 -RFC Documents	3	3	05-Sep-18	07-Sep-18	122	W2.09 -RFC: Documents:
W2.09.1510	W2.09 -QC / CJV / Interdiscipline	5	5	10-Sep-18	14-Sep-18	122	II W2:09 -QC / CJV / Interdiscipline
W2.09.1540	W2.09 - Finalize RFC Package	5	5	17-Sep-18	21-Sep-18	122	II W2.09:-Finalize: RFC Package
W2.09.1550	W2.09 -Release for Construction (RFC) Submittal to CJV	0	0	17 COP 10	21-Sep-18	122	◆ W2:09 -Release for Construction (RFC) Submittal to CJV
W2.09.1560	W2.09 -CJV Document Processing	5	5	24-Sep-18	28-Sep-18	122	I W2.09 -CJV Document Processing
W2.09.1570	W2.09 -Release for Construction (RFC) Submittal to CDOT	0	0		28-Sep-18	122	◆ W2.09 -Release for Construction;(RFC);Submittal to CDOT;
W2.09.1580	W2.09 CDOT Review - RFC	15	15	01-Oct-18	19-Oct-18	122	D: W2:09 - + CDOT Review:RRC
W2.09.1590	W2.09 -Comment Resolution Meeting	1	1	22-Oct-18	22-Oct-18	122	I. W2:09:-Comment Resolution Meeting
W2.09.1600	W2.09 -Acceptance	0	0		22-Oct-18	122	♦ W2:09 - Acceptance
W 2.09.1610	W2.09 -Final	5	5	23-Oct-18	29-Oct-18	122	II W2.09 -Final
- 14/0 00 1000	W2.09 -RFC Documents to Field	0	0		20 Oct 10	122	
W 2.09.1620	WELDO THE O DOCUMENTO TO FICE	0	0		29-Oct-18		★ W2.09 - RFC Documents to Field:
■ W2.09.1620 ■ W2.10 - Eastbound I-70		130	130	26-Apr-18	29-Oct-18	90	◆ :W2.09 -RFC Documents to:Field:
W2.10 - Eastbound I-70		-	130	•		90	◆ :W2.09 -RFC Documents to:Field:
W2.10 - Eastbound I-70	Quebec off-ramp	130	130	•	29-Oct-18	90	W2.10Střuctural Concept Réports / Plans
W2.10 - Eastbound I-70 W2.10 - Eastbound	O Quebec off-ramp -70 Quebec off-ramp - Structural Concept Reports / Plans	130 41	130 41	26-Apr-18	29-Oct-18 22-Jun-18 22-Jun-18 02-May-18	90 90	W2.10:-Střuctural Concept Reports / Plans I :W2.10:-Preliminary Geotechnical Report
W2.10 - Eastbound I-70 W2.10 - Eastbound W2.10.1020	O Quebec off-ramp -70 Quebec off-ramp - Structural Concept Reports / Plans W2.10 - Structural Concept Reports / Plans	130 41 41	130 41 41	26-Apr-18 26-Apr-18	29-Oct-18 22-Jun-18 22-Jun-18	90 90 90 90 90 93	W2.10Střuctural Concept Réports / Plans
W2.10 - Eastbound I-70 W2.10 - Eastbound W2.10.1020 W2.10.1000	O Quebec off-ramp -70 Quebec off-ramp - Structural Concept Reports / Plans W2.10 -Structural Concept Reports / Plans W2.10 -Preliminary Geotechnical Report W2.10 -Roadway Alignment / Profile W2.10 -Conceptual Design / Layout	130 41 41 5	130 41 41 5	26-Apr-18 26-Apr-18 26-Apr-18 26-Apr-18 30-Apr-18	29-Oct-18 22-Jun-18 22-Jun-18 02-May-18 27-Apr-18 02-May-18	90 90 90 90	W2.10;-Structural Concept Reports / Plans I ;W2.10;-Prefiminary Geotechnical Report i ;W2.10;-Roadway Alignment;/ Profile I ;W2.10;-Roadway Alignment;/ Profile I ;W2.10;-Conceptual Design / Layout
W2.10 - Eastbound I-70 W2.10 - Eastbound W2.10.1020 W2.10.1000 W2.10.1030 W2.10.1010 W2.10.1040	O Quebec off-ramp -70 Quebec off-ramp - Structural Concept Reports / Plans W2.10 - Structural Concept Reports / Plans W2.10 - Preliminary Geotechnical Report W2.10 - Roadway Align ment / Profile W2.10 - Conceptual Design / Layout W2.10 - Concept Plans	130 41 41 5 2	130 41 41 5 2	26-Apr-18 26-Apr-18 26-Apr-18 26-Apr-18 30-Apr-18 03-May-18	29-Oct-18 22-Jun-18 22-Jun-18 02-May-18 27-Apr-18 02-May-18 09-May-18	90 90 90 90 90 93 90 90	W2.10;-Structural Concept Réports / Plans I :W2.10;-Prefiminary Geotechnical Report t :W2.10;-Roadway Align ment;/ Profile I :W2.10;-Conceptual Design / Layout I :W2.10;-Concept Plans
W2.10 - Eastbound I-70 W2.10 - Eastbound W2.10.1020 W2.10.1000 W2.10.1030 W2.10.1010 W2.10.1040 W2.10.1050	O Quebec off-ramp -70 Quebec off-ramp - Structural Concept Reports / Plans W2.10 - Structural Concept Reports / Plans W2.10 - Preliminary Geotechnical Report W2.10 - Roadway Align ment / Profile W2.10 - Conceptual Design / Layout W2.10 - Concept Plans W2.10 - Concept Report	130 41 41 5 2 3 5 5	130 41 41 5 2 3 5 5	26-Apr-18 26-Apr-18 26-Apr-18 26-Apr-18 30-Apr-18	29-Oct-18 22-Jun-18 22-Jun-18 02-May-18 27-Apr-18 02-May-18 09-May-18	90 90 90 90 90 93 90 90 90	W2.10 - Structural Concept Réports / Plans I :W2.10 - Prefiminary Geotechnical Report K W2.10 - Roadway Align ment: / Profile W2.10 - Conceptual Design / Layout I : W2.10 - Concept Plans W2.10 - Concept Plans
W2.10 - Eastbound I-70 W2.10 - Eastbound W2.10.1020 W2.10.1000 W2.10.1030 W2.10.1010 W2.10.1040 W2.10.1050 W2.10.1060	O Quebec off-ramp -70 Quebec off-ramp - Structural Concept Reports / Plans W2.10 - Structural Concept Reports / Plans W2.10 - Preliminary Geotechnical Report W2.10 - Roadway Align ment / Profile W2.10 - Conceptual Design / Layout W2.10 - Concept Plans W2.10 - Concept Report W2.10 - Prepare Concept Package	130 41 41 5 2 3 5 5 5	130 41 41 5 2 3 5 5 5	26-Apr-18 26-Apr-18 26-Apr-18 26-Apr-18 30-Apr-18 03-May-18 03-May-18 10-May-18	29-Oct-18 22-Jun-18 22-Jun-18 02-May-18 27-Apr-18 02-May-18 09-May-18 09-May-18 11-May-18	90 90 90 90 90 93 90 90 90 90	W2.10 -Structural Concept Réports / Plans W2.10 -Prefiminary Geotechnical Report W2.10 -Roadway Align ment: / Profile W2.10 -Roadway Align ment: / Profile W2.10 -Conceptual Design / Layout W2.10 -Concept Plans W2.10 -Concept Report Report W2.10 -Concept Report R
W2.10 - Eastbound I-70 W2.10 - Eastbound W2.10.1020 W2.10.1000 W2.10.1030 W2.10.1010 W2.10.1040 W2.10.1050 W2.10.1060 W2.10.1070	O Quebec off-ramp -70 Quebec off-ramp - Structural Concept Reports / Plans W2.10 - Structural Concept Reports / Plans W2.10 - Preliminary Geotechnical Report W2.10 - Roadway Align ment / Pro file W2.10 - Conceptual Design / Layout W2.10 - Concept Plans W2.10 - Concept Report W2.10 - Prepare Concept Package W2.10 - QC / CJV / Interdiscipline	130 41 41 5 2 3 5 5 2	130 41 41 5 2 3 5 5 5 2	26-Apr-18 26-Apr-18 26-Apr-18 26-Apr-18 30-Apr-18 03-May-18 03-May-18 10-May-18 14-May-18	29-Oct-18 22-Jun-18 22-Jun-18 02-May-18 27-Apr-18 02-May-18 09-May-18 11-May-18 18-May-18	90 90 90 90 93 90 90 90 90 90	W2.10 -Structural Concept Reports / Plans W2.10 -Prefiminary Geotechnical Report W2.10 -Roadway Align ment: / Profile W2.10 -Roadway Align ment: / Profile W2.10 -Conceptual Design / Layout W2.10 -Concept Plans W2.10 -Concept Report Report W2.10 -Concept Report Report Report W2.10 -Concept Rectage W2.10 -QC / CJV / Interdiscipline
W2.10 - Eastbound I-70 W2.10 - Eastbound W2.10.1020 W2.10.1000 W2.10.1030 W2.10.1010 W2.10.1040 W2.10.1050 W2.10.1060 W2.10.1070 W2.10.1100	O Quebec off-ramp -70 Quebec off-ramp - Structural Concept Reports / Plans W2.10 - Structural Concept Reports / Plans W2.10 - Preliminary Geotechnical Report W2.10 - Roadway Align ment / Profile W2.10 - Conceptual Design / Layout W2.10 - Concept Plans W2.10 - Concept Report W2.10 - Prepare Concept Package W2.10 - QC / CJV / Interdiscipline W2.10 - Finalize Structural Concept Reports / Plans	130 41 41 5 2 3 5 5 2 5 2	130 41 41 5 2 3 5 5 2 5 3	26-Apr-18 26-Apr-18 26-Apr-18 26-Apr-18 30-Apr-18 03-May-18 03-May-18 10-May-18	29-Oct-18 22-Jun-18 22-Jun-18 02-May-18 27-Apr-18 02-May-18 09-May-18 11-May-18 18-May-18 23-May-18	90 90 90 90 93 90 90 90 90 90 90	W2.10 -Structural Concept Réports / Plans W2.10 -Preliminary Geotechnical Report W2.10 -Roadway Align ment: / Profile W2.10 -Roadway Align ment: / Profile W2.10 -Conceptual Design / Layout W2.10 -Concept Plans W2.10 -Concept Report W2.10 -Concept Report W2.10 -Concept Report W2.10 -Concept Report W2.10 -Prepare Concept Package I W2.10 -Finalize Structural Concept Reports / Plans W2.10 -Finalize Structural Concept Reports / Plans
W2.10 - Eastbound I-70 W2.10 - Eastbound W2.10.1020 W2.10.1000 W2.10.1030 W2.10.1010 W2.10.1040 W2.10.1050 W2.10.1060 W2.10.1070	O Quebec off-ramp -70 Quebec off-ramp - Structural Concept Reports / Plans W2.10 - Structural Concept Reports / Plans W2.10 - Preliminary Geotechnical Report W2.10 - Roadway Align ment / Pro file W2.10 - Conceptual Design / Layout W2.10 - Concept Plans W2.10 - Concept Report W2.10 - Prepare Concept Package W2.10 - QC / CJV / Interdiscipline	130 41 41 5 2 3 5 5 2	130 41 41 5 2 3 5 5 5 2	26-Apr-18 26-Apr-18 26-Apr-18 26-Apr-18 30-Apr-18 03-May-18 03-May-18 10-May-18 14-May-18	29-Oct-18 22-Jun-18 22-Jun-18 02-May-18 27-Apr-18 02-May-18 09-May-18 11-May-18 18-May-18	90 90 90 90 93 90 90 90 90 90	W2.10 -Structural Concept Reports / Plans W2.10 -Prefiminary Geotechnical Report W2.10 -Roadway Align ment: / Profile W2.10 -Roadway Align ment: / Profile W2.10 -Conceptual Design / Layout W2.10 -Concept Plans W2.10 -Concept Report Report W2.10 -Concept Report Report Report W2.10 -Concept Rectage W2.10 -QC / CJV / Interdiscipline
W2.10 - Eastbound I-70 W2.10 - Eastbound W2.10.1020 W2.10.1000 W2.10.1030 W2.10.1010 W2.10.1040 W2.10.1050 W2.10.1060 W2.10.1070 W2.10.1110	O Quebec off-ramp -70 Quebec off-ramp - Structural Concept Reports / Plans W2.10 - Structural Concept Reports / Plans W2.10 - Preliminary Geotechnical Report W2.10 - Roadway Align ment / Pro file W2.10 - Conceptual Design / Layout W2.10 - Concept Plans W2.10 - Concept Report W2.10 - Prepare Concept Package W2.10 - Prepare Concept Package W2.10 - QC / CJV / Interdiscipline W2.10 - Finalize Structural Concept Reports / Plans W2.10 - Submit Structural Concept Reports and Plans to CJV	130 41 41 5 2 3 5 5 2 5 2 5	130 41 41 5 2 3 5 5 5 2 5 3	26-Apr-18 26-Apr-18 26-Apr-18 30-Apr-18 03-May-18 03-May-18 10-May-18 14-May-18 21-May-18	29-Oct-18 22-Jun-18 22-Jun-18 02-May-18 02-May-18 09-May-18 09-May-18 11-May-18 18-May-18 23-May-18	90 90 90 90 90 93 90 90 90 90 90 90	W2.10 Structural Concept Reports / Plans W2.10 Preliminary Geotechnical Report W2.10 Roadway Align ment: / Profile W2.10 Conceptual Design / Layout W2.10 Concept al Design / Layout W2.10 Concept Plans W2.10 Concept Report W2.10 Concept Report W2.10 Concept Report W2.10 Prepare Concept Package I W2.10 Go / CJV / Interdiscipline W2.10 Finalize Structural Concept Reports / Plans W2.10 Submit Structural Concept Reports Plans W2.10 Submit Structural Concept Reports Plans W2.10 Submit Structural Concept Reports Plans W2.10 Submit Structural Concept Reports Plans W2.10 Submit Structural Concept Reports Plans W2.10 Submit Structural Concept Reports Plans W2.10 Submit Structural Concept Reports Plans W2.10 Submit Structural Concept Reports Plans W2.10 Submit Structural Concept Reports Plans W2.10 Submit Structural Concept Reports Plans Plan
W2.10 - Eastbound I-70 W2.10 - Eastbound W2.10.1020 W2.10.1020 W2.10.1030 W2.10.1010 W2.10.1040 W2.10.1050 W2.10.1060 W2.10.1070 W2.10.1110 W2.10.1110	O Quebec off-ramp -70 Quebec off-ramp - Structural Concept Reports / Plans W2.10 - Structural Concept Reports / Plans W2.10 - Preliminary Geotechnical Report W2.10 - Roadway Align ment / Pro file W2.10 - Conceptual Design / Layout W2.10 - Concept Plans W2.10 - Concept Report W2.10 - Prepare Concept Package W2.10 - QC / CJV / Interdiscipline W2.10 - Finalize Structural Concept Reports / Plans W2.10 - Submit Structural Concept Reports and Plans to CJV	130 41 41 5 2 3 5 5 2 5 2 5 3 0	130 41 41 5 2 3 5 5 2 5 3 0	26-Apr-18 26-Apr-18 26-Apr-18 26-Apr-18 30-Apr-18 03-May-18 03-May-18 10-May-18 14-May-18	29-Oct-18 22-Jun-18 22-Jun-18 02-May-18 02-May-18 09-May-18 09-May-18 11-May-18 18-May-18 23-May-18 23-May-18	90 90 90 90 93 90 90 90 90 90 90 90	W2.10 - Structural Concept Reports / Plans W2.10 - Preliminary Geotechnical Report W2.10 - Roadway Align ment: / Profile W2.10 - Conceptual Design / Layout W2.10 - Concept Plans W2.10 - Concept Report W2.10 - Concept Report W2.10 - Concept Report W2.10 - Concept Report W2.10 - Finalize Concept Package W2.10 - Finalize Structural Concept Reports / Plans W2.10 - Submit Structural Concept Reports / Plans W2.10 - Submit Structural Concept Reports and Plans to CUV
W2.10 - Eastbound I-70 W2.10 - Eastbound W2.10.1020 W2.10.1000 W2.10.1030 W2.10.1010 W2.10.1040 W2.10.1050 W2.10.1060 W2.10.1070 W2.10.1110	O Quebec off-ramp -70 Quebec off-ramp - Structural Concept Reports / Plans W2.10 - Structural Concept Reports / Plans W2.10 - Preliminary Geotechnical Report W2.10 - Roadway Align ment / Pro file W2.10 - Conceptual Design / Layout W2.10 - Concept Plans W2.10 - Concept Report W2.10 - Prepare Concept Package W2.10 - Prepare Concept Package W2.10 - QC / CJV / Interdiscipline W2.10 - Finalize Structural Concept Reports / Plans W2.10 - Submit Structural Concept Reports and Plans to CJV	130 41 41 5 2 3 5 5 2 5 2 5	130 41 41 5 2 3 5 5 5 2 5 3	26-Apr-18 26-Apr-18 26-Apr-18 30-Apr-18 03-May-18 03-May-18 10-May-18 14-May-18 21-May-18	29-Oct-18 22-Jun-18 22-Jun-18 02-May-18 02-May-18 09-May-18 09-May-18 11-May-18 18-May-18 23-May-18	90 90 90 90 90 93 90 90 90 90 90 90	W2.10 Structural Concept Reports / Plans W2.10 Preliminary Geotechnical Report W2.10 Roadway Align ment: / Profile W2.10 Conceptual Design / Layout W2.10 Concept al Design / Layout W2.10 Concept Plans W2.10 Concept Report W2.10 Concept Report W2.10 Concept Report W2.10 Prepare Concept Package I W2.10 Go / CJV / Interdiscipline W2.10 Finalize Structural Concept Reports / Plans W2.10 Submit Structural Concept Reports Plans W2.10 Submit Structural Concept Reports Plans W2.10 Submit Structural Concept Reports Plans W2.10 Submit Structural Concept Reports Plans W2.10 Submit Structural Concept Reports Plans W2.10 Submit Structural Concept Reports Plans W2.10 Submit Structural Concept Reports Plans W2.10 Submit Structural Concept Reports Plans W2.10 Submit Structural Concept Reports Plans W2.10 Submit Structural Concept Reports Plans Plan
W2.10 - Eastbound I-70 W2.10 - Eastbound W2.10.1020 W2.10.1020 W2.10.1030 W2.10.1010 W2.10.1040 W2.10.1050 W2.10.1060 W2.10.1070 W2.10.1110 W2.10.1110 W2.10.1140 W2.10.1170	O Quebec off-ramp -70 Quebec off-ramp - Structural Concept Reports / Plans W2.10 - Structural Concept Reports / Plans W2.10 - Preliminary Geotechnical Report W2.10 - Roadway Align ment / Pro file W2.10 - Concept Layout W2.10 - Concept Plans W2.10 - Concept Report W2.10 - Prepare Concept Package W2.10 - QC / CJV / Interdiscipline W2.10 - Finalize Structural Concept Reports / Plans W2.10 - Submit Structural Concept Reports and Plans to CJV W2.10 - CJV Document Processing W2.10 - Submit Structural Concept Reports and Plans to CDOT	130 41 41 5 2 3 5 5 2 5 2 5 3 0	130 41 41 5 2 3 5 5 2 5 3 0	26-Apr-18 26-Apr-18 26-Apr-18 26-Apr-18 30-Apr-18 03-May-18 10-May-18 14-May-18 21-May-18	29-Oct-18 22-Jun-18 22-Jun-18 02-May-18 02-May-18 09-May-18 09-May-18 11-May-18 18-May-18 23-May-18 23-May-18 01-Jun-18	90 90 90 90 90 90 90 90 90 90 90 90 90	
W2.10 - Eastbound I-70 W2.10 - Eastbound W2.10.1020 W2.10.1020 W2.10.1030 W2.10.1010 W2.10.1040 W2.10.1050 W2.10.1060 W2.10.1070 W2.10.1100 W2.10.1110 W2.10.1140 W2.10.1170	D Quebec off-ramp -70 Quebec off-ramp - Structural Concept Reports / Plans W2.10 - Structural Concept Reports / Plans W2.10 - Preliminary Geotechnical Report W2.10 - Roadway Align ment / Profile W2.10 - Conceptual Design / Layout W2.10 - Concept Plans W2.10 - Concept Report W2.10 - Prepare Concept Package W2.10 - QC / CJV / Interdiscipline W2.10 - Finalize Structural Concept Reports / Plans W2.10 - Submit Structural Concept Reports and Plans to CJV W2.10 - CJV Document Processing W2.10 - Submit Structural Concept Reports and Plans to CDOT	130 41 41 5 2 3 5 5 2 5 2 5 3 0	130 41 41 5 2 3 5 5 2 5 3 0	26-Apr-18 26-Apr-18 26-Apr-18 26-Apr-18 30-Apr-18 03-May-18 10-May-18 14-May-18 21-May-18	29-Oct-18 22-Jun-18 22-Jun-18 02-May-18 27-Apr-18 02-May-18 09-May-18 11-May-18 18-May-18 23-May-18 23-May-18 01-Jun-18 01-Jun-18	90 90 90 90 93 90 90 90 90 90 90 90 90	W2.10:-Structural Concept Reports / Plans W2.10:-Preliminary Geotechnical Report W2.10:-Roadway Alignment / Profile W2.10:-Conceptual Design / Layout W2.10:-Concept Plans W2.10:-Concept Plans W2.10:-Concept Report W2.10:-Prepare: Qoncept Package W2.10:-QC / CJV: / Interdiscipline W2.10:-Finalize: Structural Concept Reports / Plans W2.10:-Submit Structural Concept Reports and Plans to CJV W2.10:-CJV Document Processing W2.10:-Submit Structural Concept Reports and Plans to CDOT
W2.10 - Eastbound I-7(W2.10 - Eastbound W2.10.1020 W2.10.1000 W2.10.1030 W2.10.1010 W2.10.1040 W2.10.1050 W2.10.1060 W2.10.1070 W2.10.1110 W2.10.1110 W2.10.1110 W2.10.1170 W2.10.1170 W2.10.1180 W2.10.1240	O Quebec off-ramp -70 Quebec off-ramp - Structural Concept Reports / Plans W2.10 - Structural Concept Reports / Plans W2.10 - Preliminary Geotechnical Report W2.10 - Roadway Alignment / Pro file W2.10 - Concept Lans W2.10 - Concept Plans W2.10 - Concept Plans W2.10 - Prepare Concept Package W2.10 - Prepare Concept Package W2.10 - Finalize Structural Concept Reports / Plans W2.10 - Submit Structural Concept Reports and Plans to CJV W2.10 - CJV Document Processing W2.10 - Submit Structural Concept Reports and Plans to CDOT W2.10 - CDOT Review W2.10 - COMENT Resolution Meeting (Optional)	130 41 41 5 2 3 5 5 2 5 2 5 3 0	130 41 41 5 2 3 5 5 2 5 3 0 6 0	26-Apr-18 26-Apr-18 26-Apr-18 26-Apr-18 30-Apr-18 03-May-18 10-May-18 14-May-18 21-May-18 24-May-18	29-Oct-18 22-Jun-18 22-Jun-18 02-May-18 02-May-18 09-May-18 09-May-18 11-May-18 18-May-18 23-May-18 23-May-18 01-Jun-18 01-Jun-18 22-Jun-18	90 90 90 90 93 90 90 90 90 90 90 90 90 90 90	
W2.10 - Eastbound I-7(W2.10 - Eastbound W2.10.1020 W2.10.1000 W2.10.1030 W2.10.1010 W2.10.1040 W2.10.1050 W2.10.1060 W2.10.1070 W2.10.1110 W2.10.1110 W2.10.1110 W2.10.1170 W2.10.1170 W2.10.1180 W2.10.1240	D Quebec off-ramp -70 Quebec off-ramp - Structural Concept Reports / Plans W2.10 - Structural Concept Reports / Plans W2.10 - Preliminary Geotechnical Report W2.10 - Roadway Align ment / Profile W2.10 - Conceptual Design / Layout W2.10 - Concept Plans W2.10 - Concept Report W2.10 - Prepare Concept Package W2.10 - QC / CJV / Interdiscipline W2.10 - Finalize Structural Concept Reports / Plans W2.10 - Submit Structural Concept Reports and Plans to CJV W2.10 - CJV Document Processing W2.10 - Submit Structural Concept Reports and Plans to CDOT	130 41 41 5 2 3 5 5 2 5 2 5 3 0	130 41 41 5 2 3 5 5 2 5 3 0	26-Apr-18 26-Apr-18 26-Apr-18 26-Apr-18 30-Apr-18 03-May-18 10-May-18 14-May-18 21-May-18 24-May-18	29-Oct-18 22-Jun-18 22-Jun-18 02-May-18 27-Apr-18 02-May-18 09-May-18 11-May-18 18-May-18 23-May-18 23-May-18 01-Jun-18 01-Jun-18	90 90 90 90 93 90 90 90 90 90 90 90 90	W2.10 - Structural Concept Reports / Plans W2.10 - Prefiminary Geotechnical Report W2.10 - Roadway Align ment / Profile W2.10 - Conceptual Design / Layout W2.10 - Concept Plans W2.10 - Concept Plans W2.10 - Concept Plans W2.10 - Prepare Concept Package W2.10 - Prepare Concept Package W2.10 - Finalize Structural Concept Reports / Plans W2.10 - Submit Structural Concept Reports and Plans to CJV W2.10 - Submit Structural Concept Reports and Plans to CDOT W2.10 - CDOT Review W2.10 - Comment Resolution Meeting (Optional)
W2.10 - Eastbound I-70 W2.10 - Eastbound W2.10.1020 W2.10.1000 W2.10.1030 W2.10.1010 W2.10.1040 W2.10.1050 W2.10.1060 W2.10.1070 W2.10.1110 W2.10.1140 W2.10.1170 W2.10.1180 W2.10.1240 W2.10 - Eastbound	D Quebec off-ramp -70 Quebec off-ramp - Structural Concept Reports / Plans W2.10 - Structural Concept Reports / Plans W2.10 - Preliminary Geotechnical Report W2.10 - Roadway Alignment / Profile W2.10 - Conceptual Design / Layout W2.10 - Concept Plans W2.10 - Concept Report W2.10 - Prepare Concept Package W2.10 - QC / CJV / Interdiscipline W2.10 - Finalize Structural Concept Reports / Plans W2.10 - Submit Structural Concept Reports and Plans to CJV W2.10 - CJV Document Processing W2.10 - Submit Structural Concept Reports and Plans to CDOT W2.10 - CDOT Review W2.10 - CDOT Review W2.10 - Comment Resolution Meeting (Optional) -70 Quebec off-ramp - Preliminary (30% Level) Plan Package W2.10 - 30% Design	130 41 41 5 2 3 5 5 2 5 2 5 3 0	130 41 41 5 2 3 5 5 2 5 3 0 6 0 15 1 34 34	26-Apr-18 26-Apr-18 26-Apr-18 26-Apr-18 30-Apr-18 03-May-18 10-May-18 14-May-18 21-May-18 24-May-18 24-May-18 04-Jun-18 22-Jun-18 07-May-18	29-Oct-18 22-Jun-18 22-Jun-18 22-Jun-18 22-Apr-18 02-May-18 09-May-18 11-May-18 18-May-18 23-May-18 01-Jun-18 01-Jun-18 22-Jun-18 22-Jun-18 22-Jun-18	90 90 90 90 93 90 90 90 90 90 90 90 90 90 90	W2.10 - Structural Concept Reports / Plans W2.10 - Preliminary Geotechnical Report W2.10 - Roadway Alignment / Profile W2.10 - Conceptual Design / Layout W2.10 - Concept Plans W2.10 - Concept Plans W2.10 - Concept Heport W2.10 - Frepare Concept Package W2.10 - Frepare Concept Package W2.10 - Frepare Concept Reports / Plans W2.10 - Finalize Structural Concept Reports / Plans W2.10 - Submit Structural Concept Reports and Plans to CJV W2.10 - CJV Document Processing W2.10 - Submit Structural Concept Reports and Plans to CDOT W2.10 - CDOT Review W2.10 - Comment Resolution Meeting (Optional)
W2.10 - Eastbound I-70 W2.10 - Eastbound W2.10.1020 W2.10.1000 W2.10.1030 W2.10.1040 W2.10.1050 W2.10.1060 W2.10.1070 W2.10.1100 W2.10.1110 W2.10.1140 W2.10.1170 W2.10.1180 W2.10.1240 W2.10.1210	D Quebec off-ramp -70 Quebec off-ramp - Structural Concept Reports / Plans W2.10 - Structural Concept Reports / Plans W2.10 - Preliminary Geotechnical Report W2.10 - Roadway Align ment / Pro file W2.10 - Concept Layout W2.10 - Concept Plans W2.10 - Concept Report W2.10 - Prepare Concept Package W2.10 - QC / CJV / Interdiscipline W2.10 - Finalize Structural Concept Reports / Plans W2.10 - Submit Structural Concept Reports and Plans to CJV W2.10 - CJV Document Processing W2.10 - Submit Structural Concept Reports and Plans to CDOT W2.10 - CDOT Review W2.10 - CDOT Review W2.10 - Comment Resolution Meeting (Optional) -70 Quebec off-ramp - Preliminary (30% Level) Plan Package	130 41 41 5 2 3 5 5 2 5 2 5 3 0	130 41 41 5 2 3 5 5 2 5 3 0 6 0 15 1	26-Apr-18 26-Apr-18 26-Apr-18 26-Apr-18 30-Apr-18 03-May-18 10-May-18 14-May-18 21-May-18 24-May-18	29-Oct-18 22-Jun-18 22-Jun-18 02-May-18 02-May-18 09-May-18 09-May-18 11-May-18 18-May-18 23-May-18 23-May-18 01-Jun-18 01-Jun-18 22-Jun-18 22-Jun-18	90 90 90 90 93 90 90 90 90 90 90 90 90 90 90	W2.10 - Structural Concept Reports / Plans W2.10 - Prefiminary Geotechnical Report W2.10 - Roadway Align ment / Profile W2.10 - Conceptual Design / Layout W2.10 - Concept Plans W2.10 - Concept Plans W2.10 - Concept Plans W2.10 - Prepare Concept Package W2.10 - Prepare Concept Package W2.10 - Finalize Structural Concept Reports / Plans W2.10 - Submit Structural Concept Reports and Plans to CJV W2.10 - Submit Structural Concept Reports and Plans to CDOT W2.10 - CDOT Review W2.10 - Comment Resolution Meeting (Optional)
W2.10 - Eastbound I-70 W2.10 - Eastbound W2.10.1020 W2.10.1000 W2.10.1030 W2.10.1040 W2.10.1050 W2.10.1060 W2.10.1070 W2.10.1100 W2.10.1110 W2.10.1140 W2.10.1170 W2.10.1120 W2.10.1220	D Quebec off-ramp -70 Quebec off-ramp - Structural Concept Reports / Plans W2.10 - Structural Concept Reports / Plans W2.10 - Preliminary Geotechnical Report W2.10 - Roadway Alignment / Profile W2.10 - Conceptual Design / Layout W2.10 - Concept Plans W2.10 - Concept Report W2.10 - Prepare Concept Package W2.10 - QC / CJV / Interdiscipline W2.10 - Finalize Structural Concept Reports / Plans W2.10 - Submit Structural Concept Reports and Plans to CJV W2.10 - CJV Document Processing W2.10 - Submit Structural Concept Reports and Plans to CDOT W2.10 - CDOT Review W2.10 - CDOT Review W2.10 - CDOT Review W2.10 - Comment Resolution Meeting (Optional) -70 Quebec off-ramp - Preliminary (30% Level) Plan Package W2.10 - Preliminary 30% Plan Package	130 41 41 5 2 3 5 5 2 5 2 5 3 0 6 0	130 41 41 5 2 3 5 5 2 5 3 0 6 0 15 1 34 34	26-Apr-18 26-Apr-18 26-Apr-18 26-Apr-18 30-Apr-18 03-May-18 10-May-18 14-May-18 21-May-18 24-May-18 24-May-18 07-May-18 07-May-18	29-Oct-18 22-Jun-18 22-Jun-18 02-May-18 02-May-18 09-May-18 09-May-18 11-May-18 18-May-18 23-May-18 23-May-18 01-Jun-18 01-Jun-18 22-Jun-18 22-Jun-18 22-Jun-18 11-May-18 11-May-18	90 90 90 90 93 90 90 90 90 90 90 90 90 90 90	W2.10 - Structural Concept Reports / Plans W2.10 - Prefiminary Geotechnical Report W2.10 - Roadway Align ment/ Profile W2.10 - Roadway Align ment/ Profile W2.10 - Concept al Design W2.10 - Concept Plans W2.10 - Concept Plans W2.10 - Prepare Concept Plackage W2.10 - Prepare Concept Plackage W2.10 - Prepare Concept Reports / Plans W2.10 - Finalize Structural Concept Reports / Plans W2.10 - Submit Structural Concept Reports and Plans to CJV W2.10 - CJV Document Processing W2.10 - Submit Structural Concept Reports and Plans to CJV W2.10 - CDOT Review W2.10 - COOT Review W2.10 - Comment Resolution Meeting (Optional)
W2.10 - Eastbound I-70 W2.10 - Eastbound W2.10.1020 W2.10.1000 W2.10.1030 W2.10.1010 W2.10.1040 W2.10.1050 W2.10.1060 W2.10.1070 W2.10.1100 W2.10.1110 W2.10.1140 W2.10.1170 W2.10.1120 W2.10.1220 W2.10.1220 W2.10.1270	O Quebec off-ramp -70 Quebec off-ramp - Structural Concept Reports / Plans W2.10 - Structural Concept Reports / Plans W2.10 - Preliminary Geotechnical Report W2.10 - Roadway Alignment / Profile W2.10 - Conceptual Design / Layout W2.10 - Concept Plans W2.10 - Concept Report W2.10 - Prepare Concept Package W2.10 - QC / CJV / Interdiscipline W2.10 - Submit Structural Concept Reports / Plans W2.10 - Submit Structural Concept Reports and Plans to CJV W2.10 - Submit Structural Concept Reports and Plans to CDOT W2.10 - Submit Structural Concept Reports and Plans to CDOT W2.10 - CDOT Review W2.10 - CDOT Review W2.10 - Comment Resolution Meeting (Optional) -70 Quebec off-ramp - Preliminary (30% Level) Plan Package W2.10 - Preliminary 30% Plan Package W2.10 - QC / CJV / Interdiscipline	130 41 41 5 2 3 5 5 5 2 5 3 0 6 0 15 1 34 34 35 5	130 41 41 5 2 3 5 5 2 5 3 0 6 0 15 1 34 34 5 5	26-Apr-18 26-Apr-18 26-Apr-18 26-Apr-18 30-Apr-18 03-May-18 10-May-18 14-May-18 21-May-18 24-May-18 22-Jun-18 07-May-18 07-May-18 14-May-18	29-Oct-18 22-Jun-18 22-Jun-18 22-Jun-18 27-Apr-18 02-May-18 09-May-18 11-May-18 18-May-18 23-May-18 01-Jun-18 01-Jun-18 22-Jun-18 22-Jun-18 22-Jun-18 22-Jun-18 11-May-18	90 90 90 90 93 90 90 90 90 90 90 90 90 90 90	W2.10 - Structural Concept Reports / Plans W2.10 - Prefirmary Geotechnical Report W2.10 - Roadway Align ment/ Profile W2.10 - Concept al Design / Layout W2.10 - Concept Plans W2.10 - Concept Report W2.10 - Concept Report W2.10 - Prepare; Concept Package W2.10 - Prepare; Concept Reports / Plans W2.10 - Finalize Structural Concept Reports / Plans W2.10 - Submit Structural Concept Reports and Plans to CJV W2.10 - Submit Structural Concept Reports and Plans to CJV W2.10 - Submit Structural Concept Reports and Plans to CDOT W2.10 - Submit Structural Concept Reports and Plans to CDOT W2.10 - CJV Document Processing W2.10 - Submit Structural Concept Reports and Plans to CDOT W2.10 - CDOT Review W2.10 - COO Design W2.10 - Preliminary 30% Plan Package W2.10 - QC / CJV / Interdiscipline W2.10 - Finalize
W2.10 - Eastbound I-7(W2.10 - Eastbound W2.10.1020 W2.10.1000 W2.10.1030 W2.10.1040 W2.10.1050 W2.10.1050 W2.10.1060 W2.10.1070 W2.10.1100 W2.10.1110 W2.10.1110 W2.10.1110 W2.10.1120 W2.10.1220 W2.10.1220 W2.10.1220 W2.10.1280 W2.10.1290	O Quebec off-ramp -70 Quebec off-ramp - Structural Concept Reports / Plans W2.10 - Structural Concept Reports / Plans W2.10 - Preliminary Geotechnical Report W2.10 - Roadway Alignment / Profile W2.10 - Concept Plans W2.10 - Concept Plans W2.10 - Concept Plans W2.10 - Prepare Concept Package W2.10 - Prepare Concept Package W2.10 - Submit Structural Concept Reports / Plans W2.10 - Submit Structural Concept Reports and Plans to CJV W2.10 - CJV Document Processing W2.10 - Submit Structural Concept Reports and Plans to CDOT W2.10 - CDOT Review W2.10 - CDOT Review W2.10 - Comment Resolution Meeting (Optional) -70 Quebec off-ramp - Preliminary (30% Level) Plan Package W2.10 - QC / CJV / Interdiscipline W2.10 - Freliminary (30% Level) Plan Package W2.10 - Freliminary (30% Level) Plan Package W2.10 - Freliminary (30% Level) Plan Package	130 41 41 5 2 3 5 5 5 2 5 3 0 6 0 15 1 34 34 5 5	130 41 41 5 2 3 5 5 2 5 3 0 6 0 15 1 34 34 5 5 3	26-Apr-18 26-Apr-18 26-Apr-18 26-Apr-18 30-Apr-18 03-May-18 10-May-18 14-May-18 21-May-18 24-May-18 22-Jun-18 07-May-18 07-May-18 14-May-18	29-Oct-18 22-Jun-18 22-Jun-18 22-Jun-18 02-May-18 02-May-18 09-May-18 11-May-18 18-May-18 23-May-18 01-Jun-18 22-Jun-18 22-Jun-18 22-Jun-18 22-Jun-18 11-May-18 22-Jun-18 22-Jun-18 22-Jun-18 22-Jun-18 23-May-18	90 90 90 90 93 90 90 90 90 90 90 90 90 90 90	W2.10 - Structural Concept Reports / Plans W2.10 - Preliminary, Geotechnical Report W2.10 - Roadway Alignment; / Profile W2.10 - Concept Besign / Layout W2.10 - Concept Plans W2.10 - Concept Plans W2.10 - Concept Report W2.10 - Prepare Concept Package W2.10 - Prepare Concept Reports / Plans W2.10 - Finalize Structural Concept Reports / Plans W2.10 - Submit Structural Concept Reports and Plans to CUV W2.10 - Submit Structural Concept Reports and Plans to CDOT W2.10 - Submit Structural Concept Reports and Plans to CDOT W2.10 - CDOT Review W2.10 - CDOT Review W2.10 - CDOT Reliminary 30% Plan Package W2.10 - Preliminary 30% Plan Package W2.10 - Preliminary 30% Plan Package W2.10 - Preliminary 30% Plan Package
W2.10 - Eastbound I-70 W2.10 - Eastbound W2.10.1020 W2.10.1000 W2.10.1030 W2.10.1040 W2.10.1050 W2.10.1060 W2.10.1070 W2.10.1100 W2.10.1110 W2.10.1140 W2.10.1170 W2.10.1120 W2.10.1220 W2.10.1220 W2.10.1280	O Quebec off-ramp -70 Quebec off-ramp - Structural Concept Reports / Plans W2.10 - Structural Concept Reports / Plans W2.10 - Preliminary Geotechnical Report W2.10 - Roadway Alignment / Profile W2.10 - Conceptual Design / Layout W2.10 - Concept Plans W2.10 - Concept Report W2.10 - Prepare Concept Package W2.10 - QC / CJV / Interdiscipline W2.10 - Submit Structural Concept Reports And Plans to CJV W2.10 - CJV Document Processing W2.10 - Submit Structural Concept Reports and Plans to CDOT W2.10 - Submit Structural Concept Reports and Plans to CDOT W2.10 - CDOT Review W2.10 - CDOT Review W2.10 - Comment Resolution Meeting (Optional) -70 Quebec off-ramp - Preliminary (30% Level) Plan Package W2.10 - Preliminary 30% Plan Package W2.10 - QC / CJV / Interdiscipline W2.10 - Finalize	130 41 41 5 2 3 5 5 5 2 5 3 0 6 0 15 1 34 34 5 5 3	130 41 41 5 2 3 5 5 2 5 3 0 6 0 15 1 34 34 5 5 0	26-Apr-18 26-Apr-18 26-Apr-18 26-Apr-18 26-Apr-18 30-Apr-18 03-May-18 10-May-18 14-May-18 21-May-18 24-May-18 07-May-18 07-May-18 14-May-18 21-May-18	29-Oct-18 22-Jun-18 22-Jun-18 22-Jun-18 02-May-18 02-May-18 09-May-18 11-May-18 18-May-18 23-May-18 01-Jun-18 22-Jun-18 22-Jun-18 22-Jun-18 22-Jun-18 11-May-18 22-Jun-18 22-Jun-18 22-Jun-18 22-Jun-18 23-May-18	90 90 90 90 93 90 90 90 90 90 90 90 90 90 90	W2.10 - Structural Concept Reports / Plans W2.10 - Preliminary Geotechnical Report W2.10 - Roadway Alignment / Profile W2.10 - Concept Besign / Layout W2.10 - Concept Plans W2.10 - Prepare Concept Package W2.10 - Prepare Concept Package W2.10 - Finalize Structural Concept Reports / Plans W2.10 - Finalize Structural Concept Reports of Plans W2.10 - Submit Structural Concept Reports and Plans to CJV W2.10 - Submit Structural Concept Reports and Plans to CDT W2.10 - Submit Structural Concept Reports and Plans to CDT W2.10 - CDQT Review W2.10 - CDQT Review W2.10 - COPT Review W2.10 - Preliminary 30% Plan Package W2.10 - Preliminary 30% Plan Package W2.10 - Preliminary 30% Level Plan Package Submittal W2.10 - Preliminary (30% Level) Plan Package Submittal W2.10 - Preliminary (30% Level) Plan Package Submittal
W2.10 - Eastbound I-7(W2.10 - Eastbound W2.10.1020 W2.10.1000 W2.10.1030 W2.10.1040 W2.10.1050 W2.10.1050 W2.10.1060 W2.10.1070 W2.10.1100 W2.10.1110 W2.10.1110 W2.10.1110 W2.10.1120 W2.10.1220 W2.10.1220 W2.10.1220 W2.10.1280 W2.10.1290	O Quebec off-ramp -70 Quebec off-ramp - Structural Concept Reports / Plans W2.10 - Structural Concept Reports / Plans W2.10 - Preliminary Geotechnical Report W2.10 - Roadway Alignment / Profile W2.10 - Concept Plans W2.10 - Concept Plans W2.10 - Concept Plans W2.10 - Prepare Concept Package W2.10 - Prepare Concept Package W2.10 - Submit Structural Concept Reports / Plans W2.10 - Submit Structural Concept Reports and Plans to CJV W2.10 - CJV Document Processing W2.10 - Submit Structural Concept Reports and Plans to CDOT W2.10 - CDOT Review W2.10 - CDOT Review W2.10 - Comment Resolution Meeting (Optional) -70 Quebec off-ramp - Preliminary (30% Level) Plan Package W2.10 - QC / CJV / Interdiscipline W2.10 - Freliminary (30% Level) Plan Package W2.10 - Freliminary (30% Level) Plan Package W2.10 - Freliminary (30% Level) Plan Package	130 41 41 5 2 3 5 5 5 2 5 3 0 6 0 15 1 34 34 5 5 3 0	130 41 41 5 2 3 5 5 2 5 3 0 6 0 15 1 34 34 5 5 3 0	26-Apr-18 26-Apr-18 26-Apr-18 26-Apr-18 30-Apr-18 03-May-18 10-May-18 14-May-18 21-May-18 04-Jun-18 22-Jun-18 07-May-18 07-May-18 14-May-18 4L 70	29-Oct-18 22-Jun-18 22-Jun-18 22-Jun-18 02-May-18 02-May-18 09-May-18 11-May-18 18-May-18 23-May-18 01-Jun-18 22-Jun-18 22-Jun-18 22-Jun-18 22-Jun-18 11-May-18 22-Jun-18 22-Jun-18 22-Jun-18 22-Jun-18 23-May-18	90 90 90 90 93 90 90 90 90 90 90 90 90 90 90	W2.10 - Structural Concept Reports / Plans W2.10 - Preliminary Geotechnical Report W2.10 - Roadway Alignment / Profile W2.10 - Conceptual Design / Layout W2.10 - Conceptual Design / Layout W2.10 - Concept Plans W2.10 - Prepare Concept Package W2.10 - Prepare Concept Package W2.10 - Prepare Concept Package W2.10 - Finalize Structural Concept Reports / Plans W2.10 - Finalize Structural Concept Reports / Plans W2.10 - Submit Structural Concept Reports and Plans to CJV W2.10 - Submit Structural Concept Reports and Plans to CDV W2.10 - Submit Structural Concept Reports and Plans to CDV W2.10 - CJV Document Processing W2.10 - Comment Resolution Meeting (Optional) W2.10 - Comment Resolution Meeting (Optional) W2.10 - Preliminary 30% Plan Package W2.10 - Preliminary 30% Plan Package W2.10 - Preliminary (30% Level) Plan Package Submittal W2.10 - Preliminary (30% Level) Plan Package Submittal
W2.10 - Eastbound I-70 W2.10 - In 1020 W2.10.1020 W2.10.1030 W2.10.1030 W2.10.1040 W2.10.1050 W2.10.1060 W2.10.1070 W2.10.1100 W2.10.1110 W2.10.1110 W2.10.1120 W2.10.1220 O Quebec off-ramp -70 Quebec off-ramp - Structural Concept Reports / Plans W2.10 - Structural Concept Reports / Plans W2.10 - Preliminary Geotechnical Report W2.10 - Roadway Alignment / Pro file W2.10 - Concept Lans W2.10 - Concept Plans W2.10 - Concept Plans W2.10 - Prepare Concept Package W2.10 - Prepare Concept Package W2.10 - Finalize Structural Concept Reports / Plans W2.10 - Submit Structural Concept Reports and Plans to CJV W2.10 - CJV Document Processing W2.10 - Submit Structural Concept Reports and Plans to CDOT W2.10 - CDOT Review W2.10 - CDOT Review W2.10 - Comment Resolution Meeting (Optional) -70 Quebec off-ramp - Preliminary (30% Level) Plan Package W2.10 - QC / CJV / Interdiscipline W2.10 - Preliminary 30% Plan Package W2.10 - Preliminary (30% Level) Plan Package W2.10 - Preliminary (30% Level) Plan Package W2.10 - Preliminary (30% Level) Plan Package W2.10 - Preliminary (30% Level) Plan Package Submittal	130 41 41 5 2 3 5 5 2 5 3 0 6 0 15 1 34 34 5 5 3 0 CEN	130 41 41 5 2 3 5 5 2 5 3 0 6 0 15 1 34 34 5 5 0	26-Apr-18 26-Apr-18 26-Apr-18 26-Apr-18 30-Apr-18 03-May-18 03-May-18 10-May-18 21-May-18 24-May-18 24-May-18 07-May-18 07-May-18 07-May-18 14-May-18 07-May-18 07-May-18 14-May-18 21-May-18	29-Oct-18 22-Jun-18 22-Jun-18 22-Jun-18 02-May-18 02-May-18 09-May-18 11-May-18 18-May-18 23-May-18 01-Jun-18 22-Jun-18 22-Jun-18 22-Jun-18 22-Jun-18 11-May-18 22-Jun-18 22-Jun-18 22-Jun-18 22-Jun-18 23-May-18	90 90 90 90 93 90 90 90 90 90 90 90 90 90 90	W2.10 - Structural Concept Reports / Plans W2.10 - Preliminary Geotechnical Report W2.10 - Roadway Alignment / Profile W2.10 - Concept Besign / Layout W2.10 - Concept Plans W2.10 - Prepare Concept Package W2.10 - Prepare Concept Package W2.10 - Finalize Structural Concept Reports / Plans W2.10 - Finalize Structural Concept Reports of Plans W2.10 - Submit Structural Concept Reports and Plans to CJV W2.10 - Submit Structural Concept Reports and Plans to CDT W2.10 - Submit Structural Concept Reports and Plans to CDT W2.10 - CDQT Review W2.10 - CDQT Review W2.10 - COPT Review W2.10 - Preliminary 30% Plan Package W2.10 - Preliminary 30% Plan Package W2.10 - Preliminary 30% Level Plan Package Submittal W2.10 - Preliminary (30% Level) Plan Package Submittal W2.10 - Preliminary (30% Level) Plan Package Submittal	

Activity ID	Activity Name	Orgl Dur	Rem Dur	Start	Finish	Total	7	2018 2019 2020 2021 2022 2023 2024
						Float 201		
■ W2.10.1300	W2.10 -CJV Document Processing	6	6	24-May-18	01-Jun-18	99		□ W2.10, -CJV Document Processing
W 2.10.1310	W2.10 -Submit Preliminary (30% Level)Plan Package to CDOT	0	0		01-Jun-18	99		♦ W2.10 -Submit Preliminary (30%:Level)Plan Package to CDOT
- Wo 40 4000	We to CROT R	15		04.1.40	00 1 40			
— W2.10.1320 — W2.10.1350	W2.10 -CDOT Review W2.10 -Comment Resolution Meeting (Optional)	15	15	04-Jun-18 22-Jun-18	22-Jun-18 22-Jun-18	99		□: W2.10:-CDOT Review. □: W2.10:-Comment Resolution Meeting (Optional)
	Ruebec off-ramp - Final (100% Level) Plan Package	66	66		27-Aug-18	90		ii wz. io-comment resolution meeting (Optional)
W2.10.1120	W2.10 -100% Design	66	66	24-May-18	27-Aug-18	90		W 2.10-100% Design
W2.10.1150	W2.10 -Final Geotechnical Report	5	5	24-May-18	31-May-18	101		W2.10;-Final Geotechnical Report
₩2.10.1160	W2.10 -Roadway Geometry Check	3	3	24-May-18	29-May-18	101		II W2.10: Roadway Geometry Check
W 2.10.1130	W2.10 -Prepare 100% Design	10	10	11-Jun-18	22-Jun-18	90		□ W2.10 - Prepare 100% Design
W 2.10.1190	W2.10 -Internal 60% Design Package	0	0		22-Jun-18	90		♦ W2.10 -Internal 60% Design Package
<u></u> W2.10.1200	W2.10 -Independent Design Check	5	5	25-Jun-18	29-Jun-18	90		ll W2.10;-lndependent Design Check
W2.10.1230	W2.10 -Comment Resolution Meeting	1	1	02-Jul-18	02-Jul-18	90		l ;W2.10, -Comment Resolution;Meeting
W2.10.1330	W2.10 - Drawing Revisions (CADD)	3	3	06-Jul-18	10-Jul-18	90		1 W2.10 -Drawing Revisions (CADD)
₩2.10.1340 ₩2.10.1360	W2.10 -Design Revisions W2.10 -Special Provisions	3 2	2	06-Jul-18 09-Jul-18	10-Jul-18 10-Jul-18	90		1 W2.10 -Design' Revisions 1 W2.10 -Special Provisions
W2.10.1360 W2.10.1370	W2.10 - Special Provisions W2.10 - 100% Plan Package	5	5	11-Jul-18	17-Jul-18	90		I W2:10 - Opeda Provisions
W2.10.1380	W2.10 -QC / CJV / Interdiscipline	5	5	18-Jul-18	24-Jul-18	90		II W2:10 -QC / CJV / Interdiscipline
W2.10.1410	W2.10 -Final Design	5	5	25-Jul-18	31-Jul-18	90		I W2.10;-Final Design
W2.10.1420	W2.10 -Submit Final (100% Level) Plan Package to CJV	0	0		31-Jul-18	90		♦ W2.10 -Submit Final (100% Level) Plan Package to CJV
■ W2.10.1430	W2.10 -CJV Document Processing	3	3	01-Aug-18	03-Aug-18	90		I W2.10 -CUV Document Processing
W2.10.1440	W2.10 -Submit Final (100% Level) Plan Package to CDOT	0	0		03-Aug-18	90		♦ W2.10 -Suḥmit; Final (100% Level), Plan; Package to CDOT
_ W 2.10.1450	W2.10 - CDOT Review - 100%	15	15	06-Aug-18		90		□ W2.10:- CDOT Review - 100%
W2.10.1480	W2.10 -Comment Resolution Meeting (Mandatory)	1	1		27-Aug-18	90		l :W2.10:-Comment Resolution Meeting (Mandatory)
	Ruebec off-ramp - Release for Construction (RFC)	49		21-Aug-18		90		180 dol Data - fr O
— W2.10.1460 — W2.10.1470	W2.10 -Release for Construction (RFC) W2.10 -Design/Drawings Revisions	49 10	49 10	21-Aug-18 21-Aug-18	29-Oct-18 04-Sep-18	90		W2.10 - Release for Construction (RFC)
W2.10.1470 W2.10.1490	W2.10 -Design/Drawings Revisions W2.10 -Update Special Provisions	5	5	28-Aug-18	04-Sep-18	90		■ W2.10 -Design Drawings Nevisions
W2.10.1500	W2.10 Speaks Speaker Fovisions W2.10 - RFC Documents	3	3	05-Sep-18	07-Sep-18	90		1 W2.10 -RFC Documents
₩2.10.1510	W2.10 -QC / CJV / Interdiscipline	5	5	10-Sep-18	14-Sep-18	90		II W2:10 -QC / CJV / Interdiscipline
₩2.10.1540	W2.10 -Finalize RFC Package	5	5	17-Sep-18	21-Sep-18	90		II W2.10 - Finalize RFC Package
W 2.10.1550	W2.10 -Release for Construction (RFC) Submittal to CJV	0	0		21-Sep-18	90		♦ W2:10 - Release for Construction (RFC) Submittal to CJV
<u></u> ₩2.10.1560	W2.10 -CJV Document Processing	5	5	24-Sep-18	28-Sep-18	90		II :W2.10 -CJV Document Processing
<u></u> W2.10.1570	W2.10 -Release for Construction (RFC) Submittal to CDOT	0	0		28-Sep-18	90		♦ W2.10 -Release for Construction (RFC) Submittal tα CDOT
W2.10.1580	W2.10 CDOT Review - RFC	15	15	01-Oct-18	19-Oct-18	90		□ W2;10 CDOT Review - RFC
W2.10.1590	W2.10 -Comment Resolution Meeting	0	0	22-Oct-18	22-Oct-18	90		W2.10 - Comment Resolution Meeting
₩2.10.1600 ₩2.10.1610	W2.10 - Acceptance W2.10 - Final	5	5	23-Oct-18	22-Oct-18 29-Oct-18	90		
W2.10.1620	W2.10 - FIRE W2.10	0	0	25-00-10	29-Oct-18	90		♦ W2.10 -RFC Documents to Field:
W2.11 - Westbound I-70 to N	· ·	130	130	26-Apr-18	29-Oct-18	218		
	o Monaco - Structural Concept Reports / Plans	41	41	26-Apr-18		218		
■ W2.11.1020	W2.11 -Structural Concept Reports / Plans	41	41	26-Apr-18	22-Jun-18	218	† † 	E W2.11 - Structural Concept Reports / Plans
W 2.11.1000	W2.11 -Preliminary Geotechnical Report	5	5	26-Apr-18	02-May-18	178		W2.11;-Preliminary, Geotechnical;Report
<u></u> W2.11.1030	W2.11 -Roadway Alignment / Profile	2	2	26-Apr-18	27-Apr-18	181		l W2.11 -Roadway Alignment:/ Profile
W2.11.1010	W2.11 -Conceptual Design / Layout	3	3	30-Apr-18	02-May-18	178		. W2.11 - Conceptual Design / Layout
W2.11.1040	W2.11 -Concept Plans	5	5	03-May-18	09-May-18	178	ļ-ļ- <u> </u> - - - - - - - - - - - - - -	1 W2.11 -ConceptiPlans
— W2.11.1050 — W2.11.1060	W2.11 -Concept Report W2.11 -Prepare Concept Package	5 2	5 2	03-May-18 10-May-18	09-May-18 11-May-18	178 178		I W2.11 -Concept Report
W2.11.1060 W2.11.1070	W2.11 -Prepare Concept Package W2.11 -QC / CJV / Interdiscipline	5	5	14-May-18	18-May-18	218		W2:nt-Pepare Concept Package
W2.11.1100	W2.11 -Finalize Structural Concept Reports / Plans	3	3	21-May-18	23-May-18	218		I W2.11 -Finalize Structural Concept Reports / Plans
W2.11.1110	W2.11 -Submit Structural Concept Reports and Plans to CJV	0	0	Li May 10	23-May-18	218		◆ W2:11 -Submit Structural Concept Reports and Plans to CJV
<u></u> W2.11.1140	W2.11 -CJV Document Processing	6	6	24-May-18	01-Jun-18	218		W2.11-CJV Document Processing
W 2.11.1170	W2.11 -Submit Structural Concept Reports and Plans to CDOT	0	0		01-Jun-18	218		♦ W2.11 - Submit Structural Concept Reports and Plans to CDOT
- Wo 44 4400	World ODOT Decision	15	45	04 1 40	00 1 10	040		H Was to Add to be
— W2.11.1180 — W2.11.1240	W2.11 -CDOT Review W2.11 -Comment Resolution Meeting (Optional)	15	15	04-Jun-18 22-Jun-18	22-Jun-18 22-Jun-18	218 218		□ W2.11 - CDOT Review I: W2.11 - Camment Resolution Meeting (Optional)
	o Monaco - Preliminary (30% Level) Plan Package	34			22-Jun-18	227		i, wz. i.i -comitient nesoluton weeting (opnoral)
W2.11.1210	W2.11 -30% Design	34	34	07-May-10	22-Jun-18	227	· 	
W2.11.1220	W2.11 -Preliminary 30% Plan Package	5	5	07-May-18	11-May-18	178		I W2.11 -Preliminary 30% Plan Package
W2.11.1270	W2.11 -QC / CJV / Interdiscipline	5	5	14-May-18	18-May-18	178		I W2:11 -QC / CJV/ Interdiscipline
W 2.11.1280	W2.11 -Finalize	3	3	21-May-18	23-May-18	178	<u> </u>	II. W2;11: Finalize:
Remaining Level of Effort R	lemaining Work							
_		CEN	TRA	AL 70				Central 70
	ritical Remaining Work		ge 191 of					Front Range
Actual Work ◆ M	lilestone		filter: All A					Mobility Group
								mooning aroup

Activity ID		Activity Name	Orgl Dur	Rem Dur	Start	Finish	Total Float 20	
	■ W2.11.1290	W2.11 -Preliminary (30% Level)Plan Package Submittal	0	0		23-May-18	178	
	W 2.11.1300	W2.11 -CJV Document Processing	6	6	24-May-18	01-Jun-18	178	—II
	W2.11.1310	W2.11 -Submit Preliminary (30% Level)Plan Package to CDOT	0	0		01-Jun-18	178	78 ♦ W2.11-Submit Preliminary (30% Level) Plan Package to CDOT
	- W0 44 4000	WO 11 CDOT Daview	45	45	04 him 10	00 him 10	007	
	W2.11.1320 W2.11.1350	W2.11 - CDOT Review	15	15 1	04-Jun-18 22-Jun-18	22-Jun-18 22-Jun-18	227 227	
		W2.11 -Comment Resolution Meeting (Optional) 70 to Monaco - Final (100% Level) Plan Package	66	66		27-Aug-18	218	
	W2.11 - Westboulld I-	W2.11 -100% Design	66	66	24-May-18		218	
	W2.11.1150	W2.11 - Final Geotechnical Report	5	5	24-May-18	31-May-18	229	—
	W2.11.1160	W2.11 -Roadway Geometry Check	3	3	24-May-18	29-May-18	229	—
	W2.11.1130	W2.11 -Prepare 100% Design	10	10	11-Jun-18	22-Jun-18	218	
	W2.11.1190	W2.11 -Internal 60% Design Package	0	0		22-Jun-18	218	
	W 2.11.1200	W2.11 -Independent Design Check	5	5	25-Jun-18	29-Jun-18	218	18 k W2.11 - Independent Design Check
	W2.11.1230	W2.11 -Comment Resolution Meeting	1	1	02-Jul-18	02-Jul-18	218	18 W2.11-Comment Resolution Meeting
	W 2.11.1330	W2.11 -Drawing Revisions (CADD)	3	3	06-Jul-18	10-Jul-18	218	18 1 W2.11 - Drawing Revisions (CADD)
	W 2.11.1340	W2.11 -Design Revisions	3	3	06-Jul-18	10-Jul-18	218	18 W2.11 - Design Revisions
	W 2.11.1360	W2.11 -Special Provisions	2	2	09-Jul-18	10-Jul-18	218	
	W2.11.1370	W2.11 -100% Plan Package	5	5	11-Jul-18	17-Jul-18	218	— <mark> </mark>
	W2.11.1380	W2.11 -QC / CJV / Interdiscipline	5	5	18-Jul-18	24-Jul-18	218	— <mark> </mark>
	W2.11.1410	W2.11 -Final Design	5	5	25-Jul-18	31-Jul-18	218	
	W2.11.1420	W2.11 -Submit Final (100% Level) Plan Package to CJV	0	0	01.10	31-Jul-18	218	
	W2.11.1430	W2.11 -CJV Document Processing	3	3	01-Aug-18	03-Aug-18	218	
	W2.11.1440	W2.11 -Submit Final (100% Level) Plan Package to CDOT	0	15	06 4 10	03-Aug-18	218	—
	W2.11.1450 W2.11.1480	W2.11 - CDOT Review - 100% W2.11 - Comment Resolution Meeting (Mandatory)	15	15 1	06-Aug-18	24-Aug-18 27-Aug-18	218 218	—
		70 to Monaco - Release for Construction (RFC)	49	49		29-Oct-18	218	<u></u>
	W2.11 - Westboulld I	W2.11 -Release for Construction (RFC)	49	49	21-Aug-18		218	
	W2.11.1470	W2.11 - Design/Drawings Revisions	10	10	21-Aug-18	04-Sep-18	218	
	W2.11.1490	W2.11 - Update Special Provisions	5	5	28-Aug-18	04-Sep-18	218	———————————————————————————————————————
	W2.11.1500	W2.11 -RFC Documents	3	3	05-Sep-18	07-Sep-18	218	—
	W2.11.1510	W2.11 -QC / CJV / Interdiscipline	5	5	10-Sep-18	14-Sep-18	218	
	W 2.11.1540	W2.11 -Finalize RFC Package	5	5	17-Sep-18	21-Sep-18	218	
	W 2.11.1550	W2.11 -Release for Construction (RFC) Submittal to CJV	0	0		21-Sep-18	218	18
	W 2.11.1560	W2.11 -CJV Document Processing	5	5	24-Sep-18	28-Sep-18	218	18 I :W2.11:-CJV Ddcument Processing:
	W 2.11.1570	W2.11 -Release for Construction (RFC) Submittal to CDOT	0	0		28-Sep-18	218	18
	W 2.11.1580	W2.11 CDOT Review - RFC	15	15	01-Oct-18	19-Oct-18	218	18
	W 2.11.1590	W2.11 -Comment Resolution Meeting	1	1	22-Oct-18	22-Oct-18	218	
	W2.11.1600	W2.11 -Acceptance	0	0		22-Oct-18	218	—
	W2.11.1610	W2.11 -Final	5	5	23-Oct-18	29-Oct-18	218	— <mark> </mark>
	W2.11.1620	W2.11 -RFC Documents to Field	0	0		29-Oct-18	218	<u> </u>
		und on-ramp (West of DRIR)	130	130	26-Apr-18	29-Oct-18	204	
		bound on-ramp (West of DRIR) - Structural Concept Reports / Plans	41	41	26-Apr-18		204	
	W2.12.1020	W2.12 - Structural Concept Reports / Plans	41 5	41	26-Apr-18	22-Jun-18	204	———————————————————————————————————————
	W2.12.1000	W2.12 - Preliminary Geotechnical Report	-	5	26-Apr-18	02-May-18 27-Apr-18	178 181	—
	W2.12.1030	W2.12 -Roadway Align ment / Profile	3	3	26-Apr-18 30-Apr-18		178	
	W2.12.1010 W2.12.1040	W2.12 -Conceptual Design / Layout W2.12 -Concept Plans	5	5	03-May-18	02-May-18 09-May-18	178	
	W2.12.1040 W2.12.1050	W2.12 -Concept Flans W2.12 -Concept Report	5	5	03-May-18	09-May-18	178	
	W2.12.1060	W2.12 - Prepare Concept Package	2	2	10-May-18	11-May-18	178	
	W2.12.1000	W2.12 - 1 repare Concept 1 ackage W2.12 - QC / CJV / Interdiscipline	5	5	14-May-18	18-May-18	204	—
	W2.12.1100	W2.12 - Finalize Structural Concept Reports / Plans	3	3	21-May-18	23-May-18	204	
	W2.12.1110	W2.12 - Submit Structural Concept Reports and Plans to CJV	0	0	,	23-May-18	204	
	W 2.12.1140	W2.12 -CJV Document Processing	6	6	24-May-18	01-Jun-18	204	04 II W2.12 -CJV Þocument Processing
	W 2.12.1170	W2.12 -Submit Structural Concept Reports and Plans to CDOT	0	0		01-Jun-18	204	04 ♦ W2.12 - Submit, Structural Concept ;Reports and Plans to CDOT.
	W2.12.1180	W2.12 -CDOT Review	15	15	04-Jun-18	22-Jun-18	204	———————————————————————————————————————
	W2.12.1240	W2.12 -Comment Resolution Meeting (Optional)	1	1	22-Jun-18	22-Jun-18	204	—
		bound on-ramp (West of DRIR) - Preliminary (30% Level) Plan Package	34	34	07-May-18		213	
	W2.12.1210	W2.12 -30% Design	34	34	07-May-18	22-Jun-18	213	
	W2.12.1220	W2.12 -Preliminary 30% Plan Package	5	5	07-May-18	11-May-18	178	
	W2.12.1270	W2.12 -QC / CJV / Interdiscipline	5	5	14-May-18	18-May-18	178	78 I W2:12 -QC / CJV//Interdiscipline
Remaining	g Level of Effort	Remaining Work		ITD	A I 70			A Control 70
_	vel of Effort	Critical Remaining Work	CEN	IIK/	AL 70			© → Central 70
Actual Wo		♦ Milestone	Pa	age 192 d	of 399			Front Range
Actual WO	→ •	▼ IVIIIGGEOTIG			Activities			Mobility Group

Activity ID	Activity Name	Orgl Dur	Rem Dur	Start	Finish	Total Float 201	
W2.12.1280	W2.12 -Finalize	3	3	21-May-18	23-May-18	178	JJ S J J J J A J A J A J A J
W2.12.1290	W2.12 -Preliminary (30% Level)Plan Package Submittal	0	0	,	23-May-18	178	♦ W2:12 - Preliminary; (30% Level) Plan Package Submittal
W2.12.1300	W2.12 -CJV Document Processing	6	6	24-May-18	01-Jun-18	178	■ W2.12 - CJV Document Processing
W2.12.1310	W2.12 -Submit Preliminary (30% Level)Plan Package to CDOT	0	0	•	01-Jun-18	178	♦ W2.12 -Submit Preliminary (30% Level)Plan Package to CDOT
W 2.12.1320	W2.12 -CDOT Review	15	15	04-Jun-18	22-Jun-18	213	□ W2.12-CDOT Review
W2.12.1350	W2.12 -Comment Resolution Meeting (Optional)	1	1	22-Jun-18	22-Jun-18	213	I W2.12-Comment Resolution Meeting (Optional)
W2.12 - Quebec Westbou	und on-ramp (West of DRIR) - Final (100% Level) Plan Package	66	66	24-May-18	27-Aug-18	204	
<u></u> W2.12.1120	W2.12 -100% Design	66	66	24-May-18	27-Aug-18	204	: W2.12:-100% Design
<u></u> W2.12.1150	W2.12 - Final Geotechnical Report	5	5	24-May-18	31-May-18	215	🕻 :W2.12:-Final Geotechnical Report
W2.12.1160	W2.12 -Roadway Geometry Check	3	3	24-May-18	29-May-18	215	li W2.12-Roadway Geometry Check
W2.12.1130	W2.12 -Prepare 100% Design	10	10	11-Jun-18	22-Jun-18	204	□ W2.12 - Prepare 100% Design
W2.12.1190	W2.12 -Internal 60% Design Package	0	0	05 1 10	22-Jun-18	204	♦ W2.12 - Internal 60% Design Package
W2.12.1200	W2.12 -Independent Design Check	5	5	25-Jun-18	29-Jun-18	204	W2.12:-Independent Design Check
₩2.12.1230 ₩2.12.1330	W2.12 -Comment Resolution Meeting	3	3	02-Jul-18	02-Jul-18	204	W2.12 - Comment Resolution Meeting
W2.12.1330 W2.12.1340	W2.12 - Drawing Revisions (CADD) W2.12 - Design Revisions	3	3	06-Jul-18 06-Jul-18	10-Jul-18 10-Jul-18	204	1 W2.12 -Drawing Revisions (CADD) 1 W2.12 -Design Revisions
W2.12.1340 W2.12.1360	W2.12 - Design nevisions W2.12 - Special Provisions	2	2	09-Jul-18	10-Jul-18	204	W2.12 -Special Provisions
W2.12.1300 W2.12.1370	W2.12 -100% Plan Package	5	5	11-Jul-18	17-Jul-18	204	I: W2:12 +100% Plan Package
W2.12.1380	W2.12 -QC / CJV / Interdiscipline	5	5	18-Jul-18	24-Jul-18	204	W2.12 -QC / CJV / Interdiscipline
W2.12.1410	W2.12 -Final Design	5	5	25-Jul-18	31-Jul-18	204	I W2.12'-Final Design
W2.12.1420	W2.12 -Submit Final (100% Level) Plan Package to CJV	0	0		31-Jul-18	204	♦ 'W2.12'-Submit'Final (100% Level) Plan Package to CJV
W2.12.1430	W2.12 -CJV Document Processing	3	3	01-Aug-18	03-Aug-18	204	I W2.12 -CJV Document Processing
■ W2.12.1440	W2.12 -Submit Final (100% Level) Plan Package to CDOT	0	0		03-Aug-18	204	• W2.12 -Submit Final (100% Level) Plan Package to CDOT
W2.12.1450	W2.12 - CDOT Review - 100%	15	15	06-Aug-18	24-Aug-18	204	□ W2.12:-CDOT:Review - 100%
W 2.12.1480	W2.12 -Comment Resolution Meeting (Mandatory)	1	1	27-Aug-18	27-Aug-18	204	(W2.12-Comment Resolution Meeting (Mandatory)
W2.12 - Quebec Westbou	und on-ramp (West of DRIR) - ase for Construction (RFC)	49	49	21-Aug-18	29-Oct-18	204	
W2.12.1460	W2.12 -Release for Construction (RFC)	49	49	21-Aug-18	29-Oct-18	204	: W2.12 - Release for Construction; (RFC);
<u></u> W2.12.1470	W2.12 -Design/Drawings Revisions	10	10	21-Aug-18	04-Sep-18	204	🗓 W2.12 -Design/Drawings Revisions
W2.12.1490	W2.12 -Update Special Provisions	5	5	28-Aug-18	04-Sep-18	204	II W2.12 -Update Special Provisions
W2.12.1500	W2.12 -RFC Documents	3	3	05-Sep-18	07-Sep-18	204	I W2.12 -RFC Documents
W2.12.1510	W2.12 -QC / CJV / Interdiscipline	5	5	10-Sep-18	14-Sep-18	204	II W2.12 -QC / CJV / Interdiscipline
W2.12.1540	W2.12 - Finalize RFC Package	5	5	17-Sep-18	21-Sep-18	204	
W2.12.1550	W2.12 -Release for Construction (RFC) Submittal to CJV	0	0	04.040	21-Sep-18	204	W2:12 - Release for Construction (RFC) Submittal to CJV W2.12 - CJV Document Processing
₩2.12.1560 ₩2.12.1570	W2.12 -CJV Document Processing W2.12 -Release for Construction (RFC) Submittal to CDOT	5	5	24-Sep-18	28-Sep-18 28-Sep-18	204	
W2.12.1580	W2.12 - CDOT Review - RFC	15	15	01-Oct-18	19-Oct-18	204	■ W2:12 CDOT Review - RFC
W2.12.1500 W2.12.1590	W2.12 - ODOT Neview - Tit O W2.12 - Comment Resolution Meeting	10	1	22-Oct-18	22-Oct-18	204	I. W2:12 - Comment Resolution Meeting
W2.12.1600	W2.12 - Acceptance	0	0		22-Oct-18	204	◆ W2:12:-Acceptance
W2.12.1610	W2.12 -Final	5	5	23-Oct-18	29-Oct-18	204	ß W2.12 - Final
W2.12.1620	W2.12 -RFC Documents to Field	0	0		29-Oct-18	204	♦ W2.12 -RFC Doduments to Field
W2.13 - Quebec Westbound	d on-ramp (East of DRIR)	130	130	26-Apr-18	29-Oct-18	139	
W2.13 - Quebec Westbou	und on-ramp (East of DRIR) - Structural Concept Reports / Plans	41	41	26-Apr-18	22-Jun-18	139	
■ W2.13.1020	W2.13 -Structural Concept Reports / Plans	41	41	26-Apr-18	22-Jun-18	139	. W2.13:-Structural Concept Reports / Plans
<u></u> W2.13.1000	W2.13 -Preliminary Geotechnical Report	5	5	26-Apr-18	02-May-18	139	I W2.13 - Preliminary Geotechnical Report
<u></u> W2.13.1030	W2.13 -Roadway Alignment / Profile	2	2	26-Apr-18	27-Apr-18	142	[W2.13 -Roadway Alignment / Profile
W2.13.1010	W2.13 -Conceptual Design / Layout	3	3	30-Apr-18	02-May-18	139	I W2.13 -Conceptual Design / Layout
W2.13.1040	W2.13 -Concept Plans	5	5	03-May-18	09-May-18	139	I W2.13 -Concept Plans
W2.13.1050	W2.13 - Concept Report	5	5	03-May-18	09-May-18	139	I W2.13 -Concept Report
₩2.13.1060 ₩2.13.1070	W2.13 -Prepare Concept Package W2.13 -QC / CJV / Interdiscipline	5	5	10-May-18 14-May-18	11-May-18 18-May-18	139 139	I W2.13 -Prepare Concept Package I W2.13 -QC / CJV/ /interdiscipline
W2.13.1070 W2.13.1100	W2.13 -QC / C3V / Interdiscipline W2.13 -Finalize Structural Concept Reports / Plans	3	3	21-May-18	23-May-18	139	I, W2:13 - Finalize; Structural Concept : Reports / Plans;
W2.13.1100 W2.13.1110	W2.13 - Submit Structural Concept Reports and Plans to CJV	0	0	Z1-Way-10	23-May-18	139	
W2.10.1110	W2.10 -Submit Structural Gondept Heports and Flams to Gov		0		20-Way-10	100	▼ MV2. IS POLICITIC DI NOLI LA COTTOCALI LE POTO CALILOTI ACUIS LO CONV
■ W2.13.1140	W2.13 -CJV Document Processing	6	6	24-May-18	01-Jun-18	139	W2.13 -CJV Document Processing
W2.13.1170	W2.13 -Submit Structural Concept Reports and Plans to CDOT	0	0	-	01-Jun-18	139	♦ W2.13 -Submit Structural Concept Reports and Plans to CDOT
■ W2.13.1180	W2.13 -CDOT Review	15	15	04-Jun-18	22-Jun-18	139	□ W2.13-CDOT Review
■ W2.13.1240	W2.13 -Comment Resolution Meeting (Optional)	1	1	22-Jun-18	22-Jun-18	139	I W2.13 -Comment Resolution Meeting (Optional)
	und on-ramp (East of DRIR) - Preliminary (30% Level) Plan Package	34	34		22-Jun-18	148	
W2.13.1210	W2.13 -30% Design	34	34	07-May-18	22-Jun-18	148	□□ W2.13:-30% Design
W 2.13.1220	W2.13 -Preliminary 30% Plan Package	5	5	07-May-18	11-May-18	148	II. W2.13 -Preliminary 30% Plan Package
Actual Level of Effort	Remaining Work Critical Remaining Work Milestone		ITRA age 193 of	AL 70			Front Range
		TASK	filter: All A	Activities			Mobility Group

Activity ID		Activity Name	Orgl Dur	Rem Du	ur Start	Finish	Total		
							Float		2018 2019 2020 2021 2022 2023 2024
	W2.13.1270	W2.13 -QC / CJV / Interdiscipline	5	5	14-May-18	18-May-18	148		;1; W2;13;QC;/;CJV;/;Interdiscipline
	W 2.13.1280	W2.13 - Finalize	3	3	21-May-18	23-May-18	148		W2:13:Finalize
	W 2.13.1290	W2.13 -Preliminary (30% Level)Plan Package Submittal	0	0		23-May-18	148		W2:13 - Preliminaty (30% Level) Plan Package Submittal
	W 2.13.1300	W2.13 -CJV Document Processing	6	6	24-May-18	01-Jun-18	148		II W2.13 -CJV Document Processing
	W 2.13.1310	W2.13 -Submit Preliminary (30% Level)Plan Package to CDOT	0	0		01-Jun-18	148		♦ W2.13 -Submit Preliminary (30% Level)Plan Package to CDOT
	W2.13.1320	W2.13 -CDOT Review	15	15	04-Jun-18	22-Jun-18	148		□ W2.13-CDOT Review
	W2.13.1350	W2.13 -Comment Resolution Meeting (Optional)	1	1	22-Jun-18	22-Jun-18	148		II: W2.13: Comment Resolution Meeting (Optional)
	W2.13 - Quebec Wes	stbound on-ramp (East of DRIR) - Final (100% Level) Plan Package	66	66	24-May-18	27-Aug-18	139	4	
	W2.13.1120	W2.13 -100% Design	66	66	24-May-18	27-Aug-18	139		:W2.13:-100% Design
	W2.13.1150	W2.13 -Final Geotechnical Report	5	5	24-May-18	31-May-18	150		II W2.13'-Final Geotechnical Report
	W2.13.1160	W2.13 -Roadway Geometry Check	3	3	24-May-18	29-May-18	150		II. W2.13:-Roadway Geometry Check
	W2.13.1130	W2.13 -Prepare 100% Design	10	10	11-Jun-18	22-Jun-18	139	1 1 1	ID: W2.13: Prepare 100% Design
	W2.13.1190	W2.13 -Internal 60% Design Package	0	0		22-Jun-18	139		
	W2.13.1200	W2.13 -Independent Design Check	5	5	25-Jun-18	29-Jun-18	139	- 1 1 1	I W2.13:-Independent Design Check
	W2.13.1230	W2.13 -Comment Resolution Meeting	1	1	02-Jul-18	02-Jul-18	139	1 1 1 1	I W2.13 - Comment Resolution Meeting
	W2.13.1330	W2.13 -Drawing Revisions (CADD)	3	3	06-Jul-18	10-Jul-18	139	-11 1 1 1	II W2.13 -Drawing; Revisions (CADD)
	W2.13.1340	W2.13 -Design Revisions	3	3	06-Jul-18	10-Jul-18	139	i i i	I W2.13 -Design Revisions
	W2.13.1360	W2.13 -Special Provisions	2	2	09-Jul-18	10-Jul-18	139		W2.13 -Special Provisions
	W2.13.1370	W2.13 -100% Plan Package	5	5	11-Jul-18	17-Jul-18	139	- 1 1 1	I W2:13 -100% Plah Package
	W2.13.1380	W2.13 -QC / CJV / Interdiscipline	5	5	18-Jul-18	24-Jul-18	139		I W2:13 -QC / CJV / Interdiscipline
	W2.13.1410	W2.13 -Final Design	5	5	25-Jul-18	31-Jul-18	139	-11 1 1 1	I ∵W2.13;-Final Design
	W2.13.1420	W2.13 -Submit Final (100% Level) Plan Package to CJV	0	0		31-Jul-18	139	1 1 1	. W2.13;-Submit;Final;(100%; Level); Plan;Package to CUV
	W2.13.1430	W2.13 -CJV Document Processing	3	3	01-Aug-18	03-Aug-18	139		I W2.13 - CJV Document Processing
	W2.13.1440	W2.13 -Submit Final (100% Level) Plan Package to CDOT	0	0		03-Aug-18	139		◆ W2.13 -Submit Final (100% Level) Plan Package to CDOT
	W2.13.1450	W2.13 - CDOT Review - 100%	15	15	06-Aug-18		139	1 1 1 1	□ W2.13- CDOT Review + 100%
	W2.13.1480	W2.13 -Comment Resolution Meeting (Mandatory)	1	1		27-Aug-18	139		[W2.13-Comment Resolution Meeting (Mandatory)
		stbound on-ramp (East of DRIR) - Release for Construction (RFC)	49	49		29-Oct-18		1 1 1	
	W2.13.1460	W2.13 -Release for Construction (RFC)	49	49	21-Aug-18		139		:W2.13 - Release for Construction: (RFC):
	W2.13.1470	W2.13 -Design/Drawings Revisions	10	10	21-Aug-18	04-Sep-18	139	-	□ W2.13 -Design/Drawings Revisions
	W2.13.1490	W2.13 -Update Special Provisions	5	5	28-Aug-18	04-Sep-18	139		W2.13 - Update Special Provisions
	W2.13.1500	W2.13 -RFC Documents	3	3	05-Sep-18	07-Sep-18	139	41 1 1 1	I W2.13 -RFC Documents
	W2.13.1510	W2.13 -QC / CJV / Interdiscipline	5	5	10-Sep-18	14-Sep-18	139		:II. W2::13 -QC / CJV:/ Interdiscipline
	W2.13.1540	W2.13 -Finalize RFC Package	5	5	17-Sep-18	21-Sep-18	139		II; W2:13:-Finalize:RFC Package
	W2.13.1550	W2.13 -Release for Construction (RFC) Submittal to CJV	0	0		21-Sep-18	139		♦ W2.13:-Release for Construction (RFC) Submittal to CJV
	W2.13.1560	W2.13 -CJV Document Processing	5	5	24-Sep-18	28-Sep-18	139	-1 1 1 1	
	W2.13.1570	W2.13 -Release for Construction (RFC) Submittal to CDOT	0	0		28-Sep-18	139	-1 : : :	♦ W2.13 -Release for Construction (RFC) Submittal to CDOT
	W2.13.1580	W2.13 CDOT Review - RFC	15	15	01-Oct-18	19-Oct-18	139	1 1 1	□: W2;13 - + CÞÓT Review,-:RFC
	W2.13.1590	W2.13 -Comment Resolution Meeting	1	1	22-Oct-18	22-Oct-18	139		I: W2:13:-Comment Resolution Meeting
	W2.13.1600	W2.13 - Acceptance	0	0		22-Oct-18	139		₩2:13:-Acceptance
	W2.13.1610	W2.13 -Final	5	5	23-Oct-18	29-Oct-18	139	-1 1 1 1	II W2.13 -Final
	W2.13.1620	W2.13 -RFC Documents to Field	0	0		29-Oct-18	139	11 1 1 1	♦ W2.13 -RFC Documents to Field
		ound off-ramp (SE of DRIR)	130	130	26-Apr-18	29-Oct-18	139	i i i	
		stbound off-ramp (SE of DRIR) - Structural Concept Reports / Plans	41	41	26-Apr-18	22-Jun-18	139		<u> </u>
	W2.16.1020	W2.16 -Structural Concept Reports / Plans	41	41	26-Apr-18	22-Jun-18	139	- 1 1 1	W2.16-Structural Concept Reports / Plans
	W2.16.1000	W2.16 -Preliminary Geotechnical Report	5	5	26-Apr-18	02-May-18	139	-11 : : :	1 W2.16 - Preliminary Geotechnical Report
	W2.16.1030	W2.16 -Roadway Alignment / Pro file	2	2	26-Apr-18	27-Apr-18	142	-11 1 1 1	W2.16-Roadway Alignment/Profile
	W2.16.1010	W2.16 -Conceptual Design / Layout	3	3	30-Apr-18	02-May-18	139	1 1 1	W2.16 -Conceptual Design / Layout
	W2.16.1040	W2.16 -Concept Plans	5	5	03-May-18	09-May-18	139		I W2.16 -Concept Plans
	W2.16.1050	W2.16 -Concept Report	5	5	03-May-18	09-May-18	139	-	1 W2.16 -Concept Report
	W2.16.1060	W2.16 -Prepare Concept Package	2	2	10-May-18	11-May-18	139	1 1 1 1	I W2.16 -Prepare Concept Package
	W2.16.1070	W2.16 -QC / CJV / Interdiscipline	5	5	14-May-18	18-May-18	139	-11 1 1 1	I W2:16 -QC / CJV / Interdiscipline
	W2.16.1100	W2.16 - Finalize Structural Concept Reports / Plans	3	3	21-May-18	23-May-18	139	- 1 1 1	W2:16 - Finalize: Structural Concept: Reports / Plans
	W2.16.1110	W2.16 -Submit Structural Concept Reports and Plans to CJV	0	0		23-May-18	139		. W2:16 - Submit Structural Concept Reports and Plans to CJV
	W 2.16.1140	W2.16 -CJV Document Processing	6	6	24-May-18	01-Jun-18	139	1 1 1	W2.16 -CJV Document Processing
	W2.16.1170	W2.16 -Submit Structural Concept Reports and Plans to CDOT	0	0		01-Jun-18	139		♦ W2.16 -Submit Structural Concept Reports and Plans to CDOT
	W2.16.1180	W2.16 -CDOT Review	15	15	04-Jun-18	22-Jun-18	139		□ W2.16-CDOT Review
	W2.16.1240	W2.16 -Comment Resolution Meeting (Optional)	1	1	22-Jun-18	22-Jun-18	139		II W2.16-Comment Resolution Meeting (Optional)
		stbound off-ramp (SE of DRIR) - Preliminary (30% Level) Plan Package	34	34		22-Jun-18	148	-	
	W2.16.1210	W2.16 -30% Design	34	34	07-May-18	22-Jun-18	148	<u> </u>	
Remain	ing Level of Effort	Remaining Work	CEN	ITD	AL 70				© Central 70
Actual L	evel of Effort	Critical Remaining Work							
Actual \		◆ Milestone		age 194					Front Range
Actual	▼		TASŁ	K filter: A	II Activities				Mobility Group

Activity ID	Activity Name	Orgl Dur	Rem Dur	Start	Finish	Total Float	2017	2018 2019 2020 2021 2022 2023 2024
<u></u> W2.16.1220	W2.16 -Preliminary 30% Plan Package	5	5	07-May-18	11-May-18	148		:I. W2.16 -Preliminary 30% Plan Package
<u></u> W2.16.1270	W2.16 -QC / CJV / Interdiscipline	5	5	14-May-18	18-May-18	148		II W2:16 - QC / CJV:/:Interdiscipline
W2.16.1280	W2.16 - Finalize	3	3	21-May-18	23-May-18	148		W2:16 - Finalize
W2.16.1290	W2.16 - Preliminary (30% Level) Plan Package Submittal	0	0	04.1440	23-May-18	148	- 4- 4- 4-	◆ W2.16 - Preliminary (30% Level) Plan Package Submittal
W2.16.1300	W2.16 -CJV Document Processing	6	6	24-May-18	01-Jun-18	148 148		■ W2.16 - CJV Document Processing
W 2.16.1310	W2.16 -Submit Preliminary (30% Level)Plan Package to CDOT	0	0		01-Jun-18	148		♦ W2.16 -Submit Preliminary (30%;Level)Plan Package to CDOT
■ W2.16.1320	W2.16 -CDOT Review	15	15	04-Jun-18	22-Jun-18	148		□: W2.16:-CDOT Review
W2.16.1350	W2.16 -Comment Resolution Meeting (Optional)	1	1	22-Jun-18	22-Jun-18	148		W2.16:-Comment Resolution Meeting (Optional)
	und off-ramp (SE of DRIR) - Final (100% Level) Plan Package	66	66		27-Aug-18	139		↑ ↑ ↑ ↑ ↑ ↑ ↑ ↑ ↑ ↑ ↑ ↑ ↑ ↑ ↑ ↑ ↑ ↑ ↑
■ W2.16.1120	W2.16 -100% Design	66	66	24-May-18	27-Aug-18	139		W2.16-100% Design
W2.16.1150	W2.16 -Final Geotechnical Report	5	5	24-May-18	31-May-18	150		I W2.16 - Final Geotechnical Report
W2.16.1160	W2.16 -Roadway Geometry Check	3	3	24-May-18	29-May-18	150		It ;W2.16;-Roadway Geometry Check
W2.16.1130	W2.16 -Prepare 100% Design	10	10	11-Jun-18	22-Jun-18	139		:D: W2.16:-Prepare 100%:Design
W2.16.1190	W2.16 -Internal 60% Design Package	0	0		22-Jun-18	139		. ♦ W2.16-Internal 60% Design Package
<u></u> W2.16.1200	W2.16 -Independent Design Check	5	5	25-Jun-18	29-Jun-18	139		IF W2.16;-Independent Design Check
<u></u> W2.16.1230	W2.16 -Comment Resolution Meeting	1	1	02-Jul-18	02-Jul-18	139		I W2.16 -Comment Resolution Meeting
W2.16.1330	W2.16 -Drawing Revisions (CADD)	3	3	06-Jul-18	10-Jul-18	139		1 W2.16 -Drawing Revisions (CADD):
W2.16.1340	W2.16 -Design Revisions	3	3	06-Jul-18	10-Jul-18	139	1 1 1 1	1 W2.16 -Design Revisions:
<u></u> ₩2.16.1360	W2.16 -Special Provisions	2	2	09-Jul-18	10-Jul-18	139		W2.16 -Special Provisions
W2.16.1370	W2.16 -100% Plan Package	5	5	11-Jul-18	17-Jul-18	139		I W2:16 -100% Plan Package
W2.16.1380	W2.16 -QC / CJV / Interdiscipline	5	5	18-Jul-18	24-Jul-18	139		I; W2;16-QC/CJV/Interdiscipline
W2.16.1410	W2.16 - Final Design	5	5	25-Jul-18	31-Jul-18	139		I W2.16 -Final Design
W2.16.1420	W2.16 - Submit Final (100% Level) Plan Package to CJV	0	0	04.040	31-Jul-18	139		♦ 'W2.16;-Submit Fînal (100% Level) Plan Package to CJV
W2.16.1430	W2.16 -CJV Document Processing	3	3	01-Aug-18	03-Aug-18	139	- 4- 4- 4-	W2.16 - CUV Document Processing
W2.16.1440	W2.16 - Submit Final (100% Level) Plan Package to CDOT	0	0	00 Ave 10	03-Aug-18	139		♦ W2.16 -Submiti Final (100% Level) Plan Rackage to CDOT
W2.16.1450	W2.16 - CDOT Review - 100%	15 1	15	06-Aug-18		139 139		© W2.16 - CDOT Review - 100% I W2.16 - Comment Resolution Meeting (Mandatory);
W2.16.1480	W2.16 -Comment Resolution Meeting (Mandatory) und off-ramp (SE of DRIR) - Release for Construction (RFC)	49	49	27-Aug-18	29-Oct-18	139		t w.z. to,-confinent resolution weeting (wandatory);
W2.16 - Quesec Eastbo	W2.16 -Release for Construction (RFC)	49	49	21-Aug-18 21-Aug-18	29-Oct-18	139		W2.16 - Release for Construction (RFC)
W2.16.1470	W2.16 - Design/Drawings Revisions	10	10	21-Aug-18	04-Sep-18	139		□ W2.16 -Design/Drawings Revisions
W2.16.1470	W2.16 - Update Special Provisions	5	5	28-Aug-18	04-Sep-18	139		W2.16 -Update Special Provisions
W2.16.1500	W2.16 -RFC Documents	3	3	05-Sep-18	07-Sep-18	139		W2.16 -RFC: Documents:
W2.16.1510	W2.16 -QC / CJV / Interdiscipline	5	5	10-Sep-18	14-Sep-18	139		II; W2:16 -QC / CJV:/ Interdiscipline
W2.16.1540	W2.16 -Finalize RFC Package	5	5	17-Sep-18	21-Sep-18	139		© W2.16-Fihaliże/RFC Package
W2.16.1550	W2.16 -Release for Construction (RFC) Submittal to CJV	0	0		21-Sep-18	139	-1-1-1	♦ W2:16 -Release for Construction (RFC) Submittal to CJV
W2.16.1560	W2.16 -CJV Document Processing	5	5	24-Sep-18	28-Sep-18	139		I W2.16 -CJV Document Processing
W2.16.1570	W2.16 -Release for Construction (RFC) Submittal to CDOT	0	0		28-Sep-18	139		♦ W2.16 -Release for Construction (RFC) Submittal to CDOT
W 2.16.1580	W2.16 CDOT Review - RFC	15	15	01-Oct-18	19-Oct-18	139		□: W2:16 - + CDOT Review -: RFC
W 2.16.1590	W2.16 -Comment Resolution Meeting	1	1	22-Oct-18	22-Oct-18	139		W2:16 - Comment Resolution Meeting
W2.16.1600	W2.16 - Acceptance	0	0		22-Oct-18	139		♦ W2:16-Acceptance
W 2.16.1610	W2.16 -Final	5	5	23-Oct-18	29-Oct-18	139		II: W/2.16 - Final
W 2.16.1620	W2.16 -RFC Documents to Field	0	0		29-Oct-18	139		. W2.16 -RFC Documents to:Field:
W2.18 - Quebec (NW Quad	·	130	130	26-Apr-18	29-Oct-18	218		
	uadrant) - Structural Concept Reports / Plans	41	41	26-Apr-18	22-Jun-18	218		
<u></u> W2.18.1020	W2.18 -Structural Concept Reports / Plans	41	41	26-Apr-18	22-Jun-18	218		W2.18-Structural Concept Reports / Plans
W2.18.1000	W2.18 - Preliminary Geotechnical Report	5	5	26-Apr-18	02-May-18	178		I :W2.18 - Preliminary Geotechnical Report
W2.18.1030	W2.18 -Roadway Alignment / Profile	2	2	26-Apr-18	27-Apr-18	181		t W2.18 -Roadway Alignment:/ Profile
W2.18.1010	W2.18 - Conceptual Design / Layout	3	3	30-Apr-18	02-May-18	178		I :W2.18 -Coriceptual Design / Layout
W2.18.1040	W2.18 - Concept Plans	5	5	03-May-18	09-May-18	178	- 4- 4- 4-	1 W2.18 -Concept Plans
W2.18.1050	W2.18 - Concept Report	5	5	03-May-18	09-May-18	178		W2.18 - Concept Report
W2.18.1060	W2.18 - Prepare Concept Package	5	5	10-May-18	11-May-18	178		I_W2:18 -Prépare Concept Package I_W2:18 -QC / CJV:/ Interdiscipline
W2.18.1070 W2.18.1100	W2.18 -QC / CJV / Interdiscipline W2.18 -Finalize Structural Concept Reports / Plans	3	3	14-May-18 21-May-18	18-May-18 23-May-18	218 218		W2:18 FQC / C3V/ Interdiscipline
W2.18.1100 W2.18.1110	W2.18 - Finalize Structural Concept Reports 7 Plans W2.18 - Submit Structural Concept Reports and Plans to CJV	0	0	21-IVIAY-10		218	1111	wz. 16 - Finanze, Structural Concept. Reports > Flans. W2.18 - Submit Structural Concept Reports and Plans to CJV
W2.18.1110	W2:16 - Submit Structural Concept Reports and Flans to Cov	0	0		23-May-18	210		▼ WZ:10 - 300HIL 30 Uctural College Reports and Flans to 304
W2.18.1140	W2.18 -CJV Document Processing	6	6	24-May-18	01-Jun-18	218	- 1- 1- 1	■ W2.18 -CJV Document Processing
W2.18.1170	W2.18 -Submit Structural Concept Reports and Plans to CDOT	0	0	,	01-Jun-18	218		◆ W2.18 -Submit Structural Concept Reports and Plans to CDOT
			-					
■ W2.18.1180	W2.18 -CDOT Review	15	15	04-Jun-18	22-Jun-18	218		□ˈ W2.18-CDOT Review
W 2.18.1240	W2.18 -Comment Resolution Meeting (Optional)	1	1	22-Jun-18	22-Jun-18	218		II. W2.18-Comment Resolution Meeting (Optional)
W2.18 - Quebec (NW Qu	uadrant) - Preliminary (30% Level) Plan Package	34	34	07-May-18	22-Jun-18	227		
Remaining Level of Effort	Remaining Work						1	
		CEN	1TR	AL 70				Ĉ Central 70
	Critical Remaining Work		age 195 (Front Range
Actual Work ◆ ◆	Milestone			Activities				Mobility Group
		IAON						

	Activity Name	Orgl Dur	Rem Du	ır Start	Finish	Total Float 2	2017 2018 2019 2020 2021 2022 2023 JJJ \$ J JJ J
W2.18.1210	W2.18 -30% Design	34	34	07-May-18	22-Jun-18	227	
■ W2.18.1220	W2.18 -Preliminary 30% Plan Package	5	5	07-May-18	11-May-18	178	I W2.18 - Preliminary 30% Plan Package:
W2.18.1270	W2.18 -QC / CJV / Interdiscipline	5	5	14-May-18	18-May-18	178	I W2,18 -QC / CJV / Interdiscipline
W2.18.1280	W2.18 - Finalize	3	3	21-May-18	23-May-18	178	l W2.18-Finalize
W2.18.1290	W2.18 - Preliminary (30% Level) Plan Package Submittal	0	0		23-May-18	178	♦ W2;18-Preliminary;(30% Level)Plan Package Submittal
W2.18.1300	W2.18 -CJV Document Processing	6	6	24-May-18	01-Jun-18	178	W2.18 - CJV Document Processing
W 2.18.1310	W2.18 -Submit Preliminary (30% Level)Plan Package to CDOT	0	0		01-Jun-18	178	♦ W2.18 -Submit Preliminary (30% Level)Plan Package to CDOT
W 2.18.1320	W2.18 -CDOT Review	15	15	04-Jun-18	22-Jun-18	227	☐: W2.18;-CDOT Review
W2.18.1350	W2.18 -Comment Resolution Meeting (Optional)	1	1	22-Jun-18	22-Jun-18	227	W2.18-Comment Resolution Meeting (Optional)
	uadrant) - Final (100% Level) Plan Package	66	66	24-May-18		218	
W2.18.1120	W2.18 -100% Design	66	66	24-May-18		218	W2.18-100% Design
W2.18.1150	W2.18 -Final Geotechnical Report	5	5	24-May-18	31-May-18	229	Il: W2.18;-Final Geotechnical Report
W2.18.1160	W2.18 -Roadway Geometry Check	3	3	24-May-18	29-May-18	229	
W2.18.1130	W2.18 - Prepare 100% Design	10	10	11-Jun-18	22-Jun-18	218	□ W2.18-Prepare 100% Design
W2.18.1190	W2.18 -Internal 60% Design Package	0	0		22-Jun-18	218	◆ W2.18-Internal 60% Design Package
W2.18.1200	W2.18 -Independent Design Check	5	5	25-Jun-18	29-Jun-18	218	I W2.18-Independent Design Check
W2.18.1230	W2.18 -Comment Resolution Meeting	11	1	02-Jul-18	02-Jul-18	218	W2.18 - Comment Resolution Meeting
■ W2.18.1330	W2.18 -Drawing Revisions (CADD)	3	3	06-Jul-18	10-Jul-18	218	1 W2.18 -Drawing Revisions (CADD)
W2.18.1340	W2.18 -Design Revisions	3	3	06-Jul-18	10-Jul-18	218	1 W2.18 -Design Revisions
W 2.18.1360	W2.18 -Special Provisions	2	2	09-Jul-18	10-Jul-18	218	I W2.18 -Special Provisions
W 2.18.1370	W2.18 -100% Plan Package	5	5	11-Jul-18	17-Jul-18	218	II W2:18 -100% Plan Package
W 2.18.1380	W2.18 -QC / CJV / Interdiscipline	5	5	18-Jul-18	24-Jul-18	218	I. W2:18 -QC/ CJV /:Interdisciptine
W 2.18.1410	W2.18 -Final Design	5	5	25-Jul-18	31-Jul-18	218	I W2.18;-Final Design
W 2.18.1420	W2.18 -Submit Final (100% Level) Plan Package to CJV	0	0		31-Jul-18	218	♦ W2.18; Submit Final (100% Level) Plan Package to CJV
W 2.18.1430	W2.18 -CJV Document Processing	3	3	01-Aug-18	03-Aug-18	218	I W2.18 -CJV Document Processing
W 2.18.1440	W2.18 -Submit Final (100% Level) Plan Package to CDOT	0	0		03-Aug-18	218	W2.18 - Submit Final (100% Level) Plan Package to CDOT
■ W2.18.1450	W2.18 - CDOT Review - 100%	15	15	06-Aug-18	24-Aug-18	218	□ W2.18; CDOT Review : 100%
W2.18.1480	W2.18 -Comment Resolution Meeting (Mandatory)	1	1	27-Aug-18		218	l .W2.18:-Comment Resolution Meeting (Mandatory)
	uadrant) - Release for Construction (RFC)	49	49	21-Aug-18		218	
W2.18.1460	W2.18 -Release for Construction (RFC)	49	49	21-Aug-18	29-Oct-18	218	── W2.18 -Release for Construction (RFC)
W 2.18.1470	W2.18 -Design/Drawings Revisions	10	10	21-Aug-18	04-Sep-18	218	I) W2.18 -Design/Drawings Revisions
■ W2.18.1490	W2.18 -Update Special Provisions	5	5	28-Aug-18	04-Sep-18	218	🐧 W2.18 -Update Special Provisions
W2.18.1500	W2.18 -RFC Documents	3	3	05-Sep-18	07-Sep-18	218	1 W2.18 -RFC Documents
W2.18.1510	W2.18 -QC / CJV / Interdiscipline	5	5	10-Sep-18	14-Sep-18	218	II W2.18 -QC / C.W / Interdiscipline
W2.18.1540	W2.18 -Finalize RFC Package	5	5	17-Sep-18	21-Sep-18	218	II W2.18⊹Finaliże RFC Package
W2.18.1550	W2.18 -Release for Construction (RFC) Submittal to CJV	0	0		21-Sep-18	218	♦ W2:18-Release for Construction (RFG) Submittal to CUV
W2.18.1560	W2.18 -CJV Document Processing	5	5	24-Sep-18	28-Sep-18	218	1 W2.18 -CJV Document Processing
W2.18.1570	W2.18 -Release for Construction (RFC) Submittal to CDOT	0	0		28-Sep-18	218	♦ :W2.18 -Release for Construction (RFC):Submittal to CDOT
W2.18.1580	W2.18 - CDOT Review - RFC	15	15	01-Oct-18	19-Oct-18	218	□ W2:18- CDOT Review - RFC
W2.18.1590	W2.18 -Comment Resolution Meeting	1	1	22-Oct-18	22-Oct-18	218	W2:18-Comment Resolution Meeting
W2.18.1600	W2.18 - Acceptance	0	0	22 000 10	22-Oct-18	218	◆ W2:18-Acceptance
W2.18.1610	W2.18 - Final	5	5	23-Oct-18	29-Oct-18	218	₩ 4.18 - Final
W2.18.1620	W2.18 - RFC Documents to Field	0	0	25-00:10	29-Oct-18	218	♦ W2.18 -RFC Documents to Field
	WZ.16 -NFC Documents to Fleta	172	172	05-Jun-18	07-Feb-19	28	▼ W2.16 - AFG Documents to Field.
Area 2 Box Culverts	showel Concert Persons / Diana		40	05-Jun-18	31-Jul-18	28	
	Area 2 Box Culverts - Structural Concept Reports / Plans	40					Area;2: Box Culverts - Structural Concept Reports / Plans
S2.30.01.1000	• • •	40	40	05-Jun-18	31-Jul-18	28	
S2.30.01.1010	Area 2 Box Culverts - Roadway Alignment / Profile Area 2 Box Culverts - Preliminary Geotechnical Report	2	2	05-Jun-18	06-Jun-18	31	I , Area 2 Box Culverts - Roadway Alignment / Profile; II , Area 2 Box Culverts - Preliminary Geotechnical Report
S2.30.01.1020	, ,	5	5	05-Jun-18	11-Jun-18	28	
S2.30.01.1030	Area 2 Box Culverts - Conceptual Design / Layout	3	3	07-Jun-18	11-Jun-18	28	Area 2 Box Culverts - Conceptual Design / Layout
S2.30.01.1040	Area 2 Box Culverts - Concept Report	5	5	12-Jun-18	18-Jun-18	28	Il Area 2 Box Culverts - Goncept Report
S2.30.01.1050	Area 2 Box Culverts - Concept Plans	5	5	12-Jun-18	18-Jun-18	28	I Area 2 Box Culverts - Concept Plans
S2.30.01.1060	Area 2 Box Culverts - Prepare Concept Package	2	2	19-Jun-18	20-Jun-18	28	I. Area 2 Box Culverts - Prepare Concept Package
S2.30.01.1090 S2.30.01.1100	Area 2 Box Culverts - QC / CJV / Interdiscipline Area 2 Box Culverts - Finalize Structural Concept Reports / Plans	5 3	5 3	21-Jun-18 28-Jun-18	27-Jun-18 02-Jul-18	28 28	It :Area:2:Box Culverts - QC:/ CJW /:Interdiscipline: II :Area:2:Box Culverts - Finalize Structural Concept Reports /:Plans
S2.30.01.1110	Area 2 Box Culverts - Submit Structural Concept Reports and Plans to CJV	0	0		02-Jul-18	28	◆ Area 2 Box Culverts - Submit Structurál Concept Reports and Plans to CJV
	Area 2 Box Culverts - CJV Document Processing	5	5	03-Jul-18	10-Jul-18	28	Area 2 Box:Culverts - CUV Dodument Processing
S2 30 01 1120	Area 2 Box Culverts - Cov Document Processing Area 2 Box Culverts - Submit Structural Concept Reports and Plans to CDOT	0	0	03-Jul- 10	10-Jul-18	28	Area 2 Box Culverts - Cov Document Processing Area 2 Box Culverts - Submit Structural Concept Reports and Plans to CDQT
	Threa 2 Dox Guiverts - Submit Structural Concept neports and Fians to CDO I	0	U		IV-JUI- 10		Area 2 вох Culverts - Submit Structural Concept Reports and Plans to CDO1 Area 2 вох Culverts - CDOT Review
S2.30.01.1120 S2.30.01.1130	Area 2 Box Culverts - CDOT Review	15	15	11_ hil 10	31_ hil_10	<u> </u>	
	Area 2 Box Culverts - CDOT Review	15	15	11-Jul-18	31-Jul-18	28	T Alled 2 abox Chivet 6 - CPO i neview
\$2.30.01.1130 \$2.30.01.1140	Area 2 Box Culverts - CDOT Review Remaining Work				31-Jul-18	28	
S2.30.01.1130 S2.30.01.1140 Level of Effort	Remaining Work			11-Jul-18 AL 70	31-Jul-18	28	Ĉ Ĉ Central 70
\$2.30.01.1130 \$2.30.01.1140 g Level of Effort vel of Effort		CEN		AL 70	31-Jul-18	28	

	Activity Name	Orgl Dur	Rem Dur	Start	Finish	Total Float 201		
00.00.01.1150	A 00 01 10 10 10 10 10 10 10 10 10 10 10			04 1140	04 1 1 40			
S2.30.01.1150	Area 2 Box Culverts - Comment Resolution Meeting (Optional)	1	1	31-Jul-18	31-Jul-18	28		Area 2 Box Culverts - Comment Resolution Meeting (Optional)
Aros 2 Box Culverte - Prolin	minary (30% Level) Plan Package	33	33	30-Jul-18	13-Sep-18	28		
S2.30.10.1000	Area 2 Box Culverts - 30% Design	33	33	30-Jul-18	13-Sep-18	28		Area 2 Box Culverts - 30% Design
S2.30.10.1010	Area 2 Box Culverts - Preliminary 30% Plan Package	5	5	30-Jul-18	03-Aug-18	28		Aréa 2 Box Culverts - Preliminary 30% Plan Package
S2.30.10.1020	Area 2 Box Culverts - 30% Plan Package QC / CJV / Interdiscipline	5	5	06-Aug-18	10-Aug-18	28		I Area 2 Box Culverts - 30% Plan Package QC / CJV/ Interdiscipline
02.00.10.1020	Thea 2 Box outvorts 50 /01 laint actage QO / 60 V / Interdiscipline			00 / tag 10	10 / lag 10	20		• /// 64 2 20 20 10 10 10 20 20 10 11 11 10 10 10 10 10 10 10 10 10 10
S2.30.10.1050	Area 2 Box Culverts - 30% Plan Package Finalize	3	3	13-Aug-18	15-Aug-18	28		I. Area 2 Box Gulverts - 30% Plan Package Finalize
S2.30.10.1060	Area 2 Box Culverts - Preliminary (30% Level) Plan Package Submittal	0	0		15-Aug-18	28		◆ Area 2 Box Gulverts - Preliminary (30% Level)Plan Package Submittal
_	, , ,							
S2.30.10.1070	Area 2 Box Culverts - 30% CJV Document Processing	5	5	16-Aug-18	22-Aug-18	28		I; Area 2 Box Culverts - 30% CJV Document Processing;
S2.30.10.1080	Submit Preliminary (30% Level)Plan Package to CDOT	0	0		22-Aug-18	28		♦ Submit:Preliminary (30%;Level)Plan Package;to CDOT
S2.30.10.1090	Area 2 Box Culverts - 30% CDOT Review	15	15	23-Aug-18	13-Sep-18	28		Area 2 Box Culverts - 30% CDOT Review
S2.30.10.1100	Area 2 Box Culverts - 30% Comment Resolution Meeting (Optional)	1	1	13-Sep-18	13-Sep-18	28		II. Area 2 Box Culverts - 30% Comment Resolution Meeting (Optional)
<u> </u>								
Area 2 Box Culverts - Final		57	57	14-Sep-18	05-Dec-18	28		
S2.30.20.1000	Area 2 Box Culverts - 100% Design	57	57	14-Sep-18	05-Dec-18	28		Area 2 Box Culverts - 100% Design
S2.30.20.1010	Area 2 Box Culverts - 100% Roadway Geometry Check	3	3	14-Sep-18	18-Sep-18	28		II Area 2 Box Culverts - 100% Roadway Geometry Check
S2.30.20.1020	Area 2 Box Culverts - Final Geotechnical Report	5	5	14-Sep-18	20-Sep-18	28		:I: Area 2 Box Culverts - Final Geotechnical Report
S2.30.20.1030	Area 2 Box Culverts - Prepare 100% Design	10	10	14-Sep-18	27-Sep-18	28		ID 'Area 2: Box Culverts - Prepare 100% Design
S2.30.20.1040	Area 2 Box Culverts - Internal 60% Design Package	0	0		27-Sep-18	28	1	. ♦ 'Area'2'Box Culverts - Internal 60% Design Package:
S2.30.20.1050	Area 2 Box Culverts - 100% Independent Design Check	5	5	28-Sep-18	04-Oct-18	28		1 Aréa 2 Box Culverts:- 100% Independent Design Check
S2.30.20.1060	Area 2 Box Culverts - 100% Comment Resolution Meeting	1	1	05-Oct-18	05-Oct-18	28) Area 2 Box Culverts:- 100% Comment Resolution Meeting
S2.30.20.1070	Area 2 Box Culverts - 100% Design Revisions	3	3	10-Oct-18	12-Oct-18	28		II Area 2 Box/Culverts -: 100% Design/Revisions:
S2.30.20.1080	Area 2 Box Culverts - 100% Drawing Revisions (CADD)	3	3	10-Oct-18	12-Oct-18	28		: II Area 2 Box Culverts -: 100% Drawing Revisions (CADD)
S2.30.20.1090	Area 2 Box Culverts - 100% Special Provisions	2	2	11-Oct-18	12-Oct-18	28		II Area 2 Box/Culverts - 100% Special Provisions
S2.30.20.1100	Area 2 Box Culverts - 100% Plan Package	5	5	15-Oct-18	19-Oct-18	28		II. Area 2 Box Çulvertş - 100% Plan Padkage
S2.30.20.1130	Area 2 Box Culverts - 100% QC / CJV / Interdiscipline	5	5	22-Oct-18	26-Oct-18	28		I; Area 2: Box Cullverts + 100% QC / CJV / Interdiscipline
S2.30.20.1140	Area 2 Box Culverts - 100% Final Design	5	5	29-Oct-18	02-Nov-18	28		Area 2 Box Culverts - 100% Final Design
S2.30.20.1150	Area 2 Box Culverts - Submit Final (100% Level) Plan Package to CJV	0	0		02-Nov-18	28		♦ Area 2 Box Culverts - Submit Final (100% Level) Plan Package to CJV
S2.30.20.1160	Area 2 Box Culverts - 100% CJV Document Processing	5	5	05-Nov-18	09-Nov-18	28		1 Area 2 Box Culverts: -100% CJV Document Processing
S2.30.20.1170	Area 2 Box Culverts - Submit Final (100% Level) Plan Package to CDOT	0	0		09-Nov-18	28		◆ Area 2 Box Culverts - Submit Final (100% Level) Plan Package to CDOT
S2.30.20.1180	Area 2 Box Culverts - 100% CDOT Review	15	15	12-Nov-18	04-Dec-18	28		□ Arèa 2 Box Culverts - 100% CDOT Review
S2.30.20.1190	Area 2 Box Culverts - 100% Comment Resolution Meeting (Mandatory)	1	1	05-Dec-18	05-Dec-18	28		Area 2 Box Culverts - 100% Comment Resolution Meeting (Mandatory)
Area 2 Box Culverts - Relea	one for Construction (BEC)	49	49	29-Nov-18	07-Feb-19	28		
S2.30.30.1000	Area 2 Box Culverts - Release for Construction (RFC)	49	49	29-Nov-18	07-Feb-19	28		Area 2 Box Culverts - Release for Construction (RFC)
\$2.30.30.1010	Area 2 Box Culverts - RFC Design/Drawings Revisions	10	10	29-Nov-18	12-Dec-18	28		I Area 2 Box Culverts - RFC Design/Drawings Revisions
S2.30.30.1020	Area 2 Box Culverts - RFC Update Special Provisions	5	5	06-Dec-18		28		1 Area 2 Box Culverts - RFC Update Special Provisions
S2.30.30.1030	Area 2 Box Culverts - RFC Documents	3	3	13-Dec-18	17-Dec-18	28		Area 2 Box Culverts - RFC Documents
S2.30.30.1060	Area 2 Box Culverts - RFC QC / CJV / Interdiscipline	5	5	18-Dec-18	24-Dec-18	28		Il Area 2 Box Culverts - RFC QC / CJV / Interdiscipline
S2.30.30.1070	Area 2 Box Culverts - RFC Finalize RFC Package	5	5	26-Dec-18	02-Jan-19	28		I Area 2 Box Culverts - RFC Finalize RFC Package
S2.30.30.1070	Area 2 Box Culverts - Release for Construction (RFC) Submittal to CJV	0	0	20-060-16	02-Jan-19 02-Jan-19	28		
32.30.30.1000	Area 2 box curverts - nelease for construction (nFC) Submittal to Cov	0	U		02-Jan-19	20		, Area 2 Dux Ophyerts - Nelease for Othstruction ((nFO), Suphilitation Cov.
S2.30.30.1090	Area 2 Box Culverts - RFC CJV Document Processing	5	5	03-Jan-19	09-Jan-19	28		II Area 2 Box Gulverts - RFC CJV Document Processing
S2.30.30.1100	Release for Construction (RFC) Submittal to CDOT	0	0	00 0an-19	09-Jan-19	28		Release for Construction (RFC) Submittal to CDOT:
S2.30.30.1110	Area 2 Box Culverts - RFC CDOT Review	15	15	10-Jan-19	30-Jan-19	28		☐ Area 2 Box Culverts - RFC CDOT Review
\$2.30.30.1120	Area 2 Box Culverts - RFC Comment Resolution Meeting	1	1	31-Jan-19	31-Jan-19	28		I Area 2 Box Culverts - RFC Comment Resolution Meeting
S2.30.30.1120	Area 2 Box Culverts - RFC Acceptance	0	0	51 Juli-19	31-Jan-19	28		♦ Area 2 Box Culverts - RFC Acceptance
S2.30.30.1140	Area 2 Box Culverts - RFC Final	5	5	01-Feb-19	07-Feb-19	28		Area 2 Box;Culverts:-:RFC:Final; Area 2 Box;Culverts:-:RFC:Final;
S2.30.30.1150	Area 2 Box Culverts - RFC Documents to Field	0	0	5.1 CD-13	07-Feb-19	28		♦ Area 2 Box Culverts - RFC Documents to Field
Area 2 Drainage Weirs and Ga		101	101	07-Sep-18	31-Jan-19	33		THE REPORT OF THE PROPERTY OF
	Gates - Final (100% Level) Plan Package	57	57	07-Sep-18	28-Nov-18	33		
S2.40.20.1000	Area 2 Drainage Weirs and Gates - 100% Design	57	57	07-Sep-18	28-Nov-18	33		Area 2 Drainage Weirs and Gates - 100% Design
S2.40.20.1010	Area 2 Drainage Weirs and Gates - 100% Boadway Geometry Check	3	3	07-Sep-18	11-Sep-18	33		I Area 2 Drainage Weirs and Gates - 100% Readway Geometry Check
CL. TO. 20. 1010	2 Brainago Trono and dates 100 /0 Hoadway decinicity Orieck			0. OCP-10	ocp-10			11 11 24 + - Validado 11 Anio Wild Adriad 11 bd 11 1 100011111 Addition 1 Alicony
S2.40.20.1020	Area 2 Drainage Weirs and Gates - Final Geotechnical Report	5	5	07-Sep-18	13-Sep-18	33		I. Area 2 Drainage Weirs and Gates - Final Geotechnical Report
S2.40.20.1030	Area 2 Drainage Weirs and Gates - Prepare 100% Design	10	10	07-Sep-18	20-Sep-18	33		Area 2 Drainage Weirs and Gates - Prepare 100% Design
S2.40.20.1040	Area 2 Drainage Weirs and Gates - Internal 60% Design Package	0	0		20-Sep-18	33		♦ Area 2 Drainage Weirs and Gates - Internal 60% Design Package
							T	
aining Level of Effort F	Remaining Work	CEN	JTP.	AL 70				Central 70
Level of Effort	Critical Remaining Work							
l Work ♦ ♦ N	Milestone		age 197 d					nt Range
		TASK	filter: All	Activities			I Mo	bility Group





Security Ames Designary Normand Clases Mich Designary Clases Security Securi		Activity Name	3 - 2.7	Rem Dur	Start	Finish	Float 201	
2007-1970 Ame Dumany Name on Classes - 100 Account Floor Links Name Classes - 100 Account Floor Links Name Classes - 100 Account Floor Links Name Classes - 100 Account Floor Links Name Classes - 100 Account Floor Links Name Classes - 100 Account Floor Links Name Classes - 100 Account Floor Links Name Classes - 100 Account Floor Links Name Classes - 100 Account Floor Links Name Classes - 100 Account Floor Links Name Classes - 100 Account Floor Links Name Classes - 100 Account Floor Links Name Classes - 100 Account Floor Links Name Classes - 100 Account Floor Links Name Name Classes - 100 Account Floor Links Name Classes - 100 Account Floor Links Name	S2.40.20.1050	Area 2 Drainage Weirs and Gates - 100% Independent Design Check	5	5	21-Sep-18	27-Sep-18		
Seed Science April 2 District Prince March 2 District Prince Mile Science	525.25. 1555				COP 10	•		a rissail di mingo risi a ana dana i dava inabanari Pagridina
Math Math	S2.40.20.1060	Area 2 Drainage Weirs and Gates - 100% Comment Resolution Meeting	1	1	28-Sep-18	28-Sep-18	33	I Area 2 Drainage Weirs and Gates - 100% Comment Resolution Meeting
20.00 10.00 Aug Touring With and Claims Vol. Special Production 5 2 14.00 15	S2.40.20.1070	Area 2 Drainage Weirs and Gates - 100% Design Revisions	3	3	03-Oct-18	05-Oct-18	33	J Area 2 Drainage Weirs and Gates - 100% Design Revisions
58.40 110 Ann D Durring Wat and Gallas 100 Cell Profession 1 100 cell 1 1 1 1 1 1 1 1 1	S2.40.20.1080	Area 2 Drainage Weirs and Gates - 100% Drawing Revisions (CADD)	3	3	03-Oct-18	05-Oct-18	33	1 : Area 2 Drainage Weirs and Gates: - 100% Drawing Revisions (CADD)
58.40 110 Ann D Durring Wat and Gallas 100 Cell Profession 1 100 cell 1 1 1 1 1 1 1 1 1	S2 40 20 1000	Area 2 Drainage Weire and Cates 1000/ Special Provisions	2	2	04 Oct 19	05 Oct 19	22	1 Made 2 Dyning of Major and Catale 1000/ Special Drawining
Section Control Cont	S2.40.20.1090 S2.40.20.1100			_		-		* -
Section Continue was and class - Subtree Price (1905) Continue Price (19	S2.40.20.1130		5	5		-		,,,,,,,,,,,,,,,,,,,,,,,,,,,,,,,,,,,,,,
Section Continue was and class - Subtree Price (1905) Continue Price (19	S2 40 20 1140	Area 2 Drainage Weirs and Gates - 100% Final Design	5	5	22-Oct-18	26-Oct-18	33	II. Area 2 Drainage Weirs and Gates - 100% Final Design
24-20-10-10-10-10-10-10-10-10-10-10-10-10-10	S2.40.20.1150	Area 2 Drainage Weirs and Gates - Submit Final (100% Level) Plan Package to	-	-	22 000 10			
Section Company Warrand Cate Submit Print (10th Lead) that Principle 10 1	CO 40 00 11 00		-		00.0-+ 10	00 Nov. 10		
COLOT Color Col	S2.40.20.1160	Area 2 Drainage Weirs and Gates - 100% GJV Document Processing	5	5	29-Oct-18	02-N0V-18	33	T Area 2 prainage Weirs and Gates - 190% GJV pocument Processing
\$4.40.01/100 Ave 2 Divarage Weis and Gase - 100's CORD T Relevant 1 2 3 3 3 3 3 3 3 3 3	S2.40.20.1170		0	0		02-Nov-18	33	♦ Area 2 Drainage Weirs and Gates - Submit Final (100% Level) Plan Package to CDOT
Section Processing Proces	S2 40 20 1180		15	15	05-Nov-18	27-Nov-18	33	■ Area 2 Drainage Weirs and Gates - 100% CDOT Review
Delings Wist and Gases. Release for Construction (RFC) 49 49 29 Nov 18 31 Jun 19 33 24 0.00 1000 Area 2 Drainage Werls and Gases. Release for Construction (RFC) 49 49 29 Nov 18 0 50 best 8 32 40 0.00 100 Area 2 Drainage Werls and Gases. Release for Construction (RFC) 49 49 29 Nov 18 0 50 best 8 32 40 0.00 100 Area 2 Drainage Werls and Gases. Release for Construction (RFC) 49 49 29 Nov 18 0 50 best 8 32 40 0.00 100 Area 2 Drainage Werls and Gases. Release for Construction (RFC) 49 40 20 Nov 18 0 50 best 8 32 40 0.00 100 Area 2 Drainage Werls and Gases. Release for Construction (RFC) 49 40 20 Nov 18 0 10 best 8 32 40 0.00 100 Area 2 Drainage Werls and Gases. Release for Construction (RFC) Submitted Special Provisions 10 Drainage Werls and Gases. Release for Construction (RFC) Submitted Special Provisions 10 Drainage Werls and Gases. Release for Construction (RFC) Submitted Special Provisions 10 Drainage Werls and Gases. Release for Construction (RFC) Submitted Special Provisions 10 Drainage Werls and Gases. Release for Construction (RFC) Submitted Special Provisions 10 Drainage Werls and Gases. Release for Construction (RFC) Submitted Special Provisions 10 Drainage Werls and Gases. Release for Construction (RFC) Submitted Special Provisions 10 Drainage Werls and Gases. Release for Construction (RFC) Submitted Special Provisions 10 Drainage Werls and Gases. Release for Construction (RFC) Submitted Special Provisions 10 Drainage Werls and Gases. Release for Construction (RFC) Submitted Special Provisions 10 Drainage Werls and Gases. Release for Construction (RFC) Submitted Special Provisions 10 Drainage Werls and Gases. Release for Construction (RFC) Submitted Special Provisions 10 Drainage Werls and Gases. Release for Construction (RFC) Submitted Special Provisions 10 Drainage Werls and Gases. Release for Construction (RFC) Submitted Special Provisions 10 Drainage Werls and Gases. Release for Construction (RFC) Submitted Special Provisions 10 Drainage Werls and Gases. Release for Construction (RFC) Submitte	S2.40.20.1190			1				
Section Age Dernings Were and Gates - Received for Contraction (RFC) 49 49 20-Nov-18 31-Jun-19 33								
Section Annual Distance Weeks and Galles - RFC Design/Disavings Revisions 10 10 20 Nov-14 05-Dec-18 33 Annual Distance Weeks and Galles - RFC Distance Special Provisions 5 5 20 Nov-18 05-Dec-18 33 Annual Distance Weeks and Galles - RFC Distance Special Provisions 5 5 20 Nov-18 05-Dec-18 33 Annual Distance Weeks and Galles - RFC Distance Special Provisions 5 5 20 Nov-18 05-Dec-18 33 Annual Distance Weeks and Galles - RFC Distance Special Provisions 5 5 11-Dec-18 17-Dec-18 13 Annual Distance Weeks and Galles - RFC Distance Special Provisions 5 5 11-Dec-18 17-Dec-18 13 Annual Distance Weeks and Galles - RFC Distance Provisions 5 5 11-Dec-18 17-Dec-18 13 Annual Distance Weeks and Galles - RFC Distance Provisions 5 5 11-Dec-18 17-Dec-18 13 Annual Distance Weeks and Galles - RFC Distance Provisions 5 5 40 Dec-18 33 Annual Distance Weeks and Galles - RFC Distance Provisions 5 5 40 Dec-18 33 Annual Distance Provisions 6 November Ann		` ,	-					Node O Dybindon Maria hald Cotton Daldon for Chalanty string (DEC)
Section Area 2 Drainage Wers and Gates - RFC Update Special Provisions S. 2 Provision Section Se	52.40.30.1000	Area 2 Drainage Weirs and Gates - Release for Construction (RFC)	49	49	20-INOV-18	31-Jan-19	33	Area 2 Drainage Weirs and Gates - Release for Construction (RFC)
Section Area 2 Drainage Wers and Gates - RFC Documents 3 3 06-De-18 17-De-18 33 1 Area 2 Drainage Wers and Gates - RFC Documents 5 5 11-De-18 17-De-18 33 1 Area 2 Drainage Wers and Gates - RFC Documents 5 5 11-De-18 17-De-18 33 1 Area 2 Drainage Wers and Gates - RFC Documents 5 5 11-De-18 17-De-18 33 1 Area 2 Drainage Wers and Gates - RFC Documents 5 5 11-De-18 17-De-18 33 1 Area 2 Drainage Wers and Gates - RFC Document Processing 5 5 12-De-18 33 1 Area 2 Drainage Wers and Gates - RFC Document Processing 5 5 26-De-18 02-Jen-19 33 1 Area 2 Drainage Wers and Gates - RFC Document Processing 5 5 26-De-18 02-Jen-19 33 1 Area 2 Drainage Wers and Gates - RFC Document Processing 5 5 26-De-18 02-Jen-19 33 1 Area 2 Drainage Wers and Gates - RFC Document Processing 5 5 26-De-18 02-Jen-19 33 1 Area 2 Drainage Wers and Gates - RFC Document Processing 5 5 26-De-18 02-Jen-19 33 1 Area 2 Drainage Wers and Gates - RFC Document Processing 5 5 5 26-De-18 02-Jen-19 33 1 Area 2 Drainage Wers and Gates - RFC Document Processing 5 5 5 26-De-18 02-Jen-19 33 1 Area 2 Drainage Wers and Gates - RFC Document Processing 5 5 5 26-De-18 02-Jen-19 33 1 Area 2 Drainage Wers and Gates - RFC Document Processing 5 4 Area 2 Drainage Wers and Gates - RFC Document Resolution Meeting 5 5 5 25-Jen-19 25-Jen-19 33 5 4 Area 2 Drainage Wers and Gates - RFC Document Resolution Meeting 5 4 Area 2 Drainage Wers and Gates - RFC Document Resolution Meeting 5 5 5 25-Jen-19 3 3 3 3 3 3 3 3 3	S2.40.30.1010	Area 2 Drainage Weirs and Gates - RFC Design/Drawings Revisions	10	10	20-Nov-18	05-Dec-18	33	☐ Area 2 Drainage:Weirs and Gates:- RFC Design/Drawings:Revisions
Section Area 2 Drainage Wers and Gates - RFC Documents 3 3 06-De-18 17-De-18 33 1 Area 2 Drainage Wers and Gates - RFC Documents 5 5 11-De-18 17-De-18 33 1 Area 2 Drainage Wers and Gates - RFC Documents 5 5 11-De-18 17-De-18 33 1 Area 2 Drainage Wers and Gates - RFC Documents 5 5 11-De-18 17-De-18 33 1 Area 2 Drainage Wers and Gates - RFC Documents 5 5 11-De-18 17-De-18 33 1 Area 2 Drainage Wers and Gates - RFC Document Processing 5 5 12-De-18 33 1 Area 2 Drainage Wers and Gates - RFC Document Processing 5 5 26-De-18 02-Jen-19 33 1 Area 2 Drainage Wers and Gates - RFC Document Processing 5 5 26-De-18 02-Jen-19 33 1 Area 2 Drainage Wers and Gates - RFC Document Processing 5 5 26-De-18 02-Jen-19 33 1 Area 2 Drainage Wers and Gates - RFC Document Processing 5 5 26-De-18 02-Jen-19 33 1 Area 2 Drainage Wers and Gates - RFC Document Processing 5 5 26-De-18 02-Jen-19 33 1 Area 2 Drainage Wers and Gates - RFC Document Processing 5 5 5 26-De-18 02-Jen-19 33 1 Area 2 Drainage Wers and Gates - RFC Document Processing 5 5 5 26-De-18 02-Jen-19 33 1 Area 2 Drainage Wers and Gates - RFC Document Processing 5 5 5 26-De-18 02-Jen-19 33 1 Area 2 Drainage Wers and Gates - RFC Document Processing 5 4 Area 2 Drainage Wers and Gates - RFC Document Resolution Meeting 5 5 5 25-Jen-19 25-Jen-19 33 5 4 Area 2 Drainage Wers and Gates - RFC Document Resolution Meeting 5 4 Area 2 Drainage Wers and Gates - RFC Document Resolution Meeting 5 5 5 25-Jen-19 3 3 3 3 3 3 3 3 3	S2.40.30.1020	Area 2 Drainage Weirs and Gates - RFC Update Special Provisions	5	5	29-Nov-18	05-Dec-18	33	Area 2 Drainage Weirs and Gates:- RFC Update Special Provisions
Section Sec	, 02.10.001.020	7. Total 2 3. Amago 17. Total and Galace 11. To Special Specia						
Exercise Area 2 Drainage Wers and Gates RFC Finalize RFC Package 5 5 18-Dec-18 24-Dec-18 33 Exercise Area 2 Drainage Wers and Gates RFC Finalize RFC Package 24-Dec-18 33 Exercise Area 2 Drainage Wers and Gates RFC Carb Document Processing 5 5 26-Dec-18 02-Jan-19 33 Exercise Area 2 Drainage Wers and Gates RFC Carb Document Processing 5 5 26-Dec-18 02-Jan-19 33 Exercise Area 2 Drainage Wers and Gates RFC Carb Document Processing 5 5 26-Dec-18 02-Jan-19 33 Exercise Area 2 Drainage Wers and Gates RFC Carb Document Processing 6 Area 2 Drainage Wers and Gates RFC Carb Document Processing 6 Area 2 Drainage Wers and Gates RFC Carb Document Processing 6 Area 2 Drainage Wers and Gates RFC Carb Document Processing 7 Area 2 Drainage Wers and Gates RFC Carb Document Processing 7 Area 2 Drainage Wers and Gates RFC Carb Document Processing 7 Area 2 Drainage Wers and Gates RFC Carb Document RFC Submittation COT Carb 24-Jan-19 33 Area 2 Drainage Wers and Gates RFC Carb Document RFC Submittation COT Carb 24-Jan-19 33 Area 2 Drainage Wers and Gates RFC Carb Read R	S2.40.30.1030		-	-		-		
S2.40.30.1080 Area 2 Drainage Wers and Gates - Release for Construction (RFC) Submittal to 0	S2.40.30.1060	Area 2 Drainage Weirs and Gates - RFC QC / CJV / Interdiscipline	5	5	11-Dec-18	17-Dec-18	33	II. Area 2 Drainage Weirs and Gates - RFC QC / CJV / Interdiscipline
Section Current Curr	S2.40.30.1070	Area 2 Drainage Weirs and Gates - RFC Finalize RFC Package	5	5	18-Dec-18	24-Dec-18	33	II Area 2 Drainage Weirs and Gates - RFC Finalize RFC Package
Section Current Curr	C2 40 20 1090	Area 2 Drainage Waire and Cates Release for Construction (PEC) Submitted to	0	0		24 Dog 19	22	A Made Continued Maint and Cates Palaced for Construction (PEC) Substitution (NEC)
2.40.30.1100	32.40.30.1000	CJV	0	0		24-Dec-16	33	▼ Area 2: Drainage Weiss and Gates + Release to Construction (Ring) Submittal to Cov
Section Copy Cop	S2.40.30.1090	Area 2 Drainage Weirs and Gates - RFC CJV Document Processing	5	5	26-Dec-18	02-Jan-19	33	Aréa 2 Drainage Weirs and Gates - RFC CJV Document Processing
\$2.40.30.1110	S2.40.30.1100	Area 2 Drainage Weirs and Gates - 'Release for Construction (RFC) Submittal to	0	0		02-Jan-19	33	◆ Area 2 Drainage Weirs and Gattes - Release for Construction (RFC) Submittal to CDOT
Section Sec								
2.4.0.30.1130			15	15		-		,,,,,,,,,,,,,,,,,,,,,,,,,,,,,,,,,,,,,,
S.2.40.30.1140 Area 2 Drainage Weirs and Gates - RFC Final 5 5 25-Jan-19 31-Jan-19 33 \$ 4 Area 2 Drainage Weirs and Gates - RFC Final \$ 33 \$ 4 Area 2 Drainage Weirs and Gates - RFC Final \$ 4 Area 2 Drainage Structures - RFC Final \$ 4 Area 2 Drainage Structures - RFC Final \$ 4 Area 2 Drainage Structures - RFC Final \$ 4 Area 2 Drainage Structures - RFC Final \$ 4 Area 2 Drainage Structures - RFC Final \$ 4 Area 2 Drainage Structures - RFC Final \$ 4 Area 2 Drainage Structures - RFC Final \$ 4 Area 2 Drainage Structures - RFC Final \$ 4 Area 2 Drainage Structures - RFC Final \$ 4 Area 2 Drainage Structures - RFC Final \$ 4 Area 2 Drainage Structures - RFC Final \$ 4 Area 2 Drainage Structures - RFC Final \$ 4 Area 2 Drainage Structures - RFC Final \$ 4 Area 2 Drainage Structures - RFC Final \$ 4 Area 2 Drainage Structures - RFC Final \$ 4 Are	S2.40.30.1120	Area 2 Drainage Weirs and Gates - RFC Comment Resolution Meeting	1	1	24-Jan-19	24-Jan-19	33	l Area 2 Drainage Weirs and Gates - RFC Comment Resolution Meeting
S2.40.30.1150 Area 2 Drainage Wers and Gates - RFC Documents to Field 0 0 0 28-Jan-19 18-Jun-19 57 28-Jan-19 18-Jun-19 57 57 28-Jan-19 18-Jun-19 57 57 28-Jan-19 16-Apr-19 57 57 58-Jan-19 57 57 57 58-Jan-19 57 57 58-Jan-19 57 57 57 57 57 57 57 5	S2.40.30.1130	Area 2 Drainage Weirs and Gates - RFC Acceptance	0	0		24-Jan-19	33	♦ Area 2 Drainage Weirs and Gates - RFC Acceptance
2 Non-Standard Drainage Structures 101 101 28-Jan-19 18-Jun-19 57 7 28-Jan-19 16-Apr-19 57 57 28-Jan-19 30-Jan-19 57 57 28-Jan-19 30-Jan-19 57 57 28-Jan-19 30-Jan-19 57 57 28-Jan-19 01-Feb-19 57 57 28-Jan-19 08-Feb-19 57 57 28-Jan-19 08-Feb-19 57 57 28-Jan-19	S2.40.30.1140	Area 2 Drainage Weirs and Gates - RFC Final	5	5	25-Jan-19	31-Jan-19	33	::::::::::::::::::::::::::::::::::::::
Page 2 Non-Standard Drainage Structures - Final (100% Level) Plan Package 57 57 28-Jan-19 16-Apr-19 57 57 28-Jan-19 16-Apr-19 57 57 28-Jan-19 16-Apr-19 57 57 28-Jan-19 16-Apr-19 57 57 28-Jan-19 30-Jan-19 57 57 57 28-Jan-19 57 57 57 28-Jan-19 57 57 57 57 28-Jan-19 57 57 28-Jan-19 57 57 28-Jan-19 57 57 28-Jan-19 57 57 28-J	S2.40.30.1150	Area 2 Drainage Weirs and Gates - RFC Documents to Field	0	0		31-Jan-19		
S2.50.20.1000 Area 2 Non-Standard Drainage Structures - 100% Design 57 57 28-Jan-19 16-Apr-19 57								
S2.50.20.1010 Area 2 Non-Standard Drainage Structures - 100% Roadway Geometry Check 3 3 28-Jan-19 30-Jan-19 57 I Area 2 Non-Standard Drainage Structures - Final Geotechnical Report 5 5 28-Jan-19 01-Feb-19 57 I Area 2 Non-Standard Drainage Structures - Final Geotechnical Report 1 28-Jan-19 01-Feb-19 57 I Area 2 Non-Standard Drainage Structures - Final Geotechnical Report 1 28-Jan-19 01-Feb-19 57 I Area 2 Non-Standard Drainage Structures - Final Geotechnical Report 1 28-Jan-19 01-Feb-19 57 I Area 2 Non-Standard Drainage Structures - Final Geotechnical Report 1 28-Jan-19 01-Feb-19 57 I Area 2 Non-Standard Drainage Structures - Final Geotechnical Report 1 28-Jan-19 08-Feb-19 57 I Area 2 Non-Standard Drainage Structures - Final Geotechnical Report 1 28-Jan-19 08-Feb-19 57 3 4-Feb-19 57 3 4-Feb-19 57 4-Feb-19 57 3 4-Feb-19 57 4-Feb-19 57 3 1 1-Feb-19 57 3 1-Feb-19 57 3 1-Feb-19 57 3 1-Feb-19 57 1-Feb-19 57 1-Feb-19 57								
S2.50.20.1020 Area 2 Non-Standard Drainage Structures - Final Geotechnical Report 5 5 28-Jan-19 01-Feb-19 57 I Area 2 Non-Standard Drainage Structures - Final Geotechnical Report S2.50.20.1030 Area 2 Non-Standard Drainage Structures - Prepare 100% Design 10 10 28-Jan-19 08-Feb-19 57 S2.50.20.1040 Area 2 Non-Standard Drainage Structures - Internal 60% Design Package 0 0 08-Feb-19 57 S2.50.20.1050 Area 2 Non-Standard Drainage Structures - 100% Independent Design Check 5 5 11-Feb-19 15-Feb-19 57 S2.50.20.1060 Area 2 Non-Standard Drainage Structures - 100% Comment Resolution Meeting 1 1 18-Feb-19 157 S2.50.20.1070 Area 2 Non-Standard Drainage Structures - 100% Design Revisions 3 3 21-Feb-19 25-Feb-19 57		-				· · · · · · · · · · · · · · · · · · ·		
S2.50.20.1030 Area 2 Non-Standard Drainage Structures - Prepare 100% Design 10 10 28-Jan-19 08-Feb-19 57 S2.50.20.1040 Area 2 Non-Standard Drainage Structures - Internal 60% Design Package 0 0 08-Feb-19 57 S2.50.20.1050 Area 2 Non-Standard Drainage Structures - 100% Independent Design Check 5 5 11-Feb-19 15-Feb-19 57 S2.50.20.1060 Area 2 Non-Standard Drainage Structures - 100% Comment Resolution Meeting 1 1 18-Feb-19 57 S2.50.20.1070 Area 2 Non-Standard Drainage Structures - 100% Design Revisions 3 3 21-Feb-19 25-Feb-19 57	S2.50.20.1010	Area 2 Non-Standard Drainage Structures - 100% Roadway Geometry Check	3	3	28-Jan-19	30-Jan-19	57	I :Area 2 Non-Standard Drainage Structures - 100% Roadway Geometry Check
S2.50.20.1040 Area 2 Non-Standard Drainage Structures - Internal 60% Design Package 0 0 08-Feb-19 57 ★ Area 2 Non-Standard Drainage Structures - Internal 60% Design Package S2.50.20.1050 Area 2 Non-Standard Drainage Structures - 100% Independent Design Check 5 5 11-Feb-19 15-Feb-19 57 II Area 2 Non-Standard Drainage Structures - 100% Independent Design Check S2.50.20.1060 Area 2 Non-Standard Drainage Structures - 100% Comment Resolution Meeting 1 1 18-Feb-19 57 II Area 2 Non-Standard Drainage Structures - 100% Comment Resolution Meeting S2.50.20.1070 Area 2 Non-Standard Drainage Structures - 100% Design Revisions 3 3 21-Feb-19 25-Feb-19 57 II Area 2 Non-Standard Drainage Structures - 100% Design Revisions	S2.50.20.1020	Area 2 Non-Standard Drainage Structures - Final Geotechnical Report	5	5	28-Jan-19	01-Feb-19	57	Area 2 Non-Standard Drainage Structures - Final Geotechnical Report
S2.50.20.1040 Area 2 Non-Standard Drainage Structures - Internal 60% Design Package 0 0 08-Feb-19 57 ★ Area 2 Non-Standard Drainage Structures - Internal 60% Design Package S2.50.20.1050 Area 2 Non-Standard Drainage Structures - 100% Independent Design Check 5 5 11-Feb-19 15-Feb-19 57 II Area 2 Non-Standard Drainage Structures - 100% Independent Design Check S2.50.20.1060 Area 2 Non-Standard Drainage Structures - 100% Comment Resolution Meeting 1 1 18-Feb-19 57 II Area 2 Non-Standard Drainage Structures - 100% Comment Resolution Meeting S2.50.20.1070 Area 2 Non-Standard Drainage Structures - 100% Design Revisions 3 3 21-Feb-19 25-Feb-19 57 II Area 2 Non-Standard Drainage Structures - 100% Design Revisions	S2 50 20 1020	Arga 2 Non-Standard Drainaga Structuras - Propara 1009/ Docian	10	10	28- lan 10	08-Ech 10	57	II. Area 2 Non-Standard Drainage Structures, Prepare 1009/ Decide
S2.50.20.1050 Area 2 Non-Standard Drainage Structures - 100% Independent Design Check 5 5 11-Feb-19 15-Feb-19 57 I Area 2 Non-Standard Drainage Structures - 100% Comment Resolution Meeting 1 1 18-Feb-19 57 I Area 2 Non-Standard Drainage Structures - 100% Comment Resolution Meeting 5 1 18-Feb-19 57 I Area 2 Non-Standard Drainage Structures - 100% Design Revisions 5 1 18-Feb-19 57 I Area 2 Non-Standard Drainage Structures - 100% Design Revisions 5 1 18-Feb-19 57 I Area 2 Non-Standard Drainage Structures - 100% Design Revisions 1 1 1 18-Feb-19 57 I Area 2 Non-Standard Drainage Structures - 100% Design Revisions 1 1 1 18-Feb-19 57 I Area 2 Non-Standard Drainage Structures - 100% Design Revisions 1 1 1 18-Feb-19 57 I Area 2 Non-Standard Drainage Structures - 100% Design Revisions 1 1 1 18-Feb-19 57 I Area 2 Non-Standard Drainage Structures - 100% Design Revisions 1 1 1 18-Feb-19 57 I Area 2 Non-Standard Drainage Structures - 100% Design Revisions 1 1 1 18-Feb-19 57 I Area 2 Non-Standard Drainage Structures - 100% Design Revisions 1 1 1 18-Feb-19 57 I Area 2 Non-Standard Drainage Structures - 100% Design Revisions 1 1 1 18-Feb-19 57 I Area 2 Non-Standard Drainage Structures - 100% Design Revisions 1 1 1 18-Feb-19 57 I Area 2 Non-Standard Drainage Structures - 100% Design Revisions 1 1 1 1 18-Feb-19 57 I Area 2 Non-Standard Drainage Structures - 100% Design Revisions 1 1 1 1 1 18-Feb-19 57 I Area 2 Non-Standard Drainage Structures - 100% Design Revisions 1 1 1 1 1 1 1 1 1 1 1 1 1 1 1 1 1 1 1	J2.JU.2U.1UJU	nied 2 Ivon-standard Di anage structures - Frepare 100% Design	10	10	20-Jan- 19	00-180-18	57	i Libat t Martarallana in aniade ori danes - Lisbaté 1,40% hesáin
S2.50.20.1060 Area 2 Non-Standard Drainage Structures - 100% Comment Resolution Meeting 1 1 18-Feb-19 57 Il Area 2 Non-Standard Drainage Structures - 100% Comment Resolution Meeting S2.50.20.1070 Area 2 Non-Standard Drainage Structures - 100% Design Revisions 3 3 21-Feb-19 57 Il Area 2 Non-Standard Drainage Structures - 100% Design Revisions	S2.50.20.1040	Area 2 Non-Standard Drainage Structures - Internal 60% Design Package	0	0		08-Feb-19	57	♦ Area 2 Non-Standard Drainage Structures - Internal 60% Design Package
S2.50.20.1060 Area 2 Non-Standard Drainage Structures - 100% Comment Resolution Meeting 1 1 18-Feb-19 57 Il Area 2 Non-Standard Drainage Structures - 100% Comment Resolution Meeting S2.50.20.1070 Area 2 Non-Standard Drainage Structures - 100% Design Revisions 3 3 21-Feb-19 57 Il Area 2 Non-Standard Drainage Structures - 100% Design Revisions	S2.50.20.1050	Area 2 Non-Standard Drainage Structures - 100% Independent Design Check	5	5	11-Feb-19	15-Feb-19	57	Area 2 Non-Standard Drainage Structures:- 100% Independent Design Check
S2.50.20.1070 Area 2 Non-Standard Drainage Structures - 100% Design Revisions 3 3 21-Feb-19 57 If Area 2 Non-Standard Drainage Structures - 100% Design Revisions		, , ,		_				
	S2.50.20.1060	Area 2 Non-Standard Drainage Structures - 100% Comment Resolution Meeting	1	1	18-Feb-19	18-Feb-19	57	I; Area 2 Non-Standard Drainage Structures - 100% Comment Resolution Meeting
	S2.50.20.1070	Area 2 Non-Standard Drainage Structures - 100% Design Revisions	3	3	21-Feb-19	25-Feb-19	57	l Area; 2 Non-Standard Drainage; Structures - 1,00% Design; Revisions;
22.30.20.1000 Area 2 non-standard prainage structures - 100% prawing Hevisions (CADD) 3 3 21-reb-19 5/ 1/25-reb-19 5/ 1/2	CO EO OO 1000	Axes O New Chandered Decisions Chrystians - 4000/ Decision Residies - (CARD)			01 5-5-10	0F Fab 40		
	32.30.20.1080	Area 2 Inon-standard Drainage Structures - 100% Drawing Revisions (CADD)	3	3	∠1-Feb-19	25-Feb-19	5/	r ¡Area;z;non;ɔtandard Drainage;ɔtructures - 100% Drawing;Hevisions (GADLI)

Actual Level of Effort Actual Work

Critical Remaining Work Milestone

Page 198 of 399 TASK filter: All Activities



	Activity Name	Orgl Dur	Rem Dur	Start	Finish	Float 2017	2018	2019 2020 2021 2022 2023 1
S2.50.20.1090	Area 2 Non-Standard Drainage Structures - 100% Special Provisions	2	2	22-Feb-19	25-Feb-19	57		
00 50 00 1100		_						
S2.50.20.1100	Area 2 Non-Standard Drainage Structures - 100% Plan Package	5	5	26-Feb-19	04-Mar-19	57		ll: Area 2 Non-Standard Drainage Structures - 100% Plan Package
S2.50.20.1130	Area 2 Non-Standard Drainage Structures - 100% QC / CJV / Interdiscipline	5	5	05-Mar-19	11-Mar-19	57		II Area 2 Non-Standard Drainage Structures - 100% QC / CJV//Interdiscipline
	3							
S2.50.20.1140	Area 2 Non-Standard Drainage Structures - 100% Final Design	5	5	12-Mar-19	18-Mar-19	57		II; Area 2 Non-Standard Drainage Structures; 100% Final Design;
— CO FO 20 11F0	Avec 2 Non-Standard Dyningge Structures - Submit Final (1999/ Level) Plan	0	0		18-Mar-19	57		A Arab O Alab Strandard Dyningan Structures, Schmit Final (1900) legyal Blad Bankaya ta O IV
S2.50.20.1150	Area 2 Non-Standard Drainage Structures - Submit Final (100% Level) Plan Package to CJV	0	U		10-IVIAI-19	57		◆ Area 2 Non-Standard Drainage Structures: - Submit Final (100% Level) Plan Package to CJV
S2.50.20.1160	Area 2 Non-Standard Drainage Structures - 100% CJV Document Processing	5	5	19-Mar-19	25-Mar-19	57		l Area 2 Non-Standard Drainage Structures - 100% CUV Document Processing
S2.50.20.1170	Area 2 Non-Standard Drainage Structures - Submit Final (100% Level) Plan Package to CDOT	0	0		25-Mar-19	57		◆ Area 2 Non-Standard Drainage Structures - Submit Final (100% Level) Plan Package to CDOT
S2.50.20.1180	Area 2 Non-Standard Drainage Structures - 100% CDOT Review	15	15	26-Mar-19	15-Apr-19	57		Area 2 Non-Standard Drainage Structures - 100% CDOT Review
	,							
S2.50.20.1190	Area 2 Non-Standard Drainage Structures - 100% Comment Resolution Meeting	1	1	16-Apr-19	16-Apr-19	57		:: :: 1: Area 2 Non-Standard Drainage Structures: :100% Comment Resolution Meeting (Mandatory):
Avoc 2 Non Standard Dra	(Mandatory)	40	40	10 Apr 10	18-Jun-19	57		
S2.50.30.1000	inage Structures - Release for Construction (RFC) Area 2 Non-Standard Drainage Structures - Release for Construction (RFC)	49 49	49 49	10-Apr-19 10-Apr-19	18-Jun-19 18-Jun-19	57		Area 2 Non-Standard Drainage Structures; - Release for Construction (RFC)
02.30.00.1000	Area 2 Non-Otandard Dramage Officialies - Helease for Constitution (File C)	73	73	10-дрі-13	10-5011-15	5/		Also 2 Not-Octated a Planage Structures - i leterate la Comot action (i ii o)
S2.50.30.1010	Area 2 Non-Standard Drainage Structures - RFC Design/Drawings Revisions	10	10	10-Apr-19	23-Apr-19	57		. []: Area 2:Non-Standard Drainage:Structures -: RFC: Design/Drawings Revisions:
		_						
S2.50.30.1020	Area 2 Non-Standard Drainage Structures - RFC Update Special Provisions	5	5	17-Apr-19	23-Apr-19	57		II: Area 2:Non-Standard Drainage:Structures -: RFC: Update Special Provisions
S2.50.30.1030	Area 2 Non-Standard Drainage Structures - RFC Documents	3	3	24-Apr-19	26-Apr-19	57		l: Area 2:Non-Standard Drainage:Structures -: RFC: Documents:
S2.50.30.1060	Area 2 Non-Standard Drainage Structures - RFC QC / CJV / Interdiscipline	5	5	29-Apr-19	03-May-19	57		I :Area; 2 Non-Standard Drainage Structures - RFC QC / CJV / Interdiscipline
S2.50.30.1070	Area 2 Non-Standard Drainage Structures - RFC Finalize RFC Package	5	5	06-May-19	10-May-19	57		1 Area 2 Non-Standard Drainage Structures - RFC Finalize RFC Package
S2.50.30.1080	Area 2 Non-Standard Drainage Structures - Release for Construction (RFC)	0	0		10-May-19	57		◆ Area 2 Non-Standard Drainage Structures - Release for Construction (RFC) Submittal to CJV
02.00.00.1000	Submittal to CJV		Ŭ		10 May 10	0,		\$ 7.00 1 2 1.00 Cal. Cal. Cal. Cal. Cal. Cal. Cal. Cal.
S2.50.30.1090	Area 2 Non-Standard Drainage Structures - RFC CJV Document Processing	5	5	13-May-19	17-May-19	57		II Area 2 Non-Standard Drainage Structures - RFC CUV Document Processing
- CO FO OO 11 OO	Avec 0 New Observations Observations (DEC)	0			47 May 40	F7		W N.J. O.N.J. Ostalada Datituda Ostalada Indiata (1970) Ostalada (1970)
S2.50.30.1100	Area 2 Non-Standard Drainage Structures - 'Release for Construction (RFC) Submittal to CDOT	0	0		17-May-19	57		★ Area 2 Non-Standard Drainage Structures - Release for Construction (RFC) Submittal to CDOT
S2.50.30.1110	Area 2 Non-Standard Drainage Structures - RFC CDOT Review	15	15	20-May-19	10-Jun-19	57		□ Area 2 Non-Standard Drainage Structures - RFC CDOT Review
S2.50.30.1120	Area 2 Non-Standard Drainage Structures - RFC Comment Resolution Meeting	1	1	11-Jun-19	11-Jun-19	57		II Area 2 Non-Standard Drainage Structures - RFC Comment Resolution Meeting
S2.50.30.1130	Area 2 Non-Standard Drainage Structures - RFC Acceptance	0	0		11-Jun-19	57		Area 2 Non-Standard Drainage Structures - RFC Acceptance
	·							
S2.50.30.1140	Area 2 Non-Standard Drainage Structures - RFC Final	5	5	12-Jun-19	18-Jun-19	57		III Area 2 Non-Standard Drainage Structures - RFC Final
S2.50.30.1150	Area 2 Non-Standard Drainage Structures - RFC Documents to Field	0	0		18-Jun-19	57		◆ Area 2 Non-Standard Drainage Structures - RFC Documents to Field
Area 2 Sign Structures		101	101	19-Dec-18	10-May-19	31		
	Final (100% Level) Plan Package	57	57	19-Dec-18	11-Mar-19	31		
S2.25.20.1000	Area 2 Signs - 100% Design	57	57	19-Dec-18	11-Mar-19	31		Area 2 Signs- 100% Design
S2.25.20.1010	Area 2 Signs - Roadway Geometry Check	3	3	19-Dec-18	21-Dec-18	31		II: Area 2:Signs -: Roadway:Gebmetry:Check:
S2.25.20.1020	Area 2 Signs - Final Geotechnical Report	5	5	19-Dec-18	26-Dec-18	31		III 'Area '2' Signs - Final Geotechnical Report
S2.25.20.1030	Area 2 Signs - Prepare 100% Design	10	10	19-Dec-18	03-Jan-19	31		🛮 Area 2 Signs - Prepare 100% Design
S2.25.20.1040	Area 2 Signs - Internal 60% Design Package	5	0	04 lan 10	03-Jan-19	31		◆ Area 2 Signs - Internal 60% Design Package
S2.25.20.1050 S2.25.20.1060	Area 2 Signs - Independent Design Check Area 2 Signs - Comment Resolution Meeting	1	5	04-Jan-19 11-Jan-19	10-Jan-19 11-Jan-19	31		Area 2 Signs:-Independent Design Check I Area 2 Signs:-Comment Resolution Meeting:
S2.25.20.1000	Area 2 Signs - Comment Resolution Meeting Area 2 Signs - Design Revisions	3	3	16-Jan-19	18-Jan-19	31		II Area 2 Signs - Design Revisions
S2.25.20.1070	Area 2 Signs - Drawing Revisions (CADD)	3	3	16-Jan-19	18-Jan-19	31		I Area 2 Signs - Drawing Revisions (CADD)
S2.25.20.1090	Area 2 Signs - Special Provisions	2	2	17-Jan-19	18-Jan-19	31		I. Area 2 Signs - Special Provisions
S2.25.20.1100	Area 2 Signs - 100% Plan Package	5	5	21-Jan-19	25-Jan-19	31		Il: Area:2;Signs-: 100%;Plan Package
S2.25.20.1130	Area 2 Signs - QC / CJV / Interdiscipline	5	5	28-Jan-19	01-Feb-19	31		II Area 2 Signs - QC / CJV / Interdiscipline:
S2.25.20.1140	Area 2 Signs - Final Design	5	5	04-Feb-19	08-Feb-19	31		1 Area 2 Signs:- Final Design
S2.25.20.1150	Area 2 Signs - Submit Final (100% Level) Plan Package to CJV	0	0		08-Feb-19	31		◆ Area 2 Signs - Submit Final (100% Level) Plan Package to CUV
S2.25.20.1160	Area 2 Signs - CJV Document Processing	5	5	11-Feb-19	15-Feb-19	31		I Area 2 Signs - CJV Document Processing
	7.100 Document Toolooning		J	11 1 00 10	10 1 00 10	9.11	<u> </u>	

Actual Level of Effort Actual Work

Critical Remaining Work Milestone

Page 199 of 399 TASK filter: All Activities



	Activity Name	Orgl Dur	neili Dui	Start	Finish	Total	2010 2000 2001 2001
						Float 2017	2018 2019 2020 2021 2022 2023
S2.25.20.1170	Area 2 Signs - Submit Final (100% Level) Plan Package to CDOT	0	0		15-Feb-19	31	♦ Area 2 Signs - Submit Final (100% Level) Plan Package to:GDQT
S2.25.20.1180	Area 2 Signs - CDOT Review	15	15	18-Feb-19	08-Mar-19	31	☐ Area 2 Signs - CDOT Review
S2.25.20.1180	Area 2 Signs - Comment Resolution Meeting (Mandatory)	15	15	11-Mar-19	11-Mar-19	31	Area 2 Signs - CDOr Review
Area 2 Sign Structures - Re	3 3 7	49	49	05-Mar-19	10-May-19	31	in Area 2 Signs - Comment nesolution weeting (with todatily)
S2.25.30.1000	Area 2 Signs - Release for Construction (RFC)	49	49	05-Mar-19	10-May-19	31	Area 2 Signs - Release for Construction (RFC)
S2.25.30.1010	Area 2 Signs - Design/Drawings Revisions	10	10	05-Mar-19	18-Mar-19	31	Area 2 Signs - Design/Drawings Revisions:
S2.25.30.1020	Area 2 Signs - Update Special Provisions	5	5	12-Mar-19	18-Mar-19	31	II. Area 2 Signs -: Update Special Provisions
\$2.25.30.1030	Area 2 Signs - RFC Documents	3	3	19-Mar-19	21-Mar-19	31	Area 2 Signs - RFC Documents:
S2.25.30.1060	Area 2 Signs - QC / CJV / Interdiscipline	5	5	22-Mar-19	28-Mar-19	31	Area:2:Signs - QC / CJV://Interdiscipline
S2.25.30.1070	Area 2 Signs - Finalize RFC Package	5	5	29-Mar-19	04-Apr-19	31	l Area 2 Signs - Finalize RFC Package
S2.25.30.1080	Area 2 Signs - Release for Construction (RFC) Submittal to CJV	0	0	20 11141 10	04-Apr-19	31	♦ Area 2 Signs - Release for Construction (RFC) Submittal to CJV
S2.25.30.1090	Area 2 Signs - CJV Document Processing	5	5	05-Apr-19	11-Apr-19	31	II Area 2 Signs - CџV Document Processing
S2.25.30.1100	Area 2 Signs - Release for Construction (RFC) Submittal to CDOT	0	0		11-Apr-19	31	♦ Area 2 Signs:- Release for Construction (RFC) Submittal to CDOT
S2.25.30.1110	Area 2 Signs - CDOT Review	15	15	12-Apr-19	02-May-19	31	.□ :Area;2 \$igns - CDOT Review
S2.25.30.1120	Area 2 Signs - Comment Resolution Meeting	1	1	03-May-19	03-May-19	31	l Area 2 Signs - Comment Resolution Meeting
S2.25.30.1130	Area 2 Signs - Acceptance	0	0		03-May-19	31	◆ Areal 2 Signs - Acceptance
S2.25.30.1140	Area 2 Signs - Final	5	5	06-May-19	10-May-19	31	Il Area 2 Şigns - Final
S2.25.30.1150	Area 2 Signs - RFC Documents to Field	0	0		10-May-19	31	♦ Area 2 Signs - RFC Documents to Field
Area 2 VMS Structures		101	101	19-Dec-18	10-May-19	83	
Area 2 VMS Structures - Fin	al (100% Level) Plan Package	57	57	19-Dec-18	11-Mar-19	83	
S2.26.20.1000	Area 2 VMS Structures - 100% Design	57	57	19-Dec-18	11-Mar-19	83	Area 2 VMS Structures - 100% Design
S2.26.20.1010	Area 2 VMS Structures - Roadway Geometry Check	3	3	19-Dec-18	21-Dec-18	83	I Area 2 VMS Structures - Roadway Geometry Check
S2.26.20.1020	Area 2 VMS Structures - Final Geotechnical Report	5	5	19-Dec-18	26-Dec-18	83	II: Area 2:VMS;Structures - Final Geotechnical;Report
S2.26.20.1030	Area 2 VMS Structures - Prepare 100% Design	10	10	19-Dec-18	03-Jan-19	83	. □ Area 2 VMS Structures - Prepare 100% Design
S2.26.20.1040	Area 2 VMS Structures - Internal 60% Design Package	0	0		03-Jan-19	83	. ♦ Area 2 VMS Structures + Internal 60% Design Package
S2.26.20.1050	Area 2 VMS Structures - Independent Design Check	5	5	04-Jan-19	10-Jan-19	83	Area 2 VMS Structures - Independent Design Check
S2.26.20.1060	Area 2 VMS Structures - Comment Resolution Meeting	1	1	11-Jan-19	11-Jan-19	83	I Area 2 VMS Structures - Comment Resolution Meeting
S2.26.20.1070	Area 2 VMS Structures - Design Revisions	3	3	16-Jan-19	18-Jan-19	83	II Ariea 2 VMS Structures - Design Revisions
S2.26.20.1080	Area 2 VMS Structures - Drawing Revisions (CADD)	3	3	16-Jan-19	18-Jan-19	83	II. Area 2 VMS Structures:-Drawing:Revisions (CADD)
S2.26.20.1090	Area 2 VMS Structures - Special Provisions	2	2	17-Jan-19	18-Jan-19	83	II. Ariea 2 VMS Structures - Special Provisions
S2.26.20.1100	Area 2 VMS Structures - 100% Plan Package	5	5	21-Jan-19	25-Jan-19	83	Area:2:VMS:Structures - 100% Plan Package
S2.26.20.1130	Area 2 VMS Structures - QC / CJV / Interdiscipline	5	5	28-Jan-19	01-Feb-19	83	I Area 2 VMS Structures - QC / CJV / Interdiscipline
S2.26.20.1140	Area 2 VMS Structures - Final Design	5	5	04-Feb-19	08-Feb-19	83	I Area 2 VWS Structures - Final Design
S2.26.20.1150	Area 2 VMS Structures - Submit Final (100% Level) Plan Package to CJV	0	0		08-Feb-19	83	♦; Area 2 VM\$ Structures - Submit Final (100% Level) Plan Package to CJV
S2.26.20.1160	Area 2 VMS Structures - CJV Document Processing	5	5	11-Feb-19	15-Feb-19	83	I Area 2 VMS Structures - CJV Document Processing
S2.26.20.1170	Area 2 VMS Structures - Submit Final (100% Level) Plan Package to CDOT	0	0		15-Feb-19	83	♦ Area 2 VMS Structures - Submit Final (100% Level) Plan Package to CDQT
S2.26.20.1180	Area 2 VMS Structures - CDOT Review	15	15	18-Feb-19	08-Mar-19	83	. Area 2 VMS Structures - CDOT Review
S2.26.20.1190	Area 2 VMS Structures - Comment Resolution Meeting (Mandatory)	1	1	11-Mar-19	11-Mar-19	83	II. Area 2 VMS Structures - Comment Resolution Meeting (Mandatory)
Area 2 VMS Structures - Rel	lease for Construction (RFC)	49	49	05-Mar-19	10-May-19	83	
S2.26.30.1000	Area 2 VMS Structures - Release for Construction (RFC)	49	49	05-Mar-19	10-May-19	83	Area 2 VMS Structures - Release for Construction (RFC)
S2.26.30.1010	Area 2 VMS Structures - Design/Drawings Revisions	10	10	05-Mar-19	18-Mar-19	83	📵 Area 2 VMS Structures - Design/Drawings Revisions
S2.26.30.1020	Area 2 VMS Structures - Update Special Provisions	5	5	12-Mar-19	18-Mar-19	83	II. Area 2 VMS Structures;-: Update Special Provisions;
S2.26.30.1030	Area 2 VMS Structures - RFC Documents	3	3	19-Mar-19	21-Mar-19	83	II. Area 2 VMS Structures:-IRFC Documents:
S2.26.30.1060	Area 2 VMS Structures - QC / CJV / Interdiscipline	5	5	22-Mar-19	28-Mar-19	83	I Area 2 VMS Structures - QC / CJV / Interdiscipline
S2.26.30.1070	Area 2 VMS Structures - Finalize RFC Package	5	5	29-Mar-19	04-Apr-19	83	I Area 2 VMS Structures - Finalize RFC Package
S2.26.30.1080	Area 2 VMS Structures - Release for Construction (RFC) Submittal to CJV	0	0		04-Apr-19	83	♦ Area 2 VMS \$tructures - Release for Construction (RFC) Submittal to CUV
S2.26.30.1090	Area 2 VMS Structures - CJV Document Processing	5	5	05-Apr-19	11-Apr-19	83	II. Area 2 VMS Structures - CJV Document Processing:
S2.26.30.1100	Area 2 VMS Structures - Release for Construction (RFC) Submittal to CDOT	0	0		11-Apr-19	83	◆ Area 2 VMS Structures - Release for Construction (RFC) Submittal to CDOT
S2.26.30.1110	Area 2 VMS Structures - CDOT Review	15	15	12-Apr-19	02-May-19	83	. ☐ ;Area;2 VMS Structures - CDOT Review,
S2.26.30.1120	Area 2 VMS Structures - Comment Resolution Meeting	1	1	03-May-19	03-May-19	83	I Area/2 VMS Structures - Comment Resolution Meeting
S2.26.30.1130	Area 2 VMS Structures - Acceptance	0	0	-	03-May-19	83	Area 2 VMS Structures - Acceptance
S2.26.30.1140	Area 2 VMS Structures - Final	5	5	06-May-19	10-May-19	83	l Area 2 VM\$ Structures - Final
S2.26.30.1150	Area 2 VMS Structures - RFC Documents to Field	0	0		10-May-19	83	♦ Area 2 VM\$ Structures - RFC Documents to Field
Area 2 Urban Design / Landscapi		113	113	14-Sep-18	25-Feb-19	85	
-						<u> </u>	

Actual Level of Effort Actual Work Milestone

Page 200 of 399 TASK filter: All Activities





ng / Aesthetics - Final (100% Level) Plan Package A2 Urban Design - 100% Design A2 Urban Design - Interdiscipline Coordination A2 Urban Design - Draft Specifications A2 Urban Design - Irrigation Plans A2 Urban Design - Landscape and Seeding Plans A2 Urban Design - 100% Plan Package A2 Urban Design - QC / CJV / Interdiscipline A2 Urban Design - Final Design A2 Urban Design - Submit Final (100% Level) Plan Package to CJV A2 Urban Design - CJV Document Processing A2 Urban Design - Submit Final (100% Level) Plan Package to CDOT A2 Urban Design - CDOT Review A2 Urban Design - CDOT Review A2 Urban Design - COOT Comment Incorporation / Disposition ng / Aesthetics - Release for Construction (RFC) A2 Urban Design - Release for Construction (RFC)	71 71 35 30 30 30 5 5 5 0	71 71 35 30 30 30 5 5 5 0	14-Sep-18 14-Sep-18 14-Sep-18 14-Sep-18 14-Sep-18 14-Sep-18 26-Oct-18 02-Nov-18 09-Nov-18	26-Dec-18 26-Dec-18 01-Nov-18 25-Oct-18 25-Oct-18 25-Oct-18 01-Nov-18 08-Nov-18 15-Nov-18 15-Nov-18 26-Nov-18	85 85 85 85 85 85 85 85 85 85 85	A2 Urban Design - 100% Design A2 Urban Design - Interdiscipline Coordination A2 Urban Design - Irrigation Plans A2 Urban Design - Irrigation Plans A2 Urban Design - Irrigation Plans A2 Urban Design - 100% Plan Package I A2 Urban Design - 100% Plan Package I A2 Urban Design - QC / CJV / Interdiscipline II A2 Urban Design - Submit Final (100%; Level); Plan Package to CJV
A2 Urban Design - Interdiscipline Coordination A2 Urban Design - Draft Specifications A2 Urban Design - Irrigation Plans A2 Urban Design - Landscape and Seeding Plans A2 Urban Design - Landscape and Seeding Plans A2 Urban Design - 100% Plan Package A2 Urban Design - QC / CJV / Interdiscipline A2 Urban Design - Final Design A2 Urban Design - Submit Final (100% Level) Plan Package to CJV A2 Urban Design - CJV Document Processing A2 Urban Design - Submit Final (100% Level) Plan Package to CDOT A2 Urban Design - Submit Final (100% Level) Plan Package to CDOT A2 Urban Design - CDOT Review A2 Urban Design - COOT Review A2 Urban Design - Comment Resolution Meeting (Mandatory) A2 Urban Design - CDOT Comment Incorporation / Disposition ng / Aesthetics - Release for Construction (RFC)	35 30 30 30 5 5 5 0	35 30 30 30 5 5 5 0	14-Sep-18 14-Sep-18 14-Sep-18 14-Sep-18 26-Oct-18 02-Nov-18 09-Nov-18	01-Nov-18 25-Oct-18 25-Oct-18 25-Oct-18 01-Nov-18 08-Nov-18 15-Nov-18 15-Nov-18	85 85 85 85 85 85	I A2: Urban Design - Interdiscipline: Cobrdination A2: Urban Design - Draft: Spedifications: A2: Urban Design - Irrigation Plans A3: Urban Design - Landscape and Seeding Plans A3: Urban Design - 100% Plan Package: A3: Urban Design - QC / CJV / Interdiscipline A4: Urban Design - Final Design A4: Urban Design - Submit Final;(100%; Leve); Plan Package to CJV
A2 Urban Design - Draft Specifications A2 Urban Design - Irrigation Plans A2 Urban Design - Landscape and Seeding Plans A2 Urban Design - Landscape and Seeding Plans A2 Urban Design - 100% Plan Package A2 Urban Design - QC / CJV / Interdiscipline A2 Urban Design - Final Design A2 Urban Design - Submit Final (100% Level) Plan Package to CJV A2 Urban Design - CJV Document Processing A2 Urban Design - Submit Final (100% Level) Plan Package to CDOT A2 Urban Design - CDOT Review A2 Urban Design - COOT Review A2 Urban Design - Comment Resolution Meeting (Mandatory) A2 Urban Design - CDOT Comment Incorporation / Disposition ng / Aesthetics - Release for Construction (RFC)	30 30 30 5 5 5 0 5 0	30 30 30 5 5 5 0	14-Sep-18 14-Sep-18 14-Sep-18 26-Oct-18 02-Nov-18 09-Nov-18	25-Oct-18 25-Oct-18 25-Oct-18 01-Nov-18 08-Nov-18 15-Nov-18 15-Nov-18	85 85 85 85	□ A2 Urban Design - Draft Specifications □ A2 Urban Design - Irrigation Plans □ A2 Urban Design - Itandscape and Seeding Plans □ A2 Urban Design - 100% Plan Package: □ A2 Urban Design - QC / QJV / Interdiscipline □ A2 Urban Design - Final Design ◆ A2 Urban Design - Submit Final (100% Level) Plan Package to CJV
A2 Urban Design - Draft Specifications A2 Urban Design - Irrigation Plans A2 Urban Design - Landscape and Seeding Plans A2 Urban Design - Landscape and Seeding Plans A2 Urban Design - 100% Plan Package A2 Urban Design - QC / CJV / Interdiscipline A2 Urban Design - Final Design A2 Urban Design - Submit Final (100% Level) Plan Package to CJV A2 Urban Design - CJV Document Processing A2 Urban Design - Submit Final (100% Level) Plan Package to CDOT A2 Urban Design - CDOT Review A2 Urban Design - COOT Review A2 Urban Design - Comment Resolution Meeting (Mandatory) A2 Urban Design - CDOT Comment Incorporation / Disposition ng / Aesthetics - Release for Construction (RFC)	30 30 30 5 5 5 0 5 0	30 30 30 5 5 5 0	14-Sep-18 14-Sep-18 26-Oct-18 02-Nov-18 09-Nov-18	25-Oct-18 25-Oct-18 01-Nov-18 08-Nov-18 15-Nov-18 15-Nov-18	85 85 85 85	□ A2 Urban Design - Draft Specifications □ A2 Urban Design - Irrigation Plans □ A2 Urban Design - Itandscape and Seeding Plans □ A2 Urban Design - 100% Plan Package: □ A2 Urban Design - QC / QJV / Interdiscipline □ A2 Urban Design - Final Design ◆ A2 Urban Design - Submit Final (100% Level) Plan Package to CJV
A2 Urban Design - Irrigation Plans A2 Urban Design - Landscape and Seeding Plans A2 Urban Design - 100% Plan Package A2 Urban Design - QC / CJV / Interdiscipline A2 Urban Design - Final Design A2 Urban Design - Submit Final (100% Level) Plan Package to CJV A2 Urban Design - CJV Document Processing A2 Urban Design - Submit Final (100% Level) Plan Package to CDOT A2 Urban Design - Submit Final (100% Level) Plan Package to CDOT A2 Urban Design - CDOT Review A2 Urban Design - COOT Review A2 Urban Design - COOT Comment Incorporation / Disposition ng / Aesthetics - Release for Construction (RFC)	30 30 5 5 5 0 5 0	30 30 5 5 5 0	14-Sep-18 14-Sep-18 26-Oct-18 02-Nov-18 09-Nov-18	25-Oct-18 25-Oct-18 01-Nov-18 08-Nov-18 15-Nov-18 15-Nov-18	85 85 85 85	
A2 Urban Design - Landscape and Seeding Plans A2 Urban Design - 100% Plan Package A2 Urban Design - QC / CJV / Interdiscipline A2 Urban Design - Final Design A2 Urban Design - Submit Final (100% Level) Plan Package to CJV A2 Urban Design - CJV Document Processing A2 Urban Design - Submit Final (100% Level) Plan Package to CDOT A2 Urban Design - Submit Final (100% Level) Plan Package to CDOT A2 Urban Design - CDOT Review A2 Urban Design - Comment Resolution Meeting (Mandatory) A2 Urban Design - CDOT Comment Incorporation / Disposition ng / Aesthetics - Release for Construction (RFC)	30 5 5 5 0 5 0	30 5 5 5 0	14-Sep-18 26-Oct-18 02-Nov-18 09-Nov-18	25-Oct-18 01-Nov-18 08-Nov-18 15-Nov-18 15-Nov-18	85 85 85	□ A2 Urban Design:-ILandscape and Seeding Plans II : A2:Urban:Design:-100% Plan Package: II : A2:Urban Design - QC / CJV / Interdiscipline: II : A2:Urban Design - Final Design A2:Urban Design - Submit Final:(100%:Leve)):Plan Package to CJV II : A2:Urban Design - CJV Document Processing
A2 Urban Design - 100% Plan Package A2 Urban Design - QC / CJV / Interdiscipline A2 Urban Design - Final Design A2 Urban Design - Submit Final (100% Level) Plan Package to CJV A2 Urban Design - CJV Document Processing A2 Urban Design - Submit Final (100% Level) Plan Package to CDOT A2 Urban Design - Submit Final (100% Level) Plan Package to CDOT A2 Urban Design - CDOT Review A2 Urban Design - Comment Resolution Meeting (Mandatory) A2 Urban Design - CDOT Comment Incorporation / Disposition ng / Aesthetics - Release for Construction (RFC)	5 5 5 0 5 0	5 5 5 0	26-Oct-18 02-Nov-18 09-Nov-18	01-Nov-18 08-Nov-18 15-Nov-18 15-Nov-18	85 85 85 85 85	II : A2:Urban:Design:-100% Plan Package: II : A2:Urban Design:-QC / CJV / Interdiscipline: II : A2:Urban Design:- Final Design: A2:Urban Design:- Submit Final:(100%:Leve)):Plan Package to CJV II : A2:Urban Design:- CJV Document Processing
A2 Urban Design - QC / CJV / Interdiscipline A2 Urban Design - Final Design A2 Urban Design - Submit Final (100% Level) Plan Package to CJV A2 Urban Design - CJV Document Processing A2 Urban Design - Submit Final (100% Level) Plan Package to CDOT A2 Urban Design - CDOT Review A2 Urban Design - Comment Resolution Meeting (Mandatory) A2 Urban Design - CDOT Comment Incorporation / Disposition ng / Aesthetics - Release for Construction (RFC)	5 5 0 5 0	5 5 0 5 0	02-Nov-18 09-Nov-18 16-Nov-18	08-Nov-18 15-Nov-18 15-Nov-18 26-Nov-18	85 85 85 85	II : A2 Urban Design - QC / CJV / Interdiscipline II : A2 Urban Design - Final Design ★ A2 Urban Design - Submit Final (100% Leve)) Plan Package to CJV II : A2 Urban Design - CJV Document Processing
A2 Urban Design - Final Design A2 Urban Design - Submit Final (100% Level) Plan Package to CJV A2 Urban Design - CJV Document Processing A2 Urban Design - Submit Final (100% Level) Plan Package to CDOT A2 Urban Design - CDOT Review A2 Urban Design - Comment Resolution Meeting (Mandatory) A2 Urban Design - CDOT Comment Incorporation / Disposition ng / Aesthetics - Release for Construction (RFC)	5 0 5 0 15	5 0	09-Nov-18 16-Nov-18	15-Nov-18 15-Nov-18 26-Nov-18	85 85 85	II. A2 Urban Design - Final Design ♣ A2 Urban Design - Submit Final (100%; Level); Plan Package to CJV II. A2 Urban Design - CJV Document Processing
A2 Urban Design - Submit Final (100% Level) Plan Package to CJV A2 Urban Design - CJV Document Processing A2 Urban Design - Submit Final (100% Level) Plan Package to CDOT A2 Urban Design - CDOT Review A2 Urban Design - Comment Resolution Meeting (Mandatory) A2 Urban Design - CDOT Comment Incorporation / Disposition ng / Aesthetics - Release for Construction (RFC)	0 5 0 15	5 0	16-Nov-18	15-Nov-18 26-Nov-18	85 85	♦ A2 Urban Design - Submit Final (100%;Leve)):Plan Package to CJV
A2 Urban Design - CJV Document Processing A2 Urban Design - Submit Final (100% Level) Plan Package to CDOT A2 Urban Design - CDOT Review A2 Urban Design - Comment Resolution Meeting (Mandatory) A2 Urban Design - CDOT Comment Incorporation / Disposition ng / Aesthetics - Release for Construction (RFC)	5 0 15	5 0		26-Nov-18	85	[I A2 Urban Design - CUV Document Processing
A2 Urban Design - Submit Final (100% Level) Plan Package to CDOT A2 Urban Design - CDOT Review A2 Urban Design - Comment Resolution Meeting (Mandatory) A2 Urban Design - CDOT Comment Incorporation / Disposition ng / Aesthetics - Release for Construction (RFC)	0 15 1				85	
A2 Urban Design - Submit Final (100% Level) Plan Package to CDOT A2 Urban Design - CDOT Review A2 Urban Design - Comment Resolution Meeting (Mandatory) A2 Urban Design - CDOT Comment Incorporation / Disposition ng / Aesthetics - Release for Construction (RFC)	0 15 1				85	
A2 Urban Design - CDOT Review A2 Urban Design - Comment Resolution Meeting (Mandatory) A2 Urban Design - CDOT Comment Incorporation / Disposition ng / Aesthetics - Release for Construction (RFC)	15		07.11	26-Nov-18		առավարտական առավարդականից առավարդական առաջանից առաջանից առաջացին <u>առաջանը ըն</u> ընթերը հերթերին հերթերին հերթերին հ
A2 Urban Design - Comment Resolution Meeting (Mandatory) A2 Urban Design - CDOT Comment Incorporation / Disposition ng / Aesthetics - Release for Construction (RFC)	1	15	07.11		85	. ♦ A2 Urban Design;- Submit Final (100% Level) Plan Package to QDQT;
A2 Urban Design - Comment Resolution Meeting (Mandatory) A2 Urban Design - CDOT Comment Incorporation / Disposition ng / Aesthetics - Release for Construction (RFC)	1	15				
A2 Urban Design - CDOT Comment Incorporation / Disposition ng / Aesthetics - Release for Construction (RFC)		1 1	27-Nov-18	17-Dec-18	85	□: A2 Urban Design - CDOT Review
ng / Aesthetics - Release for Construction (RFC)	5		18-Dec-18	18-Dec-18	85	II. A2 Urban Design - Comment Resolution Meeting (Mandatory):
· · ·		5	19-Dec-18	26-Dec-18	85	II. A2 Urbah Design - CDOT Comment Incorporation / Disposition
A2 Urban Design - Release for Construction (REC)	49	49	17-Dec-18	25-Feb-19	85	
The orban besign - Helease for Ouristruction (Th. O)	49	49	17-Dec-18	25-Feb-19	85	A2 Urban Design - Release for Construction (RFC)
A2 Urban Design - Design/Drawings Revisions	10	10	17-Dec-18	31-Dec-18	85	☐ :A2:Urban Design:-Design/Drawings:Revisions
A2 Urban Design - Update Special Provisions	5	5	24-Dec-18	31-Dec-18	85	It :A2:Urban Design:-:Update Special Provisions:
	3	3			85	I A2 Urban Design - RFC Documents
9		-			85	A2 Urban Design - QC / CJV / Interdiscipline
·	-	5			85	A2 Urban Design - Finalize RFC Package
ŭ ŭ	-	0	14-0411-13		95	◆ A2 Urban Design - Release for Construction (RFC) Submittal to CJV
Az orban besign - Nelease for Construction (N. C) Submittal to Cov	0	0		10-5411-19	85	R A2 0,041 Design - Nerease to Constitution ((i) 0), submitted to Cov
A2 Urban Dagian C IV Degument Processing			21 lon 10	25 lon 10	95	II A2 Urban Design - CJV Document Processing
		5	21-3811-19		05	
A2 Urban Design - Release for Construction (RFC) Submittal to CDO I	0	0		25-Jan-19	85	. ♦ 'A2 Urban Design:- Release for Construction (RFC) Submittal to CDOT
At Urban Dagina, CDOT Davious	15	1.5	20 lan 10	15 Fab 10	0.5	D Adultar Print CDOT Desire
· · · · · · · · · · · · · · · · · · ·		15			85	□ A2 Urbari Design + CDOT Review
· · · · · · · · · · · · · · · · · · ·		1	18-Feb-19		85	Il 'A2 Urban Design - Comment Resolution Meeting
- ·	0	0			85	→ A2 Urban Design - Acceptance
A2 Urban Design - Final RFC Package	5	5	19-Feb-19	25-Feb-19	85	II A2 Urban Design⊢Final RFC Package
A2 Urban Design - RFC Documents to Field	0	0		25-Feb-19	85	♦ A2 Urban Design:- RFC Documents to Field
	432	432	29-Aug-17	10-May-19	837	
	168	168	25-Sep-17	22-May-18	137	
•					1 1	
		_	-			(A3;Phase:1;MOT;100%)
A3 Phase 1 MOT 100% - Prepare 100% MOT Plan	20	20	25-Sep-17		137	□: A3 Phase 1 MOT 100% + Prepare 100% MOT Plan
A3 Phase 1 MOT 100% - Design Progress Review Meeting	1	1	25-Sep-17	25-Sep-17	152	II A3 Phase 1 MOT 100% - Design:Progress Réview Meeting
A3 Phase 1 MOT 100% - Prepare Progress Review Meeting Minutes	4	4	26-Sep-17	29-Sep-17	152	I A3 Phase 1 MOT 100% - Prepare Progress Review Meeting Minutes
A2 Phase 1 MOT 1000/ OC / C IV / Interdiscipline		-	00 Oct 17	07 Oct 17	107	F An These 4 Mort door on CVC NV (Selected district
· · · · · · · · · · · · · · · · · · ·		3				A3 Phase 1 MOT 100% - QC//CJV / Interdiscipline
		3	30-Oct-17			I A3 Pháse 1 MOT 100% - Finalize 100% MOT Plan
		-				♦ A3 Phase 1 MOT 100% - 100% MOT Plan Submittal
<u> </u>	4	4	02-Nov-17		1-1-	II A3 Phase 1 MOT 100% - CJV Document Processing
	-	-				. : ♦: A3 Phase:1: MOT 100%:-:Submit 100%: MOT: to CDOT:
A3 Phase 1 MOT 100% - CDOT Review	15	15	08-Nov-17	30-Nov-17	137	□ A3 Phase 1 MOT 100% - CDOT Review
A3 Phase 1 MOT 100% - Comment Resolution Meeting (Optional)	1	1	30-Nov-17	30-Nov-17	137	A3 Phase 1 MOT 100% - Comment Resolution Meeting (Optional)
Construction (REC)	37	37	01-Dec-17	24lan-18	137	
• •						□ A3 Phase 1 MOT RFC
		-			11-1-	A3 Phase 1 MOT RFC + Incorporate Comments / Revise MOT Plan (RFC)
AS Fridse 1 MOT AFC - Illicorporate Confinents / Nevise MOT Fiant (AFC)	3	3	01-Dec-17	07-Dec-17	137	I As chase it work and a incorporate confinents? Revise work clair (and)
A3 Phase 1 MOT RFC - QC / CJV / Interdiscipline	5	5	08-Dec-17	14-Dec-17	137	II A3 Phase 1 MOT RFC - QC;/ CJV /; Interdiscipline;
A3 Phase 1 MOT RFC - Finalize MOT Plan (RFC)	3	3	15-Dec-17	19-Dec-17	137	II: A3 Phase 1 MOT:RFC:-Finalize MOT Plan (RFC)
A3 Phase 1 MOT RFC - RFC MOT Plan Submittal	0	0		19-Dec-17	137	A3 Phase 1 MOT RFC:-RFC MOT Plan Submittal
A3 Phase 1 MOT RFC - CJV Document Processing	4	4	20-Dec-17	26-Dec-17	137	II A3 Phase 1 MOT RFC - CJV Document Processing
A3 Phase 1 MOT RFC - Submit RFC MOT Plan to CDOT	0	0		26-Dec-17	137	♦ A3 Phase 1 MOT RFC - Submit RFC MOT Plan to QDOT
		15	27-Dec-17	17-Jan-18		☐ A3 Phase 1 MOT RFC - CDOT Review
	1	1				II: 'A3 Phase 1 MOT RFC:- Comment Resolution Meeting (Mandatory)
and the second of the second o				54 10		
	A2 Urban Design - RFC Documents A2 Urban Design - QC / CJV / Interdiscipline A2 Urban Design - Finalize RFC Package A2 Urban Design - Release for Construction (RFC) Submittal to CJV A2 Urban Design - CJV Document Processing A2 Urban Design - Release for Construction (RFC) Submittal to CDOT A2 Urban Design - Release for Construction (RFC) Submittal to CDOT A2 Urban Design - CDOT Review A2 Urban Design - Comment Resolution Meeting A2 Urban Design - Acceptance A2 Urban Design - Final RFC Package A2 Urban Design - Final RFC Package A2 Urban Design - RFC Documents to Field Package A3 Phase 1 MOT 100% A3 Phase 1 MOT 100% - Prepare 100% MOT Plan A3 Phase 1 MOT 100% - Prepare Progress Review Meeting Minutes A3 Phase 1 MOT 100% - QC / CJV / Interdiscipline A3 Phase 1 MOT 100% - Finalize 100% MOT Plan A3 Phase 1 MOT 100% - Finalize 100% MOT Plan A3 Phase 1 MOT 100% - CJV Document Processing A3 Phase 1 MOT 100% - CUDT Review A3 Phase 1 MOT 100% - CDOT Review A3 Phase 1 MOT 100% - CDOT Review A3 Phase 1 MOT 100% - CODT Review A3 Phase 1 MOT RFC - Incorporate Comments / Revise MOT Plan (RFC) A3 Phase 1 MOT RFC - Incorporate Comments / Revise MOT Plan (RFC) A3 Phase 1 MOT RFC - Finalize MOT Plan (RFC) A3 Phase 1 MOT RFC - RFC MOT Plan Submittal A3 Phase 1 MOT RFC - RFC MOT Plan Submittal A3 Phase 1 MOT RFC - RFC MOT Plan Submittal A3 Phase 1 MOT RFC - RFC MOT Plan Submittal A3 Phase 1 MOT RFC - RFC MOT Plan Submittal A3 Phase 1 MOT RFC - RFC MOT Plan Submittal A3 Phase 1 MOT RFC - RFC MOT Plan Submittal A3 Phase 1 MOT RFC - RFC MOT Plan Submittal A3 Phase 1 MOT RFC - RFC MOT Plan Submittal A3 Phase 1 MOT RFC - RFC MOT Plan Submittal A3 Phase 1 MOT RFC - RFC MOT Plan Submittal A3 Phase 1 MOT RFC - RFC MOT Plan Submittal A3 Phase 1 MOT RFC - RFC MOT Plan Submittal A3 Phase 1 MOT RFC - RFC MOT Plan Submittal	A2 Urban Design - RFC Documents A2 Urban Design - QC / CJV / Interdiscipline 5 A2 Urban Design - Finalize RFC Package 5 A2 Urban Design - Release for Construction (RFC) Submittal to CJV 0 A2 Urban Design - CJV Document Processing 5 A2 Urban Design - Release for Construction (RFC) Submittal to CDOT 0 A2 Urban Design - Release for Construction (RFC) Submittal to CDOT 0 A2 Urban Design - CDOT Review 15 A2 Urban Design - Comment Resolution Meeting 1 1 A2 Urban Design - Acceptance 0 0 A2 Urban Design - Final RFC Package 5 A2 Urban Design - Final RFC Package 5 A2 Urban Design - Final RFC Package 6 A2 Urban Design - Final RFC Package 7 A3 Phase 1 MOT 100% A3 Phase 1 MOT 100% A3 Phase 1 MOT 100% A3 Phase 1 MOT 100% A3 Phase 1 MOT 100% A3 Phase 1 MOT 100% A3 Phase 1 MOT 100% A3 Phase 1 MOT 100% A3 Phase 1 MOT 100% B4 A3 Phase 1 MOT 100% B5 A3 Phase 1 MOT 100% B6 A3 Phase 1 MOT 100% B7 A3 Phase 1 MOT RFC B7 A3 Phase 1 MO	A2 Urban Design - RFC Documents	A2 Urban Design - RFC Documents A2 Urban Design - QC / CJV / Interdiscipline A2 Urban Design - GQ / CJV / Interdiscipline A2 Urban Design - Release for Construction (RFC) Submittal to CJV 0 0 A2 Urban Design - Release for Construction (RFC) Submittal to CJV 0 A2 Urban Design - Release for Construction (RFC) Submittal to CJV 0 A2 Urban Design - Release for Construction (RFC) Submittal to CDOT 0 A2 Urban Design - Release for Construction (RFC) Submittal to CDOT 0 A2 Urban Design - Release for Construction (RFC) Submittal to CDOT 0 A2 Urban Design - CDOT Review 15 15 28-Jan-19 A2 Urban Design - COMMENT Resolution Meeting 1 1 1 18-Feb-19 A2 Urban Design - Comment Resolution Meeting 1 1 1 18-Feb-19 A2 Urban Design - Final RFC Package 5 5 5 19-Feb-19 A2 Urban Design - Final RFC Package 5 5 5 19-Feb-19 A2 Urban Design - RFC Documents to Field 0 0 432 432 29-Aug-17 A3 Phase 1 MOT 100% 432 432 29-Aug-17 A3 Phase 1 MOT 100% - Prepare 100% MOT Plan 47 47 25-Sep-17 A3 Phase 1 MOT 100% - Prepare Progress Review Meeting 1 1 12-S-Sep-17 A3 Phase 1 MOT 100% - Prepare Progress Review Meeting Minutes 4 4 26-Sep-17 A3 Phase 1 MOT 100% - CC / CJV / Interdiscipline 5 5 23-Oct-17 A3 Phase 1 MOT 100% - GU / CJV / Interdiscipline 5 5 23-Oct-17 A3 Phase 1 MOT 100% - CJV Document Processing 4 4 02-Nov-17 A3 Phase 1 MOT 100% - CJV Document Processing 4 4 02-Nov-17 A3 Phase 1 MOT 100% - CJV Document Processing 4 4 02-Nov-17 A3 Phase 1 MOT 100% - CJV Document Resolution Meeting (Optional) 1 1 30-Nov-17 A3 Phase 1 MOT 100% - CODOT Review 5 5 01-Dec-17 A3 Phase 1 MOT RFC - MOT Plan Submittal 5 5 5 01-Dec-17 A3 Phase 1 MOT RFC - COC / CJV / Interdiscipline 5 5 01-Dec-17 A3 Phase 1 MOT RFC - Finalize MOT Plan (RFC) 5 5 01-Dec-17 A3 Phase 1 MOT RFC - Finalize MOT Plan (RFC) 5 5 01-Dec-17 A3 Phase 1 MOT RFC - CDC / CJV / Interdiscipline 5 5 08-Dec-17 A3 Phase 1 MOT RFC - CDC / CJV / Interdiscipline 5 5 08-Dec-17 A3 Phase 1 MOT RFC - CDC / CJV / Interdiscipline 5 5 08-Dec-17 A3 Phase 1 MOT RFC - CDC / CJV / Interdiscipline 5 5 08-Dec-17 A3 Phase	A2 Urban Design - RFC Documents A2 Urban Design - QC / C.NV / Interdiscipline A2 Urban Design - CO / C.NV / Interdiscipline A2 Urban Design - Finalize RFC Package 5 5 5 14-Jan-19 18-Jan-19 A2 Urban Design - Release for Construction (RFC) Submittal to C.JV 0 0 0 18-Jan-19 A2 Urban Design - Release for Construction (RFC) Submittal to C.JV 0 0 0 18-Jan-19 A2 Urban Design - Release for Construction (RFC) Submittal to C.DV 0 0 0 18-Jan-19 A2 Urban Design - Release for Construction (RFC) Submittal to C.DV 0 0 0 25-Jan-19 A2 Urban Design - Release for Construction (RFC) Submittal to C.DOT 0 0 25-Jan-19 A2 Urban Design - C.DOT Review 15 15 28-Jan-19 18-Feb-19 A2 Urban Design - C.DOT Review 16 11 1 18-Feb-19 18-Feb-19 A2 Urban Design - Comment Resolution Meeting 1 1 1 18-Feb-19 18-Feb-19 A2 Urban Design - Final RFC Package 10 0 0 25-Feb-19 A2 Urban Design - RFC Documents to Field 10 0 0 25-Feb-19 A2 Urban Design - RFC Documents to Field 10 0 0 25-Feb-19 A2 Urban Design - RFC Documents to Field 10 0 0 25-Feb-19 A2 Package 168 168 25-Sep-17 10-May-19 A2 Phase 1 MOT 100% - Prepare 100% MOT Plan A2 Phase 1 MOT 100% - Prepare Progress Review Meeting 1 1 25-Sep-17 30-Nov-17 A3 Phase 1 MOT 100% - Prepare Progress Review Meeting 1 1 25-Sep-17 29-Sep-17 A3 Phase 1 MOT 100% - CQ / C.JV / Interdiscipline 5 5 23-Oct-17 27-Oct-17 A3 Phase 1 MOT 100% - Submit 100% MOT Plan 3 Phase 1 MOT 100% - Submit 100% MOT Plan 3 Phase 1 MOT 100% - Submit 100% MOT Plan 3 Phase 1 MOT 100% - Submit 100% MOT Plan 3 Phase 1 MOT 100% - Submit 100% MOT Plan 3 Phase 1 MOT 100% - Submit 100% MOT Plan 4 Phase 1 MOT 100% - Submit 100% MOT Plan 4 Phase 1 MOT 100% - Submit 100% MOT Plan 5 Phase 1 MOT 100% - COP Review 15 15 09-Nov-17 07-Nov-17 A3 Phase 1 MOT 100% - Cop Review 16 15 09-Nov-17 07-Nov-17 A3 Phase 1 MOT 100% - Cop Review 17 09-Nov-17 09-Nov-17 A3 Phase 1 MOT 100% - Cop Review 18 19-Dec-17 09-Dec-17	A2 Urban Design - RFC Documents A2 Urban Design - Finalize RFC Package A2 Urban Design - Finalize RFC Package A2 Urban Design - Finalize RFC Package A3 Design - Finalize RFC Package A4 Urban Design - Finalize RFC Package A5 Design - Finalize RFC Package A5 Design - Release for Construction (RFC) Submittal to CJV A5 Design - CJV Document Processing A6 Urban Design - CJV Document Processing A7 Urban Design - CJV Document Processing A8 Urban Design - CJV Document Processing A8 Urban Design - CDOT Review A8 Urban Design - CDOT Review A8 Urban Design - CDOT Review A8 Urban Design - CDOT Review A8 Urban Design - Comment Resolution Meeting A7 Urban Design - Comment Resolution Meeting A8 Urban Design - Comment Resolution Meeting A8 Urban Design - Final RFC Package A7 Urban Design - Final RFC Package A8 Urban Design - Final RFC Package A8 Urban Design - Final RFC Package A8 Urban Design - Final RFC Package A8 Urban Design - RFC Documents to Field A8 Urban Design - RFC Documents to Field A8 Urban Design - RFC Documents to Field A8 Urban Design - RFC Documents to Field A9 Design - RFC Documents to Field A9 Design - RFC Documents to Field A9 Pinase I MOT 100% A7 47 25-Sep-17 30-Nov-17 137 A8 Pinase I MOT 100% A9 P

Remaining Level of Effort

Actual Level of Effort

Actual Work

Milestone

Remaining Work

Critical Remaining Work

CENTRAL 70

Page 201 of 399 TASK filter: All Activities





Activity ID		Activity Name	Orgl Dur	Rem Dur	Start	Finish	Total	17
							Float 201	17 2018 2019 2020 2021 2022 2023 2024 J S J J J J J J J J J
	■ MOTA1-01-3730	A3 Phase 1 MOT RFC - Acceptance	0	0		17-Jan-18	137	◆ A3 Phase 1 MOT RFC - Acceptance
	MOTA1-01-3740	A3 Phase 1 MOT RFC - Final	5	5	18-Jan-18	24-Jan-18	137	II A3 Phase 1 MOT RFC - Final
	MOTA1-01-3750	A3 Phase 1 MOT 100% - RFC Documents to Field / MOT Approval	0	0		24-Jan-18	137	:♦ 'A3 Phase 1 MOT:100% - RFC Documents to Field:/ MOT:Approval
	Avec 2 Dheec 2 MOT 1009/ Die	on Bookses	47	47	05 lon 10	20 May 19	107	
	Area 3 - Phase 2 MOT 100% Pla	A3 Phase 2 MOT 100%	47 47	47	25-Jan-18 25-Jan-18	30-Mar-18 30-Mar-18	137 137	□□ Aβ Phạse 2 MOT 100%
	MOTA1-01-3790 MOTA1-01-3810	A3 Phase 2 MOT 100% A3 Phase 2 MOT 100% - Prepare 100% MOT Plan	20	20	25-Jan-18	21-Feb-18	137	□ A3 Phase 2 MOT 100% - Prepare 100% MOT Plan
		·	1	1	25-Jan-18	25-Jan-18	152	L A3 Phase 2 MOT 100% - Prepare 100% Mo (Plan)
	MOTA1-01-4040	A3 Phase 2 MOT 100% - Design Progress Review Meeting A3 Phase 2 MOT 100% - Prepare Progress Review Meeting Minutes	4	4			152	I A3:Phase 2:MOT:1:00% - Design:Progress Review Meeting:
	■ MOTA1-01-4050	A3 Phase 2 MOT 100% - Prepare Progress Review Meeting Minutes	4	4	26-Jan-18	31-Jan-18	152	1 AS Friase 2 INO 1 100% - Frepaire Frogress neview integring Milliottes
	MOTA1-01-3820	A3 Phase 2 MOT 100% - QC / CJV / Interdiscipline	5	5	22-Feb-18	28-Feb-18	137	I A3 Phase 2 MOT: 1:00% - QC:/ CJV / Interdiscipline
	MOTA1-01-3880	A3 Phase 2 MOT 100% - Finalize 100% MOT Plan	3	3	01-Mar-18	05-Mar-18	137	I A3 Phase 2 MOT 100% - Finalize 100% MOT Plan
	MOTA1-01-3830	A3 Phase 2 MOT 100% - 100% MOT Plan Submittal	0	0		05-Mar-18	137	♦ A3 Phase 2 MOT 100% - 100% MOT Plan Submittal
	MOTA1-01-3890	A3 Phase 2 MOT 100% - CJV Document Processing	4	4	06-Mar-18	09-Mar-18	137	I A3 Phase 2 MOT 100% - CJV Document Processing
	MOTA1-01-3900	A3 Phase 2 MOT 100% - Submit 100% MOT to CDOT	0	0		09-Mar-18	137	◆ A3 Phase 2 MOT 100% - Submit 100% MOT to CDOT
	■ MOTA1-01-3840	A3 Phase 2 MOT 100% - CDOT Review	15	15	12-Mar-18	30-Mar-18	137	III A3 Phase 2 MOT 100% - CDOT Review
	MOTA1-01-3850	A3 Phase 2 MOT 100% - Comment Resolution Meeting (Optional)	1	1	30-Mar-18	30-Mar-18	137	l A3 Phase 2 MOT 100% - Comment Resolution Meeting (Optional)
		(25)	07	07	00 1 10	00 M 40	407	
	Area 3 - Phase 2 MOT Release 1		37	37	02-Apr-18	22-May-18	137	
	MOTA1-01-3780	A3 Phase 2 MOT RFC% - MOT Plan - Area 3 RFC	37	37	02-Apr-18	22-May-18	137	A3 Phase 2 MOT RFC% - MOT Plan - Area 3 RFC
	■ MOTA1-01-3910	A3 Phase 2 MOT RFC% - Incorporate Comments / Revise MOT Plan (RFC)	5	5	02-Apr-18	06-Apr-18	137	I : A3; Phase :2: MOT RF¢% - Incorporate Comments:/ Revise MOT Plan (RF¢);
	■ MOTA1-01-3920	A3 Phase 2 MOT RFC% - QC / CJV / Interdiscipline	5	5	09-Apr-18	13-Apr-18	137]LA3 Phase 2 MOT RFC%:- QC / CUV / Interdiscipline
	MOTA1-01-3980	A3 Phase 2 MOT RFC% - Finalize MOT Plan (RFC)	3	3	16-Apr-18	18-Apr-18	137	II. A3 Phase 2 MOT RFC% -: Finalize MOT Plan (RFC)
	MOTA1-01-3930	A3 Phase 2 MOT RFC% - RFC MOT Plan Submittal	0	0	10740110	18-Apr-18	137	♦ A3 Phase 2 MOT RFC% -: RFC MOT Plan Submittal:
	MOTA1-01-3990	A3 Phase 2 MOT RFC% - CJV Document Processing	4	4	19-Apr-18	24-Apr-18	137	II A3 Phase 2 MOT RFC% - CJV Document Processing
	MOTA1-01-4000	A3 Phase 2 MOT RFC% - Submit RFC MOT Plan to CDOT	0	0	10740.10	24-Apr-18	137	♦ A3 Phase 2 MOT RFC% - Submit RFC MOT Plan to CDQT
	MOTA1-01-3940	A3 Phase 2 MOT RFC - CDOT Review	15	15	25-Apr-18	15-May-18	137	□ A3 Phase 2 MOT RFC - CDOT Review
	MOTA1-01-3950	A3 Phase 2 MOT RFC% - Comment Resolution Meeting (Mandatory)	1	1	15-May-18	15-May-18	137	II. A3 Phase 2 MOT RFC%:- Comment Resolution: Meeting: (Mandatory)
	MOTA1-01-4010	A3 Phase 2 MOT RFC% - Acceptance	0	0		15-May-18	137	
	MOTA1-01-4020	A3 Phase 2 MOT RFC% - Final	5	5	16-May-18	-	137	II: A3 Phase 2 MO/T/RFC% - Finat
	■ MOTA1-01-4030	A3 Phase 2 MOT RFC% - RFC Documents to Field / MOT Approval	0	0		22-May-18	137	◆ A3 Phase 2 MOT RFC% - RFC Documents to Field / MOT Approval
_	Intelligent Transportation System	n (ITS) / Electronic Toll Collection (ETC)	294	294	03-Nov-17	03-Jan-19	169	
	Area 345 ITS / ETC Civil	T(113)/ Dectionic foil collection (LTC)	106	106	24-Apr-18	21-Sep-18	205	
	Area 345 ITS / ETC Civil - Fin	nal (100% Level) Plan Package	61	61	24-Apr-18	19-Jul-18	205	
	■ I3.20.20.1000	ITS and ETC, Civil Design Plans and Details - 100% Design	61	61	24-Apr-18	19-Jul-18	205	IT/S and ETC, Civil Design Plans and Details:-:100% Design
	I3.20.20.1010	ITS and ETC, Civil Design Plans and Details - Interdiscipline Coordination	25	25	24-Apr-18	29-May-18	179	ITS and ETC, Civil Design Plans and Details - Interdiscipline Coordination
	- 10:120:120:10	The and 210, 0111250ig. That and 20tails into allocation			2.7450	20		
	I 3.20.20.1020	Prepare ITS and ETC, Civil Design Plans and Details	20	20	24-Apr-18	21-May-18	169	☐: Prepare ITS; and ETC, Civil Design:Plans and Details;
	■ I3.20.20.1030	ITS and ETC, Civil Design Plans and Details - 100% Plan Package	5	5	22-May-18	29-May-18	169	Il ITS and ETC, Civil Design Plans and Details - 100% Plan Package
	i3.20.20.1060	ITS and ETC, Civil Design Plans and Details - QC / CJV / Interdiscipline	5	5	30-May-18	05-Jun-18	169	I ITS and ETC, Civil Design Plans and Details + QC / CJV / Interdiscipline
	■ I3.20.20.1070	ITS and ETC, Civil Design Plans and Details - Final 100% Design Package	5	5	06-Jun-18	12-Jun-18	169	1 ITS and ETC, Civil Design Plans and Details - Final 100% Design Package
	10.20.20.1070	The did 210, on a body in tane did botallo in that 100 /0 body in dokago			00 0011 10	12 0011 10		1
	■ I3.20.20.1080	Submit Final ITS and ETC, Civil Design Plans and Details - (100% Level) Plan	0	0		12-Jun-18	169	Submit Final ITS and ETC, Civil Design Plans and Details - (100% Level) Plan Package to CUV
	_	Package to CJV						
	■ I3.20.20.1090	ITS and ETC, Civil Design Plans and Details - CJV Document Processing	5	5	13-Jun-18	19-Jun-18	205	II: ITS and ETC, Civil Design Plans and Details - CUV Document Processing
	■ I3.20.20.1100	ITS and ETC, Civil Design Plans and Details - Submit Final (100% Level) Plan	0	0		19-Jun-18	205	♦ ITS and ETC, Civil Design Plans and Details - Submit Final (100% Level) Plan Package to QDOT
	13.20.20.1100	Package to CDOT	0	0		19-3011-16	205	The and ETC, Civil Design Flans and Details - Subhint Final (100% Level) Flan Fackage (0.000)
	■ I3.20.20.1110	ITS and ETC, Civil Design Plans and Details - CDOT Review - 100%	15	15	20-Jun-18	11-Jul-18	205	ITS and ETC, Civil Design Plans and Details - CDOT Review - 1/00%
	■ I3.20.20.1120	ITS and ETC, Civil Design Plans and Details - Comment Resolution Meeting (Mandatory)	1	1	12-Jul-18	12-Jul-18	205	II ITS and ETC, Civil Design Plans and Details - Comment Resolution Meeting (Mandatory)
	■ I3.20.20.1130	ITS and ETC, Civil Design Plans and Details - CDOT Comment Incorporation /	5	5	13-Jul-18	19-Jul-18	205	II: ITS and ETC, Civil Design Plans and Details - CDOT Comment Incorporation / Disposition
	10.20.20.1100	Disposition			10-Jul-10	10-Jul-10	203	in in cander, contributions and Details - Oboir Confinent into puration in Dispublicing
	Area 345 ITS / ETC Civil - Rel	lease for Construction (RFC)	52	52	11-Jul-18	21-Sep-18	205	
	i3.20.30.1000	ITS and ETC, Civil Design Plans and Details - Release for Construction (RFC)	52	52	11-Jul-18	21-Sep-18	205	ITS and ETC, Civil Design Plans and Details - Release for Construction (RFC)
	_					·		
	i3.20.30.1010	ITS and ETC, Civil Design Plans and Details - Civil Design/Drawings Revisions	10	10	11-Jul-18	24-Jul-18	205	III ITS and ET¢, Civil Design Plans and Details⊢Civil Design/Drawings Revisions
								<u></u>
Rema	ining Level of Effort Re	emaining Work	CEN	ITD A	AL 70			Central 70
Actual	Level of Effort Ci	ritical Remaining Work						
		lilestone		age 202 o				Front Range
Actual	▼ WI	The state of the s	TASK	filter: All	Activities			Mobility Group

i3.20.30.1020	ITS and ETC, Civil Design Plans and Details - Update Special Provisions					J	
		5	5	18-Jul-18	24-Jul-18	205	I ITS and ETC, Qivil Design Plans and Details - Update Special Provisions
- IO OO OO 1000	The direction of the product of the			10 00. 10		-00	
I3.20.30.1030	ITS and ETC, Civil Design Plans and Details - RFC Documents	3	3	25-Jul-18	27-Jul-18	205	L ITS and ETC,;Civil Design;Plans and Details -: RFC;Documents:
I3.20.30.1060	ITS and ETC, Civil Design Plans and Details - QC / CJV / Interdiscipline	5	5	30-Jul-18	03-Aug-18	205	I :ITS and:ETC; Civil Design Plans and Details - QC / CJV:/Interdiscipline
10.00.00.4070				20.1	10.0		
I3.20.30.1070	ITS and ETC, Civil Design Plans and Details - Finalize RFC Package	5	5	06-Aug-18	10-Aug-18	205	II : ITS and ETC, Civil Design Plans and Details - Finalize RFC Package
■ I3.20.30.1080	ITS and ETC, Civil Design Plans and Details - Release for Construction (RFC)	0	0		10-Aug-18	205	♦: ITS and ETC, Civil Design Plans and Details - Release for Construction (RFC): Submittal o CJV
15.20.30.1080	Submittal to CJV	0	0		10-Aug-16	203	Will 3 and Elio, Owli Design Flans and Details r nerease for Construction (AFO) Submittal 10 Co.
I 3.20.30.1090	ITS and ETC, Civil Design Plans and Details - CJV Document Processing	5	5	13-Aug-18	17-Aug-18	205	It Stand ETC, Civil Design Plans and Details: CUV Document Processing
1012010011000	The distance of each production and potante control production of the control of			107109 10			
I3.20.30.1100	ITS and ETC, Civil Design Plans and Details - Release for Construction (RFC)	0	0		17-Aug-18	205	W ITS and ETC, Civil Design Plans and Details:- Release for Construction (RFC) Submittal to CDOT
	Submittal to CDOT						
I3.20.30.1110	ITS and ETC, Civil Design Plans and Details - CDOT Review - RFC	15	15	20-Aug-18	10-Sep-18	205	ITS and ETC, Civil Design Plans and Details - CDOT Review - RFC
10.00.00.4400	TO LETO CUITO IN THE LOCAL PROPERTY OF THE MANY			11.0 10	11.0 10		
I3.20.30.1120	ITS and ETC, Civil Design Plans and Details - Comment Resolution Meeting	1	1	11-Sep-18	11-Sep-18	205	II: ITS and ETC, Civil Design Plans and Details : Comment Resolution Meeting:
■ I3.20.30.1130	ITS and ETC, Civil Design Plans and Details - Acceptance	0	0		11-Sep-18	208	♦ ITS and ET.C. Civil Design Plans and Details - Acceptance
	ITS and ETC, Civil Design Plans and Details - Aceptaine ITS and ETC, Civil Design Plans and Details - CDOT Comment Incorporation /	5	5	12-Sep-18	· ·	205	ITS and ETC, Civil Design Plans and Details - Mceptante II ITS and ETC, Civil Design Plans and Details - CDOT Comment Incorporation / Disposition
I 3.20.30.1140	Disposition	3	3	12-3ep-16	18-Sep-18	203	IF ITS and ETG, CAVIDESIGN Flans and Details - CDOT Comment incorporation/ Disposition
I 3.20.30.1150	ITS and ETC, Civil Design Plans and Details - Final RFC Package	5	5	17-Sep-18	21-Sep-18	205	II: IT:S:and ETC,:Civil Design:Plans and Details -: Final RFC Package
I3.20.30.1160	ITS and ETC, Civil Design Plans and Details - RFC Documents to Field	0	0		21-Sep-18	205	♦ ITS and ETC, Civil Design Plans and Details - RFC Documents to Field
					·		
Area 345 ITS / ETC System De	_	141	141	13-Jun-18	03-Jan-19	169	
	Design - Final (100% Level) Plan Package	96	96	13-Jun-18	26-Oct-18	169	
I 3.21.92.1000	ITS System Design Plans / Details, 100% Design	96	96	13-Jun-18	26-Oct-18	169	ITS System Design Plans / Details, 100% Design
I 3.21.92.1020	ITS Network and Splicing Plans, 100%	45	45	13-Jun-18	15-Aug-18	169	: ITS Network and Splicing Plans, 100%
I 3.21.92.1030	Cross Sections for ITS and ETC Structures, 100%	45	45	13-Jun-18	15-Aug-18	169	Cross Sections for ITS and ETC Structures, 100%
I3.21.92.1040	ITS pole / tower x-sections for CCTV, MVRD, TTL, DSRC poles; RW IS; Env Friction Sys, 100%	45	45	13-Jun-18	15-Aug-18	169	ITS pole / tower x-sections for CCTV, MVRD, TTL, DSRC poles; RW IS; Env Friction Sys 100%
12.01.00.1050		45	45	13-Jun-18	15 Aug 10	169	Down what was been also as a second of the s
I 3.21.92.1050	Ramp metering equipment and ground mounted cabinet cross sections, 100%	45	45	13-3011-16	15-Aug-18	109	Ramp metering equipment and ground mounted cabinet cross sections, 100%
I 3.21.92.1060	Profile Plans for LUS, SMVMS, DMS and VTMS structures, 100%	45	45	13-Jun-18	15-Aug-18	169	Profile Plans for LUS, SMVMS, DMS and VTMS structures, 100%
13.21.32.1000	Tronie Flans for EGG, Giviving, Divio and Vrivio structures, 10076	45	43	13-3411-10	13-Aug-10	103	
I3.21.92.1070	CCTV and DSRC Coverage Plans, 100%	45	45	13-Jun-18	15-Aug-18	169	CCTV and DSRC Coverage Plans, 100%
■ I3.21.92.1080	Device Orientation Details, 100%	45	45	13-Jun-18	15-Aug-18	169	Dévice Orientation Details, 100%
I3.21.92.1090	Supporting Reports and design calculations, 100%	45	45	13-Jun-18	15-Aug-18	169	Supporting: Reports and design calculations, 100%
I3.21.92.1100	Testing Plan for the Network Design, 100%	45	45	13-Jun-18	15-Aug-18	169	Testing Plan for the Network Design, 100%
I3.21.92.1010	ITS System Design Plans / Details - Interdiscipline Coordination	60	60	27-Jun-18	20-Sep-18	169	ITS:Systèm Design Plans /:Details -: Intèrdiscipline: Coordination
i3.21.92.1110	ITS System Design Plans / Details - 100% Plan Package	5	5		22-Aug-18	169	I ITS;System Design Plans / Details - 100% Plan Package
is.21.92.1140	ITS System Design Plans / Details - QC / CJV / Interdiscipline	5	5	23-Aug-18	-	169	I TTS System Design Plans / Details - QC / CJV / Interdiscipline
is.21.92.1150	ITS System Design Plans / Details - Final Design	15	15	30-Aug-18		169	☐ ITS System Design Plans / Details - Final Design
is.21.92.1160	Submit 100% ITS System Design Plans / Details, to CJV	0	0	04.040	20-Sep-18	169	♦ Submit 100% ITS System Design Plans / Details, to CJV 170 8 - 170 8 - 170 9 - 170
I3.21.92.1170	ITS System Design Plans / Details - CJV Document Processing	5	5	21-Sep-18	27-Sep-18	169	It ITS System Design: Plans / Details - CJV:Document Processing
■ I3.21.92.1180	Submit 100% ITS System Design Plans / Details, to CDOT	0	0		27-Sep-18	169	. ♦ Submit 100%:ITS System Design:Plans / Details, to CDQT
is.21.92.1190	CDOT Review - 100% ITS System Design Plans / Details	15	15	28-Sep-18	18-Oct-18	169	□ CDOT Review - 100% ITS System Design Plans / Details
I3.21.92.1200	100% ITS System Design Plans / Details - Comment Resolution Meeting	1	1	19-Oct-18	19-Oct-18	169	1 100% ITS System Design Plans / Details - Comment Resolution Meeting (Mandatory)
	(Mandatory)						
I3.21.92.1210	ITS System Design Plans / Details - CDOT Comment Incorporation / Disposition	5	5	22-Oct-18	26-Oct-18	169	II TTS System Design Plans / Details - CDOT Comment Incorporation / Disposition
	Design - Release for Construction (RFC)	52	52	18-Oct-18	03-Jan-19	169	
I3.21.93.1000	ITS System Design Plans / Details - Release for Construction (RFC)	52	52	18-Oct-18	03-Jan-19	169	IT\$ \$ystem Design Plans / Details - Release for Construction (RFC)
= 10.04.00.4040	ITO Naturals and Calisian Division Division	10	10	10.0 2 10	04.0 : 40	100	
I3.21.93.1010	ITS Network and Splicing Plans, RFC	10	10	18-Oct-18	31-Oct-18	169	I ITS Network and Splicing Plans, RFC
i3.21.93.1020	Cross Sections for ITS and ETC Structures, RFC	10	10	18-Oct-18	31-Oct-18	169	Oross Sections for ITS and ETC Structures, RFC ITS pale /:tower x-sections for CCTV, MVRD, TTL, DSRC; poles; RW IS; Env Fridion Sys, RFC;
I 3.21.93.1030	ITS pole / tower x-sections for CCTV, MVRD, TTL, DSRC poles; RW IS; Env Friction Sys, RFC	10	10	18-Oct-18	31-Oct-18	169	, , , , , , , , , , , , , , , , , , ,
■ I3.21.93.1040	Ramp metering equipment and ground mounted cabinet cross sections, RFC	10	10	18-Oct-18	31-Oct-18	169	□ Ramp;metering equipment and;ground mounted cabinet cross sections, RFC
₩ 10.21.30.1070	Trains motoring equipment and ground modified Gabinet Gloss sections, NFO	10	10	10-00-10	01-002-10	109	a , լուսի, ությունի այց զվափորգու գուս, ցովում փորվուեքն օգտուց (մ. 425 5500) (5, 1 կ. D.
I 3.21.93.1050	Profile Plans for LUS, SMVMS, DMS and VTMS structures, RFC	10	10	18-Oct-18	31-Oct-18	169	□ Profile; Plans for LUS, SMVMS, DMS and VTMS structures, RFC
	, -,						
				<u>'</u>			
ng Level of Effort	Remaining Work	CEN	ITD	ΛΙ 7 Ω			Ĉ ♥ Central 70
evel of Effort	Critical Remaining Work	CEI	NIK	AL 70			
	Milestone	Pa	age 203	of 399			Front Range
V V I	WIIIG STOLIG			Activities			Mobility Group



	Orgi Dur	Rem Du	ur Start	Finish	Float 2	
Coverage Plans, RFC	10	10	18-Oct-18	31-Oct-18	169	JJ S J J J J A J A J J A J A J J A J A J J A J A J J A
n Details, RFC	10	10	18-Oct-18	31-Oct-18	169	Device Orientation; Details, RFC
ts and design calculations, RFC	10	10	18-Oct-18	31-Oct-18	169	Supporting Reports and design calculations, RFC
e Network Design, RFC	10	10	18-Oct-18	31-Oct-18	169	□ Testing Plan for the Network Design; RFC
n Plans / Details - Update Special Provisions	5	5	25-Oct-18	31-Oct-18	169	II ITS System Design Plans / Details - Update Special Provisions
n Plans / Details - RFC Documents	3	3	01-Nov-18	05-Nov-18	169	I ⊤T\$ System Design Plans / Details - RF¢ Documents
n Plans / Details - QC / CJV / Interdiscipline	5	5	06-Nov-18	12-Nov-18	169	1 ITS System Design Plans:/ Detaits:- QCC / CJV / Interdiscipline
n Plans / Details - Finalize RFC Package	5	5	13-Nov-18	19-Nov-18	169	II ITS:System Design Plans /: Details -: Finalize RFC Package
n Plans / Details - Release for Construction (RFC) Submitte	al to 0	0		19-Nov-18	169	→ ITS System Design Plans / Details - Release for Construction (RFC) Submittal to CJV
n Plans / Details - CJV Document Processing	5	5	20-Nov-18	28-Nov-18	169	It ITS System Design Plans / Details - CJV Document Processing
n Plans / Details - Release for Construction (RFC) Submitte	al to 0	0		28-Nov-18	169	♦ ITS System Design Plans / Details - Release for Construction (RFC) Submittal to CDOT
n Plans / Details - CDOT Review - RFC	15	15	29-Nov-18	19-Dec-18	169	☐ ITS: System Design Plans / Details - 'CDOT' Review - RFC
n Plans / Details - Comment Resolution Meeting	1	1	20-Dec-18	20-Dec-18	169	I (TS: System Design Plans / Details - Comment Resolution Meeting
n Diana / Dataila - Assentance				00 Dec 10	170	
n Plans / Details - Acceptance	0	0	04 D 40	20-Dec-18	172	♦ ITS System Design Plans / Details - Accept ance
n Plans / Details - CDOT Comment Incorporation / Disposit	tion 5	5	21-Dec-18	28-Dec-18	169	ն :ITS System Design Plans / Details - CDOT Comment Incorporation / Disposition
n Plans / Details - Final RFC Package	5	5	27-Dec-18	03-Jan-19	169	🚺 : IT\$ \$ystem;Design Plans / Details - Final RFC Package:
n Plans / Details - RFC Documents to Field	0	0		03-Jan-19	169	♦ IT\$ System Design Plans / Details - RFC Documents to Field
	217	217	03-Nov-17	12-Sep-18	246	
ot Plan Package	58	58	03-Nov-17	29-Jan-18	304	
-70/Airport - Concept Report	48	48	03-Nov-17	15-Jan-18	246	Node Building at I-70/Airport - Concept Report
-70/Airport - Preliminary 30% Plan Package	20	20	03-Nov-17	04-Dec-17	246	🔲 Node Byilding at I-70/Airport - Preliminary 30% Plan Package
-70/Airport - QC / CJV / Interdiscipline	5	5	05-Dec-17	11-Dec-17	246	II Node Building at:I-70/Airport - QC / CJV / Interdiscipline
-70/Airport - Finalize	3	3	12-Dec-17	14-Dec-17	246	Node:Building at:1-70/Airport;-:Finalize
-70/Airport - (30% Level) Plan Package Submittal	0	0		14-Dec-17	246	♦ Node Building at I-70/Airport - (30% Level) Plan Package Submittal
-70/Airport - 30% Plan Package - CJV Document Processi	ing 5	5	15-Dec-17	21-Dec-17	246	II Node Building:at I-70/Airport - 30% Plan Package - CJV: Document Processing
y (30% Level)Plan Package to CDOT - Node Building at	0	0		21-Dec-17	246	♦ Submit:Préliminary (30% Levél)Plan Package tó CDQT - Nóde Building at I-70/Airport
-70/Airport - CDOT Review	15	15	22-Dec-17	15-Jan-18	246	□ Nøde:Building at I-70/Airport:- CDOT:Review
-70/Airport - Comment Resolution Meeting (Optional)	1	1	15-Jan-18	15-Jan-18	246	II. Node Building at I-70/Airport - Comment Resolution Meeting (Optional):
-70/Airport - Incorporate / Disposition CDOT Comments	10	10	16-Jan-18	29-Jan-18	304	Node Building at I-70/Airport - Incorporate / Disposition CDOT Comments
nary (30% Level) Plan Package	43	43	16-Jan-18	15-Mar-18	246	
-70/Airport - 30% Design	43	43	16-Jan-18	15-Mar-18	246	in Node Building at 1-70/Airport - 30% Design
-70/Airport - Preliminary 30% Plan Package	15	15	16-Jan-18	05-Feb-18	246	🗓 : Node Building at I-70/Airport - Preliminary, 30% Plan; Package
-70/Airport - QC / CJV / Interdiscipline	5	5	06-Feb-18	12-Feb-18	246	II Node:Building at: I-70/Airport:- QC: / CJV / Interdiscipline
I-70/Airport - nterdiscipline Review	5	5	06-Feb-18	12-Feb-18	246	II INode Building at I-70/Airport - nterdiscipline Review
-70/Airport - Finalize	3	3	13-Feb-18	15-Feb-18	246	Node Building at I-70/Airport - Finalize
70/Airport - Preliminary (30% Level)Plan Package Submitt		0	10 1 00 10	15-Feb-18	246	♦ Node Building at I-70/Airport - Preliminary (30% Level)Plan Package Submittal
70/Airmont CIV/Decument Discourse	-	-	16 5-5 10	00 F-b 40	040	II. Node Duitding of It 70/Aireaut COV December December -
-70/Airport - CJV Document Processing -70/Airport - Submit Preliminary (30% Level)Plan Package	to 0	0	16-Feb-18	22-Feb-18 22-Feb-18	246 246	I, Node Building at I-70/Airport - CJV Document;Processing → Node Building at I-70/Airport - Submit Preliminary (30% Level)Plan Package to CDOT
70/Airport CDOT Boulow	45	4.5	00 Fat 10	15 Mar 10	040	III Nada Pullding at U70/Airport CDOT Parison
-70/Airport - CDOT Review -70/Airport - Comment Resolution Meeting (Optional)	15 1	15 1	23-Feb-18 15-Mar-18	15-Mar-18 15-Mar-18	246 246	Node:Building at: I+70/Airport - CDOT Review
00% Level) Plan Package	82	82	16-Mar-18	11-Jul-18	246	
-70/Airport - 100% Design	82	82	16-Mar-18	11-Jul-18	246	Node Building at I-70/Airport - 100% Design
-70/Airport - Final Geotechnical Report	10	10	16-Mar-18	29-Mar-18	261	■ Node Building at I-70/Airport - Final Geotechnical Report
-70/Airport - Prepare 100 Design	25	25	16-Mar-18	19-Apr-18	246	D Node Building at I-70/Airport - Prepare 100 Design
-70/Airport - Drawing Production (CADD)	20	20	23-Mar-18	19-Apr-18	246	Node: Building at I-70/Airport: - Drawing: Production (CADD)
-70/Airport - Internal 60% Design Package	0	0		19-Apr-18	246	Node: Building at I-70/Airport: -Internal 60% Design Package
-70/Airport - Independent Design Check	15	15	20-Apr-18	10-May-18	246	□ Node Building at 1-70/Airport - Independent Design Check
-70/Airport - Independent Besign Official	15	15	30-Apr-18	18-May-18	246	Node Building at I-70/Airport - Independent Besign Sheek Node Building at I-70/Airport - Design Revisions
-70/Airport - Design Nevisions (CADD)	15	15	30-Apr-18	18-May-18	246	Node: Building at 1-70/Airport: Drawing: Revisions (CADD)
ork			AL 70			Central 70
						Front Range Mobility Group
				Page 204 of 399 TASK filter: All Activities		





	Activity Name	Orgi Dai	Rem Dur	Start	Finish	Float 2017	2018 2019 2020 2021 2022 2023
■ I3.70.20.1080	Node Building at I-70/Airport - Special Provisions	10	10	07-May-18	18-May-18	246	1 1 1 1 1 1 1 1 1 1
I3.70.20.1090	Node Building at I-70/Airport - Comment Resolution Meeting	1	1	11-May-18	11-May-18	246	II Node Building at I-70/Airport - Comment Resolution Meeting
I 3.70.20.1100	Node Building at I-70/Airport - 100% Plan Package	5	5	21-May-18	25-May-18	246	Il Node Building at I-70/Airport - 100% Plan Package
I3.70.20.1130	Node Building at I-70/Airport - QC / CJV / Interdiscipline	5	5	29-May-18	04-Jun-18	246	I Node Building at I-70/Airport - QC / CJV / Interdiscipline
I3.70.20.1140	Node Building at I-70/Airport - Final Design	5	5	05-Jun-18	11-Jun-18	246	🕽 Node Building at H70/Airport - Final Design
i3.70.20.1150	Node Building at I-70/Airport - Submit Final (100% Level) Plan Package to CJV	0	0		11-Jun-18	246	♦ Node Building at; I-70/Airport - Submit; Final; (100% Level); Plan; Package to CJV
■ I3.70.20.1160	Node Building at I-70/Airport - CJV Document Processing	5	5	12-Jun-18	18-Jun-18	246	I Node Building at I-70/Airport - CJV Dogument Propessing
i3.70.20.1170	Node Building at I-70/Airport - Submit Final (100% Level) Plan Package to CDOT	0	0		18-Jun-18	246	● Node Building at I+70/Airport:- Submit Final (100% Level) Plan Package to CDOT
I 3.70.20.1180	Node Building at I-70/Airport - CDOT Review	15	15	19-Jun-18	10-Jul-18	246	□ Ndde Building at:I-70/Airport - CDOT Review
i3.70.20.1190	Node Building at I-70/Airport - Comment Resolution Meeting (Mandatory)	1	1	11-Jul-18	11-Jul-18	246	Il Node Building at I-70/Airport - Comment Resolution Meeting (Mandatory)
Area 345 - Node Buildin	ng at I-70/Airport Release for Construction (RFC)	49	49	05-Jul-18	12-Sep-18	246	
I 3.70.30.1000	Node Building at I-70/Airport - Release for Construction (RFC)	49	49	05-Jul-18	12-Sep-18	246	Node Building at I-70/Airport - Release for Construction (RFC)
■ I3.70.30.1010	Node Building at I-70/Airport - Design/Drawings Revisions	10	10	05-Jul-18	18-Jul-18	246	II: Node Building at I-70/Airport - Design/Drawings Revisions
■ I3.70.30.1020	Update Special Provisions	5	5	12-Jul-18	18-Jul-18	246	II Update Special Provisions
<u>■</u> I3.70.30.1030	Node Building at I-70/Airport - RFC Documents	3	3	19-Jul-18	23-Jul-18	246	I. Node Building at I-7.0/Airport - RFC Documents:
■ I3.70.30.1060	Node Building at I-70/Airport - QC / CJV / Interdiscipline	5	5	24-Jul-18	30-Jul-18	246	I Node Building at I-70/Airport - QC / CJV://Interdiscipline
■ I3.70.30.1070	Node Building at I-70/Airport - Finalize RFC Package	5	5	31-Jul-18	06-Aug-18	246	🛘 Node Building at 1-70/Airport - Finalize RFC Package
I 3.70.30.1080	Node Building at I-70/Airport - Release for Construction (RFC) Submittal to CJV	0	0		06-Aug-18	246	Node Building at i-70/Airport - Release for ¢onstruction (RF¢) Submittal to CJV
I 3.70.30.1090	Node Building at I-70/Airport - CJV Document Processing	5	5	07-Aug-18	13-Aug-18	246	
i3.70.30.1100	Node Building at I-70/Airport - Release for Construction (RFC) Submittal to CDOT	0	0		13-Aug-18	246	Node Building at I-70/Airport - Release for Construction (RFC); Submittal to СФФТ
■ I3.70.30.1110	Node Building at I-70/Airport - CDOT Review	15	15	14-Aug-18	04-Sep-18	246	□ Node Building at I-70/Airport - CDOT Review
■ I3.70.30.1120	Node Building at I-70/Airport - Resolution Meeting	1	1	05-Sep-18	05-Sep-18	246) Node Building at I-70/Airport + Resplution Meeting
■ I3.70.30.1130	Node Building at I-70/Airport - Acceptance	0	0		05-Sep-18	246	◆ Node Building at 1-70/Airport + Acceptance
I3.70.30.1140	Node Building at I-70/Airport - Final	5	5	06-Sep-18	12-Sep-18	246	1 Node Building at I-70/Airport - Final
■ I3.70.30.1150	Node Building at I-70/Airport - RFC Documents to Field	0	0		12-Sep-18	246	♦ Node Building at 1-70/Airport - RFC Documents to Field
Area 345 Roadway Pavement		121	121	03-Nov-17	26-Apr-18	166	
the state of the s	d CDOT Roadway Pavement Design Report	86	86	27-Dec-17	26-Apr-18	149	
P3.20.30-1000	A345 I70 and CDOT Pavement	86	86	27-Dec-17	26-Apr-18	149	A345 I70 and CDOT Pavement
P3.20.30-1010 P3.20.30-1020	A345 I70 and CDOT Pavement - Cross Sections A345 I70 and CDOT Pavement - Traffic Counts / Calcs and Assumptions	20	20	27-Dec-17 27-Dec-17	24-Jan-18 24-Jan-18	182	A345 170 and CDOT Pavement - Cross Sections A345 170 and CDOT Pavement - Traffic Counts / Calcs and Assumptions
— Do oo oo 1010	A045 170 and CDOT December Material December Assumptions	00	00	07 Dag 17	04 lan 10	100	
P3.20.30-1040 P3.20.30-1030	A345 I70 and CDOT Pavement - Material Property Assumptions A345 I70 and CDOT Pavement - Geotech Data / Geotechnical Design Assumptions	20	20	27-Dec-17 13-Feb-18	24-Jan-18 12-Mar-18	182	□ A345 70 and CDOT Pavement - Material Property Assumptions □ A345 70 and CDOT Pavement - Geotech Data / Geotechnical Design Assumptions
— Do oo oo toro	•	5		10.140	40.140		
P3.20.30-1050	A345 I70 and CDOT Pavement - QC / CJV / Interdiscipline		5	13-Mar-18	19-Mar-18	149	I A345 I70 and CDOT Pavement - QC/CJV / Interdiscipline
P3.20.30-1080	A345 I70 and CDOT Pavement - Finalize	3	3	20-Mar-18	22-Mar-18	149	I A345 70 and CDOT Pavement; Finalize
P3.20.30-1090	A345 I70 and CDOT Pavement - Draft Pavement Design Report Submittal	0	0		22-Mar-18	149	A345 170 and CDOT Pavement - Draft Pavement Design Report Submittal
P3.20.30-1100	A345 I70 and CDOT Pavement - CJV Document Processing	5	5	23-Mar-18	29-Mar-18	149	A345 I70 and CDOT Pavement - CJV Document Processing
P3.20.30-1110	A345 I70 and CDOT Pavement - Submit Pavement Design Report to CDOT	0	0		29-Mar-18	149	♦ A345 I70 and CDOT Ravement - Submit Pavement Design Report to CDOT
P3.20.30-1120	A345 I70 and CDOT Pavement - CDOT Review - RFC	15	15	30-Mar-18	19-Apr-18	149	□: A345:170:and CDOT Pavement - CDOT Review - RFC
P3.20.30-1130	A345 I70 and CDOT Pavement - Comment Resolution Meeting (Optional)	1	1	19-Apr-18	19-Apr-18	149	I A345 I70 and CDOT Pavement - Comment Resolution Meeting (Optional)
P3.20.30-1140	A345 I70 and CDOT Pavement - Comment Incorporation / Dispostion	5	5	20-Apr-18	26-Apr-18	149	Մ A345 I70 and CDOT Payement - Comment Incorporation / Dispostion
P3.20.30-1150	A345 I70 and CDOT Pavement - Pavement Design Report Acceptance	0	0		26-Apr-18	149	♦ A345 I70 and CDOT Pavement - Pavement Design Report Acceptance
Area 345, Local Agency Ro	oadways Pavement Design Report	86	86	27-Dec-17	26-Apr-18	84	
P3.21.30-1000	A345 Local Agency Roadways Pavement	86	86	27-Dec-17	26-Apr-18	84	A345 Local Agency:Roadways Pavement
P3.21.30-1010	A345 Local Agency Roadways Pavement - Cross Sections	20	20	27-Dec-17	24-Jan-18	117	□: A345; Local Agency Roadways; Payement - Cross; Sections;
P3.21.30-1020	A345 Local Agency Roadways Pavement - Traffic Counts / Calcs and Assumptions	20	20	27-Dec-17	24-Jan-18	117	□: A345; Local Agency Roadways Pavement - Traffic Counts / Calcs and Assumptions
P3.21.30-1040	A345 Local Agency Roadways Pavement - Material Property Assumptions	20	20	27-Dec-17	24-Jan-18	117	☐: 'A345: Local Agency Roadways Pavement - Material Property Assumptions
P3.21.30-1030	A345 Local Agency Roadways Pavement - Geotech Data / Geotechnical Design Assumptions	20	20	13-Feb-18	12-Mar-18	84	□ A345 Local Agency Roadways Pavement:-Geote ch Data:/ Geote chnical Design Assumptions

Actual Work

◆ Milestone

Page 205 of 399 TASK filter: All Activities





P3.21.30-1050 A345 Local Agency Roadways Pavement - C P3.21.30-1080 A345 Local Agency Roadways Pavement - P P3.21.30-1090 A345 Local Agency Roadways Pavement - D Submittal P3.21.30-1100 A345 Local Agency Roadways Pavement - C P3.21.30-1110 A345 Local Agency Roadways Pavement - C P3.21.30-1120 A345 Local Agency Roadways Pavement - C P3.21.30-1130 A345 Local Agency Roadways Pavement - C (Optional) P3.21.30-1140 P3.21.30-1140 A345 Local Agency Roadways Pavement - C P3.21.30-1150 A345 Local Agency Roadways Pavement - P Area 345, Supplemental Geotechnical Investigation Report - I-70 Mainline P3.01.30-1100 P3.01.30-1000 A345 I70 Mainline Supp Geo Rpt - GV C / C/V / Inte P3.01.30-1000 P3.01.30-1000 P3.01.30-1000 I70 Mainline Supp Geo Rpt - CJ C JV / Inte P3.01.30-1050 I70 Mainline Supp Geo Rpt - Draft Pavement P3.01.30-1060 I70 Mainline Supp Geo Rpt - Submit to CDO P3.01.30-1090 I70 Mainline Supp Geo Rpt - CDO T Review P3.01.30-1100 I70 Mainline Supp Geo Rpt - CDOT Review P3.01.30-1100 I70 Mainline Supp Geo	Activity Name	Orgi Dur	Rem Dur	Start	Finish	Float 20	
P3.21.30-1080 A345 Local Agency Roadways Pavement - F P3.21.30-1090 A345 Local Agency Roadways Pavement - D Submittal P3.21.30-1100 A345 Local Agency Roadways Pavement - C P3.21.30-1110 A345 Local Agency Roadways Pavement - C CDOT P3.21.30-1120 A345 Local Agency Roadways Pavement - C (Optional) P3.21.30-1130 A345 Local Agency Roadways Pavement - C (Optional) P3.21.30-1140 A345 Local Agency Roadways Pavement - C (Optional) P3.21.30-1150 A345 Local Agency Roadways Pavement - C P3.21.30-1150 A345 Local Agency Roadways Pavement - P Area 345, Supplemental Geotechnical Investigation Report - I-70 Mainline P3.01.30-1000 A345 I70 Mainline Supplemental Geotech Invest P3.01.30-1010 Prepare Draft Supplemental Geotech Invest P3.01.30-1020 I70 Mainline Supp Geo Rpt - CD / CJV / Inte P3.01.30-1050 I70 Mainline Supp Geo Rpt - Draft Pavemen P3.01.30-1060 I70 Mainline Supp Geo Rpt - Submit to CDO P3.01.30-1080 I70 Mainline Supp Geo Rpt - Submit to CDO P3.01.30-1090 I70 Mainline Supp Geo Rpt - CDOT Review P3.01.30-1100 I70 Mainline Supp Geo Rpt - Comment Resc P3.01.30-1100 I70 Mainline Supp Geo Rpt - Comment Resc P3.01.30-1100 I70 Mainline Supp Geo Rpt - Comment Resc P3.01.30-1100 I70 Mainline Supp Geo Rpt - Comment Resc P3.01.30-1100 I70 Mainline Supp Geo Rpt - Comment Resc P3.01.30-1100 I70 Mainline Supp Geo Rpt - Comment Resc P3.01.30-1100 I70 Mainline Supp Geo Rpt - Comment Resc P3.01.30-1100 I70 Mainline Supp Geo Rpt - CDOT Review P3.01.30-1100 I70 Mainline Supp Geo Rpt - Geotech Invest P3.01.30-1100 A345 CDOT Roadways Supp Geo Rpt - Dra Submittal P3.02.30-1000 A345 CDOT Roadways Supp Geo Rpt - Dra Submittal P3.02.30-1000 A345 CDOT Roadways Supp Geo Rpt - Dra Submittal P3.02.30-1000 A345 CDOT Roadways Supp Geo Rpt - Dra Submittal P3.02.30-1000 A345 CDOT Roadways Supp Geo Rpt - Dra P3.02.30-1100 A345 CDOT Roadways Supp Geo Rpt - CD P3.02.30-1100 A345 CDOT Roadways Supp Geo Rpt - CD P3.02.30-1100 A345 CDOT Roadways Supp Geo Rpt - CD P3.02.30-1100 A345 CDOT Roadways Supp Geo Rpt - CD P3.02.30-1100 A345 CDOT Roadways Supp				10.11			<u> </u>
P3.21.30-1090 A345 Local Agency Roadways Pavement - D. Submittal P3.21.30-1100 A345 Local Agency Roadways Pavement - C. CDOT P3.21.30-1110 A345 Local Agency Roadways Pavement - S. CDOT P3.21.30-1120 A345 Local Agency Roadways Pavement - C. CDOT P3.21.30-1130 A345 Local Agency Roadways Pavement - C. (Optional) P3.21.30-1140 A345 Local Agency Roadways Pavement - C. (Optional) P3.21.30-1150 A345 Local Agency Roadways Pavement - P. Area 345, Supplemental Geotechnical Investigation Report - I-70 Mainline P3.01.30-1150 A345 Local Agency Roadways Pavement - P. Area 345, Supplemental Geotechnical Investigation Report - I-70 Mainline P3.01.30-1000 A345 I70 Mainline - Supplemental Geotech Invest P3.01.30-1000 P3.01.30-1000 P3.01.30-1050 I70 Mainline Supp Geo Rpt - OC / CJV / Inte P3.01.30-1060 I70 Mainline Supp Geo Rpt - Draft Pavemen P3.01.30-1070 I70 Mainline Supp Geo Rpt - CJV Document P3.01.30-1080 I70 Mainline Supp Geo Rpt - CJV Document P3.01.30-1100 I70 Mainline Supp Geo Rpt - CDOT Review P3.01.30-1100 I70 Mainline Supp Geo Rpt - CDOT Review P3.01.30-1100 I70 Mainline Supp Geo Rpt - Geotech Invest P3.02.30-	nt - QC / CJV / Interdiscipline	5	5	13-Mar-18	19-Mar-18	84	I. A345;Local Agency Roadways;Pavement - QC / CJV / Interdiscipline
P3.21.30-1090 A345 Local Agency Roadways Pavement - D. Submittal P3.21.30-1100 A345 Local Agency Roadways Pavement - C. CDT P3.21.30-1110 A345 Local Agency Roadways Pavement - C. CDOT P3.21.30-1120 A345 Local Agency Roadways Pavement - C. CDT P3.21.30-1130 A345 Local Agency Roadways Pavement - C. (Optional) P3.21.30-1140 A345 Local Agency Roadways Pavement - C. (Optional) P3.21.30-1150 A345 Local Agency Roadways Pavement - P. Area 345, Supplemental Geotechnical Investigation Report - I-70 Mainline P3.01.30-1050 A345 Local Agency Roadways Pavement - P. Area 345, Supplemental Geotechnical Investigation Report - I-70 Mainline P3.01.30-1000 A345 I70 Mainline - Supplemental Geotech Invest P3.01.30-1000 P3.01.30-1000 P3.01.30-1050 I70 Mainline Supp Geo Rpt - CC / CJV / Inte P3.01.30-1050 I70 Mainline Supp Geo Rpt - Draft Pavemen P3.01.30-1070 I70 Mainline Supp Geo Rpt - CJV Document P3.01.30-1090 I70 Mainline Supp Geo Rpt - CJV Document P3.01.30-1100 I70 Mainline Supp Geo Rpt - CDOT Review P3.01.30-1110 I70 Mainline Supp Geo Rpt - CDOT Review P3.01.30-1100 I70 Mainline Supp Geo Rpt - Geotech Invest P3.02.30-10	nt-Finalize	3	3	20-Mar-18	22-Mar-18	84	l: A345; Lpcal Agency /Rpadways; Pavement - Finalize
Submittal		0	0	20-IVIAI - 10	22-Mar-18	84	◆ A345: Local Agency/Roadways: Pavement - Draft Pavement Design Report Submittal
■ P3.21.30-1110 A345 Local Agency Roadways Pavement - S CDOT ■ P3.21.30-1120 A345 Local Agency Roadways Pavement - CODT ■ P3.21.30-1130 A345 Local Agency Roadways Pavement - C (Optional) ■ P3.21.30-1140 A345 Local Agency Roadways Pavement - C (Optional) ■ P3.21.30-1150 A345 Local Agency Roadways Pavement - P ■ P3.21.30-1150 A345 Local Agency Roadways Pavement - P ■ P3.01.30-1050 A345 Local Agency Roadways Pavement - P ■ P3.01.30-1000 A345 Local Agency Roadways Pavement - P ■ P3.01.30-1000 A345 Local Agency Roadways Pavement - P ■ P3.01.30-1000 A345 Local Agency Roadways Pavement - P ■ P3.01.30-1000 A345 Local Agency Roadways Pavement - P ■ P3.01.30-1000 A345 Local Agency Roadways Pavement - P ■ P3.01.30-1000 A345 Local Agency Roadways Pavement - CD ■ P3.01.30-1000 I70 Mainline Supp Geo Rpt - CD C / CJV / Interest ■ P3.01.30-1000 I70 Mainline Supp Geo Rpt - CJV Document ■ P3.01.30-1020 I70 Mainline Supp Geo Rpt - Comment Resc ■ P3.01.30-1030 I70 Mainline Supp Geo Rpt - Comment Resc ■ P3.01.30-1100 I70 Mainline Supp Geo Rpt - Comment Resc ■ P3.02.30-1000	nt Blatt atomont Boolgin toport				LE Mai 10	·	The second secon
P3.21.30-1120	nt - CJV Document Processing	5	5	23-Mar-18	29-Mar-18	84	It A345 Local Agency Roadways Pavement + C.JV Document Processing
P3.21.30-1120							
P3.21.30-1120 A345 Local Agency Roadways Pavement - Cloptional) P3.21.30-1130 A345 Local Agency Roadways Pavement - Cloptional) P3.21.30-1140 A345 Local Agency Roadways Pavement - Cloptional) P3.21.30-1150 A345 Local Agency Roadways Pavement - Cloptional P3.21.30-1150 A345 Local Agency Roadways Pavement - Pavemental Geotech Investigation Report - I-70 Mainline P3.01.30-1000 A345 I70 Mainline - Supplemental Geotech Investigation Report - I-70 Mainline P3.01.30-1010 Prepare Draft Supplemental Geotech Investigation Report - Investigation Report - Investigation Report - CJV Interview Investigation Report - CJV Interview Investigation Report - CJV Document Rescondance Investigation Report - CJV Document Rescondance Investigation Report - CDOT Review Investigation Report - CDOT Review Investigation Report - CDOT Review Pa.01.30-1100 P3.01.30-1100 I70 Mainline Supp Geo Rpt - Geotech Investigation Report - CDOT Roadways Pavement Rescondance Investigation Report - CDOT Roadway Pa.02.30-1000 P3.02.30-1010 Prepare Draft Supplemental Geotech Investigation Report - CDOT Roadway Pa.02.30-1050 P3.02.30-1020 A345 CDOT Roadways Supp Geo Rpt - Drastigonial P3.02.30-1050 A345 CDOT Roadways Supp Geo Rpt - Drastigonial P3.02.30-1060 A345 CDOT Roadways Supp Geo Rpt - CDO Roadways Supp Geo Rpt - CDO Roadways Supp Geo Rpt - CDO Roadways Supp Geo Rpt - CDO Roadways Supp Geo Rpt - CDO Roadways Supp Geo Rpt - CDO Roadways Sup	ent - Submit Pavement Design Report to	0	0		29-Mar-18	84	. A345 Local Agency Roadways Pavement - Submit Pavement Design Report to CD/OT.
■ P3.21.30-1130 A345 Local Agency Roadways Pavement - C (Optional) ■ P3.21.30-1140 A345 Local Agency Roadways Pavement - C (Optional) ■ P3.21.30-1150 A345 Local Agency Roadways Pavement - P ■ P3.21.30-1150 A345 Local Agency Roadways Pavement - P ■ P3.01.30-1000 A345 I70 Mainline Supp Geo Rpt - I-70 Mainline ■ P3.01.30-1000 A345 I70 Mainline Supp Geo Rpt - GC / CJV / Inte ■ P3.01.30-1050 I70 Mainline Supp Geo Rpt - Finalize ■ P3.01.30-1060 I70 Mainline Supp Geo Rpt - Draft Pavemen ■ P3.01.30-1070 I70 Mainline Supp Geo Rpt - CJV Document ■ P3.01.30-1080 I70 Mainline Supp Geo Rpt - CDOT Review ■ P3.01.30-1090 I70 Mainline Supp Geo Rpt - CDOT Review ■ P3.01.30-1110 I70 Mainline Supp Geo Rpt - Comment Incor ■ P3.01.30-1120 I70 Mainline Supp Geo Rpt - CDOT Roadways ■ P3.01.30-1110 I70 Mainline Supp Geo Rpt - CDOT Roadways ■ P3.02.30-1010 Prepare Draft Supplemental Geotech Invest ■ P3.02.30-1010 Prepare Draft Supplemental Geotech Invest ■ P3.02.30-1020 A345 CDOT Roadways Supp Geo Rpt - Dra Submittal ■ P3.02.30-1060 A345 CDOT Roadways Supp Geo Rpt - CD ■ P3.02	at CDOT Davious DEC	15	15	20 May 10	10 Apr 10	84	El MAST de la Marcheria De edución De Lamanta de DOT Barrico de L
Coptional	III - CDOT Review - RFC	15	15	30-Mar-18	19-Apr-18	04	☐: A345:Lbcal Agency Rbadways: Pavement - CDOT; Review;- RFC
Coptional A345 Local Agency Roadways Pavement - C P3.21.30-1140 A345 Local Agency Roadways Pavement - C P3.21.30-1150 A345 Local Agency Roadways Pavement - P Area 345, Supplemental Geotechnical Investigation Report - I-70 Mainline P3.01.30-1000 A345 I70 Mainline - Supplemental Geotech Invest P3.01.30-1010 Prepare Draft Supplemental Geotech Invest P3.01.30-1050 I70 Mainline Supp Geo Rpt - Graft Pavemen P3.01.30-1050 I70 Mainline Supp Geo Rpt - Draft Pavemen P3.01.30-1060 I70 Mainline Supp Geo Rpt - CJV Document P3.01.30-1080 I70 Mainline Supp Geo Rpt - Submit to CDO P3.01.30-1090 I70 Mainline Supp Geo Rpt - CDOT Review P3.01.30-1100 I70 Mainline Supp Geo Rpt - Comment Resc P3.01.30-1110 I70 Mainline Supp Geo Rpt - Geotech Invest Area 345, Supplemental Geotechnical Investigation Report - CDOT Roadways P3.02.30-1010 P3.02.30-1010 P3.02.30-1010 P3.02.30-1010 P3.02.30-1010 P3.02.30-1010 P3.02.30-1050 A345 CDOT Roadways Supp Geo Rpt - Dra Submittal P3.02.30-1070 A345 CDOT Roadways Supp Geo Rpt - Dra Submittal P3.02.30-1070 A345 CDOT Roadways Supp Geo Rpt - Dra Submittal P3.02.30-1090 A345 CDOT Roadways Supp Geo Rpt - Dra Submittal P3.02.30-1090 A345 CDOT Roadways Supp Geo Rpt - Dra Submittal P3.02.30-1090 A345 CDOT Roadways Supp Geo Rpt - Dra Submittal P3.02.30-1090 A345 CDOT Roadways Supp Geo Rpt - CD P3.02.30-1100 A345 CDOT Roadways Supp Geo Rpt - CD P3.02.30-1100 A345 CDOT Roadways Supp Geo Rpt - CD P3.02.30-1100 A345 CDOT Roadways Supp Geo Rpt - CD P3.02.30-1100 A345 CDOT Roadways Supp Geo Rpt - CD P3.02.30-1100 A345 CDOT Roadways Supp Geo Rpt - CD P3.02.30-1100 A345 CDOT Roadways Supp Geo Rpt - CD P3.02.30-1100 A345 CDOT Roadways Supp Geo Rpt - CD P3.02.30-1100 A345 CDOT Roadways Supp Geo Rpt - CD P3.02.30-1100 A345 CDOT Roadways Supp Geo Rpt - CD P3.02.30-1100 A345 CDOT Roadways Supp Geo Rpt - CD P3.03.30-1000 A345 CDOT Roadways Supp Geo Rpt - CD P3.03.30-1000 A345 CDOT Ro	ent - Comment Resolution Meeting	1	1	19-Apr-18	19-Apr-18	84	I: A345;Local Agency Roadways; Pavement - Comment; Resolution Meeting (Optional)
■ P3.21.30-1150 A345 Local Agency Roadways Pavement - P ■ Area 345, Supplemental Geotechnical Investigation Report - I-70 Mainline P3.01.30-1000 A345 170 Mainline - Supplemental Geotech Invest ■ P3.01.30-1010 Prepare Draft Supplemental Geotech Invest ■ P3.01.30-1020 I70 Mainline Supp Geo Rpt - QC / CJV / Inte ■ P3.01.30-1050 I70 Mainline Supp Geo Rpt - Finalize ■ P3.01.30-1060 I70 Mainline Supp Geo Rpt - CJV Document ■ P3.01.30-1070 I70 Mainline Supp Geo Rpt - CJV Document ■ P3.01.30-1080 I70 Mainline Supp Geo Rpt - Submit to CDO ■ P3.01.30-1090 I70 Mainline Supp Geo Rpt - CDOT Review ■ P3.01.30-1100 I70 Mainline Supp Geo Rpt - Comment Resc ■ P3.01.30-1110 I70 Mainline Supp Geo Rpt - CDOT Roadway ■ P3.01.30-1120 I70 Mainline Supp Geo Rpt - Geotech Invest ■ Area 345, Supplemental Geotechnical Investigation Report - CDOT Roadway ■ P3.02.30-1010 Prepare Draft Supplemental Geotech Invest ■ P3.02.30-1020 A345 CDOT Roadways Supp Geo Rpt - Graph Print ■ P3.02.30-1050 A345 CDOT Roadways Supp Geo Rpt - Drasubmittal ■ P3.02.30-1060 A345 CDOT Roadways Supp Geo Rpt - CD ■ P3.02.30-1080 A345 CDOT Roa	<u> </u>			·	·		
Area 345, Supplemental Geotechnical Investigation Report - I-70 Mainline P3.01.30-1000 P7.01.30-1010 P7.01.30-1010 P7.01.30-1010 P7.01.30-1010 P7.01.30-1010 P7.01.30-1020 P7.01.30-1050	nt - Comment Incorporation / Dispostion	5	5	20-Apr-18	26-Apr-18	84	I A345 Local Agency:Roadways Palvement + Comment Incorporation / Dispostion
Area 345, Supplemental Geotechnical Investigation Report - I-70 Mainline P3.01.30-1000 P7.01.30-1010 P7.01.30-1010 P7.01.30-1010 P7.01.30-1010 P7.01.30-1020 P7.01.30-1050 P7.01.30-1050 P7.01.30-1050 P7.01.30-1050 P7.01.30-1050 P7.01.30-1060 P7.01.30-1070 P7.01.30-1070 P7.01.30-1070 P7.01.30-1070 P7.01.30-1070 P7.01.30-1070 P7.01.30-1070 P7.01.30-1070 P7.01.30-1090 P7.01.30-1090 P7.01.30-1090 P7.01.30-1090 P7.01.30-1090 P7.01.30-1000 P7.01.30-1000 P7.01.30-1100 P7.01.30-1100 P7.01.30-1100 P7.01.30-1100 P7.01.30-1100 P7.01.30-1120 P7.01.30-1120 P7.01.30-1120 P7.01.30-1120 P7.01.30-1120 P7.01.30-1120 P7.01.30-1120 P7.01.30-1120 P7.01.30-1120 P7.01.30-1020		_					
■ P3.01.30-1000 A345 I70 Mainline - Supplemental Geotech Invest ■ P3.01.30-1010 Prepare Draft Supplemental Geotech Invest ■ P3.01.30-1020 I70 Mainline Supp Geo Rpt - QC / CJV / Inte ■ P3.01.30-1050 I70 Mainline Supp Geo Rpt - Finalize ■ P3.01.30-1060 I70 Mainline Supp Geo Rpt - Draft Pavemen ■ P3.01.30-1070 I70 Mainline Supp Geo Rpt - CJV Document ■ P3.01.30-1080 I70 Mainline Supp Geo Rpt - CJV Document ■ P3.01.30-1090 I70 Mainline Supp Geo Rpt - CDOT Review ■ P3.01.30-1100 I70 Mainline Supp Geo Rpt - Comment Incor ■ P3.01.30-1110 I70 Mainline Supp Geo Rpt - Comment Incor ■ P3.01.30-1120 I70 Mainline Supp Geo Rpt - Geotech Invest ■ Area 345, Supplemental Geotechnical Investigation Report - CDOT Roadw ■ P3.02.30-1000 A345 CDOT Roadways - Supplemental Geotech Invest ■ P3.02.30-1010 Prepare Draft Supplemental Geotech Invest ■ P3.02.30-1020 A345 CDOT Roadways Supp Geo Rpt - Finalize ■ P3.02.30-1060 A345 CDOT Roadways Supp Geo Rpt - Drasubmittal ■ P3.02.30-1070 A345 CDOT Roadways Supp Geo Rpt - CD ■ P3.02.30-1080 A345 CDOT Roadways Supp Geo Rpt - CD ■ P3.02.30-1100	nt - Pavement Design Report Acceptance	0	0		26-Apr-18	84	
■ P3.01.30-1000 A345 I70 Mainline - Supplemental Geotech Invest ■ P3.01.30-1010 Prepare Draft Supplemental Geotech Invest ■ P3.01.30-1020 I70 Mainline Supp Geo Rpt - QC / CJV / Inte ■ P3.01.30-1050 I70 Mainline Supp Geo Rpt - Finalize ■ P3.01.30-1060 I70 Mainline Supp Geo Rpt - Draft Pavemen ■ P3.01.30-1070 I70 Mainline Supp Geo Rpt - CJV Document ■ P3.01.30-1080 I70 Mainline Supp Geo Rpt - CJV Document ■ P3.01.30-1090 I70 Mainline Supp Geo Rpt - CDOT Review ■ P3.01.30-1100 I70 Mainline Supp Geo Rpt - Comment Incor ■ P3.01.30-1110 I70 Mainline Supp Geo Rpt - Comment Incor ■ P3.01.30-1120 I70 Mainline Supp Geo Rpt - Geotech Invest ■ P3.02.30-1000 A345 CDOT Roadways - Supplemental Geotech Invest ■ P3.02.30-1010 Prepare Draft Supplemental Geotech Invest ■ P3.02.30-1020 A345 CDOT Roadways Supp Geo Rpt - Finalize ■ P3.02.30-1050 A345 CDOT Roadways Supp Geo Rpt - Drasubmittal ■ P3.02.30-1060 A345 CDOT Roadways Supp Geo Rpt - CU ■ P3.02.30-1080 A345 CDOT Roadways Supp Geo Rpt - CU ■ P3.02.30-1090 A345 CDOT Roadways Supp Geo Rpt - Cu ■ P3.02.30-1100	nlina	53	53	27-Dec-17	12-Mar-18	149	
■ P3.01.30-1010 Prepare Draft Supplemental Geotech Invest ■ P3.01.30-1020 I70 Mainline Supp Geo Rpt - QC / CJV / Inte ■ P3.01.30-1050 I70 Mainline Supp Geo Rpt - Finalize ■ P3.01.30-1060 I70 Mainline Supp Geo Rpt - Draft Pavemen ■ P3.01.30-1070 I70 Mainline Supp Geo Rpt - CJV Document ■ P3.01.30-1080 I70 Mainline Supp Geo Rpt - Submit to CDO ■ P3.01.30-1090 I70 Mainline Supp Geo Rpt - CDOT Review ■ P3.01.30-1100 I70 Mainline Supp Geo Rpt - Comment Incor ■ P3.01.30-1110 I70 Mainline Supp Geo Rpt - Geotech Invest ■ P3.01.30-1120 I70 Mainline Supp Geo Rpt - Geotech Invest ■ P3.02.30-1010 I70 Mainline Supp Geo Rpt - Geotech Invest ■ P3.02.30-1000 A345 CDOT Roadways - Supplemental Geotech Invest ■ P3.02.30-1010 Prepare Draft Supplemental Geotech Invest ■ P3.02.30-1020 A345 CDOT Roadways Supp Geo Rpt - Dra Submittal ■ P3.02.30-1060 A345 CDOT Roadways Supp Geo Rpt - Dra Submittal ■ P3.02.30-1070 A345 CDOT Roadways Supp Geo Rpt - CD ■ P3.02.30-1080 A345 CDOT Roadways Supp Geo Rpt - CD ■ P3.02.30-1100 A345 CDOT Roadways Supp Geo Rpt - CD ■ P3.02.30-1110		53	53	27-Dec-17 27-Dec-17	12-Mar-18	149	A345 170 Mainline - Supplemental Geotech Invest Report
■ P3.01.30-1020 I70 Mainline Supp Geo Rpt - QC / CJV / Inte ■ P3.01.30-1050 I70 Mainline Supp Geo Rpt - Finalize ■ P3.01.30-1060 I70 Mainline Supp Geo Rpt - Draft Pavemen ■ P3.01.30-1070 I70 Mainline Supp Geo Rpt - CJV Document ■ P3.01.30-1080 I70 Mainline Supp Geo Rpt - Submit to CDO ■ P3.01.30-1090 I70 Mainline Supp Geo Rpt - CDOT Review ■ P3.01.30-1100 I70 Mainline Supp Geo Rpt - Comment Resc ■ P3.01.30-1110 I70 Mainline Supp Geo Rpt - Comment Resc ■ P3.01.30-1120 I70 Mainline Supp Geo Rpt - Geotech Invest ■ P3.01.30-1120 I70 Mainline Supp Geo Rpt - Geotech Invest ■ P3.02.30-1000 A345 CDOT Roadways - Supplemental Geotech Invest ■ P3.02.30-1000 A345 CDOT Roadways Supp Geo Rpt - QC ■ P3.02.30-1020 A345 CDOT Roadways Supp Geo Rpt - Final ■ P3.02.30-1050 A345 CDOT Roadways Supp Geo Rpt - CJV ■ P3.02.30-1060 A345 CDOT Roadways Supp Geo Rpt - CJV ■ P3.02.30-1070 A345 CDOT Roadways Supp Geo Rpt - CJV ■ P3.02.30-1090 A345 CDOT Roadways Supp Geo Rpt - CD ■ P3.02.30-1110 A345 CDOT Roadways Supp Geo Rpt - Cor ■ P3.02.30-1110 A345 CDOT Roadways	·	20	20	27-Dec-17	24-Jan-18	149	Prepare Draft Supplemental Geotech Invest Report -A345 170 Mainline
P3.01.30-1050 I70 Mainline Supp Geo Rpt - Finalize P3.01.30-1060 I70 Mainline Supp Geo Rpt - Draft Pavemen P3.01.30-1070 I70 Mainline Supp Geo Rpt - CJV Document P3.01.30-1080 I70 Mainline Supp Geo Rpt - Submit to CDO P3.01.30-1090 I70 Mainline Supp Geo Rpt - CDOT Review P3.01.30-1100 I70 Mainline Supp Geo Rpt - Comment Incor P3.01.30-1110 I70 Mainline Supp Geo Rpt - Geotech Invest Area 345, Supplemental Geotechnical Investigation Report - CDOT Roadw P3.02.30-1000 P3.02.30-1000 A345 CDOT Roadways - Supplemental Geotech Invest P3.02.30-1020 A345 CDOT Roadways Supp Geo Rpt - QC P3.02.30-1050 A345 CDOT Roadways Supp Geo Rpt - Dra Submittal P3.02.30-1060 A345 CDOT Roadways Supp Geo Rpt - Dra Submittal P3.02.30-1070 A345 CDOT Roadways Supp Geo Rpt - CU P3.02.30-1090 A345 CDOT Roadways Supp Geo Rpt - CU P3.02.30-1100 A345 CDOT Roadways Supp Geo Rpt - CO P3.02.30-1110 A345 CDOT Roadways Supp Geo Rpt - CO P3.02.30-1100 A345 CDOT Roadways Supp Geo Rpt - CO P3.02.30-1110 A345 CDOT Roadways Supp Geo Rpt - CO P3.02.30-1110 A345 CDOT Roadways Supp	oc. Toport 7.0 to 17 0 Maining			2, 200 17	2.541110	1.75	-, , , , , , , , , , , , , , , , , , ,
P3.01.30-1050 I70 Mainline Supp Geo Rpt - Finalize P3.01.30-1060 I70 Mainline Supp Geo Rpt - Draft Pavemen P3.01.30-1070 I70 Mainline Supp Geo Rpt - CJV Document P3.01.30-1080 I70 Mainline Supp Geo Rpt - Submit to CDO P3.01.30-1090 I70 Mainline Supp Geo Rpt - CDOT Review P3.01.30-1100 I70 Mainline Supp Geo Rpt - Comment Incor P3.01.30-1110 I70 Mainline Supp Geo Rpt - Geotech Invest Area 345, Supplemental Geotechnical Investigation Report - CDOT Roadw P3.02.30-1000 P3.02.30-1000 A345 CDOT Roadways - Supplemental Geotech Invest P3.02.30-1020 A345 CDOT Roadways Supp Geo Rpt - QC P3.02.30-1050 A345 CDOT Roadways Supp Geo Rpt - Dra Submittal P3.02.30-1060 A345 CDOT Roadways Supp Geo Rpt - Dra Submittal P3.02.30-1070 A345 CDOT Roadways Supp Geo Rpt - CU P3.02.30-1090 A345 CDOT Roadways Supp Geo Rpt - CU P3.02.30-1100 A345 CDOT Roadways Supp Geo Rpt - CO P3.02.30-1110 A345 CDOT Roadways Supp Geo Rpt - CO P3.02.30-1100 A345 CDOT Roadways Supp Geo Rpt - CO P3.02.30-1110 A345 CDOT Roadways Supp Geo Rpt - CO P3.02.30-1110 A345 CDOT Roadways Supp	/ Interdiscipline	5	5	25-Jan-18	31-Jan-18	149	I 170 Mainline Supp Geo Rpt - QC∜ CJV / Interdiscipline
 ■ P3.01.30-1070 □ P3.01.30-1080 □ P3.01.30-1090 □ P3.01.30-1090 □ P3.01.30-1100 □ P3.01.30-1100 □ P3.01.30-1100 □ P3.01.30-1110 □ P3.01.30-1110 □ P3.01.30-1110 □ P3.01.30-1120 □ P3.01.30-1120 □ P3.01.30-1120 □ P3.01.30-1120 □ P3.02.30-1000 □ P3.02.30-1000 □ P3.02.30-1000 □ P3.02.30-1010 □ P3.02.30-1020 □ P3.02.30-1020 □ P3.02.30-1050 □ P3.02.30-1060 □ P3.02.30-1060 □ P3.02.30-1060 □ P3.02.30-1060 □ P3.02.30-1070 □ P3.02.30-1070 □ P3.02.30-1080 □ P3.02.30-1090 □ P3.02.30-1100 □ P3.02.30-1100 □ P3.02.30-1100 □ P3.02.30-1100 □ P3.02.30-1100 □ P3.02.30-1100 □ P3.02.30-1110 □ P3.02.30-1110 □ P3.02.30-1120 □ P3.02.30-1120 □ P3.02.30-1120 □ P3.02.30-1120 □ P3.03.30-1000 □ P3.03.30-1000 □ P3.03.30-1000 □ P3.03.30-1000 □ P3.03.30-1000 □ P3.03.30-1020 □ P3.03.30-1020 □ P3.03.30-1020 □ P3.03.30-1050 □		3	3	01-Feb-18	05-Feb-18	149	I 170 Mainline Supp Geo Rpt - Finalize
P3.01.30-1080 I70 Mainline Supp Geo Rpt - Submit to CDO P3.01.30-1090 I70 Mainline Supp Geo Rpt - CDOT Review P3.01.30-1100 I70 Mainline Supp Geo Rpt - Comment Resc P3.01.30-1110 I70 Mainline Supp Geo Rpt - Comment Incor P3.01.30-1120 I70 Mainline Supp Geo Rpt - Geotech Invest Area 345, Supplemental Geotechnical Investigation Report - CDOT Roadway P3.02.30-1000 P3.02.30-1000 A345 CDOT Roadways - Supplemental Geotech Invest P3.02.30-1010 Prepare Draft Supplemental Geotech Invest P3.02.30-1020 A345 CDOT Roadways Supp Geo Rpt - Gradways Supp Geo Rpt - Final P3.02.30-1050 A345 CDOT Roadways Supp Geo Rpt - Drasubmittal P3.02.30-1060 A345 CDOT Roadways Supp Geo Rpt - Drasubmittal P3.02.30-1070 A345 CDOT Roadways Supp Geo Rpt - Submittal P3.02.30-1090 A345 CDOT Roadways Supp Geo Rpt - Cor (Optional) P3.02.30-1100 A345 CDOT Roadways Supp Geo Rpt - Cor (Optional) P3.02.30-1110 A345 CDOT Roadways Supp Geo Rpt - Cor (Optional) P3.02.30-1120 A345 CDOT Roadways Supp Geo Rpt - Cor (Optional) P3.03.30-1000 A345 CDOT Roadways Supp Geo Rpt - Cor (Optional) P3.03.30-1000 A345 CDOT Roadways Supp Geo Rpt -	ement Design Report Submittal	0	0		05-Feb-18	149	♦: 170 Mainline Supp Geo Rpt;- Draft; Pavement Design Report Submittal
P3.01.30-1080 I70 Mainline Supp Geo Rpt - Submit to CDO P3.01.30-1090 I70 Mainline Supp Geo Rpt - CDOT Review P3.01.30-1100 I70 Mainline Supp Geo Rpt - Comment Resc P3.01.30-1110 I70 Mainline Supp Geo Rpt - Comment Incor P3.01.30-1120 I70 Mainline Supp Geo Rpt - Geotech Invest Area 345, Supplemental Geotechnical Investigation Report - CDOT Roadway P3.02.30-1000 P3.02.30-1000 A345 CDOT Roadways - Supplemental Geotech Invest P3.02.30-1010 Prepare Draft Supplemental Geotech Invest P3.02.30-1020 A345 CDOT Roadways Supp Geo Rpt - Grant Submittal P3.02.30-1050 A345 CDOT Roadways Supp Geo Rpt - Drasubmittal P3.02.30-1060 A345 CDOT Roadways Supp Geo Rpt - Drasubmittal P3.02.30-1070 A345 CDOT Roadways Supp Geo Rpt - CD P3.02.30-1080 A345 CDOT Roadways Supp Geo Rpt - Submittal P3.02.30-1100 A345 CDOT Roadways Supp Geo Rpt - Cor (Optional) P3.02.30-1110 A345 CDOT Roadways Supp Geo Rpt - Cor (Optional) P3.02.30-1120 A345 CDOT Roadways Supp Geo Rpt - Geo Rpt - Cor (Optional) P3.03.30-1000 A345 CDOT Roadways Supp Geo Rpt - Geo Rpt - Cor (Optional) P3.03.30-1000 A345 Local Roadways Supp Geo Rpt - Geo R							
■ P3.01.30-1090 I70 Mainline Supp Geo Rpt - CDOT Review ■ P3.01.30-1100 I70 Mainline Supp Geo Rpt - Comment Resc ■ P3.01.30-1110 I70 Mainline Supp Geo Rpt - Comment Incor ■ P3.01.30-1120 I70 Mainline Supp Geo Rpt - Geotech Invest ■ P3.01.30-1120 I70 Mainline Supp Geo Rpt - Geotech Invest ■ P3.02.30-1000 A345 CDOT Roadways - Supplemental Geo ■ P3.02.30-1010 Prepare Draft Supplemental Geotech Invest ■ P3.02.30-1020 A345 CDOT Roadways Supp Geo Rpt - QC ■ P3.02.30-1050 A345 CDOT Roadways Supp Geo Rpt - Final ■ P3.02.30-1060 A345 CDOT Roadways Supp Geo Rpt - Dra Submittal ■ P3.02.30-1070 A345 CDOT Roadways Supp Geo Rpt - CJV ■ P3.02.30-1080 A345 CDOT Roadways Supp Geo Rpt - Submittal ■ P3.02.30-1090 A345 CDOT Roadways Supp Geo Rpt - Cor (Optional) ■ P3.02.30-1110 A345 CDOT Roadways Supp Geo Rpt - Cor (Optional) ■ P3.02.30-1120 A345 CDOT Roadways Supp Geo Rpt - Cor (Patronal Patronal Pat	<u> </u>	5	5	06-Feb-18	12-Feb-18	149	II 170 Mainline Supp Geo Rpt - CJV Document Processing
■ P3.01.30-1100 I70 Mainline Supp Geo Rpt - Comment Resc ■ P3.01.30-1110 I70 Mainline Supp Geo Rpt - Comment Incor ■ P3.01.30-1120 I70 Mainline Supp Geo Rpt - Geotech Invest ■ P3.02.30-1000 A345 CDOT Roadways - Supplemental Geo ■ P3.02.30-1010 Prepare Draft Supplemental Geotech Invest ■ P3.02.30-1020 A345 CDOT Roadways Supp Geo Rpt - QC ■ P3.02.30-1050 A345 CDOT Roadways Supp Geo Rpt - Final ■ P3.02.30-1060 A345 CDOT Roadways Supp Geo Rpt - Dra Submittal ■ P3.02.30-1070 A345 CDOT Roadways Supp Geo Rpt - CJV ■ P3.02.30-1080 A345 CDOT Roadways Supp Geo Rpt - CJV ■ P3.02.30-1090 A345 CDOT Roadways Supp Geo Rpt - CDV ■ P3.02.30-1100 A345 CDOT Roadways Supp Geo Rpt - COV ■ P3.02.30-1110 A345 CDOT Roadways Supp Geo Rpt - COV ■ P3.02.30-1120 A345 CDOT Roadways Supp Geo Rpt - CoV ■ P3.03.30-1010 A345 CDOT Roadways Supp Geo Rpt - CoV ■ P3.03.30-1020 A345 CDOT Roadways Supp Geo Rpt - CoV ■ P3.03.30-1020 A345 CDOT Roadways Supp Geo Rpt - CoV ■ P3.03.30-1020 A345 CDOT Roadways Supp Geo Rpt - CoV ■ P3.03.30-1020 A345 Local Roadways Supp Geo Rpt - C		0	0	10 5 1 10	12-Feb-18	149	♦ 170 Mainline Supp Geo Rpt - Submit to CDCT
P3.01.30-1110		15	15	13-Feb-18	05-Mar-18	149	170 Mairlline Supp Ged Rpt CDOT Review
P3.01.30-1120 I70 Mainline Supp Geo Rpt - Geotech Invest Area 345, Supplemental Geotechnical Investigation Report - CDOT Roadw P3.02.30-1000 P3.02.30-1010 Prepare Draft Supplemental Geotech Invest P3.02.30-1020 A345 CDOT Roadways Supp Geo Rpt - QC P3.02.30-1050 A345 CDOT Roadways Supp Geo Rpt - Final P3.02.30-1060 A345 CDOT Roadways Supp Geo Rpt - Dra Submittal P3.02.30-1070 A345 CDOT Roadways Supp Geo Rpt - CJV P3.02.30-1080 A345 CDOT Roadways Supp Geo Rpt - Sub P3.02.30-1090 A345 CDOT Roadways Supp Geo Rpt - CDV P3.02.30-1100 A345 CDOT Roadways Supp Geo Rpt - CDV P3.02.30-1110 A345 CDOT Roadways Supp Geo Rpt - COV (Optional) P3.02.30-1110 A345 CDOT Roadways Supp Geo Rpt - Cov (Optional) P3.02.30-1120 A345 CDOT Roadways Supp Geo Rpt - Geo A345 CDOT Roadways Supp Geo Rpt - Final	Resolution Meeting (Optional)	1	1	05-Mar-18	05-Mar-18	149	1 170 Mainline Supp Geo Rpt - Comment Resolution Meeting (Optional)
P3.01.30-1120 I70 Mainline Supp Geo Rpt - Geotech Invest Area 345, Supplemental Geotechnical Investigation Report - CDOT Roadw P3.02.30-1000 P3.02.30-1010 Prepare Draft Supplemental Geotech Invest P3.02.30-1020 A345 CDOT Roadways Supp Geo Rpt - QC P3.02.30-1050 A345 CDOT Roadways Supp Geo Rpt - Final P3.02.30-1060 A345 CDOT Roadways Supp Geo Rpt - Dra Submittal P3.02.30-1070 A345 CDOT Roadways Supp Geo Rpt - CJV P3.02.30-1080 A345 CDOT Roadways Supp Geo Rpt - Sub P3.02.30-1090 A345 CDOT Roadways Supp Geo Rpt - CDV P3.02.30-1100 A345 CDOT Roadways Supp Geo Rpt - CDV P3.02.30-1110 A345 CDOT Roadways Supp Geo Rpt - CDV A345 CDOT Roadways Supp Geo Rpt - CDV A345 CDOT Roadways Supp Geo Rpt - CDV A345 CDOT Roadways Supp Geo Rpt - Cov (Optional) P3.02.30-1110 A345 CDOT Roadways Supp Geo Rpt - Geo A345 CDOT Roadways Supp Geo Rpt - Final	Incorporation / Dispostion	5	5	06-Mar-18	12-Mar-18	149	I 170 Mainline Supp Geo Rpt - Comment Incorporation / Dispostion
Area 345, Supplemental Geotechnical Investigation Report - CDOT Roadw P3.02.30-1000 P3.02.30-1010 P3.02.30-1010 P7.02.30-1010 P7.02.30-1020 A345 CDOT Roadways Supp Geo Rpt - QC P3.02.30-1050 A345 CDOT Roadways Supp Geo Rpt - Final P3.02.30-1060 A345 CDOT Roadways Supp Geo Rpt - Dra Submittal P3.02.30-1070 A345 CDOT Roadways Supp Geo Rpt - CJV P3.02.30-1070 A345 CDOT Roadways Supp Geo Rpt - CJV P3.02.30-1080 A345 CDOT Roadways Supp Geo Rpt - Sub P3.02.30-1090 A345 CDOT Roadways Supp Geo Rpt - CDV P3.02.30-1100 A345 CDOT Roadways Supp Geo Rpt - CDV COptional) P3.02.30-1110 A345 CDOT Roadways Supp Geo Rpt - Cor COptional) P3.02.30-1120 A345 CDOT Roadways Supp Geo Rpt - Geo A345 CDOT Roadways Supp Geo Rpt - Geo A345 CDOT Roadways Supp Geo Rpt - Geo A345 CDOT Roadways Supp Geo Rpt - Geo A345 CDOT Roadways Supp Geo Rpt - Geo A345 CDOT Roadways Supp Geo Rpt - Geo A345 CDOT Roadways Supp Geo Rpt - Geo A345 CDOT Roadways Supp Geo Rpt - Geo A345 CDOT Roadways Supp Geo Rpt - Geo A345 CDOT Roadways Supp Geo Rpt - Geo A345 Local Agency Roadways - Supplemental P3.03.30-1000 A345 Local Roadways Supp Geo Rpt - QC / P3.03.30-1050 A345 Local Roadways Supp Geo Rpt - Final	. moorporation / Bispostion			oo war to	12 Wai 10	143	
P3.02.30-1000 P3.02.30-1010 P3.02.30-1010 Prepare Draft Supplemental Geotech Invest P3.02.30-1020 A345 CDOT Roadways Supp Geo Rpt - QC P3.02.30-1050 A345 CDOT Roadways Supp Geo Rpt - Propare Draft Supplemental Geotech Invest P3.02.30-1050 A345 CDOT Roadways Supp Geo Rpt - Draft Submittal P3.02.30-1060 A345 CDOT Roadways Supp Geo Rpt - Draft Submittal P3.02.30-1070 A345 CDOT Roadways Supp Geo Rpt - CJV P3.02.30-1080 A345 CDOT Roadways Supp Geo Rpt - Submittal P3.02.30-1090 A345 CDOT Roadways Supp Geo Rpt - CDV P3.02.30-1100 A345 CDOT Roadways Supp Geo Rpt - COV (Optional) P3.02.30-1110 A345 CDOT Roadways Supp Geo Rpt - Cov (Optional) P3.02.30-1110 A345 CDOT Roadways Supp Geo Rpt - Cov (Optional) P3.03.30-1100 A345 CDOT Roadways Supp Geo Rpt - Geotech P3.03.30-1000 A345 CDOT Roadways Supp Geo Rpt - Geotech P3.03.30-1000 A345 Local Agency Roadways - Supplemental P3.03.30-1010 Prepare Draft Supplemental Geotech Invest P3.03.30-1020 A345 Local Roadways Supp Geo Rpt - QC / P3.03.30-1050 A345 Local Roadways Supp Geo Rpt - Final	nvest Report Acceptance	0	0		12-Mar-18	149	♦ 170 Mainline Supp Geo Ript - Geotech Invest Report Acceptance
P3.02.30-1000 P3.02.30-1010 P3.02.30-1010 Prepare Draft Supplemental Geotech Invest P3.02.30-1020 A345 CDOT Roadways Supp Geo Rpt - QC P3.02.30-1050 A345 CDOT Roadways Supp Geo Rpt - Propare Draft Supplemental Geotech Invest P3.02.30-1060 A345 CDOT Roadways Supp Geo Rpt - Draft Submittal P3.02.30-1070 A345 CDOT Roadways Supp Geo Rpt - CJV P3.02.30-1080 A345 CDOT Roadways Supp Geo Rpt - Submittal P3.02.30-1090 A345 CDOT Roadways Supp Geo Rpt - CDV P3.02.30-1100 A345 CDOT Roadways Supp Geo Rpt - COV (Optional) P3.02.30-1110 A345 CDOT Roadways Supp Geo Rpt - Cov (Optional) A345 CDOT Roadways Supp Geo Rpt - Cov (Optional) P3.02.30-1120 A345 CDOT Roadways Supp Geo Rpt - Cov (Optional) P3.02.30-1100 A345 CDOT Roadways Supp Geo Rpt - Geo A345 CDOT Roadways Supp Geo Rpt - Geo A345 CDOT Roadways Supp Geo Rpt - Geo A345 CDOT Roadways Supp Geo Rpt - Geo A345 CDOT Roadways Supp Geo Rpt - Geo A345 CDOT Roadways Supp Geo Rpt - Geo A345 CDOT Roadways Supp Geo Rpt - Geo A345 CDOT Roadways Supp Geo Rpt - Geo A345 CDOT Roadways Supp Geo Rpt - Geo A345 Local Agency Roadways - Supplemental A345 Local Agency Roadways - Supplemental A345 Local Roadways Supp Geo Rpt - Geo A345 Local Roadways Supp Geo Rpt - Final							
P3.02.30-1010 Prepare Draft Supplemental Geotech Invest P3.02.30-1020 A345 CDOT Roadways Supp Geo Rpt - QC P3.02.30-1050 A345 CDOT Roadways Supp Geo Rpt - Final P3.02.30-1060 A345 CDOT Roadways Supp Geo Rpt - Drasubmittal P3.02.30-1070 A345 CDOT Roadways Supp Geo Rpt - CJV P3.02.30-1080 A345 CDOT Roadways Supp Geo Rpt - Submittal P3.02.30-1080 A345 CDOT Roadways Supp Geo Rpt - CDV P3.02.30-1090 A345 CDOT Roadways Supp Geo Rpt - CDV P3.02.30-1100 A345 CDOT Roadways Supp Geo Rpt - COV (Optional) P3.02.30-1110 A345 CDOT Roadways Supp Geo Rpt - Cov (Optional) P3.02.30-1120 A345 CDOT Roadways Supp Geo Rpt - Geo A345 CDOT Roadways Supp Geo Rpt - Cov (Optional) P3.03.30-1000 A345 CDOT Roadways Supp Geo Rpt - Geo A345 CDOT Roadways Supp Geo Rpt - Geo A345 CDOT Roadways Supp Geo Rpt - Geo A345 Local Agency Roadways - Supplemental P3.03.30-1010 Prepare Draft Supplemental Geotech Invest P3.03.30-1020 A345 Local Roadways Supp Geo Rpt - Geo P3.03.30-1050 A345 Local Roadways Supp Geo Rpt - Final		53	53	27-Dec-17	12-Mar-18	149	
■ P3.02.30-1020 A345 CDOT Roadways Supp Geo Rpt - QC ■ P3.02.30-1050 A345 CDOT Roadways Supp Geo Rpt - Final ■ P3.02.30-1060 A345 CDOT Roadways Supp Geo Rpt - Dra Submittal ■ P3.02.30-1070 A345 CDOT Roadways Supp Geo Rpt - CJV ■ P3.02.30-1080 A345 CDOT Roadways Supp Geo Rpt - Submittal ■ P3.02.30-1090 A345 CDOT Roadways Supp Geo Rpt - CDV ■ P3.02.30-1100 A345 CDOT Roadways Supp Geo Rpt - COV (Optional) ■ P3.02.30-1110 A345 CDOT Roadways Supp Geo Rpt - COV (Optional) ■ P3.02.30-1120 A345 CDOT Roadways Supp Geo Rpt - Final Rpt - Geo Rpt - Final Rpt - Geo Rpt - Final Rpt - Geo Rpt - Final Rpt - Geo Rpt - Geo Rpt - Final Rpt - Geo Rpt - Final Rpt - Geo		53	53	27-Dec-17	12-Mar-18	149	A345 CDOT Roadways - Supplemental Geotech Invest Report
■ P3.02.30-1050 A345 CDOT Roadways Supp Geo Rpt - Final ■ P3.02.30-1060 A345 CDOT Roadways Supp Geo Rpt - Dra Submittal ■ P3.02.30-1070 A345 CDOT Roadways Supp Geo Rpt - CJV ■ P3.02.30-1080 A345 CDOT Roadways Supp Geo Rpt - Submittal ■ P3.02.30-1090 A345 CDOT Roadways Supp Geo Rpt - CDO Roadways Supp Geo Rpt - COO (Optional) ■ P3.02.30-1100 A345 CDOT Roadways Supp Geo Rpt - COO (Optional) ■ P3.02.30-1110 A345 CDOT Roadways Supp Geo Rpt - COO Roadways Supp Geo Rpt - COO (Optional) ■ P3.02.30-1120 A345 CDOT Roadways Supp Geo Rpt - Final Rpt - Geo Rpt - Geo Rpt - Final Rpt - Geo Rpt	nvest Report -A345 CDOT Roadways	20	20	27-Dec-17	24-Jan-18	149	☐: Prepare Draft;Supplemental Geotech Invest Report -A345 CDOT Roadways
P3.02.30-1050 A345 CDOT Roadways Supp Geo Rpt - Final P3.02.30-1060 A345 CDOT Roadways Supp Geo Rpt - Dra Submittal P3.02.30-1070 A345 CDOT Roadways Supp Geo Rpt - CJV P3.02.30-1080 A345 CDOT Roadways Supp Geo Rpt - Submittal P3.02.30-1090 A345 CDOT Roadways Supp Geo Rpt - CDV P3.02.30-1100 A345 CDOT Roadways Supp Geo Rpt - COV (Optional) P3.02.30-1110 A345 CDOT Roadways Supp Geo Rpt - Cov (Optional) P3.02.30-1110 A345 CDOT Roadways Supp Geo Rpt - Cov (Optional) A345 CDOT Roadways Supp Geo Rpt - Cov (Optional) P3.02.30-1120 A345 CDOT Roadways Supp Geo Rpt - Geo A345 CDOT Roadways Supp Geo Rpt - Geo P3.03.30-1120 A345 CDOT Roadways Supp Geo Rpt - Geo P3.03.30-1000 A345 Local Roadways Supp Geo Rpt - Geo P3.03.30-1010 Prepare Draft Supplemental Geotech Invest P3.03.30-1020 A345 Local Roadways Supp Geo Rpt - QC / P3.03.30-1050 A345 Local Roadways Supp Geo Rpt - Final	- OC / C IV / Interdiscipline	5	5	25-Jan-18	31-Jan-18	149	I A345 CDOT Roadways Supp Geo; Rpt - QC / CJV:/ Interdiscipline;
P3.02.30-1060 A345 CDOT Roadways Supp Geo Rpt - Dra Submittal P3.02.30-1070 A345 CDOT Roadways Supp Geo Rpt - CJV P3.02.30-1080 A345 CDOT Roadways Supp Geo Rpt - Submittal P3.02.30-1090 A345 CDOT Roadways Supp Geo Rpt - CDV P3.02.30-1100 A345 CDOT Roadways Supp Geo Rpt - COV (Optional) P3.02.30-1110 A345 CDOT Roadways Supp Geo Rpt - Cov (Optional) A345 CDOT Roadways Supp Geo Rpt - Cov (Optional) P3.02.30-1110 A345 CDOT Roadways Supp Geo Rpt - Cov A345 CDOT Roadways Supp Geo Rpt - Geo A345 CDOT Roadways Supp Geo Rpt - Geo A345 CDOT Roadways Supp Geo Rpt - Geo P3.03.30-1120 A345 Local Agency Roadways - Supplemental P3.03.30-1010 Prepare Draft Supplemental Geotech Invest P3.03.30-1020 A345 Local Roadways Supp Geo Rpt - QC / A345 Local Roadways Supp Geo Rpt - Final	- QO / OUV / Interdiscipline	3		25-0411-10	31-0an-10	143	1 AONO COOT (COUNTRY) SUPPLICATION (CO.) (DE 1 CO.) (DE 1 CO.) (DE 1 CO.)
P3.02.30-1070	- Finalize	3	3	01-Feb-18	05-Feb-18	149	J A345 CDOT Roadways Supp Geo Rpt - Finalize
■ P3.02.30-1070 A345 CDOT Roadways Supp Geo Rpt - CJN ■ P3.02.30-1080 A345 CDOT Roadways Supp Geo Rpt - Subt ■ P3.02.30-1090 A345 CDOT Roadways Supp Geo Rpt - CDN ■ P3.02.30-1100 A345 CDOT Roadways Supp Geo Rpt - Corn (Optional) ■ P3.02.30-1110 A345 CDOT Roadways Supp Geo Rpt - Corn (Optional) ■ P3.02.30-1120 A345 CDOT Roadways Supp Geo Rpt - Final Rpt - Geo Rpt - Final Rpt - Geo Rpt - Final Rpt - Geo Rpt - Final Rpt - Geo Rpt - Final Rpt - Geo Rpt - Final Rpt - Geo Rpt - Final Rpt - Geo Rpt - Final Rpt - Geo Rpt - Final Rpt - Geo Rpt - Final Rpt - Geo Rpt - Final Rpt - Geo Rpt - Final Rpt - Geo Rpt - Final Rpt - Geo Rpt - Geo Rpt - Final Rpt - Geo Rpt - Final Rpt - Geo Rpt -	- Draft Pavement Design Report	0	0		05-Feb-18	149	
■ P3.02.30-1080 A345 CDOT Roadways Supp Geo Rpt - Sub ■ P3.02.30-1090 A345 CDOT Roadways Supp Geo Rpt - CD ■ P3.02.30-1100 A345 CDOT Roadways Supp Geo Rpt - Cor (Optional) ■ P3.02.30-1110 A345 CDOT Roadways Supp Geo Rpt - Cor (Optional) ■ P3.02.30-1120 A345 CDOT Roadways Supp Geo Rpt - Final Rpt - Geo Rpt - Geo Rpt - Final Rpt - Geo							
P3.02.30-1090 A345 CDOT Roadways Supp Geo Rpt - CD A345 CDOT Roadways Supp Geo Rpt - Cor (Optional) P3.02.30-1110 A345 CDOT Roadways Supp Geo Rpt - Cor (Optional) A345 CDOT Roadways Supp Geo Rpt - Cor A345 CDOT Roadways Supp Geo Rpt - Geo A345 CDOT Roadways Supp Geo Rpt - Geo A345 CDOT Roadways Supp Geo Rpt - Geo A345 CDOT Roadways Supp Geo Rpt - Geo A345 Local Agency Roadways - Supplementa A345 Local Agency Roadways - Supplementa A345 Local Roadways Supp Geo Rpt - QC / A345 Local Roadways Supp Geo Rpt - Final	- CJV Document Processing	5	5	06-Feb-18	12-Feb-18	149	II A345 CDOT Roadways Supp Geo Rpt - CUV Document Processing
P3.02.30-1090 A345 CDOT Roadways Supp Geo Rpt - CD A345 CDOT Roadways Supp Geo Rpt - Cor (Optional) P3.02.30-1110 A345 CDOT Roadways Supp Geo Rpt - Cor (Optional) A345 CDOT Roadways Supp Geo Rpt - Cor A345 CDOT Roadways Supp Geo Rpt - Geo A345 CDOT Roadways Supp Geo Rpt - Geo A345 CDOT Roadways Supp Geo Rpt - Geo A345 CDOT Roadways Supp Geo Rpt - Geo A345 Local Agency Roadways - Supplementa A345 Local Agency Roadways - Supplementa A345 Local Roadways Supp Geo Rpt - QC / A345 Local Roadways Supp Geo Rpt - Final	Culturality CDCT				10 5-5-10	140	A 245 ODOT Doods and Cup Cop Day Cubating ODOT
P3.02.30-1100 A345 CDOT Roadways Supp Geo Rpt - Cor (Optional) P3.02.30-1110 A345 CDOT Roadways Supp Geo Rpt - Cor (Optional) P3.02.30-1120 A345 CDOT Roadways Supp Geo Rpt - Geo A345 CDOT Roadways Supp Geo Rpt - Geo A345 CDOT Roadways Supp Geo Rpt - Geo A345 Local Agency Roadways - Supplemental P3.03.30-1000 A345 Local Agency Roadways - Supplemental P3.03.30-1020 A345 Local Roadways Supp Geo Rpt - QC / A345 Local Roadways Supp Geo Rpt - Final		15	15	13-Feb-18	12-Feb-18	149 149	A345 CDOT Roadways Supp Geo Rpt - Submitto CDOT A345 CDOT Roadways Supp Geo Rpt - CDOT Roadway A345 CDOT Roadways Supp Geo Rpt - CDOT Roadway
(Optional) P3.02.30-1110 A345 CDOT Roadways Supp Geo Rpt - Cor P3.02.30-1120 A345 CDOT Roadways Supp Geo Rpt - Geo A345 CDOT Roadways Supp Geo Rpt - Geo A345 CDOT Roadways Supp Geo Rpt - Geo A345 Local Agency Roadways - Supplemental P3.03.30-1000 P3.03.30-1010 Prepare Draft Supplemental Geotech Invest P3.03.30-1020 A345 Local Roadways Supp Geo Rpt - QC / A345 Local Roadways Supp Geo Rpt - Final		10	10	13-Feb-18 05-Mar-18	05-Mar-18 05-Mar-18	149	A345 CDOT Réadways:Supp Géo:Rpt - CDOT Réview 1 A345 CDOT Réadways:Supp Géo:Rpt - Comment Resolution Meéting (Optional)
P3.02.30-1110 A345 CDOT Roadways Supp Geo Rpt - Cor P3.02.30-1120 A345 CDOT Roadways Supp Geo Rpt - Geo A345 CDOT Roadways Supp Geo Rpt - Geo A345 CDOT Roadways Supp Geo Rpt - Geo A345 Local Agency Roadways - Supplementa P3.03.30-1000 P3.03.30-1010 Prepare Draft Supplemental Geotech Invest P3.03.30-1020 A345 Local Roadways Supp Geo Rpt - QC / A345 Local Roadways Supp Geo Rpt - Final	Somment resolution weeting	'	'	00°1V1a1-10	00-iviai - 10	143	το τραγικός συν τη τιφανικός συρμό φου την το φιπινίστι ποσφιφινή πισσείνης (Φριφική)
P3.02.30-1120 A345 CDOT Roadways Supp Geo Rpt - Geo A345 CDOT Roadways Supp Geo Rpt - Geo A345 Local Agency Roadways - Supplemental P3.03.30-1000 P3.03.30-1010 Prepare Draft Supplemental Geotech Invest P3.03.30-1020 A345 Local Roadways Supp Geo Rpt - QC / A345 Local Roadways Supp Geo Rpt - Final	- Comment Incorporation / Dispostion	5	5	06-Mar-18	12-Mar-18	149	I A345 CDOT Roadways Supp Geo Rpt - Comment Incorporation / Disposition
Area 345, Supplemental Geotechnical Investigation Report - Local Agency P3.03.30-1000 A345 Local Agency Roadways - Supplemental P3.03.30-1010 Prepare Draft Supplemental Geotech Invest P3.03.30-1020 A345 Local Roadways Supp Geo Rpt - QC / A345 Local Roadways Supp Geo Rpt - Final	<u> </u>						
P3.03.30-1000 A345 Local Agency Roadways - Supplemental P3.03.30-1010 Prepare Draft Supplemental Geotech Invest P3.03.30-1020 A345 Local Roadways Supp Geo Rpt - QC / P3.03.30-1050 A345 Local Roadways Supp Geo Rpt - Final	- Geotech Invest Report Acceptance	0	0		12-Mar-18	149	♦ A345 CDOT Roadways Supp Geo Rpt - Geotech Invest Report Acceptance
 P3.03.30-1000 A345 Local Agency Roadways - Supplemental P3.03.30-1010 Prepare Draft Supplemental Geotech Invest P3.03.30-1020 A345 Local Roadways Supp Geo Rpt - QC / P3.03.30-1050 A345 Local Roadways Supp Geo Rpt - Final 							
P3.03.30-1010 Prepare Draft Supplemental Geotech Invest P3.03.30-1020 A345 Local Roadways Supp Geo Rpt - QC / P3.03.30-1050 A345 Local Roadways Supp Geo Rpt - Final		53	53	27-Dec-17	12-Mar-18	84	
P3.03.30-1020 A345 Local Roadways Supp Geo Rpt - QC / P3.03.30-1050 A345 Local Roadways Supp Geo Rpt - Final	mental Geotech Invest Report	53	53	27-Dec-17	12-Mar-18	84	A345 Local Agency Roadways - Supplemental Geotech Invest Report
P3.03.30-1020 A345 Local Roadways Supp Geo Rpt - QC / P3.03.30-1050 A345 Local Roadways Supp Geo Rpt - Final	nvest Report -Local Roadways	20	20	27-Dec-17	24-Jan-18	84	☐: Prepare Draft;Supplemental Geotech Invest Report -Local Roadways
P3.03.30-1050 A345 Local Roadways Supp Geo Rpt - Final	invost rieport -Local rioauways	20	20	21-060-17	27-0all-10	04	= 1 debate start and high included and invest trebut 2-bdat 11/04/14/4/3
P3.03.30-1050 A345 Local Roadways Supp Geo Rpt - Final	QC / CJV / Interdiscipline	5	5	25-Jan-18	31-Jan-18	84	I A345 Local Roadways Supp Geo Rpt - QC / CJV / Interdiscipline:
P3.03.30-1060 A345 Local Roadways Supp Geo Rpt - Draft	Finalize	3	3	01-Feb-18	05-Feb-18	84	I : A345 Local Roadways Supp Geo Rpt - Finalize
	Draft Pavement Design Report Submittal	0	0		05-Feb-18	84	♦: A345 Local Roadways Supp Geo Rpt - Draft Pavement Design Report Submittal

Activity ID

Milestone

Page 206 of 399 TASK filter: All Activities



						Float 20	17
P3.03.30-1070	A345 Local Roadways Supp Geo Rpt - CJV Document Processing	5	5	06-Feb-18	12-Feb-18	84	II: A345 Local Roadways Supp Geo Rpt; - CJV Document Processing
■ P3.03.30-1080	A345 Local Roadways Supp Geo Rpt - Submit to CDOT	0	0		12-Feb-18	84	♦ A345 Local Roadways Supp Geo Rpt; - Submit to CDOT
P3.03.30-1090	A345 Local Roadways Supp Geo Rpt - CDOT Review	15	15	13-Feb-18	05-Mar-18	84	☐ A345 Local Roadways Supp Geo Rpt - CDOT Review
P3.03.30-1100	A345 Local Roadways Supp Geo Rpt - Comment Resolution Meeting (Optional)	1	1	05-Mar-18	05-Mar-18	84	l A345 Local Roadways Supp Géo Rpt - Comment Resolution Meeting (Optional)
P3.03.30-1110	A345 Local Roadways Supp Geo Rpt - Comment Incorporation / Dispostion	5	5	06-Mar-18	12-Mar-18	84	II A345 Local:Roadways Supp Geo Rpt - Comment Incorporation / Dispostion
■ P3.03.30-1120	A345 Local Roadways Supp Geo Rpt - Geotech Invest Report Acceptance	0	0		12-Mar-18	84	◆ A345 Local Roadways Supp Geo Rpt - Geotech Invest Report Acceptance
		-					
Area 345, PCCP Jointing Pl		101	101	03-Nov-17	29-Mar-18	164	
P3.70.20-1000	Draft A345 I70 Mainline PCCP Jointing Plan	20	20	03-Nov-17	04-Dec-17	164	☐ Draft A345 170 Mainline PCC P Jointing Plan
P3.70.20-1010	A345 Mainline PCCP Jointing Plan - QC / CJV / Interdiscipline	5	5	05-Dec-17	11-Dec-17	164	I A345 Mainline PCCP Jointing Plan-QC /CJV / Interdiscipline
P3.70.20-1040	A345 Mainline PCCP Jointing Plan - Finalize	3	3	12-Dec-17	14-Dec-17	164	I A345 Mainline PCCP Jointing Plan - Finalize
P3.70.20-1050	A345 Mainline PCCP Jointing Plan - Draft A345 Mainline PCCP Jointing Plan Submittal	0	0		14-Dec-17	164	♦ A345 Mainline PCCP Jointing Plan -: Draft A345 Mainline PCCP Jointing: Plan: Submittal
P3.70.20-1060	A345 Mainline PCCP Jointing Plan - CJV Document Processing	5	5	15-Dec-17	21-Dec-17	164	II: A345 Mainline: PCCP Jointing Plan - CJV Document Processing
P 3.70.20-1070	A345 Mainline PCCP Jointing Plan - Submit Draft A345 Mainline PCCP Jointing Plan to CDOT	0	0		21-Dec-17	164	→ A345 Mainlirle: PCCP Jointing Plan - Submit Draft A345 Mainlirle: PCCP Jointing Plan to CDOT
P3.70.20-1080	A345 Mainline PCCP Jointing Plan - CDOT Review	15	15	22-Dec-17	15-Jan-18	164	☐ A345 Mainline PCCP Jointing Plan - CDOT Réview
P3.70.20-1090	A345 Mainline PCCP Jointing Plan - Comment Resolution Meeting (Optional)	1	1	15-Jan-18	15-Jan-18	164	II. A345 Mainfine PCCP Jóinting Plạn - Comment Resolution Meeting (Optional)
P3.70.30-1000	A345 Mainline PCCP Jointing Plan - Incorporate Comments / Revise Draft	5	5	16-Jan-18	22-Jan-18	164	II. A345 Mainline PCCP Jointing Plan - Incorporate Comments / Revise Draft
P3.70.30-1010	A345 Mainline PCCP Jointing Plan - QC / CJV / Interdiscipline	5	5	23-Jan-18	29-Jan-18	164	1 A345 Mainline PGCP Jointing Plan - QC:/ CJV / Interdiscipline
	A345 Mainline PCCP Jointing Plan - QC7 C3V7 Interdiscipline A345 Mainline PCCP Jointing Plan - Finalize	3	-		01-Feb-18	164	A345 Mainline PCCP Jointing Plan - Finalize
P3.70.30-1040 P3.70.30-1050	A345 Mainline PCCP Jointing Plan - Draft Final A345 Mainline PCCP Jointing	0	0	30-Jan-18	01-Feb-18	164	A345 Mainline PCCP Jointing Plan - Draft Final A345 Mainline PCCP Jointing Plan Submittal
■ P3.70.30-1060	Plan Submittal A345 Mainline PCCP Jointing Plan - CJV Document Processing	5	5	02-Feb-18	08-Feb-18	164	1 A345 Mainline PCCP Jointing Plan - CJV Document Processing
P3.70.30-1070	A345 Mainline PCCP Jointing Plan - Submit Draft Final to CDOT	0	0		08-Feb-18	164	★ A345 Mainline PCCP Jointing Plan - Submit Draft Final to CDOT:
P3.70.30-1080	A345 Mainline PCCP Jointing Plan - CDOT Review	15	15	09-Feb-18	01-Mar-18	164	□ A345 Mainline PCCP Jointing Plan - CDOT Review
P3.70.30-1090	A345 Mainline PCCP Jointing Plan - Comment Resolution Meeting (Optional)	1	1	01-Mar-18	01-Mar-18	164	l A345 Mainline PGCP Jointing Plan - Comment Resolution Meeting (Optional)
P3.70.30-1100	A345 Mainline PCCP Jointing Plan - Incorporate Comments / Revise Final	5	5	02-Mar-18	08-Mar-18	164	I A345 Mainline PCCP Jointing Plan - Incorporate Comments / Revise Final
■ P3.70.30-1110	A345 Mainline PCCP Jointing Plan - Final Plan Submittal	0	0		08-Mar-18	164	♦ A345 Mainline PCCP Jointing Plan - Final Plan Submittal
P3.70.30-1120	A345 Mainline PCCP Jointing Plan - CJV Document Processing	5	5	09-Mar-18	15-Mar-18	164	I A345 Mainline PCCP Jointing Plan - CJV Document Processing
P3.70.30-1130	A345 Mainline PCCP Jointing Plan - Submit Final Plan to CDOT	0	0		15-Mar-18	164	◆ A345 Mainline PCCP Jointing Plan - Submit Final Plan to CDOT
P3.70.30-1140	A345 Mainline PCCP Jointing Plan - CDOT Approval	10	10	16-Mar-18	29-Mar-18	164	A345 Mairline PCCP, Jointing Plan - CDOT Approval
P3.70.30-1150	A345 Mainline PCCP Jointing Plan - Approval	0	0		29-Mar-18	164	♦ A345 Mairlline PCCP Jointing Plan - Approval
	lan, CDOT and Local Agency Roadways	101	101	03-Nov-17	29-Mar-18	186	
P3.71.20-1000	Draft A345 I70 Mainline PCCP Jointing Plan	20	20	03-Nov-17	04-Dec-17	186	☐ Draft A345 170 Mainline PCCP Jointing Plan
P3.71.20-1010	A345 CDOT & Local PCCP Jointing Plan - QC / CJV / Interdiscipline	5	5	05-Dec-17	11-Dec-17	186	II A345 CDOT & Local PCCP Jointing Plan - QC / CJV / Interdiscipline
■ P3.71.20-1040	A345 CDOT & Local PCCP Jointing Plan - Finalize	3	3	12-Dec-17	14-Dec-17	186	I A345 CDOT & Local PCCP Jointing Plan - Finalize
P3.71.20-1050	A345 CDOT & Local PCCP Jointing Plan - Draft A345 CDOT & Local PCCP Jointing Plan Submittal	0	0		14-Dec-17	186	◆ A345 CDOT & Local PCCP Jointing Plan -: Draft A345 CDOT & Local PCCP Jointing Plan Submittal
P3.71.20-1060	A345 CDOT & Local PCCP Jointing Plan - CJV Document Processing	5	5	15-Dec-17	21-Dec-17	186	II: A345;CDOT & Local PCCP;Jointing Plan - CJV Document Processing
P3.71.20-1070	A345 CDOT & Local PCCP Jointing Plan - Submit Draft A345 CDOT & Local PCCP Jointing Plan to CDOT	0	0		21-Dec-17	186	→ A345;CDOT, & Local: PCCP;Jointing Plan - Submit Draft A345;CDOT, & Local: PCCP;Jointing Plan to:CDOT
P3.71.20-1080	A345 CDOT & Local PCCP Jointing Plan - CDOT Review	15	15	22-Dec-17	15-Jan-18	186	A345 CDOT: & Local PCCP Jointing Plan - CDOT Review
P3.71.20-1080	A345 CDOT & Local PCCP Jointing Plan - Comment Resolution Meeting	1	1	15-Jan-18	15-Jan-18	186	II A345 CDOT & Local PCCP Jointing Plan - Comment Resolution Meeting (Optional)
P 3.71.30-1000	(Optional) A345 CDOT & Local PCCP Jointing Plan - Incorporate Comments / Revise Draft	5	5	16-Jan-18	22-Jan-18	186	II: 'A345;CDOT' & Local : PCCP Jointing Plan - Incorporate Comments / Revise:Draft:
■ P3.71.30-1010	A345 CDOT & Local PCCP Jointing Plan - QC / CJV / Interdiscipline	5	5	23-Jan-18	29-Jan-18	186	■ A345 CDOT & Local PCCP Jointing Plah - QC//CJV / Interdiscipline
	·		0				
P3.71.30-1040	A345 CDOT & Local PCCP Jointing Plan - Finalize	3	3	30-Jan-18	01-Feb-18	186	I A345 CDOT & Local PCCP Jointing Plan - Finalize
P3.71.30-1050	A345 CDOT & Local PCCP Jointing Plan - Draft Final A345 CDOT & Local PCCP Jointing Plan Submittal	0	0		01-Feb-18	186	♦ АЗ45 СФОТ & Local РССР Jointing Plan - Draft Final АЗ45 СФОТ & Local РССР Jointing Plan Submittal
P3.71.30-1060	A345 CDOT & Local PCCP Jointing Plan - CJV Document Processing	5	5	02-Feb-18	08-Feb-18	186	1 A345 CDOT & Local PCCP Jointing Plan - CJV Document Processing

Remaining Level of Effort Remaining Work Actual Level of Effort Actual Work

Critical Remaining Work Milestone

CENTRAL 70

Page 207 of 399 TASK filter: All Activities





P3.71.30-1070 P3.71.30-1080 P3.71.30-1090	A345 CDOT & Local PCCP Jointing Plan - Submit Draft Final to CDOT	0	0		08-Feb-18	Float 20	2017 2018 2019 2020 2021 2022 2023 J
P3.71.30-1080 P3.71.30-1090		0	0		08-Feb-18	186	♦ A345 CDOT & Local PCCP Jointing Plan - Submit Draft Final to CDOT
P3.71.30-1090	AND SOUTH AND ADDRESS OF THE STATE OF THE ST					100	
P3.71.30-1090							
	A345 CDOT & Local PCCP Jointing Plan - CDOT Review	15	15	09-Feb-18	01-Mar-18	186	□ A345 CDOT & Local, PCCP Jointing Plan - CDOT Review
— D0 71 00 1100	A345 CDOT & Local PCCP Jointing Plan - Comment Resolution Meeting (Optional)	1	1	01-Mar-18	01-Mar-18	186	A345 CDOT & Local: PCCP Jointing Plan - Comment Resolution:Meeting (Optional)
	,			00 May 10	00 May 10	100	A ANAL COOT of head DOOD definition Direct light state to the Construction (Decision Filed)
P3.71.30-1100	A345 CDOT & Local PCCP Jointing Plan - Incorporate Comments / Revise Final	5	5	02-Mar-18	08-Mar-18	186	1 A345 CDOT & Local PCCP Jointing Plan:-Incorporate Comments / Revise Final
P3.71.30-1110	A345 CDOT & Local PCCP Jointing Plan - Final Plan Submittal	0	0		08-Mar-18	186	♦: A345 CDOT & Local PCCP Jointing Plan:-:Final:Plan Submittal
P3.71.30-1110	A345 CDOT & Local PCCP Jointing Plan - CJV Document Processing	5	5	09-Mar-18	15-Mar-18	186	■ A345 CDOT & Local PCCP Jointing Flan - CJV Document Processing
= P3.71.30-1120	A345 CDOT & Local PCCP Jointing Plan - CJV Document Processing	5	5	09-Mar-16	15-10181-16	100	III A340 CDO I & Local FCCF Jointing Flatt - Gov Document Frocessing
■ P3.71.30-1130	A345 CDOT & Local PCCP Jointing Plan - Submit Final Plan to CDOT	0	0		15-Mar-18	186	A345 CDOT & Local PCCP Jointing Plan - Submit Final Plan to CDOT
1 0.7 1.00 1100	7.040 ODOT & LOCAL FOOT CONTRING FIRM COMMITTEE TO ODOT				10 Mai 10	100	
P3.71.30-1140	A345 CDOT & Local PCCP Jointing Plan - CDOT Approval	10	10	16-Mar-18	29-Mar-18	186	A345 CDOT & Local PCCP Jointing Plan - CDOT Approval
P3.71.30-1150	A345 CDOT & Local PCCP Jointing Plan - Approval	0	0		29-Mar-18	186	◆ A345 CDOT & Local PCCP Jointing Plan - Approval
Area 345 Geotechnical Inve	- ''	401	401	29-Aug-17	28-Mar-19	83	
Pavement		121	121	03-Nov-17	26-Apr-18	149	,
G3P.10.1000	Area 2 Pavement - Geotech Fieldwork / Lab Analysis	45	45	03-Nov-17	10-Jan-18	84	Area 2 Pavement - Geotech:Fleldwork / Lab:Analysis
G3P.10.1010	Area 2 Pavement - Encroachment Permit	10	10	03-Nov-17	16-Nov-17	84	II. Area 2 Pavement - Encroachment Permit
G3P.10.1020	Area 2 Pavement - Utility Clearance	5	5	03-Nov-17	09-Nov-17	89	Area 2 Pavement - Utility Clearance
G3P.10.1030	Area 2 Pavement - Field Exploration	10	10	17-Nov-17	04-Dec-17	84	Area 2 Pavement - Field Exploration
G3P.10.1040	Area 2 Pavement - Lab Testing	20	20	28-Nov-17	26-Dec-17	84	☐: Area 2 Pavement - Lab Testing
G3P.10.1050	Area 2 Pavement - Analysis	20	20	12-Dec-17	10-Jan-18	84	□ Area 2 Pavement - Analysis
G3P.10.1060	Area 2 Pavement - Prepare Geotechnical Tech Memo	5	5	19-Dec-17	26-Dec-17	84	☐ Area 2 Pavement - Prepare Geotechnical Tech Memo ☐ Area 2 Pavement - Prepare Geotechnical Tech Memo
G3P.20.1000	Area 2 Pavement - Pavements Report	76	76	11-Jan-18	26-Apr-18	149	'Area 2' Pavement - Pavements Report
G3P.20.1010	Area 2 Pavement - Prepare Preliminary Draft Pavements Report	15	15	11-Jan-18	31-Jan-18	149	☐ Area 2 Pavement - Prepare Preliminary Draft Pavements Report
	Thou I have more thousand by I have not not thought				0.00		
G3P.20.1040	Area 2 Pavement - QC / CJV / Interdiscipline	5	5	01-Feb-18	07-Feb-18	149	I Area 2 Pavement - QC / CJV / Interdiscipline
G3P.20.1050	Area 2 Pavement - Finalize Draft Pavements Report	5	5	08-Feb-18	14-Feb-18	149	Area 2 Pavement - Finalize Draft Pavements Report
G3P.20.1060	Area 2 Pavement - Submit Draft Pavements Report to CJV	0	0		14-Feb-18	149	♦ Area 2 Pavement - Submit Draft Pavements Report to CJV
G3P.20.1070	Area 2 Pavement - CJV Document Processing	5	5	15-Feb-18	21-Feb-18	149	Area 2:Pavement:-:CJV Document Processing
G3P.20.1080	Area 2 Pavement - Submit Draft Pavements Report to CDOT	0	0		21-Feb-18	149	◆ Area 2 Pavement - Submit Draft Pavements Report to CDOT
G3P.20.1090	Area 2 Pavement - CDOT Review - Draft Fdn. Report	15	15	22-Feb-18	14-Mar-18	149	□ Area 2 Pavement - CDOT Review - Draft Fdn. Report
G3P.20.1100	Area 2 Pavement - Comment Resolution Meeting (Optional)	1	1	15-Mar-18	15-Mar-18	149	Area 2 Pavement - Comment Resolution Meeting (Optional)
G3P.30.1000	Area 2 Pavement - Address CDOT Comments	5	5	16-Mar-18	22-Mar-18	149	II. Area 2 Pavement, -Address CDOT Comments
G3P.30.1010	Area 2 Pavement - Finalize Pavements Report	5	5	23-Mar-18	29-Mar-18	149	☐ Area 2 Pavement - Finalize Pavements Report ☐ Area 2 Pavement - Finalize Pavements Report ☐ Finalize Pavement - Finalize Pavements Report
G3P.30.1040	Area 2 Pavement - QC / CJV / Interdiscipline	5	5	30-Mar-18	05-Apr-18	149	Area 2 Pavement - QC / CJV / Interdiscipline
G3P.30.1050	Area 2 Pavement - Submit Final Pavements Report to CJV	0	0		05-Apr-18	149	◆ Area 2 Pavement - Submit Final Pavements Report to CJV
G3P.30.1060	Area 2 Pavement - CJV Document Processing	5	5	06-Apr-18	12-Apr-18	149	Area 2 Pavement - CJV Document Processing
G3P.30.1070	Area 2 Pavement - Submit Final Pavements Report to CDOT	0	0		12-Apr-18	149	Area 2 Pavement: Submit Final Pavements Report to CDOT
G3P.30.1080	Area 2 Pavement - CDOT Review / Acceptance	10	10	13-Apr-18	26-Apr-18	149	☐ 'Area 2' Pavement - CDOT Review / Acceptance
Area 345 Bridges		317	317	29-Aug-17	28-Nov-18	100	
S3.01.A - E-17-AFS 12	270 over 170	175	175	29-Aug-17	07-May-18	168	,
G3.01.10.1000	S3.01.A - Geotech Fieldwork / Lab Analysis	45	45	29-Aug-17	31-Oct-17	148	S3:01.A;- Geotech Fieldwork / Lab Analysis
G3.01.10.1010	S3.01.A - Encroachment Permit	10	10	29-Aug-17	12-Sep-17	148	□ \$3.01;A -: Encroachment Permit
G3.01.10.1020	S3.01.A - Utility Clearance	10	10	29-Aug-17	12-Sep-17	148	□ S3.01.A - Utilitý Clearánoe
G3.01.10.1030	S3.01.A - Field Exploration	5	5	13-Sep-17	19-Sep-17	148	I S3.01.A - Field Exploration
G3.01.10.1040	S3.01.A - Lab Testing	20	20	20-Sep-17	17-Oct-17	148	□ S3.01.A-LabTesting
G3.01.10.1050	S3.01.A - Data Analysis	20	20	04-Oct-17	31-Oct-17	148	☐ S3:01.A: Data Analysis
G3.01.10.1060	S3.01.A - Prepare Geotechnical Tech Memo	5	5	11-Oct-17	17-Oct-17	148	II S3.01.A - Prepare Geotechnical Tech Memo
G3.01.20.1000	S3.01.A - Foundation Report	135	135	25-Oct-17	07-May-18	168	S3.01,A- Foundation Report
G3.01.20.1000	S3.01.A- Proundation Report S3.01.A- Prepare Preliminary Draft Foundation Report	15	15	25-Oct-17 25-Oct-17	14-Nov-17	227	□ \$3.01.A - Prepare Preliminary Draft Foundation Report
G3.01.20.1040	S3.01.A - Preparer remininary brail roundation report	5	5	15-Nov-17	21-Nov-17	227	II S3.01.A - QC / CJV/ /Interdiscipline
G3.01.20.1040	S3.01.A - GG / GGV / little disapline S3.01.A - Finalize Draft Foundation Report	5	5	22-Nov-17	30-Nov-17	227	S3:01.A - Finalize Draft Foundation Report
	S3.01.A - Pilianze Drait Foundation Report to CJV	0	0	22-INOV-1/	30-Nov-17 30-Nov-17	227	
G3.01.20.1060	·	5	5	01-Dec-17	07-Dec-17	227	
G3.01.20.1070	S3.01.A - CJV Document Processing	0		01-060-17			S3.01 A: CUV Document Processing A S3.01 A: Submit Proff Foundation Report to CDOT.
G3.01.20.1080	S3.01.A - Submit Draft Foundation Report to CDOT	-	15	05 Mar 19	02-Mar-18	168	♦ S3:01 A- Submit Draft Foundation Report to CDOT
G3.01.20.1090	S3.01.A - CDOT Review - Draft Fdn. Report	15	15	05-Mar-18	23-Mar-18	168	☐ S3.01.A - CDOT Review - Draft Fdn Report
G3.01.20.1100	S3.01.A - Comment Resolution Meeting (Optional)	1	1	26-Mar-18	26-Mar-18	168	I S3.01.A+ Comment Resolution Meeting (Optional)
G3.01.30.1000	S3.01.A - Address CDOT Comments	5	5	27-Mar-18	02-Apr-18	168	S3:01.A- Address CDOT Comments
G3.01.30.1010	S3.01.A - Finalize Foundation Report	5	5	03-Apr-18	09-Apr-18	168	II S3.01,A'-Finalize Foundation Replort
G3.01.30.1040	S3.01.A - QC / CJV / Interdiscipline	5	5	10-Apr-18	16-Apr-18	168	□ \$3.01.A -QC / CJV / Initer discipline
G3.01.30.1050	S3.01.A - Submit Final Foundation Report to CJV	0	0		16-Apr-18	168	S3.01;A∹Submit Final Foundation Report to CJV:

Page 208 of 399 TASK filter: All Activities

Actual Work

♦ Milestone





	Activity Name	Orgl Dur Rem Du	r Start	Finish	Total Float 2	017 2018 2019 2020 2021 2022 2023 JJ S JJ JJ
G3.01.30.1060	S3.01.A - CJV Document Processing	5 5	17-Apr-18	23-Apr-18	168	III: S3.01.A - CJV, Document Processing:
G3.01.30.1070	S3.01.A - Submit Final Foundation Report to CDOT	0 0		23-Apr-18	168	♦ S3.01.A-Submit Final Foundation Report to CDOT
G3.01.30.1080	S3.01.A - CDOT Review / Acceptance	10 10	24-Apr-18	07-May-18	168	S3.01;A:- CDO:T: Review / Acceptance
S5.01.A - E-17-AFT 170 WE	3 over Peoria Street	116 116	25-Sep-17	09-Mar-18	283	
G3.02.10.1000	S5.01.A - Geotech Fieldwork / Lab Analysis	45 45	25-Sep-17	28-Nov-17	231	💳 S5,01 A-Geotech Fieldwork / Lab Analysis
G3.02.10.1010	S5.01.A - Encroachment Permit	10 10	25-Sep-17	06-Oct-17	231	D S5:01:A-Encroachment Permit
G3.02.10.1020	S5.01.A - Utility Clearance	10 10	25-Sep-17	06-Oct-17	231	01 S5:01:A\-Utility Cléarance
G3.02.10.1030	S5.01.A - Field Exploration	10 10	09-Oct-17	20-Oct-17	231	[] S5.01.A-Field Exploration
G3.02.10.1040	S5.01.A - Lab Testing	20 20	16-Oct-17	10-Nov-17	231	S5.01,A-Lab Testing
G3.02.10.1050	S5.01.A - Data Analysis	20 20	30-Oct-17	28-Nov-17	231	□ S5:01.A- Data Analysis
G3.02.10.1060	S5.01.A - Prepare Geotechnical Tech Memo	5 5	06-Nov-17	10-Nov-17	231	I S5.01;A-:Prepare:Geotechnical:Tech Memp
G3.02.20.1000	S5.01.A - Frepare decreaminal recrimento	76 76	20-Nov-17	09-Mar-18	283	\$5.01.A - Foundation Report:
	·					
G3.02.20.1010	S5.01.A - Prepare Preliminary Draft Foundation Report	15 15	20-Nov-17	12-Dec-17	283	S5.01:A - Prépare Préliminary Draft Foundation Report
G3.02.20.1040	S5.01.A-QC / CJV / Interdiscipline	5 5	13-Dec-17	19-Dec-17	283	■ S5.01.A - QC / CJV / Interdiscipline
G3.02.20.1050	S5.01.A - Finalize Draft Foundation Report	5 5	20-Dec-17	27-Dec-17	283	II S5.01.A- Finalize Draft Foundation Report
G3.02.20.1060	S5.01.A - Submit Draft Foundation Report to CJV	0 0		27-Dec-17	283	: S5.01.A. Submit Draft Foundation Report to QJV:
G3.02.20.1070	S5.01.A - CJV Document Processing	5 5	28-Dec-17	04-Jan-18	283	II S5;01:A:- CJV Document Processing
G3.02.20.1080	S5.01.A - Submit Draft Foundation Report to CDOT	0 0		04-Jan-18	283	♦ S5,01 A- Submit Draft Foundation Report to CDOT
G3.02.20.1090	S5.01.A - CDOT Review - Draft Fdn. Report	15 15	05-Jan-18	25-Jan-18	283	🖪 S5.01 A- CDOT Review - Draft Fdn. Report
G3.02.20.1100	S5.01.A - Comment Resolution Meeting (Optional)	1 1	26-Jan-18	26-Jan-18	283	(S5.01.A; Comment Resolution Meeting (Optional)
G3.02.30.1000	S5.01.A - Address CDOT Comments	5 5	29-Jan-18	02-Feb-18	283	I S5:01 A- Address CDOT Comments
G3.02.30.1010	S5.01.A - Finalize Foundation Report	5 5	05-Feb-18	09-Feb-18	283	I \$5.01.A - Finalize Foundation Report
G3.02.30.1040	S5.01.A - QC / CJV / Interdiscipline	5 5	12-Feb-18	16-Feb-18	283	II S5.01.A-QC / CJV / Interdiscipline
G3.02.30.1050	S5.01.A - Submit Final Foundation Report to CJV	0 0	12 1 00 10	16-Feb-18	283	♦ S5.01.A - Submit Final Foundation Report to CJV
G3.02.30.1060	S5.01.A - CJV Document Processing	5 5	19-Feb-18	23-Feb-18	283	S5.01.A- CJV Document Processing
	Ţ.		19-1 60-10			
G3.02.30.1070	S5.01.A - Submit Final Foundation Report to CDOT		00 5 1 40	23-Feb-18	283	
G3.02.30.1080	S5.01.A - CDOT Review / Acceptance	10 10	26-Feb-18	09-Mar-18	283	□ \$5.01.ACDO:T:Review / Acceptance
S5.02.A - E-17-AFU 170 EE		299 299	25-Sep-17	28-Nov-18	100	
G3.02A.10.1000	S5.02.A - Geotech Fieldwork / Lab Analysis	45 45	25-Sep-17	28-Nov-17	246	S5:02.A- Geotech Fieldwork / Lab Anallysis
G3.02A.10.1010	S5.02.A - Encroachment Permit	10 10	25-Sep-17	06-Oct-17	246	🐧 S5;02;A- Encroachment Permit
G3.02A.10.1020	S5.02.A - Utility Clearance	10 10	25-Sep-17	06-Oct-17	246	DI S5;02;A- Utility Clearance
G3.02A.10.1030	S5.02.A - Field Exploration	10 10	09-Oct-17	20-Oct-17	246	ID S5.02.A - Field Exploration
G3.02A.10.1040	S5.02.A - Lab Testing	20 20	16-Oct-17	10-Nov-17	246	□ \$5.02\A -\Lab Testing
G3.02A.10.1050	S5.02.A - Analysis	20 20	30-Oct-17	28-Nov-17	246	☐ S5.02.A- Analysis
G3.02A.10.1060	S5.02.A - Prepare Geotechnical Tech Memo	5 5	06-Nov-17	10-Nov-17	246	I \$5.02;A - Prepare G extechnical Tech Memo
G3.02A.20.1000	S5.02.A - Foundation Report	259 259	20-Nov-17	28-Nov-18	100	S5.02.A + Foundation Report
G3.02A.20.1010	S5.02.A - Prepare Preliminary Draft Foundation Report	15 15	20-Nov-17	12-Dec-17	283	□ \$5.02.A - Prépare! Préliminary Draft Foundation Report
G3.02A.20.1040	S5.02.A - QC / CJV / Inter disapline	5 5	13-Dec-17	19-Dec-17	283	I S5.02.A - QC / CJV / Inter disapline
G3.02A.20.1050	S5.02.A - Finalize Draft Foundation Report	5 5	20-Dec-17	27-Dec-17	283	S5.02.A- Finalize Draft Foundation Report
		0 0	20-Dec-17			
G3.02A.20.1060	S5.02.A - Submit Draft Foundation Report to CJV	0 0	00 D - 17	27-Dec-17	283	
G3.02A.20.1070	S5.02.A - CJV Document Processing	5 5	28-Dec-17	04-Jan-18	283	
G3.02A.20.1080	S5.02.A - Submit Draft Foundation Report to CDOT	0 0		21-Sep-18	100	♦ S5.02.A+ Submit Draft:Foundation Reportito CDOT
G3.02A.20.1090	S5.02.A - CDOT Review - Draft Fdn. Report	15 15	24-Sep-18	12-Oct-18	100	□ \$5.02;A-iCDOT.Review - Draft Fdn. Report:
G3.02A.20.1100	S5.02.A - Comment Resolution Meeting (Optional)	1 1	15-Oct-18	15-Oct-18	100	
G3.02A.30.1000	S5.02.A - Address CDOT Comments	5 5	16-Oct-18	22-Oct-18	100	II; S5.02.A - Address CDOT Comments
G3.02A.30.1010	S5.02.A - Finalize Foundation Report	5 5	23-Oct-18	29-Oct-18	100	IL S5.02.A+ Finalize: Foundation; Report
G3.02A.30.1040	S5.02.A - QC / CJV / Interdiscipline	5 5	30-Oct-18	05-Nov-18	100	II : \$5.02:A:- Q.C. / C.JV / Interdiscipline
G3.02A.30.1050	S5.02.A - Submit Final Foundation Report to CJV	0 0		05-Nov-18	100	♦ S5:02:A- Submit Final Foundation Report to CJV
G3.02A.30.1060	S5.02.A - CJV Document Processing	5 5	06-Nov-18		100	1 S5.02.A - CJV Document Processing
G3.02A.30.1070	S5.02.A - Submit Final Foundation Report to CDOT	0 0	1	12-Nov-18	100	♦ \$5.02.A - Submit Final Foundation Report to CDOT
G3.02A.30.1070	S5.02.A - CDOT Review / Acceptance	10 10	13-Nov-18		100	S5.02.A - CDOT Review / Acceptance
Area 345 Walls	00.02./1 000 i noview / noceptance				227	i≡ opyotati opo i nokidik / noceptatide
) Elveyen Bridge		25-Sep-17	29-May-18		
W3.01 - Northwest of I-270		122 122	25-Sep-17	19-Mar-18	189	
G3.10A.10.1000	W3.01 - Geotech Fieldwork / Lab Analysis	45 45	25-Sep-17	28-Nov-17	176	₩3.01 - Geotech Fieldwork / Lab Analysis
G3.10A.10.1010	W3.01 - Encroachment Permit	10 10	25-Sep-17	06-Oct-17	176	□ W3.01 - Encroachment Permit
G3.10A.10.1020	W3.01 - Utility Clearance	10 10	25-Sep-17	06-Oct-17	176	0 W3.01 - Utility Clearance
G3.10A.10.1030	W3.01 - Field Exploration	10 10	09-Oct-17	20-Oct-17	176	II. W3:01 - Field Exploration
G3.10A.10.1040	W3.01 - Lab Testing	20 20	16-Oct-17	10-Nov-17	176	□ W3.01 + Lab Testing
G3.10A.10.1050	W3.01 - Analysis	20 20	30-Oct-17	28-Nov-17	176	□ W3.01 - Analysis
G3.10A.10.1060	W3.01 - Prepare Geotechnical Tech Memo	5 5	06-Nov-17	10-Nov-17	176	I W3.01 - Prepare Geotechnical Tech Memo
	W3.01 - Foundation Report	82 82	20-Nov-17		189	W3:01 - Foundation Report
G3.10A.20.1000						, VV.).0.1 7 I OUI IU CIUI I 1 COUIL

◆ Milestone

Page 209 of 399 TASK filter: All Activities





Activity ID		Activity Name	Orgl Dur Re	em Dur Start	Finish	Total		
						Float 201	7 2018 2019 202 	20 2021 2022 2023 2024
	G3.10A.20.1010	W3.01 - Prepare Preliminary Draft Foundation Report	15	15 20-Nov-17	12-Dec-17	187	W3.01 - Prepare Preliminary Draft Foundation Repor	
	G3.10A.20.1040	W3.01 - QC / CJV / Interdiscipline	5	5 13-Dec-17	19-Dec-17	187	I W3:01 - QC://CJV / Interdiscipline	
	G3.10A.20.1050	W3.01 - Finalize Draft Foundation Report	6	6 20-Dec-17	28-Dec-17	187	W3.01 - Finalize Draft Foundation Report	
	G3.10A.20.1060	W3.01 - Submit Draft Foundation Report to CJV	0	0	28-Dec-17	187	◆ W3.01 - Submit Draft Foundation Report to CJV	
	G3.10A.20.1070	W3.01 - CJV Document Processing	5	5 29-Dec-17	05-Jan-18	187	I W3.01 - CJV Document Processing	
	G3.10A.20.1080	W3.01 - Submit Draft Foundation Report to CDOT	0	0	12-Jan-18	182	W3.01 - Submit Draft Foundation Report to CDOT	
	G3.10A.20.1090	W3.01 - CDOT Review - Draft Fdn. Report	15	15 15-Jan-18	02-Feb-18	189	.: : : : : : : : : : : : : : : : : : :	
	G3.10A.20.1100	W3.01 - Comment Resolution Meeting (Optional)	1	1 05-Feb-18	05-Feb-18	189	W3.01 - Comment Resolution Meeting (Optional)	
	G3.10A.30.1000	W3.01 - Address CDOT Comments	5	5 06-Feb-18	12-Feb-18	189	I W3.01 - Address CDOT Comments	
	G3.10A.30.1010	W3.01 - Finalize Foundation Report	5	5 13-Feb-18	19-Feb-18	189	W3.01 - Finalize Foundation Report	
	G3.10A.30.1040	W3.01 - QC / CJV / Interdiscipline	5	5 20-Feb-18	26-Feb-18	189	W3.01 - QC / QJV / Interdiscipline	
	G3.10A.30.1050	W3.01 - Submit Final Foundation Report to CJV	0	0	26-Feb-18	189	◆ W3.01: - Submit Final Foundation Report to CJV	
	G3.10A.30.1060	W3.01 - CJV Document Processing	5	5 27-Feb-18	05-Mar-18	189	W3.01 - CJV Document Processing	
	G3.10A.30.1070	W3.01 - Submit Final Foundation Report to CDOT	0	0	05-Mar-18	189	◆ W3.01 - Submit Final Foundation Report to CDC	ут.
	G3.10A.30.1080	W3.01 - CDOT Review / Acceptance	10	10 06-Mar-18	19-Mar-18	189	■ W3.01 - CDOT Review / Acceptance	
	W3.02 - Southeast of I-27	0 Flyover Bridge	122	122 25-Sep-17	19-Mar-18	256		
	G3.10B.10.1000	W3.02 - Geotech Fieldwork / Lab Analysis		45 25-Sep-17	28-Nov-17	243	W3.02 - Geotech Fieldwork / Lab Analysis	
	G3.10B.10.1010	W3.02 - Encroachment Permit	10	10 25-Sep-17		243	W3.02 - Encroachment Permit	
	G3.10B.10.1020	W3.02 - Utility Clearance	10	10 25-Sep-17	06-Oct-17	243	0 W3.02 - Utility Clearance	
	G3.10B.10.1030	W3.02 - Field Exploration	10	10 09-Oct-17	20-Oct-17	243	W3,02 - Field Exploration	
	G3.10B.10.1040	W3.02 - Lab Testing	20	20 16-Oct-17	10-Nov-17	243	W3.02 - Lab Testing	
	G3.10B.10.1050	W3.02 - Analysis	20	20 30-Oct-17	28-Nov-17	243	■ W3.02 - Analysis	
	G3.10B.10.1060	W3.02 - Prepare Geotechnical Tech Memo	5	5 06-Nov-17	10-Nov-17	243	I W3.02 - Prepare Geotechnical Tech Memo	
	G3.10B.20.1000	W3.02 - Foundation Report	82	82 20-Nov-17	_	256	W3.02 - Foundation Report	
	G3.10B.20.1010	W3.02 - Prepare Preliminary Draft Foundation Report	15	15 20-Nov-17	12-Dec-17	254	■ W3.02 - Prepare Preliminary Draft Foundation Repor	<u></u>
	G3.10B.20.1040	W3.02 - QC / CJV / Interdiscipline	5	5 13-Dec-17	19-Dec-17	254	I W3.02 - QC/CJV / Interdiscipline	
	G3.10B.20.1050	W3.02 - Finalize Draft Foundation Report	6	6 20-Dec-17	28-Dec-17	254	1 W3.02: Finalize Draft Foundation Report	
	G3.10B.20.1060	W3.02 - Submit Draft Foundation Report to CJV	0	0 20-060-17	28-Dec-17	254	◆ W3.02:- Submit Draft Foundation Report to CJV	
	G3.10B.20.1000	W3.02 - CJV Document Processing	5	5 29-Dec-17	05-Jan-18	254	■ W3.02 - CJV Document Processing	
		W3.02 - Submit Draft Foundation Report to CDOT	0	0	12-Jan-18	249		**
	G3.10B.20.1080 G3.10B.20.1090	W3.02 - CDOT Review - Draft Fdn. Report	15	15 15-Jan-18	02-Feb-18	256	■ W3.02 - GDOT Review - Draft Fdn Report	
		·	15				W3.02 - Comment Resolution Meeting (Optional)	
	G3.10B.20.1100	W3.02 - Comment Resolution Meeting (Optional)	' '			256		
	G3.10B.30.1000	W3.02 - Address CDOT Comments	5	5 06-Feb-18		256	W3.02 - Address CDOT Comments	
	G3.10B.30.1010	W3.02 - Finalize Foundation Report	5	5 13-Feb-18		256	I W3.02 - Finalize Foundation Report	
	G3.10B.30.1040	W3.02 - QC / CJV / Interdiscipline	5	5 20-Feb-18		256	I W3.02 - QC / CJV / Interdiscipline	
	G3.10B.30.1050	W3.02 - Submit Final Foundation Report to CJV	0	0 07.5 : 1.40	26-Feb-18	256	◆ W3.02 - Submit Final Foundation Report to CJV	
	G3.10B.30.1060	W3.02 - CJV Document Processing	5	5 27-Feb-18		256	I W3.02 - CJV Document Processing	
	G3.10B.30.1070	W3.02 - Submit Final Foundation Report to CDOT	0	0 00 14 00 10	05-Mar-18	256	◆ W3.02 - Submit Final Foundation Report to CDC	4
	G3.10B.30.1080	W3.02 - CDOT Review / Acceptance	10	10 06-Mar-18		256	□ W3:02 - CDOT Review / Acceptance	
	W3.03 - Southwest of I-27			122 25-Sep-17		254		
	G3.10C.10.1000	W3.03 - Geotech Fieldwork / Lab Analysis	45	45 25-Sep-17	28-Nov-17	241	W3.03 - Geotech Fieldwork / Lab Analysis	
	G3.10C.10.1010	W3.03 - Encroachment Permit	10	10 25-Sep-17	06-Oct-17	241	□ W3.03 - Encroachment Permit	
	G3.10C.10.1020	W3.03 - Utility Clearance	10	10 25-Sep-17	06-Oct-17	241	W3.03 - Utility Clearance	
	G3.10C.10.1030	W3.03 - Field Exploration	10	10 09-Oct-17	20-Oct-17	241	W3.03 - Field Exploration	
	G3.10C.10.1040	W3.03 - Lab Testing	20	20 16-Oct-17	10-Nov-17	241	□ W3.03 - Lab Testing	
	G3.10C.10.1050	W3.03 - Analysis	20	20 30-Oct-17	28-Nov-17	241	W3.03 - Analysis	
	G3.10C.10.1060	W3.03 - Prepare Geotechnical Tech Memo	5	5 06-Nov-17	10-Nov-17	241	I W3.03 - Prepare Geotechnical Tech Memo	
	G3.10C.20.1000	W3.03 - Foundation Report	82	82 20-Nov-17	19-Mar-18	254	W3.03 - Foundation Report	
	G3.10C.20.1010	W3.03 - Prepare Preliminary Draft Foundation Report	15	15 20-Nov-17	12-Dec-17	252	W3.03 - Prepare Preliminary Draft Foundation Repor	
	G3.10C.20.1040	W3.03 - QC / CJV / Interdiscipline	5	5 13-Dec-17	19-Dec-17	252	I W3,03 - QC/CJγ/Interdiscipline	
	G3.10C.20.1050	W3.03 - Finalize Draft Foundation Report	6	6 20-Dec-17	28-Dec-17	252	W3.03 - Finalize Draft Foundation Report	
	G3.10C.20.1060	W3.03 - Submit Draft Foundation Report to CJV	0	0	28-Dec-17	252	: : : :	
	G3.10C.20.1070	W3.03 - CJV Document Processing	5	5 29-Dec-17		252	W3.03 - CJV Document Processing	
	G3.10C.20.1080	W3.03 - Submit Draft Foundation Report to CDOT	0	0	12-Jan-18	247	♦ W3.03 - Submit Draft Foundation Report to CDOT	
	G3.10C.20.1090	W3.03 - CDOT Review - Draft Fdn. Report	15	15 15-Jan-18		254	D W3.03 - CDOT Review - Draft Fdn. Report	
	G3.10C.20.1100	W3.03 - Comment Resolution Meeting (Optional)	1	1 05-Feb-18	05-Feb-18	254	I W3.03 - Comment Resolution Meeting (Optional)	
	G3.10C.30.1000	W3.03 - Address CDOT Comments	5	5 06-Feb-18	12-Feb-18	254	II W3.03 - Address CDOT Comments	
	G3.10C.30.1010	W3.03 - Finalize Foundation Report	5	5 13-Feb-18	19-Feb-18	254	I W3:03 - Finalize Foundation Report	
	G3.10C.30.1040	W3.03 - QC / CJV / Interdiscipline	5	5 20-Feb-18	26-Feb-18	254	I W3.03 - QC / CJV / Interdiscipline	
	G3.10C.30.1050	W3.03 - Submit Final Foundation Report to CJV	0	0	26-Feb-18	254	♦ W3.03 - Submit Final Foundation Report to CJV	
	G3.10C.30.1060	W3.03 - CJV Document Processing	5	5 27-Feb-18	05-Mar-18	254	W3.03 - CJV Document Processing	
	Remaining Level of Effort	Remaining Work					MM.	4 15001
	•	Critical Remaining Work	CENT	ΓRAL 70				Ĉ ♥ Central 70
	NOTIFIED LOVOLOT LITTORY	L TIMON HOMOINING WORK						

Critical Remaining Work Milestone

Page 210 of 399 TASK filter: All Activities





	Activity Name	J Origination	Rem Du	ır Start	Finish	Float 20	
G3.10C.30.1070	W3.03 - Submit Final Foundation Report to CDOT	0	0		05-Mar-18	254	US 1 J 1 J 4 J 4 J 4 J 4 J 4 J 5 J 1 J 1 J 3 J 4 J 4 J 4 J 4 J 5 J 5 J 5 J 5 J 6 J 7 J 7 J 7 J 7 J 7 J 7 J 7 J 7 J 7
G3.10C.30.1080	W3.03 - CDOT Review / Acceptance	10	10	06-Mar-18	19-Mar-18	254	II: W3:03 - CDOT Review / Acceptance
W3.04 - Northeast of I-270 F	·	122	122	25-Sep-17	19-Mar-18	277	a wood open nevew /-aceptance
G3.10D.10.1000	W3.04 - Geotech Fieldwork / Lab Analysis	45	45	25-Sep-17	28-Nov-17	273	: W3.04 - Geotech Fieldwork / Lab Analysis
G3.10D.10.1010	W3.04 - Geotech Fledwork / Eab Arlaysis W3.04 - Encroachment Permit	10	10	25-Sep-17 25-Sep-17	06-Oct-17	273	W3.04 - Encroachment Permit
G3.10D.10.1020	W3.04 - Utility Clearance	10	10	25-Sep-17 25-Sep-17	06-Oct-17	273	□ W3.04 - Utility Clearance
G3.10D.10.1030	W3.04 - Field Exploration	10	10	09-Oct-17	20-Oct-17	273	II W.3.04 - Field Exploration
	·	20	20		10-Nov-17	273	
G3.10D.10.1040	W3.04 - Lab Testing			16-Oct-17			□ W3.04 + Lab Testing
G3.10D.10.1050	W3.04 - Analysis	20	20	30-Oct-17	28-Nov-17	273	□ W3.04 - Analysis
G3.10D.10.1060	W3.04 - Prepare Geotechnical Tech Memo	5	5	06-Nov-17	10-Nov-17	273	I W3.04 - Prepare Geotechnical Tech Memo
G3.10D.20.1000	W3.04 - Foundation Report	82	82	20-Nov-17	19-Mar-18	277	W3:04 - Foundation Report
G3.10D.20.1010	W3.04 - Prepare Preliminary Draft Foundation Report	15	15	20-Nov-17	12-Dec-17	282	□ : W3.04 - Prepare Preliminary Draft Foundation Report
G3.10D.20.1040	W3.04 - QC / CJV / Interdiscipline	5	5	13-Dec-17	19-Dec-17	282	III W3:04 - QC:/ CUV / Interdiscipline
G3.10D.20.1050	W3.04 - Finalize Draft Foundation Report	6	6	20-Dec-17	28-Dec-17	282	© W3.04'-Finalize Draft Foundation Report
G3.10D.20.1060	W3.04 - Submit Draft Foundation Report to CJV	0	0		28-Dec-17	282	♦ W3.04 - Submit Draft Foundation Report to CJV
G3.10D.20.1070	W3.04 - CJV Document Processing	5	5	29-Dec-17	05-Jan-18	282	II W3.04 - CJV Document Processing
G3.10D.20.1080	W3.04 - Submit Draft Foundation Report to CDOT	0	0		12-Jan-18	277	● W3.04 - Submit Draft:Foùridation Report to CDOT
G3.10D.20.1090	W3.04 - CDOT Review - Draft Fdn. Report	15	15	15-Jan-18	02-Feb-18	277	□ W3.04 - CDOT Review - Draft Fdn. Report
G3.10D.20.1100	W3.04 - Comment Resolution Meeting (Optional)	1	1	05-Feb-18	05-Feb-18	277	I W3.04 - Comment Resolution Meeting (Optional)
G3.10D.30.1000	W3.04 - Address CDOT Comments	5	5	06-Feb-18	12-Feb-18	277	II W3,04 - Address CDOT Comments
G3.10D.30.1010	W3.04 - Finalize Foundation Report	5	5	13-Feb-18	19-Feb-18	277	II: W3:04 - Finalize Foundation Report
G3.10D.30.1040	W3.04 - QC / CJV / Interdiscipline	5	5	20-Feb-18	26-Feb-18	277	I W3.04:-'QC /CJV / Interdiscipline
G3.10D.30.1050	W3.04 - Submit Final Foundation Report to CJV	0	0	20.00.0	26-Feb-18	277	♦ W3.04 - Submit Final Foundation Report to CJV
G3.10D.30.1060	W3.04 - CJV Document Processing	5	5	27-Feb-18	05-Mar-18	277	W3.04 - GJV Document Processing
G3.10D.30.1070	W3.04 - Submit Final Foundation Report to CDOT	0	0	27 1 00 10	05-Mar-18	277	◆ W3.04 - Submit Final Foundation Report to CDOT
G3.10D.30.1080	W3.04 - CDOT Review / Acceptance	10	10	06-Mar-18	19-Mar-18	277	□ W3:04 - CDOT Review / Acceptance
	·					1 ;	ii Wo.un GDO heyew /Aceptance
W5.01 - Southeast Corner o		143	143	03-Nov-17	29-May-18	188	
G3.11.10.1000	W5.01 - Geotech Fieldwork / Lab Analysis	45	45	03-Nov-17	10-Jan-18	198	W5.01 + Geotech Fieldwork / Lab Ahalysis
G3.11.10.1010	W5.01 - Encroachment Permit	10	10	03-Nov-17	16-Nov-17	198	10 W5.01 - Ericroachment Permit
G3.11.10.1020	W5.01 - Utility Clearance	10	10	03-Nov-17	16-Nov-17	198	10 W5;01 - Utility Clearance
G3.11.10.1030	W5.01 - Field Exploration	10	10	17-Nov-17	04-Dec-17	198	🛽 :W5.01 - Field Exploration:
G3.11.10.1040	W5.01 - Lab Testing	20	20	28-Nov-17	26-Dec-17	198	□: W5.01:- Lab Testing
G3.11.10.1050	W5.01 - Analysis	20	20	12-Dec-17	10-Jan-18	198	□ W5.01 - Arialysis
G3.11.10.1060	W5.01 - Prepare Geotechnical Tech Memo	5	5	19-Dec-17	26-Dec-17	198	II; W5.01 - Prepare Geotechnical Tech Memo
G3.11.20.1000	W5.01 - Foundation Report	103	103	04-Jan-18	29-May-18	188	W5.01Fpundation Report
G3.11.20.1010	W5.01 - Prepare Preliminary Draft Foundation Report	15	15	04-Jan-18	24-Jan-18	214	🖫 W.5.01 - Prepare Preliminary Draft Foundation Report
G3.11.20.1040	W5.01 - QC / CJV / Interdiscipline	5	5	25-Jan-18	31-Jan-18	214	I W5.01:-IQC /:CJV ∕ Interdiscipline
G3.11.20.1050	W5.01 - Finalize Draft Foundation Report	5	5	01-Feb-18	07-Feb-18	214	1 W5.01 - Finalize Draft Foundation Report
G3.11.20.1060	W5.01 - Submit Draft Foundation Report to CJV	0	0		07-Feb-18	214	♦ W5.01 - Submit Draft Foundation Report to CJV
G3.11.20.1070	W5.01 - CJV Document Processing	5	5	08-Feb-18		214	I W5.01 - CJV Document Processing
G3.11.20.1080	W5.01 - Submit Draft Foundation Report to CDOT	0	0	30.00.0	23-Mar-18	187	♦ W5:01 - Submit; Draft Foundation Report to CDOT
G3.11.20.1090	W5.01 - CDOT Review - Draft Fdn. Report	15	15	26-Mar-18	13-Apr-18	188	□ W5.01 + CDOT Review - Draft Fdn. Report
G3.11.20.1100	W5.01 - Comment Resolution Meeting (Optional)	10	1	16-Apr-18	16-Apr-18	188	W5.01 - Comment Resolution Meeting (Optional)
	7	I F		<u> </u>			/- 1 - 1 - 1 - 1 - 1 - 1 - 1 - 1 - 1 - 1
G3.11.30.1000	W5.01 - Address CDOT Comments	5	5	17-Apr-18	23-Apr-18	188	W5.01 - Address CDOT Comments
G3.11.30.1010	W5.01 - Finalize Foundation Report	5	5	24-Apr-18	30-Apr-18	188	W5.01 - Finalize Foundation Report
G3.11.30.1040	W5.01 - QC / CJV / Interdiscipline	5	5	01-May-18	07-May-18	188	■ W5.01 - QC / CJV:/:Interdiscipline
G3.11.30.1050	W5.01 - Submit Final Foundation Report to CJV	0	0		07-May-18	188	
G3.11.30.1060	W5.01 - CJV Document Processing	5	5	08-May-18	14-May-18	188	III W5.01 - CJV Document Processing
G3.11.30.1070	W5.01 - Submit Final Foundation Report to CDOT	0	0		14-May-18	188	→ W5.01 - Şubmit Final Foundation Report to СРОТ ———————————————————————————————————
G3.11.30.1080	W5.01 - CDOT Review / Acceptance	10	10	15-May-18	29-May-18	188	© W5.01:-CDOT: Review / Acceptance
W5.02 - Eastbound on-ramp	p from Peoria Street	143	143	03-Nov-17	29-May-18	188	
G3.12.10.1000	W5.02 - Geotech Fieldwork / Lab Analysis	45	45	03-Nov-17	10-Jan-18	198	── W5.02 ÷ Gedtech Fieldwork / Lab Ahalysis
G3.12.10.1010	W5.02 - Encroachment Permit	10	10	03-Nov-17	16-Nov-17	198	10 W5:02 - Encroachment Permit
G3.12.10.1020	W5.02 - Utility Clearance	10	10	03-Nov-17	16-Nov-17	198	II W5:02 - Utility Clearance
G3.12.10.1030	W5.02 - Field Exploration	10	10	17-Nov-17	04-Dec-17	198	0 W5.02 - Field Exploration
G3.12.10.1040	W5.02 - Lab Testing	20	20	28-Nov-17	26-Dec-17	198	□, W5.02;-Lab Testing
G3.12.10.1050	W5.02 - Analysis	20	20	12-Dec-17	10-Jan-18	198	. W5.02 ÷ Arialysis
G3.12.10.1050	W5.02 - Arialysis W5.02 - Prepare Geotechnical Tech Memo	5	5	19-Dec-17	26-Dec-17	198	II W5.02 - Prepare Geotechnical Tech Memo
	·		-				- & - - - - - - - - -
G3.12.20.1000	W5.02 - Foundation Report	103	103	04-Jan-18	29-May-18	188	W5.02:-Foundation Report
G 3.12.20.1010	W5.02 - Prepare Preliminary Draft Foundation Report	15	15	04-Jan-18	24-Jan-18	214	☐ W5.02:- Prepare Preliminary Draft Foundation Report
G3.12.20.1040	W5.02 - QC / CJV / Interdiscipline	5		25-Jan-18	31-Jan-18	214	I W5.02 - QC /⟨CJV / Interdiscipline

Critical Remaining Work

Milestone

Page 211 of 399 TASK filter: All Activities





	Activity Name		Rem Dur	Start	Finish	Total Float 2	017 2018 2019 2020 2021 2022 2023 1
G3.12.20.1050	W5.02 - Finalize Draft Foundation Report	5	5	01-Feb-18	07-Feb-18	214	1: W5.02 - Finalize Draft Foundation:Report
G3.12.20.1060	W5.02 - Submit Draft Foundation Report to CJV	0	0		07-Feb-18	214	. : . :
G3.12.20.1070	W5.02 - CJV Document Processing	5	5	08-Feb-18	14-Feb-18	214	I W5.02 - CJV Document Processing
G3.12.20.1080	W5.02 - Submit Draft Foundation Report to CDOT	0	0		23-Mar-18	187	♦ W502 - Submit Draft Foundation Report to CDOT
G3.12.20.1090	W5.02 - CDOT Review - Draft Fdn. Report	15	15	26-Mar-18	13-Apr-18	188	□ W5.02 - CDOT Review - Draft Fdn. Report
G3.12.20.1100	W5.02 - Comment Resolution Meeting (Optional)	1	1	16-Apr-18	16-Apr-18	188	W5;02 - Comment Resolution Meeting (Optional)
G3.12.30.1000	W5.02 - Address CDOT Comments	5	5	17-Apr-18	23-Apr-18	188	II: W5.02:- Address CDOT Comments
G3.12.30.1010	W5.02 - Finalize Foundation Report	5	5	24-Apr-18	30-Apr-18	188	W5.02 - Finalize Foundation Report
G3.12.30.1040	W5.02 - QC / CJV / Interdiscipline	5	5	01-May-18	07-May-18	188	I W5.02 - QC / CJV / Interdiscipline
G3.12.30.1050	W5.02 - Submit Final Foundation Report to CJV	0	0	,	07-May-18	188	♦ W5.02 - Submit Final Foundation Report to CJV
G3.12.30.1060	W5.02 - CJV Document Processing	5	5	08-May-18	14-May-18	188	II. W5.02 + CJV Dacument Processing
G3.12.30.1070	W5.02 - Submit Final Foundation Report to CDOT	0	0		14-May-18	188	₩ W5.02 - Submit Final Foundation Report to CDOT
G3.12.30.1080	W5.02 - CDOT Review / Acceptance	10	10	15-May-18	29-May-18	188	W5.02:-CDOT: Review / Acceptance
Area 345 Sign and VMS Stru	· ·	130	130	24-Sep-18	28-Mar-19	83	
G3.25.10.1000	Area 3 Sign and VMS Structures - Geotech Fieldwork / Lab Analysis	130	130	24-Sep-18	28-Mar-19	83	Area 3 Sign and VMS Structures - Geotech Fieldwork / Lab Analysis
G0.20.10.1000	Thou o digitally the official of adolest Houwork / East may as	100	100	21 Cop 10	20 11101 10		
G3.25.10.1030	Area 3 Sign and VMS Structures - Field Exploration	10	10	24-Sep-18	05-Oct-18	40	Area 3 Sign and VMS Structures - Field Exploration
G3.25.10.1040	Area 3 Sign and VMS Structures - Lab Testing	20	20	01-Oct-18	26-Oct-18	40	☐: Area 3 Sign and VMS Structures - Lab Testing
G3.25.10.1050	Area 3 Sign and VMS Structures - Analysis	20	20	15-Oct-18	09-Nov-18	40	□ Area 3 Sign and VMS/Structures - Anallysis
G3.25.10.1060	Area 3 Sign and VMS Structures - Prepare Geotechnical Tech Memo	5	5	22-Oct-18	26-Oct-18	118	I. Area 3 Sign and VMS Structures - Preparé Géotéchnical Tech Mémo
G0.20.10.1000	7 Tod o olgit and vivio oli dolares Tropare deoleonina reon world			22 000 10	20 001 10	110	r vecosi an respect especial and respect especial and respect to the respect to t
G3.25.20.1000	Area 3 Sign and VMS Structures - Foundation Report	76	76	05-Nov-18	22-Feb-19	40	'Area 3'Sign and VMS Structures - Foundation Report
G3.25.20.1010	Area 3 Sign and VMS Structures - Prepare Preliminary Draft Foundation Report	15	15	05-Nov-18	27-Nov-18	40	☐ Area 3 Sign and VM\$ Structures - Prepare Preliminary Draft Foundation Report
	Thou o digitalia title da dota de l'i opale i l'ominia, j Diait i da ladaet i lopeit			00 1101 10	27 1101 10		
G3.25.20.1040	Area 3 Sign and VMS Structures - QC / CJV / Interdiscipline	5	5	28-Nov-18	04-Dec-18	40	Area 3 Sign and VMS Structures - QC / CUV / Interdiscipline
G3.25.20.1050	Area 3 Sign and VMS Structures - Finalize Draft Foundation Report	5	5	05-Dec-18	11-Dec-18	40	II Area 3 Sign and VMS Structures - Finalize Draft Foundation Report
G3.25.20.1060	Area 3 Sign and VMS Structures - Submit Draft Foundation Report to CJV	0	0		11-Dec-18	40	
G3.25.20.1070	Area 3 Sign and VMS Structures - CJV Document Processing	5	5	12-Dec-18	18-Dec-18	40	II. Area β Sign and VMS Structures - C√V Document Processing
G 3.25.20.1080	Area 3 Sign and VMS Structures - Submit Draft Foundation Report to CDOT	0	0		18-Dec-18	40	◆ Area 3 Sign and VMS Structures - Submit Draft Foundation Report to CDOT
G3.25.20.1090	Area 3 Sign and VMS Structures - CDOT Review - Draft Fdn. Report	15	15	19-Dec-18	10-Jan-19	40	🗓 Area 3 Sign and VMS Structures - CDOT Review - Draft Fdn. Report
G3.25.20.1100	Area 3 Sign and VMS Structures - Comment Resolution Meeting (Optional)	1	1	11-Jan-19	11-Jan-19	40	I Area 3 Sign and VMS Structures - Comment Resolution Meeting (Optional)
	A OC LIVING ON A LIL OR OT O				10.1.10	40	
G3.25.30.1000	Area 3 Sign and VMS Structures - Address CD OT Comments	5	5	14-Jan-19	18-Jan-19	40	I Area 3 Sign and VMS Structures - Address CDOT Comments:
G3.25.30.1010	Area 3 Sign and VMS Structures - Finalize Foundation Report	5	5	21-Jan-19	25-Jan-19	40	I Area:3:Sign and VMS Structures + Finalize Foundation:Report
G3.25.30.1040	Area 3 Sign and VMS Structures - QC / CJV / Interdiscipline	5	5	28-Jan-19	01-Feb-19	40	I Area 3 Sign and VMS Structures - QC:/ CJV / Interdiscipline
G3.25.30.1050	Area 3 Sign and VMS Structures - Submit Final Foundation Report to CJV	0	0		01-Feb-19	40	→ Area 3 Sign and VMS Structures - Submit Final Foundation Report to CJV
— 00.05.00.1000	A		-	04 5 15 40	00 5-1-10	40	
G3.25.30.1060	Area 3 Sign and VMS Structures - CJV Document Processing	5	5	04-Feb-19		40	1 Area 3 Sign and VMS Structures - CJV Dodument Processing
G3.25.30.1070	Area 3 Sign and VMS Structures - Submit Final Foundation Report to CDOT	0	0		08-Feb-19	40	♦ Area 3 Sign and VMS Structures Submit Final Foundation Report to CDOT
— CO OF OO 1000	Area 3 Sign and VMS Structures - CDOT Review / Acceptance	10	10	11 Fab 10	00 Fab 10	40	
G3.25.30.1080	Area 3 Sign and vivis structures - CDOT Review / Acceptance	10	10	11-Feb-19	22-Feb-19	40	. II. Area;3;Sign and VMS Structures - CDOT Review / Acceptance
Area 345 Non-Standard Drai	inaga Structures	116	116	03-Nov-17	19-Apr-18	204	
G3.50.10.1000	Area 3 Non-Standard Drainage Structures - Geotech Fieldwork / Lab Analysis	45	45	03-Nov-17	10-Jan-18	154	Area 3 Non-Standard Drainage Structures - Geotech Fieldwork / Lab Analysis;
G3.30.10.1000	Area 3 Non-Standard Drainage Structures - Geotech Friedwork / Lab Arialysis	45	45	03-1100-17	10-3411-10	134	A Ba 3 Nort Standard Prantage Structures - Medied II, leuwork / Lab Aradysis
G3.50.10.1010	Area 3 Non-Standard Drainage Structures - Encroachment Permit	10	10	03-Nov-17	16-Nov-17	154	Area 3 Non-Standard Drainage Structures:- Encroachment Permit
40.00.10.1010	. 1.54 6 Non Standard Drainage Structures Endodoliment Fermit		10	00 140V-17	10 1404-17	134	Pi-i-and Aishi Admindra Aishindh Shidomida Finishanindiri idiinir
G3.50.10.1020	Area 3 Non-Standard Drainage Structures - Utility Clearance	10	10	03-Nov-17	16-Nov-17	154	1. Area 3 Non-Standard Drainage Structures - Utility Clearance
G3.50.10.1030	Area 3 Non-Standard Drainage Structures - Field Exploration	10	10	17-Nov-17	04-Dec-17	154	Area 3 Non-Standard Drainage Structures - Field Exploration
G3.50.10.1040	Area 3 Non-Standard Drainage Structures - Lab Testing	20	20	28-Nov-17	26-Dec-17	154	□ 'Area'3'Non-Standard Drainage Structures - Lab Testing
	Area 3 Non-Standard Drainage Structures - Analysis	20	20	12-Dec-17	10-Jan-18	154	☐ Area 3 Non-Standard Drainage Structures - Analysis
G3.50.10.1050	Area 3 Non-Standard Drainage Structures - Arrayss Area 3 Non-Standard Drainage Structures - Prepare Geotechnical Tech Memo	5	5	19-Dec-17	26-Dec-17	220	I Area 3 Non-Standard Drainage Structures - Prepare Geotechnical Tech Memo Area 3 Non-Standard Drainage Structures - Prepare Geotechnical Tech Memo I Area 3 Non-Standard Drainage Structures - Prepare Geotechnical Tech Memo I Area 3 Non-Standard Drainage Structures - Prepare Geotechnical Tech Memo I Area 3 Non-Standard Drainage Structures - Prepare Geotechnical Tech Memo I Area 3 Non-Standard Drainage Structures - Prepare Geotechnical Tech Memo I Area 3 Non-Standard Drainage Structures - Prepare Geotechnical Tech Memo I Area 3 Non-Standard Drainage Structures - Prepare Geotechnical Tech Memo I Area 3 Non-Standard Drainage Structures - Prepare Geotechnical Tech Memo I Area 3 Non-Standard Drainage Structures - Prepare Geotechnical Tech Memo I Area 3 Non-Standard Drainage Structures - Prepare Geotechnical Tech Memo I Area 3 Non-Standard Drainage Structures - Prepare Geotechnical Tech Memo
G3.50.10.1060	Area o Norrotandard Dramage otructures - Frepare Geolechnical Teat Metho	5	5	19-060-17	20-060-17	220	, " Viea o i doli obialida di bilatilage oli politica - i i i e parte de deptebili (dal i e di i i i i i i i i i i i i i i i i
■ G3.50.20.1000	Area 3 Non-Standard Drainage Structures - Foundation Report	76	76	04-Jan-18	19-Apr-18	204	Area 3 Non-Standard Drainage Structures: Foundation Report
G3.50.20.1000	Area 3 Non-Standard Drainage Structures - Prepare Preliminary Draft	15	15	04-Jan-18	24-Jan-18	154	Area 3:Non-Standard Drainage:Structures -: Prepare: Preliminary Draft: Foundation Report:
40.00.20.1010	Foundation Report	13	13	0- 001-10	27 Jan 10	134	a, modernous obtained a busined combanda of the America Sultained by their obtained in tebrain
G3.50.20.1040	Area 3 Non-Standard Drainage Structures - QC / CJV / Interdiscipline	5	5	25-Jan-18	31-Jan-18	154	I :Area;3; Non-Standard Drainage; Structures - QC / CJV;/ Interdiscipline
	2.1. 2.1. 2.1. 2.1. 2.1. 2.1. 2.1. 2.1.						1 1 1 1 1 1 1 1 1 1 1 1 1 1 1 1 1 1 1
	!		1		1	·	
aining Level of Effort	Remaining Work	6=-					
•		CEN		AL 70			Central 70
Level of Effort	Critical Remaining Work						

Critical Remaining Work Milestone

Page 212 of 399 TASK filter: All Activities



	Activity Name	Orgl Dur	Rem Dur	Start	Finish	Total Float 20	017 2018 2019 2020 2021 2022 2023
							37 STEP
G3.50.20.1050	Area 3 Non-Standard Drainage Structures - Finalize Draft Foundation Report	5	5	01-Feb-18	07-Feb-18	154	1 Area 3 Non-Standard Drainage Structures : Finalize Draft Foundation Report
G3.50.20.1060	Area 3 Non-Standard Drainage Structures - Submit Draft Foundation Report to CJV	0	0		07-Feb-18	154	◆ Area 3 Non-Standard Drainage Structures - Submit Draft Foundation Report to CJV
G3.50.20.1070	Area 3 Non-Standard Drainage Structures - CJV Document Processing	5	5	08-Feb-18	14-Feb-18	154	II. Area 3 Non-Standard Drainage Structures:- CJV Document Propessing
G3.30.20.1070	Area 5 Non-Standard Drainage Structures - 50 v Document 1 rocessing			00-1 60-10	14-1 60-10	134	1. Aled 3 Non-Standard Drainage Strockings - Opy Dochment (topessing
G3.50.20.1080	Area 3 Non-Standard Drainage Structures - Submit Draft Foundation Report to	0	0		14-Feb-18	154	◆ Area 3 Non-Standard Drainage Structures;- Submit Draft Foundation; Report to CDOT:
	CDOT						
G3.50.20.1090	Area 3 Non-Standard Drainage Structures - CDOT Review - Draft Fdn. Report	15	15	15-Feb-18	07-Mar-18	154	. □ : Area 3 Non-Standard Drainage Structures - CDOT Review - Draft Fdn; Report
00.50.00.4400	Anna O Nico Obsorboni Dovinski Obsorboni Dovinsk			00.1440	00.1440	454	
G3.50.20.1100	Area 3 Non-Standard Drainage Structures - Comment Resolution Meeting (Optional)	1	1	08-Mar-18	08-Mar-18	154	l : Area 3 Non-Standard Drainage Structures - Comment Resolution Meeting (Optional)
G3.50.30.1000	Area 3 Non-Standard Drainage Structures - Address C DOT Comments	5	5	09-Mar-18	15-Mar-18	154	II. Area 3 Non-Standard Drainage Structures;- Address CDOT Comments
	The state of the s			00 11141 10			
G3.50.30.1010	Area 3 Non-Standard Drainage Structures - Finalize Foundation Report	5	5	16-Mar-18	22-Mar-18	154	II: Area 3 Non-Standard Drainage:Structures - Finalize Foundation Report:
G3.50.30.1040	Area 3 Non-Standard Drainage Structures - QC / CJV / Interdiscipline	5	5	23-Mar-18	29-Mar-18	204	It : Area;3:Non-: Standard Drainage Structures -: Q.C. / CJV: / Interdiscipline :
G3.50.30.1050	Area 3 Non-Standard Drainage Structures - Submit Final Foundation Report to	0	0		29-Mar-18	204	♦ Area;3, Non-Standard Drainage Structures - Submit Final Foundation Report to CJV
G3.50.50.1050	CJV	0	0		29-IVIAI - 10	204	A reals horrstandard brainage surdicines - Suprint Fittal Foundation report to Gov
G3.50.30.1060	Area 3 Non-Standard Drainage Structures - CJV Document Processing	5	5	30-Mar-18	05-Apr-18	204	I Area 3 Non-Standard Drainage Structures - CJV Document Processing
G3.50.30.1070	Area 3 Non-Standard Drainage Structures - Submit Final Foundation Report to	0	0		05-Apr-18	204	♦ Area 3 Non-Standard Drainage Structures - Submit Final Foundation Report to CDOT
	CDOT						
G3.50.30.1080	Area 3 Non-Standard Drainage Structures - CDOT Review / Acceptance	10	10	06-Apr-18	19-Apr-18	204	☐ Area 3 Non-Standard Drainage Structures - CDOT; Review / Acceptance
Area 345 Drainage Weirs a	and Gates	116	116	03-Nov-17	19-Apr-18	204	
G3.40.10.1000	Area 3 Weirs and Gates - Geotech Fieldwork / Lab Analysis	45	45	03-Nov-17	10-Jan-18	154	Area 3 Weirs and Gates + Geotech Fieldwork / Lab Analysis
G3.40.10.1010	Area 3 Weirs and Gates - Encroachment Permit	10	10	03-Nov-17	16-Nov-17	154	Area 3 Weirs and Gates - Encroachment Permit
G3.40.10.1020	Area 3 Weirs and Gates - Utility Clearance	10	10	03-Nov-17	16-Nov-17	154	Area 3 Weirs and Gates - Utility Clearance
G3.40.10.1030	Area 3 Weirs and Gates - Field Exploration	10	10	17-Nov-17	04-Dec-17	154	Area 3 Weirs; and Gates - Field Exploration:
G3.40.10.1040	Area 3 Weirs and Gates - Lab Testing	20	20	28-Nov-17	26-Dec-17	154	☐: Area:3:Weirs and Gates:-Lab Testing
G3.40.10.1050	Area 3 Weirs and Gates - Analysis	20	20	12-Dec-17	10-Jan-18	154	☐: Area 3 Weirs and Gates + Analysis
G3.40.10.1060	Area 3 Weirs and Gates - Prepare Geotechnical Tech Memo	5	5	19-Dec-17	26-Dec-17	220	Area 3 Weirs and Gates - Prepare Geotechnical Tech Memo
G3.40.20.1000	Area 3 Weirs and Gates - Foundation Report	76	76	04-Jan-18	19-Apr-18	204	Area 3 Weirs and Gates - Foundation Report
G3.40.20.1010	Area 3Weirs and Gates - Prepare Preliminary Draft Foundation Report	15	15	04-Jan-18	24-Jan-18	154	🗓 Area 3Weirs and Gates - Prepare Preliminary, Draft Foundation Report
= C2 40 20 1040	Avec 2 Weive and Cates OC / C IV / Intendiceinline		-	0F lon 10	31-Jan-18	154	1 Area of Weight and Catha OC (CW/ Interdiscipling
G3.40.20.1040 G3.40.20.1050	Area 3 Weirs and Gates - QC / CJV / Interdiscipline Area 3 Weirs and Gates - Finalize Draft Foundation Report	5	5	25-Jan-18 01-Feb-18		154	I Area 3 Weirs and Gates - QC / QJV / Interdiscipline I Area 3 Weirs and Gates - Finalize Draft Foundation Report
G3.40.20.1060	Area 3 Weirs and Gates - Submit Draft Foundation Report to CJV	0	0	01-1 60-18	07-Feb-18	154	Area 3 Weirs and Gates - Submit Draft: Foundation: Report to CJV Area 3 Weirs and Gates - Submit Draft: Foundation: Report to CJV
G0.40.20.1000	Area o Well's and dates outsile Brait Foundation Report to out				07 1 05 10	104	The state of the s
G3.40.20.1070	Area 3 Weirs and Gates - CJV Document Processing	5	5	08-Feb-18	14-Feb-18	154	II. Area 3 Weirs and Gates - CJV Document Processing
G3.40.20.1080	Area 3Weirs and Gates - Submit Draft Foundation Report to CDOT	0	0		14-Feb-18	154	Area 3Weirsland Gates - Submit Draft Foundation Report to CDOT
G3.40.20.1090	Area 3 Weirs and Gates - CDOT Review - Draft Fdn. Report	15	15	15-Feb-18	07-Mar-18	154	□ Area 3 Weirs and Gates - CDOT Review - Draft Fdh. Report
G3.40.20.1100	Area 3 Weirs and Gates - Comment Resolution Meeting (Optional)	1	1	08-Mar-18	08-Mar-18	154	il Area 3 Weirs and Gates - Comment Resolution Meeting (Optional)
■ G3.40.30.1000	Area 3 Weirs and Gates - Address CDOT Comments	5	5	09-Mar-18	15-Mar-18	154	II Area 3 Weirs and Gates - Address CDOT Comments
G3.40.30.1010	Area 3 Weirs and Gates - Finalize Foundation Report	5	5	16-Mar-18	22-Mar-18	154	Area 3 Weirs and Gates: - Address GBO / Confinents Area 3 Weirs and Gates: - Finalize Foundation Report
G3.40.30.1040	Area 3 Weirs and Gates - QC / CJV / Interdiscipline	5	5	23-Mar-18	29-Mar-18	204	L Area;3; Weirs and Gates - QC / QJV / Interdiscipline
G3.40.30.1050	Area 3 Weirs and Gates - Submit Final Foundation Report to CJV	0	0		29-Mar-18	204	♦ 'Area:3' Weirs and Gates - 'Submit Final Foundation' Report to 'CJV'
	·						
G3.40.30.1060	Area 3 Weirs and Gates - CJV Document Processing	5	5	30-Mar-18	05-Apr-18	204	II ⊹Area 3 Weirs and Gates - CJV Document Processing
G3.40.30.1070	Area 3 Weirs and Gates - Submit Final Foundation Report to CDOT	0	0		05-Apr-18	204	◆ Area 3 Weirs and Gates - Submit Final Foundation Report to CDOT
= C0 40 00 4000	Avan 2 Waire and Catan CDOT Daview / Assault	10	10	06 4 10	10.4== 10	00.4	The Male Manage And Colors Opportunities And Andrews
G3.40.30.1080 Area 345 Node Building a	Area 3 Weirs and Gates - CDOT Review / Acceptance	10	10 116	06-Apr-18	19-Apr-18	204	Area 3 Weirs and Gates - CDOT Review / Acceptance:
GNB.70.1000	Node Building at I-70/Airport Geotech Fieldwork / Lab Analysis	116 45	45	03-Nov-17 03-Nov-17	19-Apr-18 10-Jan-18	254 254	Node Building at I-70/Airport Geptech Fieldwork / Lab Analysis
GIND./U.1000	11000 Dullotting at 1-1 0/71/14011 Geoleon I I blowork / Lab Ariatysis	45	43	0031101-17	10-0411-10	234	
GNB.70.1010	Node Building at I-70/Airport Encroachment Permit	10	10	03-Nov-17	16-Nov-17	254	10 Node Building at I-70/Airport - : - Encroachment Permit
GNB.70.1020	Node Building at I-70/Airport - Utility Clearance	10	10	03-Nov-17	16-Nov-17	254	1. Node Building at I-70/Airport:- Utility: Clearance
■ GNB.70.1030	Node Building at I-70/Airport - Field Exploration	10	10	17-Nov-17	04-Dec-17	254	☐ Node Building at I-70/Airport + Field Exploration
■ GNB.70.1040	Node Building at I-70/Airport - Lab Testing	20	20	28-Nov-17	26-Dec-17	254	□ Node Building at I-70/Airport - Lab Testing
■ GNB.70.1050	Node Building at I-70/Airport - Analysis	20	20	12-Dec-17	10-Jan-18	254	□ Node Building at I-70/Airport - Analysis
oining Lovel of Effect	Permaining Work						
aining Level of Effort	Remaining Work	CEI	VTR/	AL 70			Central 70
al Level of Effort	Critical Remaining Work						Front Range
al Work $lacktriangle$	◆ Milestone		Page 213 o Cfiltor: All				Mobility Croup

TASK filter: All Activities



	Activity Name	-	Rem Dur	Start	Finish	Float	2017 2018 2019 2020 2021 2022 20
GNB.70.1060	Node Building at I-70/Airport - Prepare Geotechnical Tech Memo	5	5	19-Dec-17	26-Dec-17	266	
■ GNB.70.1070	Node Building at I-70/Airport - Foundation Report	76	76	04-Jan-18	19-Apr-18	254	Node; Building at I-70/Airport; -; Fpundation Report;
GNB.70.1080	Node Building at I-70/Airport - Prepare Preliminary Draft Foundation Report	15	15	04-Jan-18	24-Jan-18	254	Node Building:at I-70/Airport - Prepare: PrelimInary Draft: Foundation Report:
- OND 70 1110	Nada Duilding at L70/Aimant OC / O N/ / Intentioning		-	05 lan 10	04 lan 10	054	N
GNB.70.1110 GNB.70.1120	Node Building at I-70/Airport - QC / CJV / Interdiscipline Node Building at I-70/Airport - Finalize Draft Foundation Report	5 5	5	25-Jan-18 01-Feb-18	31-Jan-18 07-Feb-18	254 254	I Node Building at I-70/Airport - QC / CJV:/ Interdiscipline I Node Building at I-70/Airport - Finalize Draft Foundation Report
GNB.70.1130	Node Building at I-70/Airport - Finalize Braft Foundation Report to CJV	0	0	01-1 60-10	07-Feb-18	254	# · · · · · · · · · · · · · · · · · · ·
	, , , , , , , , , , , , , , , , , , ,						
GNB.70.1140	Node Building at I-70/Airport - CJV Document Processing	5	5	08-Feb-18	14-Feb-18	254	I Node Building at I-70/Airport - CUV Document Processing
■ GNB.70.1150	Node Building at I-70/Airport - Submit Draft Foundation Report to CDOT	0	0		14-Feb-18	254	♦ Node Building at I-70/Airport - Submit Draft Foundation; Report to CDOT
■ GNB.70.1160	Node Building at I-70/Airport - CDOT Review - Draft Fdn. Report	15	15	15-Feb-18	07-Mar-18	254	. □ Node Building at I-70/Airport - CDOT Review - Draff Fdn; Report
GNB.70.1170	Node Building at I-70/Airport - Comment Resolution Meeting (Optional)	1	1	08-Mar-18	08-Mar-18	254	I Node Building at i-70/Airport - Comment Resolution Meeting (Optional)
GNB.70.1180	Node Building at I-70/Airport - Address CDOT Comments	5	5	09-Mar-18	15-Mar-18	254	II. Node:Building at I-70/Airport - Address CDOT Comments
■ GNB.70.1190	Node Building at I-70/Airport - Finalize Foundation Report	5	5	16-Mar-18	22-Mar-18	254	: II; Node: Building at I-70/Airport: :Finalize Foundation Report:
GNB.70.1220	Node Building at I-70/Airport - QC / CJV / Interdiscipline	5	5	23-Mar-18	29-Mar-18	254	ll: Node Building; at I-70/Airport - QC / CJV:/ Interdiscipline
GNB.70.1230	Node Building at I-70/Airport - Submit Final Foundation Report to CJV	0	0		29-Mar-18	254	♦ Node Building at I-70/Airport - Submit Final Foundation Report to CJV
■ GNB.70.1240	Node Building at I-70/Airport - CJV Document Processing	5	5	30-Mar-18	05-Apr-18	254	II Node Bùilding at il-70/Airport - CJV Document Processing
■ GNB.70.1250	Node Building at I-70/Airport - Submit Final Foundation Report to CDOT	0	0		05-Apr-18	254	♦ Node Building at i-70/Airport - Submit Final Foundation Report to CDOT
■ GNB.70.1260	Node Building at I-70/Airport - CDOT Review / Acceptance	10	10	06-Apr-18	19-Apr-18	254	□ Node Building at I-70/Airport - CDOT Review / Acceptance
Area 345 Drainage		161	161	07-May-18	24-Dec-18	374	
Area 345 - I-70 and CDOT	Roadways	146	146	07-May-18	03-Dec-18	78	
Area 345 - I-70 and CD0	OT Roadways Drainage Final (100% Level) Plan Package	102	102	07-May-18	28-Sep-18	78	
D3.08.20.1000	Area 345 I70 and CDOT Drainage - 100% Design	102	102	07-May-18	28-Sep-18	78	Area 345 I70 and CDOT Drainage - 100% Design
D3.08.20.1010	Area 345 I70 and CDOT Drainage - Prepare 100% Drainage Design	60	60	07-May-18	31-Jul-18	78	Area 345 170 and CDOT Drainage - Prepare 100% Drainage Design
D3.08.20.1020	Area 345 I70 and CDOT Drainage - Drawing Production (CADD)	60	60	07-May-18	31-Jul-18	88	Area 345 170 and CDOT Drainage - Drawing Production (CADD)
D3.08.20.1030	Area 345 I70 and CDOT Drainage - Special Provisions	20	20	03-Jul-18	31-Jul-18	78	☐ 'Area'345 170 and CDOT Drainage' - Special Provisions
D3.08.20.1040	Area 345 I70 and CDOT Drainage - 100% Plan Package	5	5	01-Aug-18	07-Aug-18	78	II Area 345 170 and CDOT Drainage - 100% Plan Package:
D3.08.20.1070	Area 345 I70 and CDOT Drainage - QC / CJV / Interdiscipline	5	5	08-Aug-18	14-Aug-18	78	III. Area 345:170 and CDOT Drainage - QC / CJV/ Interdiscipline
D3.08.20.1080	Area 345 I70 and CDOT Drainage - Finalize 100% Design	5	5	15-Aug-18	21-Aug-18	78	
D3.08.20.1090	Area 345 I70 and CDOT Drainage - Submit Final (100% Level) Plan Package to CJV	0	0		21-Aug-18	78	→ Area 345 I70 and CDOT Drainage - Submit Final (100% Level) Plan Package to CJV
■ D3.08.20.1100	Area 345 I70 and CDOT Drainage - CJV Document Processing	5	5	22-Aug-18	28-Aug-18	78	II Area 345 i70 and CDOT Drainage - CJV Document Processing
■ D3.08.20.1110	Area 345 I70 and CDOT Drainage - Submit Final (100% Level) Plan Package to CDOT	0	0		06-Sep-18	78	◆ Aréa 345 170 and CDOT Drainage - Submit Final (100% Level) Plan Package to CDOT
D3.08.20.1120	Area 345 I70 and CDOT Drainage - CDOT 100% Review	15	15	07-Sep-18	27-Sep-18	78	☐ Area 345 l70 and CDOT Drainage - CDOT 100% Review
D3.08.20.1130	Area 345 I70 and CDOT Drainage - Comment Resolution Meeting (Mandatory)	1	1	28-Sep-18	28-Sep-18	78	Area 345 I70 and CDOT Drainage - Comment Resolution Meeting (Mandatory)
Area 345 - I-70 and CD0	OT Roadways Drainage Release for Construction (RFC)	49	49	24-Sep-18	03-Dec-18	78	
D3.08.30.1000	Area 345 I70 and CDOT Drainage - Release for Construction (RFC)	49	49	24-Sep-18	03-Dec-18	78	Area 345 170 and CDOT Drainage - Release for Construction (RFC)
D3.08.30.1010	Area 345 I70 and CDOT Drainage - Design/Drawings Revisions	10	10	24-Sep-18	05-Oct-18	78	I Area 345 170 and ¢⊅o⊤ Drainage - Design/Drawings;Revisions
D3.08.30.1020	Area 345 I70 and CDOT Drainage - Update Special Provisions	5	5	01-Oct-18	05-Oct-18	78	Area 345 170 and CDOT Drainage - Update Special Provisions
D3.08.30.1030	Area 345 I70 and CDOT Drainage - RFC Documents	3	3	08-Oct-18	10-Oct-18	78	I Area 345 I70 and CDOT Drainage - RFC Documents
D3.08.30.1060	Area 345 I70 and CDOT Drainage - QC / CJV / Interdiscipline	5	5	11-Oct-18	17-Oct-18	78	II. Area 345 170 and CDOT Drainage + QC / CJV / Interdiscipline
D3.08.30.1070	Area 345 I70 and CDOT Drainage - Finalize RFC Package	5	5	18-Oct-18	24-Oct-18	78	II: Area 345 l70 and CDOT Drainage - Finalize RFC Package
D3.08.30.1080	Area 345 I70 and CDOT Drainage - Release for Construction (RFC) Submittal to CJV	0	0		24-Oct-18	78	◆ Area 345 l70 and CDOT Drainage - Release for Construction (RFC) Submittal to CJV
D3.08.30.1090	Area 345 I70 and CDOT Drainage - CJV Document Processing	5	5	25-Oct-18	31-Oct-18	78	Area 345 I70 and CDOT Drainage - CJV Document Processing
D3.08.30.1100	Area 345 Local Streets Drainage - Release for Construction (RFC) Submittal to CDOT	0	0		31-Oct-18	78	◆ Area 345 L
■ D3.08.30.1110	Area 345 I70 and CDOT Drainage - CDOT RFC Review	15	15	01-Nov-18	21-Nov-18	78	Area 345 170 and CDOT Drainage - CDOT RFC Review

◆ Milestone

Page 214 of 399 TASK filter: All Activities



	Activity Name	Orgl Dur	Rem Dui	r Start	Finish	Total Float 20	
D3.08.30.1120	Area 345 I70 and CDOT Drainage - Comment Resolution Meeting	1	1	26-Nov-18	26-Nov-18	78	t Area;345 170 and CDOT: Drainage;- Comment Resolution; Meeting:
D3.08.30.1130	Area 345 I70 and CDOT Drainage - Acceptance	0	0		26-Nov-18	78	♦ Area;345 170 and CDOT, Drainage - Acceptance
D3.08.30.1140	Area 345 I70 and CDOT Drainage - Final	5	5	27-Nov-18		78	Area 345 170 and CDOT Drainage - Final:
D3.08.30.1150	Area 345 I70 and CDOT Drainage - RFC Documents to Field	0	0		03-Dec-18	78	◆ Area 345 170 and CDOT Drainage - RFC Documents to Field
Area 345 - Local Streets Drain		161	161	07-May-18	24-Dec-18	180	
	rainage Final (100% Level) Plan Package	102	102	07-May-18		195	
D3.10.20.1000	Area 345 Local Streets Drainage - 100% Design	102	102	07-May-18		195	:Area;345 Local;Streets Drainage;-:100% Design
D3.10.20.1010	Area 345 Local Streets Drainage - Prepare 100% Drainage Design	60	60	07-May-18	· ·	195	Area:345 Local:Streets Drainage:-Prepare 100% Drainage: Design
D3.10.20.1020	Area 345 Local Streets Drainage - Drawing Production (CADD)	60	60	07-May-18	31-Jul-18	205	: Area:345 Local:Streets Drainage: Drawing Production (CADD)
D3.10.20.1030	Area 345 Local Streets Drainage - Special Provisions	20	20	03-Jul-18	31-Jul-18	195	☐ Area:345 Local Streets Drainage:- Special Provisions
D3.10.20.1040	Area 345 Local Streets Drainage - 100% Plan Package	5	5	01-Aug-18	07-Aug-18	195	II Aréa 345 Local Streets Drainage - 100% Plan Package:
■ D3.10.20.1070	Area 345 Local Streets Drainage - QC / CJV / Interdiscipline	5	5	08-Aug-18	14-Aug-18	195	JI Areá 345 Local Streets Drainage - QC / ÇJV/ Interdiscipline
■ D3.10.20.1080	Area 345 Local Streets Drainage - Finalize 100% Design	5	5	15-Aug-18	21-Aug-18	195	II. Area 845 Local Streets Drainage - Finalize 100% Design
D3.10.20.1090	Area 345 Local Streets Drainage - Submit Final (100% Level) Plan Package to CJV	0	0		21-Aug-18	195	♦ Area 345 Local Streets Drainage - Submit Final (100% Level) Plan Package to CJV
D3.10.20.1100	Area 345 Local Streets Drainage - CJV Document Processing	5	5	22-Aug-18	28-Aug-18	195	II: Area 345 Local Streets Drainage: - CJV Document Processing
D3.10.20.1110	Area 345 Local Streets Drainage - Submit Final (100% Level) Plan Package to CDOT	0	0		06-Sep-18	195	♦ Area 345 Local Streets Drainage - Submit Final (100% Level) Plan Package to CDOT
D3.10.20.1120	Area 345 Local Streets Drainage - CDOT 100% Review	15	15	07-Sep-18	27-Sep-18	195	□ Area;345 Local Streets Drainage - CDOT 100% Review
D3.10.20.1130	Area 345 Local Streets Drainage - Comment Resolution Meeting (Mandatory)	1	1	28-Sep-18	28-Sep-18	195	I :Area: 345 Local:Streets Drainage - Comment Resolution:Meeting (Mandatory)
Area 345 - Local Streets Dr	ainage Release for Construction (RFC)	64	64	24-Sep-18	24-Dec-18	180	
D3.10.30.1000	Area 345 Local Streets Drainage - Release for Construction (RFC)	64	64	24-Sep-18	24-Dec-18	180	Area 345 Local Streets Drainage - Release for Construction (RFC)
D3.10.30.1010	Area 345 Local Streets Drainage - Design/Drawings Revisions	10	10	24-Sep-18	05-Oct-18	195	□ Area 345 Local Streets Drainage: Design/Drawings:Revisions
D3.10.30.1020	Area 345 Local Streets Drainage - Update Special Provisions	5	5	01-Oct-18	05-Oct-18	195	Aréa 345 Local Streets Drainage - Update Special Provisions
= D3 10 30 1030	Area 345 Local Streets Drainage - RFC Documents		-	08-Oct-18	10 Oct 10	195	Il Area 345 Local Streets Drainage - RFC Documents
D3.10.30.1030		3	3		10-Oct-18		
D3.10.30.1060	Area 345 Local Streets Drainage - QC / CJV / Interdiscipline	5	5	11-Oct-18	17-Oct-18	195	II. Area 345 Local Streets Drainage - QC / CJV / Interdiscipline
■ D3.10.30.1070	Area 345 Local Streets Drainage - Finalize RFC Package	5	5	18-Oct-18	24-Oct-18	195	II Area 345 Local Streets Drainage - Finalize RFC Package
D3.10.30.1080	Area 345 Local Streets Drainage - Release for Construction (RFC) Submittal to CJV	0	0		24-Oct-18	195	♦ Area 345 Local Streets Drainage - Release for Construction (RFC) Submittal to CJV
D3.10.30.1090	Area 345 Local Streets Drainage - CJV Document Processing	5	5	25-Oct-18	31-Oct-18	195	Area 345 Local Streets Drainage: - CUV Document Processing
D3.10.30.1100	Area 345 Local Streets Drainage - Release for Construction (RFC) Submittal to CDOT	0	0	96 Nov. 19	31-Oct-18	195	♦ Area 345 Local Streets Drainage: Release for Construction (RFC) Submittal to CDΦT
D3.10.30.1110	Area 345 Local Streets Drainage - CDOT RFC Review	15	15	26-Nov-18	14-Dec-18	180	
D3.10.30.1120	Area 345 Local Streets Drainage - Comment Resolution Meeting	1	1	17-Dec-18	17-Dec-18	180	I. Area 345 Local Streets Drainage - Comment Resolution Meeting
D3.10.30.1130	Area 345 Local Streets Drainage - Acceptance	0	0	10.5	17-Dec-18	180	Area 345 Local Streets Drainage - Acceptance
■ D3.10.30.1140	Area 345 Local Streets Drainage - Final	5	5	18-Dec-18	24-Dec-18	180	Il Area 345 Local Streets Drainage - Final
D3.10.30.1150	Area 345 Local Streets Drainage - RFC Documents to Field	0	0		24-Dec-18	180	◆ Area 345 Local Streets Drainage - RFC Documents to Field
Area 345 - Interim Drainage Re		106	106	07-May-18	04-Oct-18	86	
Area 345 - Interim Drainage	•	48	48	07-May-18	13-Jul-18	86	
D3.01.20.1000	Area 345 Interim Drainage - Area 3 - Interim Drainage Report 100% Submittal	48	48	07-May-18	13-Jul-18	86	Area 345 Interim Drainage - Area 3 - Interim Drainage Report 100% Submittal
D3.01.20.1010	Area 345 Interim Drainage - Prepare 100% Interim Drainage Report Area 345 Interim Drainage - QC / CJV / Interdiscipline	20 5	5	07-May-18 05-Jun-18	04-Jun-18 11-Jun-18	86	: □ : Area 345 Interim: Drainage : Prepare 100% Interim Drainage: Report 1 Area 345 Interim Drainage: - Q:C:/ C:JV / Interdiscipline:
D3.01.20.1020	Area 345 Interim Drainage - QC / CSV / Interdiscipline Area 345 Interim Drainage - Finalize	3	2	12-Jun-18	14-Jun-18	86	Area 345 Interim Drainage - Go, 7550 / Interoscipline
D3.01.20.1060	Area 345 Interim Drainage - Finalize Area 345 Interim Drainage - Draft Drainage Report Submittal	0	0	12-0011-10	14-Jun-18	06	Area 345 Interim Drainage - Draft Drainage Report Submittal
	, , , , , , , , , , , , , , , , , , ,	-	-	15 1 10		00	
D3.01.20.1070	Area 345 Interim Drainage - CJV Document Processing	5	5	15-Jun-18	21-Jun-18	86	II Area 345 Interim Drainage - CJV Document Processing
D3.01.20.1080	Area 345 Interim Drainage - Submit Draft 100% Interim Drainage Report to CDOT / COD	0	0	20 him 40	21-Jun-18	86	★ Area 345 Interim Drainage - Submit Draft 100% Interim Drainage Report to CDOT:/ COD
D3.01.20.1090	Area 345 Interim Drainage - CDOT / COD Review - 100%	15	15	22-Jun-18	13-Jul-18	90	□ Area 345 Interim Drainage - CDOT/ COD/Review - 100%
D3.01.20.1100	Area 345 Interim Drainage - Comment Resolution Meeting (Optional)	1	1	13-Jul-18	13-Jul-18	86	II Ārea 345 Interim Drainage - Comment Resolution Meeting (Optional)
Area 345 - Interim Drainage		58	58	16-Jul-18	04-Oct-18	86	Note of the business of the bu
D3.01.30.1000	Area 345 Interim Drainage - Release for Construction (RFC)	58	58	16-Jul-18	04-Oct-18	86	Aréa 345 Interim Dráinagé - Réléase for Construction (RFC)
· ·	Remaining Work Critical Remaining Work			AL 70			Central 70
al Work ♦ ♦ N	/lilestone	P	age 215 (ot 399			Front Range

	Activity Name	Orgi Dui	Rem Dur	Start	Finish	Float 2017	2018 2019 2020 2021 2022 2023
D3.01.30.1010	Area 345 Interim Drainage - Incorporate Comments / Revise Interim Drainage Report	10	10	16-Jul-18	27-Jul-18	86	Area:345 Interim Drainage - Incorporate: Comments / Revise Interim: Drainage Report:
D3.01.30.1020	Area 345 Interim Drainage - QC / CJV / Interdiscipline	5	5	30-Jul-18	03-Aug-18	86	I ;Area 345 Interim;Drainage - QC / CJV./:Interdiscipline;
D3.01.30.1050	Area 345 Interim Drainage - Finalize	3	3	06-Aug-18	08-Aug-18	86	I Area 345 Interim Drainage - Finalize
D3.01.30.1060	Area 345 Interim Drainage - Interim Drainage Report RFC Submittal	0	0		08-Aug-18	86	♦ Area 345 Interim Drainage - Interim Drainage Report RFC Submittal
D3.01.30.1070	Area 345 Interim Drainage - CJV Document Processing	5	5	09-Aug-18	15-Aug-18	86	I Area 345 Interim Drainage - CUV Document Processing
D3.01.30.1080	Area 345 Interim Drainage - Submit Draft Final Drainage Report to CDOT /	0	0		15-Aug-18	86	◆ Area 345 Interim Drainage - Submit Draft Final Drainage Report to CDOT / COD
	COD						
■ D3.01.30.1090	Area 345 Interim Drainage - CDOT / COD Review - RFC	15	15	16-Aug-18	06-Sep-18	86	🔲 Aréa 345 Interim Dráinage - CDOT / COD Review - RFC
D3.01.30.1100	Area 345 Interim Drainage - Comment Resolution Meeting (Optional)	1	1	06-Sep-18	06-Sep-18	86] Area 345 Interim Drainage + Comment Resolution Meeting (Optional)
D3.01.30.1110	Area 345 Interim Drainage - Incorporate Comments / Revise Interim Drainage Report (RFC)	5	5	07-Sep-18	13-Sep-18	86	II. Area 345 Interim Drainage - Incorporate Comments / Revise Interim Drainage Report (RFC)
D3.01.30.1120	Area 345 Interim Drainage - Interim Drainage Report RFC Submittal	0	0		13-Sep-18	86	◆ Area 345 Interim Drainage - Interim Drainage Report RFC Submittal
D3.01.30.1120	Area 343 interim Drainage - interim Drainage Report NFC Submittal	U	U		13-3ep-16	00	A vied 343 intellit prantage - intellitrorantage reportario Suprimital
D3.01.30.1130	Area 345 Interim Drainage - CJV Document Processing	5	5	14-Sep-18	20-Sep-18	86	I. Area 345 Interim Drainage - OJV Document Processing
D3.01.30.1140	Area 345 Interim Drainage - Submit Interim Drainage Report (RFC) to CDOT /	0	0	14 OCP 10	20-Sep-18	86	♦ Area 345 Interim Drainage: Submit Interim Drainage; Report (RFC) to CDOT; / COD
D 0.01.00.1140	COD	0	O		20 OCP 10	99	• incurred the incurred section of the incurred sectin
D3.01.30.1150	Area 345 Interim Drainage - CDOT / COD Approval - Interim Drainage Report	10	10	21-Sep-18	04-Oct-18	86	D :Area 345 Interim; Drainage + CDOT / COD Approval; - Interim Drainage; Report (RFC
	(RFC)	-					
D3.01.30.1160	Area 345 Interim Drainage - Interim Drainage Report (RFC) Approval	0	0		04-Oct-18	86	. ♦ Area 345 Interim:Drainage + Interim Drainage Report (RFC) Approval:
Area 345 - Interim Water Qu	ality Report	106	106	07-May-18	04-Oct-18	429	
Area 345 - Interim Water	Quality Report - 100% Submittal	48	48	07-May-18	13-Jul-18	429	
D3.02.20.1000	Area 345 Interim Water - Area 3 - Interim Water Quality Report 100% Submittal	48	48	07-May-18	13-Jul-18	429	: Area 345 Interim Water -: Area 3:- Interim Water Quality Report 100% Submittal:
■ D3.02.20.1010	Area 345 Interim Water - Prepare 100% Interim Water Quality Report	20	20	07-May-18	04-Jun-18	429	☐ Area 345 Interim Water - Prepare 100% Interim Water Quality Report
— D0 00 00 1000	Avec 045 Interior Mater, 00 / 0 IV / Interestination			05 h = 10	44 1 40	400	
D3.02.20.1020	Area 345 Interim Water - QC / CJV / Interdiscipline	5	5	05-Jun-18	11-Jun-18	429	1 Area 345 Interim Water - QC / CJV / Interdiscipline
D3.02.20.1050	Area 345 Interim Water - Finalize	3	3	12-Jun-18	14-Jun-18	429	I Area 345 Interim Water - Finalize
D3.02.20.1060	Area 345 Interim Water - Draft Water Quality Report Submittal	0	0		14-Jun-18	429	♦ Area 345 Interim Water - Draft Water Quality Report Submittal
■ D3.02.20.1070	Area 345 Interim Water - CJV Document Processing	5	5	15-Jun-18	21-Jun-18	429	I. Area 345 Interim Water - CJV Document Processing
D3.02.20.1070	Area 345 Interim Water - Submit Draft 100% Interim Water Quality Report to	0	0	13-0011-10	21-Jun-18	429	◆ Area 345 Interim Water - Submit Draft 100% Interim Water Quality Report to CDOT / COD
D3.02.20.1000	CDOT / COD	0	U		21-0011-10	423	Rich 370 Mater 300 M. Drait, 100 & Merilli Mater Spaniy, report to 555.7 335
■ D3.02.20.1090	Area 345 Interim Water Quality Report - CDOT / COD Review - 100%	15	15	22-Jun-18	13-Jul-18	429	☐ : Area 345 Interim Water Quality Report - CDOT / COD Review - 1,00%
_							
■ D3.02.20.1100	Area 345 Interim Water - Comment Resolution Meeting (Optional)	1	1	13-Jul-18	13-Jul-18	429	II. Area 345; Interim Water, - Comment: Resolution Meeting (Optional)
_							
	Quality Report - RFC Submittal	58	58	16-Jul-18	04-Oct-18	429	
D3.02.30.1000	Area 345 Local Streets Drainage - Release for Construction (RFC)	58	58	16-Jul-18	04-Oct-18	429	: Area 345 Local Streets Drainage: Release for Construction (RFC)
D0 00 00 1010	4 0/51 · · · · · · · · · · · · · · · · · · ·	- 10	40	40.1.140	07.1.10	400	
D3.02.30.1010	Area 345 Interim Water - Incorporate Comments / Revise Interim Water Quality Report	10	10	16-Jul-18	27-Jul-18	429	Area:345 Interim Water - Incorporate Comments:/ Revise Interim Water: Quality Report:
■ D3.02.30.1020	Area 345 Interim Water - QC / CJV / Interdiscipline	5	5	30-Jul-18	03-Aug-18	429	I Area 345 Interim: Water: - QC://CJV / Interdiscipline
D3.02.30.1050	Area 345 Interim Water - QC / C3V / Interdiscipline Area 345 Interim Water - Finalize	3	3	06-Aug-18	03-Aug-16 08-Aug-18	429	Area 345 Interim Water - QC/ GSV / Interiorscipline
	Area 345 Interim Water - Finalize Area 345 Interim Water - Interim Water Quality Report RFC Submittal	0		06-Aug-16		429	
D3.02.30.1060	Area 345 interim water - interim water Quality Report APC Submittal	U	0		08-Aug-18	429	♦ Area 345 Interim Water - Interim Water Quality Report RF¢ Submittal
■ D3.02.30.1070	Area 345 Interim Water - CJV Document Processing	5	5	09-Aug-18	15-Aug-18	429	I Area 345 Interim Water - CJV Document Processing
D3.02.30.1080	Area 345 Interim Water - Submit Draft Final Water Quality Report to CDOT /	0	0	oo nag io	15-Aug-18	429	◆ Area 345 Interim Water - Submit Draft Final Water Quality Report to CDOT / COD
	COD				107.09.10		
■ D3.02.30.1090	Area 345 Interim Water Quality - CDOT / COD Review - RFC	15	15	16-Aug-18	06-Sep-18	429	🗓 Area 345 Interim Water Quality - QDQT/ CQD Review - RFC
D3.02.30.1100	Area 345 Interim Water - Comment Resolution Meeting (Optional)	1	1	06-Sep-18	06-Sep-18	429	1 Area 345 Interim; Water - Comment Resolution; Meeting; (Optional);
D3.02.30.1110	Area 345 Interim Water - Incorporate Comments / Revise Interim Water Quality	5	5	07-Sep-18	13-Sep-18	429	II. Area 345; Interim Water - Incorporate Comments / Revise Interim Water Quality:Report (RFC)
	Report (RFC)						
D3.02.30.1120	Area 345 Interim Water - Interim Water Quality Report RFC Submittal	0	0		13-Sep-18	429	
D3.02.30.1130	Area 345 Interim Water - CJV Document Processing	5	5	14-Sep-18	20-Sep-18	429	I. Area 345 Interim Water - CJV Document Processing
D3.02.30.1140	Area 345 Interim Water - Submit Interim Water Quality Report (RFC) to CDOT / COD	0	0		20-Sep-18	429	◆ Area 345 Interim Water - Submit Interim Water Quality Report (RFC) to CDOT / COD
— D2 00 20 1150		10	10	01 Con 10	04.0 - 40	400	10 My Agriph Mather COOT! COO Mandra and I before the Mandra Country Country
D3.02.30.1150	Area 345 Interim Water - CDOT / COD Approval - Interim Water Quality Report (RFC)	10	10	21-Sep-18	04-Oct-18	429	II :Area 345 Interim:Water:- CDOT / COD Approval - Interim Water Quality:Report (RFC)
and the second s	1 -7						<u> </u>

◆ Milestone

Page 216 of 399 TASK filter: All Activities



)		Activity Name	Orgl Dur	Rem Dur	Start	Finish	Total Float	017 2018 2019 2020 2021 2022 2023 2024
						21212		
	D3.02.30.1160	Area 345 Interim Water - Interim Water Quality Report (RFC) Approval	0	0		04-Oct-18	429	Area 345 Interim Water - Interim Water Quality Report (RFC) Approval:
	Area 345 - Temporary Drainag	e Plans - Phase 1	106	106	07-May-18	04-Oct-18	47	
	Area 345 - Temporary Drain	nage Plans - Phase 1 - 100% Submittal	48	48	07-May-18	13-Jul-18	47	
	D3.11.20.1000	Area 345 Phase 1 Temp Drainage	48	48	07-May-18	13-Jul-18	47	Area 345 Phase 1 Temp Drahage
	D3.11.20.1010	Area 345 Phase 1 Temp Drainage - Prepare 100% Temporary Drainage Plans - Phase 1	20	20	07-May-18	04-Jun-18	47	□ Aréa 345 Phase 1 Temp Drainage - Prepare 100% Temporary Drainage Plans - Phase 1
	■ D3.11.20.1020	Area 345 Phase 1 Temp Drainage - QC / CJV / Interdiscipline	5	5	05-Jun-18	11-Jun-18	47	II Area 345 Phase 1 Temp Dranage - QC / CJV / Interdscipline
	D3.11.20.1050	Area 345 Phase 1 Temp Drainage - Finalize	3	3	12-Jun-18	14-Jun-18	47	il Area 345 Phase 1, Temp Drahage - Finalize
	D3.11.20.1060	Area 345 Phase 1 Temp Drainage - Temporary Drainage Plans - Phase 1, Submittal	0	0		14-Jun-18	47	♦ Area 345 Phase 1 Temp Drainage - Temporary Drainage Plans - Phase 1, Submittal
	D3.11.20.1070	Area 345 Phase 1 Temp Drainage - CJV Document Processing	5	5	15-Jun-18	21-Jun-18	47	II. Area 345 Phase 1 Temp Drainage - CJV Document Processing
	D3.11.20.1080	Area 345 Phase 1 Temp Drainage - Submit Temporary Drainage Plans - Phase 1 to CDOT / COD	0	0		21-Jun-18	47	♦ Area 345 Phase 1 Temp Drainage - Submit Tempprary Drainage Plans - Phase 1 to CDOT / COD
	D3.11.20.1090	Area 345 Phase 1 Temp Drainage - CDOT / COD Review - 100%	15	15	22-Jun-18	13-Jul-18	47	☐: Area 345 Phase:1 Temp Drainage:-:CDOT:/ COD;Review - 100%
	D3.11.20.1100	Area 345 Phase 1 Temp Drainage - Comment Resolution Meeting (Optional)	1	1	13-Jul-18	13-Jul-18	47	:I: Area 345:Phase:1:Temp Drainage:-:Comment:Resolution Meeting:(Optional)
	Area 345 - Temporary Drain	nage Plans - Phase 1 - RFC Submittal	58	58	16-Jul-18	04-Oct-18	47	
	D3.11.30.1000	Area 345 Phase 1 Temp Drainage - Area 3 - Tempor ary Drainage Plans - Phase 1 RFC Submittal	58	58	16-Jul-18	04-Oct-18	47	Area 345 Phase 1 Temp Drainage:- Area 3 - Temporary Drainage Plans - Phase:1RFC Submittal
	D3.11.30.1010	Area 345 Phase 1 Temp Drainage - Incorporate Comments/ Revise Temporary Drainage Plans - Phase 1	10	10	16-Jul-18	27-Jul-18	47	II. Area:345 Phase 1 Temp:Drainage ⊢ Incorporate Comments/ Revise:Temporary Drainage Plans - Phase 1
	D3.11.30.1020	Area 345 Phase 1 Temp Drainage - QC / CJV / Interdiscipline	5	5	30-Jul-18	03-Aug-18	47	Area 345 Phase 1 Temp Drainage;- QC // CUV / Interdiscipline
	D3.11.30.1050	Area 345 Phase 1 Temp Drainage - Finalize	3	3	06-Aug-18	08-Aug-18	47	I Aréa 345 Phase 1 Témp Drahage - Finalize
	D3.11.30.1060	Area 345 Phase 1 Temp Drainage - Temporary Drainage Plans - Phase 1, RFC Submittal	0	0		08-Aug-18	47	→ Area 345 Phase 1 Temp Drainage - Temporary Drainage Plans - Phase 1, RFC Submitta
	D3.11.30.1070	Area 345 Phase 1 Temp Drainage - CJV Document Processing	5	5	09-Aug-18	15-Aug-18	47	II Area 345 Phase: 1 Temp Dranage - GJV Dodument Processing
	D3.11.30.1080	Submit Temporary Drainage Plans - Phase 1, RFC to CDOT / COD	0	0		15-Aug-18	47	◆ Submit Temporary Drainage Plans-: Phase: 1, R FC to CDOT / COD
	D3.11.30.1090	Area 345 Phase 1 Temp Drainage - CDOT / COD Review - RFC	15	15	16-Aug-18	06-Sep-18	47	☐ Aréa 345 Phase 1 Temp Drainage - CDOT/ COD Review - RFC
	D3.11.30.1100	Area 345 Phase 1 Temp Drainage - Comment Resolution Meeting (Optional)	1	1	06-Sep-18	06-Sep-18	47	I Area 345 Phase I Temp Drainage - Comment Resolution Meeting (Optional)
	D3.11.30.1110	Incorporate Comments / Revise Temp Drainage Plans - Phase 1 (RFC)	5	5	07-Sep-18	13-Sep-18	47	II Incorporate Comments / Revise Temp Drainage Plans - Phase 1 (RFC)
	D3.11.30.1120	Area 345 Phase 1 Temp Drainage - Temporary Drainage Plans - Phase 1, RFC Submittal	0	0		13-Sep-18	47	♦ Area 345 Phase 1 Temp Dranage - Temporary Drainage Plans - Phase 1, RFC Submittal
	D3.11.30.1130	Area 345 Phase 1 Temp Drainage - CJV Document Processing	5	5	14-Sep-18	20-Sep-18	47	II. Area 345 Phase 1 Temp Dranage - CJV Document Processing
	D3.11.30.1140	Submit Temporary Drainage Plans - Phase 1, (RFC) to CDOT / COD	0	0		20-Sep-18	47	S
	D3.11.30.1150	CDOT / COD Approval - Temporary Drainage Plans - Phase 1, Stage 1 (RFC)	10	10	21-Sep-18	04-Oct-18	47	II CDOT. / COD Approval - Temporary Drámage Plans - Phase 1, Stage 1, (RFC);
	D3.11.30.1160	Area 3 Temporary Drainage Plans - Phase 1 (RFC) Approval	0	0		04-Oct-18	47	Area 3 Temporary Drainage Plans - Phase 1 (RFC) Approval
	📥 Area 345 - Temporary Drainage	e Plans - Phase 2	106	106	07-May-18	04-Oct-18	130	
	Area 345 - Temporary Drain D3.12.20.1000	nage Plans - Phase 2 - 100% Submittal Area 345 Phase 2 Temp Drainage - Area 3 - Temporary Drainage Plans - Phase	48 48	48 48	07-May-18 07-May-18	13-Jul-18 13-Jul-18	130 130	Area 345 Phase 2 Temp Drahage - Area 3 - Temporary Drahage Plans - Phase 2 100% Submittal
	D3.12.20.1010	2 100% Submittal Area 345 Phase 2 Temp Drainage - Prepare 100% Temporary Drainage Plans -	20	20	07-May-18	04-Jun-18	130	. ☐ Area 345 Phase 2 Temp Drainage;- Prepare :100% Temporary:Drainage Plans;- Phase 2
	D2 12 20 1020	Phase 2 Area 345 Phase 2 Temp Drainage - QC / CJV / Interdiscipline		5	05 lun 10	11 lun 10	130	1 Arba 345 Phada 2 Tama Ditahada COC / C N/ / Intervitorialist
	D3.12.20.1020 D3.12.20.1050	Area 345 Phase 2 Temp Dranage - QC / CJV / Interdscipine Area 345 Phase 2 Temp Dranage - Finalize	5 3	3	05-Jun-18	11-Jun-18	130	1 Area 345 Phase 2 Temp Dranage - QC / CJV / Interdiscipline
	D3.12.20.1060	Area 345 Phase 2 Temp Drainage - Finalize Area 345 Phase 2 Temp Drainage - Temporary Drainage Plans - Phase 2 Submittal	0	0	12-Jun-18	14-Jun-18 14-Jun-18	130	★ Area 345 Phase 2 Temp Drainage - Temporary Drainage Plans - Phase 2 Submittal
	D3.12.20.1070	Area 345 Phase 2 Temp Drainage - CJV Document Processing	5	5	15-Jun-18	21-Jun-18	130	II. Area 345 Phase 2 Temp Diranage - C.W. Document Processing
	D3.12.20.1080	Area 345 Phase 2 Temp Drainage - Submit Temporary Drainage Plans - Phase 2 to CDOT / COD	0	0		21-Jun-18	130	♦ Area 345 Phase 2 Temp Dranage - Şubmit Temporary Drainage Plans - Phase 2 to CDOT / COD
	D3.12.20.1090	Area 345 Phase 2 Temp Drainage - CDOT / COD Review - 100%	15	15	22-Jun-18	13-Jul-18	130	☐ Area 345 Phase 2 Temp Dranage - CDOT/ COD Review - 100%
	D3.12.20.1100	Area 345 Phase 2 Temp Drainage - Comment Resolution Meeting (Optional)	1	1	13-Jul-18	13-Jul-18	130	Il Area 345 Phase 2 Temp Dranage - Comment Resolution Meeting (Optional)
Rer	maining Level of Effort R	Remaining Work	CEN	ITD/	AL 70			Central 70
Acti	ual Level of Effort	Critical Remaining Work						
Acti	ual Work ♦ ♦ M	Milestone		age 217 o				Front Range
AUL	₩ ¥ IV		TASK	filter: All	Activities			Mobility Group

		Activity Name	Orgl Dur	Rem Dur	Start	Finish	Total Float 2	
	Area 345 - Temporary D	Prainage Plans - Phase 2 - RFC Submittal	58	58	16-Jul-18	04-Oct-18	130	
	D3.12.30.1000	Area 3 - Temporary Drainage Plans - Phase 2 RFC Submittal	58	58	16-Jul-18	04-Oct-18	130	: Area 3 - Temporary Drainage Plans - Phase 2 RF C Submittal
	D3.12.30.1010	Area 345 Phase 2 Temp Drainage - Incorporate Comments / Revise Temporary Drainage Plans - Phase 2	10	10	16-Jul-18	27-Jul-18	130	🖟 Area 345 Phase 2 Temp Dráinaige - Incorporate Comments/ Revise Temporary Drainage Plans - Phase 2
	D3.12.30.1020	Area 345 Phase 2 Temp Drainage - QC / CJV / Interdiscipline	5	5	30-Jul-18	03-Aug-18	130	II. Area 345 Phase 2 Temp Dranage - QC / CJV / Interdiscipline
	D3.12.30.1050	Area 345 Phase 2 Temp Drainage - Finalize	3	3	06-Aug-18	08-Aug-18	130	II. Arėa 345 Phase 2 Temp Dranage - Finalizė
	D3.12.30.1060	Area 345 Phase 2 Temp Drainage - Temporary Drainage Plans - Phase 2 RFC Submittal	0	0		08-Aug-18	130	♦ Area 345 Phase 2 Temp Dranage - Temporary Drainage Plans - Phase 2 RFC Submittal
	■ D3.12.30.1070	Area 345 Phase 2 Temp Drainage - CJV Document Processing	5	5	09-Aug-18	15-Aug-18	130	I : Area 345 Phase 2 Temp Dranage - GJV Document Processing
	■ D3.12.30.1080	Area 345 Phase 2 Temp Drainage - Submit Temporary Drainage Plans - Phase 2 RFC to CDOT / COD	0	0		15-Aug-18	130	♦ Area 345 Phase 2 Temp Drainage - Submit Temporary Drainage Plans - Phase 2 RFC to CDOT / COD
	D3.12.30.1090	Area 345 Phase 2 Temp Drainage - CDOT / COD Review - RFC	15	15	16-Aug-18	06-Sep-18	130	III : Area 345 Phase 2 Temp Dranage - CDOT / COD Review - RFC
	■ D3.12.30.1100	Area 345 Phase 2 Temp Drainage - Comment Resolution Meeting (Optional)	1	1	06-Sep-18	06-Sep-18	130) : Area 345 Phase 2 Temp Dranage - Comment Resolution Meeting (Optional):
	☐ D3.12.30.1110	Area 345 Phase 2 Temp Drainage - Incorporate Comments / Revise Temp Drainage Plans - Phase 2 (RFC)	5	5	07-Sep-18	13-Sep-18	130	II. Area 345; Phase 2. Temp Drainage -; Incorporate Comments /; Revise Temp Drainage Plans:- Phase 2. (RFC)
	■ D3.12.30.1120	Area 345 Phase 2 Temp Drainage - Temporary Drainage Plans - Phase 2 RFC Submittal	0	0		13-Sep-18	130	◆ Area 345; Phase 2:Temp Drainage - Temporary Drainage: Plans - Phase 2 RFC Submittal
	D3.12.30.1130	Area 345 Phase 2 Temp Drainage - CJV Document Processing	5	5	14-Sep-18	20-Sep-18	130	II. Area 345 Phase 2 Temp Drainage - CJV Document Processing
	D3.12.30.1140	Area 345 Phase 2 Temp Drainage - Submit Temporary Drainage Plans - Phase 2 (RFC) to CDOT / COD	0	0		20-Sep-18	130	◆ Area 345 Phase 2 Temp Dranage - Submit Temporary Drainage Plans - Phase 2 (RFd) to CDOT / COD
	D3.12.30.1150	Area 345 Phase 2 Temp Drainage - CDOT / COD Approval - Temporary Drainage Plans - Phase 2 (RFC)	10	10	21-Sep-18	04-Oct-18	130	0 ∶Area 345 Phase 2 Temp Dranage - CDOT / COD Approval - Temporary Dranage Plans : Phase 2 (RFC)
	D3.12.30.1160	Area 3 Temporary Drainage Plans - Phase 2 (RFC) Approval	0	0		04-Oct-18	130	♦ Area 3 Temporary Drainage Plans - Phase 2 (RFC) Approval
	Area 345 Roadway	, , , , , , , , , , , , , , , , , , , ,	288	288	25-Sep-17	09-Nov-18	108	
	Area 3,4,5 Mainline Roadwa	av Packane	234	234	12-Dec-17	09-Nov-18	86	
		dway - Final (100% Level) Plan Package	127	127	12-Dec-17	11-Jun-18	149	
	R3.10.20-1000	. , , , , , , , , , , , , , , , , , , ,	127		12-Dec-17		149	Area 345 Mainline RDWY - 100% Design
		Area 345 Mainline RDWY - 100% Design		127		11-Jun-18		
	R3.10.20-1010	Area 345 Mainline RDWY - Typical Sections	40	40	12-Dec-17	07-Feb-18	150	Area 345 Mainline RDWY - Typical Sections
	R3.10.20-1040	Area 345 Mainline RDWY - Drawing Production (CADD)	56	56	12-Dec-17	01-Mar-18	184	: :: :: :: :: ::::::::::::::::::::::::
	R3.10.20-1020	Area 345 Mainline RDWY - Roadway Plans	40	40	27-Dec-17	21-Feb-18	150	Area 345 Mainline RDWY: Roadway Plans
	R3.10.20-1030	Area 345 Mainline RDWY - Ramps and Intersections	40	40	11-Jan-18	07-Mar-18	150	Aréa 345 Mainline RDWY - Ramps and Intérsections
	R3.10.20-1050	Area 345 Mainline RDWY - Grading Plans	30	30	22-Feb-18	04-Apr-18	150	📖 Area 345 Mainline RDWY - Grading Plans
	R3.10.20-1060	Area 345 Mainline RDWY - Final Location of Guide Signs	0	0		07-Mar-18	180	♦ Area 345 Maínline RDWY - Fina(Location of Guide Signis:
	R3.10.20-1110	Area 345 Mainline RDWY - Special Provisions	20	20	08-Mar-18	04-Apr-18	160	☐ Area 345 Mainline RDWY - Special Provisions
	R3.10.20-1070	Area 345 Mainline RDWY - Wall Layout Plans	20	20	22-Mar-18	18-Apr-18	150	☐: Area 345 Mainline RDWY - Wall Laydut Plans
	R3.10.20-1080	Area 345 Mainline RDWY - Details	20	20	22-Mar-18	18-Apr-18	150	☐ Afea 345 Mairiline RDWY - Détàils
	R3.10.20-1090	Area 345 Mainline RDWY - Specifications	20	20	22-Mar-18	18-Apr-18	150	Area 345 Mainline RDWY - Specifications
	R3.10.20-1100	Area 345 Mainline RDWY - Testing and Inspection Program	20	20	22-Mar-18	· ·	150	☐ Area 845 Mainline RDWY - Testing and Inspection Program
	R3.10.20-1120	Area 345 Mainline RDWY - Final Location of Retaining Walls	0	0	ZZ WIGI 10	18-Apr-18	150	♣ Area 345 Mainline RDWY : Final Location of Retaining Walls
			0	0			150	♦ Area 345 Mainline RDWY + Final Location of Sound Walls
	R3.10.20-1130	Area 345 Mainline RDWY - Final Location of Sound Walls	-	-	00.440	18-Apr-18		
	R3.10.20-1140	Area 345 Mainline RDWY - 100% Plan Package	5	5	20-Apr-18	26-Apr-18	149	🚺 'Area 345 Máinliné RDWY - 100% Plán Package
	R3.10.20-1170	Area 345 Mainline RDWY - QC / CJV / Interdiscipline	5	5	27-Apr-18	03-May-18	149	î Area 345 Mainline RDWY:-QC / CJV / Interdiscipline
	R3.10.20-1180	Area 345 Mainline RDWY - Finalize 100% Design	5	5	04-May-18	10-May-18	149	II , Area 345 Mainline RDWY - Finalize 100% Design
	R3.10.20-1190	Area 345 Mainline RDWY - Submit Final (100% Level) Plan Package to CJV	0	0		10-May-18	149	♦ Area 345;Mainline:RDWY - Submit Final (100% Levet) Plan Package;to CdV
	R3.10.20-1200	Area 345 Mainline RDWY - CJV Document Processing	5	5	11-May-18	17-May-18	149	II, Area 345 Mainline RDWY - CJV Document Processing
	R3.10.20-1210	Area 345 Mainline RDWY - Submit Final (100% Level) Plan Package to CDOT	0	0		17-May-18	149	◆ Area 345 Mairline RDWY - Submit Final (100%:Level) Plan Package to CDOT
	R3.10.20-1220	Area 345 Mainline RDWY - CDOT Review - 100%	15	15	18-May-18	08-Jun-18	149	□ : Area 345 Mainline:RDWY CDOT. Réview:- :100%
	R3.10.20-1230	Area 345 Mainline RDWY - Comment Resolution Meeting (Mandatory)	1	1	11-Jun-18	11-Jun-18	149	I : Area 345:Mainline:RDWY - Comment Resolution Meeting (Mandatory)
	Area 3,4,5 Mainline Road	dway - Release for Construction (RFC)	112	112	05-Jun-18	09-Nov-18	86	
	R3.10.30-1000	Area 345 Mainline RDWY - Release for Construction (RFC)	112	112	05-Jun-18	09-Nov-18	86	Area 345 Mainline RDWY - Release for Construction (RFC)
	R3.10.30-1010	Area 345 Mainline RDWY - Design/Drawings Revisions	10	10	05-Jun-18	18-Jun-18	149	1 Area 345 Mainline RDWY - Design/Drawings Revisions
	R3.10.30-1020	Area 345 Mainline RDWY - Update Special Provisions	5	5	12-Jun-18	18-Jun-18	149	I : Area 345 Mainline RDWY - Update Special Provisions
	R3.10.30-1030	Area 345 Mainline RDWY - RFC Documents	3	3	19-Jun-18	21-Jun-18	149	Area 345 Mainline RDWY - RFC Documents
	R3.10.30-1060	Area 345 Mainline RDWY - QC Support	5	5	22-Jun-18	28-Jun-18	149	Area 345 Mainline RDWY:- QC/Support:
	R3.10.30-1070	Area 345 Mainline RDWY - Finalize RFC Package	5	5	28-Sep-18	04-Oct-18	86	🏮 Area 345 Mainline RDWY:- Finalize RFC Package
	size Level of Eff.	I Danish Wed						
	ning Level of Effort Remaining Work				AL 70			Central 70
Actual L	Level of Effort	Critical Remaining Work						
Actual \		♦ Milestone	Pa	age 218 c	of 399			Front Range
Actual I	▼	▼ IVIIIOGEOTIC	TASK	(filter: All	Activities			Mobility Group
								INIODITE ATOMP

	Activity Name		Rem Dur	Start	Finish	Total Float 2	017 2018 2019 2020 2021 2022 2023
R3.10.30-1080	Area 345 Mainline RDWY - Release for Construction (RFC) Submittal to CJV	0	0		04-Oct-18	86	Area 345 Mainline RDWY:-Release for Construction (RFC) Submittal to CJV
					_		
R3.10.30-1090	Area 345 Mainline RDWY - CJV Document Processing	5	5	05-Oct-18	11-Oct-18	86	1 Area 345;Mainline;RDWY, - CJV;Document Processing
R3.10.30-1100	Area 345 Mainline RDWY - Release for Construction (RFC) Submittal to CDOT	0	0		11-Oct-18	86	♦ Area 345 Mainline RDWY - Release for Construction (RFC) Submittal to CDOT
R3.10.30-1110	Area 345 Mainline RDWY - CDOT Review - RFC	15	15	12-Oct-18	01-Nov-18	86	.□ Area 345 Mainline RDWY:-CDOT; Review - RFC
R3.10.30-1120	Area 345 Mainline RDWY - Comment Resolution Meeting	1	1	02-Nov-18	02-Nov-18	86	I Area 345 Mainline RDWY:-Comment Resolution Meeting
R3.10.30-1130	Area 345 Mainline RDWY - Acceptance	0	0	02 1101 10	02-Nov-18	86	◆ Area 345 Mainline RDWY - Acceptance
R3.10.30-1140	Area 345 Mainline RDWY - Final RFC Package	5	5	05-Nov-18	09-Nov-18	86	I Area 345 Mainline RDWY - Final RFO Package
R3.10.30-1150	Area 345 Mainline RDWY - RFC Documents to Field	0	0	00 1101 10	09-Nov-18	86	Area 345 Mainline RDWY - RFC Documents to Field
Area 3,4,5 Local Roadway P		216	216	25-Sep-17	31-Jul-18	180	
<u> </u>	y - Final (100% Level) Plan Package	172	172	25-Sep-17	29-May-18	180	
R3.20.20-1000	Area 345 Local RDWY - 100% Design	172	172	25-Sep-17	29-May-18	180	Area 345 Local RDWY - 100% Design
R3.20.20-1010	Area 345 Local RDWY - Typical Sections	60	60	25-Sep-17	19-Dec-17	186	Area 345 Local RDWY:-Typical Sections
■ R3.20.20-1030	Area 345 Local RDWY - Drawing Production (CADD)	119	119	18-Oct-17	06-Apr-18	180	Area 345 Local RDWY + Drawing Production:(CADD)
■ R3.20.20-1020	Area 345 Local RDWY - Roadway Plans	60	60	06-Nov-17	01-Feb-18	186	: Area 345 Local RDWY - Roadway Plans
R3.20.20-1040	Area 345 Local RDWY - Ramps and Intersections	60	60	20-Dec-17	15-Mar-18	186	Area 345 Local RDWY - Ramps and Intersections
R3.20.20-1050	Area 345 Local RDWY - Grading Plans	40	40	02-Feb-18	29-Mar-18	186	🗀 Area 345 Local RDWY - Grading Plans
R3.20.20-1060	Area 345 Local RDWY - Special Provisions	20	20	02-Mar-18	29-Mar-18	186	☐ Area; 345 Local RDWY - Special Provisions
R3.20.20-1070	Area 345 Local RDWY - Wall Layout Plans	20	20	02-Mar-18	29-Mar-18	186	☐ :Area:345 Local RD;WY; -; Wall Layout;Plans:
R3.20.20-1080	Area 345 Local RDWY - Details	20	20	02-Mar-18	29-Mar-18	186	☐ :Area:345 Local RDWY, -: Details
R3.20.20-1090	Area 345 Local RDWY - Specifications	20	20	02-Mar-18	29-Mar-18	186	☐ 'Area 345 Local RDWY - Spedifications'
R3.20.20-1100	Area 345 Local RDWY - Testing and Inspection Program	20	20	02-Mar-18	29-Mar-18	186	☐ Area 345 Local RDWY - Testing and Inspection Program
R3.20.20-1110	Area 345 Local RDWY - Final Location of Guide Signs	0	0		15-Mar-18	196	◆ Area 345 Local RDWY - Final Location of Guide Signs
R3.20.20-1120	Area 345 Local RDWY - Final Location of Retaining Walls	0	0		29-Mar-18	186	Area 345 Local RDWY - Final Location of Retaining Walls
R3.20.20-1130	Area 345 Local RDWY - Final Location of Sound Walls	0	0		29-Mar-18	186	♦ :Area: 345 Local RDWY: -: Final Location of Sound Walls
R3.20.20-1140	Area 345 Local RDWY - 100% Plan Package	5	5	09-Apr-18	13-Apr-18	180	II Area 345 Local RDWY - 100% Plan Package
R3.20.20-1170	Area 345 Local RDWY - QC / CJV / Interdiscipline	5	5	16-Apr-18	20-Apr-18	180	I Area 345 Local RDWY - QC / CJV / Interdiscipline
R3.20.20-1180	Area 345 Local RDWY - Finalize 100% Design	5	5	23-Apr-18	27-Apr-18	180	(Area 345 Local RDWY - Finalize 100% Design
R3.20.20-1190	Area 345 Local RDWY - Submit Final (100% Level) Plan Package to CJV	0	0		27-Apr-18	180	
R3.20.20-1200	Area 345 Local RDWY - CJV Document Processing	5	5	30-Apr-18	04-May-18	180	I Area 345 Local RDWY - CJV Document Processing
R3.20.20-1210	Area 345 Local RDWY - Submit Final (100% Level) Plan Package to CDOT	0	0		04-May-18	180	♦ Area: 345 Local RDWY - Submit Final (100% Level) Plan Package:to CDΦT
R3.20.20-1220	Area 345 Local RDWY - CDOT Review - 100%	15	15	07-May-18	25-May-18	180	□ 'Area:345 Local RDWY:-CDOT; Review : 100%
R3.20.20-1230	Area 345 Local RDWY - Comment Resolution Meeting (Mandatory)	1	1	29-May-18	29-May-18	180	l 'Area'345 Local'RDWY - Comment Resolution Meeting (Mandatory)
Aron 2 4 5 Local Boodway	y - Release for Construction (RFC)	49	49	22-May-18	31-Jul-18	180	
R3.20.30-1000	Area 345 Local RDWY - Release for Construction (RFC)	49	49	22-May-18	31-Jul-18	180	Area 345 Local RDWY - Release for Construction (RFC)
R3.20.30-1000	Area 345 Local RDWY - Design/Drawings Revisions	10	10	-	05-Jun-18	180	Area 345 Local RDWY - Design/Drawings Revisions
R3.20.30-1020	Area 345 Local RDWY - Update Special Provisions	5	5	30-May-18	05-Jun-18	180	I Area 345 Local RDWY - Update Special Provisions
R3.20.30-1020	Area 345 Local RDWY - RFC Documents	3	3	06-Jun-18	08-Jun-18	180	1 Area 345 Local RDWY + RFC Documents
R3.20.30-1060	Area 345 Local RDWY - QC Support	5	5	11-Jun-18	15-Jun-18	180	II Area 345 Local RDWY - QC Support
R3.20.30-1070	Area 345 Local RDWY - Finalize RFC Package	5	5	18-Jun-18	22-Jun-18	180	II Area 345 Local RDWY-Finalize RFC Package
R3.20.30-1080	Area 345 Local RDWY - Release for Construction (RFC) Submittal to CJV	0	0	10 0011 10	22-Jun-18	180	♦ Area 345 Local RDWY:- Release for Construction (RFC) Submittal to CJV
110.20.00 1000	71 Cd 040 Local Fib VV 1 Protocosc for Construction (Fill O) Submitted to CoV				22 0011 10	100	7,444,744,744,744,744,744,744,744,744,7
R3.20.30-1090	Area 345 Local RDWY - CJV Document Processing	5	5	25-Jun-18	29-Jun-18	180	Area 345 Local RDWY - CJV Document Processing
R3.20.30-1100	Area 345 Local RDWY - Release for Construction (RFC) Submittal to CDOT	0	0	1	29-Jun-18	180	◆ 'Area 345 Local RDWY - Release for Construction (RFC) Submittal to CDOT
R3.20.30-1110	Area 345 Local RDWY - CDOT Review - RFC	15	15	02-Jul-18	23-Jul-18	180	□ Area 345 Local RDWY:-CDOT; Review + RFC
R3.20.30-1120	Area 345 Local RDWY - Comment Resolution Meeting	1	1	24-Jul-18	24-Jul-18	180	Il Area 345 Local RDWY;- Comment Resolution Meeting;
R3.20.30-1130	Area 345 Local RDWY - Acceptance	0	0		24-Jul-18	180	♦ Area 345 Local RDWY:- Acceptance
R3.20.30-1140	Area 345 Local RDWY - Final RFC Package	5	5	25-Jul-18	31-Jul-18	180	l Area 345 Local RDWY - Final RFC Package
R3.20.30-1150	Area 345 Local RDWY - RFC Documents to Field	0	0		31-Jul-18	180	♦ Area 345 Local RDWY - RFC Documents to Field
Area 345 Pavement Markings,	Signalization and Lighting	116	116	12-Nov-18	26-Apr-19	93	
📥 Area 345 - Pavement Markin	gs, Signalization and Lighting - Final (100% Level) Plan Package	71	71	12-Nov-18	22-Feb-19	93	
T3.20.20.1000	Area 345 Markings, Signalization - 100% Design	71	71	12-Nov-18	22-Feb-19	93	Area 345 Markings, Signalization - 100% Design
T3.20.20.1010	Area 345 Markings, Signalization - Interdiscipline Coordination	35	35	12-Nov-18	03-Jan-19	93	Area 345 Markings, Signalization - Interdiscipline Coordination
T3.20.20.1020	Area 345 Markings, Signalization - Permanent Lighting Plans	30	30	12-Nov-18	26-Dec-18	93	Area 345 Markings, Signalization - Permanent Lighting, Plans
T3.20.20.1030	Area 345 Markings, Signalization - Signing	30	30	12-Nov-18	26-Dec-18	93	: Area 345 Markings, Signalization - Signing;
T3.20.20.1040	Area 345 Markings, Signalization - Pavement Marking Plans	30	30	12-Nov-18	26-Dec-18	93	Area:345 Markings, Signalization - Pavement Marking Plans
	-						

Page 219 of 399 TASK filter: All Activities





	Activity Name	Orgl Dur	Rem Dur	Start	Finish	Total _ Float 2	017 2018 2019 2020 2021 2022 2023]
■ T3.20.20.1050	Area 345 Markings, Signalization - Permanent Traffic Signalization Plans	30	30	12-Nov-18	26-Dec-18	93	Area 345 Markings, Signalization - Permanent Traffic Signalization Plans
T3.20.20.1060	Area 345 Markings, Signalization - Permanent Ramp Meter Plans	30	30	12-Nov-18	26-Dec-18	98	🗀: Area 345 Markings, Signalization - Permanent Ramp Meter Plans
■ T3.20.20.1070	Area 345 Markings, Signalization - Permanent Ramp Metering Timing Plans	30	30	12-Nov-18	26-Dec-18	93	Area;345 Markings; Signalization - Permanent Ramp Metering Timing Plans
T3.20.20.1080	Area 345 Markings, Signalization - Permanent Traffic Signal Timing Plans	30	30	12-Nov-18	26-Dec-18	98	🗀: Area 345 Markings, Signalization - Permanent Traffic Signal Timing Plans
T3.20.20.1090	Area 345 Markings, Signalization - Lighting Design, Materials, Elec Calcs	30	30	12-Nov-18	26-Dec-18	98	Area 345 Markings, Signalization - Lighting Design, Materials, Elec Calcs
						00	
T3.20.20.1100 T3.20.20.1130	Area 345 Markings, Signalization - 100% Plan Package Area 345 Markings, Signalization - QC / CJV / Interdiscipline	5 5	5	27-Dec-18 04-Jan-19	03-Jan-19 10-Jan-19	93	Area 345 Markings, Signalization - 100% Plan Package Area 345 Markings, Signalization - QC / CJV / Interdiscipline
T3.20.20.1140	Area 345 Markings, Signalization - Go / Go / Interdiscipline Area 345 Markings, Signalization - Final Design	5	5	11-Jan-19	17-Jan-19	93	I Area 345 Markings, Signalization - Final Design
T3.20.20.1150	Area 345 Markings, Signalization - Submit Final (100% Level) Plan Package to	0	0	TI-ball-13	17-Jan-19	93	Area 345 Markings, Signalization - Submit Final (100% Level) Plan Package to CJV
	CJV		-	10 1 10	04 1 40		
T3.20.20.1160 T3.20.20.1170	Area 345 Markings, Signalization - CJV Document Processing Area 345 Markings, Signalization - Submit Final (100% Level) Plan Package to	5 0	5	18-Jan-19	24-Jan-19 24-Jan-19	93 93	II Area 345 Markings; Signalization - CJV Document Processing ♣ Area 345 Markings; Signalization - Submit Final (100% Level) Plan Package to CDOT
10.20.20.1170	CDOT				Z+ oan 15	30	
T3.20.20.1180	Area 345 Markings, Signalization - CDOT Review	15	15	25-Jan-19	14-Feb-19	93	□ Area 845 Markings, Signalization - CDOT Review
T3.20.20.1190	Area 345 Markings, Signalization - Comment Resolution Meeting (Mandatory)	1	1	15-Feb-19	15-Feb-19	93	I. Area 345;Markings,;Signalization → Comment Resolution Meeting (Mandatory)
T3.20.20.1200	Area 345 Markings, Signalization - CDOT Comment Incorporation / Disposition	5	5	18-Feb-19	22-Feb-19	93	I: Area 345 Markings; Signalization - CDOT Comment Incorporation / Disposition
Area 345 - Pavement Marking	gs, Signalization and Lighting - Release for Construction (RFC)	52	52	14-Feb-19	26-Apr-19	93	
T3.20.30.1000	Area 345 Markings, Signalization - Release for Construction (RFC)	52	52	14-Feb-19	26-Apr-19	93	Area 345 Markings, Signalization - Release for Construction (RFC)
	4 0/514 II. O' I' I' D I D I D I		10	115110	07.5.1.10		
T3.20.30.1010	Area 345 Markings, Signalization - Design/Drawings Revisions	10	10	14-Feb-19	27-Feb-19	93	It Area: 345 Markings; Signalization - Design/Drawings Revisions
T3.20.30.1020	Area 345 Markings, Signalization - Update Special Provisions	5	5	21-Feb-19	27-Feb-19	93	Area 345 Markings, Signalization - Update Special Provisions
T3.20.30.1030	Area 345 Markings, Signalization - RFC Documents	3	3	28-Feb-19	04-Mar-19	93	Area 345 Markings, Sígnalization - RFC Documents
T3.20.30.1060	Area 345 Markings, Signalization - QC / CJV / Interdiscipline	5	5	05-Mar-19	11-Mar-19	93	1 Area 345 Markings, Signalization - QC / CJV/ Interdiscipline
T3.20.30.1070	Area 345 Markings, Signalization - Finalize RFC Package	5	5	12-Mar-19	18-Mar-19	93	Area 345 Markings, Signalization + Finalize RFC Package
■ T3.20.30.1080	Area 345 Markings, Signalization - Release for Construction (RFC) Submittal to CJV	0	0		18-Mar-19	93	♠ Area 345 Markings, Signalization + Release for Construction (RFC) Submittal to CJV
T3.20.30.1090	Area 345 Markings, Signalization - CJV Document Processing	5	5	19-Mar-19	25-Mar-19	93	l 'Area:345 Markings, Signalization - CJV Document Processing
T3.20.30.1100	Area 345 Markings, Signalization - Release for Construction (RFC) Submittal to CDOT	0	0		25-Mar-19	93	◆ Area 345 Markings, Signalization - Release for Construction (RFC) Submittal to CDOT
T3.20.30.1110	Area 345 Markings, Signalization - CDOT Review	15	15	26-Mar-19	15-Apr-19	93	□ Area 345 Markings, Signalization - CDOT Review
T3.20.30.1120	Area 345 Markings, Signalization - Comment Resolution Meeting	1	1	16-Apr-19	16-Apr-19	93	I. Area 345 Markings, Signalization - Comment Resolution Meeting
■ T3.20.30.1130	Area 345 Markings, Signalization - Acceptance	0	0		16-Apr-19	96	♦ Area 345 Markings, Signalization - Acceptance
T3.20.30.1140	Area 345 Markings, Signalization - Acceptance Area 345 Markings, Signalization - CDOT Comment Incorporation / Disposition	5	5	17-Apr-19	23-Apr-19	93	 ♣ Area 345 Markings; Signalization - CDOT Comment Incorporation / Disposition
	G / G						
T3.20.30.1150	Area 345 Markings, Signalization - Final RFC Package	5	5	22-Apr-19	26-Apr-19	93	I. Area 345 Markings, Signalization - Final RFC Package ♦ Area 345 Markings, Signalization - RFC Documents to Field
T3.20.30.1160	Area 345 Markings, Signalization - RFC Documents to Field	0	0	07.0 17	26-Apr-19	93	→ Area 345 Markings, Signalization : KFC Documents to Field:
Area 3,4,5 Structures		412	412	27-Sep-17	10-May-19	837	
Area 3,4,5 Bridges S3.01.A - E-17-AFS 1270 o	Nov 170	315 175	315	27-Sep-17 27-Sep-17	24-Dec-18 05-Jun-18	934	
	0 over I70 - Structural Concept Reports / Plans	66	175 66	27-Sep-17 27-Sep-17		148 166	
= E17AFS-1000	S3.01.A - I270 over I70 - Structural Concept Reports / Plans	66	66	27-Sep-17 27-Sep-17	02-Jan-18	166	S3:01.A-1270 over 170 - Structural Concept Reports / Plans
■ E17AFS-1010	S3.01.A - I270 ov er I70 - Roadwa y Alignment / Profile	2	2	27-Sep-17	28-Sep-17	163	t S3.01.A- [270 over 170 - Roadway Alignment/ Profile
E17AFS-1020	S3.01.A - 1270 over 170 - Preliminary Geotechnica I Report	5	5	18-Oct-17	24-Oct-17	148	S3.01.A+ I270 over I70 - Preliminary Geotechnical Report
E17AFS-1030	S3.01.A - I270 over I70 - Conceptual Design / Layout	10	10	18-Oct-17	31-Oct-17	148	S3.01.A- I270 over I70 - Conceptual Design / Layout
E17AFS-1040	S3.01.A-1270 over 170 - Concept Report	5	5	01-Nov-17	07-Nov-17	148	S3.01;A-1270 over 170 - Concept Report
E17AFS-1050	S3.01.A-1270 over 170 - Concept Plans	5	5	01-Nov-17	07-Nov-17	148	S3.01;A-1270 over 170 - Concept Plans
E17AFS-1060	S3.01.A - I270 over I70 - Concept Hairs S3.01.A - I270 over I70 - Prepare Concept Package	2	2	08-Nov-17	09-Nov-17	148	S3.01;A - 270 by a 170 Prepare Concept:Package
■ E17AFS-1090	S3.01.A - I270 over I70 - QC / CJV / Inter discipline	5	5	10-Nov-17	16-Nov-17	148	\$3.01.A - 1270 ov er
E17AFS-1100	S3.01.A - I270 over I70 - Finalize Structural Concept Reports / Plans	3	3	17-Nov-17	21-Nov-17	148	II S3.01.A - I270 over I70 - Finalize Structural Concept Reports / Plans
E17AFS-1110	S3.01.A - I270 over I70 - Submit Structural Concept Reports and Plans to CJV	0	0		21-Nov-17	148	♦ S3.01.A - I270 ov er I70 - Submit Structural Concept Reports and Plans to CJV
E 517AFO 1100	CO 01 A 1070 over 170 C N/D a compant Dua a control			00 No. 47	00 No. 47	170	I SOUNT N. 1970 Augs 1770 C N. Doorway at But to be in-
E17AFS-1120 E17AFS-1130	S3.01.A - I270 over I70 - CJV Document Processing S3.01.A - I270 over I70 - Submit Structural Concept Reports and Plans to CDOT	5 0	0	22-Nov-17	30-Nov-17 08-Dec-17	172 166	 S3:01.A-1270 over 170 - CJV Document Processing \$3:01.A-1270 over 170 - Submit Structural Concept Reports and Plans to CDQT
	<u> </u>						
- · · · · · · · · · · · · · · · · · · ·							
naining Level of Effort	Remaining Work	CEN	JTP	∆I 7∩			Central 70
· ·	Remaining Work Critical Remaining Work			AL 70			Ĉ ♥ Central 70
ual Level of Effort		Pa	ATRA age 220 o	of 399			Front Range Mobility Group

	Activity Name		Rem Dur	Start	Finish	Float 201	7 2018 2019 2020 2021 2022 202
■ E17AFS-1140	S3.01.A - I270 ov er I70 - CDOT Review - Structural Concept	15	15	11-Dec-17	02-Jan-18	166	□ S3:01.A- I270 over I70 - CDOT Review - Structural Concept;
E17AFS-1150	S3.01.A - I270 over I70 - Comment Resolution Meeting (Optional)	1	1	02-Jan-18	02-Jan-18	166	l :S3:01.A: I270 ov.er I70 : Comment Resolution:Meeting (Optional)
S3.01.A - E-17-AFS 127	0 over I70 - Preliminary (30% Level) Plan Package	49	49	20-Oct-17	02-Jan-18	166	
■ E17AFS-2000	S3.01.A - I270 ov er I70 - 30% Design	49	49	20-Oct-17	02-Jan-18	166	S3:01.A- 1270 over 170 - 30% Design
E17AFS-2010	S3.01.A - I270 ov er I70 - Preliminary 30% Plan Pack age	15	15	20-Oct-17	09-Nov-17	173	□ \$3.01\A - 1270 ov er 170 - Preliminary 30% Plan Pack age
■ E17AFS-2020	S3.01.A - I270 ov er I70 - QC / CJV / Inter discipline	5	5	10-Nov-17	16-Nov-17	173	I \$3.01.A - 1270 ov er 170 - QC / CJV / Inter discipline
■ E17AFS-2050	S3.01.A - I270 ov er I70 - Finalize	3	3	17-Nov-17	21-Nov-17	173	I S3.01.A - I270 over I70 - Finalize
E17AFS-2060	S3.01.A - I270 over I70 - Preliminary (30% Level) Plan Package Submittal	0	0		21-Nov-17	173	♦ \$3.01.A - 1270, ov er, 170 - Preliminary (30% Level)Plan Package;Submittal
■ E17AFS-2070	S3.01.A - I270 over I70 - CJV Document Processing	4	4	22-Nov-17	29-Nov-17	173	II S3:01.A- 1270 over 170 - CJV Document Processing
E17AFS-2080	S3.01.A- I270 over I70 - Submit Preliminary (30% Level) Plan Package to CDOT		0		08-Dec-17	166	♦ \$3.01.A-:1270 ov er 170:- Submiti Pre liminary (30% Level) Plan Package to CDOT
■ E17AFS-2090	S3.01.A- I270 over I70 - CDOT Review - 30%	15	15	11-Dec-17	02-Jan-18	166	□ :S3:01:A-1270 over 170 - CDOT Review -:30%
E17AFS-2100	S3.01.A - 1270 over 170 - Coomment Resolution Meeting (Optional)	15	10	02-Jan-18	02-Jan-18	166	I S3:01.A-1270 over 170 - Coonment Resolution Meeting (Optional)
E1774 O E100	Social National Property of the Continue of th	'	,	02 0an 10	02 0dil 10	100	
	0 over I70 - Final (100% Level) Plan Package	85	85		26-Mar-18	148	
E17AFS-3000	S3.01.A - I270 over I70 - 100% Design	85	85	22-Nov-17	26-Mar-18	148	S3.01.A+ I270 over I70 - 100% Design
E17AFS-3010	S3.01.A - I270 ov er I70 - Roadway Geometry Check	3	3	22-Nov-17	28-Nov-17	148	II S3:01.A- (270 over 170 - Roadway, Geometry, Check
E17AFS-3020	S3.01.A - I270 over I70 - Final Geotechnical Report	10	10	22-Nov-17	07-Dec-17	161	S3.01.A-1270 pv er 170 - Final Geotechnical Report
E17AFS-3030	S3.01.A - I270 over I70 - Superstructure Design	25	25	29-Nov-17	04-Jan-18	148	S3:01:A-: l270 over I70 - Superstructure Design
E17AFS-3040	S3.01.A - I270 over I70 - Substructure Design	20	20	29-Nov-17	27-Dec-17	153	S3.01.A- 1270 ov.er 170 - Substructure Design
E17AFS-3050	S3.01.A - I270 ov er I70 - Foundation Design	20	20	29-Nov-17	27-Dec-17	153	S3.01.A-1270 over 170 - Foundation Design
E17AFS-3060	S3.01.A - I270 ov er I70 - Drawing Production (CADD)	20	20	06-Dec-17	04-Jan-18	148	□ (S3;01.A-1270 over 170 - Drawing Production (CADD)
E17AFS-3070	S3.01.A - I270 ov er I70 - Internal 60% Design Package	0	0		04-Jan-18	148	♦ \$3,01.A- 270 over 70 - Internal 60% Design Package
E17AFS-3080	S3.01.A - I270 ov er I70 - Independent Design Check	10	10	05-Jan-18	18-Jan-18	148	S3.01.A - 1270 over 170 - Independent Design Check
E17AFS-3090	S3.01.A - I270 ov er I70 - De sign Revisions	15	15	08-Jan-18	26-Jan-18	148	□ S3.01.A- I270 over I70 - Desigh Revisions
E17AFS-3100	S3.01.A - I270 ov er I70 - Drawing Revisions (CADD)	15	15	08-Jan-18	26-Jan-18	148	□ S3.01.A-1270 over 170 - Drawing Revisions (CADD)
E17AFS-3110	S3.01.A - I270 over I70 - Special Provisions	10	10	15-Jan-18	26-Jan-18	148	III S3.01.A- (270 ovjer 170 - Special Provisions
E17AFS-3120	S3.01.A - I270 over I70 - Comment Resolution Meeting	1	1	19-Jan-18	19-Jan-18	148	II. S3.01.A - I270 over I70 - Comment Resolution Meeting
E17AFS-3130	S3.01.A - I270 ov er I70 - Final Bridge Drainage Memo	3	3	24-Jan-18	26-Jan-18	153	: S3.01.A+ I270 over I70 - Final Bridge Drainage Memo:
E17AFS-3140	S3.01.A - I270 ov er I70 - 100% Plan Package	5	5	29-Jan-18	02-Feb-18	148	I S3;01:1A:-1270 over 170 - 100% Plan Package
E17AFS-3170	S3.01.A - I270 ov er I70 - QC / CJV / Interdiscipline	5	5	05-Feb-18	09-Feb-18	148	II \$3.01,A -1270 ov er 170 - QC / CJV / Interdiscipline
E17AFS-3180	S3.01.A - I270 ov er I70 - Final De sign	10	10	12-Feb-18	23-Feb-18	148	. III S3.01.A.+ I270 over I70 - Final Design
E17AFS-3190	S3.01.A - I270 ov er I70 - Submit Final (100% Level) Plan Package to CJV	0	0		23-Feb-18	148	. ♦ S3.01.A+ I270 over I70 - Submit Final (100% Level) Plan Package to CJV
■ E17AFS-3200	S3.01.A - I270 ov er I70 - CJV Document Processing	5	5	26-Feb-18	02-Mar-18	148	1 :S3:01:A-: 1270 ov.er 170 - CJV: Dacument Processing:
E17AFS-3210	S3.01.A - I270 ov er I70 - Submit Final (100% Level) Plan Package to CDOT	0	0		02-Mar-18	148	. ♦ S3:01:A- 1270 over 170 - Submit Final (100%: Level) Plan Package to CDOT
■ E17AFS-3220	S3.01.A - I270 ov er I70 - CDOT Review - 100%	15	15	05-Mar-18	23-Mar-18	148	☐ S3.01.A- 1270 over 170 - CDOT Review - 100%
E17AFS-3230	S3.01.A - I270 over I70 - Comment Resolution Meeting (Mandatory)	1	1	26-Mar-18		148	S3.01.A - 1270 over 170 - Comment Resolution Meeting (Mandaltory)
_	S, J						
S3.01.A - E-17-AFS I27	70 over I70 - Release for Construction (RFC) S3.01.A - I270 over I70 - Release for Construction (RFC)	55	55	20-Mar-18		148	
E17AFS-4000	S3.01.A - 1270 over 170 - Helease for Construction (RFC) S3.01.A - 1270 over 170 - Design/Drawings Revisions	55 10	55 10	20-Mar-18 20-Mar-18	05-Jun-18 02-Apr-18	148	\$3\01:A- 1270 ov er 170 - Re lease for Construction (RFC) \$3\01:A- 1270 ov er 170 - Re lease for Construction (RFC)
			10				
E17AFS-4020 E17AFS-4030	S3.01.A - I270 ov er I70 - Update Special Provisions S3.01.A - I270 ov er I70 - RFC Documents	5 3	3	27-Mar-18 03-Apr-18	02-Apr-18 05-Apr-18	148	1 S3:01 A 1270 over 170 - Update Special Provisions S3:01 A 1270 over 170 - RFC Documents
E17AFS-4060	S3.01.A-1270 over 170 - APC Documents S3.01.A-1270 over 170 - QC / CJV / Inter discipline	5	5	03-Apr-18	12-Apr-18	148	\$3.01.A-1270 over 170 - RFC Documents \$\\ \\$ \\$3.01.A-1270 over 170 - QC /CJV / \text{Interdiscipline}
E17AFS-4060	S3.01.A - 1270 over 170 - QC / C37 / Inter disaprine S3.01.A - 1270 over 170 - Finalize RFC Package	11	11	13-Apr-18	27-Apr-18	148	53.01.A - 1270 over 170 - QC/1-337 / Interdisapinte
E17AFS-4070	S3.01.A - 1270 over 170 - Pilitaliae RFC Package S3.01.A - 1270 over 170 - Release for Construction (RFC) Submittal to CJV	0	0	10-Apr-10	27-Apr-18	148	S3.01.A-12/0 over 1/70 - Release for Construction (RFC) Submittal to CUV
■ E17AFS-4100	S3.01.A - I270 over I70 - CJV Document Processing	5	5	30-Apr 19	04-May-18	148	I S3;01:A- J270 over J70 - CJV Document Processing
E17AFS-4100	S3.01.A - 1270 over 170 - CJV Document Processing S3.01.A - 1270 over 170 - Release for Construction (RFC) Submittal to CDOT	0	0	30-Apr-18	04-May-18	148	S3:01.A-1270 over 170 - C3V Document Processing: ♦ S3:01.A-1270 over 170 - Release for Construction (RFC); Submittal to CDOT
L1/A13-4110	55.01.7-1210 0V G 1/0 - Herease for Cursti tution (NFO) Submittal to CDOT				U+-IVIAY-10	140	▼ ,Go,ot,At 12/4 over the tricipase to Construction (Ut.O) admitted to and t
■ E17AFS-4120	S3.01.A - I270 ov er I70 - CDOT Review - RFC	15	15	07-May-18	-	148	I□: S3.01.A - I270 over I70 - CDOT Review; -RFC
E17AFS-4130	S3.01.A - I270 over I70 - Comment Resolution Meeting	1	1	29-May-18	-	148	I S3.01.A : 1270 over 170 : Comment Resolution Meeting
E17AFS-4140	S3.01.A - I270 ov er I70 - Acceptance	0	0		29-May-18	148	♦ S3.01.A- I270 over I70 - Acceptance
E17AFS-4150	S3.01.A - I270 ov er I70 - Final	5	5	30-May-18		148	1 \$3.01.A-1270 over 170 - Final
E17AFS-4160	S3.01.A - I270 ov er I70 - RFC Documents to Field	0	0		05-Jun-18	148	♦ \$3;01:A:- 1270 ov er 170 - RF¢ Doœuments to Field
S5.01.A - E-17-AFT 170 W		151	151		24-Dec-18	934	
S5.01.A - E-17-AFT 170	WB over Peoria Street - Structural Concept Reports / Plans	44	44	21-May-18	23-Jul-18	1041	

Actual Level of Effort Critical Remaining Work Actual Work Milestone

Page 221 of 399 TASK filter: All Activities





Activity II	D		Activity Name	Oral Du	r Rem Du	r Start	Finish	Total		
,				J.g. 30				Float		2018 2019 2020 2021 2022 2023 2024
		S5.01A.1010	S5.01.A - I70 WB, Peoria - Structural Concept Reports / Plans	44	44	21-May-18	23-Jul-18	157	JJS	S5.01.A - 170 WB; Peoria - Structural Concept Reports: /Plans
						,				
		S5.01A.1000	S5.01.A - I70 WB, Peoria - Preliminary Geotechnical Report	5	5	21-May-18	-	100		II. S5.01.A + 170 WB;, Peoria - Prelimina ny: Geotechnical Report:
		S5.01A.1020	S5.01.A - I70 WB, Peoria - Conceptual Design / Layout	10	10	21-May-18	04-Jun-18	100		S5:01:A- I70:WB, Peoria - Conceptual Design / Layout:
		S5.01A.1030	S5.01.A - I70 WB, Peoria - Roadway Alignment / Profile	2	2	21-May-18	22-May-18	1083		I S5.01.A- 170 WB, Peoria - Roadway Alignment / Profile
		S5.01A.1040	S5.01.A - I70 WB, Peoria - Concept Plans	5	5	05-Jun-18	11-Jun-18	127		Ū \$5.01,A-170 WB, Peoria - Concept Plans
		S5.01A.1050	S5.01.A - I70 WB, Peoria - Concept Report	5	5	05-Jun-18	11-Jun-18	127		I \$5.01,A-170 WB,Peorla:-Concept Report
		S5.01A.1080	S5.01.A - I70 WB, Peoria - Prepare Concept Package	2	2	12-Jun-18	13-Jun-18	127		I; S5.01;A-;I70 WB,;Pepria;-;Prepaire;Concept; Package
		S5.01A.1090	S5.01.A - I70 WB, Peoria - QC / CJV / Interdiscipline	5	5	14-Jun-18	20-Jun-18	127		II S5.01.A - I70 WB, Peoria - QC / CJV:/ Interdiscipline
		S5.01A.1120	S5.01.A - I70 WB, Peoria - Finalize Structural Concept Reports / Plans	3	3	21-Jun-18	25-Jun-18	127		II S5.01.A - 170 WB, Peoria - Finalize Structural Concept Reports / Plans
		S5.01A.1130	S5.01.A - I70 WB, Peoria - Submit Structural Concept Reports and Planst	CJV 0	0		25-Jun-18	127		♦ S5.01.A - I70 WB, Peofia - Submit Structural Concept Reports and Plans to CJV
		S5.01A.1150	S5.01.A - I70 WB, Peoria - CJV Document Processing	4	4	26-Jun-18	29-Jun-18	157		I S5:01.A+ I70 WB, Péoria + CJV Document Processing
		S5.01A.1180	S5.01.A - I70 WB, Peoria - Submit Structural Concept Reports and Planst	0	0		29-Jun-18	157		♦ S5.01.A - 170 WB, Peoria - Submit Structural Concept Reports and Plans to CDOT
			CDOT							
		S5.01A.1190	S5.01.A - I70 WB, Peoria - CDOT Review - Structural Concept	15	15	02-Jul-18	23-Jul-18	157		□: S5.01.A-i70 WB; Peoria - CDOT Review;- Structural Concept
		S5.01A.1240	S5.01.A - I70 WB, Peoria - Comment Resolution Meeting (Optional)	1	1	23-Jul-18	23-Jul-18	157		II S5.01.A - I70 WB, Peoria - Comment Resolution Meeting (Optional)
			T I70 WB over Peoria Street - Preliminary (30% Level) Plan Package	43	43	21-May-18	20-Jul-18	153		
		S5.01A.1060	S5.01.A - I70 WB, Peoria - 30% Design	43	43	21-May-18	20-Jul-18	153		
		S5.01A.1070	S5.01.A - I70 WB, Peoria - Preliminary 30% Plan Package	17	17	21-May-18	13-Jun-18	153		🗓 \$5.01.A - I70 WB , Peorla - Preliminary 30% Plan Package
		S5.01A.1270	S5.01.A - I70 WB, Peoria - QC / CJV / Interdiscipline	5	5	14-Jun-18	20-Jun-18	153		. II. S5.01.A - 170 WB, Peorlia - QC / CJV:/ Interdiscipline
		S5.01A.1280	S5.01.A - I70 WB, Peoria - Finalize	3	3	21-Jun-18	25-Jun-18	153		I S5.01.A-170 WB, Peoria - Finalize
		S5.01A.1300	S5.01.A - I70 WB, Peoria - Preliminary (30% Level) Plan Package Submitta	al O	0		25-Jun-18	153		♦ S5.01.A - 170 WB, Peoria - Prelimina ry (30% Leve I) Plan Package Submittal
		■ S5.01A.1310	S5.01.A - I70 WB, Peoria - CJV Document Processing	4	4	26-Jun-18	29-Jun-18	153		f S5.01.A- i70 WB, Peoria - CJV Document Processing
		S5.01A.1330	S5.01.A - 170 WB, Peoria - Submit Preliminary (30% Level)Plan Package t		0	20 0011 10	29-Jun-18	153		♦ S5.01.A - 170 WB, Peoria - Submit Preliminary (30% Level) Plan Package to CDOT
		S5.01A.1340	S5.01.A - I70 WB, Peoria - CDOT Review - 30%	14	14	02-Jul-18	20-Jul-18	153		□: S5.01.A - I70 WB, Peoria - CDOT Review - 30%
		S5.01A.1390	S5.01.A - I70 WB, Peoria - Comment Resolution Meeting (Optional)	1	1	20-Jul-18	20-Jul-18	153		II. S5.01.A-170 WB, Peoria - Comment Resolution Meeting (Optional)
		S5.01.A - E-17-AF	T I70 WB over Peoria Street - Final (100% Level) Plan Package	78	78	26-Jun-18	15-Oct-18	127	+	
		S5.01A.1140	S5.01.A - I70 WB, Peoria - 100% Design	78	78	26-Jun-18	15-Oct-18	127		\$5.01;A-:170 WB, Reoria:-:100% Design
		S5.01A.1160	S5.01.A - I70 WB, Peoria - Final Geotechnical Report	10	10	26-Jun-18	10-Jul-18	140		□ S5.01:A-170:WB, Peoria - Final Geotechnical Report
		S5.01A.1170	S5.01.A - I70 WB, Peoria - Roadway Geometry Check	3	3	26-Jun-18	28-Jun-18	127		I S5.01.A-I70 WB, Peoria - Roadway G cometry Crieck
		S5.01A.1200	S5.01.A - I70 WB, Peoria - Foundation Design	20	20	29-Jun-18	27-Jul-18	132		🗇 S5.01.A-170 WB, Peoria - Found ation Design
		S5.01A.1210	S5.01.A - I70 WB, Peoria - Substructur e Design	20	20	29-Jun-18	27-Jul-18	132		🗀 S5.01.A+ t70 WB, Peoria - Substructure Design
		S5.01A.1220	S5.01.A - I70 WB, Peoria - Super structure Design	25	25	29-Jun-18	03-Aug-18	127		. S5:01.A-170.WB, Pedria - Superstructure Design
		S5.01A.1230	S5.01.A - I70 WB, Peoria - Drawing Production (CADD)	20	20	09-Jul-18	03-Aug-18	127		☐ S5:01.A-170.WB, Peoria - Drawing Production (CADD)
		S5.01A.1290	S5.01.A - I70 WB, Peoria - Internal 60% Design Package	0	0		03-Aug-18	127		♦ S5:01.A-170 WB, Peoria - Internal 60% Design Package
		S5.01A.1320	S5.01.A - I70 WB, Peoria - Independent Design Check	10	10	06-Aug-18	17-Aug-18	127		II S5.01:A-170 WB; Peoria - Independent Design Check
		S5.01A.1350	S5.01.A - I70 WB, Peoria - Drawing Revisions (CADD)	15	15	07-Aug-18	27-Aug-18	127		☐ S5.01.A- I70 WB, Peoria - Drawing Revisions (CADD)
		S5.01A.1360	S5.01.A - I70 WB, Peoria - Design Revisions	15	15	07-Aug-18	27-Aug-18	127		□ S5.01.A+ I70 WB, Peoria + Design Revisions
		S5.01A.1370	S5.01.A - I70 WB, Peoria - Special Provisions	10	10	14-Aug-18	27-Aug-18	127		■ S5.01.A- I70 WB, Peoria - Special Provisions
		S5.01A.1380	S5.01.A - I70 WB, Peoria - Comment Resolution Meeting	1	1	20-Aug-18	20-Aug-18	127		I S5.01.A - I70 WB, Peoria - Comment Resolution Meeting
		S5.01A.1400	S5.01.A - I70 WB, Peoria - Final Bridge Drainage Memo	3	3	23-Aug-18	27-Aug-18	132		I S5.01.A - 170 WB, Peoria - Final Bridge Drainage Memo
		S5.01A.1410	S5.01.A - I70 WB, Peoria - 100% Plan Package	5	5	28-Aug-18	04-Sep-18	127		0 S5:01:A-170:WB, Peoria - 100% Plan Package
		S5.01A.1420	S5.01.A - I70 WB, Peoria - QC / CJV / Interdiscipline	5	5	05-Sep-18	11-Sep-18	127		1 S5.01.A - 170 WB, Peoria - QC /CJV / Interdiscipline
		S5.01A.1450	S5.01.A - I70 WB, Peoria - Final Design	4	4	12-Sep-18	-	127		II S5.01.A-I70 WB, Peorlia - Final Design
		S5.01A.1460	S5.01.A - I70 WB, Peoria - Submit Final (100% Level) Plan Package to CJ		0	12 COp 10	17-Sep-18	127		♦ \$5.01.A-170 WB, Peoria - Submit Final (100% Level) Plan Package to CVV
		S5.01A.1470	S5.01.A - I70 WB, Peoria - CJV Document Processing	4	4	18-Sep-18	21-Sep-18	127		I S5.01.A+ I70 WB, Péoria - CJV Dœument Proœssing
		S5.01A.1480	S5.01.A - I70 WB, Peoria - Submit Final (100% Level) Plan Package to CD		0	то сор то	21-Sep-18	127		i♦ S5.01.A-170 WB; Peoria - Submit Final (100% Level) Plan Package to CΦΦΤ
		■ S5.01A.1490	S5.01.A - I70 WB, Peoria - CDOT Review - 100%	15	15	24-Sep-18	12-Oct-18	127		□ \$5.01;A-:I70;WB,;Peoria:- CDOT;Review - 100%
		S5.01A.1520	S5.01.A - I70 WB, Peoria - Comment Resolution Meeting (Manda tory)	1	1	15-Oct-18	15-Oct-18	127		I S5.01.A - 170 WB, Peoria - Comment Resolution Meeting (Mandatory)
		55.01 A - E-17-AE	T I70 WB over Peoria Street - Release for Construction (RFC)	53	53	09-Oct-18	24-Dec-18	127		
		S5.01.A - E-17-AF	S5.01.A - I70 WB, Peoria - Release for Construction (RFC)					127		S5.01.A- I70 W.B. Peoria - Release for Construction (R.F.C.)
		S5.01A.1500		53	53	09-Oct-18	24-Dec-18			
		S5.01A.1510 S5.01A.1530	S5.01.A - I70 WB, Peoria - Design/Drawings Revisions S5.01.A - I70 WB, Peoria - Update Special Provisions	10 5	10 5	09-Oct-18 16-Oct-18	22-Oct-18 22-Oct-18	127 127		□ S5.01.A - I70 WB; Peorial - Design/Drawings Revisions □ S5.01.A - I70 WB; Peorial - Update Speldal Provisions
	Domo!-	uing Lovel of Effect								
		ing Level of Effort	Remaining Work	CE	NTR	AL 70				Central 70
		Level of Effort	Critical Remaining Work		 Page 222					Front Range
	Actual V	Vork ◆	◆ Milestone			l Activities				Mobility Group
1				.,						1800 0 0 0 1 1 1 1 1 1 1 1 1 1 1 1 1 1 1



Activity ID		Activity Name	Orgl Dur	Rem Dur	Start	Finish	Total	177 0010 0010 0000 0001
							Float 20	017 2018 2019 2020 2021 2022 2023 2024 1 1 1 1 1 1 1 1 1 1 1 1 1 1 1 1 1 1 1
	- CE 01A 1E40	S5.01.A - I70 WB. Peoria - RFC Documents			23-Oct-18	05 Oct 10	127	
	S5.01A.1540		3	3		25-Oct-18		
	S5.01A.1550	S5.01.A - I70 WB, Peoria - QC / CJV / Interdiscipline	5	5	26-Oct-18	01-Nov-18	127	I S5:01:A- I70 WB, Pedria - QC:/CJV /: Interdiscipline:
	S5.01A.1580	S5.01.A - I70 WB, Peoria - Finalize RFC Package	9	9	02-Nov-18	14-Nov-18	127	[] \$5.01.A-i70 WB;Pebriai-:Finalizé RFC Package:
	S5.01A.1590	S5.01.A - I70 WB, Peoria - Release for Construction (RFC) Submittal to CJV	0	0		14-Nov-18	127	♦ \$5.01,A-170,WB,Pepria -Refease for Construction (RFC) Submittal to Ç.M
	S5.01A.1600	S5.01.A - I70 WB, Peoria - CJV Document Processing	5	5	15-Nov-18	21-Nov-18	127	II. \$5.01.A - 170 WB; Peoria - GJV Document Processing
	S5.01A.1610	S5.01.A - I70 WB, Peoria - Release for Construction (RFC) Submittal to CDOT	0	0		21-Nov-18	127	→ S5.01.A - 170 WB; Peorlia - Release for Construction (RFC) Submittal to CDOT
	_							
	S5.01A.1620	S5.01.A - I70 WB, Peoria - CDOT Review - RFC	15	15	26-Nov-18	14-Dec-18	127	
	S5.01A.1630	S5.01.A - I70 WB, Peoria - Comment Resolution Meeting	1	1	17-Dec-18	17-Dec-18	127	I S5.01.A-170 WB, Peoria - Comment Resolution Meeting
	S5.01A.1640	S5.01.A - I70 WB, Peoria - Acceptance	0	0		17-Dec-18	127	♦ S5.01.A+170 WB; Peoria - Acceptance
	S5.01A.1650	S5.01.A - I70 WB, Peoria - Final	5	5	18-Dec-18	24-Dec-18	127	II S5.01.A- I70 WB, Peoria - Final
		·	0	0	10-Dec-10		127	
	S5.01A.1660	S5.01.A - I70 WB, Peoria - RFC Documents to Field	-	-	04.1440	24-Dec-18		→ S5.01.A-170 WB, Peoria - RFC Documents to Field
	S5.02.A - E-17-AFU 170 EI		148	148	21-May-18	19-Dec-18	937	
		DEB over Peoria Street - Structural Concept Reports / Plans	44	44	21-May-18		1041	
	E17AFU-1000	S5.02.A - I70 EB, Peoria - Structural Concept Reports / Plans	44	44	21-May-18	23-Jul-18	125	S5.02.A+170 EB, Peoria: Structural Concept Reports / Plans:
	E17AFU-1010	S5.02.A - I70 EB, Peoria - Roadway Alignment / Profile	2	2	21-May-18	22-May-18	1083	I. S5.02.A + I70 EB, Peoria ⊱ Roadway Alignment / Profile:
	E17AFU-1020	S5.02.A - I70 EB, Pe oria - Preliminar y Geotechnical Report	5	5	21-May-18	25-May-18	110	I S5.02.A - 170 EB, Peorla - Preliminar y Geotechnidal Report
	E17AFU-1030	S5.02.A - I70 EB, Peoria - Conceptual Design / Layout	10	10	21-May-18	04-Jun-18	100	🗓 \$5.02.A- 170 EB; Pe oria - Conceptual Design / Layout
	■ E17AFU-1040	S5.02.A - I70 EB, Peoria - Concept Report	5	5	05-Jun-18	11-Jun-18	100	II S5.02;A-170 EB, Peoria - Concept Report
	E17AFU-1050	S5.02.A - I70 EB, Peoria - Concept Plans	5	5	05-Jun-18	11-Jun-18	100	1 S5.02:A - I70 EB. Peoria - Concept Plans
			-					
	E17AFU-1060	S5.02.A - I70 EB, Peoria - Prepare Concept Package	2	2	12-Jun-18	13-Jun-18	100	II \$5.02.A - I70 EB, Peoria + Prepair e Concept Package
	E17AFU-1090	S5.02.A - I70 EB, Peoria - QC / CJV / Interdiscipline	5	5	14-Jun-18	20-Jun-18	100	II: S5.02.A - 170 EB, Pe oria - 'QC' / CJV / Interdiscipline
	E17AFU-1100	S5.02.A - I70 EB, Peoria - Finalize Structural Concept Reports / Plans	3	3	21-Jun-18	25-Jun-18	100	II S5.02.A - 170 EB, Pe oria. Finalize Structural Concept Reports / Plans
	E17AFU-1110	S5.02.A - I70 EB, Peoria - Submit Structural Concept Reports and Plans to CJV	0	0		25-Jun-18	100	♦ S5.02.A - 170 EB, Pe oria. Submiti Structural Concept Reports and Plans to Ç.W.
							L	
	E17AFU-1120	S5.02.A - 170 EB, Peoria - CJV Document Processing	4	4	26-Jun-18	29-Jun-18	125	[S5.02.A-170 EB, Pelorial-CUV Dodument Processing
	E17AFU-1130	S5.02.A - I70 EB, Peoria - Submit Structural Concept Reports and Plans to	0	0		29-Jun-18	125	◆ S5.02.A-170 EB, Peorja: Submit Structural Concept Reports and Plans to CDOT
	_	CDOT						
	E17AFU-1140	S5.02.A - I70 EB, Peoria - CDOT Review - Structural Concept	15	15	02-Jul-18	23-Jul-18	125	□ S5.02.A - 170 EB. Peoría - CDOT Review - Structural Concept
	_	,		-				
	E17AFU-1150	S5.02.A - I70 EB, Peoria - Comment Resolution Meeting (Optional)	1	1	23-Jul-18	23-Jul-18	125	I. S5.02.A - 170 E.B. Pe oria: - Comment Resolution Meeting (Optional)
	217/11 0 1100	CO.OZ. N. 170 E.B., 1 CONIA COMMENT NECONITY (Optional)		'	20 001 10	20 001 10	123	25-54-1-1-4-4-4-4-4-4-4-4-4-4-4-4-4-4-4-4
	S5.02.A - E-17-AELL 170	DEB over Peoria Street - Preliminary (30% Level) Plan Package	44	44	21-May-18	23-Jul-18	125	
	= E17AFU-2000	S5.02.A - 170 EB, Peoria - 30% Design	44		21-May-18			55.02.A ⋅ 170 EB. Pe oria ⋅ 30% Design:
				44	-	23-Jul-18	125	
	E17AFU-2010	S5.02.A - I70 EB, Pe oria - Preliminar y 30% Plan Package	17	17	21-May-18	13-Jun-18	125	S5.02:A - I70 EB, Pedria + Preliminary 30% Plan Package
	E17AFU-2020	S5.02.A - I70 EB, Peoria - QC / CJV / Interdiscipline	5	5	14-Jun-18	20-Jun-18	125	II S5.02.A - 170 EB, Peoria - QC/CUV / Interdiscipline
	E17AFU-2050	S5.02.A - I70 EB, Peoria - Finalize	3	3	21-Jun-18	25-Jun-18	125	II S5.02.A - 170 EB, Pe¢ría ⊢ Finalize
	E17AFU-2060	S5.02.A - I70 EB, Peoria - Preliminary (30% Level)Plan Package Submittal	0	0		25-Jun-18	125	♦ S5.02.A - 170 EB. Pe oría - Preliminary (30% Level)Plan Pack age Submittal
	E17AFU-2070	S5.02.A - I70 EB, Peoria - CJV Document Processing	4	4	26-Jun-18	29-Jun-18	125	(S5.02.A-170 EB, Peorja:-CJV Document Processing
	E17AFU-2080	S5.02.A - I70 EB, Peoria - Submit Preliminary (30% Level) Plan Package to	0	0		29-Jun-18	125	♦ S5.02.A-170 EB, Peoria: Submit Preliminary (30% Level) Plan Package to CDOT
		CDOT						
	E17AFU-2090	S5.02.A - I70 EB, Pe oria - CDOT Review - 30%	15	15	02-Jul-18	23-Jul-18	125	□ S5.02.À 170 EB, Peoría - CDOT Review + 30%
	E17AFU-2100	S5.02.A - I70 EB, Peoria - Comment Resolution Meeting (Optional)	1	1	23-Jul-18	23-Jul-18	125	I. S5.02.A + I/70 E.B., Peòria :- Comment Resolution Meeting (Optional)
	E17A1 0-2100	33.02.A-170 EB, Fedria - Comment Hesolution Meeting (Optional)	'	'	25-501-10	25-501-10	123	OS. OS. A. A. A. C. E. G. C. C. C. C. C. C. C. C. C. C. C. C. C.
	S5.02.A - E-17-AELL 170	DEB over Peoria Street - Final (100% Level) Plan Package	78	78	26-Jun-18	15-Oct-18	133	
	= E17AFU-3000	S5.02.A - 170 EB, Peoria - 100% Design	78	78	26-Jun-18	15-Oct-18	133	S5.02.A -170 EB, Pèdria + 100% Design
		·						
	E17AFU-3010	S5.02.A- I70 EB, Peoria - Roadway Geometry Check	3	3	26-Jun-18	28-Jun-18	100	(S5.02.A+ 70 EB, Peoria - Roadway Geometry Check
	E17AFU-3020	S5.02.A - I70 EB, Peoria - Final Geotechnical Report	10	10	26-Jun-18	10-Jul-18	113	🛈 S5.02:A-170;EB; Peloria - Final Geotechnical Report
	E17AFU-3030	S5.02.A - I70 EB, Peoria - Superstructure Design	25	25	29-Jun-18	03-Aug-18	100	🗀 : S5:02.A- 170 EB; Peloria - Superstructure Design:
	E17AFU-3040	S5.02.A - 170 EB, Pe oria - Substructure Design	20	20	29-Jun-18	27-Jul-18	105	🗀 S5.02.A + 170 EB, Pe orial - Substructure Design
	■ E17AFU-3050	S5.02.A - I70 EB, Peoria - Foundation Design	20	20	29-Jun-18	27-Jul-18	105	S5.02.A+ I70 EB, Pe orial-: Foundation Design
	■ E17AFU-3060	S5.02.A - I70 EB, Peoria - Drawing Production (CADD)	20	20	09-Jul-18	03-Aug-18	100	S5,02.A- 170 EB: Peoria - Drawing Production (CADD)
	E17AFU-3070	S5.02.A - I70 EB, Peoria - Internal 60% Design Package	0	0		03-Aug-18	100	♦ S5,02.A- 170 EB; Peoria - Internal 60% Design; Pack age
	E17AFU-3080	S5.02.A-170 EB, Peoria - Independent Design Check	10	10	06-Aug-18	17-Aug-18	100	S5.02.A → 170 EB, Peoria → Independent Design Check
	E17AFU-3090	S5.02.A-170 EB, Peoria - Independent Design Check S5.02.A-170 EB, Peoria - Design Revisions	15	15	07-Aug-18	27-Aug-18	100	□ S5.02.A+170 EB; Petria; - Interpet ident, Design Check
		-			-			
	E17AFU-3100	S5.02.A - I70 EB, Peoria - Drawing Revisions (CADD)	15	15	07-Aug-18	27-Aug-18	100	□ S5.02.A - I70 EB, Pe oria - Drawing Rev sions (CADD)
	E17AFU-3110	S5.02.A - I70 EB, Peoria - Special Provisions	10	10	14-Aug-18	27-Aug-18	100	🗓 S5.02.A-170 EB, Pe'oria'- Special Pr'ovisions
	E17AFU-3120	S5.02.A - I70 EB, Peoria - Comment Resolution Meeting	1	1	20-Aug-18	20-Aug-18	100	I S5.02.A - 170 ÈB, Peoría - Comment Resolution Meeting:
	E17AFU-3130	S5.02.A - I70 EB, Peoria - Final Bridge Drainage Memo	3	3	23-Aug-18	27-Aug-18	105	It S5.02.A+170 EB; Pe pria; Final Bridge; Drainage Memo
		5 W.1					-	
Remaining	Level of Effort	Remaining Work	CEN	ITD	AL 70			Ĉ ♥ Central 70
Actual Leve	rel of Effort	Critical Remaining Work	OEI\	1117/	7L /U			
Actual Wo		Milestone	Pa	age 223 o	f 399			Front Range
Actual VVO	▼ ▼	WINCSTOLIC	TASK	filter: All	Activities			Mobility Group

Activity ID		Activity Name	Orgl Dur	Rem Dur	Start	Finish	Total	0010 0010 0000 0001 0000 0000
							Float 2017	2018 2019 2020 2021 2022 2023 2024
	■ E17AFU-3140	S5.02.A - I70 EB, Peoria - 100% Plan Package	5	5	28-Aug-18	04-Sep-18	100	1 S5:02:A:- 170:EB; Peoria -: 100%; Plan Package:
	E17AFU-3170	S5.02.A - I70 EB, Peoria - QC / CJV / Interdiscipline	5	5	05-Sep-18	11-Sep-18	100	1 \$5.02.A -170 EB, Pe cria + QC // CJV // Interdiscipline:
	■ E17AFU-3180	S5.02.A - I70 EB, Peoria - Final Design	4	4	12-Sep-18	17-Sep-18	100	II: S5.02.A-170 EB, Peoria - Final Design
	E17AFU-3190	S5.02.A - I70 EB, Peoria - Submit Final (100% Level) Plan Package to CJV	0	0	12 300 10	17-Sep-18	100	♦ S\$.02.A-170 EB, Peòria - Submiti-Final (100% Level) Plan Package to CUV
	■ E17AFU-3200	S5.02.A - I70 EB, Peoria - CJV Document Processing	4	4	18-Sep-18	21-Sep-18	100	II S5.02.A-170 EB, Peoria - CUV Dogument Processing
	E17AFU-3210	S5.02.A - I70 EB, Peoria - Submit Final (100% Level) Plan Package to CDOT	0	0	10 000 10	21-Sep-18	100	♦ S5.02.A 170 EB, Peoría Submit; Final (1 00% Level), Plan Pack age to QDOT
	■ E17AFU-3220	S5.02.A - I70 EB, Peoria - CDOT Review - 100%	15	15	24-Sep-18	12-Oct-18	133	□ \$5.02;A-170 EB, Peoria - CDOT Review -100%
	■ E17AFU-3230	S5.02.A - I70 EB, Peoria - Comment Resolution Meeting (Mandatory)	1	1	15-Oct-18	15-Oct-18	133	I S5.02.A - 170 EB, Pedria - Comment Resolution Meeting (Mandatory):
	S5.02.A - E-17-AFU 170	EB over Peoria Street - Release for Construction (RFC)	50	50	09-Oct-18	19-Dec-18	133	
	■ E17AFU-4000	S5.02.A - I70 EB, Peoria - Release for Construction (RFC)	50	50	09-Oct-18	19-Dec-18	133	S5.02.A - 170 EB, Pedria - Release for Construction (RFC)
	■ E17AFU-4010	S5.02.A - I70 EB, Peoria - Design/Drawings Revisions	10	10	09-Oct-18	22-Oct-18	133	□ S5.02.A - I70 EB, Peoria - Design/Drawings Revisions
	■ E17AFU-4020	S5.02.A - I70 EB, Peoria - Update Special Provisions	5	5	16-Oct-18	22-Oct-18	133	II; S\$.02.A - I70 EB, Peòria - Update Special Provisións
	■ E17AFU-4030	S5.02.A - I70 EB, Peoria - RFC Documents	3	3	23-Oct-18	25-Oct-18	133	II. S5.02.A 170 EB, Peoria - RFC Documents
	■ E17AFU-4060	S5.02.A - I70 EB, Peoria - QC / CJV / Interdiscipline	5	5	26-Oct-18	01-Nov-18	133	1 S5,02:A-170 EB; Peloria - Q¢ / ¢JV / Interdisciptine
	■ E17AFU-4070	S5.02.A - I70 EB, Peoria - Finalize RFC Package	6	6	02-Nov-18	09-Nov-18	133	I S5.02.A - 170 EB, Peoria - Finalize:RFC Package
	E17AFU-4090	S5.02.A - I70 EB, Peoria - Release for Construction (RFC) Submittal to CJV	0	0		09-Nov-18	133	♦ S5.02.A-170 EB, Peoria - Release for Construction (RFC) Submittal to CUV
	■ E17AFU-4100	S5.02.A - I70 EB, Peoria - CJV Document Processing	5	5	12-Nov-18	16-Nov-18	133	S5.02.A - 170 EB, Pedria - CJV Document Processing
	E17AFU-4110	S5.02.A - I70 EB, Peoria - Release for Construction (RFC) Submittal to CDOT	0	0		16-Nov-18	133	♦ \$5.02.A - 170 EB, Pe oria - Pelease for Construction (RFC) Submittal to CDOT
	■ E17AFU-4120	S5.02.A - I70 EB, Peoria - CDOT Review - RFC	15	15	19-Nov-18	11-Dec-18	133	🔲 \$5.02,A-170 EB, Peoria - CDQT Review - RFC
	■ E17AFU-4130	S5.02.A - I70 EB, Pe oria - Comment Resolution Meeting	1	1	12-Dec-18	12-Dec-18	133	I \$5.02,A-170 EB, Peoria - Comment Resolution Mee ting
	■ E17AFU-4140	S5.02.A - I70 EB, Pe oria - Acceptance	0	0		12-Dec-18	133	♦ \$5.02;A-170;EB, Peoria - Acceptance
	■ E17AFU-4150	S5.02.A - I70 EB, Peoria - Final	5	5	13-Dec-18	19-Dec-18	133	10: S5.02.A-170 EB, Peoria - Final
	■ E17AFU-4160	S5.02.A - I70 EB, Peoria - RFC Documents to Field	0	0		19-Dec-18	133	♦ S5.02.A - I70 EB. Pedria - RFC Doduments to Field
	Area 3,4,5 Walls		180	180	06-Dec-17	20-Aug-18	209	
	W3.01 - Northwest of I-270	'0 Flyover Bridge	136	136	06-Dec-17	18-Jun-18	156	
		-270 Flyover Bridge - Structural Concept Reports / Plans	41	41	06-Dec-17		156	
	W3.01.1020	W3.01 - Structural Concept Reports / Plans	41	41	06-Dec-17	02-Feb-18	156	W3.01: - Structural/Concept Reports/ Plans
	W3.01.1000	W3.01 - Preliminary Geotechnical Report	5	5	06-Dec-17	12-Dec-17	156	II W3.01 - Preliminary Geotechnical Report
	W3.01.1030	W3.01 - Roadway Alignment / Profile	2	2	06-Dec-17	07-Dec-17	159	I_W3.01 - RoadwayAlignment/ Profile
	W3.01.1010	W3.01 - Conceptual Design / Layout	3	3	08-Dec-17	12-Dec-17	156	II W3.01 - Conceptual Design / Layout
	W3.01.1040	W3.01 - Concept Plans	5	5	13-Dec-17	19-Dec-17	156	■ W3.01 - Concept Plans
	W3.01.1050	W3.01 - Concept Report	5	5	13-Dec-17	19-Dec-17	156	■ W3:01 - Concept Report
	■ W3.01.1060	W3.01 - Prepare Concept Package	2	2	20-Dec-17	21-Dec-17	156	I: W3.01 - Prepare Concept Package
	■ W3.01.1070	W3.01 - QC / CJV / Interdiscipline	5	5	22-Dec-17	29-Dec-17	156	II W3.01QC /⋅CJV / Interdiscipline
	■ W3.01.1100	W3.01 - Finalize Structural Concept Reports / Plans	4	4	02-Jan-18	05-Jan-18	156	I W3.01 - Finalize Structural Concept Reports / Plans
	W3.01.1110	W3.01 - Submit Structural Concept Reports and Plans to CJV	0	0		05-Jan-18	156	♦ W3.01 - Submit Structural Concept Reports and Plans to CJV
	W 3.01.1140	W3.01 - CJV Document Processing	5	5	08-Jan-18	12-Jan-18	156	I W3.01 - CJV Document Processing
	W3.01.1170	W3.01 - Submit Structural Concept Reports and Plans to CDOT	0	0		12-Jan-18	156	♦ W3.01 - Submit Structural Concept Reports and Plans to CDOT
	W 3.01.1180	W3.01 - CDOT Review	15	15	15-Jan-18	02-Feb-18	156	□ W3.01 - CDOT Review
	W 3.01.1240	W3.01 - Comment Resolution Meeting (Optional)	1	1	02-Feb-18	02-Feb-18	156	1 W3.01 - Comment Resolution Meeting (Optional)
	W3.01 - Northwest of I-	-270 Flyover Bridge - Preliminary (30% Level) Plan Package	34	34	15-Dec-17	02-Feb-18	165	
	W3.01.1210	W3.01 - 30% Design	34	34	15-Dec-17	02-Feb-18	165	<mark>⊫</mark> (W3.01-30%; Design
	■ W3.01.1220	W3.01 - Preliminary 30% Plan Package	5	5	15-Dec-17	21-Dec-17	165	II W3:01 - Preliminary 30% Plan Package
	W 3.01.1270	W3.01 - QC / CJV / Interdiscipline	5	5	22-Dec-17	29-Dec-17	165	It: W3.01;-;QC /;CJV / Interdiscipline
	W 3.01.1280	W3.01 - Finalize	4	4	02-Jan-18	05-Jan-18	165	I W3.01 - Finalize
	W 3.01.1290	W3.01 - Preliminary (30% Level)Plan Package Submittal	0	0		05-Jan-18	165	♦ W3.01 - Préliminary (30% Level)Plan Package Submittal
	W 3.01.1300	W3.01 - CJV Document Processing	5	5	08-Jan-18	12-Jan-18	165	I W3.01 - CJV Document Processing
	W 3.01.1310	W3.01 - Submit Preliminary (30% Level)Plan Package to CDOT	0	0		12-Jan-18	165	♦ W3.01 - Submit Preliminary (30% Level) Plan Package to CDOT
	W 3.01.1320	W3.01 - CDOT Review - 30%	15	15	15-Jan-18	02-Feb-18	165	□ W3.01; - CDOT; Review;- 30%
	W 3.01.1350	W3.01 - Comment Resolution Meeting (Optional)	1	1	02-Feb-18	02-Feb-18	165	1 W3.01 - Comment Resolution Meeting (Optional)
		-270 Flyover Bridge - Final (100% Level) Plan Package	71	71	08-Jan-18		156	
	W3.01.1120	W3.01 - 100% Design	71	71	08-Jan-18	16-Apr-18	156	₩3;01 - 100% Design
	W 3.01.1150	W3.01 - Final Geotechnical Report	5	5	08-Jan-18	12-Jan-18	166	I W3.01 - Final Geotechnical Report
	W 3.01.1160	W3.01 - Roadway Geometry Check	3	3	08-Jan-18	10-Jan-18	166	II: W3.01 - Roadway: Geometry: Check
	•	Remaining Work Critical Remaining Work	CEN	ITR/	AL 70			Ĉ ♥ Central 70
AC	Olda, LOVOI OI LIIOI L	Chasa Formaning Work						

Critical Remaining Work Milestone

Page 224 of 399 TASK filter: All Activities





ctivity ID	Activity Name	Orgl Dur	Rem Dur	Start	Finish	Total	
						Float	2017 2018 2019 2020 2021 2022 2023 2024
W 3.01.1130	W3.01 - Prepare 100% Design	10	10	22-Jan-18	02-Feb-18	156	
W3.01.1190	W3.01 - Internal 60% Design Package	0	0		02-Feb-18	156	Ⅱ : : : : : : : : : : : : : : : : : : :
W3.01.1200	W3.01 - Independent Design Check	5	5	05-Feb-18	09-Feb-18	156	<u>+</u>
W3.01.1230	W3.01 - Comment Resolution Meeting	1	1	12-Feb-18	12-Feb-18	156	∤
W3.01.1330	W3.01 - Drawing Revisions (CADD)	3	3	15-Feb-18	19-Feb-18	156	╢ ┆┆┆┆┆┆┆┆┆┆┆┆┆┆┆┆┆┆┆┆┆┆┆┆┆┆┆┆┆┆┆┆┆┆┆┆
		3	3	15-Feb-18			│
W3.01.1340	W3.01 - Design Revisions				19-Feb-18	156	∥
W3.01.1360	W3.01 - Special Provisions	2	2	16-Feb-18	19-Feb-18	156	+
W3.01.1370	W3.01 - 100% Plan Package	5	5	20-Feb-18	26-Feb-18	156	<u>,</u> , , , , , , , , , , , , , , , , , , ,
W3.01.1380	W3.01 - QC / CJV / Interdiscipline	5	5	27-Feb-18	05-Mar-18	156	
W3.01.1410	W3.01 - Final Design	10	10	06-Mar-18	19-Mar-18	156	Ⅱ : : : : : : : : : : : : : : : : : : :
W 3.01.1420	W3.01 - Submit Final (100% Level) Plan Package to CJV	0	0		19-Mar-18	156	● W3;01 - Submit Final:(100%;Level);Plan;Package to CJV
W 3.01.1430	W3.01 - CJV Document Processing	4	4	20-Mar-18	23-Mar-18	156	II W3:01 - CJV Document Processing
W 3.01.1440	W3.01 - Submit Final (100% Level) Plan Package to CDOT	0	0		23-Mar-18	156	W3:01 - Submit Final (100% Levél) Plan Packagé to CDOT:
■ W3.01.1450	W3.01 - CDOT Review - 100%	15	15	26-Mar-18	13-Apr-18	156	☐ W3.01 - CDOT Review - 100%
■ W3.01.1480	W3.01 - Comment Resolution Meeting (Mandatory)	1	1	16-Apr-18	16-Apr-18	156	1
	of I-270 Flyover Bridge - Release for Construction (RFC)	49	49	10-Apr-18	<u> </u>	156	# 1 1 1 1 1 1 1 1 1 1 1 1 1 1 1 1 1 1 1
■ W3.01.1460	W3.01 - Release for Construction (RFC)	49	49	10-Apr-18	18-Jun-18	156	
W3.01.1470	W3.01 - Design/Drawings Revisions	10	10	10-Apr-18	23-Apr-18	156	
	W3.01 - Update Special Provisions	5	5	17-Apr-18	· ·	156	· · · · · · · · · · · · · · · · · ·
W3.01.1490	• •		-	· ·	23-Apr-18		┨ ╎╴╴╴
W3.01.1500	W3.01 - RFC Documents	3	3	24-Apr-18	26-Apr-18	156	
W3.01.1510	W3.01 - QC / CJV / Interdiscipline	5	5	27-Apr-18	03-May-18	156	<mark> </mark>
■ W3.01.1540	W3.01 - Finalize RFC Package	6	6	04-May-18	11-May-18	156	
■ W3.01.1550	W3.01 - Release for Construction (RFC) Submittal to CJV	0	0		11-May-18	156	<u> </u>
■ W3.01.1560	W3.01 - CJV Document Processing	5	5	14-May-18	18-May-18	156	
W 3.01.1570	W3.01 - Release for Construction (RFC) Submittal to CDOT	0	0		18-May-18	156	
W 3.01.1580	W3.01 - CDOT Review - RFC	14	14	21-May-18	08-Jun-18	156	□ W3.01 - CDOT ReviewRFC
W 3.01.1590	W3.01 - Comment Resolution Meeting	1	1	11-Jun-18	11-Jun-18	156	I W3.01 - Comment Resolution Meeting
■ W3.01.1600	W3.01 - Acceptance	0	0		11-Jun-18	156	₩ W3.01 - Acceptance
W3.01.1610	W3.01 - Final	5	5	12-Jun-18	18-Jun-18	156	II W3:01 - Final
W3.01.1620	W3.01 - RFC Documents to Field	0	0		18-Jun-18	156	
W3.02 - Southeast of		136	136	06-Dec-17	18-Jun-18	223	
	of I-270 Flyover Bridge - Structural Concept Reports / Plans	41	41	06-Dec-17	02-Feb-18	223	1
■ W3.02.1020	W3.02 - Structural Concept Reports / Plans	41	41	06-Dec-17	02-Feb-18	223	*
W3.02.1000	W3.02 - Preliminary Geotechnical Report	5	5	06-Dec-17	12-Dec-17	223	4
W3.02.1030	W3.02 - Roadway Alignment / Profile	2	2	06-Dec-17	07-Dec-17	226	
		3	3	08-Dec-17	12-Dec-17	223	
W3.02.1010	W3.02 - Conceptual Design / Layout		-				∥
₩3.02.1040	W3.02 - Concept Plans	5	5	13-Dec-17	19-Dec-17	223	
W3.02.1050	W3.02 - Concept Report	5	5	13-Dec-17	19-Dec-17	223	<u>╢</u> ┆┆┆┆┆┆┆┆┆┆┆┆┆┆┆┆┆┆┆┆┆┆┆┆┆┆┆┆┆┆┆┆┆┆┆┆
■ W3.02.1060	W3.02 - Prepare Concept Package	2	2	20-Dec-17	21-Dec-17	223	
■ W3.02.1070	W3.02 - QC / CJV / Interdiscipline	5	5	22-Dec-17	29-Dec-17	223	∥ : : : : : : : : : : : : : : : : : : :
<u></u> ₩3.02.1100	W3.02 - Finalize Structural Concept Reports / Plans	3	3	02-Jan-18	04-Jan-18	223	
W 3.02.1110	W3.02 - Submit Structural Concept Reports and Plans to CJV	0	0		04-Jan-18	223	♦ W3.02 - Submit Structural Concept Reports and Plans to CJV
■ W3.02.1140	W3.02 - CJV Document Processing	6	6	05-Jan-18	12-Jan-18	223	1 W3.02 + CJV Document Processing
■ W3.02.1170	W3.02 - Submit Structural Concept Reports and Plans to CDOT	0	0		12-Jan-18	223	♦ W3.02 - Submit Structural Concept Reports and Plans to CDOT
■ W3.02.1180	W3.02 - CDOT Review	15	15	15-Jan-18	02-Feb-18	223	□ W3.02 - CDOT Review
■ W3.02.1240	W3.02 - Comment Resolution Meeting (Optional)	1	1	02-Feb-18	02-Feb-18	223	1 W3.02 - Comment Resolution Meeting (Optional)
W3.02 - Southeast	of I-270 Flyover Bridge - Preliminary (30% Level) Plan Package	34	34	15-Dec-17	02-Feb-18	232	
W3.02.1210	W3.02 - 30% Design	34	34	15-Dec-17	02-Feb-18	232	
W3.02.1220	W3.02 - Preliminary 30% Plan Package	5	5	15-Dec-17	21-Dec-17	232	«
	, ,						∥
W3.02.1270	W3.02 - QC / CJV / Interdiscipline	5	5	22-Dec-17	29-Dec-17	232	<mark>∤</mark> ()))))))))))))))))))
W3.02.1280	W3.02 - Finalize	3	3	02-Jan-18	04-Jan-18	232	{ · · · · · · · · · · · · · · · · · · ·
■ W3.02.1290	W3.02 - Preliminary (30% Level)Plan Package Submittal	0	0		04-Jan-18	232	
W3.02.1300	W3.02 - CJV Document Processing	6	6	05-Jan-18	12-Jan-18	232	• • • • • • • • • • • • • • • • • • • •
W 3.02.1310	W3.02 - Submit Preliminary (30% Level) Plan Package to CDOT	0	0		12-Jan-18	232	₩3.02 - Submit Preliminary (30% Level) Plan Package to CDQT.
W 3.02.1320	W3.02 - CDOT Review - 30%	15	15	15-Jan-18	02-Feb-18	232	□ :W3.02 - CDOT Review - 30%
W 3.02.1350	W3.02 - Comment Resolution Meeting (Optional)	1	1	02-Feb-18	02-Feb-18	232	1 W3.02 - Comment Resolution Meeting (Optional)
W3.02 - Southeast	of I-270 Flyover Bridge - Final (100% Level) Plan Package	72	72	05-Jan-18	16-Apr-18	223	
■ W3.02.1120	W3.02 - 100% Design	72	72	05-Jan-18	16-Apr-18	223	₩3;02 - 100% Design
■ W3.02.1150	W3.02 - Final Geotechnical Report	5	5	05-Jan-18	11-Jan-18	234	Ⅱ
			-				
Remaining Level of Effort	Remaining Work	^ -	ITD 4	A 1 70			A SOUT Control 70
Actual Level of Effort	Critical Remaining Work	CEI	N I K	AL 70			© Central 70
		P	age 225 o	f 399			Front Range
Actual Work ◆	◆ Milestone		age 220 0 (filtar: ΔII				Mobility Croup

TASK filter: All Activities





Activity ID	Activity Name	Orgl Dur Rei	m Dur Start	Finish	Total Float	2017	2018 2019 2020 2021 2022 2023 2024
					1 loat		
<u> </u>	2.1160 W3.02 - Roadway Geometry Check	3	3 05-Jan-18	09-Jan-18	234		J W3.02 - Roadway;Geometry, Check
W3.02	2.1130 W3.02 - Prepare 100% Design	10	10 22-Jan-18	02-Feb-18	223		Ü:W3.02 - Prépate:100% Design
W3.02	5 5		0	02-Feb-18	223		♦ W3.02 - Internal 60% Design Package
W3.02			5 05-Feb-18		223		I W3.02 - Independent Design Check
W3.02			3 08-Feb-18		228		I W3.02 - Design Revisions
W3.02	· ·		1 12-Feb-18		223		I. W3.02 + Comment Resolution Meeting
W3.02			3 15-Feb-18		223		II: W3:02:- Drawing Revisions (CADD)
W3.02	·		2 16-Feb-18	19-Feb-18	223		l W3.02:- Special Provisions
W3.02	2.1370 W3.02 - 100% Plan Package		5 20-Feb-18	26-Feb-18	223		[W3.02 - 100% Plan Package
W3.02	2.1380 W3.02 - QC / CJV / Interdiscipline	5	5 27-Feb-18	05-Mar-18	223		I W3.02 - QC / QJV/ Interdiscipline
W3.02	9		9 06-Mar-18	16-Mar-18	223		:II. W3:02 - Final Design
W3.02	2.1420 W3.02 - Submit Final (100% Level) Plan Package	e to CJV 0	0	16-Mar-18	223		♦ W3;02 - Submit Final (100%;Level);Plan:Package to CJV
W3.02	2.1430 W3.02 - CJV Document Processing	5	5 19-Mar-18	23-Mar-18	223		II W3:02 - CJV Document Processing
W3.02	` ,		0	23-Mar-18	223		♦ W3:02 - Submit Final (100% Level) Plan Package to CDOT
W3.02			15 26-Mar-18	13-Apr-18	223		□: W3.02 - CDOT Review - 100%
W3.02	0 1		1 16-Apr-18		223		1. W3:02 - Comment Resolution Meeting (Mandatory)
W3.02 - S	Southeast of I-270 Flyover Bridge - Release for Construction (RF	C) 49	49 10-Apr-18	18-Jun-18	223		
W3.02	2.1460 W3.02 - Release for Construction (RFC)	49	49 10-Apr-18	18-Jun-18	223		W3/02 - Release for Construction (RFC)
■ W3.02	2.1470 W3.02 - Design/Drawings Revisions	10	10 10-Apr-18	23-Apr-18	223		□ W3.02 - Design/Drawings Revisions
<u></u> W3.02	2.1490 W3.02 - Update Special Provisions	5	5 17-Apr-18	23-Apr-18	223		II. W3.02:- Update Special Provisions
<u></u> W3.02	2.1500 W3.02 - RFC Documents	3	3 24-Apr-18	26-Apr-18	223		t W3.02:- RFC Documents
<u></u> W3.02	2.1510 W3.02 - QC / CJV / Interdiscipline	5	5 27-Apr-18	03-May-18	223		II :W3.02 -;QC /;CJV:/ Interdiscipline
<u></u> W3.02	2.1540 W3.02 - Finalize RFC Package	6	6 04-May-18	11-May-18	223		11 W3.02 - Finalize RFC Package
<u></u> W3.02	2.1550 W3.02 - Release for Construction (RFC) Submitte	al to CJV 0	0	11-May-18	223		◆ W3.02 - Release for Construction (RFC) Submittal to CUV
<u></u> W3.02	2.1560 W3.02 - CJV Document Processing	5	5 14-May-18	18-May-18	223		I; W3,02 - CJV Þocument Processing;
■ W3.02	2.1570 W3.02 - Release for Construction (RFC) Submitte	al to CDOT 0	0	18-May-18	223		◆ W3,02 - Release for Construction;(RFC) Submittal to CDOT
<u></u> W3.02	2.1580 W3.02 - CDOT Review - RFC	14	14 21-May-18	08-Jun-18	223		□ W3.02 - CDOT Réview - RFC
<u></u> W3.02	2.1590 W3.02 - Comment Resolution Meeting	1	1 11-Jun-18	11-Jun-18	223		II W3.02 - Comment Resolution Meeting
W3.02	2.1600 W3.02 - Acceptance	0	0	11-Jun-18	223		
W 3.02	2.1610 W3.02 - Final	5	5 12-Jun-18	18-Jun-18	223		:::::::::::::::::::::::::::::::::::::
W 3.02	2.1620 W3.02 - RFC Documents to Field	0	0	18-Jun-18	223		◆ W3.02 - RFC Documents to Field:
₩3.03 - Sou	uthwest of I-270 Flyover Bridge	136	136 06-Dec-17	18-Jun-18	221		
W3.03 - S	Southwest of I-270 Flyover Bridge - Structural Concept Reports /	Plans 41	41 06-Dec-17	02-Feb-18	221		
W3.03	' '	41	41 06-Dec-17	02-Feb-18	221		W3.03 - Structural Concept Reports Plans
<u></u> W3.03	3.1000 W3.03 - Preliminary Geotechnical Report	5	5 06-Dec-17	12-Dec-17	221		W3.03 - Preliminary Geotephnical Report
<u></u> W3.03	3.1030 W3.03 - Roadway Alignment / Profile	2	2 06-Dec-17	07-Dec-17	224		I W3.03 - RoadwayAlignment/ Profile
W3.03	3.1010 W3.03 - Conceptual Design / Layout	3	3 08-Dec-17	12-Dec-17	221		II W3:03 + Conceptual Design / Layout
W3.03	3.1040 W3.03 - Concept Plans		5 13-Dec-17		221		II: W3:03 - Concept Plans
W3.03	• •		5 13-Dec-17		221		II W3,03 - Concept Report
<u></u> W3.03		2	2 20-Dec-17	21-Dec-17	221		I W3;03 - Prepare Concept Package
W3.03	·	· ·	5 22-Dec-17		221		II: W3.03;-;QC /;CJV / Interdiscipline
W3.03			3 02-Jan-18		221		I W3.03 - Finalize Structural Concept Reports / Plans:
W 3.03	3.1110 W3.03 - Submit Structural Concept Reports and I	Plans to CJV 0	0	04-Jan-18	221		♦ W3.03 - Submit Structural Concept Reports and Plans to CJV
W3.03	· · ·	-	6 05-Jan-18		221		1 W3.03 + CJV Document Processing
■ W3.03	3.1170 W3.03 - Submit Structural Concept Reports and I	Plans to CDOT 0	0	12-Jan-18	221		♦ W3.03 - Submit Structural Concept Reports and Plans to CDOT
W3.03		15	15 15-Jan-18		221		□ W3.03 - CDOT Review
W3.03		1	1 02-Feb-18		221] W3.03 - Comment Resolution Meeting (Optional)
	Southwest of I-270 Flyover Bridge - Preliminary (30% Level) Plan		34 15-Dec-17		230	- 1 - 1 - 1 - 1	
W3.03			34 15-Dec-17		230		:: :: W3.03 - 30%; Design
■ W3.03	3.1220 W3.03 - Preliminary 30% Plan Package	5	5 15-Dec-17	21-Dec-17	230		II. W3:03 - Preliminary 30% Plan Package
_ W3.03	·	5	5 22-Dec-17	29-Dec-17	230		I∮ W3.03 QC /CJV / Interdiscipline
■ W3.03	3.1280 W3.03 - Finalize	3	3 02-Jan-18	04-Jan-18	230		I W3.03 ∃ Finalize
■ W3.03	3.1290 W3.03 - Preliminary (30% Level)Plan Package S	ubmittal 0	0	04-Jan-18	230		◆ W3.03 - Preliminary (30% Level)Plan Package Submittal
<u></u> W3.03	3.1300 W3.03 - CJV Document Processing	6	6 05-Jan-18	12-Jan-18	230		1 W3.03 + CJV Document Processing
W 3.03	3.1310 W3.03 - Submit Preliminary (30% Level) Plan Pac	kage to CDOT 0	0	12-Jan-18	230		♦ W3.03 - Submit Preliminary (30% Level)Plan Package to CDOT
■ W3.03			15 15-Jan-18		230		□ : W3.03 - CDOT: Review:- 30%
W3.03			1 02-Feb-18		230		1 W3.03 - Comment Resolution Meeting (Optional)
	Southwest of I-270 Flyover Bridge - Final (100% Level) Plan Pack		72 05-Jan-18		221	<u> </u>	
W 3.03	3.1120 W3.03 - 100% Design	72	72 05-Jan-18	16-Apr-18	221		W3.03 - 100% Design
Remaining Level of Effo	ort Remaining Work	_					
	· ·	CENT	'RAL 70				Central 70
Actual Level of Effort							Front Range
Actual Work	♦ Milestone	9	226 of 399 er: All Activities				
		I ASK TITE	FI. AII ACUVILIES				Mobility Group
		•				-	·

Activity ID	Activity Name	Orgl Dur	Rem Dur	Start	Finish	Total Float 2	2017	2018 2019 2020 2021 2022 2023 2024									
			_				JJS										
W3.03.1150	W3.03 - Final Geotechnical Report	5	5	05-Jan-18	11-Jan-18	232		1 W3.03 - Final Geotechnical Report									
W3.03.1160	W3.03 - Roadway Geometry Check	3	3	05-Jan-18	09-Jan-18	232		1 W3.03 - Rdadway Geometry, Check									
W3.03.1130 W3.03.1190	W3.03 - Prepare 100% Design W3.03 - Internal 60% Design Package	10	10 0	22-Jan-18	02-Feb-18 02-Feb-18	221 221		[] W3.03 - Prépate 100% Design ◆ W3.03 - Internat 60% Design Package									
W3.03.1190 W3.03.1200	W3.03 - Internal 60% Design Package W3.03 - Independent Design Check	5	5	05-Feb-18	02-Feb-18	221		■ W3.03 - Independent Design Check									
W3.03.1230 W3.03.1230	W3.03 - Independent Design Greck W3.03 - Comment Resolution Meeting	1	1	12-Feb-18	12-Feb-18	221		I W3.03 - Comment Resolution Meeting									
W3.03.1330	W3.03 - Drawing Revisions (CADD)	3	3	15-Feb-18	19-Feb-18	221		W3:03 - Drawing Revisions (CADD)									
W3.03.1340	W3.03 - Design Revisions	3	3	15-Feb-18	19-Feb-18	221		© W3(03)- Design Revisions (07)25y									
W3.03.1360	W3.03 - Special Provisions	2	2	16-Feb-18	19-Feb-18	221		I W3:03 - Special Provisions									
W3.03.1370	W3.03 - 100% Plan Package	5	5	20-Feb-18	26-Feb-18	221											
W3.03.1380	W3.03 - QC / CJV / Interdiscipline	5	5	27-Feb-18	05-Mar-18	221		I W3.03 - QC / CJV / Interdiscipline									
W3.03.1410	W3.03 - Final Design	9	9	06-Mar-18	16-Mar-18	221		II W3:03 + Final Design									
W3.03.1420	W3.03 - Submit Final (100% Level) Plan Package to CJV	0	0		16-Mar-18	221	111	W3:03 - Submit Final (100% Level) Plan Package to CUV									
W3.03.1430	W3.03 - CJV Document Processing	5	5	19-Mar-18	23-Mar-18	221		I W3,03 - CJV Document Processing									
W3.03.1440	W3.03 - Submit Final (100% Level) Plan Package to CDOT	0	0		23-Mar-18	221		♦ W3;03 - Submit Final (100% Level) Plan Package to CDOT									
W 3.03.1450	W3.03 - CDOT Review - 100%	15	15	26-Mar-18	13-Apr-18	221		□: W3.03 + CDOT Review -:100%									
W 3.03.1480	W3.03 - Comment Resolution Meeting (Mandatory)	1	1	16-Apr-18	16-Apr-18	221		:I: W3:03 - Comment Resolution Meeting (Mandatory):									
<u>F</u> _W3.03 - Southw	vest of I-270 Flyover Bridge - Release for Construction (RFC)	49	49	10-Apr-18	18-Jun-18	221											
W3.03.1460	W3.03 - Release for Construction (RFC)	49	49	10-Apr-18	18-Jun-18	221	1111	W3:03 - Release for Construction (RFC)									
W3.03.1470	W3.03 - Design/Drawings Revisions	10	10	10-Apr-18	23-Apr-18	221		© W3.03 - Design/Drawings Revisions									
W3.03.1490	W3.03 - Update Special Provisions	5	5	17-Apr-18	23-Apr-18	221		II. W3.03:- Update Special Provisions									
W3.03.1500	W3.03 - RFC Documents	3	3	24-Apr-18	26-Apr-18	221	111	I W3.03:- RFC:Documents									
■ W3.03.1510	W3.03 - QC / CJV / Interdiscipline	5	5	27-Apr-18	03-May-18	221		II W3.03 - QC / CJV / Interdiscipline									
W3.03.1540	W3.03 - Finalize RFC Package	6	6	04-May-18	11-May-18	221		1 W3.03 - Finalize RFC Package									
W3.03.1550	W3.03 - Release for Construction (RFC) Submittal to CJV	0	0		11-May-18	221		♦ W3.03 - Release for Construction (RFG) Submittal to CUV									
W3.03.1560	W3.03 - CJV Document Processing	5	5	14-May-18	18-May-18	221		I W3:03 - CJV Document Processing									
W3.03.1570	W3.03 - Release for Construction (RFC) Submittal to CDOT	0	0	01 May 10	18-May-18	221		₩3,03 - Release for Construction (RFC);Submittal to:CDOT									
W3.03.1580	W3.03 - CDOT Review - RFC	14	14	21-May-18	08-Jun-18	221		W3.03 - CDOT Review - IRFC									
W3.03.1590	W3.03 - Comment Resolution Meeting	0	0	11-Jun-18	11-Jun-18	221 221		1 W3.03 - Comment Resolution Meeting									
W3.03.1600 W3.03.1610	W3.03 - Acceptance W3.03 - Final	5	5	12-Jun-18	11-Jun-18 18-Jun-18	221											
W3.03.1610 W3.03.1620	W3.03 - RFC Documents to Field	0	0	12-3011-16	18-Jun-18	221		₩3,03 - Fittel ₩3,03 - RFC Documents to Field									
		-	-	00 D - 17				William Countries are early									
W3 04 - Northeast	of I=2/II Flyover Bridge	136	1:3h	Ub-Dec-1/	18IIIn-18												
	of I-270 Flyover Bridge ast of I-270 Flyover Bridge - Structural Concept Reports / Plans	136 41	136 41	06-Dec-17 06-Dec-17	18-Jun-18 02-Feb-18	253 253	111										
	ast of I-270 Flyover Bridge - Structural Concept Reports / Plans W3.04 - Structural Concept Reports / Plans	136 41 41		06-Dec-17 06-Dec-17 06-Dec-17		253		W3.04 - Structural Qoncept Reports / Plans									
W3.04 - Northea	ast of I-270 Flyover Bridge - Structural Concept Reports / Plans W3.04 - Structural Concept Reports / Plans	41	41	06-Dec-17	02-Feb-18			W3.04 - Structural Concept Reports / Plans II : W3.04 - Preliminary Geotechnical Report									
W3.04 - Northea W3.04.1020	ast of I-270 Flyover Bridge - Structural Concept Reports / Plans	41 41	41 41	06-Dec-17 06-Dec-17	02-Feb-18 02-Feb-18	253 253	- 3 - 1 - 1 -										
W3.04 - Northea W3.04.1020 W3.04.1000	w3.04 - Structural Concept Reports / Plans W3.04 - Preliminary Geotechnical Report	41 41 5	41 41 5	06-Dec-17 06-Dec-17 06-Dec-17	02-Feb-18 02-Feb-18 12-Dec-17	253 253 253		II. W3.04 - Preliminary Geotechnical Report									
W3.04 - Norther W3.04.1020 W3.04.1000 W3.04.1030	w3.04 - Structural Concept Reports / Plans W3.04 - Structural Concept Reports / Plans W3.04 - Preliminary Geotechnical Report W3.04 - Roadway Alignment / Profile	41 41 5 2	41 41 5 2	06-Dec-17 06-Dec-17 06-Dec-17 06-Dec-17	02-Feb-18 02-Feb-18 12-Dec-17 07-Dec-17	253 253 253 256		:II: W3.04 - Preliminary; Geotechnical Report :I: W3.04 - Roadway: Alignment / Profile									
W3.04 - Norther W3.04.1020 W3.04.1000 W3.04.1030 W3.04.1010	w3.04 - Structural Concept Reports / Plans W3.04 - Preliminary Geotechnical Report W3.04 - Roadway Alignment / Profile W3.04 - Conceptual Design / Layout	41 41 5 2 3	41 41 5 2 3	06-Dec-17 06-Dec-17 06-Dec-17 06-Dec-17 08-Dec-17	02-Feb-18 02-Feb-18 12-Dec-17 07-Dec-17 12-Dec-17	253 253 253 253 256 253		II W3.04 - Preliminary Geotechnical Report I W3.04 - Roadway Alignment / Profile II W3.04 - Conceptual Design / Layout									
W3.04 - Norther W3.04.1020 W3.04.1000 W3.04.1030 W3.04.1010 W3.04.1040	W3.04 - Structural Concept Reports / Plans W3.04 - Preliminary Geotechnical Report W3.04 - Roadway Alignment / Profile W3.04 - Conceptual Design / Layout W3.04 - Concept Plans W3.04 - Concept Report W3.04 - Concept Report W3.04 - Concept Report W3.04 - Prepare Concept Package	41 41 5 2 3	41 41 5 2 3 5	06-Dec-17 06-Dec-17 06-Dec-17 06-Dec-17 08-Dec-17 13-Dec-17	02-Feb-18 02-Feb-18 12-Dec-17 07-Dec-17 12-Dec-17 19-Dec-17	253 253 253 253 256 253 253		II W3.04 - Preliminary Geotechnical Report I W3.04 - Roadway Alignment / Profile II W3.04 - Conceptual Design / Layout II W3.04 - Concept Plans									
W3.04 - Norther W3.04.1020 W3.04.1030 W3.04.1010 W3.04.1040 W3.04.1050 W3.04.1060 W3.04.1070	W3.04 - Structural Concept Reports / Plans W3.04 - Preliminary Geotechnical Report W3.04 - Roadway Alignment / Profile W3.04 - Conceptual Design / Layout W3.04 - Concept Plans W3.04 - Concept Report W3.04 - Concept Report W3.04 - Concept Report W3.04 - Concept Plans W3.04 - Concept Report W3.04 - Prepare Concept Package W3.04 - QC / CJV / Interdiscipline	41 41 5 2 3 5 5	41 41 5 2 3 5 5	06-Dec-17 06-Dec-17 06-Dec-17 06-Dec-17 08-Dec-17 13-Dec-17 13-Dec-17 20-Dec-17 22-Dec-17	02-Feb-18 02-Feb-18 12-Dec-17 07-Dec-17 12-Dec-17 19-Dec-17 19-Dec-17 21-Dec-17 29-Dec-17	253 253 253 256 253 253 253 253 253 253		II W3.04 - Preliminary Geotechnical Report II W3.04 - Rdadway Alignment / Profile II W3.04 - Conceptual Design / Layout II W3.04 - Concept Plans II W3.04 - Concept Plans II W3.04 - Concept Report II W3.04 - Prepare Concept Package II W3.04 - QC / CJV / Interdiscipline									
W3.04 - Norther W3.04.1020 W3.04.1000 W3.04.1030 W3.04.1010 W3.04.1040 W3.04.1050 W3.04.1060	W3.04 - Structural Concept Reports / Plans W3.04 - Preliminary Geotechnical Report W3.04 - Roadway Alignment / Profile W3.04 - Conceptual Design / Layout W3.04 - Concept Plans W3.04 - Concept Report W3.04 - Concept Report W3.04 - Concept Report W3.04 - Prepare Concept Package	41 41 5 2 3 5 5	41 41 5 2 3 5 5 2	06-Dec-17 06-Dec-17 06-Dec-17 06-Dec-17 08-Dec-17 13-Dec-17 13-Dec-17 20-Dec-17	02-Feb-18 02-Feb-18 12-Dec-17 07-Dec-17 12-Dec-17 19-Dec-17 19-Dec-17 21-Dec-17	253 253 253 256 253 253 253 253 253		II W3.04 - Preliminary Geotechnical Report W3.04 - Roadway Alignment / Profile W3.04 - Conceptual Design / Layout II W3.04 - Concept Plans W3.04 - Concept Plans W3.04 - Concept Plans W3.04 - Concept Report W3.04 - Prepare Concept Package II W3.04 - QC / CJV / Interdiscipline W3.04 - Finalize Structural Concept Reports / Plans									
W3.04 - Norther W3.04.1020 W3.04.1030 W3.04.1010 W3.04.1040 W3.04.1050 W3.04.1060 W3.04.1070	W3.04 - Structural Concept Reports / Plans W3.04 - Preliminary Geotechnical Report W3.04 - Roadway Alignment / Profile W3.04 - Conceptual Design / Layout W3.04 - Concept Plans W3.04 - Concept Report W3.04 - Concept Report W3.04 - Concept Report W3.04 - Concept Plans W3.04 - Concept Report W3.04 - Prepare Concept Package W3.04 - QC / CJV / Interdiscipline	41 41 5 2 3 5 5 5 2	41 41 5 2 3 5 5 2 5	06-Dec-17 06-Dec-17 06-Dec-17 06-Dec-17 08-Dec-17 13-Dec-17 13-Dec-17 20-Dec-17 22-Dec-17	02-Feb-18 02-Feb-18 12-Dec-17 07-Dec-17 12-Dec-17 19-Dec-17 19-Dec-17 21-Dec-17 29-Dec-17	253 253 253 256 253 253 253 253 253 253		II W3.04 - Preliminary Geotechnical Report II W3.04 - Rdadway Alignment / Profile II W3.04 - Conceptual Design / Layout II W3.04 - Concept Plans II W3.04 - Concept Plans II W3.04 - Concept Report II W3.04 - Prepare Concept Package II W3.04 - QC / CJV / Interdiscipline									
W3.04 - Norther W3.04.1020 W3.04.1030 W3.04.1010 W3.04.1040 W3.04.1050 W3.04.1060 W3.04.1070 W3.04.1100 W3.04.1110	W3.04 - Structural Concept Reports / Plans W3.04 - Preliminary Geotechnical Report W3.04 - Roadway Alignment / Profile W3.04 - Concept Layout W3.04 - Concept Plans W3.04 - Concept Plans W3.04 - Concept Report W3.04 - Concept Report W3.04 - Frepare Concept Package W3.04 - Prepare Concept Package W3.04 - Grup / Interdiscipline W3.04 - Submit Structural Concept Reports / Plans W3.04 - Submit Structural Concept Reports and Plans to CJV	41 41 5 2 3 5 5 5 2 5 3 0	41 41 5 2 3 5 5 2 5 2 5 3 0	06-Dec-17 06-Dec-17 06-Dec-17 06-Dec-17 08-Dec-17 13-Dec-17 13-Dec-17 20-Dec-17 22-Dec-17 02-Jan-18	02-Feb-18 02-Feb-18 12-Dec-17 07-Dec-17 12-Dec-17 19-Dec-17 21-Dec-17 29-Dec-17 04-Jan-18	253 253 253 256 253 253 253 253 253 253 253 253		I W3.04 - Preliminary Geotechnical Report W3.04 - Roadway Alignment / Profile W3.04 - Conceptual Design / Layout W3.04 - Concept Plans W3.04 - Concept Plans W3.04 - Concept Report W3.04 - Concept Report W3.04 - Prepare Concept Package I W3.04 - OC / CJV / Interdiscipline W3.04 - Finalize Structural Concept Reports / Plans W3.04 - Submit Structural Concept Reports and Plans to CJV									
W3.04 - Norther W3.04.1020 W3.04.1030 W3.04.1010 W3.04.1040 W3.04.1050 W3.04.1060 W3.04.1070 W3.04.1100 W3.04.1110	W3.04 - Structural Concept Reports / Plans W3.04 - Preliminary Geotechnical Report W3.04 - Roadway Alignment / Profile W3.04 - Concept all Design / Layout W3.04 - Concept Plans W3.04 - Concept Report W3.04 - Concept Report W3.04 - Prepare Concept Package W3.04 - QC / CJV / Interdiscipline W3.04 - Submit Structural Concept Reports and Plans to CJV W3.04 - CJV Document Processing	41 41 5 2 3 5 5 5 2 5 3 0	41 41 5 2 3 5 5 5 2 5 3 0	06-Dec-17 06-Dec-17 06-Dec-17 06-Dec-17 08-Dec-17 13-Dec-17 13-Dec-17 20-Dec-17 22-Dec-17	02-Feb-18 02-Feb-18 12-Dec-17 07-Dec-17 12-Dec-17 19-Dec-17 21-Dec-17 29-Dec-17 04-Jan-18 04-Jan-18	253 253 253 256 253 253 253 253 253 253 253 253 253		I W3.04 - Preliminary Geotechnical Report W3.04 - Roadway Alignment / Profile W3.04 - Concept Layout W3.04 - Concept Plans W3.04 - Concept Plans W3.04 - Concept Report W3.04 - Concept Report W3.04 - Prepare Concept Record W3.04 - Prepare Concept Record W3.04 - Prepare Concept Record W3.04 - GC / CJV / Interdiscipline W3.04 - Finalize Structural Concept Reports / Plans W3.04 - Submit Structural Concept Reports and Plans to CJV W3.04 - CJV Document Processing									
W3.04 - Norther W3.04.1020 W3.04.1030 W3.04.1010 W3.04.1040 W3.04.1050 W3.04.1060 W3.04.1070 W3.04.1100 W3.04.1110	W3.04 - Structural Concept Reports / Plans W3.04 - Preliminary Geotechnical Report W3.04 - Roadway Alignment / Profile W3.04 - Concept Layout W3.04 - Concept Plans W3.04 - Concept Plans W3.04 - Concept Report W3.04 - Concept Report W3.04 - Frepare Concept Package W3.04 - Prepare Concept Package W3.04 - Grup / Interdiscipline W3.04 - Submit Structural Concept Reports / Plans W3.04 - Submit Structural Concept Reports and Plans to CJV	41 41 5 2 3 5 5 5 2 5 3 0	41 41 5 2 3 5 5 2 5 2 5 3 0	06-Dec-17 06-Dec-17 06-Dec-17 06-Dec-17 08-Dec-17 13-Dec-17 13-Dec-17 20-Dec-17 22-Dec-17 02-Jan-18	02-Feb-18 02-Feb-18 12-Dec-17 07-Dec-17 12-Dec-17 19-Dec-17 21-Dec-17 29-Dec-17 04-Jan-18	253 253 253 256 253 253 253 253 253 253 253 253		I W3.04 - Preliminary Geotechnical Report W3.04 - Roadway Alignment / Profile W3.04 - Conceptual Design / Layout W3.04 - Concept Plans W3.04 - Concept Plans W3.04 - Concept Report W3.04 - Concept Report W3.04 - Prepare Concept Package I W3.04 - OC / CJV / Interdiscipline W3.04 - Finalize Structural Concept Reports / Plans W3.04 - Submit Structural Concept Reports and Plans to CJV									
W3.04 - Norther W3.04.1020 W3.04.1030 W3.04.1010 W3.04.1040 W3.04.1050 W3.04.1060 W3.04.1000 W3.04.1100 W3.04.1110	ast of I-270 Flyover Bridge - Structural Concept Reports / Plans W3.04 - Structural Concept Reports / Plans W3.04 - Preliminary Geotechnical Report W3.04 - Roadway Alignment / Profile W3.04 - Conceptual Design / Layout W3.04 - Concept Plans W3.04 - Concept Report W3.04 - Prepare Concept Package W3.04 - QC / CJV / Interdiscipline W3.04 - Finalize Structural Concept Reports / Plans W3.04 - Submit Structural Concept Reports and Plans to CJV W3.04 - CJV Document Processing W3.04 - Submit Structural Concept Reports and Plans to CDOT	41 41 5 2 3 5 5 5 2 5 3 0	41 41 5 2 3 5 5 2 5 3 0	06-Dec-17 06-Dec-17 06-Dec-17 06-Dec-17 08-Dec-17 13-Dec-17 13-Dec-17 20-Dec-17 22-Dec-17 02-Jan-18	02-Feb-18 02-Feb-18 12-Dec-17 07-Dec-17 12-Dec-17 19-Dec-17 21-Dec-17 29-Dec-17 04-Jan-18 04-Jan-18 12-Jan-18	253 253 256 253 253 253 253 253 253 253 253 253 253		II W3.04 - Preliminary Geotechnical Report II W3.04 - Roadway Alignment / Profile II W3.04 - Conceptual Design / Layout II W3.04 - Concept Plans II W3.04 - Concept Plans II W3.04 - Concept Report II W3.04 - Prepare Concept Package II W3.04 - Prepare Concept Package II W3.04 - Finalize Structural Concept Reports / Plans ■ W3.04 - Finalize Structural Concept Reports / Plans ■ W3.04 - Submit Structural Concept Reports and Plans to CJV II W3.04 - CJV Document Processing ■ W3.04 - Submit Structural Concept Reports and Plans to CDOT									
W3.04 - Norther W3.04.1020 W3.04.1030 W3.04.1010 W3.04.1040 W3.04.1050 W3.04.1060 W3.04.1070 W3.04.1100 W3.04.1110 W3.04.1110 W3.04.1140 W3.04.1140 W3.04.1170	ast of I-270 Flyover Bridge - Structural Concept Reports / Plans W3.04 - Structural Concept Reports / Plans W3.04 - Preliminary Geotechnical Report W3.04 - Roadway Alignment / Profile W3.04 - Conceptual Design / Layout W3.04 - Concept Plans W3.04 - Concept Report W3.04 - Prepare Concept Package W3.04 - QC / CJV / Interdiscipline W3.04 - Finalize Structural Concept Reports / Plans W3.04 - Submit Structural Concept Reports and Plans to CJV W3.04 - CJV Document Processing W3.04 - Submit Structural Concept Reports and Plans to CDOT W3.04 - CDOT Review	41 41 5 2 3 5 5 5 2 5 3 0	41 41 5 2 3 5 5 5 2 5 3 0	06-Dec-17 06-Dec-17 06-Dec-17 06-Dec-17 08-Dec-17 13-Dec-17 13-Dec-17 20-Dec-17 22-Dec-17 02-Jan-18	02-Feb-18 02-Feb-18 12-Dec-17 07-Dec-17 12-Dec-17 19-Dec-17 21-Dec-17 29-Dec-17 04-Jan-18 04-Jan-18 12-Jan-18 12-Jan-18	253 253 256 253 253 253 253 253 253 253 253 253 253		II W3.04 - Preliminary Geotechnical Report II W3.04 - Roadway Alignment / Profile II W3.04 - Conceptual Design / Layout II W3.04 - Concept Plans II W3.04 - Concept Report II W3.04 - Prepare Concept Package II W3.04 - Prepare Concept Package II W3.04 - Finalize Structural Concept Reports / Plans I W3.04 - Finalize Structural Concept Reports / Plans W3.04 - Submit Structural Concept Reports and Plans to CJV II W3.04 - CJV Document Processing W3.04 - Submit Structural Concept Reports and Plans to CDOT II W3.04 - GDOT Review									
W3.04 - Northea W3.04.1020 W3.04.1000 W3.04.1030 W3.04.1010 W3.04.1050 W3.04.1060 W3.04.1110 W3.04.1110 W3.04.1110 W3.04.1110 W3.04.1140 W3.04.1170	ast of I-270 Flyover Bridge - Structural Concept Reports / Plans W3.04 - Structural Concept Reports / Plans W3.04 - Preliminary Geotechnical Report W3.04 - Roadway Alignment / Profile W3.04 - Conceptual Design / Layout W3.04 - Concept Plans W3.04 - Concept Report W3.04 - Prepare Concept Package W3.04 - Prepare Concept Package W3.04 - Finalize Structural Concept Reports / Plans W3.04 - Submit Structural Concept Reports and Plans to CJV W3.04 - CJV Document Processing W3.04 - Submit Structural Concept Reports and Plans to CDOT W3.04 - CDOT Review W3.04 - Comment Resolution Meeting (Optional)	41 41 5 2 3 5 5 5 2 5 3 0 6 0	41 41 5 2 3 5 5 5 2 5 3 0 6 0	06-Dec-17 06-Dec-17 06-Dec-17 06-Dec-17 08-Dec-17 13-Dec-17 13-Dec-17 20-Dec-17 22-Dec-17 02-Jan-18 05-Jan-18 15-Jan-18 02-Feb-18	02-Feb-18 02-Feb-18 12-Dec-17 07-Dec-17 12-Dec-17 19-Dec-17 21-Dec-17 29-Dec-17 04-Jan-18 04-Jan-18 12-Jan-18 02-Feb-18 02-Feb-18	253 253 256 253 253 253 253 253 253 253 253 253 253		II W3.04 - Preliminary Geotechnical Report II W3.04 - Roadway Alignment / Profile II W3.04 - Conceptual Design / Layout II W3.04 - Concept Plans II W3.04 - Concept Plans II W3.04 - Concept Report II W3.04 - Prepare Concept Package II W3.04 - Prepare Concept Package II W3.04 - Finalize Structural Concept Reports / Plans ■ W3.04 - Finalize Structural Concept Reports / Plans ■ W3.04 - Submit Structural Concept Reports and Plans to CJV II W3.04 - CJV Document Processing ■ W3.04 - Submit Structural Concept Reports and Plans to CDOT									
W3.04 - Norther W3.04.1020 W3.04.1030 W3.04.1010 W3.04.1040 W3.04.1050 W3.04.1060 W3.04.1070 W3.04.1100 W3.04.1110 W3.04.1140 W3.04.1140 W3.04.1140 W3.04.1140 W3.04.1180 W3.04.1240 W3.04 - Norther	ast of I-270 Flyover Bridge - Structural Concept Reports / Plans W3.04 - Structural Concept Reports / Plans W3.04 - Preliminary Geotechnical Report W3.04 - Roadway Alignment / Profile W3.04 - Conceptual Design / Layout W3.04 - Concept Plans W3.04 - Concept Report W3.04 - Prepare Concept Package W3.04 - Prepare Concept Package W3.04 - Finalize Structural Concept Reports / Plans W3.04 - Submit Structural Concept Reports and Plans to CJV W3.04 - CJV Document Processing W3.04 - Submit Structural Concept Reports and Plans to CDOT W3.04 - CDOT Review W3.04 - Comment Resolution Meeting (Optional) ast of I-270 Flyover Bridge - Preliminary (30% Level) Plan Package	41 41 5 2 3 5 5 2 5 3 0 6 0	41 41 5 2 3 5 5 5 2 5 3 0 6 0	06-Dec-17 06-Dec-17 06-Dec-17 06-Dec-17 08-Dec-17 13-Dec-17 13-Dec-17 20-Dec-17 22-Dec-17 02-Jan-18 05-Jan-18 15-Jan-18 02-Feb-18 15-Dec-17	02-Feb-18 02-Feb-18 12-Dec-17 07-Dec-17 12-Dec-17 19-Dec-17 21-Dec-17 29-Dec-17 04-Jan-18 04-Jan-18 12-Jan-18 12-Jan-18 02-Feb-18 02-Feb-18	253 253 256 253 253 253 253 253 253 253 253 253 253		I W3.04 - Rediminary; Geotechnical Report I W3.04 - Roadway Alignment / Profile I W3.04 - Concept Plans I W3.04 - Prepare Concept Package I W3.04 - Finalize Structural Concept Reports / Plans I W3.04 - Finalize Structural Concept Reports / Plans I W3.04 - Submit Structural Concept Reports and Plans to CJV I W3.04 - Submit Structural Concept Reports and Plans to CJV I W3.04 - CJV Document Processing W3.04 - Submit Structural Concept Reports and Plans to CDOT I W3.04 - CJV Document Processing W3.04 - CJV Document Resolution Meeting (Optional) I W3.04 - CDOT Review I W3.04 - Comment Resolution Meeting (Optional)									
W3.04 - Norther W3.04.1020 W3.04.1030 W3.04.1030 W3.04.1040 W3.04.1050 W3.04.1060 W3.04.1070 W3.04.1100 W3.04.1140 W3.04.1170 W3.04.1170 W3.04.1180 W3.04.1240 W3.04.1240 W3.04.1210	W3.04 - Structural Concept Reports / Plans W3.04 - Preliminary Geotechnical Report W3.04 - Roadway Alignment / Profile W3.04 - Concept Report W3.04 - Concept Plans W3.04 - Concept Report W3.04 - Prepare Concept Package W3.04 - Prepare Concept Package W3.04 - Finalize Structural Concept Reports / Plans W3.04 - Submit Structural Concept Reports and Plans to CJV W3.04 - CJV Document Processing W3.04 - Submit Structural Concept Reports and Plans to CDOT W3.04 - CDOT Review W3.04 - CDOT Review W3.04 - Comment Resolution Meeting (Optional) ast of I-270 Flyover Bridge - Preliminary (30% Level) Plan Package W3.04 - 30% Design	41 41 5 2 3 5 5 5 2 5 3 0 6 0	41 41 5 2 3 5 5 5 2 5 3 0 6 0 15 1 34	06-Dec-17 06-Dec-17 06-Dec-17 06-Dec-17 08-Dec-17 13-Dec-17 13-Dec-17 20-Dec-17 22-Dec-17 02-Jan-18 05-Jan-18 15-Jan-18 02-Feb-18 15-Dec-17	02-Feb-18 02-Feb-18 12-Dec-17 07-Dec-17 12-Dec-17 19-Dec-17 21-Dec-17 29-Dec-17 04-Jan-18 04-Jan-18 12-Jan-18 02-Feb-18 02-Feb-18 02-Feb-18	253 253 256 253 253 253 253 253 253 253 253 253 253		I W3.04 - Readway Alignment / Profile I W3.04 - Roadway Alignment / Profile I W3.04 - Concept Design / Layout I W3.04 - Concept Plans I W3.04 - Concept Plans I W3.04 - Concept Package I W3.04 - Prepare Concept Package I W3.04 - Finalize Structural Concept Reports / Plans ■ W3.04 - Finalize Structural Concept Reports and Plans to CJV I W3.04 - CJV Document Processing ■ W3.04 - CJV Document Processing ■ W3.04 - Submit Structural Concept Reports and Plans to CDOT W3.04 - GDOT Review I W3.04 - COmment Resolution Meeting (Optional)									
W3.04 - Norther W3.04.1020 W3.04.1030 W3.04.1010 W3.04.1040 W3.04.1050 W3.04.1060 W3.04.1070 W3.04.1100 W3.04.1110 W3.04.1140 W3.04.1140 W3.04.1140 W3.04.1140 W3.04.1180 W3.04.1240 W3.04 - Norther	ast of I-270 Flyover Bridge - Structural Concept Reports / Plans W3.04 - Structural Concept Reports / Plans W3.04 - Preliminary Geotechnical Report W3.04 - Roadway Alignment / Profile W3.04 - Conceptual Design / Layout W3.04 - Concept Plans W3.04 - Concept Report W3.04 - Prepare Concept Package W3.04 - Prepare Concept Package W3.04 - Finalize Structural Concept Reports / Plans W3.04 - Submit Structural Concept Reports and Plans to CJV W3.04 - CJV Document Processing W3.04 - Submit Structural Concept Reports and Plans to CDOT W3.04 - CDOT Review W3.04 - Comment Resolution Meeting (Optional) ast of I-270 Flyover Bridge - Preliminary (30% Level) Plan Package	41 41 5 2 3 5 5 2 5 3 0 6 0	41 41 5 2 3 5 5 5 2 5 3 0 6 0	06-Dec-17 06-Dec-17 06-Dec-17 06-Dec-17 08-Dec-17 13-Dec-17 13-Dec-17 20-Dec-17 22-Dec-17 02-Jan-18 05-Jan-18 15-Jan-18 02-Feb-18 15-Dec-17	02-Feb-18 02-Feb-18 12-Dec-17 07-Dec-17 12-Dec-17 19-Dec-17 21-Dec-17 29-Dec-17 04-Jan-18 04-Jan-18 12-Jan-18 12-Jan-18 02-Feb-18 02-Feb-18	253 253 253 256 253 253 253 253 253 253 253 253 253 253		I W3.04 - Rediminary; Geotechnical Report I W3.04 - Roadway Alignment / Profile I W3.04 - Concept Plans I W3.04 - Prepare Concept Package I W3.04 - Finalize Structural Concept Reports / Plans I W3.04 - Finalize Structural Concept Reports / Plans I W3.04 - Submit Structural Concept Reports and Plans to CJV I W3.04 - Submit Structural Concept Reports and Plans to CJV I W3.04 - CJV Document Processing W3.04 - Submit Structural Concept Reports and Plans to CDOT I W3.04 - CJV Document Processing W3.04 - CJV Document Resolution Meeting (Optional) I W3.04 - CDOT Review I W3.04 - Comment Resolution Meeting (Optional)									
W3.04 - Norther W3.04.1020 W3.04.1020 W3.04.1030 W3.04.1040 W3.04.1050 W3.04.1060 W3.04.1070 W3.04.1100 W3.04.1140 W3.04.1170 W3.04.1120 W3.04.1220 W3.04.1220 W3.04.1220	W3.04 - Structural Concept Reports / Plans W3.04 - Preliminary Geotechnical Report W3.04 - Roadway Alignment / Profile W3.04 - Concept Report W3.04 - Concept Plans W3.04 - Concept Report W3.04 - Prepare Concept Package W3.04 - Prepare Concept Package W3.04 - Finalize Structural Concept Reports / Plans W3.04 - Submit Structural Concept Reports and Plans to CJV W3.04 - CJV Document Processing W3.04 - Submit Structural Concept Reports and Plans to CDOT W3.04 - CDOT Review W3.04 - CDOT Review W3.04 - Comment Resolution Meeting (Optional) ast of I-270 Flyover Bridge - Preliminary (30% Level) Plan Package W3.04 - Preliminary 30% Plan Package	41 41 5 2 3 5 5 5 2 5 3 0 6 0 15 1 34 34 34	41 41 5 2 3 5 5 5 2 5 3 0 6 0 15 1 34 34 5	06-Dec-17 06-Dec-17 06-Dec-17 06-Dec-17 08-Dec-17 13-Dec-17 13-Dec-17 20-Dec-17 22-Dec-17 02-Jan-18 05-Jan-18 15-Jan-18 15-Dec-17 15-Dec-17	02-Feb-18 02-Feb-18 12-Dec-17 07-Dec-17 12-Dec-17 19-Dec-17 19-Dec-17 29-Dec-17 04-Jan-18 04-Jan-18 12-Jan-18 02-Feb-18 02-Feb-18 02-Feb-18 02-Feb-18 21-Dec-17	253 253 256 253 253 253 253 253 253 253 253 253 253		I W3.04 - Preliminary Geotechnical Report I W3.04 - Roadway Alignment / Profile II W3.04 - Concept Design / Layout II W3.04 - Concept Plans II W3.04 - Concept Report II W3.04 - Prepare Concept Package II W3.04 - Finalize Structural Concept Reports / Plans II W3.04 - Finalize Structural Concept Reports / Plans W3.04 - Submit Structural Concept Reports and Plans to CUV II W3.04 - CJV Document Processing W3.04 - Submit Structural Concept Reports and Plans to CDOT II W3.04 - CDOT Review II W3.04 - Comment Resolution Meeting (Optional)									
W3.04 - Northes W3.04.1020 W3.04.1030 W3.04.1030 W3.04.1040 W3.04.1050 W3.04.1050 W3.04.1070 W3.04.1100 W3.04.1110 W3.04.1140 W3.04.1120 W3.04.1240 W3.04.1210 W3.04.1220 W3.04.1270	W3.04 - Structural Concept Reports / Plans W3.04 - Preliminary Geotechnical Report W3.04 - Roadway Alignment / Profile W3.04 - Concept Report W3.04 - Concept Plans W3.04 - Concept Report W3.04 - Concept Report W3.04 - Prepare Concept Package W3.04 - Prepare Concept Package W3.04 - Finalize Structural Concept Reports / Plans W3.04 - Submit Structural Concept Reports and Plans to CJV W3.04 - CJV Document Processing W3.04 - Submit Structural Concept Reports and Plans to CDOT W3.04 - CDOT Review W3.04 - CDOT Review W3.04 - Comment Resolution Meeting (Optional) ast of I-270 Flyover Bridge - Preliminary (30% Level) Plan Package W3.04 - Preliminary 30% Plan Package W3.04 - Preliminary 30% Plan Package W3.04 - QC / CJV / Interdiscipline	41 41 5 2 3 5 5 5 2 5 3 0 6 0 15 1 34 34 5 5	41 41 5 2 3 5 5 5 2 5 3 0 6 0 15 1 34 34 5 5	06-Dec-17 06-Dec-17 06-Dec-17 06-Dec-17 08-Dec-17 13-Dec-17 13-Dec-17 20-Dec-17 22-Dec-17 02-Jan-18 15-Jan-18 02-Feb-18 15-Dec-17 15-Dec-17 22-Dec-17	02-Feb-18 02-Feb-18 12-Dec-17 07-Dec-17 12-Dec-17 19-Dec-17 19-Dec-17 29-Dec-17 04-Jan-18 04-Jan-18 12-Jan-18 02-Feb-18 02-Feb-18 02-Feb-18 02-Feb-18 21-Dec-17 29-Dec-17	253 253 253 256 253 253 253 253 253 253 253 253 253 253		W3.04 - Preliminary, Geotechnical Report W3.04 - Roadway-Alignment / Profile W3.04 - Concept Plans W3.04 - Concept Plans W3.04 - Concept Plans W3.04 - Prepare Concept Package W3.04 - Prepare Concept Package W3.04 - Firialize Structural Concept Reports / Plans W3.04 - Firialize Structural Concept Reports and Plans to CJV W3.04 - Submit Structural Concept Reports and Plans to CJV W3.04 - CJV Document Processing W3.04 - CJV Document Processing W3.04 - CDOT Review W3.04 - Comment Resolution Meeting (Optional) W3.04 - 30% Design W3.04 - Preliminary 30% Plan Package W3.04 - GO / CJV / Interdiscipline									
W3.04 - Northes W3.04.1020 W3.04.1030 W3.04.1010 W3.04.1040 W3.04.1050 W3.04.1060 W3.04.1100 W3.04.1110 W3.04.1140 W3.04.1170 W3.04.1240 W3.04.1240 W3.04.1220 W3.04.1220 W3.04.1270 W3.04.1280	Ast of I-270 Flyover Bridge - Structural Concept Reports / Plans W3.04 - Structural Concept Reports / Plans W3.04 - Preliminary Geotechnical Report W3.04 - Roadway Alignment / Profile W3.04 - Concept Lesign / Layout W3.04 - Concept Plans W3.04 - Concept Report W3.04 - Prepare Concept Package W3.04 - Prepare Concept Package W3.04 - Finalize Structural Concept Reports / Plans W3.04 - Submit Structural Concept Reports and Plans to CJV W3.04 - CJV Document Processing W3.04 - Submit Structural Concept Reports and Plans to CDOT W3.04 - CDOT Review W3.04 - COOT Review W3.04 - COOT Review W3.04 - Comment Resolution Meeting (Optional) ast of I-270 Flyover Bridge - Preliminary (30% Level) Plan Package W3.04 - QC / CJV / Interdiscipline W3.04 - Finalize	41 41 5 2 3 5 5 5 2 5 3 0 6 0 15 1 1 34 34 5 5 3	41 41 5 2 3 5 5 5 2 5 3 0 6 0 15 1 34 34 5 5 3	06-Dec-17 06-Dec-17 06-Dec-17 06-Dec-17 08-Dec-17 13-Dec-17 13-Dec-17 20-Dec-17 22-Dec-17 02-Jan-18 15-Jan-18 02-Feb-18 15-Dec-17 15-Dec-17 22-Dec-17	02-Feb-18 02-Feb-18 12-Dec-17 07-Dec-17 12-Dec-17 19-Dec-17 19-Dec-17 21-Dec-17 29-Dec-17 04-Jan-18 12-Jan-18 12-Jan-18 02-Feb-18 02-Feb-18 02-Feb-18 02-Feb-18 01-Dec-17 01-Jan-18	253 253 253 256 253 253 253 253 253 253 253 253 253 253		II W3.04 - Preliminary Geotechnical Report W3.04 - Concept Plans W3.04 - Concept Plans W3.04 - Concept Plans W3.04 - Concept Plans W3.04 - Prepare Concept Package W3.04 - Prepare Concept Package W3.04 - Prepare Concept Peport W3.04 - Frinalize Structural Concept Reports / Plans W3.04 - Frinalize Structural Concept Reports and Plans to CIV W3.04 - Submit Structural Concept Reports and Plans to CIV W3.04 - CJV Document Processing W3.04 - Submit Structural Concept Reports and Plans to CIOT W3.04 - COmment Resolution Meeting (Optional) W3.04 - Comment Resolution Meeting (Optional) W3.04 - Preliminary 30% Plan Package II W3.04 - QQ / CJV / Interdiscipline W3.04 - Finalize	W3.04 - Northes W3.04.1020 W3.04.1030 W3.04.1010 W3.04.1040 W3.04.1050 W3.04.1060 W3.04.1100 W3.04.1110 W3.04.1140 W3.04.1170 W3.04.1240 W3.04.1220 W3.04.1220 W3.04.1220 W3.04.1280 W3.04.1280 W3.04.1290	Ast of I-270 Flyover Bridge - Structural Concept Reports / Plans W3.04 - Structural Concept Reports / Plans W3.04 - Preliminary Geotechnical Report W3.04 - Roadway Alignment / Profile W3.04 - Concept Lans W3.04 - Concept Plans W3.04 - Concept Plans W3.04 - Prepare Concept Package W3.04 - Prepare Concept Package W3.04 - Finalize Structural Concept Reports / Plans W3.04 - Submit Structural Concept Reports and Plans to CJV W3.04 - CJV Document Processing W3.04 - Submit Structural Concept Reports and Plans to CDOT W3.04 - Submit Structural Concept Reports and Plans to CDOT W3.04 - CDOT Review W3.04 - CODT Review W3.04 - Comment Resolution Meeting (Optional) ast of I-270 Flyover Bridge - Preliminary (30% Level) Plan Package W3.04 - QC / CJV / Interdiscipline W3.04 - Finalize W3.04 - Preliminary (30% Level) Plan Package Submittal	41 41 5 2 3 5 5 5 2 5 3 0 6 0 15 1 1 34 34 5 5 5	41 41 5 2 3 5 5 5 2 5 3 0 6 0 15 1 34 34 5 5 3 0	06-Dec-17 06-Dec-17 06-Dec-17 06-Dec-17 08-Dec-17 13-Dec-17 13-Dec-17 20-Dec-17 22-Dec-17 02-Jan-18 15-Jan-18 02-Feb-18 15-Dec-17 15-Dec-17 22-Dec-17 02-Jan-18	02-Feb-18 02-Feb-18 12-Dec-17 07-Dec-17 12-Dec-17 19-Dec-17 19-Dec-17 21-Dec-17 29-Dec-17 04-Jan-18 12-Jan-18 12-Jan-18 02-Feb-18 02-Feb-18 02-Feb-18 02-Feb-18 01-Dec-17 29-Dec-17 04-Jan-18	253 253 253 256 253 253 253 253 253 253 253 253 253 253		II W3.04 - Preliminary Geotechnical Report I W3.04 - Roadway Alignment / Profile I W3.04 - Concept Plans I W3.04 - Concept Plans I W3.04 - Concept Report I W3.04 - Concept Report I W3.04 - Prepare Concept Package I W3.04 - Finalize Structural Concept Reports / Plans I W3.04 - Finalize Structural Concept Reports / Plans W3.04 - Submit Structural Concept Reports and Plans to C/V I W3.04 - Submit Structural Concept Reports and Plans to C/OT I W3.04 - Submit Structural Concept Reports and Plans to C/OT I W3.04 - GDQT Review I W3.04 - Comment Resolution Meeting (Optional) I W3.04 - Preliminary 30% Plan Package I W3.04 - GROUN / Interdiscipline I W3.04 - Finalize W3.04 - Finalize W3.04 - Finalize W3.04 - Finalize W3.04 - Preliminary (30% Level)Plan Package Submittal
W3.04 - Northea W3.04.1020 W3.04.1030 W3.04.1030 W3.04.1040 W3.04.1050 W3.04.1070 W3.04.1100 W3.04.1110 W3.04.1140 W3.04.1170 W3.04.1240 W3.04.1220 W3.04.1220 W3.04.1220 W3.04.1280 W3.04.1290 W3.04.1290 W3.04.1300	ast of I-270 Flyover Bridge - Structural Concept Reports / Plans W3.04 - Structural Concept Reports / Plans W3.04 - Preliminary Geotechnical Report W3.04 - Roadway Alignment / Profile W3.04 - Conceptual Design / Layout W3.04 - Concept Plans W3.04 - Concept Report W3.04 - Prepare Concept Package W3.04 - Goreept Package W3.04 - Finalize Structural Concept Reports / Plans W3.04 - Submit Structural Concept Reports and Plans to CJV W3.04 - CJV Document Processing W3.04 - Submit Structural Concept Reports and Plans to CDOT W3.04 - CDOT Review W3.04 - Comment Resolution Meeting (Optional) ast of I-270 Flyover Bridge - Preliminary (30% Level) Plan Package W3.04 - QC / CJV / Interdiscipline W3.04 - Finalize W3.04 - Preliminary (30% Level) Plan Package Submittal W3.04 - Preliminary (30% Level) Plan Package Submittal W3.04 - Submit Preliminary (30% Level) Plan Package to CDOT	41 41 5 2 3 5 5 5 2 5 3 0 6 0 15 1 1 34 34 5 5 5 3	41 41 5 2 3 5 5 5 2 5 3 0 6 0 15 1 34 34 5 5 3 0 6	06-Dec-17 06-Dec-17 06-Dec-17 06-Dec-17 08-Dec-17 13-Dec-17 13-Dec-17 20-Dec-17 22-Dec-17 02-Jan-18 15-Jan-18 02-Feb-18 15-Dec-17 15-Dec-17 22-Dec-17 02-Jan-18	02-Feb-18 02-Feb-18 12-Dec-17 07-Dec-17 12-Dec-17 19-Dec-17 19-Dec-17 29-Dec-17 04-Jan-18 12-Jan-18 02-Feb-18 02-Feb-18 02-Feb-18 02-Feb-18 01-Dec-17 29-Dec-17 04-Jan-18	253 253 253 253 253 253 253 253		II W3.04 Preliminary Geotechnical Report I W3.04 Raadway Alignment / Profile II W3.04 Concept Plans II W3.04 Concept Plans II W3.04 Concept Plans II W3.04 Prepare Concept Package II W3.04 Prepare Concept Package II W3.04 Finalize Structural Concept Reports / Plans II W3.04 Finalize Structural Concept Reports and Plans to CJV II W3.04 Submit Structural Concept Reports and Plans to CJV II W3.04 CJV Document Processing W3.04 Submit Structural Concept Reports and Plans to CDOT II W3.04 GDOT Review II W3.04 GDOT Review II W3.04 Preliminary 30% Plan Package II W3.04 Preliminary 30% Plan Package II W3.04 GDOT Review II W3.04 Finalize W3.04 Finalize W3.04 Finalize W3.04 Finalize W3.04 Submit Preliminary (30% Level)Plan Package to GDOT									
W3.04 - Northea W3.04.1020 W3.04.1030 W3.04.1010 W3.04.1050 W3.04.1060 W3.04.1110 W3.04.1110 W3.04.1110 W3.04.1120 W3.04.1220 W3.04.1220 W3.04.1290 W3.04.1300 W3.04.1320	ast of I-270 Flyover Bridge - Structural Concept Reports / Plans W3.04 - Structural Concept Reports / Plans W3.04 - Preliminary Geotechnical Report W3.04 - Roadway Alignment / Profile W3.04 - Conceptual Design / Layout W3.04 - Concept Plans W3.04 - Concept Report W3.04 - Prepare Concept Package W3.04 - Goreept Package W3.04 - Finalize Structural Concept Reports / Plans W3.04 - Submit Structural Concept Reports and Plans to CJV W3.04 - CJV Document Processing W3.04 - Submit Structural Concept Reports and Plans to CDOT W3.04 - CDOT Review W3.04 - Comment Resolution Meeting (Optional) ast of I-270 Flyover Bridge - Preliminary (30% Level) Plan Package W3.04 - QC / CJV / Interdiscipline W3.04 - Finalize W3.04 - Finalize W3.04 - Preliminary (30% Level) Plan Package Submittal W3.04 - CJV Document Processing W3.04 - Submit Preliminary (30% Level) Plan Package to CDOT W3.04 - Submit Preliminary (30% Level) Plan Package to CDOT	41 41 5 2 3 5 5 5 2 5 3 0 6 0 15 1 1 34 34 5 5 5 3	41 41 5 2 3 5 5 5 2 5 3 0 6 0 15 1 34 34 5 5 3 0 6	06-Dec-17 06-Dec-17 06-Dec-17 06-Dec-17 08-Dec-17 13-Dec-17 13-Dec-17 20-Dec-17 22-Dec-17 02-Jan-18 15-Jan-18 15-Dec-17 15-Dec-17 15-Dec-17 22-Dec-17 02-Jan-18	02-Feb-18 02-Feb-18 12-Dec-17 07-Dec-17 12-Dec-17 19-Dec-17 21-Dec-17 29-Dec-17 04-Jan-18 04-Jan-18 12-Jan-18 02-Feb-18 02-Feb-18 02-Feb-18 21-Dec-17 29-Dec-17 04-Jan-18 12-Jan-18 02-Feb-18 04-Jan-18 04-Jan-18 04-Jan-18	253 253 253 256 253 253 253 253 253 253 253 253 253 253		I : W3.04 : Preliminary Geotechnical Report I : W3.04 : Raadway Alignment / Profile I : W3.04 : Conceptual Design / Layout I : W3.04 : Concept Plans I : W3.04 : Concept Report I : W3.04 : Concept Report I : W3.04 : Concept Report I : W3.04 : Preliminary Geotechnical Concept Reports / Plans I : W3.04 : Finalize Structural Concept Reports / Plans I : W3.04 : Finalize Structural Concept Reports and Plans to CJV I : W3.04 : CJV Document Processing W3.04 : Submit Structural Concept Reports and Plans to CDOT I : W3.04 : GDOT Review I : W3.04 : GDOT Review I : W3.04 : GDOT Review I : W3.04 : Preliminary 30% Plan Package I : W3.04 : Preliminary 30% Level) Plan Package Submittal I : W3.04 : CJV Document Processing W3.04 : CJV Document Processing W3.04 : Submit Preliminary (30% Level) Plan Package to CDOT I : W3.04 : CJV Document Processing W3.04 : Submit Preliminary (30% Level) Plan Package to CDOT I : W3.04 : Submit Preliminary (30% Level) Plan Package fo CDOT I : W3.04 : Submit Preliminary (30% Level) Plan Package fo CDOT I : W3.04 : Submit Preliminary (30% Level) Plan Package fo CDOT I : W3.04 : Submit Preliminary (30% Level) Plan Package fo CDOT I : W3.04 : Submit Preliminary (30% Level) Plan Package fo CDOT I : W3.04 : Submit Preliminary (30% Level) Plan Package fo CDOT I : W3.04 : Submit Preliminary (30% Level) Plan Package fo CDOT I : W3.04 : Submit Preliminary (30% Level) Plan Package fo CDOT I : W3.04 : Submit Preliminary (30% Level) Plan Package fo CDOT									
W3.04 - Northea W3.04.1020 W3.04.1030 W3.04.1010 W3.04.1050 W3.04.1060 W3.04.1110 W3.04.1110 W3.04.1110 W3.04.1120 W3.04.1220 W3.04.1220 W3.04.1220 W3.04.1320 W3.04.1320 W3.04.1350	ast of I-270 Flyover Bridge - Structural Concept Reports / Plans W3.04 - Structural Concept Reports / Plans W3.04 - Preliminary Geotechnical Report W3.04 - Roadway Alignment / Profile W3.04 - Concept Plans W3.04 - Concept Plans W3.04 - Concept Report W3.04 - Prepare Concept Package W3.04 - Prepare Concept Package W3.04 - Finalize Structural Concept Reports / Plans W3.04 - Submit Structural Concept Reports and Plans to CJV W3.04 - CJV Document Processing W3.04 - Submit Structural Concept Reports and Plans to CDOT W3.04 - CDOT Review W3.04 - Comment Resolution Meeting (Optional) ast of I-270 Flyover Bridge - Preliminary (30% Level) Plan Package W3.04 - Reports Plans W3.04 - Preliminary 30% Plan Package W3.04 - Preliminary 30% Plan Package W3.04 - Preliminary (30% Level) Plan Package Submittal W3.04 - Submit Preliminary (30% Level) Plan Package to CDOT W3.04 - Submit Preliminary (30% Level) Plan Package to CDOT	41 41 5 2 3 5 5 5 2 5 3 0 6 0 15 1 34 34 5 5 5 3 0 0	41 41 5 2 3 5 5 5 2 5 3 0 6 0 15 1 34 34 5 5 6 0 15 1	06-Dec-17 06-Dec-17 06-Dec-17 06-Dec-17 08-Dec-17 13-Dec-17 13-Dec-17 20-Dec-17 22-Dec-17 02-Jan-18 15-Jan-18 15-Dec-17 15-Dec-17 15-Dec-17 22-Dec-17 02-Jan-18	02-Feb-18 02-Feb-18 12-Dec-17 07-Dec-17 12-Dec-17 19-Dec-17 21-Dec-17 29-Dec-17 04-Jan-18 04-Jan-18 12-Jan-18 02-Feb-18 02-Feb-18 02-Feb-18 21-Dec-17 29-Dec-17 04-Jan-18 12-Jan-18 02-Feb-18 04-Jan-18 04-Jan-18 04-Jan-18	253 253 253 256 253 253 253 253 253 253 253 253 253 253		II W3.04 Preliminary Geotechnical Report I W3.04 Raadway Alignment / Profile II W3.04 Concept Plans II W3.04 Concept Plans II W3.04 Concept Plans II W3.04 Prepare Concept Package II W3.04 Prepare Concept Package II W3.04 Finalize Structural Concept Reports / Plans II W3.04 Finalize Structural Concept Reports and Plans to CJV II W3.04 Submit Structural Concept Reports and Plans to CJV II W3.04 CJV Document Processing W3.04 Submit Structural Concept Reports and Plans to CDOT II W3.04 GDOT Review II W3.04 GDOT Review II W3.04 Preliminary 30% Plan Package II W3.04 Preliminary 30% Plan Package II W3.04 GDOT Review II W3.04 Finalize W3.04 Finalize W3.04 Finalize W3.04 Finalize W3.04 Submit Preliminary (30% Level)Plan Package to GDOT									
W3.04 - Northea W3.04.1020 W3.04.1030 W3.04.1010 W3.04.1050 W3.04.1060 W3.04.1110 W3.04.1110 W3.04.1110 W3.04.1120 W3.04.1220 W3.04.1220 W3.04.1220 W3.04.1320 W3.04.1320 W3.04.1350	ast of I-270 Flyover Bridge - Structural Concept Reports / Plans W3.04 - Structural Concept Reports / Plans W3.04 - Preliminary Geotechnical Report W3.04 - Roadway Alignment / Profile W3.04 - Conceptual Design / Layout W3.04 - Concept Plans W3.04 - Concept Report W3.04 - Prepare Concept Package W3.04 - Goreept Package W3.04 - Finalize Structural Concept Reports / Plans W3.04 - Submit Structural Concept Reports and Plans to CJV W3.04 - CJV Document Processing W3.04 - Submit Structural Concept Reports and Plans to CDOT W3.04 - CDOT Review W3.04 - Comment Resolution Meeting (Optional) ast of I-270 Flyover Bridge - Preliminary (30% Level) Plan Package W3.04 - QC / CJV / Interdiscipline W3.04 - Finalize W3.04 - Finalize W3.04 - Preliminary (30% Level) Plan Package Submittal W3.04 - CJV Document Processing W3.04 - Submit Preliminary (30% Level) Plan Package to CDOT W3.04 - Submit Preliminary (30% Level) Plan Package to CDOT	41 41 5 2 3 5 5 5 2 5 3 0 6 0 15 1 34 34 5 5 5 3 0	41 41 5 2 3 5 5 5 2 5 3 0 6 0 15 1 34 34 5 5 6 0 15 1	06-Dec-17 06-Dec-17 06-Dec-17 06-Dec-17 08-Dec-17 13-Dec-17 13-Dec-17 20-Dec-17 22-Dec-17 02-Jan-18 15-Jan-18 15-Dec-17 15-Dec-17 15-Dec-17 22-Dec-17 02-Jan-18	02-Feb-18 02-Feb-18 12-Dec-17 07-Dec-17 12-Dec-17 19-Dec-17 21-Dec-17 29-Dec-17 04-Jan-18 04-Jan-18 12-Jan-18 02-Feb-18 02-Feb-18 02-Feb-18 21-Dec-17 29-Dec-17 04-Jan-18 12-Jan-18 02-Feb-18 04-Jan-18 04-Jan-18 04-Jan-18	253 253 253 256 253 253 253 253 253 253 253 253 253 253		I : W3.04 : Preliminary Geotechnical Report I : W3.04 : Raadway Alignment / Profile I : W3.04 : Conceptual Design / Layout I : W3.04 : Concept Plans I : W3.04 : Concept Report I : W3.04 : Concept Report I : W3.04 : Concept Report I : W3.04 : Preliminary Geotechnical Concept Reports / Plans I : W3.04 : Finalize Structural Concept Reports / Plans I : W3.04 : Finalize Structural Concept Reports and Plans to CJV I : W3.04 : CJV Document Processing W3.04 : Submit Structural Concept Reports and Plans to CDOT I : W3.04 : GDOT Review I : W3.04 : GDOT Review I : W3.04 : GDOT Review I : W3.04 : Preliminary 30% Plan Package I : W3.04 : Preliminary 30% Level) Plan Package Submittal I : W3.04 : CJV Document Processing W3.04 : CJV Document Processing W3.04 : Submit Preliminary (30% Level) Plan Package to CDOT I : W3.04 : CJV Document Processing W3.04 : Submit Preliminary (30% Level) Plan Package to CDOT I : W3.04 : Submit Preliminary (30% Level) Plan Package fo CDOT I : W3.04 : Submit Preliminary (30% Level) Plan Package fo CDOT I : W3.04 : Submit Preliminary (30% Level) Plan Package fo CDOT I : W3.04 : Submit Preliminary (30% Level) Plan Package fo CDOT I : W3.04 : Submit Preliminary (30% Level) Plan Package fo CDOT I : W3.04 : Submit Preliminary (30% Level) Plan Package fo CDOT I : W3.04 : Submit Preliminary (30% Level) Plan Package fo CDOT I : W3.04 : Submit Preliminary (30% Level) Plan Package fo CDOT I : W3.04 : Submit Preliminary (30% Level) Plan Package fo CDOT									
W3.04 - Northese W3.04.1020 W3.04.1030 W3.04.1010 W3.04.1050 W3.04.1060 W3.04.1100 W3.04.1110 W3.04.1110 W3.04.1110 W3.04.1120 W3.04.1240 W3.04.1220 W3.04.1220 W3.04.1220 W3.04.1320 W3.04.1350 W3.04 - Northese	ast of I-270 Flyover Bridge - Structural Concept Reports / Plans W3.04 - Structural Concept Reports / Plans W3.04 - Preliminary Geotechnical Report W3.04 - Roadway Alignment / Profile W3.04 - Conceptual Design / Layout W3.04 - Concept Plans W3.04 - Concept Report W3.04 - Prepare Concept Package W3.04 - Prepare Concept Package W3.04 - Finalize Structural Concept Reports / Plans W3.04 - Submit Structural Concept Reports and Plans to CJV W3.04 - Submit Structural Concept Reports and Plans to CDOT W3.04 - Submit Structural Concept Reports and Plans to CDOT W3.04 - CDOT Review W3.04 - COMment Resolution Meeting (Optional) ast of I-270 Flyover Bridge - Preliminary (30% Level) Plan Package W3.04 - QC / CJV / Interdiscipline W3.04 - Preliminary (30% Level) Plan Package Submittal W3.04 - Preliminary (30% Level) Plan Package Submittal W3.04 - Submit Preliminary (30% Level) Plan Package to CDOT W3.04 - Submit Preliminary (30% Level) Plan Package to CDOT W3.04 - CDOT Review - 30% W3.04 - CDOT Review - 30% W3.04 - CDOT Review - 30% W3.04 - CDOT Review - 30% W3.04 - Finalice - Final (100% Level) Plan Package	41 41 5 2 3 5 5 5 2 5 3 0 6 0 15 1 34 34 5 5 5 3 0 0	41 41 5 2 3 5 5 5 2 5 3 0 6 0 15 1 34 34 5 5 3 0 6 0 15 1 17 17 18 18 18 18 18 18 18 18 18 18	06-Dec-17 06-Dec-17 06-Dec-17 06-Dec-17 08-Dec-17 13-Dec-17 13-Dec-17 20-Dec-17 22-Dec-17 02-Jan-18 15-Jan-18 15-Dec-17 15-Dec-17 15-Dec-17 22-Dec-17 02-Jan-18 05-Jan-18	02-Feb-18 02-Feb-18 12-Dec-17 07-Dec-17 12-Dec-17 19-Dec-17 21-Dec-17 29-Dec-17 04-Jan-18 04-Jan-18 12-Jan-18 02-Feb-18 02-Feb-18 02-Feb-18 21-Dec-17 29-Dec-17 04-Jan-18 12-Jan-18 02-Feb-18 04-Jan-18 04-Jan-18 04-Jan-18	253 253 253 256 253 253 253 253 253 253 253 253 253 253		I W3.04 - Roadway/Alignment/ Profile I W3.04 - Conceptual Design / Layout I W3.04 - Concept Plans I W3.04 - Concept Plans W3.04 - Concept Plans W3.04 - Concept Plans I W3.04 - Prepare Concept Package I W3.04 - Prepare Concept Package I W3.04 - Finalize Structural Concept Reports / Plans W3.04 - Finalize Structural Concept Reports and Plans to CiV I W3.04 - CJV Document Processing W3.04 - CJV Document Processing W3.04 - GDOT Review W3.04 - GOOT Review W3.04 - GOOT Review W3.04 - Preliminary 30% Plan Package W3.04 - Finalize W3.04 - Finalize W3.04 - Preliminary 30% Level)Plan Package W3.04 - Finalize W3.04 - CJV Document Processing W3.04 - Finalize W3.04 - GOOT Review W3.04 - GOOT Review W3.04 - GOOT Review W3.04 - Comment Resolution Meeting (Optional)									
W3.04 - Northea W3.04.1020 W3.04.1030 W3.04.1040 W3.04.1050 W3.04.1060 W3.04.1070 W3.04.1110 W3.04.1110 W3.04.1170 W3.04.1120 W3.04.1220 W3.04.1220 W3.04.1220 W3.04.1220 W3.04.1220 W3.04.1230 W3.04.1350 W3.04.1350 W3.04.1350 W3.04.1350 W3.04 - Northea W3.04.1350 W3.04 - Northea W3.04 -	ast of I-270 Flyover Bridge - Structural Concept Reports / Plans W3.04 - Structural Concept Reports / Plans W3.04 - Preliminary Geotechnical Report W3.04 - Roadway Alignment / Profile W3.04 - Concept Plans W3.04 - Concept Plans W3.04 - Concept Plans W3.04 - Prepare Concept Package W3.04 - QC / CJV / Interdiscipline W3.04 - Finalize Structural Concept Reports / Plans W3.04 - Submit Structural Concept Reports and Plans to CJV W3.04 - Submit Structural Concept Reports and Plans to CDOT W3.04 - Submit Structural Concept Reports and Plans to CDOT W3.04 - CDOT Review W3.04 - CODOT Review W3.04 - Comment Resolution Meeting (Optional) ast of I-270 Flyover Bridge - Preliminary (30% Level) Plan Package W3.04 - QC / CJV / Interdiscipline W3.04 - Finalize W3.04 - Preliminary (30% Level) Plan Package Submittal W3.04 - CJV Document Processing W3.04 - Submit Preliminary (30% Level) Plan Package to CDOT W3.04 - Submit Preliminary (30% Level) Plan Package to CDOT W3.04 - CDOT Review - 30% W3.04 - CDOT Review - 30% W3.04 - Comment Resolution Meeting (Optional) ast of I-270 Flyover Bridge - Final (100% Level) Plan Package	41 41 5 2 3 5 5 5 2 5 3 0 6 0 15 1 34 34 5 5 5 3 0 0	41 41 5 2 3 5 5 5 2 5 3 0 6 0 15 1 34 34 5 5 3 0 6 0 15 1 17 17 18 18 18 18 18 18 18 18 18 18	06-Dec-17 06-Dec-17 06-Dec-17 06-Dec-17 08-Dec-17 13-Dec-17 13-Dec-17 20-Dec-17 22-Dec-17 02-Jan-18 15-Jan-18 15-Dec-17 15-Dec-17 15-Dec-17 22-Dec-17 02-Jan-18 05-Jan-18	02-Feb-18 02-Feb-18 12-Dec-17 07-Dec-17 12-Dec-17 19-Dec-17 21-Dec-17 29-Dec-17 04-Jan-18 04-Jan-18 12-Jan-18 02-Feb-18 02-Feb-18 02-Feb-18 21-Dec-17 29-Dec-17 04-Jan-18 12-Jan-18 02-Feb-18 04-Jan-18 04-Jan-18 04-Jan-18	253 253 253 256 253 253 253 253 253 253 253 253 253 253		I : W3.04 : Preliminary Geotechnical Report I : W3.04 : Raadway Alignment / Profile I : W3.04 : Conceptual Design / Layout I : W3.04 : Concept Plans I : W3.04 : Concept Report I : W3.04 : Concept Report I : W3.04 : Concept Report I : W3.04 : Preliminary Geotechnical Concept Reports / Plans I : W3.04 : Finalize Structural Concept Reports / Plans I : W3.04 : Finalize Structural Concept Reports and Plans to CJV I : W3.04 : CJV Document Processing W3.04 : Submit Structural Concept Reports and Plans to CDOT I : W3.04 : GDOT Review I : W3.04 : GDOT Review I : W3.04 : GDOT Review I : W3.04 : Preliminary 30% Plan Package I : W3.04 : Preliminary 30% Level) Plan Package Submittal I : W3.04 : CJV Document Processing W3.04 : CJV Document Processing W3.04 : Submit Preliminary (30% Level) Plan Package to CDOT I : W3.04 : CJV Document Processing W3.04 : Submit Preliminary (30% Level) Plan Package to CDOT I : W3.04 : Submit Preliminary (30% Level) Plan Package fo CDOT I : W3.04 : Submit Preliminary (30% Level) Plan Package fo CDOT I : W3.04 : Submit Preliminary (30% Level) Plan Package fo CDOT I : W3.04 : Submit Preliminary (30% Level) Plan Package fo CDOT I : W3.04 : Submit Preliminary (30% Level) Plan Package fo CDOT I : W3.04 : Submit Preliminary (30% Level) Plan Package fo CDOT I : W3.04 : Submit Preliminary (30% Level) Plan Package fo CDOT I : W3.04 : Submit Preliminary (30% Level) Plan Package fo CDOT I : W3.04 : Submit Preliminary (30% Level) Plan Package fo CDOT									
W3.04 - Northea W3.04.1020 W3.04.1030 W3.04.1040 W3.04.1050 W3.04.1060 W3.04.1110 W3.04.1110 W3.04.1110 W3.04.1110 W3.04.1120 W3.04.1220 W3.04.1220 W3.04.1220 W3.04.1220 W3.04.1220 W3.04.1320 W3.04.1350 W3.04.1350 W3.04.1350 W3.04 - Northea W3.04.1350 W3.04 - Northea W3.04.1350 W3.04 - Northea W3.04.1350 W3.04 - Northea W3.04 - Nort	ast of I-270 Flyover Bridge - Structural Concept Reports / Plans W3.04 - Structural Concept Reports / Plans W3.04 - Preliminary Geotechnical Report W3.04 - Roadway Alignment / Profile W3.04 - Conceptual Design / Layout W3.04 - Concept Plans W3.04 - Concept Plans W3.04 - Prepare Concept Package W3.04 - Prepare Concept Package W3.04 - Finalize Structural Concept Reports / Plans W3.04 - Submit Structural Concept Reports and Plans to CJV W3.04 - Submit Structural Concept Reports and Plans to CDOT W3.04 - Submit Structural Concept Reports and Plans to CDOT W3.04 - CDOT Review W3.04 - Comment Resolution Meeting (Optional) ast of I-270 Flyover Bridge - Preliminary (30% Level) Plan Package W3.04 - QC / CJV / Interdiscipline W3.04 - Preliminary 30% Plan Package W3.04 - Preliminary (30% Level)Plan Package Submittal W3.04 - CJV Document Processing W3.04 - Submit Preliminary (30% Level)Plan Package to CDOT W3.04 - Submit Preliminary (30% Level)Plan Package to CDOT W3.04 - CDOT Review - 30% W3.04 - CDOT Review - 30% W3.04 - Comment Resolution Meeting (Optional) ast of I-270 Flyover Bridge - Final (100% Level) Plan Package	41 41 5 2 3 5 5 5 2 5 3 0 6 0 15 1 34 34 5 5 5 3 0 6 0	41 41 5 2 3 5 5 5 2 5 3 0 6 0 15 1 34 34 5 5 3 0 6 0 15 1 72	06-Dec-17 06-Dec-17 06-Dec-17 06-Dec-17 06-Dec-17 08-Dec-17 13-Dec-17 13-Dec-17 20-Dec-17 22-Dec-17 02-Jan-18 15-Jan-18 02-Feb-18 15-Dec-17 15-Dec-17 22-Dec-17 02-Jan-18 05-Jan-18 15-Jan-18 05-Jan-18	02-Feb-18 02-Feb-18 12-Dec-17 07-Dec-17 12-Dec-17 19-Dec-17 21-Dec-17 29-Dec-17 04-Jan-18 04-Jan-18 12-Jan-18 02-Feb-18 02-Feb-18 02-Feb-18 21-Dec-17 29-Dec-17 04-Jan-18 12-Jan-18 02-Feb-18 04-Jan-18 04-Jan-18 04-Jan-18	253 253 253 256 253 253 253 253 253 253 253 253 253 253		I. W3.04 - Readway Alignment / Profile I. W3.04 - Conceptual Design / Layout I. W3.04 - Conceptual Design / Layout I. W3.04 - Concept Plans I. W3.04 - Concept Plans I. W3.04 - Concept Plans I. W3.04 - Prepare Concept Package I. W3.04 - Finalize Structural Concept Reports / Plans I. W3.04 - Finalize Structural Concept Reports and Plans to CiV I. W3.04 - Submit Structural Concept Reports and Plans to CiV I. W3.04 - Submit Structural Concept Reports and Plans to CiV I. W3.04 - CIV Document Processing W3.04 - GDOT Review I. W3.04 - Gomment Resolution Meeting (Optional) I. W3.04 - Preliminary 30% Plan Package I. W3.04 - Finalize I. W3.04 - Submit Preliminary (30% Level)Plan Package Submittal I. W3.04 - COV Document Processing W3.04 - Submit Preliminary (30% Level)Plan Package fo GDOT I. W3.04 - GDOT Review - 30%									
W3.04 - Northea W3.04.1020 W3.04.1030 W3.04.1010 W3.04.1050 W3.04.1060 W3.04.1110 W3.04.1110 W3.04.1110 W3.04.1110 W3.04.1170 W3.04.120 W3.04.1220 W3.04.1220 W3.04.1220 W3.04.1220 W3.04.1220 W3.04.1220 W3.04.1220 W3.04.1220 W3.04.1220 W3.04.1230 W3.04.1310 W3.04.1320 W3.04.1350 W3.04.1350 W3.04 - Northea	ast of I-270 Flyover Bridge - Structural Concept Reports / Plans W3.04 - Structural Concept Reports / Plans W3.04 - Preliminary Geotechnical Report W3.04 - Roadway Alignment / Profile W3.04 - Concept Plans W3.04 - Concept Plans W3.04 - Concept Plans W3.04 - Prepare Concept Package W3.04 - QC / CJV / Interdiscipline W3.04 - Finalize Structural Concept Reports / Plans W3.04 - Submit Structural Concept Reports and Plans to CJV W3.04 - Submit Structural Concept Reports and Plans to CDOT W3.04 - Submit Structural Concept Reports and Plans to CDOT W3.04 - CDOT Review W3.04 - CODOT Review W3.04 - Comment Resolution Meeting (Optional) ast of I-270 Flyover Bridge - Preliminary (30% Level) Plan Package W3.04 - QC / CJV / Interdiscipline W3.04 - Finalize W3.04 - Preliminary (30% Level) Plan Package Submittal W3.04 - CJV Document Processing W3.04 - Submit Preliminary (30% Level) Plan Package to CDOT W3.04 - Submit Preliminary (30% Level) Plan Package to CDOT W3.04 - CDOT Review - 30% W3.04 - CDOT Review - 30% W3.04 - Comment Resolution Meeting (Optional) ast of I-270 Flyover Bridge - Final (100% Level) Plan Package	41 41 5 2 3 5 5 5 2 5 3 0 6 0 15 1 34 34 5 5 5 3 0 6 0	41 41 5 2 3 5 5 5 2 5 3 0 6 0 15 1 34 34 5 5 3 0 6 0 15 1 17 17 18 18 18 18 18 18 18 18 18 18	06-Dec-17 06-Dec-17 06-Dec-17 06-Dec-17 06-Dec-17 08-Dec-17 13-Dec-17 13-Dec-17 20-Dec-17 22-Dec-17 02-Jan-18 15-Jan-18 02-Feb-18 15-Dec-17 15-Dec-17 22-Dec-17 02-Jan-18 05-Jan-18 15-Jan-18 05-Jan-18	02-Feb-18 02-Feb-18 12-Dec-17 07-Dec-17 12-Dec-17 19-Dec-17 21-Dec-17 29-Dec-17 04-Jan-18 04-Jan-18 12-Jan-18 02-Feb-18 02-Feb-18 02-Feb-18 21-Dec-17 29-Dec-17 04-Jan-18 12-Jan-18 02-Feb-18 04-Jan-18 04-Jan-18 04-Jan-18	253 253 253 256 253 253 253 253 253 253 253 253 253 253		I W3.04 - Roadway/Alignment/ Profile I W3.04 - Conceptual Design / Layout I W3.04 - Concept Plans I W3.04 - Concept Plans W3.04 - Concept Plans W3.04 - Concept Plans I W3.04 - Prepare Concept Package I W3.04 - Prepare Concept Package I W3.04 - Finalize Structural Concept Reports / Plans W3.04 - Finalize Structural Concept Reports and Plans to CiV I W3.04 - CJV Document Processing W3.04 - CJV Document Processing W3.04 - GDOT Review W3.04 - GOOT Review W3.04 - GOOT Review W3.04 - Preliminary 30% Plan Package W3.04 - Finalize W3.04 - Finalize W3.04 - Preliminary 30% Level)Plan Package W3.04 - Finalize W3.04 - CJV Document Processing W3.04 - Finalize W3.04 - GOOT Review W3.04 - GOOT Review W3.04 - GOOT Review W3.04 - Comment Resolution Meeting (Optional)									

Activity ID		Activity Name	Orgl Dur	Rem Du	r Start	Finish	Total		
							Float 201		2018 2019 2020 2021 2022 2023 2024 3
	V3.04.1120	W3.04 - 100% Design	72	72	05-Jan-18	16-Apr-18	253	1 19 1	3 19 1944 1 19 14 1944 1 19 19
	V3.04.1150	W3.04 - Final Geotechnical Report	5	5	05-Jan-18	11-Jan-18	264		1) W3.04 + Final Geotechnical Report
	V3.04.1160	W3.04 - Roadway Geometry Check	3	3	05-Jan-18	09-Jan-18	264		1 W3.04 - Roadway Geometry Check
	V3.04.1130	W3.04 - Prepare 100% Design	10	10	22-Jan-18	02-Feb-18	253		0 W3.04 - Prepare 100% Design
	V3.04.1190	W3.04 - Internal 60% Design Package	0	0		02-Feb-18	253		♦ W3.04 - Internal 60% Design Package
- W	V3.04.1200	W3.04 - Independent Design Check	5	5	05-Feb-18	09-Feb-18	253		I W3.04 + Independent; Design; Check
- W	V3.04.1230	W3.04 - Comment Resolution Meeting	1	1	12-Feb-18	12-Feb-18	253		::: II: W3.04 - Comment Resolution Meeting
- W	V3.04.1330	W3.04 - Drawing Revisions (CADD)	3	3	15-Feb-18	19-Feb-18	253		II: W3:04:- Drawing Revisions (CADD)
- W	V3.04.1340	W3.04 - Design Revisions	3	3	15-Feb-18	19-Feb-18	253		II W3,04- Design Revisions
_ W	V3.04.1360	W3.04 - Special Provisions	2	2	16-Feb-18	19-Feb-18	253		I. W3:04- Special Provisions
_ w	V3.04.1370	W3.04 - 100% Plan Package	5	5	20-Feb-18	26-Feb-18	253		II :W3.04100% Plan Package
_ w	V3.04.1380	W3.04 - QC / CJV / Interdiscipline	5	5	27-Feb-18	05-Mar-18	253		I :W3.04 -;QC /; CJV:/ Interdiscipline
w	V3.04.1410	W3.04 - Final Design	9	9	06-Mar-18	16-Mar-18	253		II. W3:04 - Final Design
v	V3.04.1420	W3.04 - Submit Final (100% Level) Plan Package to CJV	0	0		16-Mar-18	253		. ♦ W3;04 - Submit Final (100% Level) Plan Package to CUV
	V3.04.1430	W3.04 - CJV Document Processing	5	5	19-Mar-18	23-Mar-18	253		I W3;04 - CJV Document Processing
	V3.04.1440	W3.04 - Submit Final (100% Level) Plan Package to CDOT	0	0		23-Mar-18	253		♦ W3;04 - Submit;Final;(100% Level); Plan; Package to CDOT;
	V3.04.1450	W3.04 - CDOT Review - 100%	15	15	26-Mar-18	13-Apr-18	253		□: W3.04 ÷ CDOT Review -:100%
	V3.04.1480	W3.04 - Comment Resolution Meeting (Mandatory)	1	1	16-Apr-18	16-Apr-18	253		II W3:04 - Comment Resolution Meeting (Mandatory)
		Flyover Bridge - Release for Construction (RFC)	49	49	10-Apr-18	18-Jun-18	253		
	V3.04.1460	W3.04 - Release for Construction (RFC)	49	49	10-Apr-18	18-Jun-18	253		W3:04 - Release for Construction (RFC):
	V3.04.1470	W3.04 - Design/Drawings Revisions	10	10	10-Apr-18	23-Apr-18	253		□ W3.04 - Design/Drawings Revisions □ W3.04 - Update Special Provisions
	V3.04.1490	W3.04 - Update Special Provisions W3.04 - RFC Documents	5	3	17-Apr-18	23-Apr-18	253 253		W3.04- RFC Documents
	V3.04.1500 V3.04.1510	W3.04 - QC / CJV / Interdiscipline	5	5	24-Apr-18 27-Apr-18	26-Apr-18	253		W3.04 - QC / CJV / Interdiscipline
	V3.04.1510	W3.04 - Finalize RFC Package	6	6	04-May-18	03-May-18 11-May-18	253		I W3.04 - Finalize RFC Package
	V3.04.1550	W3.04 - Release for Construction (RFC) Submittal to CJV	0	0	04-May-10	11-May-18	253	++++	W3.04 - Release for Construction (RFC) Submittal to CJV
	V3.04.1560	W3.04 - CJV Document Processing	5	5	14-May-18	18-May-18	253		W3:04 - CJV Document Processing
	V3.04.1570	W3.04 - Release for Construction (RFC) Submittal to CDOT		0	14 Way 10	18-May-18	253		★ W3:04 - Réléase for Construction (RFC):Submittal to CDOT
	V3.04.1580	W3.04 - CDOT Review - RFC	14	14	21-May-18	08-Jun-18	253		□ W3.04 - CDOT Réview-'RFC
	V3.04.1590	W3.04 - Comment Resolution Meeting	1	1	11-Jun-18	11-Jun-18	253		I W3.04 - Comment Resolution Meeting
	V3.04.1600	W3.04 - Acceptance	0	0		11-Jun-18	253	+	◆ W3.04 - Acceptance
	V3.04.1610	W3.04 - Final	5	5	12-Jun-18	18-Jun-18	253		II. W3:04 - Final
	V3.04.1620	W3.04 - RFC Documents to Field	0	0		18-Jun-18	253		♦ W3:04 - RFC Documents to Field
₩5.01	- Southeast Corner of		134	134	12-Feb-18	20-Aug-18	161		
W5.0	01 - Southeast Corner	of Havana Street - Structural Concept Reports / Plans	45	45	12-Feb-18	13-Apr-18	161		
- V	V5.01.1020	W5.01 - Structural Concept Reports / Plans	45	45	12-Feb-18	13-Apr-18	161		: W5.01 - Structural Concept Reports / Plans
- W	V5.01.1000	W5.01 - Preliminary Geotechnical Report	5	5	12-Feb-18	16-Feb-18	161		II: W.5:01 - Preliminary Geotechnical Report
_ w	V5.01.1030	W5.01 - Roadway Alignment / Profile	2	2	12-Feb-18	13-Feb-18	164		II W5.01 - Róadway Alignment/ Profile
	V5.01.1010	W5.01 - Conceptual Design / Layout	3	3	14-Feb-18	16-Feb-18	161		I. W5:01 - Conceptual Design / Layout
	V5.01.1040	W5.01 - Concept Plans	5	5	19-Feb-18	23-Feb-18	161		I W5,01- Concept Plans
	V5.01.1050	W5.01 - Concept Report	5	5	19-Feb-18	23-Feb-18	161		I W5.01:- Concept:Report
	V5.01.1060	W5.01 - Prepare Concept Package	2	2	26-Feb-18	27-Feb-18	161		I :W5.01:-:Prepare:Concept Package
	V5.01.1070	W5.01 - QC / CJV / Interdiscipline	5	5	28-Feb-18	06-Mar-18	161		□ W5.01 - QC / CJV:/ Interdiscipline
	V5.01.1100	W5.01 - Finalize Structural Concept Reports / Plans	8	8	07-Mar-18	16-Mar-18	161		0 W5,01 - Finalize Structural Concept Reports / Plans
- V	V5.01.1110	W5.01 - Submit Structural Concept Reports and Plans to CJ	IV 0	0		16-Mar-18	161		◆ W5:01 - Submit Structural Concept Reports and Plans to CJV
<u> </u>	V5.01.1140	W5.01 - CJV Document Processing	5	5	19-Mar-18	23-Mar-18	161		I W5:01 - CJV Document Processing
	V5.01.1140 V5.01.1170	W5.01 - CJV Document Processing W5.01 - Submit Structural Concept Reports and Plans to CE		0	i 3-ivial - 10	23-Mar-18	161		W5:01 - C0V Bocument Processing W5:01 - Submit;Structural Concept;Reports and Plans to CDOT
	V3.01.1170	W3.01 - Submit Structural Concept Reports and Fians to CL	0	0		23-Wai-10	101		▼ W.5.01 - Sudifition at poince prince prince and intains to obtain
<u> </u>	V5.01.1180	W5.01 - CDOT Review	15	15	26-Mar-18	13-Apr-18	161		□ W5.01 - CDOT Review
	V5.01.1240	W5.01 - Comment Resolution Meeting (Optional)	1	1	13-Apr-18	13-Apr-18	161		:I : W5:01 + Comment Resolution Meeting (Optional)
₩5.0	01 - Southeast Corner	of Havana Street - Preliminary (30% Level) Plan Package	38	38	21-Feb-18	13-Apr-18	170		
	V5.01.1210	W5.01 - 30% Design	38	38	21-Feb-18	13-Apr-18	170	+	
- W	V5.01.1220	W5.01 - Preliminary 30% Plan Package	5	5	21-Feb-18	27-Feb-18	170		🕻 W5.01 - Preliminary 30% Plan Package
- W	V5.01.1270	W5.01 - QC / CJV / Interdiscipline	5	5	28-Feb-18	06-Mar-18	170		II ;W5.01 -;QC / CJV;/;Interdiscipline
- W	V5.01.1280	W5.01 - Finalize	8	8	07-Mar-18	16-Mar-18	170		ID: W5:01 + Finalize
	V5.01.1290	W5.01 - Preliminary (30% Level)Plan Package Submittal	0	0		16-Mar-18	170	أأأب	♦ W5:01 - Preliminary (30% Lével)Plan Packagé Submittal
	V5.01.1300	W5.01 - CJV Document Processing	5	5	19-Mar-18	23-Mar-18	170		I W5,01 - CJV Document Processing
□ W	V5.01.1310	W5.01 - Submit Preliminary (30% Level)Plan Package to CI	OOT 0	0		23-Mar-18	170		♦ W5:01 - Submit Preliminary (30% Level) Plan Package to CDOT
	WE 01 1000	WE 01 CDOT Paview 2007	16	1.5	06 Mar 40	10 4 10	170		th Wish Chot Parism Ship
	V5.01.1320	W5.01 - CDOT Review - 30%	15	15	26-Mar-18	13-Apr-18	170		D W5.01 - CDOT Review - 30%
- W	V5.01.1350	W5.01 - Comment Resolution Meeting (Optional)	1	1	13-Apr-18	13-Apr-18	170	:::::	II. W5:01 + Comment Resolution Meeting (Optional)
Remaining Level of	^ F	ITD	A1 70				Accord Control 70		
Actual Level of Effo		maining Work itical Remaining Work	CEI	NIK	AL 70				Central 70
	Actual Work ♦ Milestone				of 399				Front Range
Actual WOIN	▼ IVIIII	COLOTIC	TASK	(filter: All	Activities				Mobility Group
									2

Activity ID		Activity Name	Orgl Dur	Rem Dur	Start	Finish	Total Float 20		2018 2019 2020 2021 2022 2023 2024
	WE 01 Southeast Co	rner of Havana Street - Final (100% Level) Plan Package	65	65	19-Mar-18	18-Jun-18	161	JS	
	W5.01 - Southeast Co	W5.01 - 100% Design	65	65	19-Mar-18	18-Jun-18	161		W5:01 - 100% Design
	W5.01.1150	W5.01 - Final Geotechnical Report	5	5	19-Mar-18	23-Mar-18	171		II W5:01 - Final Geotechnical Report
	W5.01.1160	W5.01 - Roadway Geometry Check	3	3	19-Mar-18	21-Mar-18	171		I W5:01 - Roadway Geometry Check
	W5.01.1130	W5.01 - Prepare 100% Design	10	10	02-Apr-18	13-Apr-18	161		II W5.01 - Prepare 100% Design
	W5.01.1190	W5.01 - Internal 60% Design Package	0	0	P -	13-Apr-18	161		♦ W5.01 - Internal 60% Design Package
	W5.01.1200	W5.01 - Independent Design Check	5	5	16-Apr-18	20-Apr-18	161		II: W5:01 - Independent Design Check
	■ W5.01.1230	W5.01 - Comment Resolution Meeting	1	1	23-Apr-18	23-Apr-18	161		W5.01 - Comment Resolution Meeting
	■ W5.01.1330	W5.01 - Drawing Revisions (CADD)	3	3	26-Apr-18	30-Apr-18	161		I W5.01 - Drawing Revisions (CADD)
	■ W5.01.1340	W5.01 - Design Revisions	3	3	26-Apr-18	30-Apr-18	161		I W5.01-Design Revisions
	W 5.01.1360	W5.01 - Special Provisions	2	2	27-Apr-18	30-Apr-18	161		l :W5.01;-:Special Provisions
	W 5.01.1370	W5.01 - 100% Plan Package	5	5	01-May-18	07-May-18	161		■ W5.01 - 100% Plan Package
	W 5.01.1380	W5.01 - QC / CJV / Interdiscipline	5	5	08-May-18	14-May-18	161		II. W5:01 + QC / CJV / Intérdiscipline
	W 5.01.1410	W5.01 - Final Design	5	5	15-May-18	21-May-18	161		II; W5,01 - Final Design
	W 5.01.1420	W5.01 - Submit Final (100% Level) Plan Package to CJV	0	0		21-May-18	161		
	W 5.01.1430	W5.01 - CJV Document Processing	4	4	22-May-18	25-May-18	161		I: W5.01:- CJV Document Processing
	W 5.01.1440	W5.01 - Submit Final (100% Level) Plan Package to CDOT	0	0		25-May-18	161		♦ W5.01:-Submit Firial (100% Level) Plan Package to CDQT
	W 5.01.1450	W5.01 - CDOT Review - 100%	14	14	29-May-18	15-Jun-18	161		□ W5:01 - CDOT Review - 100%
	W 5.01.1480	W5.01 - Comment Resolution Meeting (Mandatory)	1	1	18-Jun-18	18-Jun-18	161		IV5;01 - Çómmént Résolution Meeting (Малда́tórу)
	W5.01 - Southeast Co	rner of Havana Street - Release for Construction (RFC)	49	49	12-Jun-18	20-Aug-18	161		
	W5.01.1460	W5.01 - Release for Construction (RFC)	49	49	12-Jun-18	20-Aug-18	161		. W5;01 - Release for Construction (RFC);
	W 5.01.1470	W5.01 - Design/Drawings Revisions	10	10	12-Jun-18	25-Jun-18	161		II: W5.01 - Design/Drawings Revisions
	W 5.01.1490	W5.01 - Update Special Provisions	5	5	19-Jun-18	25-Jun-18	161		II W5.01 - Update Special Provisions
	W 5.01.1500	W5.01 - RFC Documents	3	3	26-Jun-18	28-Jun-18	161		[W5.01- RFC Documents
	W 5.01.1510	W5.01 - QC / CJV / Interdiscipline	5	5	29-Jun-18	06-Jul-18	161		1 W 5.01 - Q ¢ ∤ ¢JV:/ Interdiscipline
	W 5.01.1540	W5.01 - Finalize RFC Package	5	5	09-Jul-18	13-Jul-18	161		.i. W5.01 - Finalize RFC Package
	W 5.01.1550	W5.01 - Release for Construction (RFC) Submittal to CJV	0	0		13-Jul-18	161		● W5.01 - Release for Construction (RFC) Submittal to CJV
	W 5.01.1560	W5.01 - CJV Document Processing	5	5	16-Jul-18	20-Jul-18	161		II: W.5.01 - CJV Document Processing
	W 5.01.1570	W5.01 - Release for Construction (RFC) Submittal to CDOT	0	0		20-Jul-18	161		◆ W5:01 - Release for Construction (RFC) Submittal to CDOT
	W 5.01.1580	W5.01 - CDOT Review - RFC	15	15	23-Jul-18	10-Aug-18	161		
	W 5.01.1590	W5.01 - Comment Resolution Meeting	1	1	13-Aug-18	13-Aug-18	161		II W5.01 - Comment Resplution Meeting
	W 5.01.1600	W5.01 - Acceptance	0	0		13-Aug-18	161		W5.01 - Acceptance:
	W 5.01.1610	W5.01 - Final	5	5	14-Aug-18	20-Aug-18	161		II W5.01 - Final
	W 5.01.1620	W5.01 - RFC Documents to Field	0	0		20-Aug-18	161		♦ W5:01 - RFC Documents to Field
	W5.02 - Eastbound on-ra	amp from Peoria Street	134	134	12-Feb-18	20-Aug-18	161		
	W5.02 - Eastbound or	n-ramp from Peoria Street - Structural Concept Reports / Plans	45	45	12-Feb-18	13-Apr-18	161		
	■ W5.02.1020	W5.02 - Structural Concept Reports / Plans	45	45	12-Feb-18	13-Apr-18	161		: W5.02 ÷ Structural Concept Reports / Plans
	■ W5.02.1000	W5.02 - Preliminary Geotechnical Report	5	5	12-Feb-18	16-Feb-18	161		■ W5:02 - Preliminary Geotechnical Report
	■ W5.02.1030	W5.02 - Roadway Alignment / Profile	2	2	12-Feb-18	13-Feb-18	164		I W5.02 - Roadway Alignment / Profile
	W5.02.1010	W5.02 - Conceptual Design / Layout	3	3	14-Feb-18	16-Feb-18	161		. I. W5;02 - Conceptual Design / Layout
	W 5.02.1040	W5.02 - Concept Plans	5	5	19-Feb-18	23-Feb-18	161		I W5.02:-Concept:Plans
	■ W5.02.1050	W5.02 - Concept Report	5	5	19-Feb-18	23-Feb-18	161		I W5.02;-Concept;Report
	W5.02.1060	W5.02 - Prepare Concept Package	2	2	26-Feb-18	27-Feb-18	161		I W5.02 - Prepare: Concept Package
	■ W5.02.1070	W5.02 - QC / CJV / Interdiscipline	5	5	28-Feb-18	06-Mar-18	161		II :W5.02 - QC / C√V:/ Interdiscipline
	W5.02.1100	W5.02 - Finalize Structural Concept Reports / Plans	8	8	07-Mar-18	16-Mar-18	161		III W5;02 - Finalize Structural Concept Reports / Plans
	■ W5.02.1110	W5.02 - Submit Structural Concept Reports and Plans to CJV	0	0		16-Mar-18	161		W5:02 ÷ Submit Structural Concept Reports and Plans to CJV:
	— ME 00 44 40	ME 00 O N/D Branching		-	40.1440	00.1410	404		
	W5.02.1140	W5.02 - CJV Document Processing	5	5	19-Mar-18	23-Mar-18	161		I; W5:02 - CJV Document Processing
	■ W5.02.1170	W5.02 - Submit Structural Concept Reports and Plans to CDOT	Г 0	0		23-Mar-18	161		★ W.5.02 - Submit Structural Concept Reports and Plans to CDOT
	■ W5.02.1180	W5.02 - CDOT Review	15	15	26-Mar-18	12 Apr 10	161		□ W5.02 - CDOT Review
			15	15		13-Apr-18	161		
	W5.02.1240	W5.02 - Comment Resolution Meeting (Optional)	20	20	13-Apr-18	13-Apr-18	161		II W5.02 + Comment Resolution Meéting (Optional)
	W5.02 - Eastbound of	n-ramp from Peoria Street - Preliminary (30% Level) Plan Package W5.02 - 30% Design		38	21-Feb-18		170		1 1 1 1 1 1 1 1 1 1 1 1 1 1 1 1 1 1 1
	W5.02.1210 W5.02.1220	W5.02 - 30% Design W5.02 - Preliminary 30% Plan Package	38	38	21-Feb-18 21-Feb-18	13-Apr-18 27-Feb-18	170 170		; W5.02 - 30% Design II ;W5.02 - Preliminary 30% Plan Package
		, ,	5	5			170		i i i i i i i i i i i i i i i i i i i
	W5.02.1270 W5.02.1280	W5.02 - QC / CJV / Interdiscipline W5.02 - Finalize	8	Ω	28-Feb-18 07-Mar-18	06-Mar-18 16-Mar-18	170		II W5.02 - QC / CJV:/ Interdiscipline II W5.02 - Finalize
		W5.02 - Frilanze W5.02 - Preliminary (30% Level)Plan Package Submittal	0	0	07-IVIAI-10				₩5:02 - Preliminary (30% Level) Plan Packagė Submittal
	W5.02.1290 W5.02.1300	W5.02 - Preliminary (30% Level)Plan Package Submittal W5.02 - CJV Document Processing	5	5	19-Mar-18	16-Mar-18 23-Mar-18	170 170		
			-	-	19-War-10				
	W 5.02.1310	W5.02 - Submit Preliminary (30% Level) Plan Package to CDO	Γ 0	0		23-Mar-18	170		♦ W5:02 - Submit:Preliminary (30%;Level)Plan Package:to CDOT
	■ W5.02.1320	W5.02 - CDOT Review - 30%	15	15	26-Mar-18	13-Apr-18	170		□ : W5.02 - CDOT Review -:30%;
								<u> </u>	
Remain	ing Level of Effort	Remaining Work	CEN	TR/	AL 70				© Central 70
Actual L	evel of Effort	Critical Remaining Work							
Actual V	Vork ♦ •	Milestone		ge 229 of					Front Range
			TASK	filter: All A	Activities				Mobility Group
		I							<u>l</u>

	Activity Name	Orgl Dur		Start	Finish	Total Float		2018 2019 2020 2021 2022 2023
■ W5.02.1350	W5.02 - Comment Resolution Meeting (Optional)	1	1	13-Apr-18	13-Apr-18	170	77171	I W5.02 - Comment Resolution Meeting (Optional)
W5.02 - Eastbound o	n-ramp from Peoria Street - Final (100% Level) Plan Package	65	65	19-Mar-18	18-Jun-18	161		
<u></u> ₩5.02.1120	W5.02 - 100% Design	65	65	19-Mar-18	18-Jun-18	161		W5:02 - 100% Design
W5.02.1150	W5.02 - Final Geotechnical Report	5	5	19-Mar-18	23-Mar-18	171		I W5:02 - Final Geotechnical Report
W5.02.1160	W5.02 - Roadway Geometry Check	3	3	19-Mar-18	21-Mar-18	171		I: W5:02 - Roadway Geometry Check
W5.02.1130	W5.02 - Prepare 100% Design	10	10	02-Apr-18	13-Apr-18	161	11111	II W5.02 - Prepare 100% Design
W5.02.1190	W5.02 - Internal 60% Design Package	0	0		13-Apr-18	161		♦ W5.02 + Internal 60% Design Package
W5.02.1200	W5.02 - Independent Design Check	5	5	16-Apr-18	20-Apr-18	161		I W5.02 - Independent Design Check
W5.02.1230	W5.02 - Comment Resolution Meeting	1	1	23-Apr-18	23-Apr-18	161		W5.02 - Comment Resolution Meeting
W5.02.1330	W5.02 - Drawing Revisions (CADD)	3	3	26-Apr-18	30-Apr-18	161		I W5.02 - Drawing Revisions (CADD)
W5.02.1340	W5.02 - Design Revisions	2	3	26-Apr-18	30-Apr-18	161		I W5.02 - Design Revisions
W5.02.1360 W5.02.1370	W5.02 - Special Provisions W5.02 - 100% Plan Package	5	5	27-Apr-18 01-May-18	30-Apr-18 07-May-18	161 161		■ W5.02 - Special Provisions ■ W5.02 - 100% Plah Package
W5.02.1370 W5.02.1380	W5.02 - QC / CJV / Interdiscipline	5	5	01-May-18	14-May-18	161		■ W5.02 - NOV / Interdiscipline
W5.02.1410	W5.02 - Go / GoV / Interdiscipline	5	5	15-May-18	21-May-18	161		I W5,02 - Final Design
W5.02.1420	W5.02 - Submit Final (100% Level) Plan Package to CJV	0	0	10 May 10	21-May-18	161		♦ W5:02 - Submit; Final (100% Level); Plan; Package to CUV
W5.02.1430	W5.02 - CJV Document Processing	4	4	22-May-18	25-May-18	161		I. W5.02:- CJV Document Processing
W5.02.1440	W5.02 - Submit Final (100% Level) Plan Package to CDOT	0	0	LL May 10	25-May-18	161		◆ W5.02:- Submit Firial (100% Level) Plan Package to CDOT:
W5.02.1450	W5.02 - CDOT Review - 100%	14	14	29-May-18	15-Jun-18	161		□ W5:02 - CDOT Review - 100%
W5.02.1480	W5.02 - Comment Resolution Meeting (Mandatory)	1	1	18-Jun-18	18-Jun-18	161		I. W5:02 - Comment Resolution Meeting (Mandatory)
	n-ramp from Peoria Street - Release for Construction (RFC)	49	49	12-Jun-18	20-Aug-18	161		
W 5.02.1460	W5.02 - Release for Construction (RFC)	49	49	12-Jun-18	20-Aug-18	161		W5:02 - Release for Construction (RFC)
■ W5.02.1470	W5.02 - Design/Drawings Revisions	10	10	12-Jun-18	25-Jun-18	161		[] W5.02 - Design/Drawings Revisions
W 5.02.1490	W5.02 - Update Special Provisions	5	5	19-Jun-18	25-Jun-18	161		I W5.02 - Update Special Provisions
W 5.02.1500	W5.02 - RFC Documents	3	3	26-Jun-18	28-Jun-18	161		(W5.02:- RFC Documents
W 5.02.1510	W5.02 - QC / CJV / Interdiscipline	5	5	29-Jun-18	06-Jul-18	161		
W 5.02.1540	W5.02 - Finalize RFC Package	5	5	09-Jul-18	13-Jul-18	161		II. W5.02 - Finalize: RFC: Pabkage
W 5.02.1550	W5.02 - Release for Construction (RFC) Submittal to CJV	0	0		13-Jul-18	161		◆ W5.02 - Release for Construction (RFC) Submittal to CJV
W 5.02.1560	W5.02 - CJV Document Processing	5	5	16-Jul-18	20-Jul-18	161		I W5;02 - CJV Document Processing
W5.02.1570	W5.02 - Release for Construction (RFC) Submittal to CDOT	0	0		20-Jul-18	161		→ W5;02 - Release for Construction (RFC) Submittal to CDOT:
■ W5.02.1580	W5.02 - CDOT Review - RFC	15	15	23-Jul-18	10-Aug-18	161		□ W5.02 - СФФТ Review - RFC:
W5.02.1590	W5.02 - Comment Resolution Meeting	1	1	13-Aug-18	13-Aug-18	161		II. W5.02 - Comment Resolution Meeting
W5.02.1600	W5.02 - Acceptance	0	0		13-Aug-18	161		W5.02 ÷ Acceptance
W5.02.1610	W5.02 - Final	5	5	14-Aug-18	20-Aug-18	161		[I] W5:02- Final
W5.02.1620	W5.02 - RFC Documents to Field	0	0		20-Aug-18	161		M5;02 - RFC Documents to Field
Area 345 Drainage Weirs ar		101	101	23-Mar-18	14-Aug-18	154		
	s and Gates - Final (100% Level) Plan Package	57	57	23-Mar-18	12-Jun-18	154		
W1.55.9370	Area 3 Drainage Weirs and Gates - 100% Design	57 3	57	23-Mar-18	12-Jun-18	154		Area 3 Drainage Weirs and Gates -100% Design
■ W1.55.9380	Area 3 Drainage Weirs and Gates - 100% Roadway Geometry Check	3	3	23-Mar-18	27-Mar-18	154		II Area 3 Dráinage Weirs and Gates - 100% Roadway Geometry Check
■ W1.55.9390	Area 3 Drainage Weirs and Gates - Final Geotechnical Report	5	5	23-Mar-18	29-Mar-18	154		Area 3 Dráinage Weirs and Gates - Final Geoteohnical Report
			-					
■ W1.55.9670	Area 3 Drainage Weirs and Gates - Prepare 100% Design	10	10	23-Mar-18	05-Apr-18	154		🖟 Area 3 Drainage Weirs and Gates - Prepare 100% Design
W1.55.9400	Area 3 Drainage Weirs and Gates - Internal 60% Design Package	0	0		05-Apr-18	154		♦ Area 3 Drainage Weirs and Gates - Internal 60% Design Package
■ W1.55.9410	Area 3 Drainage Weirs and Gates - 100% Independent Design Check	5	5	06-Apr-18	12-Apr-18	154		II. Area 3 Drainage Weirs and Gates -: 100% Independent Design Check
■ W1.55.9420	Area 3 Drainage Weirs and Gates - 100% Comment Resolution Meeting	1	1	13-Apr-18	13-Apr-18	154		II Area 3 Drainage Weirs and Gates - 100% Comment Resolution Meeting
■ W1.55.9430	Area 3 Drainage Weirs and Gates - 100% Design Revisions	3	3	18-Apr-18	20-Apr-18	154		I. Area 3 Drainage Weirs and Gates - 100% Design Revisions
W1.55.9440	Area 3 Drainage Weirs and Gates - 100% Design Revisions Area 3 Drainage Weirs and Gates - 100% Drawing Revisions (CADD)	3	3	18-Apr-18	20-Apr-18 20-Apr-18	154		I. Area 3 Drainage Weirs and Gates - 100% Design Revisions (CADD)
W1.55.9440	Area 3 Drainage Well's and Gates - 100% Drawing Nevisions (CADD)	J 3	3	10-дрі-10	20-Αρι-10	134	11111	1, Alea Diditage Wells and Cates - 100% in awill (1) evaluates (CADD)
■ W1.55.9450	Area 3 Drainage Weirs and Gates - 100% Special Provisions	2	2	19-Apr-18	20-Apr-18	154		Area 3 Drainage Weirs and Gates - 100% Special Provisions
W1.55.9460	Area 3 Drainage Weirs and Gates - 100% Plan Package	5	5	23-Apr-18	27-Apr-18	154		I Area 3 Drainage Weirs and Gates + 100% Plan Package
W1.55.9490	Area 3 Drainage Weirs and Gates - 100% QC / CJV / Interdiscipline	5	5	30-Apr-18	04-May-18	154		I : Area 3 Drainage: Weirs and Gates - 100% QC / CJV / Interdiscipline:
W 1.55.9500	Area 3 Drainage Weirs and Gates - 100% Final Design	5	5	07-May-18	11-May-18	154		I Area 3 Drainage Weirs and Gates:-:100% Final Design
■ W1.55.9510	Area 3 Drainage Weirs and Gates - Submit Final (100% Level) Plan Package to	0	0		11-May-18	154		◆ Area 3 Drainage Weirs and Gates - Submit Final (100% Level) Plan Package to GJV
	CJV							
■ W1.55.9680	Area 3 Drainage Weirs and Gates - 100% CJV Document Processing	5	5	14-May-18	18-May-18	154		I Area 3 Drainage Weirs and Gates - 100% CJV Document Processing
	Area O Desirana Waisa and Outer Orbital First (1999) D. D. C.				40.3440			
W1.55.9710	Area 3 Drainage Weirs and Gates - Submit Final (100% Level) Plan Package to CDOT	0	0		18-May-18	154		◆ Area 3 Drainage Weirs and Gates - Submit Final (100% Level) Plan Package to CDOT
]		<u> </u>	
aining Level of Effort	Remaining Work	CEN	ITR	AL 70				Central 70
	Critical Remaining Work		l <i>t</i>	~L / U			1	
al Level of Effort	Chical hemaining work	_	ge 230 o					Front Range

Activity ID			Activity Name	Orgl Dur	Rem Dui	Start	Finish	Total Float 20)17	2018 2019 2020 2021 2022 2023 2024
									JJ S I	
ш		W1.55.9520 W1.55.9530	Area 3 Drainage Weirs and Gates - 100% CDOT Review Area 3 Drainage Weirs and Gates - 100% Comment Resolution Meeting (Mandatory)	15	15 1	21-May-18 12-Jun-18	11-Jun-18 12-Jun-18	154 154		☐ Area 3 Drainage Weirs and Gates -: 100% CDOT Review II Area 3 Drainage Weirs and Gates -: 100% Comment Resolution Meeting (Mandatory)
		Area 345 Drainage Weirs ar	nd Gates - Release for Construction (RFC)	49	49	06-Jun-18	14-Aug-18	154		
ш		W1.55.9660	Area 3 Drainage Weirs and Gates - Release for Construction (RFC)	49	49	06-Jun-18	14-Aug-18	154		Area 3 Drainage Weirs and Gates - Release for Construction (RFC)
ш		■ W1.55.9540	Area 3 Drainage Weirs and Gates - RFC Design/Drawings Revisions	10	10	06-Jun-18	19-Jun-18	154		Area 3 Drainage Weirs and Gates - RFC Design/Drawings Revisions
ш		■ W1.55.9550	Area 3 Drainage Weirs and Gates - RFC Update Special Provisions	5	5	13-Jun-18	19-Jun-18	154		II. Area 3 Drainage Weirs and Gates - RFC Update Special Provisions
		■ W1.55.9560	Area 3 Drainage Weirs and Gates - RFC Documents	3	3	20-Jun-18	22-Jun-18	154		Il: 'Area 3 Drainage Weirs and Gates + RFC Documents
		■ W1.55.9700	Area 3 Drainage Weirs and Gates - RFC QC / CJV / Interdiscipline	5	5	25-Jun-18	29-Jun-18	154		I Area 3 Drainage Weirs and Gates - RFC QC / CJV / Interdiscipline
ш		■ W1.55.9590	Area 3 Drainage Weirs and Gates - RFC Finalize RFC Package	5	5	02-Jul-18	09-Jul-18	154		II Area 3 Drainage:Weirs and Gates:-RFC Finalize RFC Package
ш		W1.55.9600	Area 3 Drainage Weirs and Gates - Release for Construction (RFC) Submitta	I to 0	0		09-Jul-18	154	3-1-1-1-1	◆ Area 3 Drainage:Weirs and Gates: Release for Construction (RFC) Submittal to CJV
		■ W1.55.9690	CJV Area 3 Drainage Weirs and Gates - RFC CJV Document Processing	5	5	10-Jul-18	16-Jul-18	154		ն Area 3 Drainage Weirs and Gates - RFC ÇJV Document Processing
ш		W1.55.9720	Area 3 Drainage Weirs and Gates - 'Release for Construction (RFC) Submitt	al to 0	0		16-Jul-18	154		◆ Area 3 Drainage Weirs and Gates - 'Release for Construction (RFC) Submittal to CDOT
		■ W1.55.9610	CDOT Area 3 Drainage Weirs and Gates - RFC CDOT Review	15	15	17-Jul-18	06-Aug-18	154		□ Area 3 Drainage: Weirs and Gates - RFC CDOT Review
		W1.55.9620	Area 3 Drainage Weirs and Gates - RFC Comment Resolution Meeting	1	1	07-Aug-18	07-Aug-18	154		il Area 3 Drainage:Weirs and Gates:- RFC Comment Resolution Meeting:
		■ W1.55.9630	Area 3 Drainage Weirs and Gates - RFC Acceptance	0	0		07-Aug-18	154	1-1-1-1-1-1	♦ Area 3 Drainage: Weirs and Gates:- RFC Acceptance
		■ W1.55.9640	Area 3 Drainage Weirs and Gates - RFC Final	5	5	08-Aug-18	14-Aug-18	154		II. Area 3 Drainage Weirs and Gates - RFC Final
		■ W1.55.9650	Area 3 Drainage Weirs and Gates - RFC Documents to Field	0	0		14-Aug-18	154		Marea 3 Drainage Weirsland Gates -: RFC Documents: to Field
		Area 345 Non-Standard Drain	age Structures	101	101	23-Mar-18	14-Aug-18	154		
		Area 345 Non-Standard Dra	ainage Structures - Final (100% Level) Plan Package	57	57	23-Mar-18	12-Jun-18	154		
		W 1.55.9730	Area 3 Non-Standard Drainage Structures - 100% Design	57	57	23-Mar-18	12-Jun-18	154		Area 3 Non-Standard Drainage Structures - 100% Design
ш		W1.55.10030	Area 3 Non-Standard Drainage Structures - Prepare 100% Design	10	10	23-Mar-18	05-Apr-18	154		🗓 Area 3 Non-Standard Drainage Structures - Prepare 100% Design
		W 1.55.9740	Area 3 Non-Standard Drainage Structures - 100% Roadway Geometry Chec	3	3	23-Mar-18	27-Mar-18	154		II Area;3 Non-Standard Drainage Structures - 1:00% Roadway Geometry Check
ш		■ W1.55.9750	Area 3 Non-Standard Drainage Structures - Final Geotechnical Report	5	5	23-Mar-18	29-Mar-18	154		II Area;3 Non-Standard Drainage Structures - Final Geotechnical Report
		■ W1.55.9760	Area 3 Non-Standard Drainage Structures - Internal 60% Design Package	0	0		05-Apr-18	154		♦ Area 3 Non-Standard Drainage Structures - Internal 60% Design Package
		W 1.55.9770	Area 3 Non-Standard Drainage Structures - 100% Independent Design Chec	5	5	06-Apr-18	12-Apr-18	154		1 Area 3 Non-Standard Drainage Structures - 100% Independent Design Check
		W 1.55.9780	Area 3 Non-Standard Drainage Structures - 100% Comment Resolution Mee	ing 1	1	13-Apr-18	13-Apr-18	154		II. Area 3 Non-Standard Drainage Structures - 100% Comment Resolution Meeting
		■ W1.55.9790	Area 3 Non-Standard Drainage Structures - 100% Design Revisions	3	3	18-Apr-18	20-Apr-18	154		II. Area 3 Non-Standard Drainage Structures - 100% Design Revisions
		W1.55.9800	Area 3 Non-Standard Drainage Structures - 100% Drawing Revisions (CADI) 3	3	18-Apr-18	20-Apr-18	154		II. Area 3 Non-Standard Drainage Structures:-:100% Drawing Revisions (CADD)
		W 1.55.9810	Area 3 Non-Standard Drainage Structures - 100% Special Provisions	2	2	19-Apr-18	20-Apr-18	154		I: Area 3 Non-Standard Drainage Structures;∹100% Special Provisions
ш		■ W1.55.9820	Area 3 Non-Standard Drainage Structures - 100% Plan Package	5	5	23-Apr-18	27-Apr-18	154	1-	It Area 3 Non-Standard Drainage Structures - 100% Plan Package
		■ W1.55.9850	Area 3 Non-Standard Drainage Structures - 100% QC / CJV / Interdiscipline	5	5	30-Apr-18	04-May-18	154		l :Area 3 Non-Standard Drainage Structures - 100%; QC /:CJV:/ Interdiscipline
		■ W1.55.9860	Area 3 Non-Standard Drainage Structures - 100% Final Design	5	5	07-May-18	11-May-18	154		ll Area 3 Non-Standard Drainage Structures - 100% Final Design
		■ W1.55.9870	Area 3 Non-Standard Drainage Structures - Submit Final (100% Level) Plan Package to CJV	0	0		11-May-18	154		♦ Area 3 Non-Standard Drainage Structures - Submit Final (100% Level) Plan Package to CJV
		■ W1.55.10040	Area 3 Non-Standard Drainage Structures - 100% CJV Document Processing	5	5	14-May-18	18-May-18	154		I. Area 3 Non-Standard Drainage Structures:-:100% CJV Document Processing;
		■ W1.55.10070	Area 3 Non-Standard Drainage Structures - Submit Final (100% Level) Plan Package to CDOT	0	0		18-May-18	154		◆ Area 3 Non-Standard Drainage Structures:- Submit Final (100% Level) Plan Package to CDCT
		■ W1.55.9880	Area 3 Non-Standard Drainage Structures - 100% CDOT Review	15	15	21-May-18	11-Jun-18	154		□ Area 3 Non-Standard Drainage Structures - 100% CDOT Review
		■ W1.55.9890	Area 3 Non-Standard Drainage Structures - 100% Comment Resolution Mee	ing 1	1	12-Jun-18	12-Jun-18	154		II. Area 3 Non-Standard Drainage Structures - 100% Comment Resolution Meeting (Mandatory):
		Area 345 Non-Standard Dra	(Mandatory) ainage Structures - Release for Construction (RFC)	49	49	06-Jun-18	14-Aug-18	154		
	Domoin	ing Lovel of Effort	Pomoining Work							
		9	Remaining Work	CEN	ITR.	AL 70				Central 70
	Actual L	evel of Effort	Critical Remaining Work		age 231 (Front Range
	Actual V	Vork ♦ ♦ 1	Milestone			Activities				
				1701						Mobility Group

55.10020	Area 3 Non-Standard Drainage Structures - Release for Construction (RFC)						
	Area 3 Non-Standard Drainage Structures - nelease for Construction (NFC)	49	49	06-Jun-18	14-Aug-18	154	Area 3 Non-Standard Drainage Structures - Release for Construction (RFC):
55.9900	Area 3 Non-Standard Drainage Structures - RFC Design/Drawings Revisions	10	10	06-Jun-18	19-Jun-18	154	Area 3 Non-Standard Drainage Structures: - RFC Design/Drawings; Revisions
75.0010	Area O New Chandraid Dunings Churchure DEC Undete Consist Dunining			40 has 40	40 1 40	454	
55.9910	Area 3 Non-Standard Drainage Structures - HFC Opdate Special Provisions	5	5	13-Jun-18	19-Jun-18	154	II: Area 3 Non-Standard Drainage Structures:-:RFC Update Special Provisions
5.9920	Area 3 Non-Standard Drainage Structures - RFC Documents	3	3	20-Jun-18	22-Jun-18	154	I; Area 3:Non-Standard Drainage;Structures - RFC;Documents;
55.10060	Area 3 Non-Standard Drainage Structures - RFC QC / CJV / Interdiscipline	5	5	25-Jun-18	29-Jun-18	154	t Area;3;Non-Standard Drainage;Structures - RFC QC / CJV:/ Interdiscipline
5.9950	Area 3 Non-Standard Drainage Structures - RFC Finalize RFC Package	5	5	02-Jul-18	09-Jul-18	154	II Área 3 Non-Standard Dráinage Structures - RFC Finálize RFC Package
55.9960	Area 3 Non-Standard Drainage Structures - Release for Construction (RFC) Submittal to CJV	0	0		09-Jul-18	154	◆ Area 3 Non-Standard Drainage Structures - Release for Construction (RFC) Submittal to QJV
55.10050	Area 3 Non-Standard Drainage Structures - RFC CJV Document Processing	5	5	10-Jul-18	16-Jul-18	154	II. Area 3 Non-Standard Drainage Structures - RFC CUV Document Processing
5.10080	Area 3 Non-Standard Drainage Structures - 'Release for Construction (RFC) Submittal to CDOT	0	0		16-Jul-18	154	♦ Arieà 3 Non-Standard:Drainage Structures:- 'Release:for:Construction ('RFC) Submittal:to CDOT
55.9970	Area 3 Non-Standard Drainage Structures - RFC CDOT Review	15	15	17-Jul-18	06-Aug-18	154	☐ : Area 3 Non-Standard Drainage Structures - RFC CDOT Review
55.9980	Area 3 Non-Standard Drainage Structures - RFC Comment Resolution Meeting	1	1	07-Aug-18	07-Aug-18	154	l : Area 3 Non-Standard Drainage Structures + RFC Comment Resolution Meeting
5.9990	Area 3 Non-Standard Drainage Structures - RFC Acceptance	0	0		07-Aug-18	154	◆ Area 3 Non-Standard Drainage Structures - RFC Acceptance
	Area 3 Non-Standard Drainage Structures - RFC Final	5	5	08-Aug-18	14-Aug-18	154	II. Area 3 Non-Standard Drainage Structures - RFC Final:
55.10010	Area 3 Non-Standard Drainage Structures - RFC Documents to Field	0	0		14-Aug-18	154	♦ Area 3 Non-Standard Dráinage Strúctures - RFC Documents to Field
Sign Structures		101	101	19-Dec-18	10-May-19	83	
5 Sign Structures - I	Final (100% Level) Plan Package	57	57	19-Dec-18	11-Mar-19	83	
5.5950	Area 3 Signs - 100% Design	57	57	19-Dec-18	11-Mar-19	83	Area 3 Signs:- 100% Design
5.5960	Area 3 Signs - Roadway Geometry Check	3	3	19-Dec-18	21-Dec-18	83	I. Area 3 Signs - Roadway Gepmetry Check
55.5970	Area 3 Signs - Final Geotechnical Report	5	5	19-Dec-18	26-Dec-18		II: Area;3;Signs - Final Geotechnical Report
5.6250	Area 3 Signs - Prepare 100% Design	10	10	19-Dec-18	03-Jan-19	83	🔲 Area 3 Signs - Prepare 100% Design
5.5980	Area 3 Signs - Internal 60% Design Package	0	0		03-Jan-19	83	♦ Area 3 Şignş Internal 60% Design Package
5.5990	Area 3 Signs - Independent Design Check	5	5	04-Jan-19	10-Jan-19	83	🛘 🖟 Area 3 Signs:-Independent Design Check
55.6000	Area 3 Signs - Comment Resolution Meeting	1	1	11-Jan-19	11-Jan-19		I Area 3 Signs:- Comment Resolution Meeting:
		-					II: Area 3 Signs ∹ Design Revisions
							II Area 3 Signs - Drawing Revisions (CADD)
	<u> </u>						I Area 3 Signs - Special Provisions
	Ţ Ţ						I. Area 3 Signs - 100% Plan Package
	·	-					
	<u> </u>	5	5	04-Feb-19			1: Area 3 Signs:- Final Design
		0	0				♦ Area 3 Signs:- Submit:Final (100% Level) Plan Package to CUV
				11-Feb-19			I. Area 3 Signs - CJV Document Processing
55.6290	Area 3 Signs - Submit Final (100% Level) Plan Package to CDOT	0	0		15-Feb-19	83	♦ Area 3 Signs - Submit Final (100% Level) Plan Package to CDOT
	Area 3 Signs - CDOT Review	15	15	18-Feb-19	08-Mar-19	83	📮 Area 3 Signs - CDOT Review
	3 (),	1					I. Area 3 Signs:- Comment Resolution Meeting (Mandatory)
						1111	
	, ,						Area 3 Signs - Release for Construction (RFC)
	0 0						Area 3 Signs - Design/Drawings Revisions
	<u> </u>	-	-				Area 3 Signs - Update Special Provisions
	-	-					I. Area 3 Signs - RFC Documents I. Area 3 Signs - QC / CJV/ Interdiscipline
	1	-		-			I Area 3 Signs - Go 7 G3v7 interdiscipline: I Area 3 Signs - Finalize RFC Package
	Area 3 Signs - Release for Construction (RFC) Submittal to CJV	0	0	29-IVIAI - 19	04-Apr-19	83	◆ Area 3 Signs - Release for Construction (RFC) Submittal to CJV
5 6270	Area 3 Signs - C IV Document Processing		5	05-Apr 10	11-Apr 10	82	I Area 3 Signs - CUV Document Processing
	Area 3 Signs - C3V Document Processing Area 3 Signs - Release for Construction (RFC) Submittal to CDOT	0	0	00-Abi-18	11-Apr-19	83	Area 3 Signs:- C37 Decument Processing Area 3 Signs:- Release for Construction (RFC) Submittal to CDOT
55.6190	Area 3 Signs - CDOT Review	15	15	12-Apr-19	02-May-19	83	☐ :Area;3 \$igns - CDOT Review
5.6200	Area 3 Signs - Comment Resolution Meeting	1	1	03-May-19	03-May-19	83	l Area ও Signs - Comment Resolution Meeting
55.6210	Area 3 Signs - Acceptance	0	0		03-May-19	83	♦;Area;3;Signs + Acceptance
	55.5950 55.5960 55.5970 55.6250 55.5980 55.5990 55.6010 55.6020 55.6030 55.6040 55.6070 55.6080 55.6090 55.6260 55.6260 55.6290 55.6100 55.6110	Area 3 Non-Standard Drainage Structures - RFC Documents 55.5920 Area 3 Non-Standard Drainage Structures - RFC QC / CJV / Interdiscipline 55.5950 Area 3 Non-Standard Drainage Structures - RFC Finalize RFC Package 55.5950 Area 3 Non-Standard Drainage Structures - RFC construction (RFC) 55.10050 Area 3 Non-Standard Drainage Structures - RFC cJV Document Processing 55.10050 Area 3 Non-Standard Drainage Structures - RFC cJV Document Processing 55.10080 Area 3 Non-Standard Drainage Structures - RFC CDOT Review 55.59970 Area 3 Non-Standard Drainage Structures - RFC CDOT Review 55.59980 Area 3 Non-Standard Drainage Structures - RFC CDOT Review 55.59990 Area 3 Non-Standard Drainage Structures - RFC Acceptance 55.10000 Area 3 Non-Standard Drainage Structures - RFC Document Resolution Meeting 55.5990 Area 3 Non-Standard Drainage Structures - RFC Documents to Field 55.10010 Area 3 Non-Standard Drainage Structures - RFC Documents to Field 55.5990 Area 3 Signs - 100% Design 55.5990 Area 3 Signs - 100% Design 55.5990 Area 3 Signs - Final Geotechnical Report 55.5990 Area 3 Signs - Independent Design Check 55.5990 Area 3 Signs - Independent Design Check 55.5990 Area 3 Signs - Independent Design Check 55.6000 Area 3 Signs - Drawing Revisions 55.6000 Area 3 Signs - Drawing Revisions 55.6000 Area 3 Signs - Drawing Revisions 55.6000 Area 3 Signs - Sprawing Revisions 55.6000 Area 3 Signs - Sprawing Revisions 55.6000 Area 3 Signs - Sprawing Revisions (CADD) 55.6000 Area 3 Signs - Submit Final (100% Level) Plan Package to CDV 55.6000 Area 3 Signs - Submit Final (100% Level) Plan Package to CDV 55.6000 Area 3 Signs - Submit Final (100% Level) Plan Package to CDV 55.6000 Area 3 Signs - Submit Final (100% Level) Plan Package to CDV 55.6000 Area 3 Signs - Submit Final (100% Level) Plan Package to CDV 55.6000 Area 3 Signs - Release for Construction (RFC) 55.6000 Area 3 Signs - Release for Construction (RFC) 55.6000 Area 3 Signs - Release for Construction (RFC) 55.6000 Area 3 Signs - Release for Construction (RFC) 55.6000 Area 3 Signs - Rel	35,9920 Area 3 Non-Standard Drainage Structures - RFC Documents 3 35,10060 Area 3 Non-Standard Drainage Structures - RFC Doc / CJV / Interdiscipline 5 35,9950 Area 3 Non-Standard Drainage Structures - RFC Finalize RFC Package 5 35,9960 Area 3 Non-Standard Drainage Structures - RFC CJV Document Processing 5 35,10050 Area 3 Non-Standard Drainage Structures - RFC CJV Document Processing 5 35,10050 Area 3 Non-Standard Drainage Structures - RFC CDOT Review 15 35,9970 Area 3 Non-Standard Drainage Structures - RFC CDOT Review 15 35,9990 Area 3 Non-Standard Drainage Structures - RFC Comment Resolution Meeting 1 35,9990 Area 3 Non-Standard Drainage Structures - RFC Comment Resolution Meeting 1 35,10000 Area 3 Non-Standard Drainage Structures - RFC Comment Resolution Meeting 5 35,10000 Area 3 Signs - Standard Drainage Structures - RFC Comment Resolution Meeting 1 36,10010 Area 3 Signs - Standard Drainage Structures - RFC Comment Resolution Meeting 10 36,10010 Area 3 Signs - Signs - Signs - Signs - Repeated Signs - Repeated Signs - Signs - Repeated Signs - Signs - Repeated Signs - Signs - Repeated Signs - Signs - Repeated Signs - Signs - Repeated Signs - Repe	Area 3 Non-Standard Drainage Structures - RFC Documents 3 3 3 3 3 3 3 3 3	15.5920	15.5990	15.5990

Page 232 of 399
TASK filter: All Activities

Actual Work

◆ Milestone



W 15-56200		Activity Name			Start		Float 201	7 2018 2019 2020 2021 2022 2023
West March ■ W1.55.6220	Area 3 Signs - Final	5	5	06-May-19	10-May-19			
Dec 20 Mile State Process Proc		-				-		
Anna 2015 Standards - Final Distance - Principation - 1.00 Telegra 1.00 Principal 1.0			101	101	19-Dec-18	-		
Will Scale Analy Mill Statement - Total Program	······································	s - Final (100% Level) Plan Package				,		
WY 15,000 Area 2 With Structure Includence Security Closes 1 - 1 - 1 - 1 - 1 - 1 - 1 - 1 - 1 - 1			_				-1-1-	Area 3 VMS Structures 100% Design
W 155.000		· ·	-					
W 115.500								
Will Account Account		· ·	-					
W. 15.5.000					19-Dec-16			
W 1555000		ů ů	-		04 1 40			
Wilson March Mar		1 0	5					· · · · · · · · · · · · · · · · · · ·
W. 15.5.600		· ·	1					
W 155393		0						
Will School Area S Mark Schwarzers (CVP, Plan Parkage) 5 5 2-1-8 19 50 50 50 50 50 50 50 5		g , ,	-					
W 155-0440 Area 3 WAS Statuture. For Color Color Freedings S. S. S. D. S. S. S. S. S. S. S. S. S. S. S. S. S.		·						
Wilson Area 9 Wils Structure - Froit Dispy 0 0 0 0 0 0 0 0 0		Ÿ	5	5	21-Jan-19	25-Jan-19		· · · · · · · · · · · · · · · · · · ·
W 15.54450	W1.55.6430	Area 3 VMS Structures - QC / CJV / Interdiscipline	5	5	28-Jan-19	01-Feb-19	83	I Area 3 VMS Structures ∔ QC / CJV, / Interdisciptine:
W1.55.0020	W 1.55.6440	Area 3 VMS Structures - Final Design	5	5	04-Feb-19	08-Feb-19	83	I Area 3 VMS Structures - Final Design
W 15-56500 Ave 3 WMS Structures - CDOT Review 15 15 15 15 16 16 16 16	■ W1.55.6450	Area 3 VMS Structures - Submit Final (100% Level) Plan Package to CJV	0	0		08-Feb-19	83	♦ Area 3 VM\$ Structures - Submit Final (100% Level) Plan Package to CJV
W1.55.6470	W 1.55.6620	-	5	5	11-Feb-19	15-Feb-19	83	II. Area 3 VMS Structures - CJV Document Processing
W.155.607	■ W1.55.6650	Area 3 VMS Structures - Submit Final (100% Level) Plan Package to CDOT	0	0		15-Feb-19	83	♦ Area 3 VMS Structures - Submit Final (100% Level) Plan Package to CDOT
Area 345 Wis Structures - Release for Construction (RFC)	W 1.55.6460	Area 3 VMS Structures - CDOT Review	15	15	18-Feb-19	08-Mar-19	83	☐ Area 3 YM\$ Structures - CDOT Review
W 15-5600 Ansa 3 VMS Structure - Delisator for Contraction (FFC) 49 49 65 W 15-5600 Ansa 3 VMS Structure - Delignificancing Provisions 10 65 Mart 19 53 18. Parts 1 VMS Structure - Delignificancing Provisions 12. Parts 1 VMS Structure - Delignificancing Provisions 12. Parts 1 VMS Structure - Delignificancing Provisions 12. Parts 1 VMS Structure - Delignificancing Provisions 12. Parts 1 VMS Structure - Delignificancing Provisions 12. Parts 1 VMS Structure - Delignificancing Provisions 12. Parts 1 VMS Structure - Polisions (Special Provisions 12. Parts 1 VMS Structure - Delignificancing Provisions 12. Parts 1 VMS Structure - Polisions (Special Provisions 12. Parts 1 VMS Structure - Polisions (Special Provisions 12. Parts 1 VMS Structure - Polisions (Special Provisions 12. Parts 1 VMS Structure - Polisions (Special Provisions 12. Parts 1 VMS Structure - Polisions (Special Provisions 12. Parts 1 VMS Structure - Polisions (Special Provisions 12. Parts 1 VMS Structure - Polisions (Special Provisions 12. Parts 1 VMS Structure - Polisions (Provisions 12. Parts 1 VMS Structure - Polisions 12. Parts 1 VMS Structure	W 1.55.6470	Area 3 VMS Structures - Comment Resolution Meeting (Mandatory)	1	1	11-Mar-19	11-Mar-19	83	I Area 3 VMS Structures - Comment Resolution;Meeting (Mandatory)
W15.6-690	Area 345 VMS Structure	s - Release for Construction (RFC)	49	49	05-Mar-19	10-May-19	83	
W. 15.56500 Area 3 VMS Structures - Update Special Provisions S 5 12 Mer - 19 38 I Areà 3 VMS Structures - PEC Documents 3 3 19 Mer - 19 38 I Areà 3 VMS Structures - CV CLN / Interdesignie N. 15.5650 Area 3 VMS Structures - CV CLN / Interdesignie S 5 22 Area - 19 28 Mer - 19 38 I Areà 3 VMS Structures - CV CLN / Interdesignie N. 15.5650 Area 3 VMS Structures - CV CLN / Interdesignie N. 15.5650 Area 3 VMS Structures - CV CLN / Interdesignie N. 15.5650 Area 3 VMS Structures - CV CLN / Document Processing N. 15.5650 Area 3 VMS Structures - CV CLN / Document Processing N. 15.5650 Area 3 VMS Structures - CV Comment Processing N. 15.5650 Area 3 VMS Structures - CV Comment Processing N. 15.5650 Area 3 VMS Structures - CV Comment Processing N. 15.5650 Area 3 VMS Structures - CV Comment Processing N. 15.5650 Area 3 VMS Structures - CV Comment Processing N. 15.5650 Area 3 VMS Structures - CV Comment Processing N. 15.5650 Area 3 VMS Structures - CV Comment Processing N. 15.5650 Area 3 VMS Structures - CV Comment Processing N. 15.5650 Area 3 VMS Structures - COT Review N. 15.5650 Area 3 VMS Structures - COT Review N. 15.5650 Area 3 VMS Structures - Comment Revolution Minerity N. 15.5650 Area 3 VMS Structures - Arcapsing N. 15.5650 Area 3 VMS Structures - Arcapsing N. 15.5650 Area 3 VMS Structures - Final N. 15.5650 N. 15.5650 Area 3 VMS Structures - Final N. 15.5650	W1.55.6600	Area 3 VMS Structures - Release for Construction (RFC)	49	49	05-Mar-19	10-May-19	83	Area 3 VM\$ Structures - Release for Construction (RFC)
W 15.5-690	W1.55.6480	Area 3 VMS Structures - Design/Drawings Revisions	10	10	05-Mar-19	18-Mar-19	83	Area 3 VMS Structures: - Design/Drawings Revisions
W 15.56500	W1.55.6490	5 5		5	12-Mar-19	18-Mar-19		
WI 1.5.0640		·	3	-				· · · · · · · · · · · · · · · · · · ·
W1.55.6500 Area 3 VMS Structures - Finalese FRC Package 5 5 29-Mar-19 83 1 Area 3 VMS Structures - Release for Construction (RFC) Submittal to CJV 0 0 0 0 0 0 0 0 0			-					
W1.55.6540		·	-	-				
W1.55.650			-		29-IVIAI - 19	· ·		
W1.55.650	= 144 55 0000	A O.VAIO OL I O.N./ D I. P			05.410			
W1.55.6550		Ţ			05-Apr-19			
WI .55.6550	W 1.55.0000	Alea 3 Vivio ottoctures - Helease for ouristraction (Fit O) outritital to ODO I		O		11-Api-13	00	→ Alea o vivio di doddes - Nelease loi constitucion (Fili o) cubnittati to obci
■ W1.55.6570	■ W1.55.6550	Area 3 VMS Structures - CDOT Review	15	15	12-Apr-19	02-May-19	83	□ :Area:3:VMS Strubtures - CDOT Review
■ W1.55.6570	W1.55.6560	Area 3 VMS Structures - Comment Resolution Meeting	1	1	03-May-19	03-May-19	83	Area 3 VMS Structures - Comment Resolution Meeting
W1.55.6590 Area 3 VMS Structures - Final 5 5 6 06-May-19 10-May-19 83 W1.55.6590 Area 3 VMS Structures - FIFC Documents to Field 0 0 0 0 10-May-19 83 ★ Area 3 VMS Structures - FIFC Documents to Field 0 0 0 0 10-May-19 83 ★ Area 3 VMS Structures - FIFC Documents to Field 0 0 0 0 10-May-19 83 ★ Area 3 VMS Structures - FIFC Documents to Field 0 0 0 0 10-May-19 83 ★ Area 3 VMS Structures - FIFC Documents to Field 0 0 0 0 10-May-19 83 ★ Area 3 VMS Structures - FIFC Documents to Field 0 0 0 0 10-May-19 83 ★ Area 3 VMS Structures - FIFC Documents to Field 0 0 0 0 10-May-19 83 ★ Area 3 VMS Structures - FIFC Documents to Field 0 0 0 0 10-May-19 83 ★ Area 3 VMS Structures - FIFC Documents to Field 0 0 0 0 10-May-19 83 ★ Area 3 VMS Structures - FIFC Documents to Field 0 0 0 0 10-May-19 83 ★ Area 3 VMS Structures - FIFC Documents to Field 0 0 0 0 10-May-19 83 ★ Area 3 VMS Structures - FIFC Documents to Field 0 0 0 0 10-May-19 83 ★ Area 3 VMS Structures - FIFC Documents to Field 0 0 0 0 10-May-19 83 ★ Area 3 VMS Structures - FIFC Documents to Field 0 0 0 0 10-May-19 83 ★ Area 3 VMS Structures - FIFC Documents to Field 0 0 0 0 10-May-19 83 ★ Area 3 VMS Structures - FIFC Documents to Field 0 0 0 0 10-May-19 83 ★ Area 3 VMS Structures - FIFC Documents to Field 0 0 0 0 10-May-19 83 ★ Area 3 VMS Structures - FIFC Documents to Field 0 0 0 0 10-May-19 83 ★ Area 3 VMS Structures - FIFC Documents to Field 0 0 0 0 10-May-19 83 ★ Area 3 VMS Structures - FIFC Documents to Field 0 0 0 0 0 0 0 0 0 0 0 0 0 0 0 0 0 0 0		Area 3 VMS Structures - Acceptance	0	0	-	-		
M 1.55.6590		Area 3 VMS Structures - Final	5	5	06-May-19	-	83	
Area 5, Node Building				0	oo may ro			
Area 5, Node Building - Structural Concept Reports / Plans 97 97 27-Sep-17 14-Feb-18 266		Area o vivio otractares. Til o bocaments to ricia	-		27 Son 17	-		y , a o v o a a a a a a b a a a a a a a a a a a a
S1.30.01.1160 Area 5 Node Building - Structural Concept Reports / Plans 97 97 27-Sep-17 14-Feb-18 266 S1.30.01.1170 Area 5 Node Building - Roadway Alignment / Profile 2 2 27-Sep-17 326 S1.30.01.1170 Area 5 Node Building - Preliminary Geotechnical Report 5 5 03-Nov-17 03-Nov-17 333 S1.30.01.1180 Area 5 Node Building - Conceptual Design / Layout 3 3 03-Nov-17 07-Nov-17 298 S1.30.01.1200 Area 5 Node Building - Concept Plans 5 5 08-Nov-17 14-Nov-17 298 S1.30.01.1190 Area 5 Node Building - Concept Report 5 5 5 08-Nov-17 14-Nov-17 298 S1.30.01.1210 Area 5 Node Building - Concept Report 5 5 5 08-Nov-17 14-Nov-17 298 S1.30.01.1240 Area 5 Node Building - Concept Plans 3 15-Jan-18 12-Jan-18 266 S1.30.01.1280 Area 5 Node Building - Finalize Structural Concept Reports / Plans 3 15-Jan-18 266 S1.30.01.1250 Area 5 Node Building - Submit Structural Concept Reports Area for Node Building - Submit Structural Concept Reports Area for Node Building - Corcept Reports Area for Node Building - Submit Structural Concept Reports and Plans to CJV S1.30.01.1250 Area 5 Node Building - CJV Document Processing 5 5 18-Jan-18 24-Jan-18 266 S1.30.01.1290 Area 5 Node Building - Submit Structural Concept Reports and Plans to CDT 0 0 12-Jan-18 266 S1.30.01.1290 Area 5 Node Building - Submit Structural Concept Reports Area for Node Building - Submit Structural Concept Reports and Plans to CDT 0 0 12-Jan-18 266 S1.30.01.1290 Area 5 Node Building - Submit Structural Concept Reports and Plans to CDT 0 0 12-Jan-18 266 S1.30.01.1260 Area 5 Node Building - Submit Structural Concept Reports and Plans to CDT 1 0 0 12-Jan-18 266 S1.30.01.1260 Area 5 Node Building - CDT Review 15 15 25-Jan-18 14-Feb-18 266 S1.30.01.1260 Area 5 Node Building - CDT Review		Characterist Composite Pomosite / Plane						
S1.30.01.1170								And E blood British of Description Description (1971)
S1.30.01.1175 Area 5 Node Building - Preliminary Geotechnical Report 5 5 03-Nov-17 09-Nov-17 303 1 Area 5 Node Building - Conceptual Design / Layout 3 3 3 03-Nov-17 07-Nov-17 298 1 Area 5 Node Building - Concept Plans 5 5 08-Nov-17 14-Nov-17 298 1 Area 5 Node Building - Concept Plans 5 5 08-Nov-17 07-Nov-17 298 1 Area 5 Node Building - Concept Plans 5 5 08-Nov-17 03-Nov-17 298 1 Area 5 Node Building - Concept Plans 5 5 08-Nov-17 03-Nov-17 298 1 Area 5 Node Building - Concept Plans 5 5 08-Nov-17 03-Nov-17 298 1 Area 5 Node Building - Concept Plans 5 5 08-Nov-17 03-Nov-17 298 1 Area 5 Node Building - Concept Plans 9 1 Area 5 Node Building - Conc		· · ·						.
S1.30.01.1180						-		
S1.30.01.1200 Area 5 Node Building - Concept Plans 5 5 08-Nov-17 14-Nov-17 298			-					
S1.30.01.1190 Area 5 Node Building - Concept Report 5 5 27-Dec-17 03-Jan-18 266 51.30.01.1210 Area 5 Node Building - Prepare Concept Package 2 2 04-Jan-18 05-Jan-18 266 1 Area 5 Node Building - Prepare Concept Package 2 2 04-Jan-18 266 1 Area 5 Node Building - Prepare Concept Package 2 2 04-Jan-18 266 1 Area 5 Node Building - CDC / CJV / Interdiscipline 5 5 08-Jan-18 12-Jan-18 266 1 Area 5 Node Building - CDC / CJV / Interdiscipline 5 15 08-Jan-18 17-Jan-18 266 1 Area 5 Node Building - Finalize Structural Concept Reports / Plans 1 17-Jan-18 266 1 Area 5 Node Building - Submit Structural Concept Reports and Plans to CJV 0 0 1 17-Jan-18 266 1 Area 5 Node Building - CJV Document Processing 5 18-Jan-18 24-Jan-18 266 1 Area 5 Node Building - CJV Document Processing 5 18-Jan-18 24-Jan-18 266 1 Area 5 Node Building - CJV Document Processing 5 Area 5 Node Building - Submit Structural Concept Reports and Plans to CDOT 0 0 24-Jan-18 266 1 Area 5 Node Building - CJV Document Processing 5 Area 5 Node Building - Submit Structural Concept Reports and Plans to CDOT 0 0 24-Jan-18 266 1 Area 5 Node Building - CDOT Review 15 15 25-Jan-18 14-Feb-18 266 1 Area 5 Node Building - CDOT Review			-					
S1.30.01.1210	S1.30.01.1200		5	5	08-Nov-17	14-Nov-17	298	II Area 5 Node Building - Concept Plans
S1.30.01.1240 Area 5 Node Building - QC / CJV / Interdiscipline 5 5 08-Jan-18 12-Jan-18 266 S1.30.01.1280 Area 5 Node Building - Finalize Structural Concept Reports / Plans 3 3 15-Jan-18 17-Jan-18 266 I Area 5 Node Building - Finalize Structural Concept Reports / Plans 5 Node Building - Finalize Structural Concept Reports and Plans to CJV 0 0 17-Jan-18 266 I Area 5 Node Building - Submit Structural Concept Reports and Plans to CJV 0 0 17-Jan-18 266 I Area 5 Node Building - Submit Structural Concept Reports and Plans to CJV	S1.30.01.1190	Area 5 Node Building - Concept Report	5	5	27-Dec-17	03-Jan-18	266	II ,Area 5 Node Building - Concept Report
S1.30.01.1280 Area 5 Node Building - Finalize Structural Concept Reports / Plans 3 3 15-Jan-18 17-Jan-18 266 II Area 5 Node Building - Finalize Structural Concept Reports / Plans 5 Node Building - Submit Structural Concept Reports and Plans to CJV 0 0 17-Jan-18 266 ★ Area 5 Node Building - CJV Document Processing 5 18-Jan-18 24-Jan-18 266 ★ Area 5 Node Building - CJV Document Processing 5 18-Jan-18 24-Jan-18 266 ★ Area 5 Node Building - Submit Structural Concept Reports and Plans to CDOT 0 0 24-Jan-18 266 ★ Area 5 Node Building - Submit Structural Concept Reports and Plans to CDOT 0 0 24-Jan-18 266 ★ Area 5 Node Building - Submit Structural Concept Reports and Plans to CDOT 0 0 24-Jan-18 266 ★ Area 5 Node Building - Submit Structural Concept Reports and Plans to CDOT 0 0 1 14-Feb-18 266 ★ Area 5 Node Building - CDOT Review	S1.30.01.1210	Area 5 Node Building - Prepare Concept Package	2	2	04-Jan-18	05-Jan-18	266	J : Area 5 Node Building - Prepare Concept Package:
S1.30.01.1280 Area 5 Node Building - Finalize Structural Concept Reports / Plans 3 3 15-Jan-18 266 II Area 5 Node Building - Finalize Structural Concept Reports / Plans S1.30.01.1250 Area 5 Node Building - Submit Structural Concept Reports and Plans to CJV 0 0 17-Jan-18 266 S1.30.01.1290 Area 5 Node Building - CJV Document Processing 5 5 18-Jan-18 24-Jan-18 266 S1.30.01.1300 Area 5 Node Building - Submit Structural Concept Reports and Plans to CDOT 0 0 24-Jan-18 266 S1.30.01.1260 Area 5 Node Building - CDOT Review 15 15 25-Jan-18 14-Feb-18 266 □ Area 5 Node Building - CDOT Review	S1.30.01.1240	- ' ' '	5	5	08-Jan-18	12-Jan-18	266	II : Area 5 Node Building - QC:/ CUV / Interdiscipline:
 S1.30.01.1290 Area 5 Node Building - CJV Document Processing S1.30.01.1300 Area 5 Node Building - Submit Structural Concept Reports and Plans to CDOT S1.30.01.1300 Area 5 Node Building - Submit Structural Concept Reports and Plans to CDOT S1.30.01.1260 Area 5 Node Building - CDOT Review 		-	3	3	-			
 S1.30.01.1300 Area 5 Node Building - Submit Structural Concept Reports and Plans to CDOT 0 0 24-Jan-18 266 ★ Area 5 Node Building - Submit Structural Concept Reports and Plans to CDOT S1.30.01.1260 Area 5 Node Building - CDOT Review 15 15 25-Jan-18 14-Feb-18 266 Area 5 Node Building - CDOT Review 	S1.30.01.1250	Area 5 Node Building - Submit Structural Concept Reports and Plans to CJV	0	0		17-Jan-18	266	Area 5 Node Building:-Submit Structural Concept Reports and Plans to CJV
 S1.30.01.1300 Area 5 Node Building - Submit Structural Concept Reports and Plans to CDOT 0 0 24-Jan-18 266 ★ Area 5 Node Building - Submit Structural Concept Reports and Plans to CDOT S1.30.01.1260 Area 5 Node Building - CDOT Review 15 15 25-Jan-18 14-Feb-18 266 Area 5 Node Building - CDOT Review 	S1.30.01.1290	Area 5 Node Building - CJV Document Processing	5	5	18-Jan-18	24-Jan-18	266	II. 'Area 5 Node Building - CJV Document Processing
		-	0	0				
S1.30.01.1270 Area 5 Node Building - Comment Resolution Meeting (Optional) 1 1 14-Feb-18 266 14-Feb-18 266	S1.30.01.1260	Area 5 Node Building - CDOT Review	15	15		14-Feb-18	266	
ŢŢŢŢŢŢŢŢŢŢŢŢŢŢŢŢŢŢŢŢŢŢŢŢŢŢŢŢŢŢŢŢŢŢŢŢŢ	S1.30.01.1270	Area 5 Node Building - Comment Resolution Meeting (Optional)	1	1	14-Feb-18	14-Feb-18	266	I. Area 5 Node Building - Comment Resolution Meeting (Optional)

Critical Remaining Work Actual Level of Effort Actual Work Milestone

Page 233 of 399 TASK filter: All Activities





			Start	Finish	Float 20	17 2018 2019 2020 2021 2022 2023 JIST JIT JIT JIT JIT JIT JIT JIT JIT JIT JI
Preliminary (30% Level) Plan Package	101	101	03-Nov-17	29-Mar-18	1121	
Area 5 Node Building - Preliminary Geotechnical Report	5	5	03-Nov-17	09-Nov-17	1217	1 Area 5 Node: Building - Preliminary Geotechnical Report
Area 5 Node Building - 30% Design	33	33	13-Feb-18	29-Mar-18	266	🗀 Area 5 Node Building - 30% Design
Area 5 Node Building - Preliminary 30% Plan Package	5	5	13-Feb-18	19-Feb-18	266	II. Area 5 Node Building - Preliminary 30% Plan Package
Area 5 Node Building - 30% Plan Package QC / CJV / Interdiscipline	5	5	20-Feb-18	26-Feb-18	266	II :Area;5 Node Building - 30% Plan Package QC / CJV / Interdiscipline
Area 5 Node Building - 30% Plan Package Finalize	3	3	27-Feb-18	01-Mar-18	266	I Area 5 Node Building - 30% Plan Package Finalize
Area 5 Node Building - Preliminary (30% Level)Plan Package Submittal	0	0		01-Mar-18	266	♦ :Area:5 Node Building - Preliminary (30% Level)Plan Package Submittal
Area 5 Node Building - 30% CJV Document Processing	5	5	02-Mar-18	08-Mar-18	266	I Area 5 Node Building - 30% CJV Document Processing:
Area 5 Node Building - Submit Preliminary (30% Level)Plan Package to CDOT	0	0		08-Mar-18	266	♦ Area 5 Node Building + Submit Preliminary (30% Level) Plan Package to CDOT
Area 5 Node Building - 30% CDOT Review	15	15	09-Mar-18	29-Mar-18	266	.□ .Area.5.Node Building - 30%.CDOT Review.
Area 5 Node Building - 30% Comment Resolution Meeting (Optional)	1	1	29-Mar-18	29-Mar-18	266	I Area 5 Node Building - 30% Comment Resolution Meeting (Optional)
Final (100% Level) Plan Package	57	57	30-Mar-18	19-Jun-18	266	
Area 5 Node Building - 100% Design	57	57	30-Mar-18	19-Jun-18	266	Area 5 Node Building - 100% Design
Area 5 Node Building - 100% Roadway Geometry Check	3	3	30-Mar-18	03-Apr-18	266	I Area 5 Node Building - 100% Roadway Geometry Check
Area 5 Node Building - Final Geotechnical Report	5	5	30-Mar-18	05-Apr-18	266	
Area 5 Node Building - Prepare 100% Design	10	10	30-Mar-18	12-Apr-18	266	🗓 : Area 5 Node Building - Prepare 100% Design
Area 5 Node Building - Internal 60% Design Package	0	0		12-Apr-18	266	🔷 Area 5 Node Building - Internal 60% Design Package
Area 5 Node Building - 100% Independent Design Check	5	5	13-Apr-18	19-Apr-18	266	II. Area 5 Node Building. 100% Independent Design Check
Area 5 Node Building - 100% Comment Resolution Meeting	1	1	20-Apr-18	20-Apr-18	266	II. Area 5 Node Building: 100% Comment Résolution Meeting
Area 5 Node Building - 100% Design Revisions	3	3	25-Apr-18	27-Apr-18	266	l Area,5 Node Building - 100% Design Revisions
Area 5 Node Building - 100% Drawing Revisions (CADD)	3	3	25-Apr-18	27-Apr-18	266	I Area:5:Node Building -: 100% Drawing Revisions (CADD)
Area 5 Node Building - 100% Special Provisions	2	2	26-Apr-18	27-Apr-18	266	I Area 5 Node Building - 100% Special Provision\$
Area 5 Node Building - 100% Plan Package	5	5	30-Apr-18	04-May-18	266	I Ar¢a; 5 Node Building - 100% Plan Pa¢kage
Area 5 Node Building - 100% QC / CJV / Interdiscipline	5	5	07-May-18	11-May-18	266	
Area 5 Node Building - 100% Final Design	5	5	14-May-18	18-May-18	266	II. Arjea 5 Node; Building; -100% Final Design.
Area 5 Node Building - Submit Final (100% Level) Plan Package to CJV	0	0		18-May-18	266	♦ Area 5 Node Building: - Submit Final (100% Level) Plan Package to CJV
Area 5 Node Building - 100% CJV Document Processing	5	5	21-May-18	25-May-18	266	I. Area 5 Node Building - 100% CJV Document Probessing
Area 5 Node Building - Submit Final (100% Level) Plan Package to CDOT	0	0		25-May-18	266	♦ Area 5 Node Building - Submit Final (100% Level) Plan Package to CDOT
Area 5 Node Building - 100% CDOT Review	15	15	29-May-18	18-Jun-18	266	☐ Area 5 Node Building - 100% CDOT Review
Area 5 Node Building - 100% Comment Resolution Meeting (Mandatory)	1	1	19-Jun-18	19-Jun-18	266	l՝ Area 5 Node Building։ - 100% Comment Resolution Meeting (Mandatory)
Release for Construction (RFC)	49	49	13-Jun-18	21-Aug-18	266	
	49	49	13-Jun-18		266	Area 5 Node Building: Release for Construction (RFC)
	10	10			266	Area 5 Node Building - RFC Design/Drawings Revisions
9 9	5	5	20-Jun-18		266	
Area 5 Node Building - RFC Documents	3	3	27-Jun-18		266	I Area 5 Node Building - RFC Documents
Area 5 Node Building - RFC QC / CJV / Interdiscipline	5	5	02-Jul-18	09-Jul-18	266	II Area 5 Node Building - RFC QC / CUV / Interdiscipline
Area 5 Node Building - RFC Finalize RFC Package	5	5	10-Jul-18	16-Jul-18	266	II. Area 5 Node Building - RFC Finalize RFC Package
Area 5 Node Building - Release for Construction (RFC) Submittal to CJV	0	0		16-Jul-18	266	♦ Area 5 Node Building - Release for Construction (RFC) Submittal to CJV
Area 5 Node Building - RFC CJV Document Processing	5	5	17-Jul-18	23-Jul-18	266	Area 5 Node Building:-:RFC:CJV Document:Processing
Area 5 Node Building - Release for Construction (RFC) Submittal to CDOT	0	0		23-Jul-18	266	♦ Area 5 Node Building:-:Release:for:Construction (RFC) Submittal to CDOT
Area 5 Node Building - RFC CDOT Review	15	15	24-Jul-18	13-Aug-18	266	☐ : Area 5 Node: Building : RFC CDOT:Review
Area 5 Node Building - RFC Comment Resolution Meeting	1	1	14-Aug-18	14-Aug-18	266	II Area 5 Node Building - RFC Comment Resolution Meeting
Area 5 Node Building - RFC Acceptance	0	0		14-Aug-18	266	♦ Area 5 Node Building - RFC Acceptance
Area 5 Node Building - RFC Final	5	5	15-Aug-18	21-Aug-18	266	II. Area 5 Node Building: -RFC:Final
Area 5 Node Building - RFC Documents to Field	0	0		21-Aug-18	266	♦ Area 5 Node Building:-:RFC:Documents to Field
	194	194	08-Feb-18	09-Nov-18	140	
	76	76	08-Feb-18	24-May-18	216	
Area 345 Urban Design - 100% Design	76	76	08-Feb-18	24-May-18	216	Area 345 Urban Design - 100% Design
Area 345 Urban Design - Interdiscipline Coordination	35	35	08-Feb-18	28-Mar-18	221	: 📼 :Area: 345 Urban Design - Interdiscipline Coordination:
Area 345 Urban Design - Draft Specifications	30	30	08-Feb-18	21-Mar-18	221	
Area 345 Urban Design - Irrigation Plans	30	30	08-Feb-18	21-Mar-18	221	. i⊡: Area 345 Urban Design - Irrigation Plans
Area 345 Urban Design - Landscape and Seeding Plans	30	30	08-Feb-18	21-Mar-18	221	i □ Area 345 Urban Design - Landscape and Seeding Plans
Area 345 Urban Design - 100% Plan Package	5	5	29-Mar-18	04-Apr-18	216	Area 345 Urban Design - 100% Plan Package
	Area 5 Node Building - 30% Design Area 5 Node Building - Preliminary 30% Plan Package Area 5 Node Building - 30% Plan Package QC / CJV / Interdiscipline Area 5 Node Building - 30% Plan Package Finalize Area 5 Node Building - Freliminary (30% Level)Plan Package Submittal Area 5 Node Building - 30% CJV Document Processing Area 5 Node Building - 30% CJV Document Processing Area 5 Node Building - 30% CDOT Review Area 5 Node Building - 30% CDOT Review Area 5 Node Building - 30% CDOT Review Area 5 Node Building - 30% CDOT Review Area 5 Node Building - 100% Design Area 5 Node Building - 100% Roadway Geometry Check Area 5 Node Building - 100% Roadway Geometry Check Area 5 Node Building - Final Geotechnical Report Area 5 Node Building - Prepare 100% Design Area 5 Node Building - 100% Roadway Geometry Check Area 5 Node Building - 100% Roadway Geometry Check Area 5 Node Building - 100% Design Package Area 5 Node Building - 100% Comment Resolution Meeting Area 5 Node Building - 100% Comment Resolution Meeting Area 5 Node Building - 100% Design Revisions Area 5 Node Building - 100% Design Revisions Area 5 Node Building - 100% Special Provisions Area 5 Node Building - 100% Special Provisions Area 5 Node Building - 100% Special Provisions Area 5 Node Building - 100% Cy CJV Interdiscipline Area 5 Node Building - 100% Cy CJV Interdiscipline Area 5 Node Building - 5 Submit Final (100% Level) Plan Package to CJV Area 5 Node Building - 5 Submit Final (100% Level) Plan Package to CJV Area 5 Node Building - 100% Cy Document Processing Area 5 Node Building - 100% Cy Document Processing Area 5 Node Building - 100% Cy Document Processing Area 5 Node Building - 100% Cy Document Processing Area 5 Node Building - 100% Cy Document Processing Area 5 Node Building - 100% Cy Document Processing Area 5 Node Building - RFC Documents Area 5 Node Building - RFC Documents Area 5 Node Building - RFC Documents Area 5 Node Building - RFC Documents Area 5 Node Building - RFC Cov Dr Neview Area 5 Node Building - RFC Cov Dr Neview Area 5 Node Building -	Area 5 Node Building - Preliminary Geotechnical Report Area 5 Node Building - 30% Design Area 5 Node Building - 30% Plan Package Area 5 Node Building - 30% Plan Package Finalize Area 5 Node Building - 30% Plan Package Finalize Area 5 Node Building - 30% Plan Package Finalize Area 5 Node Building - 30% CJV Document Processing Area 5 Node Building - 30% CJV Document Processing Area 5 Node Building - 30% CDOT Review Area 5 Node Building - 30% CDOT Review Area 5 Node Building - 30% CDOT Review Area 5 Node Building - 30% CDOT Review Area 5 Node Building - 30% Comment Resolution Meeting (Optional) Final (100% Level) Plan Package 57 Area 5 Node Building - 100% Design Area 5 Node Building - 100% Design Area 5 Node Building - 100% Bosign Package Area 5 Node Building - 100% Design Area 5 Node Building - 100% Design Package Area 5 Node Building - 100% Independent Design Check Area 5 Node Building - 100% Comment Resolution Meeting Area 5 Node Building - 100% Design Package Area 5 Node Building - 100% Design Revisions Area 5 Node Building - 100% Design Revisions Area 5 Node Building - 100% Design Revisions Area 5 Node Building - 100% Design Revisions Area 5 Node Building - 100% Pasin Revisions Area 5 Node Building - 100% Pasin Revisions Area 5 Node Building - 100% Pasin Revisions Area 5 Node Building - 100% Pasin Revisions Area 5 Node Building - 100% Pasin Package Area 5 Node Building - 100% Pasin Package Area 5 Node Building - 100% Pasin Revisions Area 5 Node Building - 100% Pasin Revisions Area 5 Node Building - 100% Pasin Revisions Area 5 Node Building - 100% Pasin Revisions Area 5 Node Building - 100% Pasin Revisions Area 5 Node Building - 100% Pasin Revisions Area 5 Node Building - 100% Pasin Revisions Area 5 Node Building - 100% Pasin Revisions Area 5 Node Building - RFC Design/Drawings Revisions Area 5 Node Building - RFC Design/Drawings Revisi	Area S Node Building - Preliminary Geotechnical Report	Area 5 Node Buliding - Preliminary Gestechnical Report 33 33 13-Reb-18 Area 5 Node Buliding - Preliminary 30% Plan Package 5 5 5 13-Feb-18 Area 5 Node Buliding - Preliminary 30% Plan Package CC / C.JV / Interdiscipline 5 5 5 20-Feb-18 Area 5 Node Buliding - 100% Plan Package CC / C.JV / Interdiscipline 5 5 5 20-Feb-18 Area 5 Node Buliding - 30% Plan Package Finalize 3 3 3 27-Feb-18 Area 5 Node Buliding - 30% CJV Document Processing 5 5 02-Mar-18 Area 5 Node Buliding - 30% CJV Document Processing 5 5 02-Mar-18 Area 5 Node Buliding - Submit Preliminary (30% Level) Plan Package to CDOT 0 0 Area 5 Node Buliding - 30% CDOT Review 15 15 09-Mar-18 Area 5 Node Buliding - 30% CDOT Review 15 15 15 09-Mar-18 Area 5 Node Buliding - 30% COMPAIR Description Meeting (Optional) 1 1 29-Mar-18 Area 5 Node Buliding - 100% Comment Resolution Meeting (Optional) 1 1 29-Mar-18 Area 5 Node Buliding - 100% Sesign 57 57 57 30-Mar-18 Area 5 Node Buliding - 100% Roadway Geometry Check 3 3 3 30-Mar-18 Area 5 Node Buliding - 100% Roadway Geometry Check 3 3 30-Mar-18 Area 5 Node Buliding - Prepare 100% Design 10 10 10 30-Mar-18 Area 5 Node Buliding - Prepare 100% Sesign 10 10 10 30-Mar-18 Area 5 Node Buliding - 100% Independent Design Check 5 5 5 13-App-18 Area 5 Node Buliding - 100% Independent Design Check 5 5 5 13-App-18 Area 5 Node Buliding - 100% Design Package 0 0 0 Area 5 Node Buliding - 100% Design Package 1 1 1 20-Apr-18 Area 5 Node Buliding - 100% Design Package 1 1 1 20-Apr-18 Area 5 Node Buliding - 100% Design Package 5 5 5 30-Mar-18 Area 5 Node Buliding - 100% Design Package 5 5 5 30-Mar-18 Area 5 Node Buliding - 100% Design Package 5 5 5 30-Mar-18 Area 5 Node Buliding - 100% Design Package 5 5 5 30-Mar-18 Area 5 Node Buliding - 100% Design Package 5 5 5 30-Mar-18 Area 5 Node Buliding - 100% Comment Resolution Meeting (Mardatory) 1 1 1 20-Apr-18 Area 5 Node Buliding - 100% Comment Resolution Meeting (Mardatory) 1 1 1 19-Aur-18 Area 5 Node Buliding - 100% Comment Resolution Meeting (Mardatory) 1 1 1 19-Aur-18 Area 5 Node Bulidin	Area 5 Node Building - 970k Design 33 33 15-Feb 18 29-Mar-18 Area 5 Node Building - 970k Design 35 5 5 13-Feb 18 29-Mar-18 Area 5 Node Building - 970k Plan Package CV CV / Interdiscipline 5 5 5 13-Feb 18 29-Feb-18 Area 5 Node Building - 970k Plan Package CV CV / Interdiscipline 5 5 20-Feb 18 26-Feb 18 26-Feb 18 Area 5 Node Building - 970k Plan Package CV CV / Interdiscipline 5 5 20-Feb 18 27-Feb 18 01-Mar-18 Area 5 Node Building - 970k Plan Package Submittal 0 0 0 0 0 0 0 0 0	Preliminary (30% Level) Plan Package

Critical Remaining Work Milestone

Page 234 of 399 TASK filter: All Activities





345 Urban Design - QC / CJV / Interdiscipline 345 Urban Design - Final Design 345 Urban Design - Submit Final (100% Level) Plan Package to CJV 345 Urban Design - CJV Document Processing 345 Urban Design - Submit Final (100% Level) Plan Package to CDOT 345 Urban Design - CDOT Review 345 Urban Design - CDOT Review 345 Urban Design - COMMent Resolution Meeting (Mandatory) 345 Urban Design - CDOT Comment Incorporation / Disposition / Aesthetics - Release for Construction (RFC) 345 Urban Design - Release for Construction (RFC) 345 Urban Design - Design/Drawings Revisions 345 Urban Design - Update Special Provisions 345 Urban Design - RFC Documents 345 Urban Design - RFC Documents 345 Urban Design - RFC Documents 345 Urban Design - Finalize RFC Package 345 Urban Design - Finalize RFC Package 345 Urban Design - Release for Construction (RFC) Submittal to CJV 345 Urban Design - CJV Document Processing 345 Urban Design - CDOT Review 345 Urban Design - CDOT Review 345 Urban Design - COOT Review 345 Urban Design - Comment Resolution Meeting 345 Urban Design - Comment Resolution Meeting	5 5 0 0 15 1 1 5 125 10 5 3 5 5 0	5 5 0 5 0 15 1 5 125 10 5 3 5 5 0	05-Apr-18 12-Apr-18 19-Apr-18 19-Apr-18 17-May-18 18-May-18 16-May-18 16-May-18 23-May-18 31-May-18 05-Jun-18	11-Apr-18 18-Apr-18 18-Apr-18 18-Apr-18 25-Apr-18 25-Apr-18 16-May-18 17-May-18 24-May-18 09-Nov-18 30-May-18 30-May-18 04-Jun-18 11-Jun-18 18-Jun-18 04-Oct-18	Float 2017 216 216 216 216 216 216 216 2	2018 2019 2020 2021 2022 2023 I JJA JJ
345 Urban Design - Final Design 345 Urban Design - Submit Final (100% Level) Plan Package to CJV 345 Urban Design - CJV Document Processing 345 Urban Design - Submit Final (100% Level) Plan Package to CDOT 345 Urban Design - CDOT Review 345 Urban Design - Comment Resolution Meeting (Mandatory) 345 Urban Design - CDOT Comment Incorporation / Disposition / Aesthetics - Release for Construction (RFC) 345 Urban Design - Release for Construction (RFC) 345 Urban Design - Design/Drawings Revisions 345 Urban Design - Update Special Provisions 345 Urban Design - RFC Documents 345 Urban Design - RFC Documents 345 Urban Design - Finalize RFC Package 345 Urban Design - Release for Construction (RFC) Submittal to CJV 345 Urban Design - CJV Document Processing 345 Urban Design - Release for Construction (RFC) Submittal to CDOT 345 Urban Design - Release for Construction (RFC) Submittal to CDOT	5 0 5 0 15 1 5 125 125 10 5 3 5 5 0	5 0 5 0 15 1 5 125 10 5 3 5 5 0	12-Apr-18 19-Apr-18 26-Apr-18 17-May-18 18-May-18 16-May-18 16-May-18 23-May-18 31-May-18 05-Jun-18 12-Jun-18	18-Apr-18 18-Apr-18 25-Apr-18 25-Apr-18 16-May-18 17-May-18 24-May-18 09-Nov-18 09-Nov-18 30-May-18 30-May-18 04-Jun-18 11-Jun-18 18-Jun-18	216 216 216 216 216 216 216 216 216 216	II: Area 345 Urban Design - Final Design Area 345 Urban Design - Submit Final (100% Level) Plan Package to CJV II: Area 345 Urban Design - CJV Document Processing Area 345 Urban Design - Submit Final (100% Level) Plan Package to CDOT II: Area 345 Urban Design - CDOT Review II: Area 345 Urban Design - Comment Resolution Meeting (Mandatory) II: Area 345 Urban Design - CDOT Comment Incorporation / Disposition Area 345 Urban Design - Design / Design / Construction (RFC) II: Area 345 Urban Design - Design /
345 Urban Design - Submit Final (100% Level) Plan Package to CJV 345 Urban Design - CJV Document Processing 345 Urban Design - Submit Final (100% Level) Plan Package to CDOT 345 Urban Design - CDOT Review 345 Urban Design - Comment Resolution Meeting (Mandatory) 345 Urban Design - CDOT Comment Incorporation / Disposition / Aesthetics - Release for Construction (RFC) 345 Urban Design - Release for Construction (RFC) 345 Urban Design - Design/Drawings Revisions 345 Urban Design - Update Special Provisions 345 Urban Design - RFC Documents 345 Urban Design - RFC Documents 345 Urban Design - Finalize RFC Package 345 Urban Design - Release for Construction (RFC) Submittal to CJV 345 Urban Design - CJV Document Processing 345 Urban Design - Release for Construction (RFC) Submittal to CDOT 345 Urban Design - Release for Construction (RFC) Submittal to CDOT	0 5 0 15 1 5 125 125 10 5 3 5 5 0	0 5 0 15 1 5 125 10 5 3 5 5 0	19-Apr-18 26-Apr-18 17-May-18 18-May-18 16-May-18 16-May-18 23-May-18 31-May-18 05-Jun-18	18-Apr-18 25-Apr-18 25-Apr-18 16-May-18 17-May-18 24-May-18 09-Nov-18 09-Nov-18 30-May-18 30-May-18 04-Jun-18 11-Jun-18 18-Jun-18	216 216 216 216 216 216 216 216 216 216	Area 345 Urban Design - Submit Final (100% Level) Plan Package to CJV ☐ Area 345 Urban Design - CJV Document Processing Area 345 Urban Design - Submit Final (100% Level) Plan Package to CDOT ☐ Area 345 Urban Design - CDOT Review ☐ Area 345 Urban Design - Comment Resolution Meeting (Mandatory) ☐ Area 345 Urban Design - CDOT Comment Incorporation / Disposition ☐ Area 345 Urban Design - Design / Design / Construction (RFC) ☐ Area 345 Urban Design - Design / Drawings Revisions ☐ Area 345 Urban Design - Update Special Provisions ☐ Area 345 Urban Design - RFC Documents ☐ Area 345 Urban Design - RFC Documents
345 Urban Design - CJV Document Processing 345 Urban Design - Submit Final (100% Level) Plan Package to CDOT 345 Urban Design - CDOT Review 345 Urban Design - Comment Resolution Meeting (Mandatory) 345 Urban Design - CDOT Comment Incorporation / Disposition / Aesthetics - Release for Construction (RFC) 345 Urban Design - Release for Construction (RFC) 345 Urban Design - Design/Drawings Revisions 345 Urban Design - Update Special Provisions 345 Urban Design - RFC Documents 345 Urban Design - RFC Documents 345 Urban Design - Finalize RFC Package 345 Urban Design - Release for Construction (RFC) Submittal to CJV 345 Urban Design - CJV Document Processing 345 Urban Design - Release for Construction (RFC) Submittal to CDOT 345 Urban Design - Release for Construction (RFC) Submittal to CDOT	5 0 15 1 5 125 125 10 5 3 5 5 0	5 0 15 1 5 125 125 10 5 3 5 5 0	26-Apr-18 17-May-18 18-May-18 16-May-18 16-May-18 16-May-18 23-May-18 31-May-18 05-Jun-18	25-Apr-18 25-Apr-18 16-May-18 17-May-18 24-May-18 09-Nov-18 09-Nov-18 30-May-18 30-May-18 04-Jun-18 11-Jun-18 18-Jun-18	216 216 216 216 216 216 216 216 216 216	I Area 345 Urban Design - CJV Document Processing: Area 345 Urban Design - Submit Final (100% Level) Plan Package to CDOT Area 345 Urban Design - CDOT Review I Area 345 Urban Design - Comment Resolution Meeting (Mandatory) II: Area 345 Urban Design - CDOT Comment Incorporation / Disposition Area 345 Urban Design - Design - Release for Construction (RFC) II: Area 345 Urban Design - Design/Drawings Revisions II: Area 345 Urban Design - Update Special Provisions II: Area 345 Urban Design - RFC Documents II: Area 345 Urban Design - RFC Documents
345 Urban Design - Submit Final (100% Level) Plan Package to CDOT 345 Urban Design - CDOT Review 345 Urban Design - Comment Resolution Meeting (Mandatory) 345 Urban Design - CDOT Comment Incorporation / Disposition / Aesthetics - Release for Construction (RFC) 345 Urban Design - Release for Construction (RFC) 345 Urban Design - Design/Drawings Revisions 345 Urban Design - Update Special Provisions 345 Urban Design - RFC Documents 345 Urban Design - QC / CJV / Interdiscipline 345 Urban Design - Finalize RFC Package 345 Urban Design - Release for Construction (RFC) Submittal to CJV 345 Urban Design - CJV Document Processing 345 Urban Design - Release for Construction (RFC) Submittal to CDOT 345 Urban Design - Release for Construction (RFC) Submittal to CDOT	0 15 1 5 125 125 10 5 3 5 5 0	0 15 1 5 125 125 10 5 3 5 5 0	26-Apr-18 17-May-18 18-May-18 16-May-18 16-May-18 16-May-18 23-May-18 31-May-18 05-Jun-18	25-Apr-18 16-May-18 17-May-18 24-May-18 09-Nov-18 09-Nov-18 30-May-18 30-May-18 04-Jun-18 11-Jun-18 18-Jun-18	216 216 216 216 216 140 140 216 216 216 216 216 216	Area 345 Urban Design - Submit Final (100% Level) Plan Package to CDOT Area 345 Urban Design - CDOT Review Area 345 Urban Design - Comment Resolution Meeting (Mandatory) Area 345 Urban Design - CDOT Comment Incorporation / Disposition Area 345 Urban Design - Release for Construction (RFC) Area 345 Urban Design - Design/Drawings Revisions Area 345 Urban Design - Update Special Provisions Area 345 Urban Design - RFC Documents Area 345 Urban Design - RFC Documents Area 345 Urban Design - QC / GJV / Interdiscipline
345 Urban Design - Submit Final (100% Level) Plan Package to CDOT 345 Urban Design - CDOT Review 345 Urban Design - Comment Resolution Meeting (Mandatory) 345 Urban Design - CDOT Comment Incorporation / Disposition / Aesthetics - Release for Construction (RFC) 345 Urban Design - Release for Construction (RFC) 345 Urban Design - Design/Drawings Revisions 345 Urban Design - Update Special Provisions 345 Urban Design - RFC Documents 345 Urban Design - QC / CJV / Interdiscipline 345 Urban Design - Finalize RFC Package 345 Urban Design - Release for Construction (RFC) Submittal to CJV 345 Urban Design - CJV Document Processing 345 Urban Design - Release for Construction (RFC) Submittal to CDOT 345 Urban Design - Release for Construction (RFC) Submittal to CDOT	0 15 1 5 125 125 10 5 3 5 5 0	0 15 1 5 125 125 10 5 3 5 5 0	26-Apr-18 17-May-18 18-May-18 16-May-18 16-May-18 16-May-18 23-May-18 31-May-18 05-Jun-18	25-Apr-18 16-May-18 17-May-18 24-May-18 09-Nov-18 09-Nov-18 30-May-18 30-May-18 04-Jun-18 11-Jun-18 18-Jun-18	216 216 216 216 216 140 140 216 216 216 216 216 216	Area 345 Urban Design - Submit Final (100% Level) Plan Package to CDOT Area 345 Urban Design - CDOT Review Area 345 Urban Design - Comment Resolution Meeting (Mandatory) Area 345 Urban Design - CDOT Comment Incorporation / Disposition Area 345 Urban Design - Release for Construction (RFC) Area 345 Urban Design - Design/Drawings Revisions Area 345 Urban Design - Update Special Provisions Area 345 Urban Design - RFC Documents Area 345 Urban Design - RFC Documents Area 345 Urban Design - QC / GJV / Interdiscipline
345 Urban Design - CDOT Review 345 Urban Design - Comment Resolution Meeting (Mandatory) 345 Urban Design - CDOT Comment Incorporation / Disposition / Aesthetics - Release for Construction (RFC) 345 Urban Design - Release for Construction (RFC) 345 Urban Design - Design/Drawings Revisions 345 Urban Design - Update Special Provisions 345 Urban Design - RFC Documents 345 Urban Design - RFC Documents 345 Urban Design - Finalize RFC Package 345 Urban Design - Finalize RFC Package 345 Urban Design - Release for Construction (RFC) Submittal to CJV 345 Urban Design - CJV Document Processing 345 Urban Design - Release for Construction (RFC) Submittal to CDOT 345 Urban Design - CDOT Review 345 Urban Design - CDOT Review 345 Urban Design - Comment Resolution Meeting	15 1 5 125 125 10 5 3 5 5 0	15 1 5 125 125 10 5 3 5 5 0	17-May-18 18-May-18 16-May-18 16-May-18 16-May-18 23-May-18 31-May-18 05-Jun-18	16-May-18 17-May-18 24-May-18 09-Nov-18 09-Nov-18 30-May-18 30-May-18 04-Jun-18 11-Jun-18 18-Jun-18	216 216 216 216 140 140 216 216 216 216 216 216	Area 345; Urban; Design -: CDQT; Review I. Area 345; Urban; Design -: Comment; Resolution Meeting (Mandatory) II. Area 345; Urban; Design -: CDQT; Comment (ncorporation / Disposition Area 345; Urban; Design -: Release for Construction (RFC) II. Area 345; Urban; Design -: Design/Drawings Revisions II. Area 345; Urban; Design -: Update: Special Provisions II. Area 345; Urban; Design -: RFC; Documents II. Area 345; Urban; Design -: RFC; Documents II. Area 345; Urban; Design -: QC / GJV / Interdiscipline
345 Urban Design - Comment Resolution Meeting (Mandatory) 345 Urban Design - CDOT Comment Incorporation / Disposition / Aesthetics - Release for Construction (RFC) 345 Urban Design - Release for Construction (RFC) 345 Urban Design - Design/Drawings Revisions 345 Urban Design - Update Special Provisions 345 Urban Design - RFC Documents 345 Urban Design - QC / CJV / Interdiscipline 345 Urban Design - Finalize RFC Package 345 Urban Design - Release for Construction (RFC) Submittal to CJV 345 Urban Design - CJV Document Processing 345 Urban Design - Release for Construction (RFC) Submittal to CDOT 345 Urban Design - CDOT Review 345 Urban Design - CDOT Review 345 Urban Design - Comment Resolution Meeting	1 5 125 125 10 5 3 5 5 0	1 5 125 10 5 3 5 5 0 5 5	17-May-18 18-May-18 16-May-18 16-May-18 16-May-18 23-May-18 31-May-18 05-Jun-18	17-May-18 24-May-18 09-Nov-18 09-Nov-18 30-May-18 30-May-18 04-Jun-18 11-Jun-18 18-Jun-18	216 216 140 140 216 216 216 216 216 216	I. Area 345 Urban Design - Comment Resolution Meeting (Mandatory) II. Area 345 Urban Design - CDOT Comment (ncorporation / Disposition Area 345 Urban Design - Release for Construction (RFC) II. Area 345 Urban Design - Design/Drawings Revisions II. Area 345 Urban Design - Update Special Provisions II. Area 345 Urban Design - RFC Documents II. Area 345 Urban Design - QC / GJV / Interdiscipline
345 Urban Design - Comment Resolution Meeting (Mandatory) 345 Urban Design - CDOT Comment Incorporation / Disposition / Aesthetics - Release for Construction (RFC) 345 Urban Design - Release for Construction (RFC) 345 Urban Design - Design/Drawings Revisions 345 Urban Design - Update Special Provisions 345 Urban Design - RFC Documents 345 Urban Design - QC / CJV / Interdiscipline 345 Urban Design - Finalize RFC Package 345 Urban Design - Release for Construction (RFC) Submittal to CJV 345 Urban Design - CJV Document Processing 345 Urban Design - Release for Construction (RFC) Submittal to CDOT 345 Urban Design - CDOT Review 345 Urban Design - CDOT Review 345 Urban Design - Comment Resolution Meeting	125 125 10 5 3 5 5 0	125 125 10 5 3 5 5 0	17-May-18 18-May-18 16-May-18 16-May-18 16-May-18 23-May-18 31-May-18 05-Jun-18	17-May-18 24-May-18 09-Nov-18 09-Nov-18 30-May-18 30-May-18 04-Jun-18 11-Jun-18 18-Jun-18	216 140 140 216 216 216 216 216 216	I. Area 345 Urban Design - Comment Resolution Meeting (Mandatory) II. Area 345 Urban Design - CDOT Comment (ncorporation / Disposition Area 345 Urban Design - Release for Construction (RFC) II. Area 345 Urban Design - Design/Drawings Revisions II. Area 345 Urban Design - Update Special Provisions II. Area 345 Urban Design - RFC Documents II. Area 345 Urban Design - QC / GJV / Interdiscipline
345 Urban Design - CDOT Comment Incorporation / Disposition / Aesthetics - Release for Construction (RFC) 345 Urban Design - Release for Construction (RFC) 345 Urban Design - Design/Drawings Revisions 345 Urban Design - Update Special Provisions 345 Urban Design - RFC Documents 345 Urban Design - QC / CJV / Interdiscipline 345 Urban Design - Finalize RFC Package 345 Urban Design - Release for Construction (RFC) Submittal to CJV 345 Urban Design - CJV Document Processing 345 Urban Design - Release for Construction (RFC) Submittal to CDOT 345 Urban Design - CDOT Review 345 Urban Design - CDOT Review 345 Urban Design - Comment Resolution Meeting	125 125 10 5 3 5 5 0	125 125 10 5 3 5 5 0	18-May-18 16-May-18 16-May-18 16-May-18 23-May-18 31-May-18 05-Jun-18	24-May-18 09-Nov-18 09-Nov-18 30-May-18 30-May-18 04-Jun-18 11-Jun-18 18-Jun-18	140 140 216 216 216 216 216 216	II. Area 345 Urban Design - CDOT Comment (ncorporation / Disposition Area 345 Urban Design - Release for Construction (RFC) II. Area 345 Urban Design - Design/Drawings Revisions II. Area 345 Urban Design - Update Special Provisions II. Area 345 Urban Design - RFC Documents II. Area 345 Urban Design - QC / GJV / Interdiscipline
/ Aesthetics - Release for Construction (RFC) 345 Urban Design - Release for Construction (RFC) 345 Urban Design - Design/Drawings Revisions 345 Urban Design - Update Special Provisions 345 Urban Design - RFC Documents 345 Urban Design - QC / CJV / Interdiscipline 345 Urban Design - Finalize RFC Package 345 Urban Design - Release for Construction (RFC) Submittal to CJV 345 Urban Design - CJV Document Processing 345 Urban Design - Release for Construction (RFC) Submittal to CDOT 345 Urban Design - CDOT Review 345 Urban Design - CDOT Review 345 Urban Design - Comment Resolution Meeting	125 125 10 5 3 5 5 0	125 125 10 5 3 5 5 0	16-May-18 16-May-18 16-May-18 23-May-18 31-May-18 05-Jun-18 12-Jun-18	09-Nov-18 09-Nov-18 30-May-18 30-May-18 04-Jun-18 11-Jun-18 18-Jun-18	140 140 216 216 216 216 216 216	Area 345: Urban Design: - Release for Construction (RFC) Area 345 Urban Design - Design/Drawings Revisions Area 345 Urban Design - Update Special Provisions Area 345 Urban Design - RFC Documents Area 345 Urban Design - QC / GJV / Interdiscipline
345 Urban Design - Release for Construction (RFC) 345 Urban Design - Design/Drawings Revisions 345 Urban Design - Update Special Provisions 345 Urban Design - RFC Documents 345 Urban Design - QC / CJV / Interdiscipline 345 Urban Design - Finalize RFC Package 345 Urban Design - Release for Construction (RFC) Submittal to CJV 345 Urban Design - CJV Document Processing 345 Urban Design - Release for Construction (RFC) Submittal to CDOT 345 Urban Design - Release for Construction (RFC) Submittal to CDOT	125 10 5 3 5 5 0	125 10 5 3 5 5 0	16-May-18 16-May-18 23-May-18 31-May-18 05-Jun-18 12-Jun-18	09-Nov-18 30-May-18 30-May-18 04-Jun-18 11-Jun-18 18-Jun-18	140 216 216 216 216 216 216	II. 'Area: 345 Urban Design - Design/Drawings Revisions II. 'Area: 345 Urban Design - Update: Special Provisions II. 'Area: 345 Urban Design - RFC Documents II. 'Area: 345 Urban Design - QC / GJV / Interdiscipline
345 Urban Design - Release for Construction (RFC) 345 Urban Design - Design/Drawings Revisions 345 Urban Design - Update Special Provisions 345 Urban Design - RFC Documents 345 Urban Design - QC / CJV / Interdiscipline 345 Urban Design - Finalize RFC Package 345 Urban Design - Release for Construction (RFC) Submittal to CJV 345 Urban Design - CJV Document Processing 345 Urban Design - Release for Construction (RFC) Submittal to CDOT 345 Urban Design - Release for Construction (RFC) Submittal to CDOT	125 10 5 3 5 5 0	125 10 5 3 5 5 0	16-May-18 16-May-18 23-May-18 31-May-18 05-Jun-18 12-Jun-18	09-Nov-18 30-May-18 30-May-18 04-Jun-18 11-Jun-18 18-Jun-18	140 216 216 216 216 216 216	II. 'Area: 345 Urban Design - Design/Drawings Revisions II. 'Area: 345 Urban Design - Update: Special Provisions II. 'Area: 345 Urban Design - RFC Documents II. 'Area: 345 Urban Design - QC / GJV / Interdiscipline
345 Urban Design - Design/Drawings Revisions 345 Urban Design - Update Special Provisions 345 Urban Design - RFC Documents 345 Urban Design - QC / CJV / Interdiscipline 345 Urban Design - Finalize RFC Package 345 Urban Design - Release for Construction (RFC) Submittal to CJV 345 Urban Design - CJV Document Processing 345 Urban Design - Release for Construction (RFC) Submittal to CDOT 345 Urban Design - Release for Construction (RFC) Submittal to CDOT	10 5 3 5 5 0	10 5 3 5 5 0	16-May-18 23-May-18 31-May-18 05-Jun-18 12-Jun-18	30-May-18 30-May-18 04-Jun-18 11-Jun-18	216 216 216 216 216 216	II. 'Area: 345 Urban Design - Design/Drawings Revisions II. 'Area: 345 Urban Design - Update: Special Provisions II. 'Area: 345 Urban Design - RFC Documents II. 'Area: 345 Urban Design - QC / GJV / Interdiscipline
345 Urban Design - Update Special Provisions 345 Urban Design - RFC Documents 345 Urban Design - QC / CJV / Interdiscipline 345 Urban Design - Finalize RFC Package 345 Urban Design - Release for Construction (RFC) Submittal to CJV 345 Urban Design - CJV Document Processing 345 Urban Design - Release for Construction (RFC) Submittal to CDOT 345 Urban Design - Release for Construction (RFC) Submittal to CDOT 345 Urban Design - CDOT Review 345 Urban Design - Comment Resolution Meeting	5 3 5 5 0	5 3 5 5 0	23-May-18 31-May-18 05-Jun-18 12-Jun-18	30-May-18 04-Jun-18 11-Jun-18 18-Jun-18	216 216 216 216	II. Area 345 Urban Design - Update Special Provisions II. Area 345 Urban Design - RFC Documents II. Area 345 Urban Design - QC / GJV / Interdiscipline
345 Urban Design - RFC Documents 345 Urban Design - QC / CJV / Interdiscipline 345 Urban Design - Finalize RFC Package 345 Urban Design - Release for Construction (RFC) Submittal to CJV 345 Urban Design - CJV Document Processing 345 Urban Design - Release for Construction (RFC) Submittal to CDOT 345 Urban Design - Release for Construction (RFC) Submittal to CDOT 345 Urban Design - CDOT Review 345 Urban Design - Comment Resolution Meeting	5 5 0 5 0	3 5 5 0	31-May-18 05-Jun-18 12-Jun-18	04-Jun-18 11-Jun-18 18-Jun-18	216 216 216	Area 345 Urban Design - RFC Documents Area 345 Urban Design - QC / GJV / Interdiscipline
345 Urban Design - QC / CJV / Interdiscipline 345 Urban Design - Finalize RFC Package 345 Urban Design - Release for Construction (RFC) Submittal to CJV 345 Urban Design - CJV Document Processing 345 Urban Design - Release for Construction (RFC) Submittal to CDOT 345 Urban Design - CDOT Review 345 Urban Design - Comment Resolution Meeting	5 5 0 5 0	5 5 0	05-Jun-18 12-Jun-18	11-Jun-18 18-Jun-18	216 216	II. Area 345;Urban;Design - QC / CJV / Interdiscipline
345 Urban Design - Finalize RFC Package 345 Urban Design - Release for Construction (RFC) Submittal to CJV 345 Urban Design - CJV Document Processing 345 Urban Design - Release for Construction (RFC) Submittal to CDOT 345 Urban Design - CDOT Review 345 Urban Design - Comment Resolution Meeting	5 0 5 0	5 0	12-Jun-18	18-Jun-18	216	
345 Urban Design - Release for Construction (RFC) Submittal to CJV 345 Urban Design - CJV Document Processing 345 Urban Design - Release for Construction (RFC) Submittal to CDOT 345 Urban Design - CDOT Review 345 Urban Design - Comment Resolution Meeting	5 0	0 5				
345 Urban Design - CJV Document Processing 345 Urban Design - Release for Construction (RFC) Submittal to CDOT 345 Urban Design - CDOT Review 345 Urban Design - Comment Resolution Meeting	5 0	5	05.0 : 15	04-001-10	17011	
345 Urban Design - Release for Construction (RFC) Submittal to CDOT 345 Urban Design - CDOT Review 345 Urban Design - Comment Resolution Meeting	0	-	05.0 . 40			The and and the action of the
345 Urban Design - CDOT Review 345 Urban Design - Comment Resolution Meeting		0	05-Oct-18	11-Oct-18	140	1 Area 345: Urban Design: - CJV Document: Processing
345 Urban Design - Comment Resolution Meeting	15	U		11-Oct-18	140	◆ Area 345 Urban Design - Release for Construction (RFC) Submittal to CDOT
345 Urban Design - Comment Resolution Meeting						· · · · · · · · · · · · · · · · · · ·
	10	15	12-Oct-18	01-Nov-18	140	□ Area 345 Urban Design - CDOT Review
345 Urban Design - Acceptance	1	1	02-Nov-18	02-Nov-18	140	I Area 345 Urban Design - Comment Resolution Meeting
	0	0	05.11 40	02-Nov-18	140	♦ Area 345 Urban Design - Acceptance
345 Urban Design - Final RFC Package	5	5	05-Nov-18	09-Nov-18	140	1 Area 345; Urban Design: - Final: RFC, Package
345 Urban Design - RFC Documents to Field	0	0	00.0	09-Nov-18	140	. ♦ Area 345;Urban Design: - 'RFC; Documents to Field
Floatronic Toll Collection (FTC)	496	496 176	29-Aug-17	12-Aug-19	773	
Dectionic foil Collection (ETC)			<u> </u>			
I (100% Level) Plan Package						
	-	-	-			ITS;and ETC, Civil Design Plans and Details:- 100% Design:
nd ETC, Civil Design Plans and Details - Interdiscipline Coordination	25	25	24-Apr-18	29-May-18	179	☐ ITS and ETC, Civil Design Plans and Details - Interdiscipline Coordination
			· ·	-		Prepare ITS and ETC, Civil Design Plans and Details
nd ETC, Civil Design Plans and Details - 100% Plan Package	5	5	22-May-18	29-May-18	169	『 ITS and ETC, Civil Design Plans and Details - 100% Plan Package
nd ETC, Civil Design Plans and Details - QC / CJV / Interdiscipline	5	5	30-May-18	05-Jun-18	169	I ITS and ETC, Civil Design Plans and Details - QC / CJV / Interdiscipline
			_			
nd ETC, Civil Design Plans and Details - Final 100% Design Package	5	5	06-Jun-18	12-Jun-18	169	1 ITS and ETC, Civîl Design Plans and Details - Final 100% Design Package
nit Final ITS and ETC, Civil Design Plans and Details - (100% Level) Plan	0	0		12-Jun-18	169	♦ Submit Final ITS and ETC, Civil Design Plans and Details - (100% Level) Plan Package to CDV
age to CJV						
nd ETC, Civil Design Plans and Details - CJV Document Processing	5	5	13-Jun-18	19-Jun-18	205	II ITS and ETC, Civil Design Plans and Details - CJV Document Processing
nd ETC, Civil Design Plans and Details - Submit Final (100% Level) Plan	0	0		19-Jun-18	205	♦ ITS and ETC, Civil Design Plans and Details - Submit Final (100% Level) Plan Package to QDOT
age to CDOT						
nd ETC, Civil Design Plans and Details - CDOT Review - 100%	15	15	20-Jun-18	11-Jul-18	205	☐ ITS and ETC, Civil Design Plans and Details - CDOT Review - 100%
nd ETC, Civil Design Plans and Details - Comment Resolution Meeting	1	1	12-Jul-18	12-Jul-18	205	IL ITS and ETC, Civil Design Plans and Details - Comment Resolution Meeting (Mandatory)
datory)						
nd ETC, Civil Design Plans and Details - CDOT Comment Incorporation /	5	5	13-Jul-18	19-Jul-18	205	II ITS and ETC, Civil Design Plans and Details - CDOT Comment Incorporation / Disposition
	52	52	11lul-18	21-Sen-18	205	
nd ETC, Civil Design Plans and Details - Release for Construction (RFC)	52		11-Jul-18			ITS; and ET¢,; Civil Design Plans and Details - Release for Construction (RFC)
, 1 11 1 1 1 1 1 1 1 1 1 1 1 1 1 1 1 1						
nd ETC, Civil Design Plans and Details - Civil Design/Drawings Revisions	10	10	11-Jul-18	24-Jul-18	205	. II. ITS;and ETC,;Qivil Design:Plans and Details;∹Qivil Design/Drawings Revisions
nd ETC, Civil Design Plans and Details - Update Special Provisions	5	5	18-Jul-18	24-Jul-18	205	I ITS and ETC, Civil Design Plans and Details - Update Special Provisions
nd ETC, Civil Design Plans and Details - RFC Documents	3	3	25-Jul-18	27-Jul-18	205	(ITS and ETC, Givil Design Plans and Details - RFC Documents
	are ITS and ETC, Civil Design Plans and Details and ETC, Civil Design Plans and Details - 100% Plan Package and ETC, Civil Design Plans and Details - QC / CJV / Interdiscipline and ETC, Civil Design Plans and Details - Final 100% Design Package are the trial ITS and ETC, Civil Design Plans and Details - (100% Level) Plan are to CJV and ETC, Civil Design Plans and Details - CJV Document Processing and ETC, Civil Design Plans and Details - Submit Final (100% Level) Plan are to CDOT and ETC, Civil Design Plans and Details - CDOT Review - 100% and ETC, Civil Design Plans and Details - Comment Resolution Meeting datory) and ETC, Civil Design Plans and Details - CDOT Comment Incorporation / sition are for Construction (RFC) and ETC, Civil Design Plans and Details - Release for Construction (RFC) and ETC, Civil Design Plans and Details - Civil Design/Drawings Revisions and ETC, Civil Design Plans and Details - Update Special Provisions and ETC, Civil Design Plans and Details - RFC Documents	106 1 (100% Level) Plan Package 61 nd ETC, Civil Design Plans and Details - 100% Design 61 nd ETC, Civil Design Plans and Details - Interdiscipline Coordination 25 Irre ITS and ETC, Civil Design Plans and Details 65 nd ETC, Civil Design Plans and Details - 100% Plan Package 66 nd ETC, Civil Design Plans and Details - 200 Plan Package 67 nd ETC, Civil Design Plans and Details - 200 Plan Package 68 nd ETC, Civil Design Plans and Details - Final 100% Design Package 69 nd ETC, Civil Design Plans and Details - Final 100% Design Package 70 nd ETC, Civil Design Plans and Details - CJV Document Processing 71 nd ETC, Civil Design Plans and Details - Submit Final (100% Level) Plan 100 100 100 100 100 100 100 100 100 10	106 107 108	106	106	106

Actual Level of Effort Critical Remaining Work Actual Work Milestone

Page 235 of 399 TASK filter: All Activities



Activity ID			Activity Name	Orgl Dur	Rem Dur	Start	Finish	Total		
ionvity 15			nouvity realite	Orgibai	rioni Dai	Otart	TITIOT	Float		2018 2019 2020 2021 2022 2023 2024
		■ I3.20.30.1310	ITS and ETC, Civil Design Plans and Details - QC / CJV / Interdiscipline	5	5	30-Jul-18	03-Aug-18	205		S J J J J A J A J J A J A J J A J A J J A J A J J A J
			· · · · · · · · · · · · · · · · · · ·							
		I3.20.30.1220	ITS and ETC, Civil Design Plans and Details - Finalize RFC Package	5	5	06-Aug-18	10-Aug-18	205		I ITS and ETC, Civil Design Plans and Details - Finalize RFC Package
		I 3.20.30.1230	ITS and ETC, Civil Design Plans and Details - Release for Construction (RFC)	0	0		10-Aug-18	205		♦: ITS and ETC, Civil Design Plans and Details - Release for Construction (RFC) Submittal lo CJV
			Submittal to CJV							
		I3.20.30.1300	ITS and ETC, Civil Design Plans and Details - CJV Document Processing	5	5	13-Aug-18	17-Aug-18	205		It ITS and ETC, Civil Design Plans and Details - CUV Document Processing
		I 3.20.30.1320	ITS and ETC, Civil Design Plans and Details - Release for Construction (RFC) Submittal to CDOT	0	0		17-Aug-18	205	1-1-1-1-1	♦ ITS:and ETC, Civil Design Plans and Details:- Release for Construction (RFC) Submittal to CDOT
		I3.20.30.1240	ITS and ETC, Civil Design Plans and Details - CDOT Review - RFC	15	15	20-Aug-18	10-Sep-18	205		다동 and ÉTC, Civil Design Plans and Details - CDOT Review - 유투ር
		I 3.20.30.1250	ITS and ETC, Civil Design Plans and Details - Comment Resolution Meeting	1	1	11-Sep-18	11-Sep-18	205		II ITS and ETC, Civil Design Plans and Details - Comment Resolution Meeting
		I3.20.30.1260	ITS and ETC, Civil Design Plans and Details - Acceptance	0	0		11-Sep-18	208		♦ ITS and ÉTC, Civil Design Plans and Details - Acceptance
		I 3.20.30.1330	ITS and ETC, Civil Design Plans and Details - CDOT Comment Incorporation / Disposition	5	5	12-Sep-18	18-Sep-18	205		II: ITS and ETC, Civil Design Plans and Details - CDOT Comment Incorporation / Disposition:
		I 3.20.30.1270	ITS and ETC, Civil Design Plans and Details - Final RFC Package	5	5	17-Sep-18	21-Sep-18	205		II: ITS: and ETC,: Civil Design: Plans and: Details -: Final: RFC: Package
		I 3.20.30.1280	ITS and ETC, Civil Design Plans and Details - RFC Documents to Field	0	0		21-Sep-18	205		. ♦ ITS; and ETC, Civil Design; Plans and Details - :RFC; Documents to Field
		13.20.30.1200	113 and £10, Civil Design Flans and Details - Til C Documents to Fleid				21-3ep-10	203		Thotalio ETC, Givil Designalia is a librateals - i a conduction to the d
			tem Design Plans and Details	141	141	13-Jun-18	03-Jan-19	169		
			System Design - Final (100% Level) Plan Package	96	96	13-Jun-18	26-Oct-18	169		
		I 3.21.92.1220	ITS System Design Plans / Details, 100% Design	96	96	13-Jun-18	26-Oct-18	169		ITS System Design Plans / Details, 100% Design
		■ I3.21.92.1350	ITS Network and Splicing Plans, 100%	45	45	13-Jun-18	15-Aug-18	169		ITS Network and Splicing Plans, 100%
		I 3.21.92.1360	Cross Sections for ITS and ETC Structures, 100%	45	45	13-Jun-18	15-Aug-18	169		Cross Sections for ITS and ETC Structures, 100%
		I3.21.92.1370	ITS pole / tower x-sections for CCTV, MVRD, TTL, DSRC poles; RW IS; Env Friction Sys, 100%	45	45	13-Jun-18	15-Aug-18	169		: ITS pole / tower:x-sections for CCTV,:MVRD; TTL; DSRC poles; RW IS; Env:Friction Sys 100%:
		I 3.21.92.1380	Ramp metering equipment and ground mounted cabinet cross sections, 100%	45	45	13-Jun-18	15-Aug-18	169		Ramp metering equipment and ground mounted cabinet cross sections, 100%:
		I 3.21.92.1390	Profile Plans for LUS, SMVMS, DMS and VTMS structures, 100%	45	45	13-Jun-18	15-Aug-18	169		Profile Plans for LUS, SMVMS; DMS and VTMS structures; 100%
		I3.21.92.1400	CCTV and DSRC Coverage Plans, 100%	45	45	13-Jun-18	15-Aug-18	169		CCTV and DSRC Coverage Plans, 100%
		I 3.21.92.1410	Device Orientation Details, 100%	45	45	13-Jun-18	15-Aug-18	169		Device Orientation Details, 100%
		I 3.21.92.1420	Supporting Reports and design calculations, 100%	45	45	13-Jun-18	15-Aug-18	169		Supporting Reports and design calculations, 100%
		■ I3.21.92.1430	Testing Plan for the Network Design, 100%	45	45	13-Jun-18	15-Aug-18	169		Testing Plan for the Network Design, 100%
		i3.21.92.1340	ITS System Design Plans / Details - Interdiscipline Coordination	60	60	27-Jun-18	20-Sep-18	169		TS System Design Plans / Details - Interdiscipline Coprdination
		I 3.21.92.1230	ITS System Design Plans / Details - 100% Plan Package	5	5	16-Aug-18	22-Aug-18	169		I; ITS;System Design Plans / Details -: 100% Plan Package:
		■ I3.21.92.1260	ITS System Design Plans / Details - QC / CJV / Interdiscipline	5	5	23-Aug-18	29-Aug-18	169		I ITS System Design Plans / Details - QC / CJV/ Interdiscipline
		■ I3.21.92.1270	ITS System Design Plans / Details - Final Design	15	15	30-Aug-18	-	169		☐ ITS:System Design Plans / Details - Final Design
		■ I3.21.92.1280	Submit 100% ITS System Design Plans / Details, to CJV	0	0	- corrugate	20-Sep-18	169		Submit 100% ITS System Design Plans / Details, to CJV
		i3.21.92.1310	ITS System Design Plans / Details - CJV Document Processing	5	5	21-Sep-18	27-Sep-18	169		lf ∃TS System Design; Plans / Details - CJV Document Processing
		I3.21.92.1320	Submit 100% ITS System Design Plans / Details, to CDOT	0	0		27-Sep-18	169		♦ Submit 100% ITS System Design Plans / Details, to CDOT
		I 3.21.92.1290	CDOT Review - 100% ITS System Design Plans / Details	15	15	28-Sep-18	18-Oct-18	169		☐ CDOT Review - 100% ITS System Design; Plans / Details
		i3.21.92.1300	100% ITS System Design Plans / Details - Comment Resolution Meeting (Mandatory)	1	1	19-Oct-18	19-Oct-18	169		100% ITS System Design Plans / Details - Comment Resolution Meeting (Mandatory)
		I 3.21.92.1330	ITS System Design Plans / Details - CDOT Comment Incorporation / Disposition	5	5	22-Oct-18	26-Oct-18	169		l: ITS System Design Plans / Details - CDOT Comment Incorporation / Disposition
		Tunnel / Cover ITS / ETC S	System Design - Release for Construction (RFC)	52	52	18-Oct-18	03-Jan-19	169		
		i3.21.93.1370	ITS System Design Plans / Details - Release for Construction (RFC)	52	52	18-Oct-18	03-Jan-19	169		ITS System Design Plans / Details - Release for Construction (RFC)
		■ I3.21.93.1250	ITS Network and Splicing Plans, RFC	10	10	18-Oct-18	31-Oct-18	169		I ITS Network and Spliding Plans, RFC
		I3.21.93.1420	Cross Sections for ITS and ETC Structures, RFC	10	10	18-Oct-18	31-Oct-18	169		Cross Sections for ITS and ETC Structures, RFC
		i3.21.93.1430	ITS pole / tower x-sections for CCTV, MVRD, TTL, DSRC poles; RW IS; Env Friction Sys, RFC	10	10	18-Oct-18	31-Oct-18	169		ITS pole / tower x-sections for CCTV, MVRD, TTL, DSRC poles; RW IS; Env Friction Sys, RFC:
		I 3.21.93.1440	Ramp metering equipment and ground mounted cabinet cross sections, RFC	10	10	18-Oct-18	31-Oct-18	169		Flamp metering equipment and ground mounted cabinet cross sections, RFC
		I 3.21.93.1450	Profile Plans for LUS, SMVMS, DMS and VTMS structures, RFC	10	10	18-Oct-18	31-Oct-18	169		II Profile: Plans for LUS, SMVMS, DMS and VTMS structures, RFC
		I 3.21.93.1460	CCTV and DSRC Coverage Plans, RFC	10	10	18-Oct-18	31-Oct-18	169	1	☐ CCTV and DSRC Coverage Plans, RFC
		■ I3.21.93.1470	Device Orientation Details, RFC	10	10	18-Oct-18	31-Oct-18	169	11	Device Orientation Details, RFC
		i3.21.93.1480	Supporting Reports and design calculations, RFC	10	10	18-Oct-18	31-Oct-18	169		Supporting Reports and design calculations, RFC
	D		D W.I						1	
		· ·	Remaining Work	CFN	TR	AL 70				© Central 70
	Actual Lev	evel of Effort	Critical Remaining Work							
	Actual Wo	ork • •	Milestone		ge 236 d					Front Range
Ī				TASK f	niter: All	Activities			1	Mobility Group



	Activity Name	Orgl Dur	Rem Dur	Start	Finish	Total Float 2	2017 2018 2019 2020 2021 2022 2023
■ I3.21.93.1490	Testing Plan for the Network Design, RFC	10	10	18-Oct-18	31-Oct-18	169	☐ Testing Plan for the Network Design; RFC
■ I3.21.93.1260	ITS System Design Plans / Details - Update Special Provisions	5	5	25-Oct-18	31-Oct-18	169	I ∶ITS System;Design Plans / Details ÷ Update;Special Provisions
= 10.04.00.4070	ITO O altara Davina Plana (Dalaila, DEO Davarrata			04 N - 40	05 N	100	
I3.21.93.1270	ITS System Design Plans / Details - RFC Documents	3	3	01-Nov-18	05-Nov-18	169	I ITS System Design Plans / Details - RFC Documents
<u> </u>	ITS System Design Plans / Details - QC / CJV / Interdiscipline	5	5	06-Nov-18	12-Nov-18	169	1 ITS System Design Plans / Details - QC / CUV / Interdiscipline
<u> </u>	ITS System Design Plans / Details - Finalize RFC Package	5	5	13-Nov-18	19-Nov-18	169	III ITS System Design Plans / Details - Finalize RFC Package
■ I3.21.93.1310	ITS System Design Plans / Details - Release for Construction (RFC) Submittal to CJV	0	0		19-Nov-18	169	→ ITS System Design Plans / Details - Release for Construction (RFC) Submittal to C.V
	ITS System Design Plans / Details - CJV Document Processing	5	5	00 Nov. 10	00 Nov. 10	169	
■ I3.21.93.1380	115 System Design Plans / Details - GJV Document Processing	5	5	20-Nov-18	28-Nov-18	169	II ITS \$ystem Design Plans / Details - CJV Document Processing
■ I3.21.93.1400	ITS System Design Plans / Details - Release for Construction (RFC) Submittal to	0	0		28-Nov-18	169	◆ ITS System Design Plans / Details - Release for Construction (RFC) Submittal to CDOT
13.21.93.1400	CDOT	0	0		20-1100-10	109	Trig dystem pesigni nansy berans i nargase ibi yonshubilot (m. o) submita ib (DDC).
■ I3.21.93.1320	ITS System Design Plans / Details - CDOT Review - RFC	15	15	29-Nov-18	19-Dec-18	169	□ (TS/System Design Plans / Details -: CDOT Review - RFC
I3.21.93.1330	ITS System Design Plans / Details - Comment Resolution Meeting	1	1	20-Dec-18	20-Dec-18	169	It IT'S System Design Plans / Details - Comment Resolution Meeting
10.2110011000	The System Boogh France / Bottaile Comment Hooding		,	20 200 .0	20 200 .0		
■ I3.21.93.1340	ITS System Design Plans / Details - Acceptance	0	0		20-Dec-18	172	♦ ITS;System Design Plans / Details - Acceptance
I3.21.93.1410	ITS System Design Plans / Details - CDOT Comment Incorporation / Disposition	5	5	21-Dec-18	28-Dec-18	169	I :ITS System Design Plans / Details - CDOT Comment Incorporation / Disposition
I3.21.93.1350	ITS System Design Plans / Details - Final RFC Package	5	5	27-Dec-18	03-Jan-19	169	II :IT\$ \$ystem:Design Plans / Details - Final RFC Package:
I 3.21.93.1360	ITS System Design Plans / Details - RFC Documents to Field	0	0		03-Jan-19	169	♦ ITS System Design Plans / Details - RFC Documents to Field
Tunnel / Cover Area Geotechnic	ical Investigation	377	377	29-Aug-17	22-Feb-19	892	
S1.11.B - Clayton Street over	r 170	155	155	29-Aug-17	09-Apr-18	143	, 1 - 1 - 1 - 1 - 1 - 1 - 1 - 1 - 1 - 1
■ GEOA1-BR01-3380	S1.11.B - Geotech Fieldwork / Lab Analysis	45	45	29-Aug-17	31-Oct-17	0	S1:11.B; Geotech Fieldwork / Lab; Analysis
■ GEOA1-BR01-3130	S1.11.B - Encroachment Permit	10	10	29-Aug-17	12-Sep-17	0	□ \$1.11:B-:Encroachment Permit
■ GEOA1-BR01-3140	S1.11.B - Utility Clearance	10	10	29-Aug-17	12-Sep-17	0	□ S1.11.B - Utilitý Clearánce
■ GEOA1-BR01-3150	S1.11.B - Field Exploration	5	5	13-Sep-17	19-Sep-17	0	I S1.11.B - Field Exploration
■ GEOA1-BR01-3160	S1.11.B - Lab Testing	20	20	20-Sep-17	17-Oct-17	0	□ S1.11.B - Lab Testing
■ GEOA1-BR01-3360	S1.11.B - Data Analysis	20	20	04-Oct-17	31-Oct-17	0	☐ S1:11.B; Data Analysis
■ GEOA1-BR01-3370	S1.11.B - Prepare Geotechnical Tech Memo	5	5	11-Oct-17	17-Oct-17	0	II: S1.11:B -: Prepare Geotechnical/Tech/Memo:
■ GEOA1-BR01-3390	S1.11.B - Foundation Report	115	115	25-Oct-17	09-Apr-18	143	S1:11.B- Foundation Report
■ GEOA1-BR01-3170	S1.11.B - Prepare Preliminary Draft Foundation Report	15	15	25-Oct-17	14-Nov-17	182	□ S1.11.B - Prepare Preliminary Draft Foundation Report
■ GEOA1-BR01-3200	S1.11.B - QC / CJV / Interdiscipline	5	5	15-Nov-17	21-Nov-17	182	II. St. tt. B - QC / CJV / Interdiscipline
■ GEOA1-BR01-3210	S1.11.B - Finalize Draft Foundation Report	5	5	22-Nov-17	30-Nov-17	182	S1:11.B - Finalize Draft Foundation Report
■ GEOA1-BR01-3220	S1.11.B - Submit Draft Foundation Report to CJV	0	0		30-Nov-17	182	♦ S1:11.B - Submit Draft Foundation Report to CJV
■ GEOA1-BR01-3250	S1.11.B - CJV Document Processing	5	5	01-Dec-17	07-Dec-17	182	S1.11.B - CJV Document Processing
GEOA1-BR01-3260	S1.11.B - Submit Draft Foundation Report to CDOT	0	0	01 200 17	02-Feb-18	143	◆ S1.11.Bi- Submit Draft Foundation Report to CDOT
■ GEOA1-BR01-3230	S1.11.B - CDOT Review - Draft Fdn. Report	15	15	05-Feb-18	23-Feb-18	143	☐ S1.11.B - CDOT Review - Draft Fdn, Report
GEOA1-BR01-3240	S1.11.B - Comment Resolution Meeting (Optional)	1	1	26-Feb-18	26-Feb-18	143	S1.11.B - Comment Resolution Meeting (Optional)
GEOA1-BR01-3270	S1.11.B - Address CDOT Comments	5	5	27-Feb-18	05-Mar-18	143	S1:11.B - Address CDOT Comments
GEOA1-BR01-3310	S1.11.B - Finalize Foundation Report	5	5	06-Mar-18	12-Mar-18	143	I S1.11.BFinalize Foundation Report
■ GEOA1-BR01-3300	S1.11.B - QC / CJV / Interdiscipline	5	5	13-Mar-18	19-Mar-18	143	I S1.11:B - QC / CJV / Interdiscipline
■ GEOA1-BR01-3320	S1.11.B - Submit Final Foundation Report to CJV	0	0	10 10101	19-Mar-18	143	◆ S1.11,B - Submit Final Foundation Report to CJV
■ GEOA1-BR01-3340	S1.11.B - CJV Document Processing	5	5	20-Mar-18	26-Mar-18	143	I; S1.11.B + CJV: Document Processing
■ GEOA1-BR01-3350	S1.11.B - Submit Final Foundation Report to CDOT	0	0	20-Wai-10	26-Mar-18	143	♦ S1.11.B + Submit Final Foundation Report to CDOT
GEOA1-BR01-3330	S1.11.B - CDOT Review / Acceptance	10	10	27-Mar-18	09-Apr-18	143	S1.11.B- CDOT Review / Acceptance
S1.11.C - Columbine Street of	·	192	192	03-Nov-17	09-Apr-18	143	g 3i.i.b- ODOI neview) Autendance
GEOA1-BR01-3650	S1.11.C - Geotech Fieldwork / Lab Analysis	45	45	03-Nov-17	10-Jan-18	160	\$1.11.C - Geotech Fieldwork /Lab Analysis
■ GEOA1-BR01-3400	S1.11.C - Encroachment Permit	10		03-Nov-17	16-Nov-17	160	S1.11:C - Encroachment Permit
GEOA1-BR01-3410	S1.11.C - Utility Clearance	10	10	03-Nov-17	16-Nov-17	160	1 St. 11.C - Utility Clearance
GEOA1-BR01-3420	S1.11.C - Field Exploration	5	5	17-Nov-17	27-Nov-17	160	II St.11.C - Othicy Clearance:
GEOA1-BR01-3420	S1.11.C - Lab Testing	20	20	28-Nov-17	27-Nov-17 26-Dec-17	160	· · · · · · · · · · · · · · · · · · ·
	S1.11.C - Data Analysis	20		12-Dec-17	10-Jan-18	160	□ S1.11.C - Lab Testing □ S1.11.C - Data Analysis
GEOA1-BR01-3630	S1.11.C - Data Analysis S1.11.C - Prepare Geotechnical Tech Memo		20 5	19-Dec-17	26-Dec-17	160	☐ St. tto - Data Analysis ☐ St.1t.C - Prepare Geotechnical Tech Memo
GEOA1-BR01-3640	·	152			-	143	S1:1t.C: Prepare Geolectrinical item internal
GEOA1-BR01-3660	S1.11.C - Foundation Report		152	04-Jan-18	07-Aug-18		
GEOA1-BR01-3440	S1.11.C - Prepare Preliminary Draft Foundation Report	15	15	04-Jan-18	24-Jan-18	219	S1.11.C - Preparé Preliminary Draft Foundation Report
GEOA1-BR01-3470	S1.11.C - QC / CJV / Interdiscipline	5	5	25-Jan-18	31-Jan-18	219	S1,11.C - QC/CJV / Interdiscipline
GEOA1-BR01-3480	S1.11.C - Finalize Draft Foundation Report	5	5	01-Feb-18	07-Feb-18	219	I S1.11.C - Finalize Draft Foundation Report
GEOA1-BR01-3490	S1.11.C - Submit Draft Foundation Report to CJV	0	0	00 5-1-10	07-Feb-18	219	◆ S1.11.CSubmit Draft Foundation Report to CJV
GEOA1-BR01-3520	S1.11.C - CJV Document Processing	5	5	08-Feb-18	14-Feb-18	219	I S1.11.C - CJV Document Processing
GEOA1-BR01-3530	S1.11.C - Submit Draft Foundation Report to CDOT	0	0	04 1 1 1	01-Jun-18	143	◆ S1.11.C Submit Draft Foundation Report to CDOT
GEOA1-BR01-3500	S1.11.C - CDOT Review - Draft Fdn. Report	15	15	04-Jun-18	22-Jun-18	143	□ S1.11.C + CDOT Review - Draff Fdn: Report
GEOA1-BR01-3510	S1.11.C - Comment Resolution Meeting (Optional)	1	1	25-Jun-18	25-Jun-18	143	I. S1.11.C - Comment Resolution Meeting (Optional)
sision Level of Effect	Damainian Warls						
•	Remaining Work	CEN	JTR/	AL 70			© Central 70
al Level of Effort	Critical Remaining Work						
ıl Work ♦ ♦	Milestone		age 237 o				Front Range
		TASK	filter: All	Activities			Mobility Group





GRANE 1410 Abstract 14		Activity Name	Orgl Dur	Rem Dur	Start	Finish	Float 201	
GOAD METION STATE County Process 1	■ GEOA1-BR01-3540	S1.11.C - Address CDOT Comments	5	5	26-Jun-18	02-Jul-18		
GOAN 1870 3970 11 15 10 11 10 10 10 1							143	
OFFICE Affiliation Security Company Co		·	-					
GORDANITION STATE 1.00 Cold Processes		·	-		11 001 10			
BRAN BRAN DR 11.0 COOT Never / Accordance Separation COT Co.	·	-	_	10 kd 10				
Procedure Assessment Continue Assessment		· ·	-		10-Jul-10			
Common Content American Securities Common Content American Ame		·	-					
CF 1,000		·						II S1:11.C:-/CD/CH Review / Acceptance
Control Cont								
GT100x1000 Tree Over Area Learning Genote - GD CAY I rendezed to 5 5 1 1 1 2 2 1 Tree Over Area Learning Genote - GD CAY I rendezed to 5 5 1 1 2 2 1 Tree Over Area Learning Genote - GD CAY I rendezed to 6 1 1 2 2 1 Tree Over Area Learning Genote - GD CAY I rendezed to 6 1 1 2 2 1 Tree Over Area Learning Genote - GD CAY I rendezed to 6 1 1 2 2 1 Tree Over Area Learning Genote - GD CAY I rendezed to 6 1 1 2 2 1 Tree Over Area Learning Genote - GD CAY I rendezed to 6 1 2 2 2 1 Tree Over Area Learning Genote - GD CAY I rendezed to 6 1 2 2 2 2 2 2 2 2 2	GT.10.30.1000		76	76	12-Dec-17	29-Mar-18	269	Tnhel Cover Area - Supplemental Géotechnical Report on Locations Requiring Geotextile
CT1020-1006 Provided Provi	GT.10.30.1010	Prepare Draft Report on Locations Requiring Geotextile - Tnnel Cover Area	15	15	12-Dec-17	03-Jan-18	269	□ Prępare Draft Report on Locations Requiring Geotextile - Trinel Cover Area
Proc Proc	GT.10.30.1040	Trnnel Cover Area Locations Requiring Geotextile - QC / CJV / Interdiscipline	5	5	04-Jan-18	10-Jan-18	269	1 Trinel Cover Area Lo cations Requiring Geotextile - QC/CJV / Interdiscipline
Procedure Pro	☐ GT.10.30.1050		5	5	11-Jan-18	17-Jan-18	269	🗓 Trìnnef Cover Area Locatións Requiring Gebtextile - Finálize Draft Geotextile Réport
□ GT-10.30-1000	GT.10.30.1060		0	0		17-Jan-18	269	🍑 Trinnef Cover Area Locatións Requiring Geotextile - Submit Draft Geotextile Report to CJV:
Report & COOT	GT.10.30.1070	Trnnel Cover Area Locations Requiring Geotextile - CJV Document Processing	5	5	18-Jan-18	24-Jan-18	269	II. Thrhel Cover Area Locations Requiring Geotextile - CJV Document Processing
Preparation Preparation	GT.10.30.1080		0	0		24-Jan-18	269	♦ Trinel Cover Aréa Locations Requiring Geotextile - Submit Draft Geotextile Report to CDOT
Gr. 10.30.1110	GT.10.30.1090		15	15	25-Jan-18	14-Feb-18	269	☐ Trinel Cover Area Locations Requiring Geotextile - CDOT Review - Draff Fon Report
GT.10.30.1120 Treel Cover Area Locations Requiring Genteside Report 5 5 5 23 Feb 18 01 Mar 18 269 1 Treel Cover Area Locations Requiring Genteside Finding	GT.10.30.1100		1	1	15-Feb-18	15-Feb-18	269	I Trinef Cover Area Locations Requiring Geotextile - Comment Resolution Meeting (Optional)
GT.10.30.1150 Trans Cover Area Locations Requiring Geleteries — CC /C.N / Interdescriptive 5 5 5 02 Mar 18 08 Mar 18 260 1 Trans Cover Area Locations Requiring Geleteries — CLN Coursent Processing 6 1 0 0 0 Mar 18 250 1 Trans Cover Area Locations Requiring Geleteries — CLN Decument Processing 6 1 0 0 Mar 18 1 5 Mar 18 260 1 Trans Cover Area Locations Requiring Geleteries — CLN Decument Processing 6 1 0 0 Mar 18 1 5 Mar 18 260 1 Trans Cover Area Locations Requiring Geleteries — CLN Decument Processing 6 1 1 1 1 1 1 1 1 1 1 1 1 1 1 1 1 1 1	GT.10.30.1110	Trnnel Cover Area Locations Requiring Geotextile - Address CDOT Comments	5	5	16-Feb-18	22-Feb-18	269	Il Trinel Cover Area Locations Requiring Geotextile - Address CDOT Comments
GT.10.30.1160 Trinet Cover Area Locations Requiring Gedesides - Submit Final Geolated - Submit Fi	GT.10.30.1120	Tnnel Cover Area Locations Requiring Geotextile - Finalize Geotextile Report	5	5	23-Feb-18	01-Mar-18	269	I Tnhel Cover Area Locations Requiring Geole xile - Finalize Geotextile Report
GT10.30.1170	GT.10.30.1150	Tnnel Cover Area Locations Requiring Geotextile - QC / CJV / Interdiscipline	5	5	02-Mar-18	08-Mar-18	269	I Trinel Cover Area Locations Requiring Geotextile - QC / CJV/ Interdiscipline
GT.10.30.1190 Timel Cover Ava Locators Requiring Gedexite - Submit Final Goe bable Goe of the Report to CDOT GT.10.30.1190 Timel Cover Ava Locators Requiring Gedexite - Submit Final Goe bable Report to CDOT GT.10.30.1190 Timel Cover Ava Locators Requiring Gedexite - CDOT Review / Acceptance 10 10 16-Mar-18 29-Mar-18 295 ST.11.4 - Cover Tunnel, Structure 121 121 29-Aug 17 29-Fab 18 296 GT.05.10.1000 Genocachment Permit 10 10 29-Aug 17 12-Sep-17 108 15 Geolegy Felowork / Lab Analysis 10 Goe of the Submit Final Goe of the	GT.10.30.1160		0	0		08-Mar-18	269	♦ Trinel Cover Area Locations Requiring Gectextile - Submit Final Geotextile Report to CJV
## GT.10.30.1190 Timel Cover Area Locator Requiring Gedexite - CDOT Review / Acceptance 10 10 16 Mar-18 298 ## Timel Cover Area Locatories Requiring Gedexite - CDOT Review / Acceptance 121 121 29 Aug 17 20 Feb 18 296 ## Timel Cover Tunnel, Structure GT.05.10.1020 Gestech Fieldwork / Lab Analyss 70 70 29 - Aug 17 20 Feb 18 296 ## Timel Cover Area Locatories Requiring Gedexite - CDOT Review / Acceptance 10 10 29 - Aug 17 20 Feb 18 296 ## Timel Cover Area Locatories Requiring Gedexite - CDOT Review / Acceptance 10 10 29 - Aug 17 20 Feb 18 296 ## Cover Area Locatories Requiring Gedexite - CDOT Review / Acceptance 10 10 29 - Aug 17 20 Feb 18 296 ## Cover Area Locatories Requiring Gedexite - CDOT Review / Acceptance 10 10 29 - Aug 17 20 Feb 18 296 ## Cover Area Locatories Requiring Gedexite - CDOT Review / Acceptance 10 10 29 - Aug 17 20 Feb 18 296 ## Cover Area Locatories Requiring Gedexite - CDOT Review / Acceptance 10 10 29 - Aug 17 20 Feb 18 296 ## Cover Area Locatories Requiring Gedexite - CDOT Review / Acceptance 10 10 29 - Aug 17 20 Feb 17 20 Feb 17 20 Feb 18 20	GT.10.30.1170	Trnnel Cover Area Locations Requiring Geotextile - CJV Document Processing	5	5	09-Mar-18	15-Mar-18	269	յն Trinel Cover Area Loca igns Requiring Geotextile - CJV Document Processing
S1.11.A - Cover Tunnel, Structure	GT.10.30.1180		0	0		15-Mar-18	269	♦ Trinel Cover Area Localions Requiring Geotextile - Submit Final Geotextile Report to CDOT
GT.05.10.1020 Geolech Fieldwork / Lab Analysis 70 70 29 Aug-17 07-De-17 108 GT.05.10.1000 Encroachment Permit 10 10 29 Aug-17 12-Sep.17 108 GT.05.10.1010 Utility Clearance 10 10 10 29 Aug-17 12-Sep.17 108 GT.05.10.1020 Field Exploration 20 20 13-Sep.17 10-Cet.17 108 GT.05.20.1020 Field Exploration 20 20 13-Sep.17 10-Cet.17 108 GT.05.20.1020 Field Exploration 20 20 13-Sep.17 10-Cet.17 108 GT.05.20.1020 Field Exploration 20 20 13-Sep.17 10-Cet.17 10-De-17 1	GT.10.30.1190	Trnnel Cover Area Locations Requiring Geotextile - CDOT Review / Acceptance	10	10	16-Mar-18	29-Mar-18	269	II Thinel Cover Area Locations Requiring Geotextile - CDOT Review / Acceptance
G 70.5.10.1000	🛂 S1.11.A - Cover Tunnel, Str	ructure	121	121	29-Aug-17	20-Feb-18	296	
G 7.05.10.1000 Encroachment Permit 10 10 29-Aug-17 12-Sep-17 108	GT.05.10.1020	Geotech Fieldwork / Lab Analysis	70	70	29-Aug-17	07-Dec-17	108	Geotech Fieldwork / Lab Analysis
GT.05.10.1010 Utility Clearance 10 10 29-Aug-17 12-Sep-17 108 Field Exploration 20 20 13-Sep-17 10-Oct-17 108 Field Exploration 20 20 20-Sep-17 31-Oct-17 108 Field Exploration 20 30 20-Sep-17 31-Oct-17 108 Field Exploration 20 30 20-Sep-17 31-Oct-17 108 Field Exploration 20 30 20-Sep-17 31-Oct-17 108 Field Exploration 20 30 20-Sep-17 31-Oct-17 108 Field Exploration 20 30 20-Sep-17 31-Oct-17 108 Field Exploration 20 30 20-Sep-17 31-Oct-17 108 Field Exploration 31-Oct-17 108		·	10	10			108	
GT.05.10.1030 Field Exploration 20 20 13-Sep-17 10-Oct-17 108 □ Field Exploration □ GT.05.10.1040 Lab Testing 30 30 20-Sep-17 31-Oct-17 108 □ Lab Testing □ GT.05.10.1050 Analysis 40 40 41 11-Oct-17 07-Dec-17 108 □ Analysis □ GT.05.10.1050 Analysis □ GT.05.10.1050 Analysis □ GT.05.10.1050 Analysis □ GT.05.10.1050 Analysis □ GT.05.10.1050 Prepare Geotechnical Tech Memo 5 5 25-Oct-17 31-Oct-17 108 □ Analysis □ Foundation Report □ Foundation Rep								
GT.05.10.1040 Lab Testing GT.05.10.1050 Analysis Analysis GT.05.10.1050 Analysis GT.05.10.1050 Prepare Geolechnical Tech Memo 5 5 25-Oct-17 31-Oct-17 108 GT.05.20.1010 Foundation Report GT.05.20.1010 Prepare Preliminary Draft Foundation Report GT.05.20.1040 GT.05.20.1050 Prepare Preliminary Draft Foundation Report GT.05.20.1050 Finalize Draft Foundation Report S 5 5 22-Nov-17 30-Nov-17 296 GT.05.20.1050 GT.05.20.1050 Finalize Draft Foundation Report o U GT.05.20.1060 Submit Draft Foundation Report o U GT.05.20.1060 GT.05.20.106		,				-		
GT.05.10.1050 Analysis 40 40 41 1-Oct-17 07-Dec-17 108 GT.05.10.1050 Prepare Geolechnical Tech Memo 5 5 5 25-Oct-17 31-Oct-17 108 GT.05.20.1010 Foundation Report 76 76 01-Nov-17 20-Feb-18 296 GT.05.20.1000 Prepare Preliminary Draft Foundation Report 15 15 01-Nov-17 21-Nov-17 296 GT.05.20.1000 Prepare Preliminary Draft Foundation Report 15 5 5 22-Nov-17 30-Nov-17 296 GT.05.20.1050 Finalize Draft Foundation Report 5 5 5 01-Dec-17 07-Dec-17 296 GT.05.20.1050 Finalize Draft Foundation Report 5 5 5 01-Dec-17 07-Dec-17 296 GT.05.20.1050 Submit Draft Foundation Report 0 0 0 0 07-Dec-17 296 GT.05.20.1050 Submit Draft Foundation Report 0 0 0 0 07-Dec-17 296 GT.05.20.1050 Submit Draft Foundation Report 0 CJV 0 0 0 0 0 0 0 0 0 0 0 0 0 0 0 0 0 0 0		·			<u>-</u>			
GT.05.20.1010 Prepare Geotechnical Tech Memo 5 5 5 25-Oct-17 31-Oct-17 108 GT.05.20.1010 Foundation Report 76 76 01-Nov-17 20-Feb-18 296 Foundation Report 15 15 01-Nov-17 20-Feb-18 296 Foundation Report 15 15 01-Nov-17 20-Feb-18 296 Foundation Report 15 15 01-Nov-17 20-Feb-18 296 Foundation Report 15 15 01-Nov-17 20-Feb-18 296 Foundation Report 15 15 01-Nov-17 20-Feb-18 296 Foundation Report 15 15 01-Nov-17 20-Feb-18 296 Foundation Report 15 15 01-Nov-17 20-Feb-18 296 Foundation Report 15 15 01-Nov-17 20-Feb-18 296 Foundation Report 15 15 01-Dec-17 07-Dec-17 296 Foundation Report 15 01-Dec-17 07-Dec-17 296 Foundation Report 15 01-Dec-17 07-Dec-17 296 Foundation Report 15 01-Dec-17 07-Dec-17 296 Foundation Report 15 01-Dec-17 07-Dec-17 296 Foundation Report 15 01-Dec-17 07-Dec-17 296 Foundation Report 15 01-Dec-17 01-Dec-17 296 Foundation Report 15 01-Dec-17 01-Dec-17 296 Foundation Report 15 01-Dec-17 01-Dec-17 296 Foundation Report 15 01-Dec-17					-			
GT.05.20.1010 Foundation Report 76 76 01-Nov-17 20-Feb-18 296 ☐ Foundation Report 97.05.20.1000 Prepare Preliminary Draft Foundation Report 15 15 01-Nov-17 296 ☐ Propare Preliminary Draft Foundation Report 97.05.20.1000 Prepare Preliminary 97.05.20.1000 Prepare Preliminary 97.05.20.1000 Prepare Preliminary 97.05.20.1000 Prepare Preliminary 97.05.20.1000 Prepare Preliminary 97.05.20.1000 Prepare Preliminary 97.05.20.1000 Prepare Preliminary 97.05.20.1000 Prepare Preliminary 97.05.20.1000 Prepare Preliminary 97.05.20.1000 Prepare Preliminary 97.05.20.1000 Prepare		•					- 1	
GT.05.20.1000 Prepare Preliminary Draft Foundation Report 15 15 01-Nov-17 21-Nov-17 296 GT.05.20.1040 QC / CJV / Interdiscipline 5 5 5 22-Nov-17 30-Nov-17 296 GT.05.20.1050 Finalize Draft Foundation Report 5 5 5 01-Dec-17 07-Dec-17 296 GT.05.20.1050 GJ. Draft Foundation Report 5 5 5 01-Dec-17 07-Dec-17 296 GT.05.20.1050 GJ. Draft Foundation Report 0 CJV 0 0 0 0 0 0 0 0 0 0 0 0 0 0 0 0 0 0 0	GT.05.10.1060	Prepare Geotechnical Tech Memo		5	25-Oct-17	31-Oct-17	108	
GT.05.20.1040 QC / CJV / Interdiscipline 5 5 5 22-Nov-17 30-Nov-17 296	GT.05.20.1010	Foundation Report	76	76	01-Nov-17	20-Feb-18	296	Foundation Report
GT.05.20.1050 Finalize Draft Foundation Report 5 5 01-Dec-17 07-Dec-17 296 GT.05.20.1060 Submit Draft Foundation Report to CJV 0 0 07-Dec-17 296 Submit Draft Foundation Report to CJV 0 0 07-Dec-17 296 Submit Draft Foundation Report to CJV 0 0 0 07-Dec-17 296 Submit Draft Foundation Report to CJV 0 0 0 0 0 0 0 0 0	GT.05.20.1000	Prepare Preliminary Draft Foundation Report	15	15	01-Nov-17	21-Nov-17	296	☐ Prepare Preliminary Draft Foundation Report
GT.05.20.1050 Finalize Draft Foundation Report 5 5 01-Dec-17 07-Dec-17 296 GT.05.20.1060 Submit Draft Foundation Report to CJV 0 0 07-Dec-17 296 Submit Draft Foundation Report to CJV 0 0 07-Dec-17 296 Submit Draft Foundation Report to CJV 0 0 07-Dec-17 296 Submit Draft Foundation Report to CJV 0 0 0 0 0 0 0 0 0	GT.05.20.1040	QC / CJV / Interdiscipline	5	5	22-Nov-17	30-Nov-17	296	I QC / CJV / Interdiscipline
GT.05.20.1060 Submit Draft Foundation Report to CJV GT.05.20.1070 CJV Document Processing GT.05.20.1080 Submit Draft Foundation Report to CDOT GT.05.20.1080 Submit Draft Foundation Report to CDOT GT.05.20.1090 - CDOT Review - Draft Foundation Report to CDOT GT.05.20.1100 Comment Resolution Meeting (Optional) GT.05.20.1010 Comment Resolution Meeting (Optional) GT.05.30.1010 Finalize Foundation Report GT.05.30.1010 Finalize Foundation Report GT.05.30.1010 Submit Draft Foundation Report GT.05.30.1010 Finalize Foundation Report GT.05.30.1010 Finalize Foundation Report GT.05.30.1010 GT.05.30.1010 GT.05.30.1010 GT.05.30.1010 Finalize Foundation Report GT.05.30.1010 Finalize Foundation Report GT.05.30.1010 GT.05.	GT 05 20 1050	·	5	5			1-2-	
GT.05.20.1070 CJV Document Processing 5 5 08-Dec-17 14-Dec-17 296 GT.05.20.1080 Submit Draft Foundation Report to CDOT 0 0 0 14-Dec-17 296 Submit Draft Foundation Report to CDOT 0 0 0 14-Dec-17 296 Submit Draft Foundation Report to CDOT 0 0 0 0 0 0 0 0 0 0 0 0 0 0 0 0 0 0 0		·	-	-	0.200.			· · · · · · · · · · · · · · · · · · ·
GT.05.20.1080 Submit Draft Foundation Report to CDOT 0 0 14-Dec-17 296 GT.05.20.1090 - CDOT Review - Draft Fdn. Report 15 15 15-Dec-17 08-Jan-18 296 GT.05.20.1100 Comment Resolution Meeting (Optional) 1 1 09-Jan-18 09-Jan-18 296 GT.05.30.1000 Address CDOT Comments 5 5 10-Jan-18 16-Jan-18 296 GT.05.30.1010 Finalize Foundation Report to CJV 1 Interdiscipline 5 5 5 31-Jan-18 296 GT.05.30.1060 CJV Document Processing 5 5 31-Jan-18 06-Feb-18 296 GT.05.30.1060 CJV Document Processing 5 5 31-Jan-18 06-Feb-18 296 GT.05.30.1060 CJV Document Processing 5 5 31-Jan-18 06-Feb-18 296 GT.05.30.1060 GJ.05.20.1060 CJ.05.20.1060	·	-		08 Doc 17				
GT.05.20.1090 - CDOT Review - Draft Fdn. Report 15 15 15-Dec-17 08-Jan-18 296		ū	-	-	00-DeC-1/			
GT.05.20.1100 Comment Resolution Meeting (Optional) GT.05.30.1000 Address CDOT Comments GT.05.30.1010 Finalize Foundation Report GT.05.30.1010 GT.05.30.1010 Finalize Foundation Report GT.05.30.1040 QC / CJV / Interdiscipline GT.05.30.1050 Submit Final Foundation Report to CJV GT.05.30.1060 CJV Document Processing GT.05.30.1060 Li Comment Resolution Meeting (Optional) I O9-Jan-18 09-Jan-18 296 I Comment Resolution Meeting (Optional) I Address CDOT Comments I Address CDOT Comments I Address CDOT Comments I Address CDOT Comments I Address CDOT Comments I Address CDOT Comments II Address CDOT Com		·	-		. <u>-</u> -			
GT.05.30.1000 Address CDOT Comments 5 5 10-Jan-18 16-Jan-18 296 GT.05.30.1010 Finalize Foundation Report 5 5 17-Jan-18 23-Jan-18 296 GT.05.30.1040 QC / CJV / Interdiscipline 5 5 24-Jan-18 30-Jan-18 296 GT.05.30.1050 Submit Final Foundation Report to CJV GT.05.30.1060 CJV Document Processing 5 5 31-Jan-18 06-Feb-18 296 GT.05.30.1060 I Address CDOT Comments		·	15	15			1 - 2 -	/
GT.05.30.1010 Finalize Foundation Report 5 5 17-Jan-18 23-Jan-18 296 □ GT.05.30.1040 QC / CJV / Interdiscipline 5 5 24-Jan-18 30-Jan-18 296 □ GT.05.30.1050 Submit Final Foundation Report to CJV 0 0 0 30-Jan-18 296 □ GT.05.30.1060 CJV Document Processing 5 5 31-Jan-18 06-Feb-18 296 □ GT.05.30.1060 Finalize Foundation Report to CJV	GT.05.20.1100	Comment Resolution Meeting (Optional)	11	1	09-Jan-18	09-Jan-18	296	il : Comment Resolution Meeting (Optional)
GT.05.30.1010 Finalize Foundation Report 5 5 17-Jan-18 23-Jan-18 296 □ GT.05.30.1040 QC / CJV / Interdiscipline 5 5 24-Jan-18 30-Jan-18 296 □ GT.05.30.1050 Submit Final Foundation Report to CJV 0 0 0 30-Jan-18 296 □ GT.05.30.1060 CJV Document Processing 5 5 31-Jan-18 06-Feb-18 296 □ GT.05.30.1060 Finalize Foundation Report to CJV 0 0 0 17-Jan-18 296 □ GT.05.30.1060 CJV Document Processing 5 5 31-Jan-18 06-Feb-18 296 □ GT.05.30.1060 CJV Document Processing 5 5 5 31-Jan-18 06-Feb-18 296	GT.05.30.1000	Address CDOT Comments	5	5	10-Jan-18	16-Jan-18	296	II: Address CDOT Comments
GT.05.30.1040 QC / CJV / Interdiscipline 5 5 24-Jan-18 30-Jan-18 296 I QC / CJV / Interdiscipline GT.05.30.1050 Submit Final Foundation Report to CJV 0 0 30-Jan-18 296 ✓ Submit Final Foundation Report to CJV GT.05.30.1060 CJV Document Processing 5 5 31-Jan-18 06-Feb-18 296 I CJV Document Processing		Finalize Foundation Report	5	5	17-Jan-18		296	D: Finalize Foundation Report
GT.05.30.1050 Submit Final Foundation Report to CJV 0 0 30-Jan-18 296 ♦ Submit Final Foundation Report to CJV GT.05.30.1060 CJV Document Processing 5 5 31-Jan-18 06-Feb-18 296 I CJV Document Processing		·	-					
G1.05.30.1060 CJV Document Processing 5 5 31-Jan-18 06-Feb-18 296 U CJV Document Processing		·	-		21 3411 10			
		·	-	_	01 1 10		1-:-	The A Market Bear and the second of the seco
■ GT.05.30.1070 Submit Final Foundation Report to CDOT 0 06-Feb-18 296		3	-		31-Jan-18		- 11 1	
	GT.05.30.1070	Submit Final Foundation Report to CDOT	0	0		06-Feb-18	296	♥; Submit Final Foundation Report to CUOT;
T DEDICATION LEVEL DE LA DEDICATION WORK	Remaining Level of Effort	Remaining Work	CEN	JTR	ΔΙ 70			Central 70
	Actual Level of Effort	Critical Remaining Work		4 1 1 1/	~ — / O			

◆ Milestone

Page 238 of 399 TASK filter: All Activities





	Activity Name	Orgl Dur	110 2 a	Start	Finish	Float 20	17 2018 2019 2020 2021 2022 2023 2 J S J J J J J J J J J J J J J J J J J J
GT.05.30.1080	CDOT Review / Approval	10	10	07-Feb-18	20-Feb-18	296	D CDOT Review / Approval
ST.08 - N46th Ave Overhang	• •	116	116	29-Aug-17	13-Feb-18	208	
■ GEOA1-BR01-3920	N46th Ovrhang York to Josephine - Geotech Fieldwork / Lab Analysis	45	45	29-Aug-17	31-Oct-17	208	N46th Ovrhang York to Josephine - Geotech Fieldwork / Lab Analysis
— OFOA1 DD01 0070	Math O the Well to be white Freeze hard David	40	10	00.447	10.017	000	
■ GEOA1-BR01-3670	N46th Ovrhang York to Josephine - Encroachment Permit	10	10	29-Aug-17	12-Sep-17	208	□ N46th Ovrhang York to Josephine - Encroachment Permit
GEOA1-BR01-3680	N46th Ovrhang York to Josephine - Utility Clearance	10	10	29-Aug-17	12-Sep-17	208	□ N46th Ovrhang York to Josephine - Utility Clearance
GEOA1-BR01-3690	N46th Ovrhang York to Josephine - Field Exploration	5	5	13-Sep-17	19-Sep-17	208	I N46th Ovrhang York to Josephine - Field Exploration
GEOA1-BR01-3700	N46th Ovrhang York to Josephine - Lab Testing	20	20	20-Sep-17	17-Oct-17	208	□ N46th Ovrhang York to Josephine - Lab Testing:
GEOA1-BR01-3900	N46th Ovrhang York to Josephine - Data Analysis	20	20	04-Oct-17	31-Oct-17	208	☐ N46th Ovrhang York to Josephine - Data Analysis
GEOA1-BR01-3910	N46th Ovrhang York to Josephine - Prepare Geotechnical Tech Memo	5	5	11-Oct-17	17-Oct-17	235	:II: N46th Øvrhang York to Josephine ∹ Prépare Geotechnîcal Téch:Memo
■ GEOA1-BR01-3930	N46th Ovrhang York to Josephine - Foundation Report	76	76	25-Oct-17	13-Feb-18	208	N46th Ovrhang York to Josephine - Foundation Report
GEOA1-BR01-3710	N46th Ovrhang York to Josephine - Prepare Preliminary Draft Foundation Report	15	15	25-Oct-17	14-Nov-17	208	N46th Ovrhang York to Josephine - Prepare Preliminary Draft Foundation Report
■ GEOA1-BR01-3740	N46th Ovrhang York to Josephine - QC / CJV / Interdiscipline	5	5	15-Nov-17	21-Nov-17	208	■ N46th Ovrhang York to Josephine - QC / CJV / Interdiscipline
GEOA1-BR01-3750	N46th Ovrhang York to Josephine - Finalize Draft Foundation Report	5	5	22-Nov-17	30-Nov-17	208	N46th Ovrhang York to Josephine - Finalize Draft Foundation Report I N46th Ovrhang York to Josephine - Finalize Draft Foundation Report
■ GEOA1-BR01-3760	N46th Ovrhang York to Josephine - Submit Draft Foundation Report to CJV	0	0		30-Nov-17	208	♦ N46th Övrhang York to Josephine - Submit Draft Foundation Report to OJV
■ GEOA1-BR01-3790	N46th Ovrhang York to Josephine - CJV Document Processing	5	5	01-Dec-17	07-Dec-17	208	N46th; Ovrhang York to Josephine - CJV Document Processing
■ GEOA1-BR01-3800	N46th Ovrhang York to Josephine - Submit Draft Foundation Report to CDOT	0	0		07-Dec-17	208	♦ N46th; Ovrhang York to Josephine:- Submit Draft Foundation Report to CDOT:
■ GEOA1-BR01-3770	N46th Ovrhang York to Josephine - CDOT Review - Draft Fdn. Report	15	15	08-Dec-17	29-Dec-17	208	□ :N46th Ovrhang York; to Josephine - CDOT Review -: Draft Fdn; Report
acom bhor orro	14-out ovirtuing fork to obseptime obot freewow braker and freework	10	10	00 000 17	23 800 17	200	La international total procedure and the state of the sta
■ GEOA1-BR01-3780	N46th Ovrhang York to Josephine - Comment Resolution Meeting (Optional)	1	1	02-Jan-18	02-Jan-18	208	I :N46th Ovrhang York to Josephine - Comment Resolution Meeting (Optional):
■ GEOA1-BR01-3810	N46th Ovrhang York to Josephine - Address CDOT Comments	5	5	03-Jan-18	09-Jan-18	208	I N46th; Ovrhang York to; Josephine; - Address CDOT; Comments
■ GEOA1-BR01-3850	N46th Ovrhang York to Josephine - Finalize Foundation Report	5	5	10-Jan-18	16-Jan-18	208	II. N46th Ovrhang York to Josephine - Finalize Foundation Report
GEOA1-BR01-3840	N46th Ovrhang York to Josephine - QC / CJV / Interdiscipline	5	5	17-Jan-18	23-Jan-18	208	II N46th Ovrhang York to Josephine - QC / CJV / Interdiscipline
GEOA1-BR01-3860	N46th Ovrhang York to Josephine - Submit Final Foundation Report to CJV	0	0	17 0411 10	23-Jan-18	208	◆ N46th Ovrhang York to Josephine - Submit Final Foundation Report to C.V
			_				
■ GEOA1-BR01-3880	N46th Ovrhang York to Josephine - CJV Document Processing	5	5	24-Jan-18	30-Jan-18	208	N46th Ovrhang York to Josephine - CJV Document Processing
■ GEOA1-BR01-3890	N46th Ovrhang York to Josephine - Submit Final Foundation Report to CDOT	0	0		30-Jan-18	208	. ♦ N46th Ovrhaṇg York to Josephine - Submit Final Foundation Report to CDOT
■ GEOA1-BR01-3870	N46th Ovrhang York to Josephine - CDOT Review / Acceptance	10	10	31-Jan-18	13-Feb-18	208	□: N46th Ovrhang York to Josephine ∹CDOT Review/ Acceptance
OT 00 NACH Ass Osselves	Learning On to Only the On	110	110	00 4 17	10 Fab 10	050	
	- Josephine St. to Columbine St.	116	116	29-Aug-17	13-Feb-18	252	
■ GEOA1-BR01-4190	N46th Ovrhang Josephine to Columbine - Geotech Fieldwork / Lab Analysis	45	45	29-Aug-17	31-Oct-17	252	N46th Ovrhang Josephine to Columbine - Geotech Fieldwork / Lab Analysis
■ GEOA1-BR01-3940	N46th Ovrhang Josephine to Columbine - Encroachment Permit	10	10	29-Aug-17	12-Sep-17	252	□ : N46th Ovrhang Josephine to Columbine - Encroachment Permit
■ GEOA1-BR01-3950	N46th Ovrhang Josephine to Columbine - Utility Clearance	10	10	29-Aug-17	12-Sep-17	252	N46th Ovrhang Josephine to Columbine - Utility Clearance:
■ GEOA1-BR01-3960	N46th Ovrhang Josephine to Columbine - Field Exploration	5	5	13-Sep-17	19-Sep-17	252	N46th Ovrhang Josephine to Columbine - Field Exploration
■ GEOA1-BR01-3970	N46th Ovrhang Josephine to Columbine - Lab Testing	20	20	20-Sep-17	17-Oct-17	252	□ N46th Ovrhang Josephine to Columbine - Lab Testing
■ GEOA1-BR01-4170	N46th Ovrhang Josephine to Columbine - Lab resurg N46th Ovrhang Josephine to Columbine - Data Analysis	20	20	04-Oct-17	31-Oct-17	252	☐ N46th Ovrhang Josephine to Columbine - Data Analysis:
GEOA1-BR01-4180	N46th Ovrhang Josephine to Columbine - Prepare Geotechnical Tech Memo	5	5	11-Oct-17	17-Oct-17	279	Д N46th Ovrhang Josephine to Columbine - Prepare Geotechnical Tech Memo
GEOAT-DITUT-4100	13-5611 Oviriang 603-eprime to Oblambine - Frepare Geolechinical Technicelino	3		11-00-17	17-00-17	213	
■ GEOA1-BR01-4200	N46th Ovrhang Josephine to Columbine - Foundation Report	76	76	25-Oct-17	13-Feb-18	252	N46th Ovrhang Josephine:to Columbine - Foundation Report
■ GEOA1-BR01-3980	N46th Ovrhang Josephine to Columbine - Prepare Preliminary Draft Foundation	15	15	25-Oct-17	14-Nov-17	252	☐: N46th Ovrhang Josephine to Columbine - Prepare Preliminary Draft Foundation Report
	Report Octobridge Octo			45 N	04.11 :=	055	
■ GEOA1-BR01-4010	N46th Ovrhang Josephine to Columbine - QC / CJV / Interdiscipline	5	5	15-Nov-17	21-Nov-17	252	II N46th Ovrhang:Josephine to Columbine - QC /:CJV / Interdiscipline
■ GEOA1-BR01-4020	N46th Ovrhang Josephine to Columbine - Finalize Draft Foundation Report	5	5	22-Nov-17	30-Nov-17	252	II :N46th Ovrhang Josephine to Columbine ∹Finalize Draft:Foundation Report:
0504: 554: :	None of the state				00.11		
■ GEOA1-BR01-4030	N46th Ovrhang Josephine to Columbine - Submit Draft Foundation Report to CJV	0	0		30-Nov-17	252	. N46th Ovrhang Josephine to Columbine ∹Submit Draft:Foundation Report:to CJV.
■ GEOA1-BR01-4060	N46th Ovrhang Josephine to Columbine - CJV Document Processing	5	5	01-Dec-17	07-Dec-17	252	I N46th:Ovrhang Josephine to:Columbine - CJV:Dobument Processing
	, ,						
■ GEOA1-BR01-4070	N46th Ovrhang Josephine to Columbine - Submit Draft Foundation Report to CDOT	0	0		07-Dec-17	252	♦ N46th;Ovrhang Josephine to;Columbine - Submit Draft Foundation Report:td CDOT
■ GEOA1-BR01-4040	N46th Ovrhang Josephine to Columbine - CDOT Review - Draft Fdn. Report	15	15	08-Dec-17	29-Dec-17	252	□ :N46th Ovrhang Josephine to Columbine -: CDOT Review - Draft:Fdn. Report
GEO/11 BITOT TOTO	5. Thang occoping to community obot Heriow Brain all. Hepott	.0		00 200 17	20 200 17	202	
■ GEOA1-BR01-4050	N46th Ovrhang Josephine to Columbine - Comment Resolution Meeting	1	1	02-Jan-18	02-Jan-18	252	I :N46th Ovrhang Josephine to:Columbine -: Comment: Resolution Meeting (Optional)
■ GEOA1-DITO1-4030	(Optional)						

Remaining Level of Efform
Actual Level of Effort
Actual Work

Remaining Work
Critical Remaining Work
Milestone

CENTRAL 70

Page 239 of 399 TASK filter: All Activities





	Activity Name	Orgi Dui	Rem Dur	Start	Finish	Total Float 2	017 2018 2019 2020 2021 2022 2023 2 JJ 5 J J 4 J 4 J 4 J 1 J J 5 J J 4 J 4 J 4 J 4 J 1 J J
■ GEOA1-BR01-4080	N46th Ovrhang Josephine to Columbine - Address CDOT Comments	5	5	03-Jan-18	09-Jan-18	252	1: N46th; Ovrhang Josephine to Columbine - Address CDOT Comments;
	<u> </u>						
■ GEOA1-BR01-4120	N46th Ovrhang Josephine to Columbine - Finalize Foundation Report	5	5	10-Jan-18	16-Jan-18	252	I N46th Ovrhang Josephine to Columbine : Finalize Foundation:Report
■ GEOA1-BR01-4110	N46th Ovrhang Josephine to Columbine - QC / CJV / Interdiscipline	5	5	17-Jan-18	23-Jan-18	252	II: N46th Ovrhang:Josephine to Columbine - QC /;CJV / Interdiscipline
■ GEOA1-BR01-4130	N46th Ovrhang Josephine to Columbine - Submit Final Foundation Report to	0	0		23-Jan-18	252	📤 N46th Ovrhang;Josephine to Columbine - Submit Final Foundation Report to CJV
■ GEOA1-BR01-4150	N46th Ovrhang Josephine to Columbine - CJV Document Processing	5	5	24-Jan-18	30-Jan-18	252	N46th Ovrhang Josephine to Columbine - CJV Document Processing
■ GEOA1-BR01-4160	N46th Ovrhang Josephine to Columbine - Submit Final Foundation Report to CDOT	0	0		30-Jan-18	252	♦ N46th Ovrhang Josephine to Columbine - Submit Final Foundation Report to CDOT:
■ GEOA1-BR01-4140	N46th Ovrhang Josephine to Columbine - CDOT Review / Acceptance	10	10	31-Jan-18	13-Feb-18	252	☐ N46th Ovrhang Josephine ta Calumbine : CDOT Review / Acceptance:
ST.10 - N46th Ave Overhang	- Clayton St. to Fillmore St.	116	116	29-Aug-17	13-Feb-18	301	
GEOA1-BR01-4460	N46th OH Clayton to Fillmore - Geotech Fieldwork / Lab Analysis	45	45	29-Aug-17	31-Oct-17	301	N46th OH: Clayton to Fillmore - Geotech Fieldwork /:Lab Analysis
acon bio no	Troth of relation to running adolest relation / Lab / rays		10	Lo riag ir	01 000 17		The state of the s
■ GEOA1-BR01-4210	N46th OH Clayton to Fillmore - Encroachment Permit	10	10	29-Aug-17	12-Sep-17	301	□ N46th OH Clayton to Fillmore - Encroachment Permit
■ GEOA1-BR01-4220	N46th OH Clayton to Fillmore - Utility Clearance	10	10	29-Aug-17	12-Sep-17	301	□ N46th OH Clayton to Filmore - Utility Clearance
■ GEOA1-BR01-4230	N46th OH Clayton to Fillmore - Field Exploration	5	5	13-Sep-17	19-Sep-17	301	I N46th OH Clayton to Fillmore - Field Exploration
■ GEOA1-BR01-4240	N46th OH Clayton to Fillmore - Lab Testing	20	20	20-Sep-17	17-Oct-17	301	📮: N46th ФН Clayton to Fillmore - Lab Testing
■ GEOA1-BR01-4440	N46th OH Clayton to Fillmore - Data Analysis	20	20	04-Oct-17	31-Oct-17	301	☐ N46th OH Clayton to Fillmore - Data Analysis
■ GEOA1-BR01-4450	N46th OH Clayton to Fillmore - Prepare Geotechnical Tech Memo	5	5	11-Oct-17	17-Oct-17	333	:II: N46th OH Clayton to Fillmore - Preparé Geotéchnical Tech Mémo:
■ GEOA1-BR01-4470	N46th OH Clayton to Fillmore - Foundation Report	76	76	25-Oct-17	13-Feb-18	301	N46th OH Clayton to Fillmore + Foundation Report
■ GEOA1-BR01-4250	N46th OH Clayton to Fillmore - Prepare Preliminary Draft Foundation Report	15	15	25-Oct-17	14-Nov-17	301	□ N46th OH Clayton to Fillmore - Prepare Preliminary Draft Foundation Report
■ GEOA1-BR01-4280	N46th OH Clayton to Fillmore - QC / CJV / Interdiscipline	5	5	15-Nov-17	21-Nov-17	301	□ N46th OH:Clayton to Fillmore - QC://CJV / Interdiscipline
■ GEOA1-BR01-4290	N46th OH Clayton to Fillmore - Finalize Draft Foundation Report	5	5	22-Nov-17	30-Nov-17	301	N46th OH Clayton to Fillmore - Finalize Draft Foundation Report
GEOA1-BR01-4300	N46th OH Clayton to Fillmore - Submit Draft Foundation Report to CJV	0	0		30-Nov-17	301	♦ N46th OH Clayton to Fillmore - Submit Draft Foundation Report to CJV
■ GEOA1-BR01-4330	N46th OH Clayton to Fillmore - CJV Document Processing	5	5	01-Dec-17	07-Dec-17	301	II N46th;OH Clayton;to Fillmore - CJV:Document Processing
GEOA1-BR01-4340	N46th OH Clayton to Fillmore - Submit Draft Foundation Report to CDOT	0	0	01 000 17	07-Dec-17	301	♦ N46th;OH Clayton;to Fillmore - Submit Draft Foundation Report to CDOT
OFOA4 BB04 4040	NAME OF OUR ASSESSMENT OF OUR PROPERTY OUR PROPERTY OUR PRO	45	4.5	00 D	00 D - 17	201	
■ GEOA1-BR01-4310	N46th OH Clayton to Fillmore - CDOT Review - Draft Fdn. Report	15	15	08-Dec-17	29-Dec-17	301	. 🗈 :N46th OH: Clayton tα Fillmore: -;CDOT:Review:- Draft Fdn. Report:
■ GEOA1-BR01-4320	N46th OH Clayton to Fillmore - Comment Resolution Meeting (Optional)	1	1	02-Jan-18	02-Jan-18	301	I N46th OH Clayton to Fillmore - Comment Resolution Meeting (Optional)
GEOA1-BR01-4350	N46th OH Clayton to Fillmore - Address CDOT Comments	5	5	03-Jan-18	09-Jan-18	301	I : N46th;OH Clayton;to Fillmore - Address CDOT Comments:
■ GEOA1-BR01-4390	N46th OH Clayton to Fillmore - Finalize Foundation Report	5	5	10-Jan-18	16-Jan-18	301	I N46th OH Clayton to Fillmore - Finalize Foundation Report
■ GEOA1-BR01-4380	N46th OH Clayton to Fillmore - QC / CJV / Interdiscipline	5	5	17-Jan-18	23-Jan-18	301	II N46th OH∶Clayton to Fillmore - QC / CJV / Interdiscipline
■ GEOA1-BR01-4400	N46th OH Clayton to Fillmore - Submit Final Foundation Report to CJV	0	0		23-Jan-18	301	📤 N46th OH Clayton to Fillmore - Submit Final Foundation Report to CJV
GEOA1-BR01-4420	N46th OH Clayton to Fillmore - CJV Document Processing	5	5	24-Jan-18	30-Jan-18	301	1 N46th OH Clayton to Fillmore - CJV Document Processing
■ GEOA1-BR01-4430	N46th OH Clayton to Fillmore - Submit Final Foundation Report to CDOT	0	0		30-Jan-18	301	♦ N46th OH Çlayton to Fillmore - Submit Final Foundation Report to CDOT
■ GEOA1-BR01-4410	N46th OH Clayton to Fillmore - CDOT Review / Acceptance	10	10	31-Jan-18	13-Feb-18	301	□ N46th OH Clayton to Fillmore - CDOT Review /Acceptance
ST.11 - N46th Ave Overhang		116	116	29-Aug-17	13-Feb-18	301	
■ GEOA1-BR01-4730	N46th OH Fillmore to Milwaukee - Geotech Fieldwork / Lab Analysis	45	45	29-Aug-17	31-Oct-17	301	N46th OH: Fillmore to Milwaukee,- Geotech: Fieldwork: / Lab Analysis:
■ GEOA1-BR01-4480	N46th OH Fillmore to Milwaukee - Encroachment Permit	10	10	29-Aug-17	12-Sep-17	301	□ N46th OH Fillmore to Milwaukee - Encroachment Permit
■ GEOA1-BR01-4490	N46th OH Fillmore to Milwaukee - Utility Clearance	10	10	29-Aug-17	12-Sep-17	301	□ N46th OH Fillmore to Milwaukee - Utility Clearance
■ GEOA1-BR01-4500	N46th OH Fillmore to Milwaukee - Field Exploration	5	5	13-Sep-17	19-Sep-17	301	I N46th OH Fillmore to Milwaukee - Field Exploration
■ GEOA1-BR01-4510	N46th OH Fillmore to Milwaukee - Lab Testing	20	20	20-Sep-17	17-Oct-17	301	П N46th ОН Fillmore to Milwaukee - Lab Testing
■ GEOA1-BR01-4710	N46th OH Fillmore to Milwaukee - Data Analysis	20	20	04-Oct-17	31-Oct-17	301	N46th OH; Fillmore; to Milwaukee; - Data; Analysis
■ GEOA1-BR01-4720	N46th OH Fillmore to Milwaukee - Prepare Geotechnical Tech Memo	5	5	11-Oct-17	17-Oct-17	328	:II. N46th OH Fillmore to:Milwaukee - Prepare Geotechnical Tech Memo:
■ GEOA1-BR01-4740	N46th OH Fillmore to Milwaukee - Foundation Report	76	76	25-Oct-17	13-Feb-18	301	N46th OH Fillmare to Milwaukee - Foundation Report
■ GEOA1-BR01-4520	N46th OH Fillmore to Milwaukee - Prepare Preliminary Draft Foundation Report	15	15	25-Oct-17	14-Nov-17	301	□ N46th OH Fillmore to Milwaukee - Prepare Preliminary Draft Foundation Report
■ GEOA1-BR01-4550	N46th OH Fillmore to Milwaukee - QC / CJV / Interdiscipline	5	5	15-Nov-17	21-Nov-17	301	II. N46th OH:Fillimore to Milwaukee - QC:/ CJV:/Interdiscipline
GEOA1-BR01-4560	N46th OH Fillmore to Milwaukee - Finalize Draft Foundation Report	5	5	22-Nov-17	30-Nov-17	301	N46th OH Fillmore to Milwaukee - Finalize Draft Foundation Report

Remaining Level of Effort

Actual Level of Effort

Actual Work

Remaining Work
Critical Remaining Work
Milestone

CENTRAL 70

Page 240 of 399 TASK filter: All Activities





	Activity Name	Orgl Dur Re		Start	Finish	Total Float	2017 2018 2019 2020 2021 2022 2023
■ GEOA1-BR01-4570	N46th OH Fillmore to Milwaukee - Submit Draft Foundation Report to CJV	0	0		30-Nov-17	301	♦ N46th OH Fillmore to Milwaukee - Submit: Draft Foundation Report to CJV:
■ GEOA1-BR01-4600	N46th OH Fillmore to Milwaukee - CJV Document Processing	5	5	01-Dec-17	07-Dec-17	301	N46th OH Fillmore to Milwaukee - CJV Document Processing
GEOA1-BR01-4610	N46th OH Fillmore to Milwaukee - Submit Draft Foundation Report to CDOT	0	0	01-060-17	07-Dec-17	301	◆ N46th/OH Fillmore to Milwaukee - Submit Draft Foundation Report to CDOT.
acom bhor 4010	14-5th Office to willwaakee Oubtrik Brak't ourloation report to OBOT				07 500 17	001	* 14-0di OTT i minore le rema date di Gastini, si di in appli, le case i
■ GEOA1-BR01-4580	N46th OH Fillmore to Milwaukee - CDOT Review - Draft Fdn. Report	15	15	08-Dec-17	29-Dec-17	301	. □ N46th OH Fillmore to Milwaukee - CDOT Review + Draft Fdn. Report
GEOA1-BR01-4590	N46th OH Fillmore to Milwaukee - Comment Resolution Meeting (Optional)	1	1	02-Jan-18	02-Jan-18	301	I :N46th OH Fillmore to Milwaukee - Comment Resolution Meeting (Optional):
GEOA1-BR01-4620	N46th OH Fillmore to Milwaukee - Address CDOT Comments	5		03-Jan-18	09-Jan-18	301	1 N46th/OH Fillmore to Milwaukee - Address/CDOT Comments
GEOA1-BR01-4660	N46th OH Fillmore to Milwaukee - Finalize Foundation Report	5		10-Jan-18	16-Jan-18	301	I N46th OH Fillmore to Milwaukee - Finalize Foundation Report
GEOA1-BR01-4650	N46th OH Fillmore to Milwaukee - QC / CJV / Interdiscipline	5		17-Jan-18	23-Jan-18	301	I N46th OH Fillmore to Mifwaukee - QC / CJV / Interdiscipline
■ GEOA1-BR01-4670	N46th OH Fillmore to Milwaukee - Submit Final Foundation Report to CJV	0	0		23-Jan-18	301	♦ N46th OH:Fillmore to Milwaukee - Submit Final:Foundation Report to СЈУ
■ GEOA1-BR01-4690	N46th OH Fillmore to Milwaukee - CJV Document Processing	5	5	24-Jan-18	30-Jan-18	301	N46th OH Fillmore to Milwaukee - CJV Document Processing
■ GEOA1-BR01-4700	N46th OH Fillmore to Milwaukee - Submit Final Foundation Report to CDOT	0	0		30-Jan-18	301	♦ N46th OH Fillmore to Milwaukee - Submit Final Foundation Report to CDOT
GEOA1-BR01-4680	N46th OH Fillmore to Milwaukee - CDOT Review / Acceptance	10	10	31-Jan-18	13-Feb-18	301	□: N46th OH Fillmare to:Milwaukee - CDOT Review:/Acceptance:
GT.70: Tunnel Area, Cover P	lant Buildings	106	106	24-Sep-18	22-Feb-19	40	
GT.80.10.1120	Cover Plant Buildings - Geotech Fieldwork / Lab Analysis	35	35	24-Sep-18	09-Nov-18	40	Cover Plant Buildings - Geotech Fieldwork / Lab Analysis
GT.80.10.1090	Cover Plant Buildings - Field Exploration	10		24-Sep-18	05-Oct-18	40	🗓 'Gover' Plant Buildings - Field Exploration
GT.80.10.1100	Cover Plant Buildings - Lab Testing	20		01-Oct-18	26-Oct-18	40	□ Cover Plant Buildings - Lab Testing
GT.80.10.1110	Cover Plant Buildings - Analysis	20		15-Oct-18	09-Nov-18	40	□ Cover Plant Buildings - Analysis
GT.80.10.1130	Cover Plant Buildings - Prepare Geotechnical Tech Memo	5		22-Oct-18	26-Oct-18	45	l: Cover Plant Buildings - Prepare Geotechnical Tech Memo
GT.80.20.1210	Cover Plant Buildings - Foundation Report	76		05-Nov-18	22-Feb-19	40	Cover Plant Buildings - Foundation Report
GT.80.20.1110	Cover Plant Buildings - Prepare Preliminary Draft Foundation Report	15	15	05-Nov-18	27-Nov-18	40	☐ Cover Plant Buildings - Prepare Preliminary Draft Foundation Report
GT.80.20.1140	Cover Plant Buildings - QC / CJV / Interdiscipline	5	5	28-Nov-18	04-Dec-18	40	Cover Plant Buildings - QC / CJV / Interdiscipline:
GT.80.20.1150	Cover Plant Buildings - Finalize Draft Foundation Report	5		05-Dec-18	11-Dec-18	40	D Cover Plant Buildings - Finalize Draft Foundation Report
GT.80.20.1160	Cover Plant Buildings - Submit Draft Foundation Report to CJV	0	0	00 200 10	11-Dec-18	40	◆ Cover Plant Buildings - Submit Poundation Report to CJV
GT.80.20.1190	Cover Plant Buildings - CJV Document Processing	5		12-Dec-18	18-Dec-18	40	:II: Cover Plant Buildings:-:CJV Document:Processing
GT.80.20.1200	Cover Plant Buildings - Submit Draft Foundation Report to CDOT	0	0		18-Dec-18	40	♦ Cover Plant Buildings - Submit Draft Foundation Report to CDOT
GT.80.20.1170	Cover Plant Buildings - CDOT Review - Draft Fdn. Report	15	15	19-Dec-18	10-Jan-19	40	Cover Plant Buildings - CDOT Review - Draft Fdn. Réport
GT.80.20.1180	Cover Plant Buildings - Comment Resolution Meeting (Optional)	1	1	11-Jan-19	11-Jan-19	40	Cover Plant Buildings - Comment Resolution Meeting (Optional)
GT.80.30.1090	Cover Plant Buildings - Address CDOT Comments	5	5	14-Jan-19	18-Jan-19	40	1. Cover Plant Buildings: -: Address CDOT Comments
GT.80.30.1130	Cover Plant Buildings - Finalize Foundation Report	5		21-Jan-19	25-Jan-19	40	I. Cover Plant Buildings - Finalize Foundation Report:
GT.80.30.1120	Cover Plant Buildings - QC / CJV / Interdiscipline	5		28-Jan-19	01-Feb-19	40	l :Cover: Plant Buildings + QC / CJV: /:Interdiscipline:
GT.80.30.1140	Cover Plant Buildings - Submit Final Foundation Report to CJV	0	0	045140	01-Feb-19	40	◆ Cover Plant Buildings - Submit Final Foundation Report to CJV
GT.80.30.1160	Cover Plant Buildings - CJV Document Processing	5	-	04-Feb-19	08-Feb-19	40 40	Cover Plant Buildings - CJV Document Processing
GT.80.30.1170 GT.80.30.1150	Cover Plant Buildings - Submit Final Foundation Report to CDOT	10	10	11-Feb-19	08-Feb-19 22-Feb-19	40	◆ Çover Plant Buildings - Submit Final Foundation Report to CDOT Cover Plant Buildings - CDOT Review / Acceptance
GT.80: Tunnel Area, Ventilation	Cover Plant Buildings - CDOT Review / Acceptance	116		03-Nov-17	19-Apr-18	1106	
GT.80.10.1000	Ventilation Building and Plenum - Geotech Fieldwork / Lab Analysis	45		03-Nov-17	10-Jan-18	254	
a	Total and Total						
■ GT.80.10.1010	Ventilation Building and Plenum - Encroachment Permit	10	10	03-Nov-17	16-Nov-17	254	1 Ventilation Building and Plenum - Encroadhment Permit
GT.80.10.1020	Ventilation Building and Plenum - Utility Clearance	10	10	03-Nov-17	16-Nov-17	254	🗓 Ventilátíon Building and Plenum - Útílity Clearance
GT.80.10.1030	Ventilation Building and Plenum - Field Exploration	10	10	17-Nov-17	04-Dec-17	254	🗓 Ventilation Building and Plenum - Field Exporation
GT.80.10.1040	Ventilation Building and Plenum - Lab Testing	20	20	28-Nov-17	26-Dec-17	254	☐: Ventilation:Building and Plenium: Lab Testing
GT.80.10.1050	Ventilation Building and Plenum - Analysis	20		12-Dec-17	10-Jan-18	254	Uentilation Building and Plenum - Analysis
GT.80.10.1060	Ventilation Building and Plenum - Prepare Geotechnical Tech Memo	5	5	19-Dec-17	26-Dec-17	1187	🗓 Ventilation Building and Plenum - Prepare Geotechnical Tech Memo
- CT 90 00 1000	Ventilation Duilding and Diagrams Foundation Description	70	76	04 1 10	10 4 10	05.4	1/Acadilata D.000 A.4-A.0 Diagna, A.4-B. Diagna, A.
GT.80.20.1000	Ventilation Building and Plenum - Foundation Report	76		04-Jan-18	19-Apr-18	254	Véntilation Búilding árid Plenum + Found átion Réport
☐ GT.80.20.1010	Ventilation Building and Plenum - Prepare Preliminary Draft Foundation Report	15	15	04-Jan-18	24-Jan-18	254	🛽 Ventilation Building and Plenum - Prepare Preliminary Draft Foundation Report
GT.80.20.1040	Ventilation Building and Plenum - QC / CJV / Interdiscipline	5	5	25-Jan-18	31-Jan-18	254	I Ventilation Building and Plenum - QC / CJV / Interdscipline
GT.80.20.1050	Ventilation Building and Plenum - Finalize Draft Foundation Report	5		01-Feb-18	07-Feb-18	254	I Ventilation Building and Plenum - Finalize Draft; Foundation Report
■ GT.80.20.1060	Ventilation Building and Plenum - Submit Draft Foundation Report to CJV	0	0		07-Feb-18	254	
GT.80.20.1070	Ventilation Building and Plenum - CJV Document Processing	5		08-Feb-18	14-Feb-18	254	I. Ventilation Building and Plenum - CJV/Document Processing
■ GT.80.20.1080	Ventilation Building and Plenum - Submit Draft Foundation Report to CDOT	0	0		14-Feb-18	254	♦ Ventilation Building and Plenum - Submit Draft/Foundation Report:to CDOT
aining Lavel of Effect	Demaining Work						
aining Level of Effort	Remaining Work	CENT	TRΔ	I 70			Central 70
al Level of Effort	Critical Remaining Work		e 241 of 3				Front Range

	Activity Name	Orgl Dur Re	em Dur	Start	Finish	Total Float	2017 2018 2019 2020 2021 2022 2023 20
GT.80.20.1090	Ventilation Building and Plenum - CDOT Review - Draft Fdn. Report	15	15	15-Feb-18	07-Mar-18	254	
GT.80.20.1100	Ventilation Building and Plenum - Comment Resolution Meeting (Optional)	1	1 (08-Mar-18	08-Mar-18	254	:I Ventilation Building;and Plenum:-:Comment Resolution Meeting (Optional)
GT.80.30.1000	Ventilation Building and Plenum - Address CDOT Comments	5	5 (09-Mar-18	15-Mar-18	254	II Ventilation Building and Plenum - Address CDOT Comments
GT.80.30.1010	Ventilation Building and Plenum - Finalize Foundation Report	5		16-Mar-18	22-Mar-18	254	■
GT.80.30.1040	Ventilation Building and Plenum - QC / CJV / Interdiscipline	5		23-Mar-18	29-Mar-18	254	+
GT.80.30.1050	Ventilation Building and Plenum - Submit Final Foundation Report to CJV	0	0	23-IVIAI-10		254	
	<u> </u>			00 May 40	29-Mar-18		
GT.80.30.1060	Ventilation Building and Plenum - CJV Document Processing	5		30-Mar-18	05-Apr-18	254	
GT.80.30.1070	Ventilation Building and Plenum - Submit Final Foundation Report to CDOT	0	0		05-Apr-18	254	
GT.80.30.1080	Ventilation Building and Plenum - CDOT Review / Acceptance	10		06-Apr-18	19-Apr-18	254	# h i i i i i i i i i i i i i i i i i i
Cover MEP Systems				09-Aug-18	01-May-19	342	<u> </u>
_	al / Electrical / Plumbing (MEP)	185	185 (09-Aug-18	01-May-19	68	<u> </u>
Tunnel / Cover Mechan	nical / Electrical / Plumbing (MEP) - Preliminary (30% Level) Plan Package	63	63 (09-Aug-18	06-Nov-18	19	4
FT.21.10.1000	Tunnel Cover MEP Design Plans - 30% Design	63	63 (09-Aug-18	06-Nov-18	19	Tuhnel Cover MEP Design Plans -30% Design
FT.21.10.1010	Tunnel Cover MEP - Preliminary 30% Design	30	30	09-Aug-18	20-Sep-18	19	🖶 Tunnel Cover MEP - Preliminary 30% Design
FT.21.10.1020	Tunnel Cover MEP - Preliminary 30% Plan Package	5	5 2	21-Sep-18	27-Sep-18	19	It Tunnet Cover: MEP - Prelliminary 30% Plan Package:
FT.21.10.1030	Tunnel Cover MEP - QC / CJV / Interdiscipline	5	5 2	28-Sep-18	04-Oct-18	19	I :Tuhnel Cover MEP - QC / C.JV / Interdiscipline
FT.21.10.1060	Tunnel Cover MEP - Finalize	3	3	05-Oct-18	09-Oct-18	19	10: Tunnel Cover MEP - Finalize
FT.21.10.1070	Tunnel Cover MEP - Preliminary (30% Level) Plan Package Submittal	0	0		09-Oct-18	19	╣┆┆┆┆┆┆┆┆┆┆┆┆┆┆┆┆┆┆┆┆┆┆┆┆┆┆┆┆┆┆┆┆┆┆┆┆┆
FT.21.10.1080	Tunnel Cover MEP - CJV Document Processing	5	5	10-Oct-18	16-Oct-18	19	Tunnel Cover MEP - CJV Document Processing
FT.21.10.1090	Tunnel Cover MEP - Submit Preliminary (30% Level) Plan Package to CDOT	0	0	10 000 10	16-Oct-18	19	<u> </u>
FT.21.10.1100	Tunnel Cover MEP - C DOT Review - 30%	15	15	17-Oct-18	06-Nov-18	19	☐ Tunnel Cover MEP - CDQT Review - 30%
FT.21.10.1110	Tunnel Cover MEP - Comment Resolution Meeting (Optional)	1		06-Nov-18	06-Nov-18	19	J. Tjunnel Cover MEP - Comment Resolution Meeting (Optional)
Tunnel / Cover Mechan				10-Oct-18	29-Jan-19	89	4
FT.21.20.1000	Tunnel Cover MEP - 100% Design		76	10-Oct-18	29-Jan-19	89	- J. 1. 1. 1. 1. 1. 1. 1. 1. 1. 1. 1. 1. 1.
FT.21.20.1020	Tunnel Cover MEP - Public Utility Coordination	76	76	10-Oct-18	29-Jan-19	89	Tunnel Çover MEP-Public Utility Coʻordin ation
FT.21.20.1010	Tunnel Cover MEP - Prepare 100% Design	35	35	10-Oct-18	29-Nov-18	19	□ Tunnel Cover MEP - Prépare 100% Design
FT.21.20.1030	Tunnel Cover MEP - Drawing Production (CADD)	30	30	17-Oct-18	29-Nov-18	19	☐ Tunnel Cover MEP - Drawing Production (CADD)
FT.21.20.1040	Tunnel Cover MEP - Design Revisions	15	15 (07-Nov-18	29-Nov-18	19	☐ :Tunnel Cover MEP - Design Revisions
FT.21.20.1050	Tunnel Cover MEP - Special Provisions			14-Nov-18	29-Nov-18	19	
FT.21.20.1060	Tunnel Cover MEP - 100% Plan Package	5		30-Nov-18	06-Dec-18	19	+
FT.21.20.1090	Tunnel Cover MEP - QC / CJV / Interdiscipline	5		07-Dec-18	13-Dec-18	19	-
FT.21.20.1100	Tunnel Cover MEP - Final Design	5		14-Dec-18	20-Dec-18	19	▋
FT.21.20.1110	Tunnel Cover MEP - Submit Final (100% Level) Plan Package to CJV	0	0	14-060-10	20-Dec-18	19	-
		_					1
FT.21.20.1120	Tunnel Cover MEP - C.J. Document Processing	5		21-Dec-18	28-Dec-18	89	It :Tunnel Caver, MEP; CJV ; Document; Processing
FT.21.20.1130	Tunnel Cover MEP - Submit Final (100% Level) Plan Package to CDOT	0	0		28-Dec-18	89	
FT.21.20.1140	Tunnel Cover MEP - CDOT Review - 100%	15	15	31-Dec-18	21-Jan-19	89	☐ Turinel Cover:MEP- CDOT:Review + 100%:
FT.21.20.1150	Tunnel Cover MEP - Comment Resolution Meeting (Mandatory)	1	1 :	22-Jan-19	22-Jan-19	89	II. Turinel Cover MEP: Comment Resoution Meeting (Mandatory)
FT.21.20.1160	Tunnel Cover MEP - C DO T Comment Incorporation / Disposition	5	5	23-Jan-19	29-Jan-19	89	If :Tunnel Cover MEP-:CDOT Comment Incorporation / Disposition
Tunnel / Cover Mechan	nical / Electrical / Plumbing (MEP) - Release for Construction (RFC)	73	73	21-Jan-19	01-May-19	68	
FT.21.30.1010	Tunnel Cover MEP - Release for Construction (RFC)			21-Jan-19	01-May-19	68	Tunnel Cover MEP - Release for Construction (RFC)
FT.21.30.1020	Tunnel Cover MEP - Public Utility Coordination			21-Jan-19	01-May-19	68	
FT.21.30.1000	Tunnel Cover MEP - Design/Drawings Revisions	10		21-Jan-19	01-Feb-19	89	
FT.21.30.1000	Tunnel Cover MEP - Update Special Provisions	5		28-Jan-19	01-Feb-19	89	
	Tunnel Cover MEP - RFC Documents	3			06-Feb-19	89	┫
FT.21.30.1040		5		04-Feb-19			
FT.21.30.1070	Tunnel Cover MEP - QC / CJV / Interdiscipline	5		07-Feb-19	13-Feb-19	89	
FT.21.30.1080	Tunnel Cover MEP - Finalize RFC Package	5		15-Mar-19	21-Mar-19	68	
FT.21.30.1090	Tunnel Cover MEP - Release for Construction (RFC) Submittal to CJV	0	0		21-Mar-19	68	
FT.21.30.1100	Tunnel Cover MEP - CJV Document Processing	5	5 2	22-Mar-19	28-Mar-19	68	■
FT.21.30.1110	Tunnel Cover MEP - Release for Construction (RFC) Submittal to CDOT	0	0		28-Mar-19	68	→ Tunnel Cover MEP - Release for Construction (RFC) Submittal to CDQT
■ FT.21.30.1120	Tunnel Cover MEP - CDOT Review - RFC	15	15 2	29-Mar-19	18-Apr-19	68	□ Tùnhèl Cover MEP- CDOT Review - RFC
FT.21.30.1130	Tunnel Cover MEP - Comment Resolution Meeting	1		19-Apr-19	19-Apr-19	68	
Remaining Level of Effort	Remaining Work	A=1:-					
		CENT	I KA	L 70			Central 70
Actual Level of Effort	Critical Remaining Work		e 242 of 3				Front Range
Actual Work •	◆ Milestone	•					
		I ASK TIIT	ter: All Act	uviues			Mobility Group

Activity ID

						Float 20	ji si la	201	
FT.21.30.1140	Tunnel Cover MEP - Acceptance	0	0		19-Apr-19	71	7 17 1 14	11111	▼ Tunnel Cover MEP - Acceptance
FT.21.30.1150	Tunnel Cover MEP - C DOT Comment Incorporation / Disposition	5	5	22-Apr-19	26-Apr-19	68			I: Tunnel:Cover:MEP C:DO:T:Comment;Incorporation / Disposition;
	ramio coro me			/ po	20 / 10				
FT.21.30.1160	Tunnel Cover MEP - Final RFC Package	5	5	25-Apr-19	01-May-19	68			I :Tunnel Cover MEP -: Final R.F.C. Rabkage
FT.21.30.1170	Tunnel Cover MEP - RFC Documents to Field	0	0		01-May-19	68			♦ Tunnel Cover MEP - RFC Documents to Field
Tunnel / Cover Area, Cover N		78	78	30-Nov-18	21-Mar-19	68			
P3.21.30-1160	Cover Design Baseline Report - Draft	50	50	30-Nov-18	11-Feb-19	76			Cover Design Baseline Report: - Draft
P3.21.30-1160	Cover Design Baseline Report - Prepare Draft	20	20	30-Nov-18	28-Dec-18	68			Gover Design Baseline Report - Prepare Draft
P3.21.30-1280						76			☐ :Fire System:Rerformance:Report -: Prépare: Draft
	Fire System Performance Report - Prepare Draft	20	20	30-Nov-18	28-Dec-18	76	+	-	
P3.21.30-1300	Emergency Response Plan - Prepare Draft	20	20	30-Nov-18	28-Dec-18				☐ Emergency Response Plan - Prepare Draft
P3.21.30-1170	Cover Design Baseline Report - QC / CJV / Interdiscipline	5	5	31-Dec-18	07-Jan-19	76			Cover Design Baseline Report - QC/ CJV / Interdiscipline
P3.21.30-1230	Cover Design Baseline Report - Finalize Draft	5	5	08-Jan-19	14-Jan-19	76			I Cover Design Baseline Report - Finalize Draft
P3.21.30-1180	Cover Design Baseline Report - Draft Submittal	0	0		14-Jan-19	76			♦ Cover Design Baseline Report:-Draft Submittal
P3.21.30-1240	Cover Design Baseline Report - CJV Document Processing	5	5	15-Jan-19	21-Jan-19	76			II. Cover Design Baseline Report - CJV Document Processing
P3.21.30-1250	Cover Design Baseline Report - Submit to CDOT	0	0		21-Jan-19	76			Cover Design:Baseline:Report - Submit to CDOT
P3.21.30-1190	Cover Design Baseline Report - CDOT Review - RFC	15	15	22-Jan-19	11-Feb-19	76			🔲 Cover Design Baseline Report - CDOT Review - RFC
P3.21.30-1200	Cover Design Baseline Report - Comment Resolution Meeting (Optional)	1	1	11-Feb-19	11-Feb-19	76			II. Cover Design Baseline Report: - Comment Resolution Meeting (Optional)
P3.21.30-1320	Cover Design Baseline Report - Final	28	28	12-Feb-19	21-Mar-19	68			Cover Design Baseline Report - Final
P3.21.30-1270	Cover Design Baseline Report - Comment Incorporation / Dispostion	10	10	12-Feb-19	25-Feb-19	76			::::::::::::::::::::::::::::::::::::::
								11111	
P3.21.30-1370	Fire System Performance Report - Prepare Final	15	15	12-Feb-19	04-Mar-19	76			: ☐ : Fire System Performance: Report - Prepare: Final
P3.21.30-1380	Emergency Response Plan - Prepare Final	15	15	12-Feb-19	04-Mar-19	76			□ : Emergency:Response: Plan :- Prepare Final:
P3.21.30-1330	Cover Design Baseline Report - Prepare Final	15	15	22-Feb-19	14-Mar-19	68			□ Cover Design Baseline Report - Prepare Final
P3.21.30-1340	Cover Design Baseline Report - Final Submittal	0	0		14-Mar-19	68			♦ Cover Design Baseline Report - Final Submittal
P3.21.30-1350	Cover Design Baseline Report - CJV Document Processing	5	5	15-Mar-19	21-Mar-19	68			I Cover Design Baseline Report - CJV Document Processing
P3.21.30-1310	Cover Design Baseline Report - Aceptance	0	0		21-Mar-19	68	+++++	++++	♦ Cover Design Baseline Report - Acceptance
P3.21.30-1360	Cover Design Baseline Report - Submit to CDOT	0	0		21-Mar-19	68			◆ Cover Design Baseline Report - Submit to CDOT
Tunnel / Cover Area, MEP Co	·	70	70	31-Dec-18	08-Apr-19	359			
P3.21.30-1390	MEP Commissioning Test Plan - Draft	50	50	31-Dec-18	11-Mar-19	359			MEP Commissioning Test Plan - Draft
		20	20	31-Dec-18	28-Jan-19	359			☐ MEP Commissioning Test Plan - Prepare Draft
P3.21.30-1490	MEP Commissioning Test Plan - Prepare Draft		-					-}	
P3.21.30-1400	MEP Commissioning Test Plan - QC / CJV / Interdiscipline	5	5	29-Jan-19	04-Feb-19	359			MEP Cammissioning Test Plan - QC / CJV / Interdiscipline:
P3.21.30-1460	MEP Commissioning Test Plan - Finalize Draft	5	5	05-Feb-19	11-Feb-19	359			MEP Commissioning Test Plan - Finalize Draft
P3.21.30-1410	MEP Commissioning Test Plan - Draft Submittal	0	0		11-Feb-19	359			● MEP Commissioning Test Plan - Draft Submittal
P3.21.30-1470	MEP Commissioning Test Plan - CJV Document Processing	5	5	12-Feb-19	18-Feb-19	359			MEP Commissioning Test Plan - CJV Document Processing
P3.21.30-1480	MEP Commissioning Test Plan - Submit to CDOT	0	0		18-Feb-19	359			♦ MEP Commissioning Test Plan - Submit to CDOT
P3.21.30-1420	MEP Commissioning Test Plan - CDOT Review - RFC	15	15	19-Feb-19	11-Mar-19	359			□ MEP Commissioning Test; Plan - CDOT; Review + RFC
P3.21.30-1430	MEP Commissioning Test Plan - Comment Resolution Meeting (Optional)	1	1	11-Mar-19	11-Mar-19	359			::::::::::::::::::::::::::::::::::::::
P3.21.30-1540	MEP Commissioning Test Plan - Final	20	20	12-Mar-19	08-Apr-19	359		11111	
P3.21.30-1500	MEP Commissioning Test Plan - Comment Incorporation / Dispostion	10	10	12-Mar-19	25-Mar-19	359		11111	☐ MEP Commissioning Test Plan - Comment Incorporation / Dispostion
P3.21.30-1550	MEP Commissioning Test Plan - Prepare Final	15	15	12-Mar-19	01-Apr-19	359			i i i i i i i i i i i i i i i i i i i
P3.21.30-1560	MEP Commissioning Test Plan - Final Submittal	0	0		01-Apr-19	359		11111	♦ MEP Commissioning Test Plan + Final Submittal
P3.21.30-1570	MEP Commissioning Test Plan - CJV Document Processing	5	5	02-Apr-19	08-Apr-19	359			MEP Commissioning Test Plan - CJV Document Processing:
P3.21.30-1530	MEP Commissioning Test Plan - Acceptance	0	0		08-Apr-19	359			♦ MEP Commissioning Test Plan - Acceptance
P3.21.30-1580	MEP Commissioning Test Plan - Submit Report to CDOT	0	0		08-Apr-19	359			MEP Commissioning Test Plan - Submit Report to CDOT
	onal Design Specification (FDS)	70	70	23-Aug-18	03-Dec-18	139			
P3.21.30-1590	MEP Functional Design Specification - Draft	50	50	23-Aug-18	01-Nov-18	139			MEP Functional Design Specification - Draft
P3.21.30-1690	MEP Functional Design Specification - Prepare Draft	20	20	23-Aug-18	20-Sep-18	19			MEP Functional Design Specification - Prepare Draft
P3.21.30-1600	MEP Functional Design Specification - QC / CJV / Interdiscipline	5	5	21-Sep-18	27-Sep-18	19			MEP:Functional Design Specification - QC//CJV / Interdiscipline
P3.21.30-1660	MEP Functional Design Specification - GC / CoV / Interdiscipline	5	5	28-Sep-18	04-Oct-18	19			MEP Functional Design Specification - Finalize Draft;
		-	-	20-3ep-10					
P3.21.30-1610	MEP Functional Design Specification - Draft Submittal	0	0	05.0.1.10	04-Oct-18	19	. - - - - - - - - -		◆ MEP Functional Design Specification - Draft Submittal
P3.21.30-1670	MEP Functional Design Specification - CJV Document Processing	5	5	05-Oct-18	11-Oct-18	139			1 MEP Functional Design Specification - CJV Document Processing
= D0 01 00 1000	MED Functional Desire Constitution Colors (Constitution Colors)				44.0 -1.40	100			Note that a plant of the late
P3.21.30-1680	MEP Functional Design Specification - Submit to CDOT	0	0	100:15	11-Oct-18	139			MEP Functional Design Specification - Submit to CDOT
P3.21.30-1620	MEP Functional Design Specification - CDOT Review - RFC	15	15	12-Oct-18	01-Nov-18	139			□ MEP Functional Design Specification - CDOT Review - RFC
P3.21.30-1630	MEP Functional Design Specification - Comment Resolution Meeting (Optional)	1	1	01-Nov-18	01-Nov-18	139			I:MEP, Functional Design Specification - Comment Resolution Meeting: (Optional)
P3.21.30-1720	MEP Functional Design Specification - Final	20	20	02-Nov-18	03-Dec-18	139			MEP Functional Design Specification - Final
P3.21.30-1700	MEP Functional Design Specification - Comment Incorporation / Dispostion	10	10	02-Nov-18	15-Nov-18	139			□: MEP Functional Design Specification - Comment Incorporation / Dispostion

◆ Milestone

Page 243 of 399 TASK filter: All Activities





	Activity Name	Orgl Dur		ur Start	Finish	Total Float 2	
■ P3.21.30-1730	MEP Functional Design Specification - Prepare Final	15	15	02-Nov-18	26-Nov-18	139	US 1 J J A J J A J J A J J A J J J J J J J
P3.21.30-1740	MEP Functional Design Specification - Final Submittal	0	0	02 1101 10	26-Nov-18	139	MEP: Functional Design Specification - Final Submitted
P3.21.30-1750	MEP Functional Design Specification - CJV Document Processing	5	5	27-Nov-18	03-Dec-18	139	MEP Functional Design Specification: -: CJV Dodument: Processing
	g the state of the						
P3.21.30-1710	MEP Functional Design Specification- Acceptance	0	0		03-Dec-18	139	◆ MEP Functional Design Specification- Addeptance
P3.21.30-1760	MEP Functional Design Specification - Submit Pavement Design Report to	0	0		03-Dec-18	139	♦ MEP Functional Design Specification - Submit Pavement Design Report to CDOT
	CDOT						
Tunnel / Cover Area, Require	ements Traceability Matrix (RTM)	53	53	31-Dec-18	14-Mar-19	68	
P3.21.30-1770	Requirements Traceability Matrix (RTM)	53	53	31-Dec-18	14-Mar-19	68	Requirements Triaceability Matrix (RTM)
P3.21.30-1870	Requirements Traceability Matrix (RTM) - Prepare Draft	20	20	31-Dec-18	28-Jan-19	68	🔲 :Requinements Traceability:Matrix (RTM) - Prepare Draft:
P3.21.30-1780	Requirements Traceability Matrix (RTM) - QC / CJV / Interdiscipline	5	5	29-Jan-19	04-Feb-19	68	II. Requirements Traceab lity, Matrix/(RTM):-QC / CJV / Interdiscipline
P3.21.30-1840	Requirements Traceability Matrix (RTM) - Finalize	3	3	05-Feb-19	07-Feb-19	68	1 Requirements Traceability Matrix (RTM):- Finalize
P3.21.30-1790	Requirements Traceability Matrix (RTM) - Draft Pavement Design Report	0	0		07-Feb-19	68	♦ Requirements Traceability Matrix (RTM): - Draft Pavement Design Report Submittal
	Submittal						
P3.21.30-1850	Requirements Traceability Matrix (RTM) - CJV Document Processing	5	5	08-Feb-19	14-Feb-19	68	II Réquiréments Tracéability Matrix (RTM) - ÇJV;Document Processing:
P3.21.30-1860	Requirements Traceability Matrix (RTM) - Submit Pavement Design Report to	0	0		14-Feb-19	68	: : : : : : : : : : : : : : : : : : :
	CDOT						
P3.21.30-1800	Requirements Traceability Matrix (RTM) - CDOT Review - RFC	15	15	15-Feb-19	07-Mar-19	68	□ Requirements Traceability Matrix(RTM) - CDOT Review - RFC
P3.21.30-1810	Requirements Traceability Matrix (RTM) - Comment Resolution Meeting	1	1	07-Mar-19	07-Mar-19	68	l Requirements Traceability Matrix (RTM) - Comment Resolution Meeting (Optional)
	(Optional)		_				
P3.21.30-1880	Requirements Traceability Matrix (RTM) - Comment Incorporation / Dispostion	5	5	08-Mar-19	14-Mar-19	68	 II Requirements Traceab îtity Matrix (RTM) - Comment Incorporation / Dispostion
— Do 01 00 1000	Dan in an arte Tura a le ille Matrix (DTM) DTM A acceptance				14 May 10		
P3.21.30-1920	Requirements Traceability Matrix (RTM) - RTM Acceptance	0	0	05.0 17	14-Mar-19	770	♠ Réquirements Traceability Matrix (RTM) - RTM Acceptance
Tunnel / Cover Structures	THO.	478	478	25-Sep-17	12-Aug-19	7/3	
S1.11B - Clayton Street over		162	162	25-Sep-17	14-May-18	0	
	ver I70 - Structural Concept Reports / Plans	50	50	25-Sep-17	05-Dec-17	5	
S1.11B-1000	S1.11.B - Clayton - Structural Concept Reports / Plans	50	50	25-Sep-17	05-Dec-17	5	S1.11.B: Clayton - Structural Concept Reports / Plans
S1.11B-1010	S1.11.B - Clayton - Conceptual Design / Layout	10	10	25-Sep-17	06-Oct-17	2	0 S1.11 B Clayton - Conceptual Design / Layout
S1.11B-1030	S1.11.B - Clayton - Roadway Alignment / Profile	2	2	27-Sep-17	28-Sep-17	13	(S1.11.B - Clayton - Roadway Alignment / Profile
S1.11B-1040	S1.11.B - Clayton - Concept Report	5	5	09-Oct-17	13-Oct-17	2	II. \$1,11,BClayton - Concept Report
S1.11B-1050	S1.11.B - Clayton - Concept Plans	5	5	09-Oct-17	13-Oct-17	2	II S1.11:B - Clayton - Concept Plans
S1.11B-1020	S1.11.B - Clayton - Preliminary Geotechnical Report	5	5	11-Oct-17	17-Oct-17	0	II S1.11\B - Clayton - Preliminary Géotechnical/Report
S1.11B-1060	S1.11.B - Clayton - Prepare Concept Package	2	2	18-Oct-17	19-Oct-17	0	II S1.11.B - Cláyton - Přepáre Comoept Package
S1.11B-1090	S1.11.B - Clayton - QC / CJV / Interdiscipline	5	5	20-Oct-17	26-Oct-17	0	II S1.11.B - Clayton - QO / QJV / Interdiscipline
S1.11B-1100	S1.11.B - Clayton - Finalize Structural Concept Reports / Plans	3	3	27-Oct-17	31-Oct-17	0	I :S1:11.B- Clayton - Finalize Structural Concept Reports / Plans
S1.11B-1110	S1.11.B - Clayton - Submit Structural Concept Reports and Plans to CJV	0	0		31-Oct-17	0	. ♦ S1:11.B - Clayton - Submit Structural Concept Reports and Plans to CJV
S1.11B-1120	S1.11.B - Clayton - CJV Document Processing	5	5	01-Nov-17	07-Nov-17	8	I S1:11:B:- Clayton - CJV: Document Processing
S1.11B-1130	S1.11.B - Clayton - Submit Structural Concept Reports and Plans to CDOT	0	0		10-Nov-17	5	♦ \$1.11.B - Clayton - Submit Structural Concept Reports and Plans to CDOT
S1.11B-1140	S1.11.B - Clayton - CDOT Review - Structural Concept	15	15	13-Nov-17	05-Dec-17	5	S1: 11 B:- Clayton - CDOT Review:-Structural Concept:
S1.11B-1150	S1.11.B - Clayton - Comment Resolution Meeting (Optional)	1	1	05-Dec-17	05-Dec-17	5	S1.11.B - Clayton - Comment Resolution Meeting (Optional)
	ver I70 - Preliminary (30% Level) Plan Package	46	46	27-Sep-17	01-Dec-17	8	
S1.11B-2000	S1.11.B - Clayton - 30% Design	46	46	27-Sep-17	01-Dec-17	8	S1;11.B- Clayton - 30% Design
S1.11B-2010	S1.11.B - Clayton - Preliminary 30% Plan Package	17	17	27-Sep-17	19-Oct-17	11	□: S1.11.B - Clayton: Preliminary 30% Plan Package:
S1.11B-2020	S1.11.B - Clayton - QC / CJV / Interdiscipline	5	5	20-Oct-17	26-Oct-17	11	. II S1.:11.B Clayton -:QC /:CJV / Interdiscipline
S1.11B-2050	S1.11.B - Clayton - Finalize	3	3	27-Oct-17	31-Oct-17	11	S1:11.B- Clayton - Finalize
S1.11B-2060	S1.11.B - Clayton - Preliminary (30% Level) Plan Package Submittal	0	0		31-Oct-17	11	♦ S1:11.B- Clayton - Préliminary (30% Level)Plan Package Submittal
21117							
S1.11B-2070	S1.11.B - Clayton - CJV Document Processing	5	5	01-Nov-17	07-Nov-17	11	S1.11.B- Clayton - CJV Document Processing
S1.11B-2080	S1.11.B - Clayton - Submit Preliminary (30% Level)Plan Package to CDOT	0	0		10-Nov-17	8	♦ \$1.11;B - Olayton - Submit Preliminary (30% Level) Plan Package to CDOT:
- 01 11P 2222	04.44 B. 61.4. GBGT B. 1. 6577			40.1: :=	04.5		
S1.11B-2090	S1.11.B - Clayton - CDOT Review - 30%	13	13	13-Nov-17	01-Dec-17	8	□ S1:11.B- Clayton - CDOT Review- 30%
S1.11B-2100	S1.11.B - Clayton - Comment Resolution Meeting (Optional)	1	1	01-Dec-17	01-Dec-17	8	I S1:11.B- Clayton - Comment Resolution Meeting (Optional)
	over I70 - Final (100% Level) Plan Package	80	80	01-Nov-17	26-Feb-18	0	
S1.11B-3000	S1.11.B - Clayton - 100% Design	80	80	01-Nov-17	26-Feb-18	0	S1:11.B - Clayton - 100% Design
■ S1.11B-3010	S1.11.B - Clayton - Roadway Geometry Check	3	3	01-Nov-17	03-Nov-17	0	I S1:11.B- Clayton - Roadway Geometry Check
S1.11B-3020	S1.11.B - Clayton - Final Geotechnical Report	10	10	01-Nov-17	14-Nov-17	13	🛮 \$1.11;B - Clayton - Final Geotechnical Report
S1.11B-3030	S1.11.B - Clayton - Superstructure Design	25	25	06-Nov-17	12-Dec-17	0	□ S1.11;BClayton - Superstructure Design
S1.11B-3040	S1.11.B - Clayton - Substructure Design	20	20	06-Nov-17	05-Dec-17	5	:□ S1: 11.B;- Clayton - Substructure;Design
-tata at a contact Fig. :	Democratica Word						
· ·	Remaining Work	CEN	JTR	AL 70			Central 70
al Level of Effort	Critical Remaining Work						
al Work ♦ ♦	Milestone		age 244				Front Range
•		TASK	tilter: A	II Activities			Mobility Group





	Activity Name	Orgi Dui	Rem Dui	r Start	Finish	Float 201	7 2018 2019 2020 2021 2022 2023
■ S1.11B-3050	S1.11.B - Clayton - Foundation Design	20	20	06-Nov-17	05-Dec-17	5	1 9 1 14 1 14 1 14 1 14 1 1
S1.11B-3060	S1.11.B - Clayton - Drawing Production (CADD)	20	20	13-Nov-17	12-Dec-17	0	S1.11:B - Clayton - Drawing Production (CADD):
S1.11B-3070	S1.11.B - Clayton - Internal 60% Design Package	0	0		12-Dec-17	0	S1.11.B - Clayton - Internal 60% Design Package
S1.11B-3080	S1.11.B - Clayton - Independent Design Check	10	10	13-Dec-17	27-Dec-17	0	St.:11.B - Clayton - Independent Design Check
						0	1
S1.11B-3090	S1.11.B - Clayton - Design Revisions	15	15	14-Dec-17	05-Jan-18	0	🔲 \$1,11.B Clayton - Design Revisions
S1.11B-3100	S1.11.B - Clayton - Drawing Revisions (CADD)	15	15	14-Dec-17	05-Jan-18	0	□ S1;11.B;-Clayton - Drawing Revisions (CADD)
S1.11B-3110	S1.11.B - Clayton - Special Provisions	10	10	21-Dec-17	05-Jan-18	0	☐ S1:11.B- Clayton - Special Provisions
S1.11B-3120	S1.11.B - Clayton - Comment Resolution Meeting	1	1	28-Dec-17	28-Dec-17	0	I S1.11.B - Clayton - Comment Resolution Meeting
■ S1.11B-3130	S1.11.B - Clayton - Final Bridge Drainage Memo	3	3	03-Jan-18	05-Jan-18	5	I S1:11.B - Clayton - Final Bridge Drainage Memo
S1.11B-3140	S1.11.B - Clayton - 100% Plan Package	5	5	08-Jan-18	12-Jan-18	0	I S1.11.B - Clayton - 100% Plan Package
			-		19-Jan-18		
S1.11B-3170	S1.11.B - Clayton - QC / CJV / Interdiscipline	5	5	15-Jan-18			II: S1.11;B - Clayton - QC / CJV / Interdiscipline
S1.11B-3180	S1.11.B - Clayton - Final Design	5	5	22-Jan-18	26-Jan-18	0 :	IL Sil.11.B - Clayton,∹Final;Design
S1.11B-3190	S1.11.B - Clayton - Submit Final (100% Level) Plan Package to CJV	0	0		26-Jan-18	0	♦ S1:11.B - Clayton:-Submit Final (100% Level) Plan Package to CJV
■ S1.11B-3200	S1.11.B - Clayton - CJV Document Processing	5	5	29-Jan-18	02-Feb-18	0	I S1:11.B:- Clayton - CJV Document Processing
S1.11B-3210	S1.11.B - Clayton - Submit Final (100% Level) Plan Package to CDOT	0	0		02-Feb-18	0	♦ S1:11.B- Clayton - Submit Final (100% Lével) Plan Package to CDOT
S1.11B-3220	S1.11.B - Clayton - CDOT Review - 100%	15	15	05-Feb-18	23-Feb-18	0	□ Sj.jii.B - Clayton - CDOT Review - 100%
S1.11B-3230	S1.11.B - Clayton - Comment Resolution Meeting (Mandatory)	1	1	26-Feb-18	26-Feb-18	0	I S1,11.B - Clayton - Comment;Resolution Meeting (Mandatory)
		-				0	i St.tt.p. Gayun Gumen, resultion meeting (manuatory)
	over I70 - Release for Construction (RFC)	60	60	20-Feb-18	14-May-18	0	
S1.11B-4010	S1.11.B - Clayton - Release for Construction (RFC)	60	60	20-Feb-18	14-May-18	0	S1.11;B-Clayton - Release for Construction (RFC):
S1.11B-4000	S1.11.B - Clayton - Design/Drawings Revisions	10	10	20-Feb-18	05-Mar-18	0	■ S1:11.B - Clayton - Design/Drawings Revisions
S1.11B-4020	S1.11.B - Clayton - Update Special Provisions	5	5	27-Feb-18	05-Mar-18	0	I S1,11 B - Clayton - Update Special Provisions
S1.11B-4030	S1.11.B - Clayton - RFC Documents	3	3	06-Mar-18	08-Mar-18	0	I S1.11.B Clayton - RFC Documents
S1.11B-4060	S1.11.B - Clayton - QC / CJV / Interdiscipline	5	5	09-Mar-18	15-Mar-18	0	II S1:11;B - Clayton - QC / CJV / Interdiscipline
S1.11B-4070	S1.11.B - Clayton - Finalize RFC Package	13	13	16-Mar-18	03-Apr-18	0	□ S1:11.B - Clayton - Finalize RFC Package
S1.11B-4080	S1.11.B - Clayton - Release for Construction (RFC) Submittal to CJV	0	0	TO-IVIAI-TO	03-Apr-18	0	◆ S1.11.B- Clayton - Release for Construction (RFC) Submittal to CJV
		_					
S1.11B-4090	S1.11.B - Clayton - CJV Document Processing	5	5	04-Apr-18	10-Apr-18	0	S1.11.B - Clayton - CJV Document Prodessing
S1.11B-4100	S1.11.B - Clayton - Release for Construction (RFC) Submittal to CDOT	0	0		13-Apr-18	0	♦ \$1.11 B - Clayton - Release for Construction (RFC) Submittal to CDOT
S1.11B-4110	S1.11.B - Clayton - CDOT Review - RFC	15	15	16-Apr-18	04-May-18	0	📮 S1:11.B- Clayton - CDOT Review - RFC
S1.11B-4120	S1.11.B - Clayton - Comment Resolution Meeting	1	1	07-May-18	07-May-18	0	I S1.11.B⊱ Clayton - Comment Resolution Meeting
■ S1.11B-4130	S1.11.B - Clayton - Acceptance	0	0		07-May-18	0	♦ S1,11.B- Clayton - Acceptance
S1.11B-4140	S1.11.B - Clayton - Final	5	5	08-May-18		-	II \$1.11\B -\ Clayton - Final
	,			UO-IVIAY- 10	-		
S1.11B-4150	S1.11.B - Clayton - RFC Documents to Field	0	0		14-May-18		♦ S1.11,B - Clayton - RFC Doduments to Field
WT1.CV - Cover - North and		162	162	27-Sep-17	16-May-18	197	
	and Center Walls - Structural Concept Reports / Plans	61	61	27-Sep-17	22-Dec-17	207	
■ W1.24.2250	Cover North & Center Walls - Structural Concept Reports / Plans	61	61	27-Sep-17	22-Dec-17	207	Cover North & Center Walls - Structural Concept; Reports / Plans
■ W1.24.2240	Cover North & Center Walls - Roadway Alignment / Profile	2	2	27-Sep-17	28-Sep-17	210	t :Cover:North & Center:Walls - RoadwayAlignment / Profile
■ W1.24.2230	Cover North & Center Walls - Preliminary Geotechnical Report	5	5	11-Oct-17	17-Oct-17	197	II. Cover North: & Center Walls: Preliminary Geotechnical Report
W1.24.2220	Cover North & Center Walls - Conceptual Design / Layout	3	3	13-Oct-17	17-Oct-17	197	II. Cover North:& Center Walls - Conceptual Design/ Layout
W1.24.2200	Cover North & Center Walls - Concept Plans	5	5	18-Oct-17	24-Oct-17	197	Cover North & Center Walls - Concept Plans
	·	-	-				1
W1.24.2210	Cover North & Center Walls - Concept Report	5	5	18-Oct-17	24-Oct-17	197	II, Cover North & Center Walls - Concept Report
■ W1.24.2190	Cover North & Center Walls - Prepare Concept Package	11	11	25-Oct-17	08-Nov-17	197	D. Cover, North & Center, Walls - Prepare Concept Package:
■ W1.24.2160	Cover North & Center Walls - QC / CJV / Interdiscipline	5	5	09-Nov-17	15-Nov-17	207	II. Cover North: & Center Walls:- QC / CJV / Interdiscipline
■ W1.24.1910	Cover North & Center Walls - Finalize Structural Concept Reports / Plans	5	5	16-Nov-17	22-Nov-17	207	II Cover North & Center Walls - Finalize Structural Concept Reports / Plans
■ W1.24.2150	Cover North & Center Walls - Submit Structural Concept Reports and Plans to CJV	0	0		22-Nov-17	207	◆ Cover North & Center Walls - Submit Structural Concept Reports and Plans to CJV
■ W1.24.1750	Cover North & Center Walls - CJV Document Processing	5	5	27-Nov-17	01-Dec-17	207	□ Cover North & Center Walls - CJV Document Processing
W1.24.1740	Cover North & Center Walls - Submit Structural Concept Reports and Plans to	0	0		01-Dec-17	207	◆ Gover North & Center Walls - Submit Structural Concept Reports and Plans to CDOT
	CDOT						
■ W1.24.2140	Cover North & Center Walls - CDOT Review	15	15	04-Dec-17	22-Dec-17	207	□ Cover North & Center Walls - CDOT Review
■ W1.24.2120	Cover North & Center Walls - Comment Resolution Meeting (Optional)	1	1	22-Dec-17	22-Dec-17	207	I, Cover North & Center Walls - Comment Resolution Meeting (Optional)
WT1 CV - Cover North o	and Center Walls - Preliminary (30% Level) Plan Package	45	45	19-Oct-17	22-Dec-17	107	
			-			197	100,100,000,000,000,000,000,000,000,000
W1.24.2130	Cover North & Center Walls - 30% Design	45	45	19-Oct-17	22-Dec-17	197	Cover North & Center Walls - 30% Design
■ W1.24.2110	Cover North & Center Walls - Preliminary 30% Plan Package	15	15	19-Oct-17	08-Nov-17	197	□ : Cover, North & Center, Walls + Preliminary 30% Plan Package
W1.24.2100	Cover North & Center Walls - QC / CJV / Interdiscipline	5	5	09-Nov-17	15-Nov-17	197	:II Covler North'& Center Walls:- QC / CJV / Interdiscipline
	Cover North & Center Walls - Finalize	5	5	16-Nov-17	22-Nov-17	197	II Cover North & Center Walls - Finalize

Critical Remaining Work Milestone

Actual Work

Page 245 of 399 TASK filter: All Activities





Activity ID		Activity Name	Orgl Dur	Rem Dur	Start	Finish	Total Float 20	017 2018 2019 2020 2021 2022 2023 2024
								717
	■ W1.24.2090	Cover North & Center Walls - Preliminary (30% Level) Plan Package Submittal	0	0		22-Nov-17	197	♦ Cover North & Center Walls - Preliminary (30% Level)Plan Package;Submittal
	■ W1.24.1700	Cover North & Center Walls - CJV Document Processing	5	5	27-Nov-17	01-Dec-17	197	Cover North & Center; Walls + CJV; Document Processing
	W1.24.1650	Cover North & Center Walls - Submit Preliminary (30% Level)Plan Package to CDOT	0	0		01-Dec-17	197	◆ Cover: North & Center: Walls - Submit Preliminary (30% Level) Plan Package to CDOT:
	W1.24.2080	Cover North & Center Walls - CDOT Review	15	15	04-Dec-17	22-Dec-17	197	☐ Cover North & Center Walls -: CDOT Review
	W1.24.2070	Cover North & Center Walls - Comment Resolution Meeting (Optional)	1	1	22-Dec-17	22-Dec-17	197	Il Cover North & Center Walls - Comment Resolution Meeting (Optional)
	WT1 CV - Cover - North an	nd Center Walls - Final (100% Level) Plan Package	62	62	18-Dec-17	15-Mar-18	197	
	W1.24.2060	Cover North & Center Walls - 100% Design	62	62	18-Dec-17	15-Mar-18	197	Cover North & Center Walls - 100% Design
	W1.24.2000	Cover North & Center Walls - Prepare 100% Design	15	15	18-Dec-17	09-Jan-18	197	Cover North & Center Walls - Prepare 100% Design
	W1.24.1090 W1.24.2040	Cover North & Center Walls - Frepare 100% Besign Cover North & Center Walls - Final Geotechnical Report	5	5	26-Dec-17	09-Jan-18	197	Cover North & Center Walls - Final Geotechnical Report
	W1.24.2040 W1.24.2050	Cover North & Center Walls - Roadway Geometry Check	3	3	26-Dec-17	28-Dec-17	199	Cover North & Center:Walls - Roadway:Gebmetry:Check
	W1.24.2030	Cover North & Center Walls - Indadway Geometry Oneck Cover North & Center Walls - Internal 60% Design Package	0	0	20-060-17	09-Jan-18	197	Cover North & Center Walls - Internal 60% Design Package
	W1.24.2020	Cover North & Center Walls - Independent Design Check	5	5	10-Jan-18	16-Jan-18	197	1 Cover North & Center Walls - Independent Design Check
	W1.24.2010	Cover North & Center Walls - Comment Resolution Meeting	1	1	17-Jan-18	17-Jan-18	197	Cover North & Center Walls - Comment Resolution Meeting:
	W1.24.1990	Cover North & Center Walls - Drawing Revisions (CADD)	3	3	22-Jan-18	24-Jan-18	197	I. Cover North & Center Walls - Drawing Revisions (CADD):
	W1.24.2000	Cover North & Center Walls - Design Revisions	3	3	22-Jan-18	24-Jan-18	197	I Cover North & Center Walls - Design Revisions
	W1.24.1980	Cover North & Center Walls - Special Provisions	2	2	23-Jan-18	24-Jan-18	197	l' Cover North & Center Walls - Special Provisions
	W1.24.1970	Cover North & Center Walls - 100% Plan Package	5	5	25-Jan-18	31-Jan-18	197	Cover North & Center Walls - 100% Plan Package
	W1.24.1940	Cover North & Center Walls - QC / CJV / Interdiscipline	5	5	01-Feb-18	07-Feb-18	197	Cover North & Center Walls - QC/ CJV / Interdiscipline
	W1.24.1930	Cover North & Center Walls - Final Design Package	5	5	08-Feb-18	14-Feb-18	197	Cover North & Center Walls:- Final Design Package
	W1.24.1920	Cover North & Center Walls - Submit Final (100% Level) Plan Package to CJV	0	0		14-Feb-18	197	♦ Cover North:& Center Walls:- Submit Final (100% Level) Plan Package to:CJV
	W1.24.1680	Cover North & Center Walls - CJV Document Processing	5	5	15-Feb-18	21-Feb-18	197	Cover North & Center Walls - CJV Document Processing
	W1.24.1640	Cover North & Center Walls - Submit Final (100% Level) Plan Package to CDOT	0	0		21-Feb-18	197	◆ Cover North & Center Walls - Submit Final (100% Level) Plan Package to CDOT
	W1.24.1900	Cover North & Center Walls - CDOT Review	15	15	22-Feb-18	14-Mar-18	197	☐ Cover North & Center Walls - CDOT Review
	W1.24.1890	Cover North & Center Walls - Comment Resolution Meeting (Mandatory)	1	1	15-Mar-18	15-Mar-18	197	I Cover North & Center Walls - Comment Resolution Meeting (Mandatory)
	WT1.CV - Cover - North an	nd Center Walls - Release for Construction (RFC)	49	49	09-Mar-18	16-May-18	197	
	W1.24.1760	Cover North & Center Walls - Release for Construction (RFC)	49	49	09-Mar-18	16-May-18	197	Cover North & Center Walls:- Release for Construction (RFC)
	W1.24.1880	Cover North & Center Walls - Design/Drawings Revisions	10	10	09-Mar-18	22-Mar-18	197	☐: Cover North & Center Walls:-Design/Drawings:Revisions
	■ W1.24.1870	Cover North & Center Walls - Update Special Provisions	5	5	16-Mar-18	22-Mar-18	197	Cover North & Center Walls: -!Update Special:Provisions:
	W1.24.1860	Cover North & Center Walls - RFC Documents	3	3	23-Mar-18	27-Mar-18	197	Cover North & Center Walls - RFC Documents
	W1.24.1660	Cover North & Center Walls - QC / CJV / Interdiscipline	5	5	28-Mar-18	03-Apr-18	197	Cover North & Center Walls - QC / CJV / Interdiscipline
	■ W1.24.1830	Cover North & Center Walls - Finalize RFC Package	5	5	04-Apr-18	10-Apr-18	197	J Cover North & Center Walls - Finalize RFC Package
	W1.24.1820	Cover North & Center Walls - Release for Construction (RFC) Submittal to CJV	0	0		10-Apr-18	197	◆ Cover North & Center Walls - Release for Construction (RFC) Submittal to CJV
	W 1.24.1670	Cover North & Center Walls - CJV Document Processing	5	5	11-Apr-18	17-Apr-18	197	I; Cover North: & Center Walls: - CJV Document Processing
	W1.24.1630	Cover North & Center Walls - Release for Construction (RFC) Submittal to CDOT	0	0		17-Apr-18	197	♦ Cover North & Center Walls:- Release for Construction (RFC) Submittal to CDOT
	W 1.24.1810	Cover North & Center Walls - CDOT Review	15	15	18-Apr-18	08-May-18	197	☐ Cover North & Center Walls - CDOT Review
	W1.24.1800	Cover North & Center Walls - Comment Resolution Meeting	1	1	09-May-18	09-May-18	197	I Cover North & Center Walls - Comment Resolution Meeting
	W 1.24.1790	Cover North & Center Walls - Acceptance	0	0		09-May-18	197	◆ Cover North & Center Walls - Acceptance
	W 1.24.1780	Cover North & Center Walls - Final	5	5	10-May-18	16-May-18	197	II Covier North & Center Walls- Final
	W 1.24.1770	Cover North & Center Walls - RFC Documents to Field	0	0		16-May-18	197	Covier North & Center Walls- RFC Documents to Field
	S1.23 - N46th Ave Overhang -		177	177	25-Sep-17	05-Jun-18	320	
		- Fillmore to Milwaukee - Structural Concept Reports / Plans	63	63	25-Sep-17	22-Dec-17	320	N46th OH Fillmore to Milwaukee - Structural Concept Reports / Plans
	ST.11.10.1020	N46th OH Fillmore to Milwaukee - Structural Concept Reports / Plans	63	63	25-Sep-17	22-Dec-17	320	
	ST.11.10.1030	N46th OH Fillmore to Milwaukee - Roadway Alignment / Profile	2	2	25-Sep-17	26-Sep-17	343	l∮N46th OH;Fillmore∣to Milwaukee⊱ Roadway Alignment / Profile
	ST.11.10.1040	N46th OH Fillmore to Milwaukee - Conceptual Design / Layout	10	10	25-Sep-17	06-Oct-17	330	II N46th¦OH Fillmore to Milwaukee ∹Conceptual Design:/ Layout
	ST.11.10.1060	N46th OH Fillmore to Milwaukee - Concept Report	5	5	09-Oct-17	13-Oct-17	330	II N46th OH Fillmore to Milwaukee - Concept Report
	ST.11.10.1070	N46th OH Fillmore to Milwaukee - Concept Plans	5	5	09-Oct-17	13-Oct-17	330	II N46th OH Fillmore to Milwaukee - Concept Plans
	ST.11.10.1050	N46th OH Fillmore to Milwaukee - Preliminary Geotechnical Report	5	5	11-Oct-17	17-Oct-17	328	II: N46th OH Fillmore to Milwaukee - Preliminary Geotechnical Report
	ST.11.10.1080	N46th OH Fillmore to Milwaukee - Prepare Concept Package	2	2	18-Oct-17	19-Oct-17	328	I: N46th OH Fillmore to Milwaukee : Prepare Concept Package:
	ST.11.10.1140	N46th OH Fillmore to Milwaukee - QC / CJV / Interdiscipline	5	5	20-Oct-17	26-Oct-17	328	N46th OH; Fillmbre; to Milwaukee; - QC; / CUV / Interdiscipline;
	ST.11.10.1160	N46th OH Fillmore to Milwaukee - Finalize Structural Concept Reports / Plans	3	3	27-Oct-17	31-Oct-17	328	I N46th OH Fillmore to Milwaukee - Finalize Structural Concept Reports / Plans
Rem	naining Level of Effort	Remaining Work	OC1	ITD	NI 70			A *** Control 70
	•	Critical Remaining Work	CEI	N I K	AL 70			© Central 70
		Milestone	Pa	age 246 o	f 399			Front Range
ACIU	JAI VV UIT	WINGSTOLIC	TASK	filter: All	Activities			Mobility Group

Activity II	D		Activity Name	Orgl Dur	Rem Dur	Start	Finish	Total Float 20	
		ST.11.10.1170	N46th OH Fillmore to Milwaukee - Submit Structural Concept Reports and Plans to CJV	0	0		31-Oct-17	328	J S J J J A J A J J J J
		ST.11.10.1190	N46th OH Fillmore to Milwaukee - CJV Document Processing	5	5	01-Nov-17	07-Nov-17	336	II : N46th; OH Fillmore to Milwaukee -: CJV :Document: Processing
		ST.11.10.1210	N46th OH Fillmore to Milwaukee - Submit Structural Concept Reports and Plans to CDOT	0	0		01-Dec-17	320	♦ N46th OH Fillmore to Milwaukee:- Submit Structural Concept Reports and Plans to CDOT
		ST.11.10.1230	N46th OH Fillmore to Milwaukee - CDOT Review - Structural Concept	15	15	04-Dec-17	22-Dec-17	320	🖫 N#8th OH:Fillmore to Milwaukee - CDOT Review - Structural:Concept
		ST.11.10.1250	N46th OH Fillmore to Milwaukee - Comment Resolution Meeting (Optional)	1	1	22-Dec-17	22-Dec-17	320	I: N46th OH:Fillmore to Milwaukee - Comment Resolution Meeting (Optional)
		S1.XX.X - N46th Overhang	- Fillmore to Milwaukee - Preliminary (30% Level) Plan Package	63	63	25-Sep-17	22-Dec-17	321	
		ST.11.10.1000	N46th OH Fillmore to Milwaukee - 30% Design	63	63	25-Sep-17	22-Dec-17	321	N46th OH/Fillmore to Milwaukee + 30% Design
		ST.11.10.1010	N46th OH Fillmore to Milwaukee - Preliminary 30% Plan Package	15	15	25-Sep-17	13-Oct-17	339	📵 N46th ОН Fillmore to Milwaukee - Preliminary 30% Plan Package
		ST.11.10.1090	N46th OH Fillmore to Milwaukee - QC / CJV / Interdiscipline	5	5	16-Oct-17	20-Oct-17	339	I. N46th OH Fillmore to Milwaukee - QC / CJV / Interdiscipline
		ST.11.10.1150	N46th OH Fillmore to Milwaukee - Finalize	5	5	23-Oct-17	27-Oct-17	339	I N46th OH:Fillmore to Milwaukee⊢ Finalize
		ST.11.10.1180	N46th OH Fillmore to Milwaukee - Preliminary (30% Level)Plan Package Submittal	0	0		27-Oct-17	339	♦ N46th OH Fillmore to Milwaukee - Preliminary (30% Level)Plan Package Submittal
		ST.11.10.1200	N46th OH Fillmore to Milwaukee - CJV Document Processing	5	5	30-Oct-17	03-Nov-17	339	I N46th;QH Fillmore to Milwaukee; -;CJV Document;Pracessing
		ST.11.10.1220	N46th OH Fillmore to Milwaukee - Submit Preliminary (30% Level)Plan Package to CDOT	0	0		01-Dec-17	321	♦ N46th OH Fillmore to Milwaukee:- Submit Préliminary (30% Level)Plan Package to CDOT
		ST.11.10.1240	N46th OH Fillmore to Milwaukee - CDOT Review - 30%	15	15	04-Dec-17	22-Dec-17	321	🖫: N46th OH:Fillmore tα Milwaukee + CDOT Review - 30%:
		ST.11.10.1260	N46th OH Fillmore to Milwaukee - Comment Resolution Meeting (Optional)	1	1	22-Dec-17	22-Dec-17	321	II N46th OH Fillmóre to Milwaukee - Comment Résolution Meeting (Optional)
		S1.XX.X - N46th Overhang	- Fillmore to Milwaukee - Final (100% Level) Plan Package	100	100	01-Nov-17	26-Mar-18	320	
		ST.11.20.1000	N46th OH Fillmore to Milwaukee - 100% Design	100	100	01-Nov-17	26-Mar-18	320	N46th OH/Fillmore/to Milwaukee - 100% Design
		ST.11.20.1010	N46th OH Fillmore to Milwaukee - Roadway Geometry Check	3	3	01-Nov-17	03-Nov-17	328	I N46th QH Fillmore to Milwaukee - Roadway Geometry Check
		ST.11.20.1020	N46th OH Fillmore to Milwaukee - Final Geotechnical Report	10	10	01-Nov-17	14-Nov-17	341	□: N46th OH Fillmore to Milwaukee - Final Geotechnicat Report
		ST.11.20.1030	N46th OH Fillmore to Milwaukee - Superstructure Design	25	25	06-Nov-17	12-Dec-17	328	: N46th OH Fillmare to:Milwaukee - Superstructure:Design
		ST.11.20.1040	N46th OH Fillmore to Milwaukee - Substructure Design	20	20	06-Nov-17	05-Dec-17	333	□ N46th:OH Fillmore to Milwaukee - Substructure Design
		ST.11.20.1050	N46th OH Fillmore to Milwaukee - Foundation Design	20	20	06-Nov-17	05-Dec-17	333	□ N46th OH Fillmore to Milwaukee - Foundation Design
		ST.11.20.1060	N46th OH Fillmore to Milwaukee - Drawing Production (CADD)	20	20	13-Nov-17	12-Dec-17	328	🗇 N46th OH Filmore to Milwaukee - Drawing Production (САОО)
		ST.11.20.1070	N46th OH Fillmore to Milwaukee - Internal 60% Design Package	0	0		12-Dec-17	328	N46th OH Fillmore to Milwaukee - Internal 60% Design Package
		ST.11.20.1080	N46th OH Fillmore to Milwaukee - Independent Design Check	10	10	26-Dec-17	09-Jan-18	320	N46th OH Fillmore to Milwaukee - Independent Design Check
		ST.11.20.1090	N46th OH Fillmore to Milwaukee - Design Revisions	15	15	27-Dec-17	17-Jan-18	320	□ N46th OH Fillmore to Milwaukee - Design Revisions
		ST.11.20.1100	N46th OH Fillmore to Milwaukee - Drawing Revisions (CADD)	15	15	27-Dec-17	17-Jan-18	320	N46th OH Fillmore to Milwaukee - Drawing Revisions (CADD)
		ST.11.20.1110	N46th OH Fillmore to Milwaukee - Special Provisions	10	10	04-Jan-18	17-Jan-18	320	N46th OH Fillmore to Milwaukee - Special Provisions
		ST.11.20.1120	N46th OH Fillmore to Milwaukee - Comment Resolution Meeting	1	1	10-Jan-18	10-Jan-18	320	I N46th OH Fillmore to Milwaukee - Comment Resolution Meeting
		ST.11.20.1130	N46th OH Fillmore to Milwaukee - Final Bridge Drainage Memo	3	3	15-Jan-18	17-Jan-18	325	I. N46th OH Fillmóre to Milwaukee - Final Bridge Drainage Memo
		ST.11.20.1140	N46th OH Fillmore to Milwaukee - 100% Plan Package	5	5	18-Jan-18	24-Jan-18	320	I N46th OH Fillmore to Milwaukee - 100% Plan Package
		ST.11.20.1170	N46th OH Fillmore to Milwaukee - QC / CJV / Interdiscipline	5	5	25-Jan-18	31-Jan-18	320	I N46th OH Fillmore; to Mitwaukee; -QC/CuV / Interdiscipline
		ST.11.20.1180	N46th OH Fillmore to Milwaukee - Final Design	17	17	01-Feb-18	23-Feb-18	320	☑ N46th OH Fillmore to Milwaukee Final Design
		ST.11.20.1190	N46th OH Fillmore to Milwaukee - Submit Final (100% Level) Plan Package to CJV	0	0		23-Feb-18	320	♦ N46th OH: Fillmore:to Milwaukee - Submit: Final: (100% Level): Plan Package to CUV
		ST.11.20.1200	N46th OH Fillmore to Milwaukee - CJV Document Processing	5	5	26-Feb-18	02-Mar-18	320	N46th OH Fillmore to Milwaukeel - CUV Document Processing
		ST.11.20.1210	N46th OH Fillmore to Milwaukee - Submit Final (100% Level) Plan Package to CDOT	0	0		02-Mar-18	320	◆ N46th OH Fillmore to Milwaukee - Submit Final (100% Level) Plan Package to CDOT
		ST.11.20.1220	N46th OH Fillmore to Milwaukee - CDOT Review - 100%	15	15	05-Mar-18	23-Mar-18	320	☐ N46th OH Fillmore to Milwaukee - CDOT Review - 100%
		ST.11.20.1230	N46th OH Fillmore to Milwaukee - Comment Resolution Meeting (Mandatory)	1	1	26-Mar-18	26-Mar-18	320	l' N46th OH Fillmore to Milwaukee - Comment Resolution Meeting (Mandatory)
		S1.XX.X - N46th Overhang	- Fillmore to Milwaukee - Release for Construction (RFC)	55	55	20-Mar-18	05-Jun-18	320	
		ST.11.30.1000	N46th OH Fillmore to Milwaukee - Release for Construction (RFC)	55	55	20-Mar-18	05-Jun-18	320	N46th OH Fillmore to Miwaukee⊹ Release for Construction (RFC)
		ST.11.30.1010	N46th OH Fillmore to Milwaukee - Design/Drawings Revisions	10	10	20-Mar-18	02-Apr-18	320	II N46th OH Fillmore to M∣lwaµkee - Design/Drawings Revisions
		ST.11.30.1020	N46th OH Fillmore to Milwaukee - Update Special Provisions	5	5	27-Mar-18	02-Apr-18	320	N46th OH Fillmore to Milwaukee - Update Special Provisions:
		ST.11.30.1030	N46th OH Fillmore to Milwaukee - RFC Documents	3	3	03-Apr-18	05-Apr-18	320	I N46th;OH Fillmore to Milwaukee;-;RFC;Documents:
		ST.11.30.1060	N46th OH Fillmore to Milwaukee - QC / CJV / Interdiscipline	5	5	06-Apr-18	12-Apr-18	320	1 N46th OH Fillmare to:Milwaukee -: QC / CJV:/ Interdiscipline
		ST.11.30.1070	N46th OH Fillmore to Milwaukee - Finalize RFC Package	11	11	13-Apr-18	27-Apr-18	320	☐ N46th OH Fillmore to Milwaukee - Finalize RFC Package:
П		ST.11.30.1080	N46th OH Fillmore to Milwaukee - Release for Construction (RFC) Submittal to CJV	0	0		27-Apr-18	320	♦ N46th OH Fillmore to Milwaukee - Release for Construction (RFC) Submittal to CJV
	Romaini	ing Level of Effort	Remaining Work	<u> </u>					
		ŭ		CEV	ITR/	AL 70			© Central 70
			Critical Remaining Work						Front Range
	Actual W	Vork ♦ ♦ I	Milestone		ige 247 o	Activities			
L				IASK	mter: All	ACIIVILIES			Mobility Group

N46th OH Fillmore to Milwaukee - CJV Document Processing N46th OH Fillmore to Milwaukee - Release for Construction (RFC) Submittal to CDOT N46th OH Fillmore to Milwaukee - CDOT Review - RFC N46th OH Fillmore to Milwaukee - Comment Resolution Meeting N46th OH Fillmore to Milwaukee - Acceptance N46th OH Fillmore to Milwaukee - Final N46th OH Fillmore to Milwaukee - RFC Documents to Field Clayton St. to Fillmore St Clayton to Fillmore - Structural Concept Reports / Plans N46th OH Clayton to Fillmore - Structural Concept Reports / Plans N46th OH Clayton to Fillmore - Roadway Alignment / Profile N46th OH Clayton to Fillmore - Preliminary Geotechnical Report N46th OH Clayton to Fillmore - Preliminary Geotechnical Report N46th OH Clayton to Fillmore - Concept Report N46th OH Clayton to Fillmore - Concept Plans N46th OH Clayton to Fillmore - Prepare Concept Package N46th OH Clayton to Fillmore - Prepare Concept Package N46th OH Clayton to Fillmore - Prepare Concept Reports / Plans N46th OH Clayton to Fillmore - Submit Structural Concept Reports and Plans to CJV N46th OH Clayton to Fillmore - CJV Document Processing N46th OH Clayton to Fillmore - Submit Structural Concept Reports and Plans to CDOT N46th OH Clayton to Fillmore - Submit Structural Concept Reports and Plans to CDOT N46th OH Clayton to Fillmore - Submit Structural Concept Reports and Plans to CDOT	5 0 15 1 0 5 0 162 49 49 2 10 5 5 5 2 5 3 0	5 0 15 1 0 5 0 162 49 49 2 10 5 5 5 2 5 3	30-Apr-18 07-May-18 29-May-18 30-May-18 30-Nov-17 03-Nov-17 03-Nov-17 03-Nov-17 17-Nov-17 17-Nov-17 28-Nov-17 30-Nov-17 17-Dec-17	04-May-18 04-May-18 25-May-18 29-May-18 29-May-18 05-Jun-18 05-Jun-18 16-Jan-18 16-Jan-18 16-Jan-17 16-Nov-17 16-Nov-17 27-Nov-17 27-Nov-17 29-Nov-17 11-Dec-17 11-Dec-17 18-Dec-17 12-Dec-17	Float 20 320 320 320 320 320 320 320 320 320 3	I N46th OH Fillmore to Milwaukee: - CDOT Review - REC I N46th OH Fillmore to Milwaukee: - CDOT Review - REC I N46th OH Fillmore to Milwaukee: - CDOT Review - REC I N46th OH Fillmore to Milwaukee: - Release for Construction (RFC) Submittal:to CDOT III N46th OH Fillmore to Milwaukee: - Release for Construction (RFC) Submittal:to CDOT III N46th OH Fillmore to Milwaukee: - Comment Resolution: Meeting: II N46th OH Fillmore to Milwaukee: - RFC: Documents to Field II N46th OH Clayton to Fillmore - Structural Concept Reports / Plans II N46th OH Clayton to Fillmore: - Readway: Alignment / Profile II N46th OH Clayton to Fillmore: - Concepting Peports / Plans II N46th OH Clayton to Fillmore: - Preliminary: Geotechnical Report: II N46th OH Clayton to Fillmore: - Concept: Report II N46th OH Clayton to Fillmore: - Concept: Report II N46th OH Clayton to Fillmore: - Concept: Plans II N46th OH Clayton to Fillmore: - Concept: Plans II N46th OH Clayton to Fillmore: - Prepare: Concept: Plans II N46th OH Clayton to Fillmore: - Prepare: Concept: Plans II N46th OH Clayton to Fillmore: - Prepare: Concept: Reports / Plans II N46th OH Clayton to Fillmore: - Prepare: Concept: Reports / Plans II N46th OH Clayton to Fillmore: - Submit Structural Concept: Reports / Plans II N46th OH Clayton to Fillmore: - Fire Review: Structural Concept: Reports / Plans II N46th OH Clayton to Fillmore: - Submit Structural Concept: Reports / Plans (Plans to CJV)
N46th OH Fillmore to Milwaukee - Release for Construction (RFC) Submittal to CDOT N46th OH Fillmore to Milwaukee - CDOT Review - RFC N46th OH Fillmore to Milwaukee - Comment Resolution Meeting N46th OH Fillmore to Milwaukee - Acceptance N46th OH Fillmore to Milwaukee - Final N46th OH Fillmore to Milwaukee - RFC Documents to Field Clayton St. to Fillmore St. Clayton to Fillmore - Structural Concept Reports / Plans N46th OH Clayton to Fillmore - Structural Concept Reports / Plans N46th OH Clayton to Fillmore - Roadway Alignment / Profile N46th OH Clayton to Fillmore - Conceptual Design / Layout N46th OH Clayton to Fillmore - Preliminary Geotechnical Report N46th OH Clayton to Fillmore - Concept Report N46th OH Clayton to Fillmore - Concept Plans N46th OH Clayton to Fillmore - Prepare Concept Package N46th OH Clayton to Fillmore - Prepare Concept Reports / Plans N46th OH Clayton to Fillmore - Finalize Structural Concept Reports / Plans N46th OH Clayton to Fillmore - Submit Structural Concept Reports and Plans to CJV N46th OH Clayton to Fillmore - CJV Document Processing N46th OH Clayton to Fillmore - Submit Structural Concept Reports and Plans to CDOT	0 15 1 0 5 0 162 49 49 2 10 5 5 5 2 5 3 0	0 15 1 0 5 0 162 49 49 2 10 5 5 5 2 5 3	07-May-18 29-May-18 30-May-18 30-Nov-17 03-Nov-17 03-Nov-17 03-Nov-17 17-Nov-17 17-Nov-17 28-Nov-17 30-Nov-17	04-May-18 25-May-18 29-May-18 29-May-18 05-Jun-18 05-Jun-18 16-Jan-18 16-Jan-18 06-Nov-17 16-Nov-17 27-Nov-17 27-Nov-17 29-Nov-17 11-Dec-17 11-Dec-17	320 320 320 320 320 320 306 310 310 319 306 316 306 306 306 306 306 306 306 30	N46th OH Fillmore to Milwaukee - Release for Construction (RFC) Submittal to CDOT N46th OH Fillmore to Milwaukee - CDOT Review - RFC I N46th OH Fillmore to Milwaukee - Comment Resolution Meeting: N46th OH Fillmore to Milwaukee - Acceptance N46th OH Fillmore to Milwaukee - RFC Documents to Field N46th OH Clayton to Fillmore of Milwaukee - RFC Documents to Field N46th OH Clayton to Fillmore - Structural Concept Reports / Plans 1 N46th OH Clayton to Fillmore - Roadway Alignment / Profile N46th OH Clayton to Fillmore - Conceptual Design / Layout N46th OH Clayton to Fillmore - Preliminary Geotechnical Report N46th OH Clayton to Fillmore - Concept Report N46th OH Clayton to Fillmore - Concept Plans N46th OH Clayton to Fillmore - Prepare Concept Package N46th OH Clayton to Fillmore - Submit Structural Concept Reports / Plans N46th OH Clayton to Fillmore - Finalize Structural Concept Reports / Plans N46th OH Clayton to Fillmore - Submit Structural Concept Reports of Plans N46th OH Clayton to Fillmore - Submit Structural Concept Reports of Plans
CDOT N46th OH Fillmore to Milwaukee - CDOT Review - RFC N46th OH Fillmore to Milwaukee - Comment Resolution Meeting N46th OH Fillmore to Milwaukee - Acceptance N46th OH Fillmore to Milwaukee - Final N46th OH Fillmore to Milwaukee - RFC Documents to Field Clayton St. to Fillmore St. Clayton to Fillmore - Structural Concept Reports / Plans N46th OH Clayton to Fillmore - Structural Concept Reports / Plans N46th OH Clayton to Fillmore - Roadway Alignment / Profile N46th OH Clayton to Fillmore - Conceptual Design / Layout N46th OH Clayton to Fillmore - Preliminary Geotechnical Report N46th OH Clayton to Fillmore - Concept Report N46th OH Clayton to Fillmore - Concept Plans N46th OH Clayton to Fillmore - Prepare Concept Package N46th OH Clayton to Fillmore - Prepare Concept Reports / Plans N46th OH Clayton to Fillmore - Finalize Structural Concept Reports / Plans N46th OH Clayton to Fillmore - Submit Structural Concept Reports and Plans to CJV N46th OH Clayton to Fillmore - CJV Document Processing N46th OH Clayton to Fillmore - Submit Structural Concept Reports and Plans to CDOT	15 1 0 5 0 162 49 49 2 10 5 5 5 2 5 3 0	15 1 0 5 0 162 49 49 2 10 5 5 5 2 5 3	29-May-18 30-May-18 03-Nov-17 03-Nov-17 03-Nov-17 03-Nov-17 17-Nov-17 17-Nov-17 28-Nov-17 30-Nov-17 07-Dec-17	25-May-18 29-May-18 05-Jun-18 05-Jun-18 05-Jun-18 16-Jan-18 16-Jan-18 16-Nov-17 16-Nov-17 09-Nov-17 27-Nov-17 27-Nov-17 29-Nov-17 11-Dec-17 11-Dec-17	320 320 320 320 320 306 310 310 319 306 316 306 306 306 306 306 306 306 30	III N46th OH: Fillmore:to Milwaukee - CDOT Review - RFC I N46th OH: Fillmore:to Milwaukee - Comment Resolution Meeting
N46th OH Fillmore to Milwaukee - CDOT Review - RFC N46th OH Fillmore to Milwaukee - Comment Resolution Meeting N46th OH Fillmore to Milwaukee - Acceptance N46th OH Fillmore to Milwaukee - Final N46th OH Fillmore to Milwaukee - RFC Documents to Field - Clayton St. to Fillmore St. - Clayton to Fillmore - Structural Concept Reports / Plans N46th OH Clayton to Fillmore - Structural Concept Reports / Plans N46th OH Clayton to Fillmore - Roadway Alignment / Profile N46th OH Clayton to Fillmore - Conceptual Design / Layout N46th OH Clayton to Fillmore - Preliminary Geotechnical Report N46th OH Clayton to Fillmore - Concept Report N46th OH Clayton to Fillmore - Concept Plans N46th OH Clayton to Fillmore - Prepare Concept Package N46th OH Clayton to Fillmore - Prepare Concept Reports / Plans N46th OH Clayton to Fillmore - Finalize Structural Concept Reports / Plans N46th OH Clayton to Fillmore - Submit Structural Concept Reports and Plans to CJV N46th OH Clayton to Fillmore - CJV Document Processing N46th OH Clayton to Fillmore - Submit Structural Concept Reports and Plans to CDOT	1 0 5 0 162 49 49 2 10 5 5 5 2 5 3 0 5	1 0 5 0 162 49 49 2 10 5 5 5 2 5 3 0	29-May-18 30-May-18 03-Nov-17 03-Nov-17 03-Nov-17 03-Nov-17 17-Nov-17 17-Nov-17 28-Nov-17 30-Nov-17 07-Dec-17	29-May-18 29-May-18 05-Jun-18 05-Jun-18 25-Jun-18 16-Jan-18 16-Jan-18 06-Nov-17 16-Nov-17 09-Nov-17 27-Nov-17 27-Nov-17 29-Nov-17 11-Dec-17 11-Dec-17	320 320 320 320 306 310 310 319 306 316 306 306 306 306 306 306 306 30	
N46th OH Fillmore to Milwaukee - Comment Resolution Meeting N46th OH Fillmore to Milwaukee - Acceptance N46th OH Fillmore to Milwaukee - Final N46th OH Fillmore to Milwaukee - RFC Documents to Field Clayton St. to Fillmore St. Clayton to Fillmore - Structural Concept Reports / Plans N46th OH Clayton to Fillmore - Structural Concept Reports / Plans N46th OH Clayton to Fillmore - Roadway Alignment / Profile N46th OH Clayton to Fillmore - Conceptual Design / Layout N46th OH Clayton to Fillmore - Preliminary Geotechnical Report N46th OH Clayton to Fillmore - Concept Report N46th OH Clayton to Fillmore - Concept Plans N46th OH Clayton to Fillmore - Prepare Concept Package N46th OH Clayton to Fillmore - Prepare Concept Package N46th OH Clayton to Fillmore - Prepare Concept Reports / Plans N46th OH Clayton to Fillmore - Submit Structural Concept Reports and Plans to CJV N46th OH Clayton to Fillmore - CJV Document Processing N46th OH Clayton to Fillmore - Submit Structural Concept Reports and Plans to CDOT	1 0 5 0 162 49 49 2 10 5 5 5 2 5 3 0	1 0 5 0 162 49 49 2 10 5 5 5 2 5 3 0	29-May-18 30-May-18 03-Nov-17 03-Nov-17 03-Nov-17 03-Nov-17 17-Nov-17 17-Nov-17 28-Nov-17 30-Nov-17 07-Dec-17	29-May-18 29-May-18 05-Jun-18 05-Jun-18 25-Jun-18 16-Jan-18 16-Jan-18 06-Nov-17 16-Nov-17 09-Nov-17 27-Nov-17 27-Nov-17 29-Nov-17 11-Dec-17 11-Dec-17	320 320 320 320 306 310 310 319 306 316 306 306 306 306 306 306 306 30	
N46th OH Fillmore to Milwaukee - Acceptance N46th OH Fillmore to Milwaukee - Final N46th OH Fillmore to Milwaukee - RFC Documents to Field Clayton St. to Fillmore St. Clayton to Fillmore - Structural Concept Reports / Plans N46th OH Clayton to Fillmore - Structural Concept Reports / Plans N46th OH Clayton to Fillmore - Roadway Alignment / Profile N46th OH Clayton to Fillmore - Conceptual Design / Layout N46th OH Clayton to Fillmore - Preliminary Geotechnical Report N46th OH Clayton to Fillmore - Concept Report N46th OH Clayton to Fillmore - Concept Plans N46th OH Clayton to Fillmore - Prepare Concept Package N46th OH Clayton to Fillmore - Prepare Concept Reports / Plans N46th OH Clayton to Fillmore - Finalize Structural Concept Reports / Plans N46th OH Clayton to Fillmore - Submit Structural Concept Reports and Plans to CJV N46th OH Clayton to Fillmore - CJV Document Processing N46th OH Clayton to Fillmore - Submit Structural Concept Reports and Plans to CDOT	5 0 162 49 49 2 10 5 5 5 2 5 3 0	5 0 162 49 49 2 10 5 5 5 2 5 3	30-May-18 03-Nov-17 03-Nov-17 03-Nov-17 03-Nov-17 03-Nov-17 17-Nov-17 17-Nov-17 28-Nov-17 30-Nov-17 07-Dec-17	29-May-18 05-Jun-18 05-Jun-18 25-Jun-18 16-Jan-18 16-Jan-18 06-Nov-17 16-Nov-17 09-Nov-17 27-Nov-17 27-Nov-17 29-Nov-17 11-Dec-17 11-Dec-17	320 320 320 306 310 310 319 306 316 306 306 306 306 306 306 306 30	
N46th OH Fillmore to Milwaukee - Final N46th OH Fillmore to Milwaukee - RFC Documents to Field - Clayton St. to Fillmore St Clayton to Fillmore - Structural Concept Reports / Plans N46th OH Clayton to Fillmore - Structural Concept Reports / Plans N46th OH Clayton to Fillmore - Roadway Alignment / Profile N46th OH Clayton to Fillmore - Conceptual Design / Layout N46th OH Clayton to Fillmore - Preliminary Geotechnical Report N46th OH Clayton to Fillmore - Concept Report N46th OH Clayton to Fillmore - Concept Plans N46th OH Clayton to Fillmore - Prepare Concept Package N46th OH Clayton to Fillmore - Prepare Concept Reports / Plans N46th OH Clayton to Fillmore - Finalize Structural Concept Reports / Plans N46th OH Clayton to Fillmore - Submit Structural Concept Reports and Plans to CJV N46th OH Clayton to Fillmore - CJV Document Processing N46th OH Clayton to Fillmore - Submit Structural Concept Reports and Plans to CDOT	5 0 162 49 49 2 10 5 5 5 2 5 3 0	5 0 162 49 49 2 10 5 5 5 2 5 3	03-Nov-17 03-Nov-17 03-Nov-17 03-Nov-17 03-Nov-17 03-Nov-17 17-Nov-17 17-Nov-17 28-Nov-17 30-Nov-17 07-Dec-17	05-Jun-18 05-Jun-18 25-Jun-18 16-Jan-18 16-Jan-18 06-Nov-17 16-Nov-17 09-Nov-17 27-Nov-17 27-Nov-17 29-Nov-17 11-Dec-17 11-Dec-17	320 320 306 310 310 319 306 316 306 306 306 306 306 306 306 30	
N46th OH Fillmore to Milwaukee - RFC Documents to Field - Clayton St. to Fillmore St. - Clayton to Fillmore - Structural Concept Reports / Plans N46th OH Clayton to Fillmore - Structural Concept Reports / Plans N46th OH Clayton to Fillmore - Roadway Alignment / Profile N46th OH Clayton to Fillmore - Conceptual Design / Layout N46th OH Clayton to Fillmore - Preliminary Geotechnical Report N46th OH Clayton to Fillmore - Concept Report N46th OH Clayton to Fillmore - Concept Plans N46th OH Clayton to Fillmore - Prepare Concept Package N46th OH Clayton to Fillmore - QC / CJV / Interdiscipline N46th OH Clayton to Fillmore - Finalize Structural Concept Reports / Plans N46th OH Clayton to Fillmore - Submit Structural Concept Reports and Plans to CJV N46th OH Clayton to Fillmore - CJV Document Processing N46th OH Clayton to Fillmore - Submit Structural Concept Reports and Plans to CDOT	0 162 49 49 2 10 5 5 5 2 5 3 0	0 162 49 49 2 10 5 5 5 2 5 3	03-Nov-17 03-Nov-17 03-Nov-17 03-Nov-17 03-Nov-17 03-Nov-17 17-Nov-17 17-Nov-17 28-Nov-17 30-Nov-17 07-Dec-17	05-Jun-18 25-Jun-18 16-Jan-18 16-Jan-18 06-Nov-17 16-Nov-17 09-Nov-17 27-Nov-17 27-Nov-17 29-Nov-17 11-Dec-17 11-Dec-17	320 306 310 310 319 306 316 306 306 306 306 306 306 306 30	N46th OH Clayton to Fillmore - Structural Concept Reports / Plans I N46th OH Clayton to Fillmore - Roadway Alignment / Profile N46th OH Clayton to Fillmore - Conceptual Design / Layout N46th OH Clayton to Fillmore - Preliminary Geotechnical Report N46th OH Clayton to Fillmore - Concept Report N46th OH Clayton to Fillmore - Concept Report N46th OH Clayton to Fillmore - Concept Report N46th OH Clayton to Fillmore - Prepare Concept Plans N46th OH Clayton to Fillmore - Prepare Concept Rackage N46th OH Clayton to Fillmore - Prinalize Structural Concept Reports / Plans N46th OH Clayton to Fillmore - Finalize Structural Concept Reports / Plans N46th OH Clayton to Fillmore - Submit Structural Concept Reports and Plans to CJV
- Clayton St. to Fillmore St. - Clayton to Fillmore - Structural Concept Reports / Plans N46th OH Clayton to Fillmore - Structural Concept Reports / Plans N46th OH Clayton to Fillmore - Roadway Alignment / Profile N46th OH Clayton to Fillmore - Conceptual Design / Layout N46th OH Clayton to Fillmore - Preliminary Geotechnical Report N46th OH Clayton to Fillmore - Concept Report N46th OH Clayton to Fillmore - Concept Plans N46th OH Clayton to Fillmore - Prepare Concept Package N46th OH Clayton to Fillmore - QC / CJV / Interdiscipline N46th OH Clayton to Fillmore - Finalize Structural Concept Reports / Plans N46th OH Clayton to Fillmore - Submit Structural Concept Reports and Plans to CJV N46th OH Clayton to Fillmore - CJV Document Processing N46th OH Clayton to Fillmore - Submit Structural Concept Reports and Plans to CDOT	162 49 49 2 10 5 5 5 2 5 3 0	162 49 49 2 10 5 5 5 2 5 3 0	03-Nov-17 03-Nov-17 03-Nov-17 03-Nov-17 03-Nov-17 17-Nov-17 17-Nov-17 28-Nov-17 30-Nov-17 07-Dec-17	25-Jun-18 16-Jan-18 16-Jan-18 06-Nov-17 16-Nov-17 09-Nov-17 27-Nov-17 27-Nov-17 29-Nov-17 11-Dec-17 11-Dec-17	306 310 310 319 306 316 306 306 306 306 306 306 306	■ N46th OH Clayton to Fillmore - Structural Concept Reports / Plans I N46th OH Clayton to Fillmore - Roadway Alignment / Profile II N46th OH Clayton to Fillmore - Conceptual Design / Layout II N46th OH Clayton to Fillmore - Preliminary Geotechnical Report II N46th OH Clayton to Fillmore - Concept Report II N46th OH Clayton to Fillmore - Concept Report II N46th OH Clayton to Fillmore - Concept Plans I N46th OH Clayton to Fillmore - Prepare Concept Package II N46th OH Clayton to Fillmore - QC / CJV / Interdiscipline I N46th OH Clayton to Fillmore - Finalize Structural Concept Reports / Plans I N46th OH Clayton to Fillmore - Submit Structural Concept Reports / Plans
- Clayton to Fillmore - Structural Concept Reports / Plans N46th OH Clayton to Fillmore - Structural Concept Reports / Plans N46th OH Clayton to Fillmore - Roadway Alignment / Profile N46th OH Clayton to Fillmore - Conceptual Design / Layout N46th OH Clayton to Fillmore - Preliminary Geotechnical Report N46th OH Clayton to Fillmore - Concept Report N46th OH Clayton to Fillmore - Concept Plans N46th OH Clayton to Fillmore - Prepare Concept Package N46th OH Clayton to Fillmore - QC / CJV / Interdiscipline N46th OH Clayton to Fillmore - Finalize Structural Concept Reports / Plans N46th OH Clayton to Fillmore - Submit Structural Concept Reports and Plans to CJV N46th OH Clayton to Fillmore - CJV Document Processing N46th OH Clayton to Fillmore - Submit Structural Concept Reports and Plans to CDOT	49 49 2 10 5 5 5 2 5 3 0	49 49 2 10 5 5 5 2 5 3 0	03-Nov-17 03-Nov-17 03-Nov-17 03-Nov-17 03-Nov-17 17-Nov-17 17-Nov-17 28-Nov-17 30-Nov-17 07-Dec-17	16-Jan-18 16-Jan-18 06-Nov-17 16-Nov-17 09-Nov-17 27-Nov-17 27-Nov-17 29-Nov-17 06-Dec-17 11-Dec-17	310 319 306 316 306 306 306 306 306 306 306 314	1 N46th OH Clayton to Fillmore - Roadway Alignment / Profile 1 N46th OH Clayton to Fillmore - Conceptual Design / Layout 1 N46th OH Clayton to Fillmore - Preliminary Geotechnical Report 1 N46th OH Clayton to Fillmore - Concept Report 1 N46th OH Clayton to Fillmore - Concept Plans 1 N46th OH Clayton to Fillmore - Prepare Concept Package 1 N46th OH Clayton to Fillmore - QC / C.V/ Interdiscipline 1 N46th OH Clayton to Fillmore - Finalize Structural Concept Reports / Plans 1 N46th OH Clayton to Fillmore - Finalize Structural Concept Reports / Plans 1 N46th OH Clayton to Fillmore - Submit Structural Concept Reports and Plans to CJY
N46th OH Clayton to Fillmore - Structural Concept Reports / Plans N46th OH Clayton to Fillmore - Roadway Alignment / Profile N46th OH Clayton to Fillmore - Conceptual Design / Layout N46th OH Clayton to Fillmore - Preliminary Geotechnical Report N46th OH Clayton to Fillmore - Concept Report N46th OH Clayton to Fillmore - Concept Plans N46th OH Clayton to Fillmore - Prepare Concept Package N46th OH Clayton to Fillmore - QC / CJV / Interdiscipline N46th OH Clayton to Fillmore - Finalize Structural Concept Reports / Plans N46th OH Clayton to Fillmore - Submit Structural Concept Reports and Plans to CJV N46th OH Clayton to Fillmore - CJV Document Processing N46th OH Clayton to Fillmore - Submit Structural Concept Reports and Plans to CDOT	49 2 10 5 5 5 2 5 3 0	49 2 10 5 5 5 2 5 3 0	03-Nov-17 03-Nov-17 03-Nov-17 03-Nov-17 17-Nov-17 17-Nov-17 28-Nov-17 30-Nov-17 07-Dec-17	16-Jan-18 06-Nov-17 16-Nov-17 09-Nov-17 27-Nov-17 27-Nov-17 29-Nov-17 06-Dec-17 11-Dec-17 11-Dec-17	310 319 306 316 306 306 306 306 306 306 306 314	1 N46th OH Clayton to Fillmore - Roadway Alignment / Profile 1 N46th OH Clayton to Fillmore - Conceptual Design / Layout 1 N46th OH Clayton to Fillmore - Preliminary Geotechnical Report 1 N46th OH Clayton to Fillmore - Concept Report 1 N46th OH Clayton to Fillmore - Concept Plans 1 N46th OH Clayton to Fillmore - Prepare Concept Package 1 N46th OH Clayton to Fillmore - QC / C.V/ Interdiscipline 1 N46th OH Clayton to Fillmore - Finalize Structural Concept Reports / Plans 1 N46th OH Clayton to Fillmore - Finalize Structural Concept Reports / Plans 1 N46th OH Clayton to Fillmore - Submit Structural Concept Reports and Plans to CJY
N46th OH Clayton to Fillmore - Roadway Alignment / Profile N46th OH Clayton to Fillmore - Conceptual Design / Layout N46th OH Clayton to Fillmore - Preliminary Geotechnical Report N46th OH Clayton to Fillmore - Concept Report N46th OH Clayton to Fillmore - Concept Plans N46th OH Clayton to Fillmore - Prepare Concept Package N46th OH Clayton to Fillmore - QC / CJV / Interdiscipline N46th OH Clayton to Fillmore - Finalize Structural Concept Reports / Plans N46th OH Clayton to Fillmore - Submit Structural Concept Reports and Plans to CJV N46th OH Clayton to Fillmore - CJV Document Processing N46th OH Clayton to Fillmore - Submit Structural Concept Reports and Plans to CDOT	2 10 5 5 5 2 5 3 0	2 10 5 5 5 2 5 3 0	03-Nov-17 03-Nov-17 03-Nov-17 17-Nov-17 17-Nov-17 28-Nov-17 30-Nov-17 07-Dec-17	06-Nov-17 16-Nov-17 09-Nov-17 27-Nov-17 27-Nov-17 29-Nov-17 06-Dec-17 11-Dec-17	319 306 316 306 306 306 306 306 306 314	1 N46th OH Clayton to Fillmore - Roadway Alignment / Profile 1 N46th OH Clayton to Fillmore - Conceptual Design / Layout 1 N46th OH Clayton to Fillmore - Preliminary Geotechnical Report 1 N46th OH Clayton to Fillmore - Concept Report 1 N46th OH Clayton to Fillmore - Concept Plans 1 N46th OH Clayton to Fillmore - Prepare Concept Package 1 N46th OH Clayton to Fillmore - QC / C.V/ Interdiscipline 1 N46th OH Clayton to Fillmore - Finalize Structural Concept Reports / Plans 1 N46th OH Clayton to Fillmore - Finalize Structural Concept Reports / Plans 1 N46th OH Clayton to Fillmore - Submit Structural Concept Reports and Plans to CJY
N46th OH Clayton to Fillmore - Conceptual Design / Layout N46th OH Clayton to Fillmore - Preliminary Geotechnical Report N46th OH Clayton to Fillmore - Concept Report N46th OH Clayton to Fillmore - Concept Plans N46th OH Clayton to Fillmore - Prepare Concept Package N46th OH Clayton to Fillmore - QC / CJV / Interdiscipline N46th OH Clayton to Fillmore - Finalize Structural Concept Reports / Plans N46th OH Clayton to Fillmore - Submit Structural Concept Reports and Plans to CJV N46th OH Clayton to Fillmore - CJV Document Processing N46th OH Clayton to Fillmore - Submit Structural Concept Reports and Plans to CDOT	10 5 5 5 2 5 3 0 5 0	10 5 5 5 2 5 3 0	03-Nov-17 03-Nov-17 17-Nov-17 17-Nov-17 28-Nov-17 30-Nov-17 07-Dec-17	16-Nov-17 09-Nov-17 27-Nov-17 27-Nov-17 29-Nov-17 06-Dec-17 11-Dec-17 11-Dec-17	306 316 306 306 306 306 306 306 314	I N46th OH Clayton to Fillmore - Conceptual Design / Layout I N46th OH Clayton to Fillmore - Preliminary Geotechnical Report I N46th OH Clayton to Fillmore - Concept Report I N46th OH Clayton to Fillmore - Concept Plans I N46th OH Clayton to Fillmore - Prepare Concept Package I N46th OH Clayton to Fillmore - QC / C.W./ Interdiscipline I N46th OH Clayton to Fillmore - Finalize Structural Concept Reports / Plans N46th OH Clayton to Fillmore - Finalize Structural Concept Reports / Plans N46th OH Clayton to Fillmore - Submit Structural Concept Reports and Plans to CJY N46th OH Clayton to Fillmore - Submit Structural Concept Reports and Plans to CJY N46th OH Clayton to Fillmore - Submit Structural Concept Reports and Plans to CJY N46th OH Clayton to Fillmore - Submit Structural Concept Reports and Plans to CJY N46th OH Clayton to Fillmore - Submit Structural Concept Reports and Plans to CJY N46th OH Clayton to Fillmore - Submit Structural Concept Reports and Plans to CJY N46th OH Clayton to Fillmore - Submit Structural Concept Reports and Plans to CJY N46th OH Clayton to Fillmore - Submit Structural Concept Reports and Plans to CJY N46th OH Clayton to Fillmore - Submit Structural Concept Reports and Plans to CJY N46th OH Clayton to Fillmore - Submit Structural Concept Reports and Plans to CJY
N46th OH Clayton to Fillmore - Conceptual Design / Layout N46th OH Clayton to Fillmore - Preliminary Geotechnical Report N46th OH Clayton to Fillmore - Concept Report N46th OH Clayton to Fillmore - Concept Plans N46th OH Clayton to Fillmore - Prepare Concept Package N46th OH Clayton to Fillmore - QC / CJV / Interdiscipline N46th OH Clayton to Fillmore - Finalize Structural Concept Reports / Plans N46th OH Clayton to Fillmore - Submit Structural Concept Reports and Plans to CJV N46th OH Clayton to Fillmore - CJV Document Processing N46th OH Clayton to Fillmore - Submit Structural Concept Reports and Plans to CDOT	10 5 5 5 2 5 3 0 5 0	10 5 5 5 2 5 3 0	03-Nov-17 03-Nov-17 17-Nov-17 17-Nov-17 28-Nov-17 30-Nov-17 07-Dec-17	16-Nov-17 09-Nov-17 27-Nov-17 27-Nov-17 29-Nov-17 06-Dec-17 11-Dec-17 11-Dec-17	306 316 306 306 306 306 306 306 314	I N46th OH Clayton to Fillmore - Conceptual Design / Layout I N46th OH Clayton to Fillmore - Preliminary Geotechnical Report I N46th OH Clayton to Fillmore - Concept Report I N46th OH Clayton to Fillmore - Concept Plans I N46th OH Clayton to Fillmore - Prepare Concept Package I N46th OH Clayton to Fillmore - QC / C.W./ Interdiscipline I N46th OH Clayton to Fillmore - Finalize Structural Concept Reports / Plans N46th OH Clayton to Fillmore - Finalize Structural Concept Reports / Plans N46th OH Clayton to Fillmore - Submit Structural Concept Reports and Plans to CJY N46th OH Clayton to Fillmore - Submit Structural Concept Reports and Plans to CJY N46th OH Clayton to Fillmore - Submit Structural Concept Reports and Plans to CJY N46th OH Clayton to Fillmore - Submit Structural Concept Reports and Plans to CJY N46th OH Clayton to Fillmore - Submit Structural Concept Reports and Plans to CJY N46th OH Clayton to Fillmore - Submit Structural Concept Reports and Plans to CJY N46th OH Clayton to Fillmore - Submit Structural Concept Reports and Plans to CJY N46th OH Clayton to Fillmore - Submit Structural Concept Reports and Plans to CJY N46th OH Clayton to Fillmore - Submit Structural Concept Reports and Plans to CJY N46th OH Clayton to Fillmore - Submit Structural Concept Reports and Plans to CJY
N46th OH Clayton to Fillmore - Preliminary Geotechnical Report N46th OH Clayton to Fillmore - Concept Report N46th OH Clayton to Fillmore - Concept Plans N46th OH Clayton to Fillmore - Prepare Concept Package N46th OH Clayton to Fillmore - QC / CJV / Interdiscipline N46th OH Clayton to Fillmore - Finalize Structural Concept Reports / Plans N46th OH Clayton to Fillmore - Submit Structural Concept Reports and Plans to CJV N46th OH Clayton to Fillmore - CJV Document Processing N46th OH Clayton to Fillmore - Submit Structural Concept Reports and Plans to CDOT	5 5 5 2 5 3 0 5 0	5 5 5 2 5 3 0	03-Nov-17 17-Nov-17 17-Nov-17 28-Nov-17 30-Nov-17 07-Dec-17	09-Nov-17 27-Nov-17 27-Nov-17 29-Nov-17 06-Dec-17 11-Dec-17 11-Dec-17	316 306 306 306 306 306 306 314	II N46th OH: Clayton to Fillmore: - Concept;Report II N46th OH: Clayton to Fillmore: - Concept;Report II N46th OH: Clayton to Fillmore: - Concept;Plans I N46th OH: Clayton to Fillmore: - Prepare: Concept Package I N46th OH: Clayton to Fillmore: - QC / C.W: / Interdiscipline I N46th OH: Clayton to Fillmore: - Finalize: Structural Concept; Reports / Plans I N46th OH: Clayton to Fillmore: - Finalize: Structural Concept; Reports and Plans to CJY
N46th OH Clayton to Fillmore - Concept Report N46th OH Clayton to Fillmore - Concept Plans N46th OH Clayton to Fillmore - Prepare Concept Package N46th OH Clayton to Fillmore - QC / CJV / Interdiscipline N46th OH Clayton to Fillmore - Finalize Structural Concept Reports / Plans N46th OH Clayton to Fillmore - Submit Structural Concept Reports and Plans to CJV N46th OH Clayton to Fillmore - CJV Document Processing N46th OH Clayton to Fillmore - Submit Structural Concept Reports and Plans to CDOT	5 5 2 5 3 0	5 5 2 5 3 0	17-Nov-17 17-Nov-17 28-Nov-17 30-Nov-17 07-Dec-17	27-Nov-17 27-Nov-17 29-Nov-17 06-Dec-17 11-Dec-17 11-Dec-17	306 306 306 306 306 306 314	II N46th OH; Glayton to; Fillmore; - Concept; Report II N46th OH; Glayton to; Fillmore; - Concept; Plans I N46th OH; Clayton to; Fillmore; - Prepare Concept Package II N46th OH; Clayton; to; Fillmore; - QC / C.W/ Interdiscipline II N46th; OH; Clayton; to; Fillmore; - Finalize; Structural Concept; Reports / Plans; ◆ N46th; OH; Clayton; to; Fillmore; - Submit; Structural Concept; Reports; and Plans; to; CJY
N46th OH Clayton to Fillmore - Concept Plans N46th OH Clayton to Fillmore - Prepare Concept Package N46th OH Clayton to Fillmore - QC / CJV / Interdiscipline N46th OH Clayton to Fillmore - Finalize Structural Concept Reports / Plans N46th OH Clayton to Fillmore - Submit Structural Concept Reports and Plans to CJV N46th OH Clayton to Fillmore - CJV Document Processing N46th OH Clayton to Fillmore - Submit Structural Concept Reports and Plans to CDOT	5 2 5 3 0 5 0	5 2 5 3 0	17-Nov-17 28-Nov-17 30-Nov-17 07-Dec-17	27-Nov-17 29-Nov-17 06-Dec-17 11-Dec-17 11-Dec-17	306 306 306 306 306 314	II N46th OH:Clayton to:Fillmore:-Concept:Plans I :N46th OH:Clayton to:Fillmore:-Prepare:Concept Package II :N46th OH:Clayton to:Fillmore:-QC / CJV:/Interdiscipline: II :N46th OH:Clayton to:Fillmore:-Finalize:Structural Concept:Reports / Plans: ◆ N46th OH:Clayton to:Fillmore:-Submit Structural Concept Reports and Plans to:CJV
N46th OH Clayton to Fillmore - Prepare Concept Package N46th OH Clayton to Fillmore - QC / CJV / Interdiscipline N46th OH Clayton to Fillmore - Finalize Structural Concept Reports / Plans N46th OH Clayton to Fillmore - Submit Structural Concept Reports and Plans to CJV N46th OH Clayton to Fillmore - CJV Document Processing N46th OH Clayton to Fillmore - Submit Structural Concept Reports and Plans to CDOT	2 5 3 0 5 0	2 5 3 0 5	28-Nov-17 30-Nov-17 07-Dec-17	29-Nov-17 06-Dec-17 11-Dec-17 11-Dec-17	306 306 306 306 314	i N46th OH: Clayton to Fillmore - Prepare Concept Package I N46th OH Clayton to Fillmore - QC / CJV / Interdiscipline I N46th OH Clayton to Fillmore - Finalize Structural Concept Reports / Plans ◆ N46th OH Clayton to Fillmore - Submit Structural Concept Reports and Plans to CJV
N46th OH Clayton to Fillmore - QC / CJV / Interdiscipline N46th OH Clayton to Fillmore - Finalize Structural Concept Reports / Plans N46th OH Clayton to Fillmore - Submit Structural Concept Reports and Plans to CJV N46th OH Clayton to Fillmore - CJV Document Processing N46th OH Clayton to Fillmore - Submit Structural Concept Reports and Plans to CDOT	5 3 0 5 0	5 3 0 5	30-Nov-17 07-Dec-17	06-Dec-17 11-Dec-17 11-Dec-17 18-Dec-17	306 306 306 314	II N46th OH Clayton to Fillmore - QC / CJV:/ Interdiscipline II N46th OH Clayton to Fillmore - Finalize Structural Concept Reports / Plans N46th OH Clayton to Fillmore - Submit Structural Concept Reports and Plans to CJV
N46th OH Clayton to Fillmore - Finalize Structural Concept Reports / Plans N46th OH Clayton to Fillmore - Submit Structural Concept Reports and Plans to CJV N46th OH Clayton to Fillmore - CJV Document Processing N46th OH Clayton to Fillmore - Submit Structural Concept Reports and Plans to CDOT	3 0 5 0	3 0 5	07-Dec-17	11-Dec-17 11-Dec-17 18-Dec-17	306 306 314	II N46th OH Clayton to Fillmore - Finalize Structural Concept Reports / Plans ◆ N46th OH Clayton to Fillmore - Submit Structural Concept Reports and Plans to CJV
N46th OH Clayton to Fillmore - Submit Structural Concept Reports and Plans to CJV N46th OH Clayton to Fillmore - CJV Document Processing N46th OH Clayton to Fillmore - Submit Structural Concept Reports and Plans to CDOT	0 5 0	0 5		11-Dec-17 18-Dec-17	306	♦ N46th OH Clayton to Fillmore - Submit Structural Concept Reports and Plans to CJV
CJV N46th OH Clayton to Fillmore - CJV Document Processing N46th OH Clayton to Fillmore - Submit Structural Concept Reports and Plans to CDOT	5	5	12-Dec-17	18-Dec-17	314	
CJV N46th OH Clayton to Fillmore - CJV Document Processing N46th OH Clayton to Fillmore - Submit Structural Concept Reports and Plans to CDOT	5	5	12-Dec-17	18-Dec-17	314	
N46th OH Clayton to Fillmore - CJV Document Processing N46th OH Clayton to Fillmore - Submit Structural Concept Reports and Plans to CDOT	0	-	12-Dec-17			I May Orlow a Francis Control
N46th OH Clayton to Fillmore - Submit Structural Concept Reports and Plans to CDOT	0	-	12-060-17			
CDOT				22 DCC 17		II N46th OH Clayton to Fillmore - CJV Document Processing ◆ N46th OH Clayton to Fillmore - Submit Structural Concept Reports and Plans to CDOT
N46th OH Clayton to Fillmore - CDOT Review - Structural Concept	15					
<u> </u>		15	26-Dec-17	16-Jan-18	310	D N46th OH Clayton to Fillmore - CDOT Review - Structural Concept
N46th OH Clayton to Fillmore - Comment Resolution Meeting (Optional)	1	1	16-Jan-18	16-Jan-18	310	II. N46th ΦH Clayton to Fillmore - Comment Resolution Meeting (Optional):
- Clayton to Fillmore - Preliminary (30% Level) Plan Package	49	49	03-Nov-17	16-Jan-18	311	
		-				M46th OH Clayton to Fillmore - 30% Design
						■ N46th OH Clayton to Fillmore - Preliminary 30% Plan Package
·	-	-				1 N46th OH Clayton to Fillmore - QC / CJV / Interdiscipline
·	-	-	05-Dec-17			I N46th OH Clayton to Fillmore - Finalize
1940(11 On Clayton to Fillinore - Freiliniliary (30% Level)Flan Fackage Submittal	0	0		11-Dec-17	313	♦ N46th OH Clayton to Fillmore - Preliminary (30% Level) Plan Package Submittal
N46th OH Clayton to Fillmore - CJV Document Processing	5	5	12-Dec-17	18-Dec-17	315	I N46th OH Clayton to Fillmore - CJV Document Processing
	0	0		22-Dec-17	311	• N46th OH;Clayton to:Fillmore:- Submit;Preliminary (30%;Level)Plan Package;to CDOT
CDOT						
N46th OH Clayton to Fillmore - CDOT Review - 30%	15	15	26-Dec-17	16-Jan-18	311	D. N46th OH Clayton to Fillmore - CDOT Review - 30%
N46th OH Clayton to Fillmore - Comment Resolution Meeting (Optional)	1	1	16-Jan-18	16-Jan-18	311	II: N46th OH Clayton to Fillmore + Comment Resolution Meeting (Optional):
, , ,						
				· · · · · · · · · · · · · · · · · · ·		N46th OH Clayton to Fillmore - 100% Design
						I N46th ОН Clayton to Fillmore - Roadway Geometry Check В N46th ОН Clayton to Fillmore - Final Geotechnical Report
·						u; N46th OH;Clayton to;Fillmpre;- Final;Geotecnnical Report; □; N46th OH;Clayton to;Fillmpre;- Superstructure Design
, , , , , ,						N46th OH Clayton to Fillmore - Substructure Design
		_				□ N46th OH Clayton to Fillmore - Foundation Design
, ,		_				□ N46th OH Clayton to Fillmore - Drawing Production (CADD)
			22 800 17			♦ N46th OH Clayton to Fillmore - Internal 60% Design Package
	-		23-Jan-18			D N46th;OH Clayton;to Fillmare - Independent Design Check
	15	15	24-Jan-18	13-Feb-18	306	□ N46th OH Clayton to Fillmore + Design Revisions
N46th OH Clayton to Fillmore - Drawing Revisions (CADD)	15	15	24-Jan-18	13-Feb-18	306	N46th OH Clayton to Fillmore - Drawing Revisions (CADD)
N46th OH Clayton to Fillmore - Special Provisions	10	10	31-Jan-18	13-Feb-18	306	□ N46th OH Clayton to Fillmore - Special Provisions
N46th OH Clayton to Fillmore - Comment Resolution Meeting	1	1	06-Feb-18	06-Feb-18	306	II N46th OH Clayton to Fillmare - Comment Resolution Meeting
N46th OH Clayton to Fillmore - Final Bridge Drainage Memo	3	3	09-Feb-18	13-Feb-18	306	I N46th OH Clayton to Fillmore - Final Bridge Drainage Memo:
N46th OH Clayton to Fillmore - 100% Plan Package	5	5	14-Feb-18	20-Feb-18	306	∖ B N46th OH;Clayton to Fillmore - 100% Plan Package
N46th OH Clayton to Fillmore - QC / CJV / Interdiscipline	5	5	21-Feb-18	27-Feb-18	306	II N46th OH Clayton to Fillmore QC / CJV / Interdiscipline
N46th OH Clayton to Fillmore - Final Design	13	13	28-Feb-18	16-Mar-18	306	□ N46th OH Clayton to Fillmore - Final Design
Pamaining Work						
	CEN	VTR.	AL 70			Central 70
						Front Range
Milestone		•				Mobility Group
- - - - - -	N46th OH Clayton to Fillmore - 30% Design N46th OH Clayton to Fillmore - Preliminary 30% Plan Package N46th OH Clayton to Fillmore - QC / CJV / Interdiscipline N46th OH Clayton to Fillmore - Finalize N46th OH Clayton to Fillmore - Preliminary (30% Level)Plan Package Submittal N46th OH Clayton to Fillmore - CJV Document Processing N46th OH Clayton to Fillmore - Submit Preliminary (30% Level)Plan Package to CDOT N46th OH Clayton to Fillmore - CDOT Review - 30% N46th OH Clayton to Fillmore - CDOT Review - 30% N46th OH Clayton to Fillmore - Comment Resolution Meeting (Optional) - Clayton to Fillmore - Final (100% Level) Plan Package N46th OH Clayton to Fillmore - 100% Design N46th OH Clayton to Fillmore - Roadway Geometry Check N46th OH Clayton to Fillmore - Superstructure Design N46th OH Clayton to Fillmore - Superstructure Design N46th OH Clayton to Fillmore - Substructure Design N46th OH Clayton to Fillmore - Drawing Production (CADD) N46th OH Clayton to Fillmore - Internal 60% Design Package N46th OH Clayton to Fillmore - Independent Design Check N46th OH Clayton to Fillmore - Drawing Revisions N46th OH Clayton to Fillmore - Drawing Revisions N46th OH Clayton to Fillmore - Drawing Revisions N46th OH Clayton to Fillmore - Special Provisions N46th OH Clayton to Fillmore - Final Bridge Drainage Memo N46th OH Clayton to Fillmore - Final Bridge Drainage Memo N46th OH Clayton to Fillmore - Final Design N46th OH Clayton to Fillmore - Final Design	N46th OH Clayton to Fillmore - 30% Design N46th OH Clayton to Fillmore - Preliminary 30% Plan Package 15 N46th OH Clayton to Fillmore - QC / CJV / Interdiscipline Sh46th OH Clayton to Fillmore - Finalize N46th OH Clayton to Fillmore - Preliminary (30% Level) Plan Package Submittal N46th OH Clayton to Fillmore - CJV Document Processing N46th OH Clayton to Fillmore - Submit Preliminary (30% Level) Plan Package Submittal N46th OH Clayton to Fillmore - Submit Preliminary (30% Level) Plan Package to CDOT N46th OH Clayton to Fillmore - CDOT Review - 30% N46th OH Clayton to Fillmore - CDOT Review - 30% N46th OH Clayton to Fillmore - Comment Resolution Meeting (Optional) - Clayton to Fillmore - Final (100% Level) Plan Package N46th OH Clayton to Fillmore - Roadway Geometry Check N46th OH Clayton to Fillmore - Roadway Geometry Check N46th OH Clayton to Fillmore - Superstructure Design N46th OH Clayton to Fillmore - Substructure Design N46th OH Clayton to Fillmore - Substructure Design N46th OH Clayton to Fillmore - Drawing Production (CADD) N46th OH Clayton to Fillmore - Internal 60% Design Package N46th OH Clayton to Fillmore - Internal 60% Design Check N46th OH Clayton to Fillmore - Drawing Revisions N46th OH Clayton to Fillmore - Drawing Revisions N46th OH Clayton to Fillmore - Drawing Revisions N46th OH Clayton to Fillmore - Drawing Revisions N46th OH Clayton to Fillmore - Drawing Revisions N46th OH Clayton to Fillmore - Final Bridge Drainage Memo N46th OH Clayton to Fillmore - Final Bridge Drainage Memo N46th OH Clayton to Fillmore - Final Design N46th OH Clayton to Fillmore - Final Design N46th OH Clayton to Fillmore - Final Design N46th OH Clayton to Fillmore - Final Design N46th OH Clayton to Fillmore - Final Design N46th OH Clayton to Fillmore - Final Design N46th OH Clayton to Fillmore - Final Design	N46th OH Clayton to Fillmore - 30% Design N49 H99 N46th OH Clayton to Fillmore - Preliminary 30% Plan Package 15 15 N46th OH Clayton to Fillmore - CC / CJV / Interdiscipline 5 5 N46th OH Clayton to Fillmore - Finalize N46th OH Clayton to Fillmore - Preliminary (30% Level) Plan Package Submittal 0 0 N46th OH Clayton to Fillmore - CJV Document Processing Shatch OH Clayton to Fillmore - Submit Preliminary (30% Level) Plan Package Submittal 0 0 N46th OH Clayton to Fillmore - Submit Preliminary (30% Level) Plan Package to CDOT N46th OH Clayton to Fillmore - CDOT Review - 30% N46th OH Clayton to Fillmore - Comment Resolution Meeting (Optional) 1 1 - Clayton to Fillmore - Final (100% Level) Plan Package N46th OH Clayton to Fillmore - 100% Design N46th OH Clayton to Fillmore - Roadway Geometry Check 3 3 N46th OH Clayton to Fillmore - Roadway Geometry Check 3 3 N46th OH Clayton to Fillmore - Substructure Design N46th OH Clayton to Fillmore - Substructure Design Design N46th OH Clayton to Fillmore - Substructure Design N46th OH Clayton to Fillmore - Foundation Design N46th OH Clayton to Fillmore - Internal 60% Design Package N46th OH Clayton to Fillmore - Internal 60% Design Package N46th OH Clayton to Fillmore - Internal 60% Design Package N46th OH Clayton to Fillmore - Internal 60% Design Package N46th OH Clayton to Fillmore - Design Revisions N46th OH Clayton to Fillmore - Design Revisions N46th OH Clayton to Fillmore - Special Provisions N46th OH Clayton to Fillmore - Final Bridge Drainage Memo N46th OH Clayton to Fillmore - Final Bridge Drainage Memo N46th OH Clayton to Fillmore - CO / CJV / Interdiscipline N46th OH Clayton to Fillmore - Final Design N46th OH Clayton to Fillmore - Final Design N46th OH Clayton to Fillmore - Final Design	N46th OH Clayton to Fillmore - 9 Preliminary 30% Plan Package 15 15 03-Nov-17 N46th OH Clayton to Fillmore - Preliminary 30% Plan Package 15 15 03-Nov-17 N46th OH Clayton to Fillmore - QC / CJV / Interdiscipline 5 5 28-Nov-17 N46th OH Clayton to Fillmore - Finalize 5 5 05-Dec-17 N46th OH Clayton to Fillmore - Preliminary (30% Level)Plan Package Submittal 0 0 N46th OH Clayton to Fillmore - Submit Preliminary (30% Level)Plan Package to CDOT 0 0 N46th OH Clayton to Fillmore - Submit Preliminary (30% Level)Plan Package to CDOT 0 0 0 N46th OH Clayton to Fillmore - CDOT Review - 30% 15 15 26-Dec-17 N46th OH Clayton to Fillmore - Comment Resolution Meeting (Optional) 1 1 16-Jan-18 - Clayton to Fillmore - Final (100% Level) Plan Package 88 88 12-Dec-17 N46th OH Clayton to Fillmore - Roadway Geometry Check 3 3 12-Dec-17 N46th OH Clayton to Fillmore - Final Geotechnical Report 10 10 12-Dec-17 N46th OH Clayton to Fillmore - Substructure Design 25 25 15-Dec-17	N46th OH Clayton to Fillmore - 30% Design	N46th OH Clayton to Fillmore - 30% Design





	Activity Name	Orgl Dur	Rem Dur	Start	Finish	Total Float 201	
OT 40 00 4400	NAME OF OF THE PROPERTY OF THE				10.1410		
ST.10.20.1190	N46th OH Clayton to Fillmore - Submit Final (100% Level) Plan Package to CJV	0	0		16-Mar-18	306	♦ N46th OH Clayton to Fillmore - Submit Final (100% Level) Plan Package to CJV
ST.10.20.1200	N46th OH Clayton to Fillmore - CJV Document Processing	5	5	19-Mar-18	23-Mar-18	306	I: N46th OH Clayton to Fillmore - CJV Document Processing;
ST.10.20.1210	N46th OH Clayton to Fillmore - Submit Final (100% Level) Plan Package to	0	0		23-Mar-18	306	♦ N46th OH Clayton to Fillmore - Submit Final (100% Level) Plan Package to CDOT
- CT 10 00 1000	CDOT	45	4.5	00 May 10	10 Am 10	000	El Nacida Old Chairea de Fillmana a CDOT Brainna d'OROY
ST.10.20.1220	N46th OH Clayton to Fillmore - CDOT Review - 100% N46th OH Clayton to Fillmore - Comment Resolution Meeting (Mandatory)	15 1	15	26-Mar-18	13-Apr-18 16-Apr-18	306	□ N46th OH Clayton to Fillmore - CDOT Review100%: IN N46th OH Clayton to Fillmore - Comment Resolution Meeting (Mandatory):
ST.10.20.1230	N46(11 On Clayton to Fillinore - Comment Resolution Meeting (Mandatory)	!	'	16-Apr-18	10-Api-16	300	i Matilian Orayidi to Fillinole - Comment nesolution Meeting (Mandatory)
S1.XX.X - N46th Overhang	g - Clayton to Fillmore - Release for Construction (RFC)	54	54	10-Apr-18	25-Jun-18	306	
ST.10.30.1000	N46th OH Clayton to Fillmore - Release for Construction (RFC)	54	54	10-Apr-18	25-Jun-18	306	N46th OH Clayton to Fillmore - Release for Construction (RFC)
ST.10.30.1010	N46th OH Clayton to Fillmore - Design/Drawings Revisions	10	10	10-Apr-18	23-Apr-18	306	N46th OH Clayton to Fillmore - Design/Drawings Revisions
ST.10.30.1020	N46th OH Clayton to Fillmore - Update Special Provisions	5	5	17-Apr-18	23-Apr-18	306	N46th OH Clayton to Fillmore - Update Special Provisions:
ST.10.30.1030	N46th OH Clayton to Fillmore - RFC Documents	3	3	24-Apr-18	26-Apr-18	306	t N46th OH;Clayton to Fillmore; - RFC;Documents
ST.10.30.1060	N46th OH Clayton to Fillmore - QC / CJV / Interdiscipline	5	5	27-Apr-18	03-May-18	306	I N46th OH Clayton to Fillmore - QC / CJV / Interdiscipline
ST.10.30.1070	N46th OH Clayton to Fillmore - Finalize RFC Package	11	11	04-May-18	18-May-18	306	1 N46th OH Clayton to Fillmore - Finalize RFC Package
ST.10.30.1080	N46th OH Clayton to Fillmore - Release for Construction (RFC) Submittal to CJV	0	0		18-May-18	306	◆ N46th OH Clayton to Fillmore - Release for Construction (RFC) Submittal to CJV
ST.10.30.1090	N46th OH Clayton to Fillmore - CJV Document Processing	5	5	21-May-18	25-May-18	306	I N46th OH Clayton to Fillmore - CUV Document Processing
ST.10.30.1100	N46th OH Clayton to Fillmore - Release for Construction (RFC) Submittal to	0	0	,	25-May-18	306	◆ N46th OH Clayton to Fillmore - Release for Construction (RFC) Submittal to CDOT
	CDOT				_		
ST.10.30.1110	N46th OH Clayton to Fillmore - CDOT Review - RFC	14	14	29-May-18	15-Jun-18	306	📵: N46th ОН Clayton to Fillmore - CDOT Review - RFC
ST.10.30.1120	N46th OH Clayton to Fillmore - Comment Resolution Meeting	1	1	18-Jun-18	18-Jun-18	306	I N46th OH Clayton to Fillmore - Comment Resolution Meeting
ST.10.30.1130	N46th OH Clayton to Fillmore - Acceptance	0	0	10 1 10	18-Jun-18	306	N46th OH Clayton to Fillmore - Acceptance
ST.10.30.1140	N46th OH Clayton to Fillmore - Final	5	5	19-Jun-18	25-Jun-18	306	I N46th OH:Clayton to Fillmore - Final
ST.10.30.1150	N46th OH Clayton to Fillmore - RFC Documents to Field	0	0	00 Nov 17	25-Jun-18	306	→ N46th OH Clayton to Fillmore - RFC Documents to Field
	- Josephine St. to Columbine St.	216 53	216 53	03-Nov-17 03-Nov-17	11-Sep-18 22-Jan-18	252 252	
ST.09.10.1020	g - Josephine to Columbine - Structural Concept Reports / Plans N46th OH Josephine to Columbine - Structural Concept Reports / Plans	53	53	03-Nov-17	22-Jan-18	252	N46th OH Josephine to Columbine - Structural Concept Reports / Plans
01.03.10.1020	14-out of the describing to determine the determined of the content of the conten	30		00 1101 17	22 0011 10	202	And the Children of the Committee Control of Control of Control of the Control of Contro
ST.09.10.1030	N46th OH Josephine to Columbine - Roadway Alignment / Profile	2	2	03-Nov-17	06-Nov-17	265	1 N46th OH Josephine to:Columbine - Rdadway Alignment / Profile
ST.09.10.1040	N46th OH Josephine to Columbine - Conceptual Design / Layout	10	10	03-Nov-17	16-Nov-17	252	1)։ N46th OH Josephine to Columbine - Conceptual Design / Layout
ST.09.10.1050	N46th OH Josephine to Columbine - Preliminary Geotechnical Report	5	5	03-Nov-17	09-Nov-17	262	1 N46th OH Jasephine to Columbine - Preliminary Geotechnical Report:
ST.09.10.1060	N46th OH Josephine to Columbine - Concept Report	5	5	17-Nov-17	27-Nov-17	252	N46th OH:Jbsephine:to Columbine:- Concept:Report
ST.09.10.1070	N46th OH Josephine to Columbine - Concept Plans	5	5	17-Nov-17	27-Nov-17	252	
ST.09.10.1080	N46th OH Josephine to Columbine - Prepare Concept Package	2	2	28-Nov-17	29-Nov-17	252	I N46th ОН Josephine to Columbine - Prepare Concept Package
ST.09.10.1140	N46th OH Josephine to Columbine - QC / CJV / Interdiscipline	5	5	30-Nov-17	06-Dec-17	252	■ N46th OH Josephine to Columbine - QC / CJV / Interdiscipline
ST.09.10.1160	N46th OH Josephine to Columbine - Finalize Structural Concept Reports / Plans	3	3	07-Dec-17	11-Dec-17	252	I N46th OH Josephine to Columbine - Finalize Structural Concept Reports / Plans
ST.09.10.1170	N46th OH Josephine to Columbine - Submit Structural Concept Reports and Plans to CJV	0	0		11-Dec-17	252	◆ N46th OH Josephine to Columbine - Submit Structural Concept Reports and Plans to CJV
ST.09.10.1190	N46th OH Josephine to Columbine - CJV Document Processing	5	5	12-Dec-17	18-Dec-17	260	I N46th OH Josephine to Columbine - CJV Document Processing;
CT 00 40 4040	N46th OLL legephing to Columbia Columbia				00 0 17	050	
ST.09.10.1210	N46th OH Josephine to Columbine - Submit Structural Concept Reports and Plans to CDOT	0	0		29-Dec-17	252	♦ N46th OH Josephine to Columbine: -Submit Structural Concept Reports and Plans to CΦΦΤ
ST.09.10.1230	N46th OH Josephine to Columbine - CDOT Review - Structural Concept	15	15	02-Jan-18	22-Jan-18	252	🔲 N46th OH Josephine to Columbine - CDOT Heview - Structural Concept
ST.09.10.1250	N46th OH Josephine to Columbine - Comment Resolution Meeting (Optional)	1	1	22-Jan-18	22-Jan-18	252	II N46th OH Josephine to Columbine - Comment Resolution Meeting (Optional)
S1.XX.X - N46th Overhand	g - Josephine to Columbine - Preliminary (30% Level) Plan Package	53	53	03-Nov-17	22-Jan-18	253	
ST.09.10.1000	N46th OH Josephine to Columbine - 30% Design	53	53	03-Nov-17	22-Jan-18	253	N46th OH:Josephine;to Columbine;- 30% Design;
ST.09.10.1010	N46th OH Josephine to Columbine - Preliminary 30% Plan Package	15	15	03-Nov-17	27-Nov-17	261	■ N46th OH:Josephine:to Columbine:- Preliminary 30% Plan Package:
ST.09.10.1090	N46th OH Josephine to Columbine - QC / CJV / Interdiscipline	5	5	28-Nov-17	04-Dec-17	261	I N46th/QH Josephine to Columbine - QC / CJV / Interdiscipline
ST.09.10.1150	N46th OH Josephine to Columbine - Finalize	5	5	05-Dec-17	11-Dec-17	261	IL N46th OH Josephine to Columbine - Finalize
ST.09.10.1180	N46th OH Josephine to Columbine - Preliminary (30% Level)Plan Package	0	0	·	11-Dec-17	261	♦ N46th OH Josephine to Columbine - Preliminary (30% Level) Plan Package Submittal
	Submittal						
ST.09.10.1200	N46th OH Josephine to Columbine - CJV Document Processing	5	5	12-Dec-17	18-Dec-17	261	I N46th OH Josephine to Columbine - CJV Document Processing
						11 :	

Remaining Level of Effort

Actual Level of Effort

Actual Work

Remaining Work
Critical Remaining Work
Milestone

CENTRAL 70

Page 249 of 399 TASK filter: All Activities





	Activity Name	Orgl Dur	Rem Dur	Start	Finish	Total Float 20	017 2018 2019 2020 2021 2022 2023 2024
ST.09.10.1220	N46th OH Josephine to Columbine - Submit Preliminary (30% Level)Plan Package to CDOT	0	0		29-Dec-17	253	◆ N46th OH Josephine to Columbine - Submit Preliminary (30% Level)Plan Package to CDOT
■ ST.09.10.1240	N46th OH Josephine to Columbine - CDOT Review - 30%	15	15	02-Jan-18	22-Jan-18	253	□: N46th OH;Josephine;to Columbine:- CDOT;Review : 30%
ST.09.10.1260	N46th OH Josephine to Columbine - Comment Resolution Meeting (Optional)	1	1	22-Jan-18	22-Jan-18	253	l՝ N46th OH:Josephirie to Columbine - Comment Resolution Meeting (Optional)
S1.XX.X - N46th Overh	hang - Josephine to Columbine - Final (100% Level) Plan Package	88	88	12-Dec-17	16-Apr-18	252	
ST.09.20.1000	N46th OH Josephine to Columbine - 100% Design	88	88	12-Dec-17	16-Apr-18	252	N46th OH Josephine to Columbine + 100% Design
ST.09.20.1010	N46th OH Josephine to Columbine - Roadway Geometry Check	3	3	12-Dec-17	14-Dec-17	252	I N46th OH Josephine to Columbine - Roadway Geometry Check
OT 00 00 1000	Mariant III and III an	10		10.5. 17	00.0 47	205	
ST.09.20.1020	N46th OH Josephine to Columbine - Final Geotechnical Report	10	10	12-Dec-17	26-Dec-17	265	II N46th OH;Jộsephine:tộ Cộlumbine:- Final Geote¢hnical Report
ST.09.20.1030	N46th OH Josephine to Columbine - Superstructure Design	25	25	15-Dec-17	22-Jan-18	252	📮: N46th OH Josephine to Columbine - Superstructure Design
ST.09.20.1040	N46th OH Josephine to Columbine - Substructure Design	20	20	15-Dec-17	15-Jan-18	257	📮: N46th ФН Josephine to Çolumbine - Substructure Design
■ ST.09.20.1050	N46th OH Josephine to Columbine - Foundation Design	20	20	15-Dec-17	15-Jan-18	257	🗖 : N46th ФН Josephine to Calumbine - Foundation Design
ST.09.20.1060	N46th OH Josephine to Columbine - Drawing Production (CADD)	20	20	22-Dec-17	22-Jan-18	252	☐: N46th OH Josephine to Columbine - Drawing Production (CADD)
ST.09.20.1070	N46th OH Josephine to Columbine - Internal 60% Design Package	0	0		22-Jan-18	252	◆ N46th OH Josephine to Columbine - Internal 60% Design Package
<u> </u>	The control of the co						, , , , , , , , , , , , , , , , , , ,
ST.09.20.1080	N46th OH Josephine to Columbine - Independent Design Check	10	10	23-Jan-18	05-Feb-18	252	□ N46th:OH Josephine to:Columbine ∹ Independent Design:Check:
ST.09.20.1090	N46th OH Josephine to Columbine - Design Revisions	15	15	24-Jan-18	13-Feb-18	252	. : : : : : : : : : : : : : : : : : : :
ST.09.20.1100	N46th OH Josephine to Columbine - Drawing Revisions (CADD)	15	15	24-Jan-18	13-Feb-18	252	□ N46th ФН Josephine to Columbine - Drawing Revisions (CADD)
ST.09.20.1110	N46th OH Josephine to Columbine - Special Provisions	10	10	31-Jan-18	13-Feb-18	252	□ N46th OH Josephine to Columbine + Special Provisions
ST.09.20.1120	N46th OH Josephine to Columbine - Comment Resolution Meeting	1	1	06-Feb-18	06-Feb-18	252	I N46th OH Joséphine to Columbine - Comment Resolution Meeting
ST.09.20.1130	N46th OH Josephine to Columbine - Final Bridge Drainage Memo	3	3	09-Feb-18	13-Feb-18	257	II N46th ОН Josephine to Columbine - Fiṇal Bridge Drainage Memo
ST.09.20.1140	N46th OH Josephine to Columbine - 100% Plan Package	5	5	14-Feb-18	20-Feb-18	252	Il N46th OH Josephine to Columbine - 100% Plan Package
ST.09.20.1170	N46th OH Josephine to Columbine - QC / CJV / Interdiscipline	5	5	21-Feb-18	27-Feb-18	252	N46th OH Josephine to Columbine - QC / GJV / Interdiscipline
	·	13		28-Feb-18		252	□ N46th OH Josephine to Columbine - QQ / GOV / interoscipline □ N46th OH Josephine to Columbine - Final Design
ST.09.20.1180	N46th OH Josephine to Columbine - Final Design		13	20-F60-10	16-Mar-18		
ST.09.20.1190	N46th OH Josephine to Columbine - Submit Final (100% Level) Plan Package to CJV		0		16-Mar-18	252	◆ N46th OH Josephine to Columbine - Submit Final (100% Level) Plan Package to CJV
ST.09.20.1200	N46th OH Josephine to Columbine - CJV Document Processing	5	5	19-Mar-18	23-Mar-18	252	II: N46th OH Josephine to Columbine - CJV Document Processing
ST.09.20.1210	N46th OH Josephine to Columbine - Submit Final (100% Level) Plan Package to CDOT	0	0		23-Mar-18	252	◆ N46th OH Josephine to Columbine - Submit:Final (100% Level) Plan Package to CDOT:
ST.09.20.1220	N46th OH Josephine to Columbine - CDOT Review - 100%	15	15	26-Mar-18	13-Apr-18	252	□ N46th OH Josephine to Columbine - CDOT Review - 100%
ST.09.20.1230	N46th OH Josephine to Columbine - Comment Resolution Meeting (Mandatory)	1	1	16-Apr-18	16-Apr-18	252	II N46th ФН Josephine to Columbine - Comment Resolution Meeting (Mandatory):
S1.XX.X - N46th Overh	hang - Josephine to Columbine - Release for Construction (RFC)	108	108	10-Apr-18	11-Sep-18	252	
ST.09.30.1000	N46th OH Josephine to Columbine - Release for Construction (RFC)	108	108	10-Apr-18	11-Sep-18	252	N46th OH Josephine to Columbine - Release for Construction (RFC)
ST.09.30.1010	N46th OH Josephine to Columbine - Design/Drawings Revisions	10	10	10-Apr-18	23-Apr-18	252	. □ N46th OH Jósephine tó Columbine - Design/Dráwings Revisions
ST.09.30.1020	N46th OH Josephine to Columbine - Update Special Provisions	5	5	17-Apr-18	23-Apr-18	252	II. N46th OH Jósephine tó Cólumbine - Update Special Provisións
ST.09.30.1030	N46th OH Josephine to Columbine - RFC Documents	3	3	24-Apr-18	26-Apr-18	252	I N46th OH Josephine to Columbine - RFC Documents
	·	5	5	· ·	· · · · · · · · · · · · · · · · · · ·		I N46th OH Josephine to Columbine - QC / CJV / Interdiscipline
ST.09.30.1060	N46th OH Josephine to Columbine - QC / CJV / Interdiscipline	-		27-Apr-18	03-May-18	252	
ST.09.30.1070 ST.09.30.1080	N46th OH Josephine to Columbine - Finalize RFC Package N46th OH Josephine to Columbine - Release for Construction (RFC) Submittal to CJV	5	5 0	04-May-18	10-May-18 10-May-18	252 252	I N46th OH Josephine to Columbine - Finalize RFC Package ♦ N46th OH Josephine to Columbine - Release for Construction (RFC) Submittal to CJV
ST.09.30.1090	N46th OH Josephine to Columbine - CJV Document Processing	5	5	11-May-18	17-May-18	252	: II: N46th OH Josephine to Columbine - CJV Document Processing:
ST.09.30.1100	N46th OH Josephine to Columbine - Release for Construction (RFC) Submittal to CDOT	0	0		10-Aug-18	252	▶: N46th:OH Josephine to Columbine - Release for Construction (RFC) Submittal to CDOT
ST.09.30.1110	N46th OH Josephine to Columbine - CDOT Review - RFC	15	15	13-Aug-18	31-Aug-18	252	□ N46th OH Josephine to Columbine - CDOT Review - RFC
ST.09.30.1110	N46th OH Josephine to Columbine - Comment Resolution Meeting	1	1	04-Sep-18	04-Sep-18	252	1 N46th OH Josephine to Columbine - Comment Resolution Meeting
ST.09.30.1130	N46th OH Josephine to Columbine - Acceptance	0	0		04-Sep-18	252	♦ N46th:OH Josephine to Columbine - Acceptance
ST.09.30.1140	N46th OH Josephine to Columbine - Final	5	5	05-Sep-18	11-Sep-18	252	1 N46th OH Josephine to Columbine - Final
ST.09.30.1150	N46th OH Josephine to Columbine - RFC Documents to Field	0	0	03-3ep-10	11-Sep-18	252	N46th OH Josephine to Golumbine - RFG Documents to Field
S1.20 - N46th Overhang	·	260	260	03-Nov-17	12-Nov-18	208	¬, γ, γου, γ, γουρηνή ρ, γυ, γ γουρηνή η, γυ, γ γουρηνή η, γυ, γ γουρ, γυ, γυ, γυ, γυ, γυ, γυ, γυ, γυ, γυ, γυ
	hang - York to Josephine - Structural Concept Reports / Plans	45	45	03-Nov-17	12-NOV-18 10-Jan-18	216	
Remaining Level of Effort	Remaining Work	CEN	ITR	AL 70			© Central 70
Actual Level of Effort	Critical Remaining Work						Front Range
		Pa	ige 250 o	t 300			From Range

Page 250 of 399
TASK filter: All Activities

Actual Work

♦ Milestone



	Activity Name	Orgl Dur	Tiem bui	Start	Finish	Total Float	2017 2018 2019 2020 2021 2022 2023 IJJ	-------------------------	--	----------	----------	------------------------	------------	----------------	--
ST.08.10.1020	N46th Ovrhang York to Josephine - Structural Concept Reports / Plans	45	45	03-Nov-17	10-Jan-18	216									
		_	_												
ST.08.10.1030	N46th Ovrhang York to Josephine - Roadway Alignment / Profile	2	2	03-Nov-17	06-Nov-17	221	I N46th; Ovrhang York to Josephine; - Roadway Alignment / Profile:								
ST.08.10.1040	N46th Ovrhang York to Josephine - Conceptual Design / Layout	10	10	03-Nov-17	16-Nov-17	208	1] N46th Ovrhang York to Josephine - Conceptual Design / Layout								
31.00.10.1040	14-oth Ovintaria fork to obseptime Obliceptual Besign / Edybut	10	10	00 1404 17	10 1404 17	200									
ST.08.10.1050	N46th Ovrhang York to Josephine - Preliminary Geotechnical Report	5	5	03-Nov-17	09-Nov-17	218	1 N46th Ovrhang York to Josephine - Preliminary Geotechnical Report								
ST.08.10.1060	N46th Ovrhang York to Josephine - Concept Report	5	5	17-Nov-17	27-Nov-17	208	N46th Ovrhang York to Josephine - Concept Report:								
ST.08.10.1070	N46th Ovrhang York to Josephine - Concept Plans	5	5	17-Nov-17	27-Nov-17	208	N46th Ovrhang York to Josephine - Concept Plans:								
ST.08.10.1080	N46th Ovrhang York to Josephine - Prepare Concept Package	2	2	28-Nov-17	29-Nov-17	208	I N46th Ovrhang York to Josephine - Preparé Concept Package								
ST.08.10.1140	N46th Ovrhang York to Josephine - QC / CJV / Interdiscipline	5	5	30-Nov-17	06-Dec-17	208	N46th Ovrhang York to Josephine - QC / CJV / Interdiscipline								
ST.08.10.1160	N46th Ovrhang York to Josephine - Finalize Structural Concept Reports / Plans	3	3	07-Dec-17	11-Dec-17	208	I N46th Ovrhang York to Josephine - Finalize Structural Concept Reports / Plans								
ST.08.10.1170	N46th Ovrhang York to Josephine - Submit Structural Concept Reports and	0	0		11-Dec-17	208	♦ N46th Ovrhang York to Josephine - Submit Structural Concept Reports and Plans to CJV								
	Plans to CJV														
ST.08.10.1190	N46th Ovrhang York to Josephine - CJV Document Processing	5	5	12-Dec-17	18-Dec-17	216	1 N46th Ovrhang York to Josephine - CJV Document Processing								
— CT 00 10 1010	NAGth Ourhang Vark to Jacophina Submit Structural Cancent Paparta and	0	0		19 Dog 17	216	A NACH Outhans Vert to legaching Culturit Strugtural Consort Deposits and Plans to CDOT.								
ST.08.10.1210	N46th Ovrhang York to Josephine - Submit Structural Concept Reports and Plans to CDOT	0	U		18-Dec-17	216	◆ N46th Ovrhang York to Josephine - Submit Structural Concept Reports and Plans to CDOT								
ST.08.10.1230	N46th Ovrhang York to Josephine - CDOT Review - Structural Concept	15	15	19-Dec-17	10-Jan-18	216	□ N46th Ovrhang York to Josephine - CDOT Review - Structural Concept								
	3 · · · · · · · · · · · · · · · · · · ·														
ST.08.10.1250	N46th Ovrhang York to Josephine - Comment Resolution Meeting (Optional)	1	1	10-Jan-18	10-Jan-18	216	I N46th Ovrhang York to Josephine - Comment Resolution Meeting (Optional)								
_															
	g - York to Josephine - Preliminary (30% Level) Plan Package	53	53	03-Nov-17	22-Jan-18	209									
ST.08.10.1000	N46th Ovrhang York to Josephine - 30% Design	53	53	03-Nov-17	22-Jan-18	209	1 : : : : : : : : : : : : : : : : : : :								
ST.08.10.1010	N46th Ovrhang York to Josephine - Preliminary 30% Plan Package	15	15	03-Nov-17	27-Nov-17	217	☐ N46th Ovrhang York;to Josephine - Preliminary 30% Plan Package								
ST.08.10.1090	N46th Ovrhang York to Josephine - QC / CJV / Interdiscipline	5	5	28-Nov-17	04-Dec-17	217	N46th Ovrhang York to Josephine - QC//CJV / Interdiscipline								
ST.08.10.1150	N46th Ovrhang York to Josephine - Finalize	5	5	05-Dec-17	11-Dec-17	217	N46th Ovrhang York to Josephine:-Finalize								
ST.08.10.1180	N46th Ovrhang York to Josephine - Preliminary (30% Level) Plan Package	0	0		11-Dec-17	217	N46th Ovrhang York to Josephine - Preliminary (30% Level) Plan Package Submittal								
	Submittal														
ST.08.10.1200	N46th Ovrhang York to Josephine - CJV Document Processing	5	5	12-Dec-17	18-Dec-17	217	I N46th Ovrhang York to Josephine - CJV Document Processing								
ST.08.10.1220	N46th Ovrhang York to Josephine - Submit Preliminary (30% Level)Plan Package to CDOT	0	0		29-Dec-17	209	◆ N46th Ovrhang York to Josephine - Submit Preliminary (30% Level) Plan Package to CDOT								
ST.08.10.1240	N46th Ovrhang York to Josephine - CDOT Review - 30%	15	15	02-Jan-18	22-Jan-18	209	□ N46th Ovrhang York to Josephine - CDOT Review - 30%								
ST.08.10.1260	N46th Ovrhang York to Josephine - Comment Resolution Meeting (Optional)	1	1	22-Jan-18	22-Jan-18	209	I N46th Ovrhang York to Josephine - Comment Resolution Meeting (Optional)								
	The state of the s			54.1.10	== 04.1.10										
S1.XX.X - N46th Overhan	g - York to Josephine- Final (100% Level) Plan Package	88	88	12-Dec-17	16-Apr-18	208									
ST.08.20.1000	N46th Ovrhang York to Josephine - 100% Design	88	88	12-Dec-17	16-Apr-18	208	N46th Ovrhang York to Josephine -: 100% Design:								
ST.08.20.1010	N46th Ovrhang York to Josephine - Roadway Geometry Check	3	3	12-Dec-17	14-Dec-17	208	::::::::::::::::::::::::::::::::::::::								
07															
ST.08.20.1020	N46th Ovrhang York to Josephine - Final Geotechnical Report	10	10	12-Dec-17	26-Dec-17	221	☐; N46th Ovrhang;York;to Josephine - Final Geotechnical Report								
ST.08.20.1030	N46th Ovrhang York to Josephine - Superstructure Design	25	25	15-Dec-17	22-Jan-18	208	□ N46th Ovrhang;York;to Josephine + Superstructure; Design								
ST.08.20.1040	N46th Ovrhang York to Josephine - Substructure Design	20	20	15-Dec-17	15-Jan-18	213	□ N46th Ovrhang York to Josephine - Substructure Design								
ST.08.20.1050	N46th Ovrhang York to Josephine - Foundation Design	20	20	15-Dec-17	15-Jan-18	213	□ N46th Ovrhang York to Josephine - Foundation Design								
ST.08.20.1060	N46th Ovrhang York to Josephine - Drawing Production (CADD)	20	20	22-Dec-17	22-Jan-18	208	□ N46th Ovrhang York to Josephine - Drawing Production (CADD)								
ST.08.20.1070	N46th Ovrhang York to Josephine - Internal 60% Design Package	0	0		22-Jan-18	208	♦ N46th Ovrhang York to Josephine - Internal 60% Design Package								
	Name of the state														
ST.08.20.1080	N46th Ovrhang York to Josephine - Independent Design Check	10	10	23-Jan-18	05-Feb-18	208	🗓 N46th Ovrhang York to Josephine - Independent Design Check								
ST.08.20.1090	N/6th Ourhang York to Josephine Decign Povicions	15	15	24-Jan-18	13-Feb-18	200	□ N46th Ovrhang York to Josephine - Design Revisions								
ST.08.20.1100	N46th Ovrhang York to Josephine - Design Revisions N46th Ovrhang York to Josephine - Drawing Revisions (CADD)	15	15	24-Jan-18 24-Jan-18	13-Feb-18	208 208	N46th Ovrhang York to Josephine - Design Revisions (CADD)								
J1.00.20.1100	17-5411 Ovinaing Tork to sosephilie - Drawing Revisions (OADD)	13	13	47-Jail-10	10-1 CD-10	200	, τελοπή Ακτίαμβ 1ουν το σοδείτιμα - τη άλμιβ 11α είθην)? (Ούπλ)!								
ST.08.20.1110	N46th Ovrhang York to Josephine - Special Provisions	10	10	31-Jan-18	13-Feb-18	208	□ N46th Ovrhang York to Josephine - Special Provisions								
ST.08.20.1120	N46th Ovrhang York to Josephine - Comment Resolution Meeting	1	1	06-Feb-18	06-Feb-18	208	I N46th Ovrhang York to Josephine - Comment Resolution Meeting:								
	. , ,														
ST.08.20.1130	N46th Ovrhang York to Josephine - Final Bridge Drainage Memo	3	3	09-Feb-18	13-Feb-18	213	I; N46th Ovrhang York to Josephine ∹Final Bridge Drainage Memp								
ST.08.20.1140	New Color Wiles In the Company Transfer In the Color of t		<u> </u>		00 = 1 ::	·									
	N46th Ovrhang York to Josephine - 100% Plan Package	5	5	14-Feb-18	20-Feb-18	208	Il: N46th Ovrhang York to Josephine - 100% Plan Package								

Activity ID

◆ Milestone

Page 251 of 399 TASK filter: All Activities





						Float 2	017 2018 2019 2020 2021 2022 2023 JJ S J J J J J J J J
ST.08.20.1170	N46th Ovrhang York to Josephine - QC / CJV / Interdiscipline	5	5	21-Feb-18	27-Feb-18	208	I N46th Ovrhang York to Josephine - QC / CJV / Interdiscipline
ST.08.20.1180	N46th Ovrhang York to Josephine - Final Design	13	13	28-Feb-18	16-Mar-18	208	☐: N46th Ovrhang York to Josephine - Final Design
ST.08.20.1190	N46th Ovrhang York to Josephine - Submit Final (100% Level) Plan Package to CJV	0	0		16-Mar-18	208	♦ N46th Ovrhang York to Josephine - Submit Final (100% Level) Plan Package to CJV
ST.08.20.1200	N46th Ovrhang York to Josephine - CJV Document Processing	5	5	19-Mar-18	23-Mar-18	208	I N46th Ovrhang York to Josephine - CJV Document Processing
ST.08.20.1210	N46th Ovrhang York to Josephine - Submit Final (100% Level) Plan Package to CDOT	0	0		23-Mar-18	208	♦ N46th Ovrháng York to Josephine - Submit Final (100% Lével) Plan Páckáge to CDOT
ST.08.20.1220	N46th Ovrhang York to Josephine - CDOT Review - 100%	15	15	26-Mar-18	13-Apr-18	208	□ N46th Ovrhang York to Josephine - CDOT Review - 100%
ST.08.20.1230	N46th Ovrhang York to Josephine - Comment Resolution Meeting (Mandatory)	1	1	16-Apr-18	16-Apr-18	208	I. N46th Ovrhang York to Josephine - Comment Resolution Meeting (Mandatory)
S1 XX X - N46th Overha	ng - York to Josephine - Release for Construction (RFC)	152	152	10-Apr-18	12-Nov-18	208	
ST.08.30.1000	N46th Ovrhang York to Josephine - Release for Construction (RFC)	152	152	10-Apr-18	12-Nov-18	208	N46th Ovrhang York to Josephine - Release for Construction (RFC)
		_					
ST.08.30.1010	N46th Ovrhang York to Josephine - Design/Drawings Revisions	10	10	10-Apr-18	23-Apr-18	208	. □ N46th Oyrhang; York;to Josephine - Design/Drawings Revisions
ST.08.30.1020	N46th Ovrhang York to Josephine - Update Special Provisions	5	5	17-Apr-18	23-Apr-18	208	II. N46th Ovrhang York to Josephine - Update Special Provisions
ST.08.30.1030	N46th Ovrhang York to Josephine - RFC Documents	3	3	24-Apr-18	26-Apr-18	208	N46th Ovrhang York to Josephine - RFC Documents
ST.08.30.1060	N46th Ovrhang York to Josephine - QC / CJV / Interdiscipline	5	5	27-Apr-18	03-May-18	208	
ST.08.30.1070	N46th Ovrhang York to Josephine - Finalize RFC Package	5	5	04-May-18	10-May-18	208	1 N46th Ovrhang York to Josephine:-Finalize RFC Package
ST.08.30.1080	N46th Ovrhang York to Josephine - Release for Construction (RFC) Submittal to CJV	0	0		10-May-18	208	♦: N46th Ovrhang York toʻJosephine⊹ Release for Construction (RFC) Submittal to CJV
ST.08.30.1090	N46th Ovrhang York to Josephine - CJV Document Processing	5	5	11-May-18	17-May-18	208	II N46th Ovrhang York to Josephine - CJV Document Processing
ST.08.30.1100	N46th Ovrhang York to Josephine - Release for Construction (RFC) Submittal to CDOT	0	0		12-Oct-18	208	N46th Ovrhang York to Josephine - Release for Construction (RFC) Submittal to CDФT
ST.08.30.1110	N46th Ovrhang York to Josephine - CDOT Review - RFC	15	15	15-Oct-18	02-Nov-18	208	□ N46th:Ovrhang York to Josephine - CDOT Review - RFC
ST.08.30.1120	N46th Ovrhang York to Josephine - Comment Resolution Meeting	1	1	05-Nov-18	05-Nov-18	208	1 N46th Ovrhang York to Josephine - Comment Resolution Meeting
		_					
ST.08.30.1130	N46th Ovrhang York to Josephine - Acceptance	0	0	00 Nov. 10	05-Nov-18	208	◆ N46th Ovrhang York to Josephine - Acceptance
ST.08.30.1140	N46th Ovrhang York to Josephine - Final	5	5	06-Nov-18	12-Nov-18	208	II N46th Ovrhang York to Josephine - Final
ST.08.30.1150 S1.11C - Columbine Street	N46th Ovrhang York to Josephine - RFC Documents to Field	0 254	0 254	04-Dec-17	12-Nov-18 03-Dec-18	208 93	♦ N46th Ovrhang York to Josephine - RFC Documents to Field
	eet over I70 - Structural Concept Reports / Plans	48	48	04-Dec-17 04-Dec-17	09-Feb-18	184	
S1.11C-1000	S1.11.C - Columbine - Structural Concept Reports / Plans	48	48	04-Dec-17	09-Feb-18	184	S1.11,C - Golumbine - Structural Concept Reports / Plans
S1.11C-1010	S1.11.C - Columbine - Conceptual Design / Layout	10	10	04-Dec-17	15-Dec-17	161	II S1.11;C - Columbine - Conceptual Design / Layout
S1.11C-1030	S1.11.C - Columbine - Roadway Alignment / Profile	2	2	04-Dec-17	05-Dec-17	174	J S1, 11.C:-, Columbine - Roadway, Alignment / Profile
S1.11C-1040	S1.11.C - Columbine - Concept Report	5	5	18-Dec-17	22-Dec-17	161	I S1.11.C + Columbine - Concept Report
S1.11C-1050	S1.11.C - Columbine - Concept Plans	5	5	18-Dec-17	22-Dec-17	161	I S1.11.C + Columbine - Concept Plans
S1.11C-1020	S1.11.C - Columbine - Preliminary Geotechnical Report	5	5	19-Dec-17	26-Dec-17	160	© S1.11.C - Columbine - Preliminary Geotechnical Report
S1.11C-1060	S1.11.C - Columbine - Prepare Concept Package	2	2	27-Dec-17	28-Dec-17	160	(S1:11.C - Columbine: -: Prepare Concept Package
S1.11C-1090	S1.11.C - Columbine - QC / CJV / Interdiscipline	5	5	29-Dec-17	05-Jan-18	160	1 S1,11.C;- Columbine - QC / CJV/ Interdiscipline
S1.11C-1100	S1.11.C - Columbine - Finalize Structural Concept Reports / Plans	5	5	08-Jan-18	12-Jan-18	160	II : S1:.11.C → Columbine → Finalize: Structural Concept: Reports: / Plans:
S1.11C-1110	S1.11.C - Columbine - Submit Structural Concept Reports and Plans to CJV	0	0		12-Jan-18	160	♦ \$1.11.C - Columbine - Submit Structural Corloept Reports and Plans to CJV
S1.11C-1120	S1.11.C - Columbine - CJV Document Processing	5	5	15-Jan-18	19-Jan-18	184	II: S1.11.C + Columbine - CJV Document Processing
S1.11C-1130	S1.11.C - Columbine - Submit Structural Concept Reports and Plans to CDOT	0	0		19-Jan-18	184	◆ S1.11.C - Columbine - Súbmit Structurál Concept Reports and Plans to CDOT
S1.11C-1140	S1.11.C - Columbine - CDOT Review - Structural Concept	15	15	22-Jan-18	09-Feb-18	184	☐ S1.11.C - Columbine - CDOT Review - Structural Concept
S1.11C-1150	S1.11.C - Columbine - Comment Resolution Meeting (Optional)	1	1	09-Feb-18	09-Feb-18	184	I S1.11.C - Columbine - Comment Resolution Meeting (Optional)
S1.11C - Columbine Str	eet over I70 - Preliminary (30% Level) Plan Package	47	47	05-Dec-17	09-Feb-18	169	<i></i>
S1.11C-2000	S1.11.C - Columbine - 30% Design	47	47	05-Dec-17	09-Feb-18	169	\$1.11;Q - Golumbine - 30% Design
S1.11C-2010	S1.11.C - Columbine - Preliminary 30% Plan Package	17	17	05-Dec-17	28-Dec-17	169	□ S1.11.C - Columbine;-:Preliminary 30% Plan Package:
S1.11C-2020	S1.11.C - Columbine - QC / CJV / Interdiscipline	5	5	29-Dec-17	05-Jan-18	169	I S1:11.C:-Columbine - QC / CJV/ Interdiscipline
S1.11C-2050	S1.11.C - Columbine - Finalize	5	5	08-Jan-18	12-Jan-18	169	I S1.11.C - Columbine - Finalize
S1.11C-2060	S1.11.C - Columbine - Preliminary (30% Level)Plan Package Submittal	0	0		12-Jan-18	169	♦ \$1.11;C - Columbinė - Preliminary (30% Level)Plan Pa¢kage Submittal
S1.11C-2070	S1.11.C - Columbine - CJV Document Processing	5	5	15-Jan-18	19-Jan-18	169	I S1.11.C + Calumbine - CJV Dacument Processing
S1.11C-2080	S1.11.C - Columbine - Submit Preliminary (30% Level)Plan Package to CDOT	0	0		19-Jan-18	169	★ S1.11; ¢ - ¢olumbine - Submit Preliminary (30%; Level) Plan Package to ¢₽ФТ

Actual Level of Effort Actual Work

Critical Remaining Work Milestone

Page 252 of 399 TASK filter: All Activities





	Activity Name	J. g J.	Rem Dur	Start	Finish	Total Float 2017	2018 2019 2020 2021 2022 2023
0.110.000					22 = 1 12		
S1.11C-2090	S1.11.C - Columbine - CDOT Review - 30%	15	15	22-Jan-18	09-Feb-18	169	□ \$1.11;C - Columbine - CDOT Review - 30%
S1.11C-2100	S1.11.C - Columbine - Comment Resolution Meeting (Optional)	1	1	09-Feb-18	09-Feb-18	169	II \$1. 11 :C - Columbine ÷ Comment Resolution Meeting (Optional)
S1.11C - Columbine Stre	et over I70 - Final (100% Level) Plan Package	115	115	15-Jan-18	25-Jun-18	155	
S1.11C-3000	S1.11.C - Columbine - 100% Design	115	115	15-Jan-18	25-Jun-18	155	S1.11.C - Columbirle - 100% Design
S1.11C-3010	S1.11.C - Columbine - Roadway Geometry Check	3	3	15-Jan-18	17-Jan-18	160	II. S1.11:Ç - Çqlumbine - Readway Geometry Check
S1.11C-3020	S1.11.C - Columbine - Final Geotechnical Report	10	10	15-Jan-18	26-Jan-18	173	II St.:11.C. Columbine Final Geotechnical Report:
S1.11C-3030	S1.11.C - Columbine - Superstructure Design	25	25	18-Jan-18	21-Feb-18	160	□ S1.11.C ÷ Columbine - Superstructure Design
■ S1.11C-3040	S1.11.C - Columbine - Substructure Design	20	20	18-Jan-18	14-Feb-18	165	□ S1.11:C - Columbine - Substructure Design
■ S1.11C-3050	S1.11.C - Columbine - Foundation Design	20	20	18-Jan-18	14-Feb-18	165	☐ S1.11:C - Columbine - Foundation Design
■ S1.11C-3060	S1.11.C - Columbine - Drawing Production (CADD)	20	20	25-Jan-18	21-Feb-18	160	□ S1.11.C - Columbine - Drawing Production (CADD)
■ S1.11C-3070	S1.11.C - Columbine - Internal 60% Design Package	0	0		21-Feb-18	160	♦ S1.11.C - Columbine - Internal 60% Design Package
■ S1.11C-3080	S1.11.C - Columbine - Independent Design Check	10	10	22-Feb-18	07-Mar-18	160	D S1:11, C;-Columbine - Independent Design;Check
■ S1.11C-3090	S1.11.C - Columbine - Design Revisions	15	15	23-Feb-18	15-Mar-18	160	□ S1.11.C - Columbine + Design Revisions
S1.11C-3100	S1.11.C - Columbine - Drawing Revisions (CADD)	15	15	23-Feb-18	15-Mar-18	160	□ S1.11.C - Columbine - Drawing Révisions (CADD)
S1.11C-3110	S1.11.C - Columbine - Special Provisions	10	10	02-Mar-18	15-Mar-18	160	3 S1.11.C - Columbine - Special Provisions
S1.11C-3120	S1.11.C - Columbine - Comment Resolution Meeting	10	1	08-Mar-18	08-Mar-18	160	I S1:11.C:-Columbine - Comment Resolution Meeting
	Ţ.	1		-			
S1.11C-3130	S1.11.C - Columbine - Final Bridge Drainage Memo	3	3	13-Mar-18	15-Mar-18	165	
S1.11C-3140	S1.11.C - Columbine - 100% Plan Package	5	5	10-Apr-18	16-Apr-18	143	II \$1.11.C - Columbine - 100% Plan Package
S1.11C-3170	S1.11.C - Columbine - QC / CJV / Interdiscipline	5	5	17-Apr-18	23-Apr-18	143	II S1.11.C - Columbine - QC/ CJV / Interdiscipline
S1.11C-3180	S1.11.C - Columbine - Final Design	5	5	24-Apr-18	30-Apr-18	143	[] S1:11.C- Columbine - Final Design
S1.11C-3190	S1.11.C - Columbine - Submit Final (100% Level) Plan Package to CJV	0	0		30-Apr-18	143	♦ S1:11.C - Columbine - Submit Final (100% Level) Plan Package to CJV
■ S1.11C-3200	S1.11.C - Columbine - CJV Document Processing	5	5	01-May-18	07-May-18	143	I S1:11.C-:Columbine - CJV:Document Processing
S1.11C-3210	S1.11.C - Columbine - Submit Final (100% Level) Plan Package to CDOT	0	0		01-Jun-18	143	♦ S1;11.C;- Columbine - Submit Final (100% Level) Plan Package to CDOT
S1.11C-3220	S1.11.C - Columbine - CDOT Review - 100%	15	15	04-Jun-18	22-Jun-18	155	□: S1.11.C - Columbine - CDOT Review - 100%
		15	15				
S1.11C-3230	S1.11.C - Columbine - Comment Resolution Meeting (Mandatory)	'	'	25-Jun-18	25-Jun-18	155	ll: S1.:11.C - Columbirle - Comment Resolution Meeting (Mandatory)
	eet over I70 - Release for Construction (RFC)	49	49	24-Sep-18	03-Dec-18	93	
S1.11C-4000	S1.11.C - Columbine - Release for Construction (RFC)	49	49	24-Sep-18	03-Dec-18	93	S1:11.C:-Columbine -: Release for Construction (RFC)
S1.11C-4010	S1.11.C - Columbine - Design/Drawings Revisions	10	10	24-Sep-18	05-Oct-18	93	🏮 Ṣ1:11.C: -Columbine - Design/Drawings Revisions
S1.11C-4020	S1.11.C - Columbine - Update Special Provisions	5	5	24-Sep-18	28-Sep-18	98	S1:11.C- Columbine - Updatė Special Provisions
S1.11C-4030	S1.11.C - Columbine - RFC Documents	3	3	08-Oct-18	10-Oct-18	93	I \$1:11:G - Columbine - RFC Documents
S1.11C-4060	S1.11.C - Columbine - QC / CJV / Interdiscipline	5	5	11-Oct-18	17-Oct-18	93	II: S1.11.C - Columbine - QC / CJV / Interdiscipline
S1.11C-4070	S1.11.C - Columbine - Finalize RFC Package	9	9	18-Oct-18	30-Oct-18	93	I S1.11.C - Columbine ∹Finalize RFC Package
S1.11C-4080	S1.11.C - Columbine - Release for Construction (RFC) Submittal to CJV	0	0		30-Oct-18	93	♦ S1:11.C - Columbine - Release for Construction (RFC) Submittal to CJV
S1.11C-4090	S1.11.C - Columbine - CJV Document Processing	3	3	31-Oct-18	02-Nov-18	93	I S1:11.C - Columbine - CJV Document Processing
S1.11C-4100	S1.11.C - Columbine - Release for Construction (RFC) Submittal to CDOT	0	0	31-00-10	02-Nov-18	93	◆ S1:11.C - Columbine - Release for Construction (RFC) Submittal to CDOT
	(,	_					
S1.11C-4110	S1.11.C - Columbine - CDOT Review - RFC	13	13	05-Nov-18	21-Nov-18	93	III S†.11.¢ - ¢olumbine - CDOT Review - RFO
S1.11C-4120	S1.11.C - Columbine - Comment Resolution Meeting	1	1	26-Nov-18	26-Nov-18	93	l S1.11.C - Columbine - Comment Resolution Meeting
S1.11C-4130	S1.11.C - Columbine - Acceptance	0	0		26-Nov-18	93	♦ S1.11.C - Columbirie:- Abdeptance
S1.11C-4140	S1.11.C - Columbine - Final	5	5	27-Nov-18	03-Dec-18	93	I S1.11.CColumbine - Final
■ S1.11C-4150	S1.11.C - Columbine - RFC Documents to Field	0	0		03-Dec-18	93	◆ S1.11.C Columbine - RFC Documents to Field
S1.11.A - E-17-AEL 170 Cov	ver Structure	244	244	19-Feb-18	04-Feb-19	152	
S1.11.A - E-17-AEL 170 (Cover Structure - Structural Concept Reports / Plans	98	98	19-Feb-18	06-Jul-18	42	
S1.11A1010	Cover Tunnel - Structural Concept Reports / Plans	98	98	19-Feb-18	06-Jul-18	42	Cover:Tunnel - Structural:Concept Reports/ Plans
S1.11A1000	Cover Tunnel - Preliminary Geotechnical Report	5	5	19-Feb-18	23-Feb-18	34	Cover Tunnel - Preliminary Geotechnical Report
S1.11A1020	Cover Tunnel - Conceptual Design / Layout	20	20	19-Feb-18	16-Mar-18	19	Cover Tunnel - Conceptual Design / Layout
S1.11A1030	Cover Tunnel - Roadway Alignment / Profile	2	2	19-Feb-18	20-Feb-18	19	I Cover Tunnel - Roadway Alignment / Profile
S1.11A1040	Cover Tunine - Roadway Alignment / Profile	10	10	19-Neb-18	30-Mar-18	19	I Cover Tunnel - Concept Plans
	·					19	
S1.11A1050	Cover Tunnel - Concept Report	10	10	19-Mar-18	30-Mar-18		Cover Turinel - Concept Report Concept R
S1.11A1080	Cover Tunnel - Prepare Concept Package	5	5	02-Apr-18	06-Apr-18	19	I Cover Tunnel - Prépare Concept Package
S1.11A1090	Cover Tunnel - QC / C.W / Interdiscipline	5	5	09-Apr-18	13-Apr-18	19	II Cover Tunin el - QC / CJV / Interdiscipline
S1.11A1120 S1.11A1130	Cover Tunnel - Finalize Structural Concept Reports / Plans Cover Tunnel - Submit Structural Concept Reports and Plans to CJV	0	0	16-Apr-18	18-Apr-18 18-Apr-18	19	I Cover Tunnel - Finalize Structural Concept Reports / Plans ★ Cover Tunnel - Submit Structural Concept Reports and Plans to CJV
S1.11A1150	Cover Tunnel - CJV Document Processing	5	5	19-Apr-18	25-Apr-18	78	II Cover Tunnel - CJV Document Processing
S1.11A1180	Cover Tunnel - Submit Structural Concept Reports and Plans to CDOT	0	0	F	15-Jun-18	42	Cover Tunn el - Submit Structural Concept Reports and Plans to CDOT.
	23.2.2.2.2.2.2.2.2.2.2.2.2.2.2.2.2.2.2.						

Critical Remaining Work Actual Level of Effort Actual Work Milestone

Page 253 of 399 TASK filter: All Activities





	Activity Name	Orgl Dur	Rem Dur	Start	Finish	Total	7 0040 0040 0000 0000 0000
						Float 2017	7 2018 2019 2020 2021 2022 2023 20
■ S1.11A1190	Cover Tunn el - CDOT Review - Structural Concept	14	14	18-Jun-18	06-Jul-18	42	□ Cover;Tunnel -: CDOT;Review - Structural Concept
■ S1.11A1240	Cover Tunnel - Comment Resolution Meeting (Optional)	1	1	06-Jul-18	06-Jul-18	42	1 Cover Tunnel - Comment Resolution Meeting (Optional)
S1.11.A - E-17-AEL 170	Cover Structure - Preliminary (30% Level) Plan Package	98	98	19-Feb-18	06-Jul-18	99	
S1.11A1060	Cover Tunnel 30% - 30% Design	98	98	19-Feb-18	06-Jul-18	99	Cover Tunnel 30% - 30% Design
■ S1.11A1070	Cover Tunnel 30% - Preliminar y 30% Plan Package	35	35	19-Feb-18	06-Apr-18	135	☐ Cover Tunnel 30% - Preliminary 30% Plan Package
S1.11A1270	Cover Tunnel 30% - QC / CJV / Interdiscipline	5	5	09-Apr-18	13-Apr-18	135	;I. Cover Tunnel 30% - QC / CJV / Interdiscipline;
S1.11A1280	Cover Tunn el 30% - Finalize	3	3	16-Apr-18	18-Apr-18	135	Cover Tunnel 30% - Finalize
S1.11A1300	Cover Tunnel 30% - Preliminary (30% Level) Plan Pack age Submitta I	0	0	10 / (р. 10	18-Apr-18	135	Cover Tunnel 30% - Preliminary (30% Level) Plani Palokage Submitta I
SI.HAISOO	Cover runnia 30% - Frammary (30% Lever) har rackage Gubrinuar	0			10-Api-10	155	Cover name 50% - reminer y (50% tever) has having the mile.
S1.11A1310	Cover Tunnel 30% - CJV Document Processing	5	5	19-Apr-18	25-Apr-18	135	© Cover Turinel 30% - CJV Dodument Processing
S1.11A1330	Cover Tunnel 30% - Submit Preliminary (30% Level) Plan Package to CDOT	0	0	13 / (р) 10	15-Jun-18	99	Cover Tunnel 30% - Submit Preliminary (30% Level) Plan Package to GDOT
S1.11A1330	Cover fulling 50% - Submit Freimminary (50% Lever) Flam Fackage to CDOT	0	ı		13-3411-16	99	Cover to the 50% - Strong Felling 1/ (50% Ceve) right rackage to GDO (
■ S1.11A1340	Cover Tunnel 30% - CDOT Review - 30%	14	14	18-Jun-18	06-Jul-18	99	□ Cover Tunnel 30% - CDOT Review - 30%
\$1.11A1390	Cover Tunnel 30% - Comment Resolution Meeting (Optional)	1	1	06-Jul-18	06-Jul-18	99	Gover Tunnel 30% - Comment Resolution Meeting (Optional)
) Gover i fumilie 30/a - Gomment nesquinion preemig (Ophionari)
	Cover Structure - Final (100% Level) Plan Package	153	153	19-Apr-18	26-Nov-18	152	
S1.11A1140	Cover Tunnel 100% - 100% Design	153	153	19-Apr-18	26-Nov-18	152	Cover Tunnel:100% - 100% Design
S1.11A1160	Cover Tunn el 100% - Final Geotechnical Report	10	10	19-Apr-18	02-May-18	77	☐ Cover Tunnel 1:00% - Final Geotechnical Report
S1.11A1170	Cover Tunn el 100% - Roadway Geometry Check	3	3	19-Apr-18	23-Apr-18	19	II. Cover Tunn el 100% - Roadway Geometry Check
S1.11A1210	Cover Tunnel 100% - Substructure Design	60	60	19-Apr-18	13-Jul-18	37	Çover Tunnel 1 00% - Substructure Design
S1.11A1200	Cover Tunnel 100% - Foundation Design	60	60	24-Apr-18	18-Jul-18	34	Cover Tunnel 1 00% ⊰ Foundation Design
S1.11A1220	Cover Tunn el 100% - Super structure Design	70	70	24-Apr-18	01-Aug-18	19	Cover:Tunnel 1:00% - Superstructure Design:
■ S1.11A1230	Cover Tunnel 100% - Drawing Production (CADD)	70	70	01-May-18	08-Aug-18	19	Cover Tunnel 100% - Drawing Production (CADD)
S1.11A1290	Cover Tunnel 100% - Internal 60% Design Package	0	0		08-Aug-18	19	♦ Cover Tunnel 100% - Internal 60% Design Package
■ S1.11A1320	Cover Tunnel 100% - Independent Design Check	10	10	09-Aug-18	22-Aug-18	60	© Cover Tunnel 100% - Independent Design Check
S1.11A1350	Cover Tunnel 100% - Drawing Revisions (CADD)	25	25	09-Aug-18	13-Sep-18	51	Cover Tunnel 1 00% - Drawing Revisions (CADD)
S1.11A1360	Cover Tunn el 100% - Design Revisions	25	25	09-Aug-18	13-Sep-18	51	Design Revisions
S1.11A1380	Cover Tunnel 100% - Comment Resolution Meeting	1	1	23-Aug-18	23-Aug-18	60	Cover Turnel 100% - Comment Resolution Meeting
\$1.11A1400	Cover Tunnel 100% - Final Bridge Drainage Memo	3	3	28-Aug-18	30-Aug-18	60	Cover Tunnel 100% - Final Bridge Drainage Memo
	5 5			-			
S1.11A1370	Cover Tunnel 100% - Special Provisions	10	10	30-Aug-18	13-Sep-18	51	Cover Tunnel 1 00% - Special Provisions
S1.11A1410	Cover Tunnel 100% - 100% Plan Package	5	5	14-Sep-18	20-Sep-18	51	II: Cover Tunnel 100% - 100% Plan Package
S1.11A1420	Cover Tunn el 100% - QC / CJV / Interdiscipline	5	5	21-Sep-18	27-Sep-18	151	Cover:Tunnel.100% - QC:/CJV:/:Interdiscipline:
S1.11A1450	Cover Tunn el 100% - Final Design Package	5	5	28-Sep-18	04-Oct-18	151	■ Cover Tunnel 1:00% - Final Design Package
S1.11A1460	Cover Tunnel 100% - Submit Final (100% Level) Plan Package to CJV	0	0		04-Oct-18	151	🔷 Çover Tunnel 1:00%- Submit Final (1:00% Level) Plan Package to CJV
S1.11A1470	Cover Tunnel 100% - CJV Document Processing	5	5	05-Oct-18	11-Oct-18	151	10 Çqver Tunnel 100% - CJV Dʻo¢ument Proʻoessing
■ S1.11A1480	Cover Tunnel 100% - Submit Final (100% Level) Plan Package to CDOT	0	0		02-Nov-18	151	→ Cover Tunnel 1:00% - Submit Final (1:00% Level) Plan Package to CDOT
■ S1.11A1490	Cover Tunnel 100% - CDOT Review - 100%	13	13	05-Nov-18	21-Nov-18	152	III: Cover Tunnel 100% - CD OT Réview;-100%
S1.11A1520	Cover Tunnel 100% - Comment Resolution Meeting (Mandatory)	1	1	26-Nov-18	26-Nov-18	152	l. Cover Tunnel 100% - Comment Resolution Meleting (Mandatory):
S1.11.A - E-17-AEL 170	Cover Structure - Release for Construction (RFC)	58	58	09-Nov-18	04-Feb-19	152	
S1.11A1500	Cover Tunnel RFC - Release for Construction (RFC)	58	58	09-Nov-18	04-Feb-19	152	Cover Tunnel RFC - Release for Construction (RFC)
S1.11A1510	Cover Tunnel RFC - Design/Drawings Revisions	15	15	09-Nov-18	03-Dec-18	152	□ Cover Tunnel RFC - Design/Drawings Revisions
S1.11A1530	Cover Tunnel RFC - Update Special Provisions	10	10	16-Nov-18	03-Dec-18	152	☐ Gover Tunnel RFC - Update Special Provisions
S1.11A1540	Cover Tunnel RFC - RFC Documents	5	5	04-Dec-18	10-Dec-18	152	1 Cover Tunnel RFC - RFC Documents
S1.11A1550	Cover Tunn el RFC - QC / CJV / Interdiscipline	5	5	11-Dec-18	17-Dec-18	152	II Cover Tunnel RFC- QC/\CJV (Interdiscipline
S1.11A1580	Cover Tunnel RFC - Finalize RFC Package	7	7	18-Dec-18	27-Dec-18	152	Cover Turinel RFC - Finalize RFC Package
S1.11A1590	Cover Tunnel RFC - Release for Construction (RFC) Submittal to CJV	0	0	10 000 10	27-Dec-18	152	◆ Cover Turiniel RFC - Release for Construction (RFC) Submittal to CJV
51.11A1330	Cover runnarii o-rraease la constitucion (rii o) cubinitario cov	0			27-060-10	152	♥ cover italiana o niceasena constituidad o o constituidad o c
■ S1.11A1600	Cover Tunnel RFC - CJV Document Processing	5	5	28-Dec-18	04-Jan-19	152	Cover Tunnel RFC - C.V/ Document Processing
			-	20-060-10	-		· · · · · · · · · · · · · · · · · · ·
S1.11A1610	Cover Tunnel RFC - Release for Construction (RFC) Submittal to CDOT	0	0		04-Jan-19	152	◆ Cover Tunnel RFC - Release for Construction (RFC) Submittal to CDOT
C1 11 A 1 COO	Cover Tunnel DEC. CDOT Devices. DEC	15	1.5	07 lon 10	25 lon 10	150	III Cover Tunned DEC CROCT Decision DEC
S1.11A1620	Cover Tunnel RFC - CDOT Review - RFC	15	15	07-Jan-19	25-Jan-19	152	☐ Cover Tunn d RFC - CDOT Review - RFC
S1.11A1630	Cover Tunnel RFC - Comment Resolution Meeting	1	1	28-Jan-19	28-Jan-19	152	(Cover:Tunnel:RF.C - Comment:Resolution Meeting
S1.11A1640	Cover Tunnel RFC - Acceptance	0	0		28-Jan-19	152	. Cover:Turinel: RF:C-: Acceptance:
S1.11A1650	Cover Tunn el RFC - Final	5	5	29-Jan-19	04-Feb-19	152	D: Cover Tunnel RFC - Final
S1.11A1660	Cover Tunnel RFC - RFC Documents to Field	0	0		04-Feb-19	152	◆ Cover Tunin el RFC - RFC Documentsto Field
Tunnel Area, Cover Plant		161	161	28-Aug-18	16-Apr-19	855	
Cover Plant Buildings	- Structural Concept Reports / Plans	60	60	28-Aug-18	20-Nov-18	101	
ST.70.01.1000	Cover Plant Buildings - Structural Concept Reports / Plans	60	60	28-Aug-18	20-Nov-18	101	Cover Plant Buildings - Structural Concept Reports / Plans
	Cover Plant Buildings - Conceptual Design / Layout	20	20	28-Aug-18	25-Sep-18	101	Cover Plant Buildings - Conceptual Design / Layout
ST.70.01.1020	J 3 ·,				· ·		
ST.70.01.1020 ST.70.01.1010	Cover Plant Buildings - Roadway Alignment / Profile	2	2	24-Sep-18	25-Sep-18	101	I Cover Plant Buildings - Roadway Alignment / Profile

◆ Milestone

Page 254 of 399 TASK filter: All Activities





		Activity Name	Orgl Dur	r tom Bar	Start	Finish	Total	17 0010 0010 0000 0001 0000 0000
ETHER 1905 Cover furth Aller Company 10 10 Jeff Mill Cover 10 10 Cover furth Aller Cover Cover furth A							Float 20	
## 6720x1504 Over Part Bakker, Annual Part 1 10 Over Part Bakker, Annual Part 1 Over Part Bakker, Annual Part Part Bakker, Annual Part Part Bakker, Annual Part Part Bakker, Annual Part Bakker, A	ST.70.01.1030	Cover Plant Buildings - Concept Report	10	10	26-Sep-18	09-Oct-18		
9. 0001 100		<u> </u>					-	
## STACK-1980 Coor President of Court President Court Court Court (Free President Court Co								
## STADUMO Coor Print Bulbon Private Private Coop Report Page 1 ## STADUMO Coor Private Report Page 1 ## STADUMO Coor Private Report Private Coop Report Page 1 ## STADUMO Coor Private Report Private Coop Report Private Coop Report Private Coop Report Private Coop Report Private Coop Report Private Coop Report Private Coop Report Private Coop Report Private Coop Report Private Coop Report Private Coop Report Private Coop Report Private Coop Report Private Coop Report Private Coop Report Private Report Private Coop Report Private Report Priva								4-1
STRICT TO Coor Part Landing - Steam Disease (Dame House) Corp.		·	-	-				· · · · · · · · · · · · · · · · · · ·
37 Fig. 110	ST.70.01.1090	Cover Plant Buildings - Finalize Structural Concept Reports / Plans	3	3	19-Oct-18	23-Oct-18	101	I. Cover Plaṇt;Buildings - Finalize Structural Concept Reports / Plans
STA11190 Cover Pert Full Ages Control Processing Personal Processing Personal Processing Personal Persona	ST.70.01.1100	Cover Plant Buildings - Submit Structural Concept Reports and Plans to CJV	0	0		23-Oct-18	101	◆ Cover Plant Buildings - Submit Structural Concept Reports and Plans to CJV
STRICT Control Contr	ST.70.01.1110	Cover Plant Buildings - CJV Document Processing	5	5	24-Oct-18	30-Oct-18	101	II. Cover Plant Buildings - CJV Document Processing
STANCE THE Cover From Labelery - Comment Residency More (Cover All Labelery Cover Cove	ST.70.01.1120	Cover Plant Buildings - Submit Structural Concept Reports and Plans to CDOT	0	0		30-Oct-18	101	
Cover Plane Buildings - Previously (See Leaf Plane Package 10 10 10 10 10 10 10 1	ST.70.01.1130	Cover Plant Buildings - CDOT Review	15	15	31-Oct-18	20-Nov-18	101	☐ Cover Plant Buildings - CDOT Review
STATE 1970	ST.70.01.1140	Cover Plant Buildings - Comment Resolution Meeting (Optional)	1	1	20-Nov-18	20-Nov-18	101	II. Cover Plant Buildings - Comment Resolution Meeting (Optional):
STRUCKLOUD Come Peter Database SVD, Design SVD, Desi	Cover Plant Ruildings - Prel	liminary (30% Level) Plan Package	60	60	28-Aug-18	20-Nov-18	956	
ST.00.0 Coor First Markey - Perminay Standard Reviews 5		, , ,						Church Digitalizated (2007) Debited
\$773.13.100 Cover Plant Subtines - White Plantage		5 5						. , , , , , , , , , , , , , , , , , , ,
ST70.15.1000 Concer Pert Autoring - 2015. Var North Age - 2015 15 Concer Pert Autoring - 2015. Pert Age - 2015 15 Concer Pert Autoring - 2015. Pert Age - 2015 15 Concer Pert Autoring - 2015. Pert Age - 2015 15 Concer Pert Age - 2015 15 Conc			-					
## ST21.0 1995 Cover Plant Buildings - 20% Pum Pootage Finisher ## ST21.0 1995 Cover Plant Buildings - 20% Pum Pootage Submitted ## ST21.0 1995 Cover Plant Buildings - 20% Pum Pootage Submitted ## ST21.0 1995 Cover Plant Buildings - 20% Pum Pootage Submitted ## ST21.0 1995 Cover Plant Buildings - 20% Pum Pootage Submitted ## ST21.0 1995 Cover Plant Buildings - 20% Pum Pootage Submitted ## ST21.0 1995 Cover Plant Buildings - 20% Pum Pootage Submitted ## ST21.0 1995 Cover Plant Buildings - 20% Pum Pootage Submitted ## ST21.0 1995 Cover Plant Buildings - 20% C	ST.70.10.1020	Cover Plant Buildings - Preliminary 30% Plan Package	5	5	05-Oct-18	11-Oct-18		1 Cover Plant Buildings - Preliminary 30% Plan Package
□ 57.01.01500 Over Pert Blacking - Freidmanny (30% Leverifare Probages Sourceal □ 57.01.01500 Over Pert Blacking - Sol. CV Dobumer Probages CDOT □ 5 5 5 26-Over 19 10 10 10 10 10 10 10 10 10 10 10 10 10	ST.70.10.1030	Cover Plant Buildings - 30% Plan Package QC / CJV / Interdiscipline	5	5	12-Oct-18	18-Oct-18	101	. II. Cover Plant Buildings 30% Plan Package QC / CJV / Interdiscipline
## ST7-19-1090 Cover Pent Buttings - 30% CAY Document Processing ST7-19-10-1090 Cover Pent Buttings - 30% CAY Document Processing ST7-19-10-1090 Cover Pent Buttings - 30% COVER PENT Buttings - 30% COVER PENT Buttings - 30% COVER PENT Buttings - 30% COVER PENT Buttings - 30% COVER PENT BUTTINGS - 30% COVER PENT BUTTING	ST.70.10.1060	Cover Plant Buildings - 30% Plan Package Finalize	3	3	19-Oct-18	23-Oct-18	101	I Cover Plant Buildings - 30% Plant Package Finalize
## ST7-0.1.1090 Cover Part Buildings - Study Predictivery (20% Level/Plan Package in CDOT 0 0 0.0-0.1 10 0 0.0-0.1 10 0 0.0-0.1 10 0 0.0-0.1 10 0 0.0-0.1 10 0.0-0.1	ST.70.10.1070	Cover Plant Buildings - Preliminary (30% Level)Plan Package Submittal	0	0		23-Oct-18	101	:♦ Cover Plant:Buildings - Preliminary (30% Level)Plan Package Submittal
## ST7-0.1.1090 Cover Part Buildings - Study Predictivery (20% Level/Plan Package in CDOT 0 0 0.0-0.1 10 0 0.0-0.1 10 0 0.0-0.1 10 0 0.0-0.1 10 0 0.0-0.1 10 0.0-0.1	ST.70.10.1080	Cover Plant Buildings - 30% CJV Document Processing	5	5	24-Oct-18	30-Oct-18	101	l Cover:Plant Buildings - 30% CJV:Document Processing
ST70.101110 Cover Plant Buildings - Pink (Post Pack Service) Str. 20.0000 Cover Plant Buildings - Find (100% Levely) Pane Pack Service) Str. 20.0000 Cover Plant Buildings - 100% Design Str. 20.0000 Str. 20.00000 Str. 20.00000 Str. 20.00000 Str. 20.00000 Str. 20.00000 Str. 20.0000000000000000000000000000000000				0				4 - x - p - q - x - p - q - x - p - q - x - p - q - p - q - p - q - p - q - x - q - x - q - x - q - x - q - x - q - x - q - x - q - x
ST70.20.1100 Cover Plant Buildings - Final (100% Lever) Revolution Meeting (Optional) 1 20-Nov-18 20-Nov-18 101	ST 70 10 1100	Cover Plant Buildings 200/ CDOT Pavious	15	15	21 Oct 19	20 Nov 19	101	El Church Photel Districtory (2007) CDCT Polying
ST 70.20 1000								
ST70.20.1000 Cover Plant Bukings - 100°N- Dosign Geometry Check 3 3 3 2 Nov. 18 101	Cover Blant Buildings Fine	ol (100% Level) Plan Poskage	57	57	21 Nov 19	12 Ech 10	101	
ST722.01010 Cover Plant Buildings. 2004 Security Chrok. ST72.02.1020 Cover Plant Buildings. Plant Security Chrok. ST72.02.1030 Cover Plant Buildings. Plant Security Buildings. Plant Buildings. Plant Security Buildings. Plant Buildings. Plant Security Buildings. Plant Buildings. Pla								Pili bili bili bili bili bili bili
ST.702.0.1020 Cover Plant Buildings - Plana Contechnical Report ST.702.0.1030 Cover Plant Buildings - Plana Contechnical Report ST.702.0.1030 Cover Plant Buildings - Plana Contechnical Report ST.702.0.1040 Cover Plant Buildings - Plana Contechnical Report ST.702.0.1050 Cover Plant Buildings - Plana Contechnical Report ST.702.0.1050 Cover Plant Buildings - North Contechnical Report ST.702.0.1050 Cover Plant Buildings - North Contechnical Report ST.702.0.1050 Cover Plant Buildings - North Contechnical Report ST.702.0.1050 Cover Plant Buildings - North Contechnical Report ST.702.0.1050 Cover Plant Buildings - North Contechnical Report ST.702.0.1050 Cover Plant Buildings - North Contechnical Report ST.702.0.1050 Cover Plant Buildings - North Contechnical Report ST.702.0.1050 Cover Plant Buildings - North Contechnical Report ST.702.0.1050 Cover Plant Buildings - North Contechnical Report ST.702.0.1050 Cover Plant Buildings - North Contechnical Report ST.702.0.1050 Cover Plant Buildings - North Contechnical Report ST.702.0.1050 Cover Plant Buildings - North Contechnical Report ST.702.0.1050 Cover Plant Buildings - North Contechnical Report ST.702.0.1050 Cover Plant Buildings - North Contechnical Report ST.702.0.1050 Cover Plant Buildings - North Contechnical Report ST.702.0.1050 Cover Plant Buildings - North Contechnical Report ST.702.0.1150 Cover Plant Buil			-					
ST.70.20.1030 Cover Plant Buildings - Prepare 100% Design Package 0 0 0 0 0 0 0 0 0 0 0 0 0 0 0 0 0 0 0		. ,	3	3	21-Nov-18			
ST70.20.1090 Over Plant Buildings - Internal 60% Design Package 0 0 0 0 0-0-18 101	ST.70.20.1020	Cover Plant Buildings - Final Geotechnical Report	5	5	21-Nov-18	29-Nov-18	101	Cover:Plant Buildings + Final Gedtechnical Report
ST.70.20.1050 Cover Plant Buildings - 100% (occurrent Design Check 5 5 07-De-18 13-De-18 101 1 Cover Plant Buildings - 100% (occurrent Residue) 1 1 14-De-18 101 1 100% (occurrent Residue) 1 1 14-De-18 101 1 100% (occurrent Residue) 1 1 14-De-18 101 1 100% (occurrent Residue) 1 1 1 100% (occurrent Residue) 1 1 1 1 1 1 1 1 1	ST.70.20.1030	Cover Plant Buildings - Prepare 100% Design	10	10	21-Nov-18	06-Dec-18	101	□ Cover Plant Buildings - Prepare 100% Design
ST.70.20.1050 Cover Plant Buildings - 100% Independent Design Check 5 5 07-De-18 13-De-18 101 1 Cover Plant Buildings - 100% Comment Resolution Meeting 1 14-De-18 101 1 Cover Plant Buildings - 100% Comment Resolution Meeting 1 14-De-18 101 1 Cover Plant Buildings - 100% Cover Plant Buildings - 100% Cover Plant Buildings - 100% Cover Plant Buildings - 100% Cover Plant Buildings - 100% Cover Plant Buildings - 100% Cover Plant Buildings - 100% Cover Plant Buildings - 100% Cover Plant Buildings - 100% Special Provisions 2 2 20-De-18 21-De-18 101 1 Cover Plant Buildings - 100% Special Provisions 2 2 20-De-18 21-De-18 101 1 Cover Plant Buildings - 100% Special Provisions 2 2 20-De-18 21-De-18 101 1 Cover Plant Buildings - 100% Special Provisions 2 2 20-De-18 21-De-18 101 1 Cover Plant Buildings - 100% Special Provisions 2 2 20-De-18 21-De-18 101 1 Cover Plant Buildings - 100% Special Provisions 2 2 20-De-18 21-De-18 101 1 Cover Plant Buildings - 100% Special Provisions 2 2 20-De-18 21-De-18 101 1 Cover Plant Buildings - 100% Special Provisions 2 2 20-De-18 21-De-18 101 1 Cover Plant Buildings - 100% Special Provisions 2 2 20-De-18 21-De-18 101 1 Cover Plant Buildings - 100% Special Provisions 2 20-De-18 21-De-18 101 1 Cover Plant Buildings - 100% Special Provisions 2 20-De-18 20	ST.70.20.1040	Cover Plant Buildings - Internal 60% Design Package	0	0		06-Dec-18	101	♦ Çover Plant Buildings - Internal 60% Design Package
ST702.0100 Cover Plant Buildings - 100% Comment Resolution Meeting 1 1 14-Dec-18 14-Dec-18 101	ST.70.20.1050	Cover Plant Buildings - 100% Independent Design Check	5	5	07-Dec-18	13-Dec-18	101	I Cover Plant Buildings - 100% Independent Design Check
ST702.01070 Cover Plant Buildings - 100% Design Revisions 3 3 19-De-18 21-De-18 101	ST 70 20 1060		1	1	14-Dec-18	14-Dec-18	101	하는 하는 하는 하는 하는 하는 하는 하는 하는 하는 하는 하는 하는 하
ST.70.20.1080 Cover Plant Buildings - 100% Drawing Revisions (CADD) ST.70.20.1090 Cover Plant Buildings - 100% Special Provisions 2 2 2 20.0e-18 21.De-18 101 ST.70.20.1100 Cover Plant Buildings - 100% Special Provisions ST.70.20.1100 Cover Plant Buildings - 100% CD C LVV Interdiscipline ST.70.20.1100 Cover Plant Buildings - 100% CD C LVV Interdiscipline ST.70.20.1100 Cover Plant Buildings - 100% CD C LVV Interdiscipline ST.70.20.1100 Cover Plant Buildings - 100% CD C LVV Interdiscipline ST.70.20.1150 Cover Plant Buildings - 100% CD C LVV Interdiscipline ST.70.20.1150 Cover Plant Buildings - 100% CD C LVV Interdiscipline ST.70.20.1150 Cover Plant Buildings - 100% CD C LVV Interdiscipline ST.70.20.1150 Cover Plant Buildings - 100% CD C LVV Interdiscipline ST.70.20.1150 Cover Plant Buildings - 100% CD C LVV Interdiscipline ST.70.20.1150 Cover Plant Buildings - 100% CD C LVV Interdiscipline ST.70.20.1150 Cover Plant Buildings - 100% CD C LVV Interdiscipline ST.70.20.1150 Cover Plant Buildings - 100% CD C LVV Interdiscipline ST.70.20.1150 Cover Plant Buildings - 100% CD C Review ST.70.20.1150 Cover Plant Buildings - 100% CD C Review ST.70.20.1150 Cover Plant Buildings - 100% CD C Review ST.70.20.1150 Cover Plant Buildings - 100% CD C Review ST.70.20.1150 Cover Plant Buildings - 100% CD C Review ST.70.20.1150 Cover Plant Buildings - 100% CD C Review ST.70.20.1150 Cover Plant Buildings - 100% CD C Review ST.70.20.1150 Cover Plant Buildings - 100% CD C Review ST.70.20.1150 Cover Plant Buildings - 100% CD C Review ST.70.20.1150 Cover Plant Buildings - 100% CD C Review ST.70.20.1150 Cover Plant Buildings - 100% CD C Review ST.70.20.1150 Cover Plant Buildings - 100% CD C Review ST.70.20.1150 Cover Plant Buildings - 100% CD C Review ST.70.20.1150 Cover Plant Buildings - 100% CD C Review ST.70.20.1150 Cover Plant Buildings - 100% CD C Review ST.70.20.1150 Cover Plant Buildings - 100% CD C Review ST.70.20.1150 Cover Plant Buildings - 100% CD C Review ST.70.20.1150 Cover Plant Buildings - 100			3	3				
ST.70.20.1000 Cover Plant Buildings - 1007-Special Provisions 2 2 2 2-0-0-18 101								
ST.70.20.1100 Cover Plant Buildings - 100% Plan Buildings - 100% CV Plant Buildings								· · · · · · · · · · · · · · · · · · ·
ST.70.20.1130 Cover Plant Buildings - 100% CoV. (Z.V. / Interdiscipline 5 5 0.2-Jan-19 08-Jan-19 101 ST.70.20.1140 Cover Plant Buildings - 100% Final Design 10 1 ST.70.20.1150 Cover Plant Buildings - 100% Final Design 10 1 St. (200 Plant Buildings - 100% Lovel) Plant Package to CJV 0 0 15-Jan-19 101 ST.70.20.1160 Cover Plant Buildings - 100% CJV Document Processing 5 5 16-Jan-19 101 ST.70.20.1160 Cover Plant Buildings - 100% CJV Document Processing 5 5 16-Jan-19 22-Jan-19 101 ST.70.20.1170 Cover Plant Buildings - 100% CJV Document Processing 5 5 16-Jan-19 22-Jan-19 101 Cover Plant Buildings - Cover Plant Buildings - Submit Final (100% Level) Plan Package to CDD Package to								
ST.70.20.1140 Cover Plant Buildings - 100% Final Design 5 5 09-Jan - 19 15-Jan - 19 101	S1.70.20.1100	-	-	5				It ;Clover:Mant:Buildings - 1,00%; Man Mackage
ST.70.20.1150 Cover Plant Buildings - Submit Final (100% Level) Plan Package to CJV 0 0 0 15-Jan-19 101	ST.70.20.1130	Cover Plant Buildings - 100% QC / CJV / Interdiscipline	5	5	02-Jan-19	08-Jan-19		
ST.70.20.1160 Cover Plant Buildings - 100% CJV Document Processing ST.70.20.1170 Cover Plant Buildings - Cover Plant Buildings - Submit Final (100% Level) Plan 0 0 22-Jan-19 101 ST.70.20.1180 Cover Plant Buildings - 100% CDOT Review 15 15 23-Jan-19 12-Feb-19 101 ST.70.20.1190 Cover Plant Buildings - 100% CDOT Review 15 15 23-Jan-19 12-Feb-19 101 ST.70.20.1190 Cover Plant Buildings - 100% Comment Resolution Meeting (Mandatory) 1 1 13-Feb-19 101 ST.70.20.1190 Cover Plant Buildings - 100% Comment Resolution Meeting (Mandatory) 1 1 13-Feb-19 101 ST.70.30.1000 Cover Plant Buildings - Release for Construction (RFC) 49 49 07-Feb-19 16-Apr-19 101 ST.70.30.1010 Cover Plant Buildings - Release for Construction (RFC) ST.70.30.1010 Cover Plant Buildings - Release for Construction (RFC) ST.70.30.1010 Cover Plant Buildings - Release for Construction (RFC) ST.70.30.1020 Cover Plant Buildings - RFC Design/Drawings Revisions ST.70.30.1030 Cover Plant Buildings - RFC Cover Plant Buildings - RFC Design/Drawings Revisions ST.70.30.1030 Cover Plant Buildings - RFC Cover Plant Buildings - RFC Cover Plant Buildings - RFC Design/Drawings Revisions ST.70.30.1030 Cover Plant Buildings - RFC Cover Plant Buildings - RFC Cover Plant Buildings - RFC Design/Drawings Revisions ST.70.30.1030 Cover Plant Buildings - RFC Cover Plant Buildi	ST.70.20.1140	Cover Plant Buildings - 100% Final Design	5	5	09-Jan-19	15-Jan-19	101	:II. Covler Plarit Buildings:-:100% Final Design
ST.70.20.1170 Cover Plant Buildings - Cover Plant Buildings - Submit Final (100% Level) Plan Package to CDDT Package t	ST.70.20.1150	Cover Plant Buildings - Submit Final (100% Level) Plan Package to CJV	0	0		15-Jan-19	101	♦ Cover Plarit Buildings:-Submit Firial (100% Level) Plari Package to CJV
ST.70.20.1170 Cover Plant Buildings - Cover Plant Buildings - Submit Final (100% Level) Plan Package to CDOT	ST.70.20.1160	Cover Plant Buildings - 100% CJV Document Processing	5	5	16-Jan-19	22-Jan-19	101	Cover Plant Buildings - 100% CJV Document Processing
□ ST.70.20.1190 Cover Plant Buildings - 100% Comment Resolution Meeting (Mandatory) 1 1 1 13-Feb-19 101 1 13-Feb-19 101 1 13-Feb-19 101 1 13-Feb-19 1		Cover Plant Buildings - Cover Plant Buildings - Submit Final (100% Level) Plan	0	0				
□ ST.70.20.1190 Cover Plant Buildings - 100% Comment Resolution Meeting (Mandatory) 1 1 1 13-Feb-19 101 1 13-Feb-19 101 1 1 13-Feb-19 101 1 1 13-Feb-19 101 1 1 13-Feb-19 101 1 1 13-Feb-19 101 1 1 13-Feb-19 101 1 1 13-Feb-19 101 1 1 13-Feb-19 101 1 1 13-Feb-19 101 1 1 13-Feb-19 101 1 1 13-Feb-19 101 1 1 13-Feb-19 101 1 1 13-Feb-19 101 1 1 13-Feb-19 101 1 1 13-Feb-19 101 1 1 13-Feb-19 101 1 1 13-Feb-19 101 1 1 13-Feb-19 101 1 1 13-Feb-19 101 1 13-Feb-19 101 1 13-Feb-19 101 1 13-Fe	ST.70 20 1180		15	15	23-Jan-19	12-Feb-19	101	□ Cover Plant Buildings-100% CDOT Review
ST.70.30.1000 Cover Plant Buildings - Release for Construction (RFC) 49 49 07-Feb-19 16-Apr-19 101		0	1	1				
ST.70.30.1000 Cover Plant Buildings - Release for Construction (RFC) 49 49 07-Feb-19 16-Apr-19 101	Cover Plant Buildings Poli	page for Construction (REC)	10	40	07-Ech 19	16-Apr 10	101	
ST.70.30.1010 Cover Plant Buildings - RFC Design/Drawings Revisions 10 10 07-Feb-19 20-Feb-19 101 III Cover Plant Buildings - RFC Design/Drawings Revisions 5 5 14-Feb-19 20-Feb-19 101 III Cover Plant Buildings - RFC Update Special Provisions 5 5 14-Feb-19 20-Feb-19 101 III Cover Plant Buildings - RFC Update Special Provisions 5 5 14-Feb-19 25-Feb-19 101 III Cover Plant Buildings - RFC Documents 3 3 3 21-Feb-19 25-Feb-19 101 III Cover Plant Buildings - RFC Documents 5 5 26-Feb-19 04-Mar-19 101 III Cover Plant Buildings - RFC Documents 5 5 26-Feb-19 101 III Cover Plant Buildings - RFC Documents 5 5 26-Feb-19 101 III Cover Plant Buildings - RFC Documents 5 5 5 26-Feb-19 101 III Cover Plant Buildings - RFC Documents 5 5 5 05-Mar-19 11-Mar-19 101 III Cover Plant Buildings - RFC Package 5 5 5 05-Mar-19 11-Mar-19 101 III Cover Plant Buildings - RFC Package 5 5 5 05-Mar-19 11-Mar-19 101 III Cover Plant Buildings - RFC Package 5 Cover Plant Buildings - Release for Construction (RFC) Submittal to CJV III Cover Plant Buildings - Release for Construction (RFC) Submittal to CJV III Cover Plant Buildings - Release for Construction (RFC) Submittal to CJV III Cover Plant Buildings - RFC CJV Document Processing								
ST.70.30.1020 Cover Plant Buildings - RFC Update Special Provisions 5 5 14-Feb-19 20-Feb-19 101		, ,						
ST.70.30.1030 Cover Plant Buildings - RFC Documents 3 3 21-Feb-19 101 Cover Plant Buildings - RFC Documents 101 Cover Plant Buildings - RFC Documents 101 Cover Plant Buildings - RFC Documents 101 Cover Plant Buildings - RFC Documents 101 Cover Plant Buildings - RFC Documents 101 Cover Plant Buildings - RFC Documents 101 Cover Plant Buildings - RFC Documents 101 Cover Plant Buildings - RFC Documents 101 Cover Plant Buildings - RFC Documents 101 Cover Plant Buildings - RFC Documents 101 Cover Plant Buildings - RFC Documents 101 Cover Plant Buildings - RFC Documents 101 Cover Plant Buildings - RFC Documents 101 Cover Plant Buildings - RFC Documents 101 Cover Plant Buildings - RFC Documents 101 Cover Plant Buildings - RFC Document Processing 101 Cover Plant Buildings - RFC CJV Document Processing 101 Cover								1 - + - - + - - + - - + - -
ST.70.30.1060 Cover Plant Buildings - RFC QC / CJV / Interdiscipline 5 5 5 26-Feb-19 04-Mar-19 101			5	5				
ST.70.30.1070 Cover Plant Buildings - RFC Finalize RFC Package 5 5 05-Mar-19 11-Mar-19 101 \$\frac{1}{2}\$ Cover Plant Buildings - RFC Finalize RFC Package 5 5 05-Mar-19 11-Mar-19 101 \$\frac{1}{2}\$ Cover Plant Buildings - Release for Construction (RFC) Submittal to CJV \$\frac{1}{2}\$ Cover Plant Buildings - RFC CJV Document Processing 5 5 12-Mar-19 101 \$\frac{1}{2}\$ Cover Plant Buildings - RFC CJV Document Processing 5 5 12-Mar-19 101 \$\frac{1}{2}\$ Cover Plant Buildings - RFC CJV Document Processing 5 5 12-Mar-19 101 \$\frac{1}{2}\$ Cover Plant Buildings - RFC CJV Document Processing 5 5 12-Mar-19 101 \$\frac{1}{2}\$ Cover Plant Buildings - RFC CJV Document Processing 5 5 12-Mar-19 101 \$\frac{1}{2}\$ Cover Plant Buildings - RFC CJV Document Processing 5 5 12-Mar-19 101 \$\frac{1}{2}\$ Cover Plant Buildings - RFC CJV Document Processing 5 5 12-Mar-19 101 \$\frac{1}{2}\$ Cover Plant Buildings - RFC CJV Document Processing 5 5 12-Mar-19 101 \$\frac{1}{2}\$ Cover Plant Buildings - RFC CJV Document Processing 5 5 12-Mar-19 101 \$\frac{1}{2}\$ Cover Plant Buildings - RFC CJV Document Processing 5 5 12-Mar-19 101 \$\frac{1}{2}\$ Cover Plant Buildings - RFC CJV Document Processing 5 5 12-Mar-19 101 \$\frac{1}{2}\$ Cover Plant Buildings - RFC CJV Document Processing 5 5 12-Mar-19 101 \$\frac{1}{2}\$ Cover Plant Buildings - RFC CJV Document Processing 5 5 12-Mar-19 101 \$\frac{1}{2}\$ Cover Plant Buildings - RFC CJV Document Processing 5 5 12-Mar-19 101 \$\frac{1}{2}\$ Cover Plant Buildings - RFC CJV Document Processing 5 5 12-Mar-19 101 \$\frac{1}{2}\$ Cover Plant Buildings - RFC CJV Document Processing 5 5 12-Mar-19 101 \$\frac{1}{2}\$ Cover Plant Buildings - RFC CJV Document Processing 5 5 12-Mar-19 101 \$\frac{1}{2}\$ Cover Plant Buildings - RFC CJV Document Processing 5 5 12-Mar-19 101 \$\frac{1}{2}\$ Cover Plant Buildings - RFC CJV Document Processing 5 5 12-Mar-19 101 \$\frac{1}{2}\$ Cover Plant Buildings - RFC CJV Document Processing 5 12-Mar-19 101 \$\frac{1}{2}\$ Cover Plant Buildings - RFC CJV Document Processing 5 12-Mar-19 101 \$\frac{1}{2}\$ Cove	ST.70.30.1030	Cover Plant Buildings - RFC Documents	3	3	21-Feb-19	25-Feb-19	101	l Cover Plant Buildings - RFC Φορμπents
ST.70.30.1080 Cover Plant Buildings - Release for Construction (RFC) Submittal to CJV 0 0 11-Mar-19 101	ST.70.30.1060	Cover Plant Buildings - RFC QC / CJV / Interdiscipline	5	5	26-Feb-19	04-Mar-19	101	II Çov'er',Plant Buildings - RF¢ QC / CJV / Interdiscipline;
ST.70.30.1080 Cover Plant Buildings - Release for Construction (RFC) Submittal to CJV 0 0 11-Mar-19 101	ST.70.30.1070	Cover Plant Buildings - RFC Finalize RFC Package	5	5	05-Mar-19	11-Mar-19	101	1 Covier Plant Buildings - RFC Finalize RFC Package:
		3	-	-				
ST.70.30.1100 Cover Plant Buildings - Release for Construction (RFC) Submittal to CDOT 0 18-Mar-19 101 19 101 101 101 101 101 101 101 10	ST.70.30.1090	· ·	5	5	12-Mar-19	18-Mar-19	101	
		Cover Plant Buildings - Belease for Construction (BEC) Submittal to CDOT	0	0		18-Mar-19	101	A Chilar Plant Ruiltings Pologo for Cancer Letter (PEC) Sulpmittal to COOT

◆ Milestone

Page 255 of 399 TASK filter: All Activities



	Activity Name	Orgl Dur R	nem Dur	Start	Finish	Float 2	
ST.70.30.1110	Cover Plant Buildings - RFC CDOT Review	15	15	19-Mar-19	08-Apr-19	101	JJ S J J J J J A J J A J J A J J A J J A J J A J J A J J A J J A J J A J J A J J A J
ST.70.30.1120	Cover Plant Buildings - RFC Comment Resolution Meeting	1	1	09-Apr-19	09-Apr-19	101	II Cover Plant Buildings - RFC Comment Resolution Meeting
ST.70.30.1130	Cover Plant Buildings - RFC Acceptance	0	0		09-Apr-19	101	Cover Plant Buildings - RFC Acceptance
ST.70.30.1140	Cover Plant Buildings - RFC Final	5	5	10-Apr-19	16-Apr-19	101	II. Cover Plant BuildingsRFC Final
ST.70.30.1150	Cover Plant Buildings - RFC Documents to Field	0	0		16-Apr-19	101	◆ Cover Plant Buildings;-:RFC Documents to Field
Tunnel Area, Ventilation Bu		163	163	21-Dec-18	12-Aug-19	19	3
in the second se	Ple num - Structural Concept Reports / Plans	62	62	21-Dec-18	20-Mar-19	19	
ST.80.01.1150	Ventilation Building and Plenum - Structural Concept Reports / Plans	62	62	21-Dec-18	20-Mar-19	19	Ventilation Building and Plenum + Structural Concept Reports / Plans
C1.00.01.1100	Voltalidation Balloting and Florian Structural October Reports / Faris	02	02	21 000 10	20 10101 13	13	* Similarion Daniella Similarion Contrarion
ST.80.01.1160	Ventilation Building and Plenum - Roadway Alignment / Profile	2	2	21-Dec-18	24-Dec-18	19	I: Ventilation Building and Plenum - Roadway Alighment / Profile:
ST.80.01.1170	Ventilation Building and Plenum - Conceptual Design / Layout	20	20	26-Dec-18	23-Jan-19	19	□ Ventilation Building and Plenum - Conceptual Design / Layout
ST.80.10.1120	Ventilation Building and Plenum - Preliminary Geotechnical Report	5	5	26-Dec-18	02-Jan-19	34	Ventilation Building and Plenum:-Preliminary Geotechnical Report
		-	•				
ST.80.01.1180	Ventilation Building and Plenum - Concept Report	10	10	24-Jan-19	06-Feb-19	19	🗓 Ventilation Building and Plenum - Concept Report
ST.80.01.1190	Ventilation Building and Plenum - Concept Plans	10	10	24-Jan-19	06-Feb-19	19	Ventilation Building and Plenum - Concept Plans
ST.80.01.1200	Ventilation Building and Plenum - Prepare Concept Package	2	2	07-Feb-19	08-Feb-19	19	Ventilation Building; and Plenum - Prepare Concept Package
ST.80.01.1230	Ventilation Building and Plenum - QC / CJV / Interdiscipline	5	5	11-Feb-19	15-Feb-19	19	I Ventilation Building and Plenum - QC / CJV / Interdiscipline
ST.80.01.1270	Ventilation Building and Plenum - Finalize Structural Concept Reports / Plans	3	3	18-Feb-19	20-Feb-19	19	Ventilation Building and Plenum - Finalize Structural Concept Reports / Plans
<u> </u>	Voltailation Balloting and Fiornatin Finalize on courts of hopotion Figure	0		10 1 00 10	2010010	13	
ST.80.01.1240	Ventilation Building and Plenum - Submit Structural Concept Reports and Plans to	0	0		20-Feb-19	19	♦ Ventilation Building and Plenum - Submit Structural Concept Reports and Plans to CJV
	CJV	-	•				
ST.80.01.1280	Ventilation Building and Plenum - CJV Document Processing	5	5	21-Feb-19	27-Feb-19	19	Ventilation Building and Plenum - CUV Document Processing
ST.80.01.1290	Ventilation Building and Plenum - Submit Structural Concept Reports and Plans to	0	0		27-Feb-19	19	♦ Ventilation Building and Plenum - Submit Structural Concept Reports and Plans to CDOT
_	CDOT						
ST.80.01.1250	Ventilation Building and Plenum - CDOT Review	15	15	28-Feb-19	20-Mar-19	19	□ Ventilation Building and Plenum - CD OT Review
ST.80.01.1260	Ventilation Building and Plenum - Comment Resolution Meeting (Optional)	1	1	20-Mar-19	20-Mar-19	19	i. Ventilation Building and Plenum - Comment Resolution Meeting (Optional)
_							
Ventilation Building and	Plenum - Preliminary (30% Level) Plan Package	43	43	21-Jan-19	20-Mar-19	19	
ST.80.10.1130	Ventilation Building and Plenum - 30% Design	43	43	21-Jan-19	20-Mar-19	19	Ventilation Building and Plenum - 30% Design
ST.80.10.1140	Ventilation Building and Plenum - Preliminary 30% Plan Package	15	15	21-Jan-19	08-Feb-19	19	□ Ventilation Building and Plenum - Preliminary 30% Plan Package
ST.80.10.1150	Ventilation Building and Plenum - 30% Plan Package QC / CJV / Interdiscipline	5	5	11-Feb-19	15-Feb-19	19	Ventilation Building and Plenum - 30% Plan Package QC/ CJV/ Interdiscipline
1	1 - 1 - 1 - 1 - 1 - 1 - 1 - 1 - 1 - 1 -		•				
ST.80.10.1210	Ventilation Building and Plenum - 30% Plan Package Finalize	3	3	18-Feb-19	20-Feb-19	19	Il Wentitation Building and Pleinum - 30% Plan Package Finalize
ST.80.10.1160	Ventilation Building and Plenum - Preliminary (30% Level)Plan Package Submittal	0	0		20-Feb-19	19	♦ Ventilation Building and Plenum - Preliminary (30% Level)Plan Package Submittal
	, , , , , , , , , , , , , , , , , , , ,		-				
ST.80.10.1220	Ventilation Building and Plenum - 30% CJV Document Processing	5	5	21-Feb-19	27-Feb-19	19	Ventilation Building and Plenum - 30% CJV Document Processing
_							
ST.80.10.1230	Ventilation Building and Plenum - Submit Preliminary (30% Level) Plan Package	0	0		27-Feb-19	19	♦ Veritilation Building and Plenum - Submit Pre liminary (30% Level) Plan Package to CDOT
	to CDOT						
ST.80.10.1170	Ventilation Building and Plenum - 30% CDOT Review	15	15	28-Feb-19	20-Mar-19	19	📵 Véntilátíon Búildíng ánd Plen um - 30% СРФТ Réview
ST.80.10.1180	Ventilation Building and Plenum - 30% Comment Resolution Meeting (Optional)	1	1	20-Mar-19	20-Mar-19	19	Ventilatíon Building and Plenum - 30% Comment Resolution Meeting (Optional)
	Plenum - Final (100% Level) Plan Package	57	57	21-Mar-19	10-Jun-19	19	
ST.80.20.1200	Ventilation Building and Plenum - 100% Design	57	57	21-Mar-19	10-Jun-19	19	Ventilation Building and Plenum -: 100% Design
ST.80.20.1210	Ventilation Building and Plenum - 100% Roadway Geometry Check	3	3	21-Mar-19	25-Mar-19	19	l Wentilation Building and Plenum - 100% Roadway Geometry Check
ST.80.20.1220	Ventilation Building and Plenum - Final Geotechnical Report	5	5	21-Mar-19	27-Mar-19	19	🗓 Ventilation Building and Plenum - Final Geotechnical Report
ST.80.20.1370	Ventilation Building and Plenum - Prepare 100% Design	10	10	21-Mar-19	03-Apr-19	19	□ Vehtilation Building and Plenum Prepare 100% Design
ST.80.20.1230	Ventilation Building and Plenum - Internal 60% Design Package	0	0		03-Apr-19	19	♦ Ventilation Building and Plenum-Internal 60% Design Package
OT 02 22 12 12	W 21 1 B 21 1 B 2 2 2 2 2 2 2 2 2 2 2 2 2			04.5	10.5 :-		
ST.80.20.1240	Ventilation Building and Plenum - 100% Independent Design Check	5	5	04-Apr-19	10-Apr-19	19	🗓 Ventilation Building and Plenum - 100% Independent Design Check
OT 00 00 4050	Variation Duilding and Discourse 4000/ Occurred Discourse	4		44 . 4 4.0	44 4 10		
ST.80.20.1250	Ventilation Building and Plenum - 100% Comment Resolution Meeting	1	1	11-Apr-19	11-Apr-19	19	I Ventilation Building and Plenum - 100% Comment Resolution Meeting
= CT 00 20 1000	Ventilation Building and Blanum, 1009/ Paging Payining	2	2	16 Apr 10	10 00 10		Washilation Divibilities and Diopins (ANB) Provided Districts
ST.80.20.1260	Ventilation Building and Plenum - 100% Design Revisions	3	3	16-Apr-19	18-Apr-19	19	I Ventilatíon Building and Plen um - 100% Design Révisions
ST.80.20.1270	Ventilation Building and Plenum - 100% Drawing Revisions (CADD)	3	3	16-Apr-19	18-Apr-19	19	I. Ventilation Building and Plenium - 100% Drawing Revisions (CADD):
ST.80.20.1280	Ventilation Building and Plenum - 100% Special Provisions	2	2	17-Apr-19	18-Apr-19	10	I. Ventilation Building and Plenum - 100% Special Provisions
ST.80.20.1280 ST.80.20.1290	Ventilation Building and Plenum - 100% Special Provisions Ventilation Building and Plenum - 100% Plan Package	5	5	17-Apr-19 19-Apr-19	25-Apr-19	19	I; Ventilation Building and Plenum - 100% Plan Pack age
	-	5	5	•	· .	19	u: ventilation suitoing and Pienum - 100% Part Patxage ☐ Ventilation Building and Plenum - 100% QC/ CJV / Interdiscipline
ST.80.20.1320	Ventilation Building and Plenum - 100% QC / CJV / Interdiscipline	5	3	26-Apr-19	02-May-19	19	ພູ venualion. ວັນເປັນສູ່ atio Fiertum - 100 % ປຽ./ ພັນ / Interdiscipline
ST.80.20.1330	Ventilation Building and Plenum - 100% Final Design	5	5	03-May-19	09-May-19	19	0 / Ventilation Building and Plenum -:100%;Final;Design
<u> </u>	Formation ballating and Floriain 100 /6 Final Design	9	-	JU Way-13	UU Way-10	10	1 1 1 1 1 1 1 1 1 1 1 1 1 1 1 1 1 1 1

Actual Level of Effort

Actual Work

Critical Remaining Work Milestone

Page 256 of 399 TASK filter: All Activities





Activity ID		Activity Name	Orgl Dur	Rem Dur	Start	Finish	Total	17	2018 2019 2020 2021 2022 2023 2024
							Float 201		
	ST.80.20.1340	Ventilation Building and Plenum - Submit Final (100% Level) Plan Package to	0	0		09-May-19	19	9 19 11 19 1	◆ Ventilation Building and Plenum - Submit Final (100% Level) Plan Package to CJV:
	01.00.20.1010	CJV		Ü		oo may ro			January Language Control of the Cont
	ST.80.20.1380	Ventilation Building and Plenum - 100% CJV Document Processing	5	5	10-May-19	16-May-19	19		II. Ventilation Building and Plenum - 1:00% CJV/Dpcument;Processing
						-			
	ST.80.20.1390	Ventilation Building and Plenum - Ventilation Building and Plenum - Submit Final	0	0		16-May-19	19		💮 💮 🐱 Ventilation Building and Plenum - Ventilation Building and Plenum - Submit Final (100% Level) Plan Package to
		(100% Level) Plan Package to CDOT							
	ST.80.20.1350	Ventilation Building and Plenum - 100% CDOT Review	15	15	17-May-19	07-Jun-19	19		🗓 Ventilation Building;and Plenum -:100% CDOT Review
	ST.80.20.1360	Ventilation Building and Plenum - 100% Comment Resolution Meeting	1	1	10-Jun-19	10-Jun-19	19		II Ventilation Building and Plenum -:100%;Comment:Resolution Meeting (Mandatory)
		(Mandatory)							
	Ventilation Building and	Plenum - Release for Construction (RFC)	49	49	04-Jun-19	12-Aug-19	19		
	ST.80.30.1280	Ventilation Building and Plenum - Release for Construction (RFC)	49	49	04-Jun-19	12-Aug-19	19		Ventilation Building and Plenum - Release for Construction (RFC)
	ST.80.30.1160	Ventilation Building and Plenum - RFC Design/Drawings Revisions	10	10	04-Jun-19	17-Jun-19	19		1 Ventilation Building and Plenum - RFC Design/Drawings Revisions
	ST.80.30.1170	Ventilation Building and Plenum - RFC Update Special Provisions	5	5	11-Jun-19	17-Jun-19	19		· II Ventilation Building and Plenum - RFC Update Special Provisions
	— OT 00 00 1100	Vertilation B. Idion and Blancon BEO Branconte			40 1 40	00 1 10			
	ST.80.30.1180	Ventilation Building and Plenum - RFC Documents	3	3	18-Jun-19	20-Jun-19	19		I Véntilation Building and Plenum - RFC Documents
	ST.80.30.1300	Ventilation Building and Plenum - RFC QC / CJV / Interdiscipline	5	5	21-Jun-19	27-Jun-19	19		1 Ventilation Building and Plenum - RFC QC / CJV / Interdiscipline
	CT 00 00 1010	Vandilation Building and Blances - BEC Finaline BEC Bashana	-		00 h = 10	05 1.1.10	10		
	ST.80.30.1210	Ventilation Building and Plenum - RFC Finalize RFC Package	5	5	28-Jun-19	05-Jul-19	19		Ventilation Building and Plenum - RFC Finalize RFC Package A Ventilation Building and Plenum - RFC Finalize RFC Package
	ST.80.30.1220	Ventilation Building and Plenum - Release for Construction (RFC) Submittal to CJV	0	0		05-Jul-19	19		
	CT 90 20 1000	Ventilation Building and Plenum - RFC CJV Document Processing	5	5	08-Jul-19	10 140	19	-	I Ventilation Building and Plenum - RFC CJV Document Processing
	ST.80.30.1290	ventiliation building and Pierrum - APC GJV Document Processing	5	5	06-Jul- 19	12-Jul-19	19		in Aethianou bandina ann Letrani i 200 CAA Chomhair Cionessuid
	= ST 90 30 1310	Ventilation Building and Plenum - Release for Construction (RFC) Submittal to	0	0		12 101 10	19		◆ Ventilation Building and Plenum - Release for Construction (RFC) Sullmittat to CDOT
	ST.80.30.1310	CDOT	0	U		12-Jul-19	19		
	ST.80.30.1230	Ventilation Building and Plenum - RFC CDOT Review	15	15	15-Jul-19	02-Aug-19	19		□ Ventilation Building and Plenum - RFC CDOT Review
	ST.80.30.1240	Ventilation Building and Plenum - RFC Comment Resolution Meeting	1	1	05-Aug-19	05-Aug-19	19		J. Ventilation Building and Plenum - RFC; Comment; Resolution Meeting
	31.00.30.1240	vertilation building and rienam - Iti o comment resolution weeting	'	'	03-Aug-13	03-Aug-13	13		, ventuator buding and instant in 19,997 ment leadator in early
	ST.80.30.1250	Ventilation Building and Plenum - RFC Acceptance	0	0		05-Aug-19	19		♦ Ventilation Building and Plenum - RFC Acceptance:
	ST.80.30.1260	Ventilation Building and Plenum - RFC Final	5	5	06-Aug-19	12-Aug-19	19	-	Ventilation Building and Plenum - RRC Final
	ST.80.30.1270	Ventilation Building and Plenum - RFC Documents to Field	0	0	00-Aug-19	12-Aug-19	19		Ventillation Building and Plenum - RFC Documents to Field
		-	274	274	19-Feb-18	18-Mar-19	621		▼ vermation building and Femula - and bounterts to Field
	Tunnel / Cover Urban Design /						621		
		n / Landscaping / Aesthetics - Final (100% Level) Plan Package	71	71	05-Oct-18	17-Jan-19			First Landy B. J. C.
	URBLD-5890	100% Design	71	71	05-Oct-18	17-Jan-19	621		100% Design
	URBLD-5900	Landscape and Seeding Plans	30	30	05-Oct-18	15-Nov-18	621		Landscape and Seeding Plans
	■ URBLD-5910	Irrigation Plans	30	30	05-Oct-18	15-Nov-18	621		. Irrigation Plans
	URBLD-5920	Draft Specifications	30	30	05-Oct-18	15-Nov-18	621		Draft Specifications
	URBLD-6200	Interdiscipline Coordination	35	35	05-Oct-18	26-Nov-18	621		Interdiscipline Coordination
	■ URBLD-5930	100% Plan Package	5	5	16-Nov-18	26-Nov-18	621		L 100% Plan Package:
	■ URBLD-5960	QC / CJV / Interdiscipline	5	5	27-Nov-18	03-Dec-18	621		I :QC / CJV:/ Interdiscipline:
	■ URBLD-5970	Final Design	5	5	04-Dec-18	10-Dec-18	621		1 Final Design
	■ URBLD-5980	Submit Final (100% Level) Plan Package to CJV	0	0		10-Dec-18	621		♦ Şubmit Final (100% Level) Plan Package to CJV
	■ URBLD-6140	CJV Document Processing	5	5	11-Dec-18	17-Dec-18	621		II CJV Þocument Processing
	■ URBLD-6170	Submit Final (100% Level) Plan Package to CDOT	0	0		17-Dec-18	621		♦ Submit Final (100% Level) Plan Package to CDOT
	■ URBLD-5990	CDOT Review	15	15	18-Dec-18	09-Jan-19	621		☐ : CDOT Réview
	URBLD-6000	Comment Resolution Meeting (Mandatory)	1	1	10-Jan-19	10-Jan-19	621		I Comment Resolution Meeting (Mandatory)
	■ URBLD-6190	CDOT Comment Incorporation / Disposition	5	5	11-Jan-19	17-Jan-19	621		II CDOT Comment Incorporation / Disposition
	Tunnel / Cover Urban Desig	n / Landscaping / Aesthetics - Release for Construction (RFC)	49	49	09-Jan-19	18-Mar-19	621		
	■ URBLD-6130	Release for Construction (RFC)	49	49	09-Jan-19	18-Mar-19	621		Release for Construction; (RFC)
	■ URBLD-6010	Design/Drawings Revisions	10	10	09-Jan-19	22-Jan-19	621		☐ Design/Drawings:Revisions
	■ URBLD-6020	Update Special Provisions	5	5	16-Jan-19	22-Jan-19	621		Update Special Provisions:
	■ URBLD-6030	RFC Documents	3	3	23-Jan-19	25-Jan-19	621		RFC Documents
	■ URBLD-6160	QC / CJV / Interdiscipline	5	5	28-Jan-19	01-Feb-19	621		I QC / CJV / Interdiscipline
	■ URBLD-6060	Finalize RFC Package	5	5	04-Feb-19	08-Feb-19	621		I Finalize RFC Package
	URBLD-6070	Release for Construction (RFC) Submittal to CJV	0	0	0110010	08-Feb-19	621	-	◆ Release for Construction (RFC) Submittal to CJV
	URBLD-6150	CJV Document Processing	5	5	11-Feb-19	15-Feb-19	621		☐ CJV Document Processing
	URBLD-6180	Release for Construction (RFC) Submittal to CDOT	0	0	11-1 60-19	15-Feb-19	621		Release for Construction (RFC) Submittal to CDOT
	URBLD-6080	CDOT Review	15	15	18-Feb-19	08-Mar-19	621		□ CDOT Review
	URBLD-6090	Comment Resolution Meeting	1	15	11-Mar-19	11-Mar-19	621		II. Comment Resolution Meeting
		-	1		11-Wat-19				
	URBLD-6100	Acceptance	0	0	10 May 10	11-Mar-19	621		Acceptance
	URBLD-6110	Final RFC Package	5	5	12-Mar-19	18-Mar-19	621		II Final RFC Padkage
	□ URBLD-6120	RFC Documents to Field	0	0		18-Mar-19	621	1111111	◆ RFC Documents to Field
D.	emaining Level of Effort	Remaining Work							
	•	Š .	CEN	ITR	AL 70				Central 70
	ctual Level of Effort	Critical Remaining Work		ige 257 c					Front Range
Ac	ctual Work ◆ ◆	Milestone			Activities				
			INON	mier. All	ACUVILLES				Mobility Group
									·

			Rem Du		Finish	Float		2018 2019 2020 2021 2022 2023
Swansea Elementary Scho	ool and Cover Park - Urban Design	234	234	19-Feb-18	21-Jan-19	162	77 17 1	
Swansea Elementary Sc	chool and Cover Park - Urban Design - (30% Level) Plan Package	113	113	19-Feb-18	27-Jul-18	167		
URBLD-6210	30% Design	113	113	19-Feb-18	27-Jul-18	167		30% Design
URBLD-6590	Base Sheet Refinement with Updated Structural, Roadway and Utilities	30	30	19-Feb-18	30-Mar-18	162		🗖 Base Sheet Refinement with Updated Structural, Roadway and Utilities
■ URBLD-6620	Layout Plans	30	30	05-Mar-18	13-Apr-18	162		□ Layout Plans
■ URBLD-6630	Grading Plans	30	30	05-Mar-18	13-Apr-18	162		Grading Plans
■ URBLD-6640	Furnishing Plans	30	30	05-Mar-18	13-Apr-18	162		Furnishing Plans
■ URBLD-6650	Interdiscipline Coordination	35	35	05-Mar-18	20-Apr-18	162		Interdiscipline Coordination
URBLD-6670	Planting Plans	30	30	05-Mar-18	13-Apr-18	162		☐ Planting Plans
■ URBLD-6680	Irrigation Plans	30	30	05-Mar-18	13-Apr-18	162		☐ Irrigation Plans
URBLD-6690	Lighting Plans	30	30	05-Mar-18	13-Apr-18	162		Lighting Plans
■ URBLD-6700	Architectural Plans	30	30	05-Mar-18	13-Apr-18	162		Architectural Plans
■ URBLD-6710	Details	30	30	05-Mar-18	13-Apr-18	162		Details:
■ URBLD-6720	Sections / Elevations	30	30	05-Mar-18	13-Apr-18	162		Sections / Elevations
■ URBLD-6730	Draft Specifications	30	30	05-Mar-18	13-Apr-18	162	11111	☐ Draft Specifications
■ URBLD-6740	3D Renderings of Key Elements	30	30	05-Mar-18	13-Apr-18	162		3D Renderings of Key Elements
URBLD-6220	30% Plan Package	5	5	16-Apr-18	20-Apr-18	162		I 30% Plan Package
URBLD-6230	QC / CJV / Interdiscipline	5	5	23-Apr-18	27-Apr-18	162		I QC /CJV / Interdiscipline
URBLD-6510	Finalize 30% Plan Package	3	3	30-Apr-18	02-May-18	162		Finalize 30% Plan Package
■ URBLD-6240	(30% Level) Plan Package Submittal for DPS Review	0	0		02-May-18	162		♦ (30% Level) Plan Package Submittal for DPS Review
■ URBLD-6520	CJV Document Processing	5	5	03-May-18	09-May-18	162		I CJV;Document Processing
■ URBLD-6560	Submit Preliminary (30% Level)Plan Package to DPS	0	0		09-May-18	162		• Submit Preliminary (30% Level) Plan Package to DPS
■ URBLD-6250	DPS Review	15	15	10-May-18	31-May-18	162		DPS:Review
■ URBLD-6260	Comment Resolution Meeting (Optional)	1	1	31-May-18	31-May-18	162		Comment Resolution Meeting (Optional)
■ URBLD-6660	Comment Incorporation / Disposition	5	5	01-Jun-18	07-Jun-18	162		I Comment Incorporation / Disposition
■ URBLD-6790	Revise Final 30% Plan Package	5	5	01-Jun-18	07-Jun-18	172		I Revise Final 30% Plan Package
■ URBLD-6750	DPS 30% Plan Appr oval	10	10	08-Jun-18	21-Jun-18	162		III DPS 30% Plan Approval
■ URBLD-6760	(30% Level) Plan Package Submittal	0	0		21-Jun-18	162	- 1 - 1 - 1 - 1 - 1 -	(30%: Level) Plan Package Submittal
■ URBLD-6800	CJV Document Processing	5	5	22-Jun-18	28-Jun-18	167	11111	CUV Dodument Processing
■ URBLD-6810	Submit Preliminary (30% Level)Plan Package to CDOT	0	0		28-Jun-18	167		♦ Submit Preliminary (30% Level) Plan Package to CDOT
■ URBLD-6770	CDOT Review	15	15	29-Jun-18	20-Jul-18	167		□ CDOT Review
■ URBLD-6780	Comment Resolution Meeting (Optional)	1	1	20-Jul-18	20-Jul-18	167		Comment Resolution Meeting (Optional)
■ URBLD-6820	Comment incorporation / Disposition	5	5	23-Jul-18	27-Jul-18	167		Comment incorporation / Disposition
	hool and Cover Park - Urban Design - Final (100% Level) Plan Package	101	101	22-Jun-18	13-Nov-18	162		
■ URBLD-6270	100% Design	101	101	22-Jun-18	13-Nov-18	162		100% Design
■ URBLD-6830	Layout Plans	30	30	22-Jun-18	03-Aug-18	162		🗀 Layout Plans
■ URBLD-6840	Grading Plans	30	30	22-Jun-18	03-Aug-18	162		☐ Grading Plans
■ URBLD-6850	Furnishing Plans	30	30	22-Jun-18	03-Aug-18	162	- 1 - 1 - 1 - 1 - 1 -	Furnishing Plans
■ URBLD-6860	Interdiscipline Coordination	35	35	22-Jun-18	10-Aug-18	162		☐ Interdiscipline Coordination
■ URBLD-6870	Planting Plans	30	30	22-Jun-18	03-Aug-18	162		☐ Planting Plans
■ URBLD-6880	Irrigation Plans	30	30	22-Jun-18	03-Aug-18	162		☐ Irrigation Plans
■ URBLD-6890	Lighting Plans	30	30	22-Jun-18	03-Aug-18	162		🗀 Lighting Plans
■ URBLD-6900	Architectural Plans	30	30	22-Jun-18	03-Aug-18	162		Architectural Plans:
■ URBLD-6910	Details	30	30	22-Jun-18	03-Aug-18	162		☐ Details
■ URBLD-6920	Sections / Elevations	30	30	22-Jun-18	03-Aug-18	162		Sections / Elevations
■ URBLD-6930	Draft Specifications	30	30	22-Jun-18	03-Aug-18	162		☐ Draft Specifications
■ URBLD-6940	3D Renderings of Key Elements	30	30	22-Jun-18	03-Aug-18	162		::::::::::::::::::::::::::::::::::::::
■ URBLD-6280	100% Plan Package	5	5	06-Aug-18	10-Aug-18	162		II : 100%:Plan:Package
■ URBLD-6310	QC / CJV / Interdiscipline	5	5	13-Aug-18	17-Aug-18	162		II: QC:/ CJV / Interdiscipline:
■ URBLD-6320	Final Design	5	5	20-Aug-18	24-Aug-18	162		li Final Design
■ URBLD-6970	Submit Preliminary (100% Level)Plan Package to DPS	0	0		24-Aug-18	162		♦ Submit Preliminary (1,00% Level) Plan Package to DPS
■ URBLD-6950	DPS Review	15	15	27-Aug-18	17-Sep-18	162		☐: DP\$ Review
■ URBLD-6960	Comment Resolution Meeting (Optional)	1	1	17-Sep-18	17-Sep-18	162		Comment Resolution:Meeting (Optional)
■ URBLD-6980	Comment Incorporation / Disposition	5	5	18-Sep-18	24-Sep-18	162		l Comment Incorporation / Disposition
■ URBLD-7000	Revise Final 100% Plan Package	5	5	18-Sep-18	24-Sep-18	172		I Revise Final 100% Plan Package
■ URBLD-6990	DPS 100% Plan Approval	10	10	25-Sep-18	08-Oct-18	162		t DPS 100%;Plan Approval
■ URBLD-6330	Submit Final (100% Level) Plan Package to CJV	0	0		08-Oct-18	162		♦ Submit Final (100% Level) Plan Package to CJV
■ URBLD-6530	CJV Document Processing	5	5	09-Oct-18	15-Oct-18	162		1 CJV, Dacument Processing
■ URBLD-6570	Submit Final (100% Level) Plan Package to CDOT	0	0		15-Oct-18	162		♦ Submit Final (100% Level) Plan Package to CDOT
■ URBLD-6340	CDOT Review	15	15	16-Oct-18	05-Nov-18	162		□ CDOT Réview

Page 258 of 399 TASK filter: All Activities

Actual Work

Milestone



	Activity Name	Orgl Dur	Rem Dur	Start	Finish	Total Float 2017	2018 2019 2020 2021 2022 2023
■ URBLD-6350	Comment Resolution Meeting (Mandatory)	1	1	06-Nov-18	06-Nov-18	162	J : Comment Resolution Meeting (Mandatory)
■ URBLD-6600	CDOT Comment Incorporation / Disposition	5	5	07-Nov-18	13-Nov-18	162	1 CDOT Comment Incorporation / Disposition
	chool and Cover Park - Urban Design - Release for Construction (RFC)	52	52	05-Nov-18	21-Jan-19	162	
■ URBLD-6480	Release for Construction (RFC)	52	52	05-Nov-18	21-Jan-19	162	Release for Construction (RFC):
URBLD-6360	Design/Drawings Revisions	10	10	05-Nov-18	16-Nov-18	162	10 Désign/Drawings Révisions
URBLD-6370	Update Special Provisions	5	5	12-Nov-18	16-Nov-18	162	I. Update Special Provisions
■ URBLD-6380	RFC Documents	3	3	19-Nov-18	21-Nov-18	162	II. RFC:Documents
■ URBLD-6550	QC / CJV / Interdiscipline	5	5	26-Nov-18	30-Nov-18	162	I □QC / GJV / Interdisciplinė
■ URBLD-6410	Finalize RFC Package	5	5	03-Dec-18	07-Dec-18	162	I Finalize RFC Package
■ URBLD-6420	Release for Construction (RFC) Submittal to CJV	0	0		07-Dec-18	162	♣ Release for Construction (RFC) Submittal to CJV
■ URBLD-6540	CJV Document Processing	5	5	10-Dec-18	14-Dec-18	162	I CJV Dacument Processing;
■ URBLD-6580	Release for Construction (RFC) Submittal to CDOT	0	0		14-Dec-18	162	Release for Construction (RFC) Submittal to CDOT:
■ URBLD-6430	CDOT Review	15	15	17-Dec-18	08-Jan-19	162	□ CDOT Réview
■ URBLD-6440	Comment Resolution Meeting	1	1	09-Jan-19	09-Jan-19	162	I Comment Resolution Meeting
■ URBLD-6450	Acceptance	0	0		09-Jan-19	165	◆: Acceptance
■ URBLD-6610	CDOT Comment Incorporation / Disposition	5	5	10-Jan-19	16-Jan-19	162	II CDOT Comment Incorporation / Disposition
■ URBLD-6460	Final RFC Package	5	5	15-Jan-19	21-Jan-19	162	II: Final RFC Package
URBLD-6470	RFC Documents to Field	0	0	10 0411 10	21-Jan-19	162	■ RFC Documents to Field
onstruction Work Management	Tit o bocuments to riela	934	934	02-Oct-17	29-Apr-22	102	• 1. O Dogulieris on eac
						614	
Permits BRG.2210	Permits Brighton Blvd	150 40	150 40	03-Nov-17 02-Feb-18	07-Jun-18 29-Mar-18	614	Permits Brighton Blvd
BRG.2220	Permits Steele St. / Vasquez Blvd. Detour	40	40	02-Feb-18	29-Mar-18	292	Permits Steele St. / Vasquez Blvd. Detour
BRG.2230	Permits 46th Avenue North	40	40	02-Feb-18	29-Mar-18	132	Permits 46th Avehue North
UPRR.PER.1015	UPRR Construction Permits	30	30	02-Feb-18	15-Mar-18	84	☐ UPRR Construction Permits
Permits - Area 2 Sta 2085+00	,	150	150	03-Nov-17	07-Jun-18	304	
DAH.1765	Permits Dahlia Street	40	40	02-Feb-18	29-Mar-18	353	Permits Dahlia Street
HLY.SUB.1765	Permits Holly Street	40	40	02-Feb-18	29-Mar-18	195	Permits Holly Street
■ MON.1765	Permits Monaco Pkwy.	40	40	02-Feb-18	29-Mar-18	179	Permits Monado PKwy.
QUE.1765	Permits Quebec Street	40	40	02-Feb-18	29-Mar-18	179	Permits Québec Street
RIRR.3240	Permits Rock Island RR	40	40	02-Feb-18	29-Mar-18	353	📇 :Permits Rook Island RR:
Section 404 Permits (Sand	dcreek Bridge Location)	150	150	03-Nov-17	07-Jun-18	146	
PMT.2060	Corps of Engineers 404 Permit Application & Submittal by County	30	30	03-Nov-17	18-Dec-17	146	Corps of Engineers 404 Permit Application & Submittal by County
■ PMT.2065	404 Permit Review Period by USACE (6 months)	120	120	19-Dec-17	07-Jun-18	146	404 Permit Review Period by USACE (6 months)
■ PMT.2070	404 Permit Received	0	0		07-Jun-18	146	♦ 404 Permit Received
■ PMT.2075	404 Permit - Release for Construction	0	0		07-Jun-18	146	♦:404 Permit - Release for Construction:
Procurement		603	603	02-Oct-17	17-Sep-20	170	
Procure Tunnel Girders		367	367	02-Feb-18	12-Jul-19	196	
PRO.5780	Receive Quotes & Execute Contract	25	25	02-Feb-18	08-Mar-18	138	☐ Receive Quotes & Execute Contract
PRO.5800	Fabricate Tunnel Girders - Stage 1 (3 yards)	140	140	27-Jun-18	16-Jan-19	126	Fabricate Tuhnel Girders -Stage 1 (3 yards):
PRO.5830	Tunnel Girders Delivered to Site - Stage 1	120	120	09-Aug-18	30-Jan-19	126	Tunnel Girders Delivered to Site - Stage 1
PRO.5790	Produce Bridge Girder Shop Drawings	40	40	21-Sep-18	15-Nov-18	226	🗀 Produce Bridge Girder Shop Drawings
PRO.5820	Submit Tunnel Girder Shop Drawings	0	0		15-Nov-18	226	♥ Submit Tunnel Girder Shop Drawings
PRO.5810	CDOT Review & Approve Girder Shop Drawings	10	10	16-Nov-18	03-Dec-18	226	☐ CDOT Review.& Approve Girder Shop Drawings
	Fabricate Tunnel Girders - Stage 2 (3 yards)	115	115	17-Jan-19	27-Jun-19	196	
PRO.6020 PRO.6030	Fabricate Tunnel Girders - Stage 2 (3 yards) Tunnel Girders Delivered to Site - Stage 2	115 95	115 95	17-Jan-19 28-Feb-19	27-Jun-19 12-Jul-19	196 196	Fabricate Tunnel Girders - Stage 2 (3 yards)
PRO.6020 PRO.6030		95	95	28-Feb-19	12-Jul-19	196	Fabricate Tunnel Girders - Stage 2 (3 yards)
PRO.6020 PRO.6030 Procure ITS Equipment	Tunnel Girders Delivered to Site - Stage 2	95 235	95 235	28-Feb-19 04-Jan-19	12-Jul-19 05-Dec-19	196 169	Fabricate Tunnel Girders - Stage 2:(3 yards) Tunnel Girders Delivered to Site - Stage 2
PRO.6020 PRO.6030 Procure ITS Equipment PRO.6320	Tunnel Girders Delivered to Site - Stage 2 Receive Quotes & Execute Contract	95 235 25	95 235 25	28-Feb-19 04-Jan-19 04-Jan-19	12-Jul-19 05-Dec-19 07-Feb-19	196 169 169	Fabricate Tunnel Girders - Stage 2 (3 yards) Tunnel Girders Delivered to Site - Stage 2 Receive Quotes & Execute Contract
PRO.6020 PRO.6030 Procure ITS Equipment PRO.6320 PRO.6330	Tunnel Girders Delivered to Site - Stage 2 Receive Quotes & Execute Contract Produce ITS One Line Drawings	95 235 25 40	95 235 25 40	28-Feb-19 04-Jan-19	12-Jul-19 05-Dec-19 07-Feb-19 04-Apr-19	196 169 169 169	Fabricate Tunnel Girders - Stage 2 (3 yards) Tunnel Girders Delivered to Site - Stage 2 Receive Quotes & Execute Contract Produce ITS One Line Drawings
PRO.6020 PRO.6030 Procure ITS Equipment PRO.6320 PRO.6330 PRO.6360	Tunnel Girders Delivered to Site - Stage 2 Receive Quotes & Execute Contract Produce ITS One Line Drawings Submit One Line Drawings	95 235 25 40 0	95 235 25 40 0	28-Feb-19 04-Jan-19 04-Jan-19 08-Feb-19	12-Jul-19 05-Dec-19 07-Feb-19 04-Apr-19 04-Apr-19	196 169 169 169 169	Fabricate Tunnel Girders - Stage 2 (3 yards) Tunnel Girders Delivered to Site - Stage 2 Receive Quotes & Execute Contract Produce ITS One Line Drawings Submit One Line Drawings
PRO.6020 PRO.6030 Procure ITS Equipment PRO.6320 PRO.6330 PRO.6360 PRO.6350	Tunnel Girders Delivered to Site - Stage 2 Receive Quotes & Execute Contract Produce ITS One Line Drawings Submit One Line Drawings CDOT Review & Approve ITS Shop Drawings	95 235 25 40 0	95 235 25 40 0	28-Feb-19 04-Jan-19 04-Jan-19 08-Feb-19 05-Apr-19	12-Jul-19 05-Dec-19 07-Feb-19 04-Apr-19 04-Apr-19 18-Apr-19	196 169 169 169 169 169	Fabricate Tunnel Girders - Stage 2 (3 yards) Tunnel Girders Delivered to Site - Stage 2 Receive Quotes & Execute Contract Produce ITS One Line Drawings Submit One Line Drawings □ CDOT Review & Approve ITS Shop Drawings
PRO.6020 PRO.6030 Procure ITS Equipment PRO.6320 PRO.6330 PRO.6360 PRO.6350 PRO.6350 PRO.6340	Tunnel Girders Delivered to Site - Stage 2 Receive Quotes & Execute Contract Produce ITS One Line Drawings Submit One Line Drawings CDOT Review & Approve ITS Shop Drawings Fabricate ETC/ ITS Equipment	95 235 25 40 0 10	95 235 25 40 0 10	28-Feb-19 04-Jan-19 04-Jan-19 08-Feb-19 05-Apr-19 19-Apr-19	12-Jul-19 05-Dec-19 07-Feb-19 04-Apr-19 04-Apr-19 18-Apr-19 05-Nov-19	196 169 169 169 169 169 169	Fabricate Tunnel Girders - Stage 2 (3 yards) □ Receive Quotes & Execute Contract □ Produce ITS One Line Drawings ◆ Submit One Line Drawings □ CDOT Review & Approve ITS Shop Drawings □ Fabricate ETC/ ITS Equipment:
PRO.6020 PRO.6030 Procure ITS Equipment PRO.6320 PRO.6330 PRO.6360 PRO.6350 PRO.6340 PRO.6390	Tunnel Girders Delivered to Site - Stage 2 Receive Quotes & Execute Contract Produce ITS One Line Drawings Submit One Line Drawings CDOT Review & Approve ITS Shop Drawings Fabricate ETC/ ITS Equipment ETC/ITS Delivered to Site	95 235 25 40 0 10 140 20	95 235 25 40 0 10 140 20	28-Feb-19 04-Jan-19 04-Jan-19 08-Feb-19 05-Apr-19 19-Apr-19 06-Nov-19	12-Jul-19 05-Dec-19 07-Feb-19 04-Apr-19 04-Apr-19 18-Apr-19 05-Nov-19 05-Dec-19	196 169 169 169 169 169 169 169	Fabricate Tunnel Girders - Stage 2 (3 yards) Tunnel Girders Delivered to Site - Stage 2 Receive Quotes & Execute Contract Produce ITS One Line Drawings Submit One Line Drawings □ CDOT Review & Approve ITS Shop Drawings
PRO.6020 PRO.6030 Procure ITS Equipment PRO.6320 PRO.6330 PRO.6360 PRO.6350 PRO.6340 PRO.6390 Procure Tunnel Girders Botte	Tunnel Girders Delivered to Site - Stage 2 Receive Quotes & Execute Contract Produce ITS One Line Drawings Submit One Line Drawings CDOT Review & Approve ITS Shop Drawings Fabricate ETC/ ITS Equipment ETC/ITS Delivered to Site om Precast Slab	95 235 25 40 0 10 140 20 447	95 235 25 40 0 10 140 20 447	28-Feb-19 04-Jan-19 04-Jan-19 08-Feb-19 05-Apr-19 19-Apr-19 06-Nov-19 09-Mar-18	12-Jul-19 05-Dec-19 07-Feb-19 04-Apr-19 04-Apr-19 18-Apr-19 05-Nov-19 05-Dec-19 11-Dec-19	196 169 169 169 169 169 169 169 108	Fabricate Tunnel Girders - Stage 2 (3 yards) □ Receive Quotes & Execute Contract □ Produce ITS One Line Drawings ◆ Submit One Line Drawings □ CDOT Review & Approve ITS Shop Drawings □ Fabricate ETC/ITS Delivered to Site
PRO.6020 PRO.6030 Procure ITS Equipment PRO.6320 PRO.6330 PRO.6360 PRO.6350 PRO.6340 PRO.6390 Procure Tunnel Girders Botto	Tunnel Girders Delivered to Site - Stage 2 Receive Quotes & Execute Contract Produce ITS One Line Drawings Submit One Line Drawings CDOT Review & Approve ITS Shop Drawings Fabricate ETC/ ITS Equipment ETC/ITS Delivered to Site om Precast Slab Receive Quotes & Execute Contract - Precast Bottom Slab	95 235 25 40 0 10 140 20 447 25	95 235 25 40 0 10 140 20 447 25	28-Feb-19 04-Jan-19 04-Jan-19 08-Feb-19 05-Apr-19 19-Apr-19 06-Nov-19 09-Mar-18 09-Mar-18	12-Jul-19 05-Dec-19 07-Feb-19 04-Apr-19 04-Apr-19 18-Apr-19 05-Nov-19 05-Dec-19 11-Dec-19 12-Apr-18	196 169 169 169 169 169 169 169 108 138	Fabricate Tunnel Girders - Stage 2 (3 yards) □ Receive Quotes & Execute Contract □ Produce ITS One Line Drawings • Submit One Line Drawings □ CDOT Review & Approve ITS Shop Drawings □ ETC/ITS Delivered to Site □ Receive Quotes & Execute Contract - Precast Bottom Stab
PRO.6020 PRO.6030 Procure ITS Equipment PRO.6320 PRO.6330 PRO.6360 PRO.6350 PRO.6340 PRO.6390 PRO.5840 PRO.5840 PRO.5850	Tunnel Girders Delivered to Site - Stage 2 Receive Quotes & Execute Contract Produce ITS One Line Drawings Submit One Line Drawings CDOT Review & Approve ITS Shop Drawings Fabricate ETC/ ITS Equipment ETC/ITS Delivered to Site om Precast Slab Receive Quotes & Execute Contract - Precast Bottom Slab Produce Precast Bottom Slab Shop Drawings	95 235 25 40 0 10 140 20 447 25 40	95 235 25 40 0 10 140 20 447 25 40	28-Feb-19 04-Jan-19 04-Jan-19 08-Feb-19 05-Apr-19 19-Apr-19 06-Nov-19 09-Mar-18	12-Jul-19 05-Dec-19 07-Feb-19 04-Apr-19 04-Apr-19 18-Apr-19 05-Nov-19 05-Dec-19 11-Dec-19 12-Apr-18 15-Nov-18	196 169 169 169 169 169 169 169 108 138 70	Fabricate Tunnel Girders - Stage 2 (3 yards) □ Receive Quotes & Execute Contract □ Produce ITS One Line Drawings • Submit One Line Drawings • Submit One Line Drawings □ CDOT Review & Approve ITS Shop Drawings □ CDOT Review & Approve ITS Equipment: □ ETC/ITS Delivered to Site □ Receive Quotes & Execute Contract - Precast Bottom Slab □ Produce Precast Bottom Slab Shop Drawings
PRO.6020 PRO.6030 Procure ITS Equipment PRO.6320 PRO.6330 PRO.6360 PRO.6350 PRO.6340 PRO.6390 PRO.5840 PRO.5840 PRO.5850 PRO.5850 PRO.5850	Tunnel Girders Delivered to Site - Stage 2 Receive Quotes & Execute Contract Produce ITS One Line Drawings Submit One Line Drawings CDOT Review & Approve ITS Shop Drawings Fabricate ETC/ ITS Equipment ETC/ITS Delivered to Site om Precast Slab Receive Quotes & Execute Contract - Precast Bottom Slab Produce Precast Bottom Slab Shop Drawings Submit Precast Bottom Slab Shop Drawings	95 235 25 40 0 10 140 20 447 25 40	95 235 25 40 0 10 140 20 447 25 40	28-Feb-19 04-Jan-19 04-Jan-19 08-Feb-19 05-Apr-19 19-Apr-19 06-Nov-19 09-Mar-18 09-Mar-18 21-Sep-18	12-Jul-19 05-Dec-19 07-Feb-19 04-Apr-19 04-Apr-19 18-Apr-19 05-Nov-19 05-Dec-19 11-Dec-19 12-Apr-18 15-Nov-18	196 169 169 169 169 169 169 169 108 138 70	Fabricate Tunnel Girders - Stage 2 (3 yards) Tunnel Girders Delivered to Site - Stage 2 Receive Quotes & Execute Contract Produce ITS One Line Drawings Submit One Line Drawings Submit One Line Drawings CDOT Review & Approve ITS Shop Drawings Fabricate ETC/ ITS Equipment: ETC/ITS Delivered to Site Receive Quotes & Execute Contract - Precast Bottom Slab Produce Precast Bottom Slab Shop Drawings Submit Precast Bottom Slab Shop Drawings
PRO.6020 PRO.6030 Procure ITS Equipment PRO.6320 PRO.6330 PRO.6360 PRO.6350 PRO.6340 PRO.6390 PRO.5840 PRO.5840 PRO.5850 PRO.5850 PRO.5850 PRO.5880 PRO.5870	Tunnel Girders Delivered to Site - Stage 2 Receive Quotes & Execute Contract Produce ITS One Line Drawings Submit One Line Drawings CDOT Review & Approve ITS Shop Drawings Fabricate ETC/ ITS Equipment ETC/ITS Delivered to Site om Precast Slab Receive Quotes & Execute Contract - Precast Bottom Slab Produce Precast Bottom Slab Shop Drawings Submit Precast Bottom Slab Shop Drawings CDOT Review & Approve Precast Bottom Slab Shop Drawings	95 235 25 40 0 10 140 20 447 25 40 0	95 235 25 40 0 10 140 20 447 25 40 0	28-Feb-19 04-Jan-19 04-Jan-19 08-Feb-19 05-Apr-19 19-Apr-19 06-Nov-19 09-Mar-18 21-Sep-18	12-Jul-19 05-Dec-19 07-Feb-19 04-Apr-19 04-Apr-19 18-Apr-19 05-Nov-19 05-Dec-19 11-Dec-19 12-Apr-18 15-Nov-18 03-Dec-18	196 169 169 169 169 169 169 169 108 138 70 70	Fabricate Tunnel Girders - Stage 2 (3 yards) Tunnel Girders Delivered to Site - Stage 2 Receive Quotes & Execute Contract Produce ITS One Line Drawings Submit One Line Drawings I CDOT Review & Approve ITS Shop Drawings Fabricate ETC/ITS Equipment: ETC/ITS Delivered to Site Receive Quotes & Execute Contract - Precast Bottom Slab Receive Precast Bottom Slab Shop Drawings Submit Precast Bottom Slab Shop Drawings CDOT Review & Approve Precast Bottom Slab Shop Drawings
PRO.6020 PRO.6030 Procure ITS Equipment PRO.6320 PRO.6330 PRO.6360 PRO.6350 PRO.6340 PRO.6390 PRO.5840 PRO.5840 PRO.5850 PRO.5850 PRO.5880	Tunnel Girders Delivered to Site - Stage 2 Receive Quotes & Execute Contract Produce ITS One Line Drawings Submit One Line Drawings CDOT Review & Approve ITS Shop Drawings Fabricate ETC/ ITS Equipment ETC/ITS Delivered to Site om Precast Slab Receive Quotes & Execute Contract - Precast Bottom Slab Produce Precast Bottom Slab Shop Drawings Submit Precast Bottom Slab Shop Drawings	95 235 25 40 0 10 140 20 447 25 40	95 235 25 40 0 10 140 20 447 25 40	28-Feb-19 04-Jan-19 04-Jan-19 08-Feb-19 05-Apr-19 19-Apr-19 06-Nov-19 09-Mar-18 09-Mar-18 21-Sep-18	12-Jul-19 05-Dec-19 07-Feb-19 04-Apr-19 04-Apr-19 18-Apr-19 05-Nov-19 05-Dec-19 11-Dec-19 12-Apr-18 15-Nov-18 15-Nov-18 03-Dec-18 15-May-19	196 169 169 169 169 169 169 108 138 70 70 70	Fabricate Tunnel Girders - Stage 2 (3 yards) Tunnel Girders Delivered to Site - Stage 2 Receive Quotes & Execute Contract Produce ITS One Line Drawings Submit One Line Drawings CDOT Review & Approve ITS Shop Drawings Fabricate ETC/ITS Equipment: ETC/ITS Delivered to Site Receive Quotes & Execute Contract - Precast Bottom Slab Produce Precast Bottom Slab Shop Drawings Submit Precast Bottom Slab Shop Drawings CDOT Review & Approve Precast Bottom Slab Shop Drawings
PRO.6020 PRO.6030 Procure ITS Equipment PRO.6320 PRO.6330 PRO.6330 PRO.6350 PRO.6350 PRO.6390 PRO.5840 PRO.5840 PRO.5850 PRO.5850 PRO.5880 PRO.5870	Tunnel Girders Delivered to Site - Stage 2 Receive Quotes & Execute Contract Produce ITS One Line Drawings Submit One Line Drawings CDOT Review & Approve ITS Shop Drawings Fabricate ETC/ ITS Equipment ETC/ITS Delivered to Site om Precast Slab Receive Quotes & Execute Contract - Precast Bottom Slab Produce Precast Bottom Slab Shop Drawings Submit Precast Bottom Slab Shop Drawings CDOT Review & Approve Precast Bottom Slab Shop Drawings	95 235 25 40 0 10 140 20 447 25 40 0	95 235 25 40 0 10 140 20 447 25 40 0	28-Feb-19 04-Jan-19 04-Jan-19 08-Feb-19 05-Apr-19 19-Apr-19 06-Nov-19 09-Mar-18 21-Sep-18	12-Jul-19 05-Dec-19 07-Feb-19 04-Apr-19 04-Apr-19 18-Apr-19 05-Nov-19 05-Dec-19 11-Dec-19 12-Apr-18 15-Nov-18 03-Dec-18	196 169 169 169 169 169 169 169 108 138 70 70	Fabricate Tunnel Girders - Stage 2 (3 yards) Tunnel Girders Delivered to Site - Stage 2 Receive Quotes & Execute Contract Produce ITS One Line Drawings Submit One Line Drawings I CDOT Review & Approve ITS Shop Drawings Fabricate ETC/ITS Equipment: ETC/ITS Delivered to Site Receive Quotes & Execute Contract - Precast Bottom Slab Receive Precast Bottom Slab Shop Drawings Submit Precast Bottom Slab Shop Drawings CDOT Review & Approve Precast Bottom Slab Shop Drawings
PRO.6020 PRO.6030 Procure ITS Equipment PRO.6320 PRO.6330 PRO.6360 PRO.6350 PRO.6340 PRO.6390 PRO.5840 PRO.5850 PRO.5850 PRO.5850 PRO.5880 PRO.5870 PRO.5860	Tunnel Girders Delivered to Site - Stage 2 Receive Quotes & Execute Contract Produce ITS One Line Drawings Submit One Line Drawings CDOT Review & Approve ITS Shop Drawings Fabricate ETC/ ITS Equipment ETC/ITS Delivered to Site OM Precast Slab Receive Quotes & Execute Contract - Precast Bottom Slab Produce Precast Bottom Slab Shop Drawings Submit Precast Bottom Slab Shop Drawings CDOT Review & Approve Precast Bottom Slab Shop Drawings Fabricate Precast Bottom Slab - Stage 1	95 235 25 40 0 10 140 20 447 25 40 0	95 235 25 40 0 10 140 20 447 25 40 0 10	28-Feb-19 04-Jan-19 04-Jan-19 08-Feb-19 05-Apr-19 19-Apr-19 06-Nov-19 09-Mar-18 21-Sep-18 16-Nov-18 04-Dec-18	12-Jul-19 05-Dec-19 07-Feb-19 04-Apr-19 04-Apr-19 18-Apr-19 05-Nov-19 05-Dec-19 11-Dec-19 12-Apr-18 15-Nov-18 15-Nov-18 03-Dec-18 15-May-19	196 169 169 169 169 169 169 108 138 70 70 70	Fabricate Tunnel Girders - Stage 2 (3 yards) Tunnel Girders Delivered to Site - Stage 2 Receive Quotes & Execute Contract Produce ITS One Line Drawings Submit One Line Drawings CDOT Review & Approve ITS Shop Drawings Fabricate ETC/ITS Equipment: ETC/ITS Delivered to Site Receive Quotes & Execute Contract - Precast Bottom Slab Produce Precast Bottom Slab Shop Drawings Submit Precast Bottom Slab Shop Drawings CDOT Review & Approve Precast Bottom Slab Shop Drawings
PRO.6020 PRO.6030 Procure ITS Equipment PRO.6320 PRO.6330 PRO.6360 PRO.6350 PRO.6340 PRO.6390 PRO.5840 PRO.5850 PRO.5850 PRO.5850 PRO.5860 PRO.5860 PRO.5890	Tunnel Girders Delivered to Site - Stage 2 Receive Quotes & Execute Contract Produce ITS One Line Drawings Submit One Line Drawings CDOT Review & Approve ITS Shop Drawings Fabricate ETC/ ITS Equipment ETC/ITS Delivered to Site OM Precast Slab Receive Quotes & Execute Contract - Precast Bottom Slab Produce Precast Bottom Slab Shop Drawings Submit Precast Bottom Slab Shop Drawings CDOT Review & Approve Precast Bottom Slab Shop Drawings Fabricate Precast Bottom Slab - Stage 1 Precast Bottom Slab Delivered to Site - Stage 1	95 235 25 40 0 10 140 20 447 25 40 0 10 115 30	95 235 25 40 0 10 140 20 447 25 40 0 10 115 30	28-Feb-19 04-Jan-19 04-Jan-19 08-Feb-19 05-Apr-19 19-Apr-19 06-Nov-19 09-Mar-18 21-Sep-18 16-Nov-18 04-Dec-18 18-Apr-19	12-Jul-19 05-Dec-19 07-Feb-19 04-Apr-19 18-Apr-19 05-Nov-19 05-Dec-19 11-Dec-19 12-Apr-18 15-Nov-18 03-Dec-18 15-May-19 30-May-19	196 169 169 169 169 169 169 108 138 70 70 70 70	Fabricate Tunnel Girders - Stage 2 (3 yards) Tunnel Girders Delivered to Site - Stage 2 Receive Quotes & Execute Contract Produce ITS One Line Drawings Submit One Line Drawings CDOT Review & Approve ITS Shop Drawings Fabricate ETC/ITS Equipment: ETC/ITS Delivered to Site Receive Quotes & Execute Contract - Precast Bottom Slab Produce Precast Bottom Slab Shop Drawings Submit Precast Bottom Slab Shop Drawings CDOT Review & Approve Precast Bottom Slab Shop Drawings Fabricate Precast Bottom Slab Shop Drawings Tabricate Precast Bottom Slab Shop Drawings Fabricate Precast Bottom Slab Shop Drawings Fabricate Precast Bottom Slab Shop Drawings

Page 259 of 399 TASK filter: All Activities

Actual Work

Milestone

Front Range Mobility Group

					Float	2017 2018 2019 2020 2021 2022 2023
						2017 2018 2019 2020 2021 2022 2023
Procure Tunnel Girders Top Pre	ecast Slab	422 423	13-Apr-18	11-Dec-19	125	
PRO.5900	Receive Quotes & Execute Contract - Precast Top Slab	25 25	13-Apr-18	17-May-18	138	☐ Receive Quotes & Execute Contract - Precast Top Slab
PRO.5910	Produce Precast Top Slab Shop Drawings	40 40	21-Sep-18	15-Nov-18	51	Produce Precast Top Slab Shop Drawings
PRO.5940	Submit Precast Top Slab Shop Drawings	0 0		15-Nov-18	51	♦ Submit Precast Top Slab Shop Drawings
PRO.5930	CDOT Review & Approve Precast Top Slab Shop Drawings	10 10	16-Nov-18	03-Dec-18	51	□ GDOT Review & Approve Precast Top Slab Shop Drawings
PRO.5920	Fabricate Precast Top Slab - Stage 1	115 115			51	Fabricate Precast Top Slab - Stage 1
PRO.5950	Precast Top Slab Delivered to Site - Stage 1	30 30			51	Precast Top Stab Delivered to Site : Stage 1
PRO.6025	Fabricate Precast Top Slab - Stage 2	115 115			125	Fabricate Precast Top Slab - Stage 2
PRO.6035	Precast Top Slab Delivered to Site - Stage 2	30 30			125	Precast Top Slab Delivered to Site - Stage 2
_	Trecast top dab between to dite - diage 2	603 603		17-Sep-20	170	i i levasti joh san helivet et in sile - stage z
UPRR Procurement	Drawwan anti-Daile/Coritah as/Town anti-bu-UDDD				170	
A1860	Procurement: Rails/Switches/Turnouts by UPRR	365 369			4	Procurement; Rails/Switches/Turnouts/by/UPRR
A1870	Procurement: Rail by CJV	365 36			4	Procutement: Rail by CJV
Procurement - Stage 1		399 399		26-Apr-19	15	
Turnouts		185 18		22-Jun-18	214	
UPRR.PRO.5660	Receive Quotes & Execute Contract	30 30	02-Oct-17	10-Nov-17	214	📮 Receive Quates & Execute Contract
UPRR.PRO.5650	UPRR Material Procurement	185 18	02-Oct-17	22-Jun-18	214	UPRR Material Procurement
UPRR.PRO.5670	Produce No. 9 Turnout Shop Drawings	25 25	13-Nov-17	19-Dec-17	214	☐ Produce No. 9 Turnout Shop Drawings
■ UPRR.PRO.5685	Submit No. 9 Turnout Shop Drawings	0 0		19-Dec-17	214	Submit No. 9 Turnout Shop Drawings
■ UPRR.PRO.5690	UPRR Review & Approve No. 9 Turnout Shop Drawings	15 15	20-Dec-17	11-Jan-18	214	D UPRR Réview & Approve No. 9:Turnout Shop Drawings
■ UPRR.PRO.5680	Fabricate No. 9 Turnou ts	115 115			214	Fabricate No. 9 Turnouts
■ UPRR.PRO.5710	No. 9 Turnouts Delivered to Site	0 0		22-Jun-18	214	◆ No. 9 Turnouts Delivered to Site
Reinforcing Steel	110.0 1 0.10 0.00 0.00 10 0.00	100 100			95	
UPRR.PRO.1435	Receive Quotes & Execute Contract	30 30			95	Receive: Quotes & Execute Contract
					95	
UPRR.PRO.1595	Produce Reinforcing Steel Shop Drawings	20 20		03-Aug-18	95	Produce Reinforcing Steef Shop Drawings
■ UPRR.PRO.1685	Submit Reinforcing Steel Shop Drawings	0 0		03-Aug-18	95	♦ Submit Reinforcing Steel Shop Drawings
UPRR.PRO.1695	CDOT Review & Approve Reinforcing Steel Shop Drawings	10 10			95	II. CDOT Review & Approve Reinforcing Steel Shap Drawings:
■ UPRR.PRO.1735	Fabricate Reinforcing Steel	40 40	20-Aug-18		95	Fabricate Reinfording Steet
UPRR.PRO.1855	Reinforcing Steel Delivered to Site	0 0		15-Oct-18	95	♣ Reinforcing Steel Delivered to Site
Steel Bridge Girders & Dia	aphragms	230 230	01-Jun-18	26-Apr-19	15	
UPRR.PRO.1425	Receive Quotes & Execute Contract	25 25	01-Jun-18	06-Jul-18	15	☐ Receive Quotes & Execute Contract
■ UPRR.PRO.1585	Produce Bridge Girder Shop Drawings	40 40	09-Jul-18	31-Aug-18	15	Produce Bridge Girder Shop Drawings
■ UPRR.PRO.1705	Submit Bridge Girder Shop Drawings	0 0		31-Aug-18	15	♦ Submit Bridge Girder Shop Drawings
■ UPRR.PRO.1710	CDOT Review & Approve Bridge Girder Shop Drawings	10 10			15	CDOT Review & Approve Bridge Girder Shop Drawings
UPRR.PRO.1765	Fabricate Bridge Girders	155 15	·	<u> </u>	15	Eabricate Bridge Girders
UPRR.PRO.2055	Bridge Girders Delivered to Site	0 0	<u>.</u>	26-Apr-19	15	Bridge Girders Delivered to Site
	Bridge diracts Delivered to Site	210 210			214	A blidde dii deiż heinaled in bita
Procurement - Stage 2				13-Aug-19		+
Reinforcing Steel		40 40		12-Dec-18	315	
UPRR.PRO.1445	Fabricate Reinforcing Steel - Stage 2	40 40	16-Oct-18		315	Fabridate Reinfording Steel - Stage 2
UPRR.PRO.1645	Reinforcing Steel Delivered to Site - Stage 2	0 0		12-Dec-18	315	♦ Reinforcing Steel Delivered to Site - Stage 2
Bridge Girders		75 75			214	
UPRR.PRO.1475	Fabricate Bridge Girders - Stage 2	75 75	29-Apr-19	13-Aug-19	214	Fabricate Bridge Girders - Stage 2
UPRR.PRO.1795	Bridge Girders Delivered to Site Stage 2	0 0		13-Aug-19	214	
Procurement - Service Road		314 314	02-Apr-19	17-Sep-20	170	
Reinforcing Steel		60 60	24-Jun-20	17-Sep-20	167	
■ UPRR.PRO.1455	Fabricate Reinforcing Steel - Service Road	40 40	24-Jun-20		167	Fabricate Reinforcing Steel - Service Road
UPRR.PRO.1655	Reinforcing Steel Delivered to Site - Service Road	20 20			167	□ Reinforcing Steel Delivered to Site - Service Road
BT-72 Bridge Girders		122 123		18-Oct-19	362	
UPRR.PRO.1135	Receive Quotes & Execute Contract	30 30		13-May-19	443	Réceive Quotes & Execute Contract
UPRR.PRO.1185	Produce Bridge Girder Shop Drawings				443	Produce Bridge Girder Shop Drawings
UPRR.PRO.1345	Submit Bridge Girder Shop Drawings	0 0		18-Jun-19	443	♦ Submit Bridge Girder Shop Drawings
■ UPRR.PRO.1375	CDOT Review & Approve Bridge Girder Shop Drawings	10 10			443	CDOT: Review & Approve Bridge Girder, Shop Drawings
UPRR.PRO.1485	Fabricate Bridge Girders	75 75		17-Oct-19	443	Fabricate Bridge Gitdens:
UPRR.PRO.1885	Bridge Girders Delivered to Site	0 0			362	➡ Bridge Girders Delivered to Site:
📥 Area 1		298 298	15-Jan-18	15-Mar-19	309	
Girders - York Street		87 87	02-Feb-18	05-Jun-18	506	
PRO.6260	Receive Quotes & Execute Contract - Columbine St.	15 15	02-Feb-18	22-Feb-18	506	III: Receive Quotes & Execute Contract - Columbine St
PRO.6270	Produce Bridge Girder Shop Drawings - Columbine St.	30 30	23-Feb-18	05-Apr-18	506	Produce Bridge Girder Shop Drawings - Columbine St.
■ PRO.6300	Submit Girder Shop Drawings - Columbine St.	0 0		05-Apr-18	506	◆ Submit Girder Shop Drawings - Columbine St.
PRO.6290	CDOT Review & Approve Girder Shop Drawings - Columbine St.	10 10			506	CDOT Review & Approve Girder Shop Drawings - Columbine St.
PRO.6280	Fabricate Girders - Columbine St.	30 30	·		506	Fabricate Girders - Columbine St.
PRO.6310	Girders Delivered to Site - York St.	2 2	·		506	Girders Delivered to Site - York St.
FNU.0010	Girders Delivered to Site - Tork St.	2 2	04-Jun-18	05-Jun-18	500	
ual Level of Effort	Remaining Work Critical Remaining Work Milestone	CENTI Page 26 TASK filter:	0 of 399			Front Range Mobility Group





	Activity Name	Orgibul	Rem Dur	Start	Finish	Float 2	017 2018 2019 2020 2021 2022 2023 4J S J J J J J J J J
Girders - Monroe Street		93	93	08-May-18	18-Sep-18	21	
PRO.6060	Receive Quotes & Execute Contract - Monroe St.	20	20	08-May-18	05-Jun-18	21	☐ Receive Quotes & Execute Contract - Monroe St.
PRO.6070	Produce Bridge Girder Shop - Monroe St.	30	30	06-Jun-18	18-Jul-18	21	Produce Bridge 'Girder Shop - Montoe 'St.
PRO.6100	Submit Girder Shop Drawings	0	0		18-Jul-18	21	♦ Submit Girder Shop Drawings
PRO.6090	CDOT Review & Approve Girder Shop Drawings - Monroe St.	10	10	19-Jul-18	01-Aug-18	21	CDOT; Review, & Approve, Girder, Shop Drawings, -: Monroe; St.
PRO.6080	Fabricate Girders - Monroe St.	30	30	02-Aug-18	13-Sep-18	21	Fabricate Girders - Monroe St.
PRO.6110	Girders Delivered to Site - Monroe St	3	3	14-Sep-18	18-Sep-18	21	Girders Delivered to Site - Monroe St
Girders - Clayton Street	Cilideis Delivered to Site - Morride St	104	104	02-Feb-18	28-Jun-18	1	ii direas baivered to site. Monitoe st
PRO.6140	Receive Quotes & Execute Contract - Clayton St.	15	15	02-Feb-18	22-Feb-18	10	☐ Receive Quotes & Execute Contract - Clayton St.
	,		-			10	
PRO.6150	Produce Bridge Girder Shop Drawings - Clayton St.	30	30	23-Feb-18	05-Apr-18	18	☐ Produce Bridge Girder Shop Drawings - Clayton St.
PRO.6180	Submit Girder Shop Drawings - Clayton St.	0	0		05-Apr-18	18	◆ Submit Girder Shop Drawings - Clayton St.
PRO.6170	CDOT Review & Approve Girder Shop Drawings - Clayton St.	10	10	06-Apr-18	19-Apr-18	18	1. CDOT Review & Approve Girder Shop Drawings - Clayton St.
PRO.6160	Fabricate Girders - Clayton St.	30	30	15-May-18	26-Jun-18	1	Fabricate Girders - Clayton St.
PRO.6190	Girders Delivered to Site - Clayton St.	2	2	27-Jun-18	28-Jun-18	1	f Girder's Delivered to Site - Clayton St.
Girders - Columbine Street		87	87	09-Nov-18	15-Mar-19	93	
PRO.6200	Receive Quotes & Execute Contract - Columbine St.	15	15	09-Nov-18	03-Dec-18	93	□ Receive Quotes & Execute Contract:- Columbine St.
PRO.6210	Produce Bridge Girder Shop Drawings - Columbine St.	30	30	04-Dec-18	16-Jan-19	93	🗖 Produce Bridge Girder Shop Drawings - Columbine St.
PRO.6240	Submit Girder Shop Drawings - Columbine St.	0	0		16-Jan-19	93	➤ Submit:Girder:Shop Drawings:- Collumbine St;
PRO.6230	CDOT Review & Approve Girder Shop Drawings - Columbine St.	10	10	17-Jan-19	30-Jan-19	93	□ CDOT Review & Approve Girder Shop Drawings - Columbine St.
■ PRO.6220	Fabricate Girders - Columbine St.	30	30	31-Jan-19	13-Mar-19	93	Fabricate Girders - Columbine St.
■ PRO.6250	Girders Delivered to Site - Columbine St.	2	2	14-Mar-19	15-Mar-19	93	I Girders Delivered to Site - Columbine St.
Tunnel Slab - Reinforcing St		243	243	02-Feb-18	17-Jan-19	151	
UPRR.PRO.5720	Receive Quotes & Execute Contract	30	30	02-Feb-18	15-Mar-18	294	. Réceivé Quotes & Execute Contract
■ UPRR.PRO.5730	Produce Reinforcing Steel Shop Drawings	20	20	08-Oct-18	02-Nov-18	151	□ Produce Reinfording Steel Shop Drawings
UPRR.PRO.5760	Submit Reinforcing Steel Shop Drawings	0	0	00 00: 10	02-Nov-18	151	Submit Reinforcing Steel Shop Drawings
■ UPRR.PRO.5750	CDOT Review & Approve Reinforcing Steel Shop Drawings	10	10	05-Nov-18	16-Nov-18	151	
UPRR.PRO.5740	Fabricate Reinforcing Steel	40	40	19-Nov-18	17-Jan-19	151	Fabricate Reinfording Steel
UPRR.PRO.5770	Reinforcing Steel Delivered to Site	0	0		17-Jan-19	151	♦ Reinforcing Steel Delivered to Site
Clayton Street Bridge - Rein		121	121	15-Jan-18	03-Jul-18	0	
UPRR.PRO.5960	Receive Quotes & Execute Contract	15	15	15-Jan-18	02-Feb-18	41	Receive Quotes & Execute Contract
UPRR.PRO.5970	Produce Reinforcing Steel Shop Drawings	20	20	05-Feb-18	02-Mar-18	41	
UPRR.PRO.6000	Submit Reinforcing Steel Shop Drawings	0	0		02-Mar-18	41	♦ Submit Reinforcing Steel Shop Drawings
UPRR.PRO.5990	CDOT Review & Approve Reinforcing Steel Shop Drawings	10	10	05-Mar-18	16-Mar-18	41	CDOT Review & Approve Reinforcing Steel Shop Drawings
UPRR.PRO.5980	Fabricate Reinforcing Steel	30	30	15-May-18	26-Jun-18	0	Fabricate Reinforcing Steel
UPRR.PRO.6010	Reinforcing Steel Delivered to Site	15	15	13-Jun-18	03-Jul-18	0	☐ Reinforcing Steel Delivered to Site
Area 2		375	375	02-Feb-18	24-Jul-19	220	
Procurement - I-70 Bridge O	ver Dahlia	307	307	02-Feb-18	17-Apr-19	135	
MSE Walls		95	95	02-Feb-18	15-Jun-18	316	
DAH.1675	Receive Quotes & Execute Contract	30	30	02-Feb-18	15-Mar-18	316	Receive Quotes & Execute Contract
■ DAH.1770	Produce MSE Wall Shop Drawings	15	15	16-Mar-18	05-Apr-18	316	D Produce MSE Wall Shop Drawings
DAH.1785	Submit MSE Wall Shop Drawings	0	0	10 10101	05-Apr-18	316	◆ Submit MSE Wall Shop Drawings
DAH.1780	CDOT Review & Approve MSE Wall Shop Drawings	10	-	06 Apr 10	· ·	316	☐ CDOT Review & Approve MSE Wall Shop Drawings
DAH.1775			10	06-Apr-18	19-Apr-18		Fabricate MSE Wall Panels & Straps
	Fabricate MSE Wall Panels & Straps	40	40	20-Apr-18	15-Jun-18	316	
DAH.1790	MSE Wall Panels & Straps Delivered to Site	0	0	00 11 15	15-Jun-18	316	♦ MSE Wall Panels & Straps Defivered to Site
Drainage Pipe/Materials		95	95	09-Jul-18	19-Nov-18	202	
DAH3.1945	Receive Quotes & Execute Contract	30	30	09-Jul-18	17-Aug-18	202	Receive Quotes & Execute Contract
DAH3.1950	Produce Drainage Pipe/Materials Shop Drawings	15	15	20-Aug-18	10-Sep-18	202	::::::::::::::::::::::::::::::::::::::
DAH3.1965	Submit Drainage Pipe/Materials Shop Drawings	0	0		10-Sep-18	202	♦ Submit Drainage Pipe/Materials Shop Drawings
■ DAH3.1960	CDOT Review & Approve Drainage Pipe/Materials Shop Drawings	10	10	11-Sep-18	24-Sep-18	202	. II. CDOT Review & Approve Drainage Pipe/Materials Shop Drawings
■ DAH3.1955	Fabricate Drainage Pipe/Materials	40	40	25-Sep-18	19-Nov-18	202	Fabricatė Drainage Pipe/Materials
■ DAH3.1970	Drainage Pipe/Materials Delivered to Site	0	0	, -	19-Nov-18	202	◆ Drainage Pipe/Materials Delivered to Site
Bridge Girders		110	110	09-Nov-18	17-Apr-19	135	ייין דיין דיין דיין דיין דיין דיין דיין
DAH.1975	Receive Quotes & Execute Contract	30	30	09-Nov-18	24-Dec-18	135	:□: Receive: Quotes & Execute Contract
DAH.1980	Produce Bridge Girder Shop Drawings	20	20	26-Dec-18	23-Jan-19	135	□ Produce Bridge Girder Shop Drawings
DAH.1980	Submit Bridge Girder Shop Drawings		0	20 060 10	23-Jan-19	135	
		10		24 lon 10			
DAH.1990	CDOT Review & Approve Bridge Girder Shop Drawings	10	10	24-Jan-19	06-Feb-19	135	CDOT Review & Approve Bridge Girder Shop Drawings
DAH.1985	Fabricate Bridge Girders	50	50	07-Feb-19	17-Apr-19	135	Fabricate Bridge Girders
■ DAH.2000	Bridge Girders Delivered to Site	0	0	00 1115	17-Apr-19	135	★ Bridge Girders Delivered to Site:
Procurement - I-70 Bridge O	ver Holly	266	266	09-Jul-18	24-Jul-19	80	
MSE Walls		95	95	31-Jul-18	13-Dec-18	198	
	ı						
	1						

Critical Remaining Work Actual Level of Effort Actual Work Milestone

Page 261 of 399 TASK filter: All Activities





ivity ID	Activity Name	Orgl Dur	Rem Dur	Start	Finish	Total	17	2018 2019 2020 2021 2022 2023 2024
						Float 20	<u> </u>	2018 2019 2020 2021 2022 2023 2024
■ HLY.SUB.1675	Receive Quotes & Execute Contract	30	30	31-Jul-18	11-Sep-18	198	9 19 11 19 111	Receive Quotes:& Execute Contract
■ HLY.SUB.1770		15	15	12-Sep-18	02-Oct-18	198		□ Produce MSE Walt Shop Drawings
HLY.SUB.1785		0	0	.2 000 .0	02-Oct-18	198		◆ Submit MSE Wall Shop Drawings
HLY.SUB.1780		10	10	03-Oct-18	16-Oct-18	198		☐ CDOT Review & Approve MSE Wall Shop Drawings
	11 1 0							Fabricate MSE Wall Panels & Straps
HLY.SUB.1775	·	40	40	17-Oct-18	13-Dec-18	198	- - - - - - - - - -	
HLY.SUB.1790	·	0	0		13-Dec-18	198		♦ MSE Wall Panels & Straps Delivered to Site + RW (2:04
□ □ □ □ □ □ □ □ □ □ □ □ □ □ □ □ □ □ □	laterials	95	95	09-Jul-18	19-Nov-18	214		
<u></u> HLY3.1945	Receive Quotes & Execute Contract	30	30	09-Jul-18	17-Aug-18	214		🔲 Réceive Quotes & Execute Contract
■ HLY3.1950	Produce Drainage Pipe/Materials Shop Drawings	15	15	20-Aug-18	10-Sep-18	214		📮 Produce Drainage Pipe/Materials Shop Drawings
■ HLY3.1965	Submit Drainage Pipe/Materials Shop Drawings	0	0		10-Sep-18	214		♦ Şubmit Drainage Pipe/Materials Shop Drawings
HLY3.1960	CDOT Review & Approve Drainage Pipe/Materials Shop Drawings	10	10	11-Sep-18	24-Sep-18	214		B CDOT Review & Approve Drainage Pipe/Materials Shop Drawings
					· ·			
■ HLY3.1955	Fabricate Drainage Pipe/Materials	40	40	25-Sep-18	19-Nov-18	214		Fabricate Drainage Pipe/Materials
HLY3.1970	Drainage Pipe/Materials Delivered to Site	0	0		19-Nov-18	214		Drainage Pipe/Materials Delivered to Site
Bridge Girders	Drainage in politicale Boilt of oa to ofto	95	95	12-Mar-19	24-Jul-19	80		
	Deseive Overtee & Event to Contract							Paratic Michigal Carbida
HLY.SUB.1975		30	30	12-Mar-19	22-Apr-19	80		□ Receive Quotes & Execute Contract
☐ HLY.SUB.1980		15	15	23-Apr-19	13-May-19	80		□ Produce Bridge Girder Shop Drawings
■ HLY.SUB.1995		0	0		13-May-19	80		◆ Submit Bridge Girder Shop Drawings:
<u></u> HLY.SUB.1990	CDOT Review & Approve Bridge Girder Shop Drawings	10	10	14-May-19	28-May-19	80		■ CDOT; Review & Approve: Bridge: Girder; Shop Drawings
■ HLY.SUB.1985	Fabricate Bridge Girders	40	40	29-May-19	24-Jul-19	80		Fabricatė Bridgė Girders
■ HLY.SUB.21.00	0 Bridge Girders Delivered to Site	0	0		24-Jul-19	80		◆ Bridge Girders Delivered to Site
Procurement - I-70		266	266	09-Jul-18	24-Jul-19	63	- +	
MSE Walls	2 nago o tot monaco	95	95	18-Sep-18	01-Feb-19	122		
MON.1675	Receive Quotes & Execute Contract	30	30	18-Sep-18	29-Oct-18	122		Receive: Quotes & Execute Contract
				· ·				<u> </u>
MON.1770	Produce MSE Wall Shop Drawings	15	15	30-Oct-18	19-Nov-18	122		Produce MSE Wall Shop Drawings
<u></u> MON.1785	Submit MSE Wall Shop Drawings	0	0		19-Nov-18	122		♦ Submit MSE Wall Shop Drawings
■ MON.1780	CDOT Review & Approve MSE Wall Shop Drawings	10	10	20-Nov-18	05-Dec-18	122		□ CDOT Review & Approve MSE Wall Shop Drawings
■ MON.1775	Fabricate MSE Wall Panels & Straps	40	40	06-Dec-18	01-Feb-19	122		Fabricate MSE Wall Panels & Straps
■ MON.1790	MSE Wall Panels & Straps Delivered to Site	0	0		01-Feb-19	122		♦ MSE Wall:Pahels & Straps Delivered to Site
Drainage Pipe/M	·	95	95	09-Jul-18	19-Nov-18	175		
■ MON3.1945	Receive Quotes & Execute Contract	30	30	09-Jul-18	17-Aug-18	175		□ Réceive Quotes & Execute Contract
MON3.1950	Produce Drainage Pipe/Materials Shop Drawings	15			-	175		☐ Produce Drainage Pipe/Materials Shop Drawings
			15	20-Aug-18	10-Sep-18			
MON3.1965	Submit Drainage Pipe/Materials Shop Drawings	0	0	_	10-Sep-18	175		♦ Submit Drainage Pipe/Materials Shop Drawings
■ MON3.1960	CDOT Review & Approve Drainage Pipe/Materials Shop Drawings	10	10	11-Sep-18	24-Sep-18	175		II: CDOT:Review & Approve Drainage Pipe/Materials Shop Drawings
■ MON3.1955	Fabricate Drainage Pipe/Materials	40	40	25-Sep-18	19-Nov-18	175		Fabricate Drainage:Pipe/Materials
■ MON3.1970	Drainage Pipe/Materials Delivered to Site	0	0		19-Nov-18	175		◆ Drainage Pipe/Materials Delivered to Site
Bridge Girders		95	95	12-Mar-19	24-Jul-19	63		
■ MON.1975	Receive Quotes & Execute Contract	30	30	12-Mar-19	22-Apr-19	63		. □ Receive Quotes & Execute Contract
■ MON.1980	Produce Bridge Girder Shop Drawings	15	15	23-Apr-19	13-May-19	63		□ Produce Bridge Girder Shop Drawings
MON.1995	Submit Bridge Girder Shop Drawings	0	0	20 / 10	13-May-19	63		Submit Bridge Girder Shop Drawings:
		-		14 May 10				
MON.1990	CDOT Review & Approve Bridge Girder Shop Drawings	10	10	14-May-19	28-May-19	63	_ 1 _ 1 _ 1 _ 1 _ 1 _ 1 _ 1 _ 1 _ 1 _ 1	□ CDOT Review & Approve Bridge Girder Shop Drawings
MON.1985	Fabricate Bridge Girders	40	40	29-May-19	24-Jul-19	63		Faḥricate Bridge Girders
■ MON.2000	Bridge Girders Delivered to Site	0	0		24-Jul-19	63		♦ Bridge Girders Delivered to Site
Procurement - EB I	I-70 Off-Ramp to Quebec St over Rock Island RR	145	145	09-Jul-18	01-Feb-19	341		
MSE Walls		95	95	18-Sep-18	01-Feb-19	139		
RIRR.3250	Receive Quotes & Execute Contract	30	30	18-Sep-18	29-Oct-18	139		IReceive Quotes & Execute Contract
RIRR.3260	Produce MSE Wall Shop Drawings	15	15	30-Oct-18	19-Nov-18	139	- 1 - 1 - 1 - 1 - 1 - 1 - 1 - 1	☐ Produce MSE Wall Shop Drawings
RIRR.3290	Submit MSE Wall Shop Drawings	0	0	22 201 10	19-Nov-18	139		Submit MSE Wall Shop Drawings
		-		20 Nov. 40				
RIRR.3280	CDOT Review & Approve MSE Wall Shop Drawings	10	10	20-Nov-18	05-Dec-18	139		D CDOT Review & Approve MSE Wall Shop Drawings
RIRR.3270	Fabricate MSE Wall Panels & Straps	40	40	06-Dec-18	01-Feb-19	139		Fabricate MSE Wall Panels: & Straps
■ RIRR.3300	MSE Wall Panels & Straps Delivered to Site	0	0		01-Feb-19	139		◆ MSE Walli Panels & Straps Delivered to Site
■ Drainage Pipe/M	laterials	95	95	09-Jul-18	19-Nov-18	359		
■ ARE3.1980	Receive Quotes & Execute Contract	30	30	09-Jul-18	17-Aug-18	359		📭: Receive Quotes & Execute Contract
■ ARE3.1990	Produce Drainage Pipe/Materials Shop Drawings	15	15	20-Aug-18	10-Sep-18	359		□ : Produce Drainage: Pipe/Materials Shop Drawings
ARE3.2020	Submit Drainage Pipe/Materials Shop Drawings	0	0	- 3	10-Sep-18	359		Submit Drainage Pipe/Materials Shop/Drawings
ARE3.2010	CDOT Review & Approve Drainage Pipe/Materials Shop Drawings	10	10	11-Sep-18	24-Sep-18	359		© CDOT Review & Approve Drainage Pipe/Materials Shop Drawings
A11L3.2010	ODO I HONOW & Approve Diamage i perivaterias shop Diawillys	10	10	11.0eb-10	2-10ch-10	339		
■ ARE3.2000	Eabricate Drainage Bine/Meterials	40	40	25 Con 10	10 Nov 10	250	- + - -	Fábricaté Drainage Pipe/Materials
	Fabricate Drainage Pipe/Materials	40	40	25-Sep-18	19-Nov-18	359		
ARE3.2030	Drainage Pipe/Materials Delivered to Site	0	0		19-Nov-18	359		♦ Drainage Pipe/Materials Delivered to Site
Bridge Girders		95	95	11-Sep-18	25-Jan-19	346		
■ RIRR.3310	Receive Quotes & Execute Contract	30	30	11-Sep-18	22-Oct-18	346	<u> </u>	: Receive Quotes & Execute Contract
	B w.l							
Remaining Level of Effort	Remaining Work		ITD /	AL 70				Ĉ ♥ Central 70
Actual Level of Effort	Critical Remaining Work	CEIV	1 I T) /	7L / U				
		Pa	age 262 o	f 399			Ī	Front Range
Actual Work	◆ Milestone		filter: All					Mobility Group

■ RIRR.3320							
	Produce Bridge Girder Shop Drawings	15	15	23-Oct-18	12-Nov-18	346	
RIRR.3350	Submit Bridge Girder Shop Drawings	0	0		12-Nov-18	346	
RIRR.3340	CDOT Review & Approve Bridge Girder Shop Drawings	10	10	13-Nov-18	28-Nov-18	346	□ CDOT: Review & Approve Bridge Girder Shop Drawings
■ RIRR.3330	Fabricate Bridge Girders	40	40	29-Nov-18	25-Jan-19	346	Fabricate Bridge Girders
RIRR.3360	Bridge Girders Delivered to Site	0	0	20 1101 10	25-Jan-19	346	
Procurement - I-70 Bridge (-	196	196	09-Jul-18	15-Apr-19	290	3 Juga 3 1017 7 11 11 11 11 11 11 11 11 11 11 11 11
MSE Walls	Over Quebec Street	95	95	18-Sep-18	01-Feb-19	303	
QUE.1675	Receive Quotes & Execute Contract	30	30	18-Sep-18	29-Oct-18	303	☐ Receive Quotes & Execute Contract
QUE.1770	Produce MSE Wall Shop Drawings	15	15	30-Oct-18	19-Nov-18	303	Produce MSE Wall Shop Drawings
		0	0	30-001-10	19-Nov-18	303	
QUE.1785	Submit MSE Wall Shop Drawings	-		00 Nav. 10			U CDOT Review;& Approve MSE Wall Shop Drawings
QUE.1780	CDOT Review & Approve MSE Wall Shop Drawings	10	10	20-Nov-18	05-Dec-18	303	
QUE.1775	Fabricate MSE Wall Panels & Straps	40	40	06-Dec-18	01-Feb-19	303	Fabricate MSE Wall Panels & Straps
QUE.1790	MSE Wall Panels & Straps Delivered to Site	0	0		01-Feb-19	303	♦ MSE Wall Panels & Straps Delivered to Site
Drainage Pipe/Materials		95	95	09-Jul-18	19-Nov-18	359	
ARE3.1945	Receive Quotes & Execute Contract	30	30	09-Jul-18	17-Aug-18	359	. Receive Quotes & Execute Contract
ARE3.1950	Produce Drainage Pipe/Materials Shop Drawings	15	15	20-Aug-18	10-Sep-18	359	☐ Produce Drainage:Pipe/Materials Shop Drawings
■ ARE3.1965	Submit Drainage Pipe/Materials Shop Drawings	0	0		10-Sep-18	359	♦ Submit Drainage Pipe/Materials Shop:Drawings
ARE3.1960	CDOT Review & Approve Drainage Pipe/Materials Shop Drawings	10	10	11-Sep-18	24-Sep-18	359	□ CDOT Review & Approve Drainage Pipe/Materials Shop Drawings
■ ARE3.1955	Fabricate Drainage Pipe/Materials	40	40	25-Sep-18	19-Nov-18	359	Fábricaté Drainage Pipe/Materials
■ ARE3.1970	Drainage Pipe/Materials Delivered to Site	0	0		19-Nov-18	359	♦ Drainage Pipe/Materials Delivered to Site
Bridge Girders		95	95	30-Nov-18	15-Apr-19	290	
QUE.1975	Receive Quotes & Execute Contract	30	30	30-Nov-18	14-Jan-19	290	Receive Quates & Execute; Contract
QUE.1980	Produce Bridge Girder Shop Drawings	15	15	15-Jan-19	04-Feb-19	290	
QUE.1995	Submit Bridge Girder Shop Drawings	0	0		04-Feb-19	290	◆ Submit Bridge Girder Shop Drawings
QUE.1990	CDOT Review & Approve Bridge Girder Shop Drawings	10	10	05-Feb-19	18-Feb-19	290	CDOT Review & Approve Bridge Girder Shop Drawings
QUE.1985	Fabricate Bridge Girders	40	40	19-Feb-19	15-Apr-19	290	Fabricate Bridge Girders
QUE.2000	Bridge Girders Delivered to Site	0	0	19-Feb-19		290	▶ Bridge Girders Delivered to Site:
	bridge dirders belivered to site	-	-	04 Ann 10	15-Apr-19		▼ bridge Girdel's Delivered (i) Site:
Area 3		104	104	24-Apr-18	19-Sep-18	157	
Procurement - EB I-270 Brid	dge Over I-70	104	104	24-Apr-18	19-Sep-18	157	
MSE Walls		95	95	07-May-18	19-Sep-18	156	
■ DAH.2270	Receive Quotes & Execute Contract	30	30	07-May-18	18-Jun-18	156	Receive Quotes & Execute Contract
■ DAH.2280	Produce MSE Wall Shop Drawings	15	15	19-Jun-18	10-Jul-18	156	🗓 Produce MSE Wall Shop Drawings
■ DAH.2310	Submit MSE Wall Shop Drawings	0	0		10-Jul-18	156	◆ Submit MSE Wall Shop Drawings
■ DAH.2300	CDOT Review & Approve MSE Wall Shop Drawings	10	10	11-Jul-18	24-Jul-18	156	CDOT Review & Approve MSE Wall Shop Drawings
■ DAH.2290	Fabricate MSE Wall Panels & Straps	40	40	25-Jul-18	19-Sep-18	156	Fabricate MSE Wall Panels & Straps
■ DAH.2320	MSE Wall Panels & Straps Delivered to Site	0	0		19-Sep-18	156	◆ MSE Wall Panels & Straps Delivered to Site
Bridge Girders		95	95	24-Apr-18	06-Sep-18	166	
■ DAH.2210	Receive Quotes & Execute Contract	30	30	24-Apr-18	05-Jun-18	166	Receive Quotes & Execute Contract
■ DAH.2220	Produce Bridge Girder Shop Drawings	15	15	06-Jun-18	26-Jun-18	166	☐ Produce Bridge Girder Shop Drawings
DAH.2250	Submit Bridge Girder Shop Drawings	0	0	00 00	26-Jun-18	166	♦ Sulpmit Bridge Girder Shop Drawings
DAH.2240	CDOT Review & Approve Bridge Girder Shop Drawings	10	10	27-Jun-18	11-Jul-18	166	□ CDOT Review & Approve Bridge Girder Shop Drawings
DAH.2230	Fabricate Bridge Girders	40	40	12-Jul-18	06-Sep-18	166	Fabricate/Bridge/Girders
				12-301-10	-		
DAH.2260	Bridge Girders Delivered to Site	0	0	10 1.1.10	06-Sep-18	166	♦ : Bridge: Gitders:Dellvered to:Site
Area 5	Will be a part of the second	182	182	10-Jul-18	27-Mar-19	130	
Procurement - I-70 Bridge	Widening Over Peoria Street	182	182	10-Jul-18	27-Mar-19	130	
MSE Walls		95	95	10-Jul-18	20-Nov-18	161	
DAH.2390	Receive Quotes & Execute Contract	30	30	10-Jul-18	20-Aug-18	161	Receive Quotes & Execute Contract
■ DAH.2400	Produce MSE Wall Shop Drawings	15	15	21-Aug-18	11-Sep-18	161	☐: Produce MSE Wall Shop Drawings
■ DAH.2430	Submit MSE Wall Shop Drawings	0	0		11-Sep-18	161	♦ Submit MSE Wall Shop Drawings
■ DAH.2420	CDOT Review & Approve MSE Wall Shop Drawings	10	10	12-Sep-18	25-Sep-18	161	II CDOT Review & Approve MSE Wall Shop Drawings
■ DAH.2410	Fabricate MSE Wall Panels & Straps	40	40	26-Sep-18	20-Nov-18	161	Fabricate MSE Wall Panels & Straps
■ DAH.2440	MSE Wall Panels & Straps Delivered to Site	0	0		20-Nov-18	161	♦ MSE.Wall Panels & Straps Delivered to Site
Bridge Girders	·	95	95	09-Nov-18	27-Mar-19	130	
■ DAH.2330	Receive Quotes & Execute Contract	30	30	09-Nov-18	24-Dec-18	130	III Receive Quotes & Execute Contract
DAH.2340	Produce Bridge Girder Shop Drawings	15	15	26-Dec-18	16-Jan-19	130	Produce Bridge Girder Shop Drawings
DAH.2370	Submit Bridge Girder Shop Drawings	0	0	25 200 10	16-Jan-19	130	Submit Bridge Girder Shop Drawings
DAH.2360	CDOT Review & Approve Bridge Girder Shop Drawings	10	10	17-Jan-19	30-Jan-19	130	□ CDOT Review &Approve Bridge Girder Shop Drawings
		40				- 1	
DAH.2350	Fabricate Bridge Girders		40	31-Jan-19	27-Mar-19	130	Fabricate Bridge Girders
DAH.2380	Bridge Girders Delivered to Site	0	0	06 505 48	27-Mar-19	130	♦ Bridge Girders Delivered to Site
Area 1 - Brighton Bivo to Danlia	St Sta 2000+00 to 2085+00 (1.61 miles)	875	875	06-Feb-18	29-Apr-22		<u> </u>


Page 263 of 399 TASK filter: All Activities

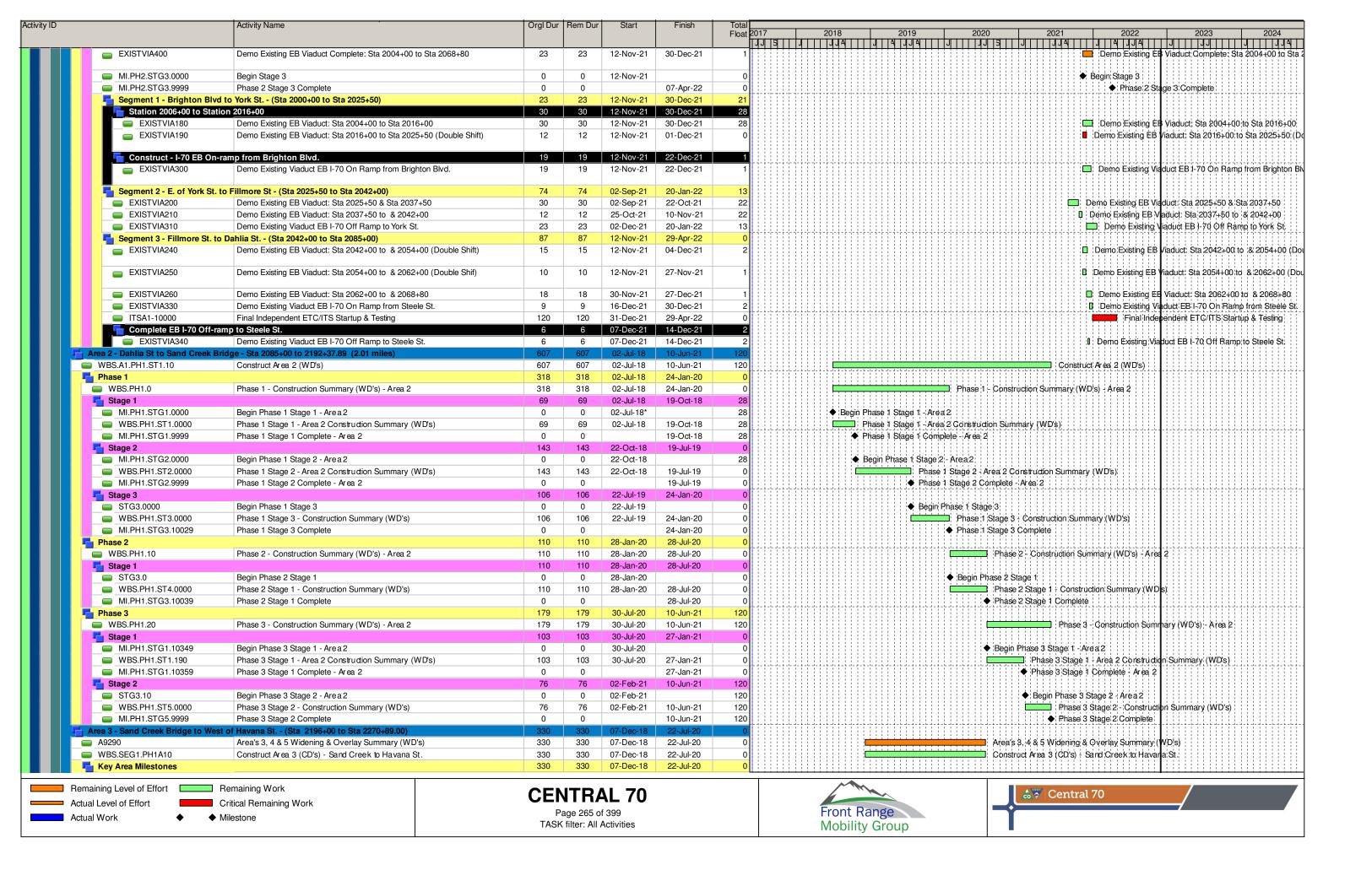
Actual Work

♦ Milestone









	Activity Name	Orgl Dur	Rem Du	ur Start	Finish	Total Float 2017 2018 2019 2020 2021 2022 2023
■ KPM.10055	Begin - Area 3 - Phase 1 / Stage 1	0	0	07-Dec-18*		0
■ KPM.10235	Complete - Area 3 - Phase 1 / Stage 1	0	0		17-Jan-19	0
■ KPM.10065	Begin - Area 3 - Phase 1 / Stage 2	0	0	18-Jan-19		0 ♦ Begin - Area 3 - Phase 1/ Stage 2
■ KPM.10285	Complete - Area 3 - Phase 1 / Stage 2	0	0		28-Jun-19	0 ♦ Complete - Area 3 - Phase 1 / Stage 2
■ KPM.10075	Begin - Area 3 - Phase 1 / Stage 3	0	0	01-Jul-19		0 ♦ Begin - Area 3 - Phase 1 / Stage 3
■ KPM.10245	Complete - Are a 3 - Phase 1 / Stage 3	0	0		07-Jan-20	0 ♦ Complete;-Area;3;-Phase 1 / Stage;3
■ KPM.10085	Begin - Area 3 - Phase 2/ Stage 1	0	0	08-Jan-20	01 0011 00	0 Begin - Area 3 - Phase 2 / Stage 1
■ KPM.10295	Complete - Area 3 - Phase 2 / Stage 1	0	0	00 04.1 20	22-Jul-20	0
	Outspiele - Alea 5 - 1 Hase 27 Stage 1	215	215	07-Dec-18	07-Jan-20	o
Phase 1			17			<u> </u>
Stage 1	Profes Otros 4	17		07-Dec-18	17-Jan-19	<u></u>
MI.PH1.STG1.10029	Begin Stage 1	0	0	07-Dec-18		0
■ WBS.PH1.ST1.0	Phase 1 Stage 1 - Area 3 Construction Summary	17	17	07-Dec-18	17-Jan-19	0 □ Phase 1 Stage 1 - Area 3 Construction Summary
■ MI.PH1.STG1.10039	Stage 1 Complete	0	0		17-Jan-19	0 ♦ Stage 1 Complete
🛂 Stage 2		89	89	18-Jan-19	28-Jun-19	0
■ MI.PH1.STG1.10049	Begin Stage 2	0	0	18-Jan-19		0 ♦ Begin Stage 2:
■ WBS.PH1.ST1.10	Phase 1 Stage 2 - Area 3 Construction Summary	89	89	18-Jan-19	28-Jun-19	0 Phase 1 Stage 2 - Area 3 Construction Summary
MI.PH1.STG1.10059	Stage 2 Complete	0	0		28-Jun-19	0 Stage 2 Complete
Area 3 - EB I-270 Bridge Over I	-	94	94	07-Dec-18	11-Jun-19	12
■ MI.PH1.STG1.10109	Begin - EB I-270 Bridge	0	0	07-Dec-18	11 0011 13	13 ♦ Begin - EB I-270 Bridge
					44 1 40	
WBS.PH1.ST1.40	Area 3 I-270 Bridge Construction Summary	94	94	07-Dec-18	11-Jun-19	12 Area 3 I-270 Bridge Construction Summary
MI.PH1.STG1.10119	EB I-270 Bridge - Complete	0	0		11-Jun-19	12
Stage 3		109	109	01-Jul-19	07-Jan-20	
■ MI.PH1.STG1.10069	Begin Stage 3	0	0	01-Jul-19		0
■ WBS.PH1.ST1.20	Phase 1 Stage 3 - Area 3 Construction Summary	109	109	01-Jul-19	07-Jan-20	0 Phase 1 Stage 3 - Area 3 Construction Summary
■ MI.PH1.STG1.10079	Stage 3 Complete	0	0		07-Jan-20	0 ♦ Ştage 3 Complete
Phase 2		115	115	08-Jan-20	22-Jul-20	0
Stage 1		115	115	08-Jan-20	22-Jul-20	
■ MI.PH1.STG1.10089	Begin Stage 1	0	0	08-Jan-20	00. 20	0 ♦ Begin Stage 1
WBS.PH1.ST1.30	Phase 2 Stage 1 - Area 3 Construction Summary	115	115	08-Jan-20	22-Jul-20	0 □ □ Phase 2 Stage 1 - Area 3 Construction Summary
				00-3411-20		· · · · · · · · · · · · · · · ·
■ MI.PH1.STG1.10099	Stage 1 Complete	0	0	07.0	22-Jul-20	0 Stage 1 Complete
WBS.SEG1.PH1A30	of Havana St (Sta 2272+00 to Sta 2307+00) Construct Area 4 (CD's) - Havana St.	194 194	194 194	07-Dec-18 07-Dec-18		136 Construct Ariea 4 (CD's) - Havana St
	Construct Al ea 4 (CDS) - Havaria St.					
Key Area Milestones		194	194	07-Dec-18	22-Nov-19	136
■ KPM.10525	Begin - Area 4 - Phase 1 / Stage 1	0	0	07-Dec-18		136 ♦ Begin - Area 4 - Phase 1 / Stage 1
■ KPM.10535	Complete - Area 4 - Phase 1 / Stage 1	0	0		30-Jan-19	136
<u></u> ■ KPM.10545	Begin - Area 4 - Phase 1 / Stage 2	0	0	05-Feb-19		136
■ KPM.10555	Complete - Area 4 - Phase 1 / Stage 2	0	0		02-May-19	136
KPM.10565	Begin - Area 4 - Phase 1 / Stage 3	0	0	03-May-19		136
■ KPM.10575	Complete - Area 4 - Phase 1 / Stage 3	0	0		29-Jul-19	136
■ KPM.10585	Begin - Area 4 - Phase 2/ Stage 1	0	0	30-Jul-19		136 ♦ Begin - Area 4 - Phase 2 / Stage 1
■ KPM.10595	Complete - Area 4 - Phase 2 / Stage 1	0	0		22-Nov-19	136
Phase 1	onipote 7 tou 1 1 hass 27 stage 1	123	123	07-Dec-18	29-Jul-19	136
Stage 1		23	23	07-Dec-18	30-Jan-19	136
	Dania Chara 1		23		30-Jan-19	
MI.PH1.STG1.10129	Begin Stage 1	0	0	07-Dec-18	00.1	136 ♦ Begin Stage 1
■ WBS.PH1.ST1.50	Phase 1 Stage 1 - Area 4 Construction Summary	23	23	07-Dec-18	30-Jan-19	136 Phase 1 Stage 1 - Area 4 Construction Summary
■ MI.PH1.STG1.10139	Stage 1 Complete	0	0		30-Jan-19	136
Stage 2		48	48	05-Feb-19	02-May-19	136
■ MI.PH1.STG1.10149	Begin Stage 2	0	0	05-Feb-19		136 ♦ Begin Stage 2
■ WBS.PH1.ST1.60	Phase 1 Stage 2 - Area 4 Construction Summary	48	48	05-Feb-19	02-May-19	136 Phase 1 Stage 2 - Area 4 Construction Summary
MI.PH1.STG1.10159	Stage 2 Complete	0	0		02-May-19	136 ♦ Stage 2 Complete
Stage 3		52	52	03-May-19	29-Jul-19	136
MI.PH1.STG1.10269	Begin Stage 3	0	0	03-May-19	Lo dui 15	136
					00 1.1.40	
WBS.PH1.ST1.120	Phase 1 Stage 3 - Area 4 Construction Summary	52	52	03-May-19	29-Jul-19	136 Pháse 1 Stage 3 - Area 4 Cónstrúidion Summary
MI.PH1.STG1.10279	Stage 3 Complete	0	0		29-Jul-19	136 ♦ Stage 3 Complete
Phase 2		71	71	30-Jul-19	22-Nov-19	<mark>136</mark>
Stage 1		71	71	30-Jul-19	22-Nov-19	136
MI.PH1.STG1.10189	Begin Stage 1	0	0	30-Jul-19		136 Begin Stage 1
■ WBS.PH1.ST1.80	Phase 2 Stage 1 - Area 4 Construction Summary	71	71	30-Jul-19	22-Nov-19	136 Phase 2 Stage 1 - Area 4 Construction Summary
MI.PH1.STG1.10199	Stage 1 Complete	0	0		22-Nov-19	136 ♦ Stage 1 Complete
	pers Road - (Sta 2307+00 to Sta 2448+43.00)	305	305	07-Dec-18		25
WBS.SEG1.PH1A20	Construct Area 5 (CD's) - Havana St. to Chambers Road	305	305			25 Construct Area 5 (CD/s) - Havana St; to Chambers Road
	lemaining Work	CEN	NTR	AL 70		€ Central 70
Actual Level of Effort C	ducal Bemaining Work			of 399		Front Range

ivity ID	Activity Name	Orgl Dur	Rem Dur	Start	Finish	Total Float 2	2017 2018 2019 2020 2021 2022 2023 2024
Key Area Milestones		305	305	07-Dec-18	15-Jun-20	25	
KPM.10605	Begin - Area 5 - Phase 1 / Stage 1	0	0	07-Dec-18*	10 0011 20	25	♦ Begin - Area 5 - Phase 1 / Stage 1:
KPM.10615	Complete - Are a 5 - Phase 1 / Stage 1	0	0	0. 200 .0	18-Jan-19	25	♦ Complete - Area 5 - Phase 1://Stage 1
KPM.10625	Begin - Area 5 - Phase 1 / Stage 2	0	0	21-Jan-19	10 0411 10	25	♦ Begin - Area 5 - Phase 1 / Stage 2
KPM.10635	Complete - Area 5 - Phase 1 / Stage 2	0	0	21-0an-13	01-Jul-19	25	♦ Complete - Area 5 - Phase 1 / Stage 2
KPM.10645	Begin - Area 5 - Phase 1/ Stage 3	0	0	02-Jul-19	01-0ul-13	25	♦ Begin + Area 5 + Phase 1 / Stage 3
		0	0	02-301-19	10 Dec 10	25	
EPM.10655	Complete - Area 5 - Phase 1 / Stage 3		-	10 D 10	12-Dec-19		
EM.10665	Begin - Area 5 - Phase 2/ Stage 1	0	0	13-Dec-19		25	♦ Begini-Area 5 - Phase 2/ Stage 1
EM.10675	Complete - Area 5 - Phase 2 / Stage 1	0	0		15-Jun-20	25	♦ Çomplete - Area 5 - Phase 2:/ Stage 1
Phase 1		203	203	07-Dec-18	12-Dec-19	50	
Stage 1		18	18	07-Dec-18	18-Jan-19	25	
■ MI.PH1.STG1.10209	Begin Stage 1	0	0	07-Dec-18		25	◆ Begin Stage 1
<u></u> WBS.PH1.ST1.90	Phase 1 Stage 1 - Area 5 Construction Summary	18	18	07-Dec-18	18-Jan-19	25	☐ Phase 1 Stage 1 - Area 5 Construction Summary
■ MI.PH1.STG1.10219	Stage 1 Complete	0	0		18-Jan-19	25	◆ Stage 1 ¢omplete
Stage 2		89	89	21-Jan-19	01-Jul-19	25	
■ MI.PH1.STG1.10229	Begin Stage 2	0	0	21-Jan-19		25	◆ Begin Stage:2:
■ WBS.PH1.ST1.100	Phase 1 Stage 2 - Area 5 Construction Summary	89	89	21-Jan-19	01-Jul-19	25	Phase:1:Stage 2: Area 5 Construction Summary.
MI.PH1.STG1.10239	Stage 2 Complete	0	0		01-Jul-19	25	◆ Stage 2 Complete
I-70 WB Bridge Widening	· · · · · · · · · · · · · · · · · · ·	95	95	26-Dec-18	26-Jun-19	149	
■ MI.PH1.STG1.10309	Begin - WB I-70 Bridge over Peroria St.	0	0	26-Dec-18		93	♦ Begin - WB I-70 Bridge over Peroria St.
WBS.PH1.ST1.140	Area 5 WB I-70 over Peoria St Bridge Construction Summary	95	95	26-Dec-18	26-Jun-19	149	→ Begin 1 W B 1-70 billoge over Petoria.3i. Area;5;WB 1-70 over;Peoria St Bridge Construction; Summary,
				20-060-10			
MI.PH1.STG1.10319	WB I-70 Bridge over Peroria St Complete	0	0	05.5.1.10	26-Jun-19	149	
I-70 EB Bridge Widening		88	88	05-Feb-19	09-Jul-19	142	
■ MI.PH1.STG1.10329	Begin - EB I-70 Bridge over Peroria St.	0	0	05-Feb-19		98	♦ Begin - EB I-70 Bridge over Peroria St.
<u></u> WBS.PH1.ST1.150	Area 5 EB I-70 Over Peoria St. Bridge Construction Summary	88	88	05-Feb-19	09-Jul-19	142	Area 5 EB I-70 Over Peoria St. Bridge Construction Summary
■ MI.PH1.STG1.10339	EB I-70 Bridge over Peroria St Complete	0	0		09-Jul-19	142	♦ EB I-70 Bridge over Peroria St Camplete:
Stage 3		96	96	02-Jul-19	12-Dec-19	25	
■ MI.PH1.STG1.10289	Begin Stage 3	0	0	02-Jul-19		25	◆ Begin Stage 3
■ WBS.PH1.ST1.130	Phase 1 Stage 3 - Area 5 Construction Summary	96	96	02-Jul-19	12-Dec-19	25	Phase 1 Stage 3 - Area 5 Construction Summary
■ MI.PH1.STG1.10299	Stage 3 Complete	0	0		12-Dec-19	25	◆ Stage 3 Complete
Phase 2		102	102	13-Dec-19	15-Jun-20	25	
Stage 1		102	102	13-Dec-19	15-Jun-20	25	
■ MI.PH1.STG1.10249	Begin Phase 2 Stage 1 - Are a 5	0	0	13-Dec-19	10 0011 20	25	♦ Begin Phase 2 Stage 1 - Area 5
WBS.PH1.ST1.110	Phase 2 Stage 1 - Area 5 Construction Summary	102	102	13-Dec-19	15-Jun-20	25	Phase 2 Stage 1 - Area 5 Construction Summary
MI.PH1.STG1.10259	Phase 2 Stage 1 - Area 5 Constitution Summary Phase 2 Stage 1 Complete - Area 5			13-Dec-19		25	
	Phase 2 Stage 1 Complete - Al ea 5	0	0	04 0 47	15-Jun-20	23	♦ Phase 2 Stage 1 Complete - Area 5
Quality Management Plan		92	92	31-Aug-17	12-Jan-18	14	
Quality Management - Design		92	92	31-Aug-17	12-Jan-18	14	
Quality Management Plan (, , ,	33	33	31-Aug-17	17-Oct-17	12	
■ QMPS1-0900	Quality Management Plan - Stage 1	33	33	31-Aug-17	17-Oct-17	12	Quality Management Plan - Stage 1
■ QMPS1-1140	Finalize - Stage 1 QMP	15	15	31-Aug-17	21-Sep-17	12	□ Finalize - Stage:1:QMP
QMPS1-1150	Draft Final Stage 1 Quality Management Plan Submittal	0	0		21-Sep-17	12	🔷 Draft:Final:Stage 1 Quality:Management:Plan Submittal
■ QMPS1-1160	CJV Document Processing - Stage 1 QMP	3	3	22-Sep-17	26-Sep-17	12	II CJV Document Processing - Stage 1 QMP
■ QMPS1-1170	Submit Draft Final Stage 1 Quality Management Plan to CDOT	0	0		26-Sep-17	12	♦ Submit Draft Final Stage: 1 Quality Mariagement Plan to CDOT
■ QMPS1-1180	CDOT Review - Stage 1 QMP	15	15	27-Sep-17	17-Oct-17	12	□ CDOT Review - Stage 1 QMP
■ QMPS1-1500	Quality Management Plan Approval - Stage 1	0	0		17-Oct-17	12	♦ Quality Management Plan Approvati- Stage 1
Quality Management Plan (59	59	18-Oct-17	12-Jan-18	14	
QMPS2-1000	Draft Quality Management Plan - Stage 2	15	15	18-Oct-17	07-Nov-17	14	:□:Draft Quality Management Plan + Stage:2:
QMPS2-0900	Quality Management Plan - Stage 2	59	59	18-Oct-17	12-Jan-18	14	Quality Management Plan - Stage 2:
QMPS2-1010	QC Review - Draft Stage 2 QMP	5	5	08-Nov-17	14-Nov-17	14	II QC Review - Draft Stage 2 QMP
QMPS2-1020	-	5	5		14-Nov-17	14	
	Interdisciplinary Review - Draft Stage 2 QMP		-	08-Nov-17		14	II. Interdisciplinary Review - Draft Stage 2 QMP
QMPS2-1030	CJV Review - Draft Stage 2 QMP	5	5	08-Nov-17	14-Nov-17	14	II CJV Review:- Draft;Stage 2 QMP
■ QMPS2-1040	Finalize - Draft Stage 2 QMP	3	3	15-Nov-17	17-Nov-17	14	∷I; Finalize - Draft Stage:2:QMP
☐ QMPS2-1050	Draft Quality Management Plan Submittal	0	0		17-Nov-17	14	🗢 Draft Quality, Management Plan Submittal
■ QMPS2-1060		1 4	1	20-Nov-17	20-Nov-17	14	Il CμV Þócument Processing - Draft Stáge 2 QMP
	CJV Document Processing - Draft Stage 2 QMP	1				- 11	
@ QMPS2-1070	CJV Document Processing - Draft Stage 2 QMP Submit Draft Stage 2 Quality Management Plan to CDOT	0	0		20-Nov-17	14	♦ Submit Draft Stage 2 Quality Management Plan to CDOT
QMPS2-1070 QMPS2-1080		0 10	0 10	21-Nov-17	20-Nov-17 06-Dec-17	14 14	♦ Submiti Draft Stage 2 Quality Management Plan to CDOT ☐ CDOT Review - Draft Stage 2 QMP
	Submit Draft Stage 2 Quality Management Plan to CDOT		-	21-Nov-17 06-Dec-17		14 14 14	
■ QMPS2-1080	Submit Draft Stage 2 Quality Management Plan to CDOT CDOT Review - Draft Stage 2 QMP		-		06-Dec-17	14 14 14 14	□ CDOT Review:- Draft:Stage 2:QMP
QMPS2-1080 QMPS2-1090	Submit Draft Stage 2 Quality Management Plan to CDOT CDOT Review - Draft Stage 2 QMP Comment Resolution Meeting (Optional) - Draft Stage 2 QMP	10	10	06-Dec-17	06-Dec-17 06-Dec-17	14 14 14 14 14	CDOT Review:- Draft; Stage 2:QMP I Comment Resolution Meeting (Optional) - Draft Stage 2 QMP Incorporate Comments:/ Revise Draft Final Stage 2:QMP
QMPS2-1080 QMPS2-1090 QMPS2-1100 QMPS2-1110	Submit Draft Stage 2 Quality Management Plan to CDOT CDOT Review - Draft Stage 2 QMP Comment Resolution Meeting (Optional) - Draft Stage 2 QMP Incorporate Comments / Revise Draft Final Stage 2 QMP QC Review - Draft Final Stage 2 QMP	10 1 5 3	10 1 5 3	06-Dec-17 07-Dec-17 14-Dec-17	06-Dec-17 06-Dec-17 13-Dec-17 18-Dec-17	14 14 14 14 14 14	CDOT Review; - Draft; Stage 2:QMP Comment Resolution Meeting (Optional) - Draft Stage 2:QMP Incorporate Comments / Revise Draft Final Stage 2:QMP I QC:Review - Draft Final Stage 2:QMP
QMPS2-1080 QMPS2-1090 QMPS2-1100 QMPS2-1110 QMPS2-1120	Submit Draft Stage 2 Quality Management Plan to CDOT CDOT Review - Draft Stage 2 QMP Comment Resolution Meeting (Optional) - Draft Stage 2 QMP Incorporate Comments / Revise Draft Final Stage 2 QMP QC Review - Draft Final Stage 2 QMP Interdisciplinary Review - Draft Final Stage 2 QMP	10 1 5 3	10 1 5 3 3	06-Dec-17 07-Dec-17 14-Dec-17 14-Dec-17	06-Dec-17 06-Dec-17 13-Dec-17 18-Dec-17 18-Dec-17	14 14 14 14 14 14	I CDOT Review:- Draft: Stage 2:QMP I Comment Resolution Meeting (Optional) - Draft Stage 2 QMP II Incorporate Comments:/ Revise Draft Final Stage 2:QMP II QC:Review - Draft Final Stage 2 QMP II (Interdisciplinary Review - Draft Final Stage 2 QMP)
QMPS2-1080 QMPS2-1090 QMPS2-1100 QMPS2-1110	Submit Draft Stage 2 Quality Management Plan to CDOT CDOT Review - Draft Stage 2 QMP Comment Resolution Meeting (Optional) - Draft Stage 2 QMP Incorporate Comments / Revise Draft Final Stage 2 QMP QC Review - Draft Final Stage 2 QMP	10 1 5 3	10 1 5 3	06-Dec-17 07-Dec-17 14-Dec-17	06-Dec-17 06-Dec-17 13-Dec-17 18-Dec-17	14 14 14 14 14 14 14	CDOT Review; - Draft; Stage 2:QMP Comment Resolution Meeting (Optional) - Draft Stage 2:QMP Incorporate Comments / Revise Draft Final Stage 2:QMP I QC:Review - Draft Final Stage 2:QMP
QMPS2-1080 QMPS2-1090 QMPS2-11100 QMPS2-1110 QMPS2-1120 QMPS2-1130	Submit Draft Stage 2 Quality Management Plan to CDOT CDOT Review - Draft Stage 2 QMP Comment Resolution Meeting (Optional) - Draft Stage 2 QMP Incorporate Comments / Revise Draft Final Stage 2 QMP QC Review - Draft Final Stage 2 QMP Interdisciplinary Review - Draft Final Stage 2 QMP CJV Review - Draft Final Stage 2 QMP	10 1 5 3 3	10 1 5 3 3 3	06-Dec-17 07-Dec-17 14-Dec-17 14-Dec-17 14-Dec-17	06-Dec-17 06-Dec-17 13-Dec-17 18-Dec-17 18-Dec-17	14 14 14 14 14 14 14	I CDOT Review: - Draft Stage 2:QMP I : Comment Resolution Meeting (Optional) - Draft Stage 2:QMP II : Incorporate Comments: / Revise : Draft Final Stage 2:QMP II : QC:Review - Draft Final Stage 2:QMP II : Interdisciplinary Review - Draft Final Stage 2:QMP II : CJV Review: Draft:Final Stage 2:QMP
QMPS2-1080 QMPS2-1090 QMPS2-1100 QMPS2-1110 QMPS2-1120 QMPS2-1130 Remaining Level of Effort	Submit Draft Stage 2 Quality Management Plan to CDOT CDOT Review - Draft Stage 2 QMP Comment Resolution Meeting (Optional) - Draft Stage 2 QMP Incorporate Comments / Revise Draft Final Stage 2 QMP QC Review - Draft Final Stage 2 QMP Interdisciplinary Review - Draft Final Stage 2 QMP CJV Review - Draft Final Stage 2 QMP Remaining Work	10 1 5 3 3	10 1 5 3 3 3	06-Dec-17 07-Dec-17 14-Dec-17 14-Dec-17 14-Dec-17	06-Dec-17 06-Dec-17 13-Dec-17 18-Dec-17 18-Dec-17	14 14 14 14 14 14 14	I CDOT Review:- Draft: Stage 2:QMP I Comment Resolution Meeting (Optional) - Draft Stage 2 QMP II Incorporate Comments:/ Revise Draft Final Stage 2:QMP II QC:Review - Draft Final Stage 2 QMP II (Interdisciplinary Review - Draft Final Stage 2 QMP)
QMPS2-1080 QMPS2-1090 QMPS2-1100 QMPS2-1110 QMPS2-1120 QMPS2-1130 Remaining Level of Effort Actual Level of Effort	Submit Draft Stage 2 Quality Management Plan to CDOT CDOT Review - Draft Stage 2 QMP Comment Resolution Meeting (Optional) - Draft Stage 2 QMP Incorporate Comments / Revise Draft Final Stage 2 QMP QC Review - Draft Final Stage 2 QMP Interdisciplinary Review - Draft Final Stage 2 QMP CJV Review - Draft Final Stage 2 QMP	10 1 5 3 3 3	10 1 5 3 3 3	06-Dec-17 07-Dec-17 14-Dec-17 14-Dec-17 14-Dec-17	06-Dec-17 06-Dec-17 13-Dec-17 18-Dec-17 18-Dec-17	14 14 14 14 14 14 14	CDOT Review: - Draft; Stage 2;QMP Comment Resolution Meeting (Optional) - Draft Stage 2;QMP I Incorporate Comments: / Revise Draft Final Stage 2;QMP I Incorporate Comments: / Revise Draft Final Stage 2;QMP I QC:Review - Draft Final Stage 2;QMP I Interdisciplinary Review - Draft Final Stage 2;QMP I CJV Review: Draft Final Stage 2;QMP Draft Final Stage 2;QMP Draft Final Stage 2;QMP Draft Final Stage 2;QMP Draft Final Stage 2;QMP Draft Final Stage 2;QMP Draft Final
QMPS2-1080 QMPS2-1090 QMPS2-1100 QMPS2-1110 QMPS2-1120 QMPS2-1130 Remaining Level of Effort	Submit Draft Stage 2 Quality Management Plan to CDOT CDOT Review - Draft Stage 2 QMP Comment Resolution Meeting (Optional) - Draft Stage 2 QMP Incorporate Comments / Revise Draft Final Stage 2 QMP QC Review - Draft Final Stage 2 QMP Interdisciplinary Review - Draft Final Stage 2 QMP CJV Review - Draft Final Stage 2 QMP Remaining Work	10 1 5 3 3 3	10 1 5 3 3 3	06-Dec-17 07-Dec-17 14-Dec-17 14-Dec-17 14-Dec-17	06-Dec-17 06-Dec-17 13-Dec-17 18-Dec-17 18-Dec-17	14 14 14 14 14 14 14	I CDOT Review: - Draft Stage 2:QMP I : Comment Resolution Meeting (Optional) - Draft Stage 2:QMP II : Incorporate Comments: / Revise : Draft Final Stage 2:QMP II : QC:Review - Draft Final Stage 2:QMP II : Interdisciplinary Review - Draft Final Stage 2:QMP II : CJV Review: Draft:Final Stage 2:QMP

Activity ID		Activity Name	Orgl Dur	Rem Dur	Start	Finish	Total	
,			3				Float 2017	7 2018 2019 2020 2021 2022 2023 2024
	QMPS2-1140	Finalize - Draft Final Stage 2 QMP	2	2	19-Dec-17	20-Dec-17	14	1: Finalize - Draft Final Stage 2 QMP
	■ QMPS2-1150	Draft Final Stage 2 Quality Management Plan Submittal	0	0		20-Dec-17	14	♦ Draft:Final:Stage 2 Quality:Management:Plan Submittal
	QMPS2-1160	CJV Document Processing - Final Stage 2 QMP	1	1	21-Dec-17	21-Dec-17	14	CUV Document Processing - Final Stage 2 QMP
	QMPS2-1170	Submit Final Quality Management Plan to CDOT	0	0		21-Dec-17	14	◆ Submit Final Quality Management Plan to CDOT
	■ QMPS2-1180	CDOT Review - Final Stage 2 QMP	10	10	22-Dec-17	08-Jan-18	14	□ ; CDOT Review;-Final Stage 2 OMP
	QMPS2-1190	Comment Resolution Meeting (Optional) - Final Stage 2 QMP	1	1	08-Jan-18	08-Jan-18	14	I Comment Resolution Meeting (Optional) - Final Stage 2 QMP
	QMPS2-1200	Incorporate Comments / Revise Final Stage 2 QMP	3	3	09-Jan-18	11-Jan-18	14	II Incorporate Comments:/ Revise Final Stage 2 QMP
	QMPS2-1220	CJV Document Processing - Final Stage 2 QMP	1	1	12-Jan-18	12-Jan-18	14	CJV Document Processing - Final Stage 2 QMP
	■ QMPS2-1210 ■ QMPS2-1250	Final Stage 2 Quality Management Plan Submittal	0	0		12-Jan-18 12-Jan-18	14	♦ Final Stage 2 Quality Management Plan Submittal
	Environmental Management	Stage 2 Quality Management Plan Approval	816	816	03-Nov-17	22-Jan-16	14	♦ Stage:2 Quality Management Plan Approval
	Environmental Permits (for overall p	project)	816	816	03-Nov-17	22-Jan-21	3	
	PMT.2080	Endangered Species Act - Perform survey, prep report for USFWS	40	40	03-Nov-17	03-Jan-18	21	Endangered Species Act - Perform survey, prep report for USFWS
	PMT.2090	Construction Air Quality Plan & APEN - Prep report for CO Dept Health &	40	40	03-Nov-17	03-Jan-18	21	Construction Air Quality Plan & APEN + Prep report for CO Dept Health & EAPCD
	<u> </u>	EAPCD						
	PMT.2095	Fugitive Dust Control Plan & Permit - Prep report for CDOT	40	40	03-Nov-17	03-Jan-18	21	Fugitive Dust Control Plan & Permit - Prep report for CDOT
4	PMT.2100	Noise Control Plan & Permit - Prep report for CO Dept of Health EAPCD	40	40	03-Nov-17	03-Jan-18	21	Noise Control Plan & Permit - Prep report for QO Dept of Health EAPCD
	DNAT 0405	Cail Drawatica Control 9 Countary 2000 Plan Draw 2000 to 1	40	40	00 Nav. 17	00 lan 10	0.1	
•	PMT.2105	Spill Prevention Control & Countermeasures (SPCC) Plan - Prep report for CDOT	40	40	03-Nov-17	03-Jan-18	21	Spill Prevention Control & Countermeasures (SPCC) Plan - Prep report for CDOT
	■ PMT.2110	Materials Mgmt Plan - Prep report for CO Dept of Health + EHM&WM	40	40	03-Nov-17	03-Jan-18	21	Materials Mgmt Plan:-Prep:report for CO:Dept of Health + EHM&WM
	PMT.2115	Health & Safety Mgmnt Plan - Prep report for CO Dept of Health + EHM&WM	40	40	03-Nov-17	03-Jan-18	21	Health & Safety Mgmnt Plan : Prep report for CO Dept of Health + EHM&WM
	_							
	PMT.2120	Sampling & Analysis Plan - Prep report for CO Dept of Health + EHM&WM	40	40	03-Nov-17	03-Jan-18	21	Sampling & Analysis Plan + Prep report for, CO Dept of, Health, + EHM&WM
	■ PMT.2125	CDPHE Discharge/Storm Water Permit - Prep report for CO Dept of Health + EWQCD	40	40	03-Nov-17	03-Jan-18	21	CDPHE:Discharge/Storm/Water Permit - Prep:report for CO:Dept:of Health + EWQCD
	PMT.2130	Clean Water Act Sect 402 Permit - Prep report for CO Dept of Health + EWQCD	40	40	03-Nov-17	03-Jan-18	21	Clean Water Act Sect 402 Permit - Prep report for CO Dept of Health :+:EWQCD
	FM1.2130	Clean water Act Sect 402 Permit - Prep report for CO Dept of Health + EWQCD	40	40	03-1100-17	03-3811-16	21	Clean water Act Sect 492 Remint - Frephreportion CO, Dept of Realth 4: Edvice CD
	PMT.2135	Construction Phase - Manage Environmental Permit & Regulations Compliance	755	755	02-Feb-18	22-Jan-21	3	Construction Phase - Manage Environmental Permit & Regulations Complianc
		у по по по по по по по по по по по по по						
P D	Drainage		746	746	20-Aug-18	05-Apr-22	1	
	_Area 1 - Brighton Blvd to Dahlia St	Sta 2000+00 to 2085+00 (1.61 miles)	746	746	20-Aug-18	05-Apr-22	1	
	Phase 1		475	475	20-Aug-18	03-Dec-20	133	
	Stage 1		50	50	20-Aug-18	07-Nov-18	255	
	. = -	Dahlia St (Sta 2042+00 to Sta 2085+00)	50	50	20-Aug-18	07-Nov-18	255	
	46th North - Jackson St. t	46th Ave N. Jackson St: to Colorado Blvd.: Drainage	20	20		20-Sep-18 20-Sep-18	56 56	□: 46th Ave: N. Jackson St: to:Colorado Blvd.: Drainage
	46th North - Steele/ Vasqu		30	30		07-Nov-18		□, #0(I) #ve.N. JackS0(I St. to Colorado Bivd Drainage
	RDW.10370	46th Ave N. Steele St. to Jackson St: Drainage	30	30		07-Nov-18	255	46th Ave N. Steele St. to Jackson St. Drainage
	Stage 2	Total No. 11. Closic Ct. to Sacricol I Ct. Diamage	93	93	12-Oct-18	18-Apr-19	262	
		to York St (Sta 2000+00 to Sta 2025+50)	20	20	12-Oct-18	15-Nov-18	335	
	NB Brighton Blvd. Recon		20	20	12-Oct-18			
	RDW.9390	E/L/B Storm Drainage	20	20	12-Oct-18	15-Nov-18	335	
	Segment 3 - Fillmore St. to D	Dahlia St (Sta 2042+00 to Sta 2085+00)	35	35	14-Feb-19	18-Apr-19	162	
	Steele/Vasquez St. (Roadv		35	35		18-Apr-19	162	
	■ RDW.10930	Steele St. / Vasquez Blvd.: E/L/B Storm Drainage	35	35	14-Feb-19	18-Apr-19	162	Steele St. // Vasquez Blvd: : E/L/B Storm Drainage;
	Stage 3		86	86	07-Jun-19	23-Oct-19	236	
		to York St (Sta 2000+00 to Sta 2025+50)	20	20	07-Jun-19	09-Jul-19	292	
	SB Brighton Blvd. Recons		20	20	07-Jun-19		292	III II
	RDW.9670	E/L/B Storm Drainage	20	20	07-Jun-19 26-Jun-19	09-Jul-19 01-Jul-19	306	□ E/L/B Storm Drainage
	Station 2026+00 to Station	Fillmore St - (Sta 2025+50 to Sta 2042+00)	4	4	26-Jun-19 26-Jun-19		306	
	Station 2026+00 to Station NSPN.4800	Install Tunnel/Trench Drainage Line & Inlets WB Lanes WB Lanes - York St.to	4	4	26-Jun-19 26-Jun-19		306	Il :Install Tunnel/Trench Dráinage Line & Inlets WB Lanes WB Lanes - York St. tó Joséhpine St Sta 2026+00/tó 2
	140114.4000	Josehpine St Sta 2026+00 to 2029+00	T	7	Lo duit-19	57 Jul-19		2 - Indica Tanasa - Color Districted Carlo at Indica Ta Edito 7 TUTA UILU UOSEI NIITO UL 7 SIA ZUZUTUULU Z
		Dahlia St (Sta 2042+00 to Sta 2085+00)	74	74	26-Jun-19	23-Oct-19	236	
	Station 2042+00 to Station		4	4	26-Jun-19	01-Jul-19	306	
	■ NSPN.4980	Install Tunnel/Trench Drainage Line & Inlets WB Lanes WB Lanes - Clayton St to Fillmore St Sta 2042+00 to 2044+00	4	4	26-Jun-19	01-Jul-19	306	Il Install Tunnel/Trench Drainage Line & Inlets WB Lanes - Clayton St to Fillmore St Sta 2042+00 to
		to 1 minoro ot. Ota Lotz-too to Lottitoo						
	Station 2045+00 to Station	n 2051+50	13	13	02-Oct-19	23-Oct-19	208	
							ı	
Re	emaining Level of Effort Re	emaining Work	CEN	ITP 4	AL 70		1	© Central 70
Act	tual Level of Effort Cı	ritical Remaining Work					1	
Act	tual Work ♦ M	lilestone		age 268 o			1	Front Range
	• • •		TASK	filter: All	Activities		1	Mobility Group
		L						

	Activity Name	Orgi Dui	Rem Dui	r Start	Finish	Total _ Float 20	17 2018 2019 2020 2021 2022 2023
■ NSPN.5150	Install Trench Drainage Line & Inlets WB Lanes WB Lanes - Sta 2045+00 to	13	13	02-Oct-19	23-Oct-19		
1.0	2051+50	-					
Stage 4	Dahlia St (Sta 2042+00 to Sta 2085+00)	265 265	265 265	29-Mar-19 29-Mar-19	29-Jun-20 29-Jun-20	66	
	nstruction - Monroe St. to Colorado Blvd.	203	203		01-May-19	240	
RDW.16310	46th Ave N Monroe St to Colorado Blvd.: Drainage	20	20	29-Mar-19	01-May-19	240	☐ 46th Ave N.:- Monroe St to Colorado Blvd: Drainage
Monroe Street		30	30		29-Jun-20	1	
RDW.12820 Garfield St. / Cul-de-sac	Monroe St.: Drainage	30 10	30 10		29-Jun-20 26-May-20	31	
RDW.14470	Garfield St./Culdesac: E/L/B Storm Drainage	10	10		26-May-20	31	□ Garfield St./Culdesac: E/L/B Storm Drainage
Colorado Blvd (West Ha	lf) - Station 2077+50 to Station 2078+50	30	30	17-Apr-19	06-Jun-19	211	
RDW.10770	W. Half of Colorado Blvd: Drainage	30	30	17-Apr-19		211	. □ W.;Hajf of Colorado Blvd: Drainage
Station 2080+00 to Station NSPN.8480	Install Drainage Line & Inlets WB Lanes - Sta 2080+00 to 2085+00	10	10	25-Sep-19 25-Sep-19	08-Oct-19 08-Oct-19	212	☐ : Install Drainage Line & Inlets WB Lanes: - Sta 2080+00 to 2085+00
140114.0400	mistali Brainage Line & mists WB Lanes Ola 2000+00 to 2000+00	10	10	25 OCP 15	00 001 10	212	install of all age units at the second of th
	North Exit Ramp to Colorado Blvd.	20	20	10-Jun-19	11-Jul-19	198	
RDW.16770	WB I-70/Stapleton Drive N. Exit Ramp to Colorado Blvd.: Drainage	20	20	10-Jun-19	11-Jul-19	198	□ WB1-70/Stapléton Drivé N. Exit Ramp to Colorado Blvd.∷Dráihage
Stage 5		407	407	14-Dec-18	03-Dec-20	133	
	to York St (Sta 2000+00 to Sta 2025+50)	332	332	16-May-19	03-Dec-20	9	
46th Avenue North - High		30	30	16-May-19		307	
■ RDW.1 4620 Station 2006+00 to Station	46th Ave N. High St. to Gaylord St.: Drainage	30	30 20	16-May-19 10-Dec-19		307 103	. □ 46th Ave N.:High;St.:to Gaylord St.: Drainage
Station 2006+00 to Statio	Install Tunnel/Trench Drainage Line & Inlets WB Lanes WB Lanes - Brighton	20	20	10-Dec-19		103	Install Tuh hel/Trench Drainage Line & Inlets WB Lanes WB Lanes - Brighton Blvd. to
_	Blvd. to UPRR - Sta 2006+00 to 2016+00						7
Station 2018+00 to Station		4	4	14-Sep-20		46	
NSPN.6180	Install Tunnel/Trench Drainage Line & Inlets WB Lanes WB Lanes - UPRR to York St Sta 2018+00 to 2020+00	4	4	14-Sep-20	18-Sep-20	46	I Install Tunnel/Trench Drainage Line & Inlets WB Lanes WB Lanes ∹U
Station 2016+00 to Station	on 2018+00	4	4	20-Jun-19	25-Jun-19	310	
■ NSPN.8830	Install Tunnel/Trench Drainage Line & Inlets WB Lanes WB Lanes - Brighton	4	4	20-Jun-19	25-Jun-19	310	🖟 Install Tunnel/Trench Drainage Line & Inlets WB Lanes WB Lanes - Brighton Blvd. to UPRR - St
Station 2020+00 to Station	Blvd. to UPRR - Sta 2016+00 to 2018+00	5	5	23-Nov-20	03-Dec-20	Q	
NSPN.3920	Install Tunnel/Trench Drainage Line & Inlets WB Lanes WB Lanes - UPRR to	5	5	23-Nov-20	03-Dec-20	9	🗓 Install Tunnel/Trench Drainage Line & Inlets WB Lanes WB Lanes
	York St Sta 2020+00 to 2022+50						
Station 2022+50 to Station		6	6	20-Jun-19	27-Jun-19	299	
NSPN.9360	Install Tunnel/Trench Drainage Line & Inlets WB Lanes WB Lanes - UPRR to York St Sta 2022+50 to 2025+50	6	6	20-Jun-19	27-Jun-19	299	. Install Tunnel/Trench Drainage Line & Inlets:WB Lanes WB Lanes + UPRR to:York:St Sta:202
Segment 2 - E. of York St. to	Fillmore St - (Sta 2025+50 to Sta 2042+00)	390	390	14-Dec-18	02-Nov-20	150	
46th Avenue North - York		30	30	15-Sep-20		15	
RDW.1 5940 Station 2030+00 to Station	46th Ave N. York St. to Gaylord St.: Drainage	30 82	30		02-Nov-20 28-Feb-20	15 303	- 46th Ave N.: York St.: to Gaylord St:: Drainage
North Span	2032+00	4	4	24-Feb-20	28-Feb-20 28-Feb-20	172	
NSPN.5320	Install Tunnel/Trench Drainage Line & Inlets WB Lanes - Josephine St. to	4	4	24-Feb-20	28-Feb-20	172	I Install Tunnel/Trench: Drainage Line & Inlets:WB Lanes - Josephine: St. to Columbi
	Columbine St - Sta 2030+00 to 2032+00			AT 0 10		201	
South Span NSPN.5480	Install Tunnel/Trench Drainage Line & Inlets EB Lanes - Josephine St. to	4	4	25-Sep-19 25-Sep-19	30-Sep-19	381	Il Install Tun'nél/Třench Dráinage Liné & Inlets EB Lanes - Josephine St∴tó Cólumbine St - Sí
140114.0400	Columbine St - Sta 2030+00 to 2032+00	7	,	20 OCP 10	00 OCP 13	001	a magan tampan tampan shanaga Empa tinacia Estada 1003 pinne 0,2 ta Osiambilio O.
Station 2036+26 to Station	on 2040+66 (Cover Section) - 11 b	105	105	14-Dec-18		413	
North Span	Install Tunnel/Typech Dysiness Line 9 Inlate WD Lenge Ctc 2020, 20 to	10	10	20-Jun-19	03-Jul-19	283	☐ Install Tunnel/Trench Drainage Line & Inlets WB Lanes - Sta 2036+26 to 2040+66
■ A2840	Install Tunnel/Trench Drainage Line & Inlets WB Lanes - Sta 2036+26 to 2040+66	10	10	20-Jun-19	03-Jul-19	283	in inizida i dini ieki Leticu hi sinidide Filie α nijets, M p Fallez - Σ(g', ζΛλο+ζα (δ ξΛλην+ρρ)
South Span		10	10	14-Dec-18	08-Jan-19	508	
■ A3290	Install Tunnel/Trench Drainage Line & Inlets South Span - Sta 2036+26 to 2040+66	10	10	14-Dec-18	08-Jan-19	508	. Install;Tunnel/Trench Drainage;Line &Inlets South;Span - Sta 2036+26;td 2040+66
Station 2033+00 to Statio	on 2036+26 (Cover Section) - 11 a	11	11	27-Nov-19	18-Dec-19	328	
North Span		6	6	27-Nov-19	10-Dec-19	203	
■ A8570	Install Tunnel/Trench Drainage Line & Inlets WB Lanes - Sta 2033+00 to	6	6	27-Nov-19	10-Dec-19	203	D Install Turi nel/Trench Drainage Line & Inlets WB Lanes - Sta 2033+00 to 2036+26
Coulb Cour	2036+26			10 Dec 10	10 Dec 10	- 200	
South Span A8980	Install Tunnel/Trench Drainage Line & Inlets South Span - Sta 2033+00 to	6	6	10-Dec-19	18-Dec-19 18-Dec-19	328	II. Install Tunnel/Trench Drainage Line & Inlets South Span - Sta 2033+00 to 2036+26
_	2036+26						- markin ramas 1.31121 51 and 27 and 27 and 400 11 and 11
	- Station 2033+00 to Station 2040+50	15	15		30-Sep-19	248	
RDW.14250	46th Avenue North Over Cover: Drainage	15	15	05-Sep-19	30-Sep-19	248	日 :46th Ayenue North:Over Cover: Drainage
ining Level of Effort F	Remaining Work	0 E1	ITC	A 1 70			(501)
	Critical Remaining Work	CEN	NIK	AL 70			Central 70
	Milestone		age 269 (Front Range
¥ 1*		TASK	filter: All	l Activities			Mobility Group

Activity ID		Activity Name	Orgl Dur	Rem Dur	Start	Finish	Total Float 20	17 2018	2019 2020	2021 2022 2023 2024
	Olation 0044 50 to Olation		1	1	00 141 10	00 14 10		J S J J J J J J A		
	Station 2041+50 to Station	n 2042+00	1	1	23-Jul-19 23-Jul-19	23-Jul-19 23-Jul-19	312 312			
	NSPN.5830	Install Tunnel/Trench Drainage Line & Inlets WB Lanes WB Lanes - Clayton St to Fillmore St Sta 2041+500 to 2042+00	1	1	23-Jul-19	23-Jul-19	312		li Install Tuhnel/Trench∶D	rainage Line & Inlets.WB Lanes WB Lanes - Clayton St to Fillmore St Sta 2041+500
	Segment 3 - Fillmore St. to D	Oahlia St (Sta 2042+00 to Sta 2085+00)	244	244	26-Mar-19	22-May-20	203			
	WB I-70 On-Ramp from St	•	13	13	<u> </u>	29-Aug-19	243			
	NSPN.11455	Install Trench Drainage Line & Inlets WB Lanes - Sta 2045+00 to 2051+50	13	13	12-Aug-19	29-Aug-19	243		II Install Trench Draina	ge Line & Inlets WB Lanes - Sta 2045+00 to 2051+50
	Station 2045+00 to Station	n 2051+50	13	13	03-Mar-20	25-Mar-20	239			
	NSPN.9710	Install Tunnel/Trench Drainage Line & Inlets South Span (EB Lanes) - Sta	13	13	03-Mar-20		239		☐ Install Tu	nnel/Trench Drainage Line & Inlets South Span (EB Lanes) - Sta 2045+00 to 2051+50
	_	2045+00 to 2051+50								
	Station 2051+50 to Station		2	2	31-Jul-19	01-Aug-19	294			
	NSPN.6000	Install Tunnel/Trench Drainage Line & Inlets WB Lanes WB Lanes - Steele St Sta 2051+50 to 2054+00	2	2	31-Jul-19	01-Aug-19	294		i i i i i i i i i i i i i i i i i i i	rainage Line & Inlets WB Lanes WB Lanes - Steele St Sta 2051+50 to 2054+00
	Station 2054+00 to Station	n 2060+00	10	10	20-Jun-19	03-Jul-19	272	!- ! - !		
	NSPN.7040	Install Tunnel/Trench Drainage Line & Inlets WB Lanes WB Lanes - Cook St. to	10	10	20-Jun-19	03-Jul-19	272		🗓 Install Tunnel/Trench Dra	ainage Line & Inlets; WB Lanes WB; Lanes + Cook St; to BNSF + Sta 2054+00; to 2060+
	Station 2060+00 to Station	BNSF - Sta 2054+00 to 2060+00	9	0	27-Aug-19	09-Sep-19	236			
	Station 2060+00 to Station NSPN.7400	Install Tunnel/Trench Drainage Line & Inlets WB Lanes WB Lanes - Cook St. to	9	9		09-Sep-19	236		□ Install Tunnel/Trench	n Drainage: Line & Inlets WB Lanes WB Lanes - Cook St. to BNSF - Sta 2060+00 to 20
	1101111.7100	BNSF - Sta 2060+00 to 2064+50		· ·	27 7 tag 10	00 000 10	200			- Pilota taggi Laino ta in the carrier to the carri
	Station 2064+50 to Station		2	2	21-May-20	22-May-20	141			
	■ NSPN.10050	Install Tunnel/Trench Drainage Line & Inlets WB Lanes WB Lanes - BNSF to Monroe St Sta 2064+50 to 2066+00	2	2	21-May-20	22-May-20	141		Install	Tuhnel/Trench Drainage Line & Inlets WB Lanes WB Lanes - BNSF to Monroe StS
	Station 2066+00 to Station		9	g	20-Jun-19	02-Jul-19	279			
	NSPN.7940	Install Tunnel/Trench Drainage Line & Inlets WB Lanes WB Lanes - Sta 2066+00		9	20-Jun-19	02-Jul-19	279		☐ Install Tunnel/Trench Dra	ainage Line & Inlets WB Lanes WB Lanes - Sta 2066+00 to 2072+00
	_	to 2072+00								
	Station 2072+00 to Station		10	10	05-Mar-20		128			
	NSPN.8120	Install Drainage Line & Inlets WB Lanes - Sta 2072+00 to 2077+50	10	10	05-Mar-20	20-Mar-20	128			ainage Line & Inlets WB Lanes - Sta 2072+00 to 2077+50
	Complete WB I-70 On-ram	np From Colorado Blvd.	20	20	26-Mar-19	26-Apr-19	341			
	RDW.19290	WB I-70 On-Ramp from Colorado Blvd.: Drainage	20	20		26-Apr-19	341		WB I+70 On-Ramp from Col	orado Blvd.: Drainage
	Colorado Blvd (East Half)) - Station 2078+50 to Station 2080+00	35	35	31-Jul-19	23-Sep-19	249			
	RDW.10690	E. Half of Colorado Blvd: Drainage	35	35	31-Jul-19	23-Sep-19	249		E. Half of Colorado	Blvd: Drainage
	hase 2		234	234	24-Feb-21	05-Apr-22	1			
	Stage 1	o York St (Sta 2000+00 to Sta 2025+50)	70 41	70 41	24-Feb-21 22-Mar-21	17-Jun-21 26-May-21	44			
	Station 2006+00 to Station	,	20	20	02-Apr-21		9			
	NSPN.6350	Install Drainage Line & Inlets EB Lanes - Brighton Blvd. to UPRR - Sta 2006+00 to 2016+00	20	20	02-Apr-21	04-May-21	9			☐ Thistall Drainage Line & Thlets EB Lanes - Brighton Blvd. to UPRR - Sta 2
	Station 2016+00 to Station		4	4		26-May-21				
	NSPN.9000	Install Tunnel/Trench Drainage Line & Inlets EB Lanes - Brighton Blvd. to UPRR - Sta 2016+00 to 2018+00	4	4	21-May-21	26-May-21	40			I install Tunnel/Trench Drainage Line & Inlets EB Lanes - Brighton Blvd.
	Station 2018+00 to Station	n 2020+00	5	5	22-Mar-21	30-Mar-21	76			
	NSPN.9180	Install Tunnel/Trench Drainage Line & Inlets WB Lanes WB Lanes - UPRR to	5	5	22-Mar-21	30-Mar-21	76			I Install Tunnel/Trench Drainage Line & Inlets WB Lanes WB Lanes - UPRF
		York St Sta 2018+00 to 2020+00	-		40.1404	00 May 04	40			
	Station 2020+00 to Station NSPN.4620	n 2022+50 Install Tunnel/Trench Drainage Line & Inlets EB Lanes - UPRR to York St Sta	5 5	5	13-May-21	20-May-21 20-May-21	40			. II. Install Tunnel/Trench Drainage Line & Inlets EB Lanes - UPRR≀to York
	1401 IV. 1 020	2020+00 to 2022+50		3	13-May-21	20-Way-21	40			ii, tistai tiitiia) tietoti olailaga tiile a tiilets to tailes - ai iii to tai
	Station 2022+50 to Station	n 2025+50	6	6	14-May-21	24-May-21	33			
	■ NSPN.9540	Install Tunnel/Trench Drainage Line & Inlets EB Lanes - UPRR to York St Sta 2022+50 to 2025+50	6	6	14-May-21	24-May-21	33			::::::::::::::::::::::::::::::::::::::
	Cogmont 2 E of Vork St. to	Fillmore St - (Sta 2025+50 to Sta 2042+00)	24	24	13-May-21	17-Jun-21	11			
	Station 2026+00 to Station		4	4		18-May-21	45			
	NSPN.6520	Install Tunnel/Trench Drainage Line & Inlets EB Lanes - York St.to Josehpine St.	4	4		18-May-21	45			Install Tunnel/Trench Drainage Line & Inlets EB Lanes - York St.to Jose
	_	- Sta 2027+00 to 2029+00								
	Station 2041+50 to Station	n 2042+00	1	1		17-Jun-21	44			
	South Span NSPN.6690	Install Tunnel/Trench Drainage Line & Inlets EB Lanes WB Lanes - Clayton St to	1	1	17-Jun-21 17-Jun-21	17-Jun-21 17-Jun-21	44			Install:Tunnel/Trench Drainage Line:& Inlets EB Lanes WB:Lanes :-:C
	NOFN.0090	Fillmore St Sta 2041+500 to 2042+00	'	'	17-0011-21	17-0011-21	44			T, Install, Idither (1910) Prantage Line, a triets ED Earles WD, Earles - O
		Oahlia St (Sta 2042+00 to Sta 2085+00)	65	65	24-Feb-21	10-Jun-21	49			
	Station 2042+00 to Station	T ZU44+0U	4	4	07-Jun-21	10-Jun-21	30			
Remainir	ng Level of Effort Re	emaining Work	CFN	ITR	AL 70					Central 70
		ritical Remaining Work		age 270 d				Front	Range	·
Actual W	'ork ♦ Mi	ilestone			Activities			Mobili	ty Group	
								IVIODIII	ty aroup	-

ivity ID		Activity Name	Orgi Dur	Rem Dur	Start	Finish	Float 2017	•	2018 2019	2020 2021 2022 2023 2024
	■ NSPN.6860	Install Tunnel/Trench Drainage Line & Inlets EB Lanes EB Lanes - Clayton St to	4	4	07-Jun-21	10-Jun-21	30	13 1 1		JJ S J J J J J J J J J J J J J J J J J
	_	Fillmore St Sta 2042+00 to 2044+00								
	Station 2051+50 to Stati	on 2052+50	2	2	24-May-21		48			
	■ NSPN.9880	Install Tunnel/Trench Drainage Line & Inlets EB Lanes - Steele St Sta 2051+50 to 2052+50	2	2	24-May-21	25-May-21	48			l Install Tunnel/Trench Drainage Line & Inlets EB Lanes - Steele St
	Station 2054+00 to Station		10	10	04-May-21	18-May-21	28			
	NSPN.7220	Install Tunnel/Trench Drainage Line & Inlets EB Lanes - Cook St. to BNSF - Sta	10	10	04-May-21		28			🗓 Install Tunnel/Trench Drainage Line; & Inlets EB Lanes - Cook St.
	Station 2060+00 to Station	2054+00 to 2059+00 on 2064+50	9	9	12-May-21	25-May-21	23			
	■ NSPN.7580	Install Tunnel/Trench Drainage Line & Inlets EB Lanes - Cook St. to BNSF - Sta	9	9	12-May-21		23			☐: Install Tunnel/Trench: Drainage Line & Inlets EB:Lanes - Cook St.
	Charles 0004 F0 to Charl	2060+00 to 2064+50			05 May 01	OF May 01	0.7			
	Station 2064+50 to Station NSPN.10220	Install Tunnel/Trench Drainage Line & Inlets EB Lanes WB Lanes - BNSF to	1	1	25-Mar-21 25-Mar-21	25-Mar-21 25-Mar-21	97			l Install Tunnel/Trench Drainage Line & Inlets EB Lanes WB Lanes - E
		Monroe St Sta 2064+500 to 2066+00								
	Station 2066+00 to Station NSPN.7760	on 2072+00 Install Tunnel/Trench Drainage Line & Inlets EB Lanes - Sta 2065+00 to 2072+00	9	9	16-Apr-21 16-Apr-21	30-Apr-21 30-Apr-21	30			☐ ˈInstall Tunnel/Trench Drainage Line & Inlets EB Lanes - Sta 2065+
		, and the second			·	· ·				
	Station 2072+00 to Station	on 2077+50 Install Drainage Line & Inlets EB Lanes - Sta 2072+00 to 2077+50	20	20	24-Feb-21 24-Feb-21		60			
	NSPN.10840	Install Drainage Line & Inlets EB Laries - Sta 20/2+00 to 20/7+50	20	20	24-F60-21	31-Mar-21	60			☐ Install Drainage Line & Inlets EB Lanes - Sta 2072+00 to 2077+50
	Station 2080+00 to Stati		15	15	03-Mar-21		70			
	NSPN.8660	Install Drainage Line & Inlets EB Lanes - Sta 2080+00 to 2088+00	15	15	03-Mar-21	29-Mar-21	70			☐ Install Drainage; Line & Inlets EB Lanes - Sta 2080+00 to 2088+00
Stag	age 2		10	10	16-Sep-21	01-Oct-21	0	++++		
		Dahlia St (Sta 2042+00 to Sta 2085+00)	10	10	16-Sep-21	01-Oct-21	0			
	Begin EB I-70 Off-ramp	EB I-70 Off-Ramp to Colorado Blvd.: Drainage	10	10	16-Sep-21	01-Oct-21	0			■ EBI-70 Off-Hamp to Golorado Blvd.: Drainage
Stag		EBT 70 On Hamp to Colorado Brat. Brainago	174	174	04-Jun-21	05-Apr-22	1			
		to York St (Sta 2000+00 to Sta 2025+50)	72	72	12-Nov-21		1			
	Station 2006+00 to Station NSPN.10530	on 2016+00 Install Drainage Line & Inlets EB Lanes - Brighton Blvd. to UPRR - Sta 2006+00	15 15	15 15	27-Dec-21 27-Dec-21	26-Jan-22 26-Jan-22	18			□ Install Drainage Line & Inlets EB Lanes - Brighton B
	WOI W.10000	to 2016+00	15	13	27-060-21	20-0an-22	10			install Dialitage Life Willies LD Lares - Digitori
		ramp from Brighton Blvd.	72	72	12-Nov-21	· ·	1			
	NSPN.10640	Install Drainage Line & Inlets - I-70 EB On-ramp from Brighton Blvd.	10	10	12-Nov-21	02-Dec-21	1			🔲 Ihstall Drainage Lirle & Ihlets - 1-70 EB Oh-ramp from
	Drainage Ponds-1		42	42	17-Jan-22		1			
	CRW108a1000 CRW108a1010	Wall RW1.08 Brighton SE Drainage Pond - Soil Nail Wall RW1.08a Brighton SW Drainage Pond - Soil Nail (Brighton West Pond)	27 30	27 30	17-Jan-22 17-Jan-22	09-Mar-22 15-Mar-22	13			Wall RW1.08 Brighton SE Drainage Pond - Soil Wall RW1.08a: Brighton SW:Drainage Pond - S
	GRW 100a 1010	Wall NW1.00a blighloff SW Dialitage Folid - Soli Nali (blighloff West Folid)	30	30	17-Jan-22	13-IVId1-22	13			Wati hw 1.00d, phyllioti Sw Diattage Polici-S
	CRW108b1000	Wall RW1.08b: Brighton SE Drainage Pond Access - Soil Nail	10	10	11-Mar-22	29-Mar-22	1			. □ (Wall RW1:08b: Brighton SEDrainage Pond Ac
	CRW108c1000	Wall RW1.08c: Brighton SE Drainage Pond Access - Soil Nail	5	5	30-Mar-22	05-Apr-22	1			II Wall RW1.48c: Brighton SE Drainage Pond Ad
						·				
	46th Avenue South Reco	onstruction - Brighton St. to York St. Brighton St to York St.: E/L/B Storm Drainage	10	10	05-Jan-22 05-Jan-22	26-Jan-22 26-Jan-22	0			■ Brighton St to York St.: E/L/B Storm Drainage
		to Fillmore St - (Sta 2025+50 to Sta 2042+00)	30	30	10-Nov-21		27			a ingritori a to infinitation and a second
	York St 46th Avenue S	outh to 45th	20	20	02-Dec-21	11-Jan-22	1			
	RDW.15730	York St 46th Ave. S. to 45th: UPRR to York Drainage onstruction - York St. to Fillmore St.	20	20		11-Jan-22 22-Dec-21	1			☐ York St 46th Ave. S. to 45th: UPRR to York Drain
	RDW.14820	York St. to Fillmore St.: E/L/B Storm Drainage	20	20	10-Nov-21		22			: York St. to Fillmole:St.: E/L/B Storm Drainage:
	Columbine St.		10	10		14-Dec-21	40			
	■ RDW.14950	Columbine St.: E/L/B Storm Drainage	10	10	24-Nov-21		40			□ Columbine St.: E/IL/B Storm Drainage
	Clayton St. RDW.15090	Clayton St.: E/L/B Storm Drainage	10	10	24-Nov-21	14-Dec-21	40	++++		🗖 Clayton St.: E/L/B Storm Drainage
- 9	Segment 3 - Fillmore St. to	Dahlia St (Sta 2042+00 to Sta 2085+00)	140	140	04-Jun-21	01-Feb-22	18			——————————————————————————————————————
	Station 2072+00 to Station		20	20	28-Jun-21		95			
	NSPN.10740	Install Drainage Line & Inlets EB Lanes - Sta 2072+00 to 2077+50	20	20	28-Jun-21	27-Jul-21	95			🔲 Install Drainage Line & Inlets EB Lanes - Sta 2072+00 to 2077
	46th Avenue South Reco	onstruction - Fillmore St. to Steele St.	29	29		01-Feb-22	18			
	RDW.15580	46th Ave. South - Fillmore St. to Steele St.: Drainage	20	10	22-Dec-21	01-Feb-22 04-Jan-22	5			46th Ave. South - Fillmore St. to Steele St;: Draina
	Fillmore St. RDW.15220	Fillmore St.: E/L/B Storm Drainage	10	10	14-Dec-21		31			□ Fillmore St.: E/L/β Storm Drainage
							<u> </u>			
Remaining Le	evel of Effort F	Remaining Work	CEN	JTP /	AL 70					Ĉ ♥ Central 70
Actual Level of		Critical Remaining Work							Front Range	•
Actual Work	* * 1	Milestone		age 271 o (filter: All .					Mobility Group	

Activity ID Activity	Name	Orgl Dur F	Rem Dur	Start	Finish	Total			
						Float 201		201 	018 2019 2020 2021 2022 2023 2024
Cook St.		10	10	02-Dec-21	22-Dec-21	37	9 19 11 1	111111	
	St.: E/L/B Storm Drainage	10	10	02-Dec-21	22-Dec-21	37			☐: Cbok St.: E/L/B/Slorm Drainage
Milwaukee St. RDW.18980 Milwau	kee St.: E/L/B Storm Drainage	10	10	02-Dec-21 02-Dec-21	22-Dec-21 22-Dec-21	37			□ Milwaukėe St.: E/ _L /B Storm Drainagė
Jackson St.	Nee G LI LI B Glotti Brainage	10	10	14-Dec-21		31			
	n St.: E/L/B Storm Drainage	10	10	14-Dec-21	04-Jan-22	31			☐ : Jackson St.: E/L/B;Storm Drainage
Station 2077+50 to Station 2088+00	•	20		04-Jun-21		115	- + - -		
NSPN.10990 Install I	Drainage Line & Inlets EB Lanes - Sta 2079+00 to 2088+00	20	20	04-Jun-21	02-Jul-21	115			☐ Install Drainage Line:&Inlets EB Lanes - Sta 2079+00 to 2088+00
46th Avenue South Reconstruction		15	15	30-Dec-21		1			
	ve S Steele St. to Colorado Blvd.: Drainage	15	15	30-Dec-21		1			☐ 46th Ave \$ Seele St. to Golorado Blvd.: Drainage
Complete EB I-70 Off-ramp to Stee	O Off-Ramp to Steele St.: Drainage	20	20	07-Dec-21 07-Dec-21	17-Jan-22 17-Jan-22	7			☐ EB I-70 Off-Ramp to Steele St.: Drainage
Complete EB I-70 Off-ramp to Colo				24-Nov-21		27			
	Off-Ramp to Colorado Blvd.: Drainage	15	15	24-Nov-21		27			☐ EBil-70 Off-Ramp to Colorado Blvd.: Drainage
46th Avenue South Reconstruction	n - Monroe St. to Colorado Blvd. ve S Monroe St to Colorado Blvd.: Drainage	20	20	20-Dec-21 20-Dec-21		1			46th Ave \$ Monroe St to Colorado Blvd; Drainage
Area 2 - Dahlia St to Sand Creek Bridge - Sta		40	40	06-Aug-19		16			40th Ave 3 Worlder St to Colorado divu;. Di alliage
Phase 1		40	40	06-Aug-19	07-Oct-19	16		1-1-1-1-1-1	
Stage 3		40	40	06-Aug-19	07-Oct-19	16			
Spirit Royald Provided Widening (2	2105+00 to 2170+00) Storm Drainage	40	40 40	06-Aug-19 06-Aug-19	07-Oct-19 07-Oct-19	16			E/L/B Storm Drainage
Eastbound I-70 Outside Widening (20		40	40	06-Aug-19	07-Oct-19	16			
■ RDW.4060 E/L/B S	Storm Drainage	40	40	06-Aug-19	07-Oct-19	16			E/L/B Storm Drainage
WB I-70 Off-Ramp to Quebec St.	20 Off Prove to Ocales of the Project	20	20	13-Aug-19	11-Sep-19	30			
■ RDW.18530 WB I-7 Area 3 - Sand Creek Bridge to West of Havana	0 Off-Ramp to Quebec St.: Drainage	20	20 236	13-Aug-19 11-Feb-19	11-Sep-19 03-Apr-20	30			□ WB1-70 Off-Ramp to Quebec St.: Drainage
Phase 1	a of. (ofa 2130+00 to ofa 2210+03.00)	102	102	11-Feb-19	05-Aug-19	23			
Stage 2		31	31	11-Feb-19	08-Apr-19	5	- 1 - 1 - 1 - 1 - 1 - 1 - 1		
Westbound I-70 Outside ■ RDW.4610 E/L/B S	Storm Drainage	15	15	11-Feb-19	12-Mar-19	21			□ E/L/B Storm Drainage
Eastbound I-70 Outside	Storm Dramage	15 15	15 15	11-Feb-19 15-Mar-19	12-Mar-19 08-Apr-19	21			. □ · ₽/DB Stofff Dialitage
	Storm Drainage	15	15	15-Mar-19	08-Apr-19	5			□ E/L/B Storm Drainage:
Stage 3		20	20	03-Jul-19	05-Aug-19	23			
Westbound I-70 Outside □ RDW.11170 E/L/B S	Storm Drainage	20	20	03-Jul-19 03-Jul-19	05-Aug-19 05-Aug-19	23			□ E/L/B Storm Drainage
Eastbound I-70 Outside	Julia Branage	20	20	03-Jul-19	05-Aug-19	23			L LL Coom Stanego
■ RDW.5140 E/L/B S	Storm Drainage	20	20	03-Jul-19	05-Aug-19	23			☐ E/L/B Storm Drainage
Phase 2		38	38	28-Jan-20	03-Apr-20	13			
Stage 1 Westbound I-70 Inside		38 20	38 20	28-Jan-20 28-Jan-20	03-Apr-20 05-Mar-20	23			
	Storm Drainage	20	20	28-Jan-20	05-Mar-20	23			□ 長小り Storm Drainage:
Eastbound I-70 Inside		20	20	03-Mar-20	03-Apr-20	13			
RDW.5360 E/L/B S	Storm Drainage	20 112	20 112	03-Mar-20 01-Mar-19	03-Apr-20 03-Sep-19	13			☐ E/L/B Storm Drainage:
Phase 1	a St (Sta 22/2+00 to Sta 250/1+00)	50	50	01-Mar-19	28-May-19	139			
Stage 2		10	10	01-Mar-19	20-Mar-19	136			
Westbound I-70 Outside	New Delega	10	10	01-Mar-19	20-Mar-19	136			
RDW.11620 E/L/B S	Storm Drainage	10	10	01-Mar-19 01-Mar-19	20-Mar-19 20-Mar-19	136			□: E/L/B:Storm Drainage
	Storm Drainage	10	10	01-Mar-19	20-Mar-19	136			□ E/L/B Storm Drainage
Stage 3		12	12	07-May-19	28-May-19	139			
Westbound I-70 Outside ■ RDW.11870 E/L/B S	Storm Drainage	12 12	12 12	07-May-19 07-May-19	28-May-19 28-May-19	139 139			☐ :E/L/B \$tòrm:Dràinage
Eastbound I-70 Outside	Didinage	12	12	07-May-19	28-May-19	139			E LID Sillin aliage
	Storm Drainage	12	12	07-May-19	28-May-19	139			☐ E/L/B \$torm Dráinage
Phase 2		15	15	12-Aug-19	03-Sep-19	141			
Stage 1 Westbound I-70 Inside		15 15	15 15	12-Aug-19 12-Aug-19	03-Sep-19 03-Sep-19	141			
■ RDW.12160 E/L/B S	Storm Drainage	15	15	12-Aug-19	03-Sep-19	141			☐ :E/L/B Storm Drainage
Eastbound I-70 Inside		15	15		03-Sep-19	141			
						Т			
Remaining Level of Effort Remaining		CEN	TR/	AL 70					Central 70
	maining Work		ge 272 of					Fro	ont Range
Actual Work ◆ Milestone				Activities				Mo	obility Group

						Float	2017 2018 2019 2020 2021 2022 2023
■ RDW.12280	E/L/B Storm Drainage	15	15	12-Aug-19	03-Sep-19	141	
	pers Road - (Sta 2307+00 to Sta 2448+43.00)	204	204	14-Feb-19	10-Feb-20	78	
Phase 1		101	101	14-Feb-19	06-Aug-19	78	
Stage 2		15	15	14-Feb-19	15-Mar-19	30	
Westbound I-70 Outside		15	15	14-Feb-19	15-Mar-19	30	
RDW.12880	E/L/B Storm Drainage	15	15	14-Feb-19	15-Mar-19	30	. □ E/L/B:Storm Drainage
	L/L/D Storm Drainage	15	15	14-Feb-19	15-Mar-19	30	E DDS0011 Planage
Eastbound I-70 Outside	E/I /D Others During					30	
RDW.13010	E/L/B Storm Drainage	15	15	14-Feb-19	15-Mar-19	30	□ E/L/B/Storm Drainage
Stage 3		22	22	02-Jul-19	06-Aug-19	78	
Westbound I-70 Outside		20	20	08-Jul-19	06-Aug-19	35	
RDW.13130	E/L/B Storm Drainage	20	20	08-Jul-19	06-Aug-19	35	□ E/L/B Storm Drainage
Eastbound I-70 Outside		20	20	08-Jul-19	06-Aug-19	35	
RDW.13260	E/L/B Storm Drainage	20	20	08-Jul-19	06-Aug-19	35	□ E/L/B Storm Drainage
I-225 Southbound Widening		3	3	02-Jul-19	08-Jul-19	97	
		-		02-Jul-19	08-Jul-19	07	I E/L/B Storm Drainage
RDW.13650	E/L/B Storm Drainage	3	3			97	n C+0 D Stotti Ptaliege
Phase 2		21	21	31-Dec-19	10-Feb-20	78	
Stage 1		21	21	31-Dec-19	10-Feb-20	78	
Westbound I-70 Inside		20	20	02-Jan-20	10-Feb-20	35	. ; ; ; ; ; ; ; ; ; ; ; ; ; ; ; ; ; ; ;
RDW.13420	E/L/B Storm Drainage	20	20	02-Jan-20	10-Feb-20	35	□ Ę/L/B Storm Drainage
Eastbound I-70 Inside		20	20	02-Jan-20	10-Feb-20	35	
RDW.13540	E/L/B Storm Drainage	20	20	02-Jan-20	10-Feb-20	35	🔲 : É/L/B Storm Drainage
Peoria Street Widening		6	6	31-Dec-19	10-Jan-20	03	
RDW.13780	E/L/B Storm Drainage	6	6	31-Dec-19	10-Jan-20	93	□ E/L/B Storm Drainage
	E/L/B Storm Drainage	-					u ⊭//5 St0111 Drailage
ilities		877	877	03-Nov-17	28-Feb-22	23	
UTL.SUMMARY.0000	Third Party Utility Relocates	877	877		28-Feb-22	23	Third Party Ulility Relocates
Phase 1		387	387	06-Feb-18	26-Dec-19	229	
Stage 1		180	180	06-Feb-18	10-Dec-18	436	
Segment 2 - E. of York St. to F	illmore St - (Sta 2025+50 to Sta 2042+00)	180	180	06-Feb-18	10-Dec-18	436	
TRN.310	Temp 36" Waterline at Columbine	30	30	06-Feb-18	03-Apr-18	251	Temp 36" Waterline at Columbine
■ TRN.510	ATC 22 Sewer- Construct Sewer from Brighton to York	180	180	06-Feb-18	10-Dec-18	248	ATC 22: Sewer: Construct Sewer from Brighton to York
	•				-	71	Relocate OH Transmission Line in York
UTL.XCEL-ET-211.2000	Relocate OH Transmission Line in York	120	120	06-Feb-18	27-Aug-18		
☐ TRN.770	Temp 42" Water Line	20	20	23-Feb-18	30-Mar-18	485	☐ :Temp 42" Water Line
UTL.DWD-WC-206.2200	Relocate Water Line - DWD-WC-206 Relocate 46th St Water Line - York to Fillmore	50	50	23-Feb-18	21-May-18	558	Relocate: Water: Line - DWD-WC-206 Relocate 46th St Water: Line - York to Fillmore
46th Ave S. Utilities - York S	t. to Columbine St. Sanitary Sewer	45	45	09-Mar-18	25-May-18	289	
CBS1185615	York St to Columbine St.: Begin Storm Drain (SS-209)	0	0	09-Mar-18		289	♦ York St to Columbine St.: Begin Storm Drain (SS-209)
■ CBS1185695	York St to Columbine St.: Setup MOT & Push Traffic North	5	5	09-Mar-18	19-Mar-18	289	II. York St to Columbine St.; Setup MOT & Push Traffic North
■ CBS1185665	York St to Columbine St.: Demo & Removals (as needed)	5	5	21-Mar-18	27-Mar-18	289	Il York St to Columbine St.: Demp & Rempyals; (as needed)
CBS1185655	York St to Columbine St.: Drive Temp Shoring (if required)	5	5	26-Mar-18	02-Apr-18	289	I York St to:Columbine St:::Drive Temp Shoring (if required)
CBS1185625	York St to Columbine St.: Excavate Trench to Subgrade & Place Bedding	18	18		-	289	
		10		30-Mar-18	30-Apr-18		☐ York St to Columbine St.: Excavate Trench to Subgrade & Place Bedding:
☐ CBS1185635	York St to Columbine St.: Lay Pipe & Backfill with Granular Material to 1' above pipe	8	8	19-Apr-18	01-May-18	289	York St to Columbine St.: Lay Pipe & Backfill with Granular Material to 1* above pipe
CBS1185645	York St to Columbine St.: Place & Compact with Native Mateerial	15	15	02-May-18	25-May-18	289	☐ York St to Columbine St.: Place & Compact with Native Mateerial
■ CBS1185675	York St to Columbine St.: Sanitary Sewer Line Complete	0	0		25-May-18	289	◆ York St to Columbine St.: Sanitary Sewer Line Complete
	bine St. to Clayton St Sanitary Sewer	50	50	29-May-18	13-Aug-18	289	
CBS1185715	Columbine St. to Clayton St.: Begin Sanitary Sewer Line (SS-217)	0	0	29-May-18		289	♦ Qolumbine St; to Clayton St;: Begin Sanitary Sewer Line (SS-217)
GBS1185765	Columbine St. to Clayton St.: Setup MOT & Push Traffic North	5	5	29-May-18	04-Jun-18	289	I Çolumbine St. to Clayton St.: Setup MQT & Push Traffic North
		5					
■ CBS1185705	Columbine St. to Clayton St.: Demo & Removals (as needed)	5	5	05-Jun-18	11-Jun-18	289	Columbine St. to Clayton St.: Demo & Removals ((as:needed))
CBS1185725	Columbine St. to Clayton St.: Drive Temp Shoring (if required)	5	5	08-Jun-18	14-Jun-18	289	II Columbine St. to Clayton St.: Drive Temp Shoring (if required)
☐ CBS1185735	Columbine St. to Clayton St.: Excavate Trench to Subgrade & Place Bedding	20	20	13-Jun-18	13-Jul-18	289	. Columbine St. to Clayton St.: Excavate Trench to Subgrade & Place Bedding
☐ CBS1185745	Columbine St. to Clayton St.: Lay Pipe & Backfill with Granular Material to 1' above pipe	8	8	03-Jul-18	16-Jul-18	289	Columbine St. to Clayton St.: Lay Pipe & Backfill with Granular Material to 11 above pipe
☐ CBS1185755	Columbine St. to Clayton St.: Place & Compact with Native Mateerial	18	18	17-Jul-18	13-Aug-18	289	□: Columbine St. to Clayton St.: Place & Compact with Native Mateerial
- OD04405775	Oakurakina Ok ta Olastan Ok o Oariban Oansa Lina O	_			10.10		
CBS1185775	Columbine St. to Clayton St.: Sanitary Sewer Line Complete	0	0		13-Aug-18	289	Columbine:St. ta Clayton St.: Sanitary Sewer Line Complete:
Utilities @ Clayton St. Bridg	ge	10	10	06-Feb-18	26-Feb-18	59	
DWWMD-SS-216	Relocate Sewer DWWMD-SS-216 Clayton St. to North	10	10	06-Feb-18	26-Feb-18	59	☐ Relocate Sewer DWWMD-SS-216 Clayton St. to North

Actual Work ◆ Milestone

Page 273 of 399 TASK filter: All Activities





	Activity Name	Orgi Bui	Rem Dur	Start	Finish	Float 20	17 2018 2019 2020 2021 2022 2023 J
Stage 2		82	82	05-Aug-19	26-Dec-19	229	9 9 1 9 1 1 9 7 1 9 7 1 9 7 1 9 9 1 9 9 1 9 1
····	more St - (Sta 2025+50 to Sta 2042+00)	82	82	05-Aug-19	26-Dec-19	229	
46th Ave S. Utilities - Columb	ine St. to Clayton St.	45	45	02-Oct-19	26-Dec-19	58	
Storm Drain		45	45	02-Oct-19	26-Dec-19	58	
■ CBS1185895	Columbine St. to Clayton St.: Begin Storm Drain	0	0	02-Oct-19		58	♦ Columbine St, to Clayton St;: Begin Storm Drain
CBS1185905	Columbine St. to Clayton St.: Excavate Trench to Subgrade & Place Bedding	16	16	11-Oct-19	06-Nov-19	58	:□ Columbine St. to Clayton St.: Excavate Trench to Subgrade & Place Bedding
CBS1185915	Columbine St. to Clayton St.: Lay Pipe & Backfill with Granular Material to 1' above pipe	10	10	24-Oct-19	08-Nov-19	58	🗓 Columbine St. to Clayton St.: Lay Pipe & Backfill with Granular Material; to 1' above pipe
CBS1185925	Columbine St. to Clayton St.: Place & Compact with Native Mateerial	14	14	12-Nov-19	06-Dec-19	58	□ Columbine St. to Clayton St.: Place & Compact with Native Nateerial
■ CBS1185935	Columbine St. to Clayton St.: Storm Drain Complete	0	0		06-Dec-19	58	◆ Columbine St. to Clayton St.: Storm Drain Complete
GBS1185945	Columbine St. to Clayton St.: Place & Compact ABC	2	2	10-Dec-19	12-Dec-19	58	II Columbine St. to Clayton St.: Place & Compact ABC
■ CBS1185955	Columbine St. to Clayton St.: Place Temp Pavement	2	2	13-Dec-19	16-Dec-19	58	II. Columbine St. to Clayton St.: Place Temp Pavement
■ CBS1185965	Columbine St. to Clayton St.: Sign & Strip	1	1	17-Dec-19	17-Dec-19	58	I. Cölümbine St. to Clayton St.: Sign & Strip
CBS1185975	Columbine St. to Clayton St.: Move/Reset MOT Devices & Barrier	3	3	18-Dec-19	20-Dec-19	58	I. Columbine St. to Clayton St.; Move/Reset MOT Devices & Barrier
CBS1185985	Columbine St. to Clayton St.: Shift Traffic to South Side of 46th Ave.	0	0	26-Dec-19		58	♦ Columbine St.; to Clayton St.; Shift Traffic to South Side of 46th Ave.
46th Ave S. Utilities - York St.	to Columbine St	45	45	05-Aug-19	15-Oct-19	95	
Storm Drain		45	45		15-Oct-19	95	
CBS1185785	York St to Columbine St.: Begin Storm Drain	0	0	05-Aug-19		58	♦ York St to Columbine St:: Begin Storm Drain:
CBS1185825	York St to Columbine St.: Excavate Trench to Subgrade & Place Bedding	16	16	13-Aug-19	05-Sep-19	58	□ York St to Columbine St.: Excavate Trench to Subgrade & Place Fedding
CBS1185835	York St to Columbine St.: Lay Pipe & Backfill with Granular Material to 1' above pipe	10	10	23-Aug-19	06-Sep-19	58	🛘 'York' St to Columbinė St.: Lay Pipė & Backfill with Granular Material to 1' above pipe
☐ CBS1185845	York St to Columbine St.: Place & Compact with Native Mateerial	14	14	09-Sep-19	01-Oct-19	58	☐ York St to Columbine St.: Place & Compact with Native Mateerial
CBS1185855	York St to Columbine St.: Storm Drain Complete	0	0		01-Oct-19	58	◆ York St to Columbine St.: Storm Drain Complete
CBS1185865	York St to Columbine St.: Storm Shall Complete York St to Columbine St.: Place & Compact ABC	2	2	02-Oct-19	03-Oct-19	95	I York St to Columbine St.: Place & Compact ABC
CBS1185875	York St to Columbine St.: Place & Compact ABC York St to Columbine St.: Place Temp Pavement	2	2	02-Oct-19	03-Oct-19	95	Vork St to Columbine St.: Place Temp Pavement
	•	4	1	08-Oct-19	07-Oct-19 08-Oct-19		
CBS1185885	York St to Columbine St.: Sign & Strip	1	-			95	York St to Columbine St.: Sign & Strip
☐ CBS1186205	Columbine St. to Clayton St.: Move/Reset MOT Devices & Barrier	3	3	09-Oct-19	14-Oct-19	95	II. Columbine St. to Clayton St.: Move/Reset MOT Devices & Barrier
CBS1186215	Columbine St. to Clayton St.: Shift Traffic to South Side of 46th Ave.	0	0	15-Oct-19		95	◆ Columbine;St. td Clayton St.: Shift Traffic to South Side of 46th Ave:
Utilities @ Columbine St. Bri	dge	60	60	19-Aug-19	26-Nov-19	242	
■ UTL.COMC-C-210.2000	Relocate Comcast into Columbine St. Bridge	60	60	19-Aug-19	26-Nov-19	122	Relocate Comcast into Columbine St. Bridge
UTL.DWD-WC-205.2200	Relocate 36" water into Columbine St. Bridge - DWD-WC-205	60	60	19-Aug-19	26-Nov-19	242	Pelo¢ate 36° water inito Çolumbine St. Bridge - DWD-WC-20≸
■ UTL.XCEL-E-214.2000	Relocate Power into Columbine St. Bridge	60	60	19-Aug-19	26-Nov-19	122	: Helo¢ate Power into Columbine St. Bridge : Helo¢ate Power into Columbine St. Bridge : Helo¢ate Reliable St. Bridge : Helo¢ate Power into Columbine St. Bridge : Helo¢ate Reliable St. B
Stage 3		20	20	20-Mar-19	19-Apr-19	374	
Segment 3 - Fillmore St. to Dah	lia St (Sta 2042+00 to Sta 2085+00)	20	20	20-Mar-19	19-Apr-19	374	
TRN.810	Water Line in Fillmore	20	20	20-Mar-19	19-Apr-19	374	□ Water Line in Fillmore
Stage 5		209	209	21-Jul-18	05-Aug-19	24	
	more St - (Sta 2025+50 to Sta 2042+00)	209	209	21-Jul-18	05-Aug-19	24	
Century Link Relocation		209	209	21-Jul-18	05-Aug-19	24	
■ UTCL1200	Century Link: Install Casing thru Proposed Steele/Vasquez Bridge Alignment by Developer	15	15	21-Jul-18	04-Aug-18	36	☐ :Century:Link::Inistall Casing:thru Proposed Steele/Vasquez Bridge Alignment by Develope
UTCL1210	Century Link: Construct CL DB - Brighton Blvd	15	15	21-Jul-18	04-Aug-18	36	□ Century:Link::Construct:CL:DB;-:Brightan:Blvd
UTCL1100	Century Link: Pull & Splice Cables by Century Link	365	365	05-Aug-18	04-Aug-19	36	Century Link: Pull & Splice Cables by Century Link:
■ TRN.380	Completed Century Link Relocation	0	0		05-Aug-19	24	♦ Çompleted Century Link Relocation
Area 1 - Brighton Blvd to Dahlia St 9		877	877	03-Nov-17	28-Feb-22	23	
UTCL1000	Century Link: Design / Offsite Construction by Century Link	180	180	03-Nov-17	20-Jul-18	25	Century Link: Design / Offsite Construction by Century Link
UTL.0900	Utility Investigation performed - Area 1	30	30	03-Nov-17	18-Dec-17	6	Utility:Investigation performed - Area 1
UTL.0910	Utility Tracking Report - Maintain & Issue Monthly - Area 1	1095	1095	03-Nov-17	28-Feb-22	28	Utility Tracking Report - Maintain & Issue
UTL.2090	Develop Utility Tracking Report - Area 1	40	40	19-Dec-17	14-Feb-18	6	Develop Utility:Tracking Report - Area 1
UTCL1220	Century Link: Design Brighton/Steel CL Relocation & Coordinate with Project Designers	90	90	15-Mar-18	20-Jul-18	25	Century Link: Design Brighton/Steel CL Relocation & Coordinate with Project Designers
UTL.2100	Area 1 - Utility Relocates Complete	0	0		28-Feb-22	28	♦ Area 1: Utility Relocates Complete
Utility Agreement - Fiber UTL.TO.DWWMD-SS.6520	FIBER: Negotiate Work Order per Utility Relocation Agreement (URA)	605 20	605 20	03-Nov-17 03-Nov-17	23-Oct-20 04-Dec-17	295 85	□ :FIBER: :Negotiate:Work Order per Utility:Relocation Agreement (URA)
UTL.TO.DWWMD-SS.6530	FIBER: Develop Utility Relocation Plans	30	30	03-Nov-17	18-Dec-17	85	্রা: FiBER: Develop Utility:Relocation Plans
naining Level of Effort	maining Work						
.ag Lovoi of Lifort		CEN	ITR/	AL 70			co of Central 70
all and at Ettern							
al Level of Effort Cri al Work ♦ Mil	itical Remaining Work		age 274 o				Front Range

	Activity Name	Orgl Dur	Rem Du	Start	Finish	Total Float 20	017 2018 2019 2020 2021 2022 2023 2
UTL.TO.DWWMD-SS.6510	FIBER: Utility Work Order (Negotiate, Design & Procurement, Construction)	755	755	03-Nov-17	23-Oct-20	368	FIBER; Utility:Work Order (Negotiate, Design & Procurement, Construc
UTL.TO.DWWMD-SS.6560	FIBER: Interdisciplinary / CJV / QC Review of Utility Relocation Plans	3	3	19-Dec-17	21-Dec-17	85	Il FIBER: Interdisciplinary / CJV:/ Q/C; Review of Utility Relocation Plans
UTL.TO.DWWMD-SS.6540	FIBER: Utility Relocation Work Order Submittal	0	0		21-Dec-17	85	♦ FIBER: Utility:Relocation Work Order Submittal
UTL.TO.DWWMD-SS.6570	FIBER: CJV Document Processing	3	3	22-Dec-17	27-Dec-17	85	It FIBER: CJV Document Processing
UTL.TO.DWWMD-SS.6580	FIBER: Submit Utility WO & Plans Package to CDOT/Utility Owner for Review	0	0	22 800 17	27-Dec-17	85	♦ FIBER: Submit Utility WO: & Plans Package to CDOT/Utility Owner for Review
UTL.TO.DWWMD-SS.6550	FIBER: CDOT / Utility Owner Review	10	10	28-Dec-17	11-Jan-18	85	☐ FIBER: CDQT / Utility Owner Review
UTL.TO.DWWMD-SS.6590	FIBER: Utility TO Approved Receipt of DRAL	0	0		11-Jan-18	85	♦ FIBER: Utility TO Approved Receipt of DRAL
UTL.TO.DWWMD-SS.6600	FIBER: Procurement (Sub & Materials)	30	30	12-Jan-18	22-Feb-18	85	□ F(BER: Procurement (Sub & Materials)
Fiber		558	558	23-Feb-18	23-Oct-20	295	
UTL.CNLK-C-201.2200	Relocate Fiber - CNLK-C-201	250	250	23-Feb-18	16-May-19	71	Relocate Fiber - CNLK-C-201
■ UTL.CNLK-C-206.2200	Relocate Fiber - CNLK-C-206	20	20	23-Feb-18	30-Mar-18	190	☐ Relocate Fiber - CNLK-C-206
■ UTL.CNLK-C-221.2200	Relocate Fiber - CNLK-C-221	20	20	23-Feb-18	30-Mar-18	417	☐ Refocate Fiber - CNLK-C-221
UTL.CNLK-C-222.2200	Relocate Fiber - CNLK-C-222	5	5	23-Feb-18	02-Mar-18	205	Relocate Fiber - CNLK-C-222
UTL.CNLK-C-301.2200	Relocate Fiber - CNLK-C-301	10	10	23-Feb-18	12-Mar-18	199	D Relocate Fiber: - CNLK-C-301
UTL.LEVEL3-C-203.2200	Relocate Fiber - LEVEL3-C-203	20	20	23-Feb-18	30-Mar-18	523	Relocate Fiber - LEVEL3-C+203
UTL.SPNT-C-202.2200	Relocate Fiber - SPNT-C-202	40	40	01-May-19	03-Jul-19	329	Relocate Fiber - SPNT-C-202
UTL.CNLK-C-103.2200	Relocate Fiber - CNLK-C-103	20	20	07-Jun-19	09-Jul-19	287	Relocate Fiber - CNLK-C-103
UTL.CNLK-C-103.2200	Relocate Fiber - CNLK-C-203	20	20	07-Juli-19 02-Jul-19	05-Aug-19	24	Relocate Fiber - CNLK-C-103
UTL.LEVEL3-C-201.2200	Relocate Fiber - LEVEL3-C-201	40	40	02-Jul-19 02-Oct-19	13-Dec-19	452	Relocate Fiber: - LEVEL3+C-201
UTL.MCI-C-201.2200	Relocate Fiber - MCI-C-201	40	40	02-Oct-19	13-Dec-19	452	Rélocate Fiber - MCI-C-201
UTL.LEVEL3-C-202.2200	Relocate Fiber - LEVEL3-C-202	40	40	14-Nov-19	31-Jan-20	32	Relocate Fiber - LEVEL3-C-202
UTL.SPNT-C-201.2200	Relocate Fiber - SPNT-C-201	40	40	20-Aug-20	23-Oct-20	295	Relocate Fiber - \$PNT-C-201
Utility Agreement - Cable		576	576	03-Nov-17	04-Sep-20	261	
UTL.TO.CBLE.6920	CABLE: Negotiate Work Order per Utility Relocation Agreement (URA)	20	20	03-Nov-17	04-Dec-17	366	☐ CABLE: Negotiate Work Order per Utility Relocation Agreement (URA)
UTL.TO.CBLE.6930	CABLE: Develop Utility Relocation Plans	30	30	03-Nov-17	18-Dec-17	366	CABLE: Develop Utility Relocation Plans
UTL.TO.CBLE.6910	CABLE: Utility Work Order (Negotiate, Design & Procurement, Construction)	721	721	03-Nov-17	04-Sep-20	314	CABLE:: Utility:Work Order (Negotiate, Design & Procurement, Construction
UTL.TO.CBLE.6960	CABLE: Interdisciplinary / CJV / QC Review of Utility Relocation Plans	3	3	19-Dec-17	21-Dec-17	366	I: CABLE: : Interdisciplinary /:CJV / QC:Review of Utility Relocation Plans:
UTL.TO.CBLE.6940	CABLE: Utility Relocation Work Order Submittal	0	0		21-Dec-17	366	♦ CABLE: Uttlitty Relocation Work Order Submittal:
UTL.TO.CBLE.6970	CABLE: CJV Document Processing	3	3	22-Dec-17	27-Dec-17	366	[CABLE: CJV Document Processing
UTL.TO.CBLE.6980	CABLE: Submit Utility WO & Plans Package to CDOT/Utility Owner for Review	0	0		27-Dec-17	366	♦ CABLE: Submit Utility WO & Flans Package to CDOT/Utility Owner for Review
UTL.TO.CBLE.6950	CABLE: CDOT / Utility Owner Review	10	10	28-Dec-17	11-Jan-18	366	🗓 CABLE: CDOT:/Utility Owner Review
UTL.TO.CBLE.6990	CABLE: Utility TO Approved Receipt of DRAL	0	0	20-060-17	11-Jan-18	366	CABLE: Utility TO Approved Receipt of DRAL
	CABLE: Procurment (Sub & Materials)	30	30	12-Jan-18	22-Feb-18	366	САВЦЕ: :Procurment; (Sub; & Materials); □ CABLE: Procurment; (Sub; & Materials);
UTL.TO.CBLE.7000	CABLE. Procurrient (Sub & Materials)			_			SADLE.: Procurrient (Sub & Materials):
Cable	D 1	529	529	23-Feb-18	04-Sep-20	261	
UTL.COMC-C-201.2200	Relocate Cable - COMC-C-201	20	20	23-Feb-18	30-Mar-18	548	☐ Relocate Cable:- COMC-C-201
■ UTL.COMC-C-215.2200	Relocate Cable - COMC-C-215	20	20	23-Feb-18	30-Mar-18	770	☐ Refocate Cable:- COMC-C-215
■ UTL.COMC-C-216.2200	Relocate Cable - COMC-C-216	10	10	23-Feb-18	12-Mar-18	483	□ Relocate Cable - COMC-C-216
UTL.COMC-C-218.2200	Relocate Cable - COMC-C-218	10	10	23-Feb-18	12-Mar-18	296	□ Relocate Cable - COMC-C-218
UTL.ATT-C-201.2200	Relocate Cable - ATT-C-201	40	40	27-Sep-18	05-Dec-18	325	Relocate Cable - ATT-C+20:1
■ UTL.COMC-C-210.2200	Relocate Cable - COMC-C-210	40	40	09-Jul-19	06-Sep-19	168	Relocaté Cable - COMC-C-210
■ UTL.ATT-C-202.2200	Relocate Cable - ATT-C-202	40	40	07-Jul-20	04-Sep-20	15	Relocate Cable - ATT-C-202
Utility Agreement - Sanitary Sewo	DWWMD-SS: Negotiate Work Order per Utility Relocation Agreement (URA)	877 20	877 20	03-Nov-17 03-Nov-17	28-Feb-22 04-Dec-17	23 0	☐ :DWWMD⊦SS: Negotiate Work;Order per;Utility Relocation Agreement (URA)
	DWWWD 00 Days by Hitts D. L. et al.	25		00.11	10.5 :=		
UTL.TO.DWWMD-SS.1500 UTL.TO.DWWMD-SS.0000	DWWMD-SS: Develop Utility Relocation Plans DWWMD-SS: Utility Work Order (Negotiate, Design & Procurement, Construction)	30 1095	1095	03-Nov-17 03-Nov-17	18-Dec-17 28-Feb-22	28	DWWMD-SS: Develop Utility Relocation Plans DWWMD-SS: Utility Work Order (Negotiat
	,		3	19-Dec-17	21-Dec-17	0	I. DWWMD-SS: Interdisciplinary / CJV / QC Review of Utility Relocation Plans:
UTL.TO.DWWMD-SS.2500	DWWMD-SS: Interdisciplinary / CJV / QC Review of Utility Relocation Plans	3					
■ UTL.TO.DWWMD-SS.2500 ■ UTL.TO.DWWMD-SS.3500	DWWMD-SS: Interdisciplinary / CJV / QC Review of Utility Relocation Plans DWWMD-SS: Utility Relocation Work Order Submittal	0	0		21-Dec-17	0	◆ DWWMD-SS: Utility Relocation Work Order Submittal
	· ´ ´			22-Dec-17	21-Dec-17 27-Dec-17	0	DWWMD-SS: Utility Relocation Work Order Submittal DWWMD-SS: CJV: Document Processing:
UTL.TO.DWWMD-SS.3500	DWWMD-SS: Utility Relocation Work Order Submittal DWWMD-SS: CJV Document Processing DWWMD-SS: Submit Utility WO & Plans Package to CDOT/Utility Owner for Review	0	0			0 0	II DWWMD÷SS: CJV Document Processing ◆ DWWMD÷SS: Submit Utility WO & Plans Package to CDOT/Utility Owner for Review
UTL.TO.DWWMD-SS.3500 UTL.TO.DWWMD-SS.4000	DWWMD-SS: Utility Relocation Work Order Submittal DWWMD-SS: CJV Document Processing DWWMD-SS: Submit Utility WO & Plans Package to CDOT/Utility Owner for	0 3	0 3		27-Dec-17	0 0 0	I DWWIMD+SSt CJV Document Processing
■ UTL.TO.DWWMD-SS.3500 ■ UTL.TO.DWWMD-SS.4000 ■ UTL.TO.DWWMD-SS.4500	DWWMD-SS: Utility Relocation Work Order Submittal DWWMD-SS: CJV Document Processing DWWMD-SS: Submit Utility WO & Plans Package to CDOT/Utility Owner for Review	0 3 0	0 3 0	22-Dec-17	27-Dec-17 27-Dec-17	0 0 0	II :DWWMD÷SS: CJV Document Processing ◆ DWWMD÷SS: Submit Utility;WO & Plans Package to CDOT/Utility Owner for Review
■ UTL.TO.DWWMD-SS.3500 ■ UTL.TO.DWWMD-SS.4000 ■ UTL.TO.DWWMD-SS.4500 ■ UTL.TO.DWWMD-SS.5000	DWWMD-SS: Utility Relocation Work Order Submittal DWWMD-SS: CJV Document Processing DWWMD-SS: Submit Utility WO & Plans Package to CDOT/Utility Owner for Review DWWMD-SS: CDOT / Utility Owner Review	0 3 0	0 3 0	22-Dec-17	27-Dec-17 27-Dec-17 11-Jan-18	0 0 0 0	II DWWMD-SS: CJV Document Processing → DWWMD-SS: Submit Utility WO & Plans Package to CDOT/Utility Owner for Review □ DWWMD-SS: CDOT:/Utility Owner Review
■ UTL.TO.DWWMD-SS.3500 ■ UTL.TO.DWWMD-SS.4000 ■ UTL.TO.DWWMD-SS.4500 ■ UTL.TO.DWWMD-SS.5000 ■ UTL.TO.DWWMD-SS.6000 ■ UTL.TO.DWWMD-SS.6500	DWWMD-SS: Utility Relocation Work Order Submittal DWWMD-SS: CJV Document Processing DWWMD-SS: Submit Utility WO & Plans Package to CDOT/Utility Owner for Review DWWMD-SS: CDOT / Utility Owner Review DWWMD-SS: Utility TO Approved Receipt of DRAL	0 3 0 10 0 30	0 3 0 10 0 30	22-Dec-17 28-Dec-17 12-Jan-18	27-Dec-17 27-Dec-17 11-Jan-18 11-Jan-18	0 0 0 0	DWWMD-SS: CJV Document Processing DWWMD-SS: Submit Utility:WO & Plans Package to CDOT/Utility Owner for Review DWWMD-SS: CDOT:/Utility Owner Review: DWWMD-SS: Utility:TO Approved Receipt of DRAL DWWMD-SS: Procurment (Sub & Materials)
UTL.TO.DWWMD-SS.3500 UTL.TO.DWWMD-SS.4000 UTL.TO.DWWMD-SS.4500 UTL.TO.DWWMD-SS.5000 UTL.TO.DWWMD-SS.6000 UTL.TO.DWWMD-SS.6500	DWWMD-SS: Utility Relocation Work Order Submittal DWWMD-SS: CJV Document Processing DWWMD-SS: Submit Utility WO & Plans Package to CDOT/Utility Owner for Review DWWMD-SS: CDOT / Utility Owner Review DWWMD-SS: Utility TO Approved Receipt of DRAL DWWMD-SS: Procurment (Sub & Materials)	0 3 0 10 0 30	0 3 0 10 0 30	22-Dec-17 28-Dec-17	27-Dec-17 27-Dec-17 11-Jan-18 11-Jan-18	0 0 0 0 0	I DWWMD-SS: CJV Document Processing ◆ DWWMD-SS: Submit Utility WO & Plans Package to CDOT/Utility Owner for Review □ DWWMD-SS: CDOT / Utility Owner Review ◆ DWWMD-SS: Utility TO Approved Receipt of DRAL
UTL.TO.DWWMD-SS.3500 UTL.TO.DWWMD-SS.4000 UTL.TO.DWWMD-SS.4500 UTL.TO.DWWMD-SS.5000 UTL.TO.DWWMD-SS.6000 UTL.TO.DWWMD-SS.6500 Demaining Level of Effort Ctual Level of Effort	DWWMD-SS: Utility Relocation Work Order Submittal DWWMD-SS: CJV Document Processing DWWMD-SS: Submit Utility WO & Plans Package to CDOT/Utility Owner for Review DWWMD-SS: CDOT / Utility Owner Review DWWMD-SS: Utility TO Approved Receipt of DRAL DWWMD-SS: Procurment (Sub & Materials)	0 3 0 10 0 30	0 3 0 10 0 30	22-Dec-17 28-Dec-17 12-Jan-18	27-Dec-17 27-Dec-17 11-Jan-18 11-Jan-18	0 0 0 0 0 0 0 0 0 0 0 0 0 0 0 0 0 0 0 0	DWWMD-SS: CJV Document Processing DWWMD-SS: Submit Utility:WO & Plans Package to CDOT/Utility Owner for Review DWWMD-SS: CDOT:/Utility Owner Review: DWWMD-SS: Utility:TO Approved Receipt of DRAL DWWMD-SS: Procurment (Sub & Materials)

□ UTL.TO.GAS: 6660 □ UTL.TO.GAS: 6640 □ UTL.TO.GAS: 6670 □ UTL.TO.GAS: 6670 □ UTL.TO.GAS: 6660 □ UTL.TO.GAS: 6680 □ UTL.TO.GAS: 6680 □ UTL.TO.GAS: 6680 □ UTL.TO.GAS: 6680 □ UTL.TO.GAS: 6690 □ UTL.TO.GAS: 6690 □ UTL.TO.GAS: 6690 □ UTL.TO.GAS: 6700 □ UTL.TO.GAS: 6700 □ UTL.XCEL-G-102.2200 □ UTL.XCEL-G-102.2200 □ UTL.XCEL-G-208.2200 □ UTL.XCEL-G-208.2200 □ UTL.XCEL-G-224.2200 □ UTL.XCEL-G-224.2200 □ UTL.XCEL-G-227.2200 □ UTL.XCEL-G-228.2200 □ UTL.XCEL-G-228.2200 □ UTL.XCEL-G-228.2200 □ UTL.XCEL-G-228.2200 □ UTL.XCEL-G-228.2200 □ UTL.XCEL-G-228.2200 □ UTL.XCEL-G-235.2200 □ UTL.XCEL-G-235.2200 □ UTL.XCEL-G-235.2200 □ UTL.XCEL-G-27.2200 □ UTL.XCEL-G-27.2200 □ UTL.XCEL-G-27.2200 □ UTL.XCEL-G-27.2200 □ UTL.XCEL-G-27.2200 □ UTL.XCEL-G-217.2200 □ UTL.TO.ELE: 6830 □ UTL.TO.ELE: 6840 □ UTL.TO.ELE: 6810 □ UTL.TO.ELE: 6840 □ UTL.TO.ELE: 6840 □ UTL.TO.ELE: 6870 □ UTL.TO.ELE:		Orgl Dur	Rem Dur	Start	Finish	Total Float 2017	7 2018 2019 2020 2021 2022 2023 2
UTL.DWWMD-SS-211.2200 UTL.DWWMD-SS-211.2200 UTL.DWWMD-SS-216.2200 UTL.DWWMD-SS-216.2200 Relocate Sanitary Sewer Line - DW UTL.DWWMD-SS-218.2200 Relocate Sanitary Sewer Line - DW UTL.DWWMD-SS-219.2200 Relocate Sanitary Sewer Line - DW UTL.DWWMD-SS-219.2200 Relocate Sanitary Sewer Line - DW UTL.DWWMD-SS-201.2200 Relocate Sanitary Sewer Line - DW UTL.DWWMD-SS-101.2200 Relocate Sanitary Sewer Line - DW UTL.DWMD-SS-101.2200 Relocate Sanitary Sewer Line - DW UTL.DWMD-SS-101.2200 Relocate Sanitary Sewer Line - DW UTL.TO.GAS: 6620 GAS: Negotiate Work Order per L UTL.TO.GAS: 6660 GAS: Utility Work Order (Negotiat UTL.TO.GAS: 6660 GAS: Utility Work Order (Negotiat UTL.TO.GAS: 6660 GAS: Utility Work Order (Negotiat UTL.TO.GAS: 6660 GAS: Submit Utility WO & Plans Pr UTL.TO.GAS: 6660 GAS: Submit Utility WO & Plans Pr UTL.TO.GAS: 6690 GAS: UTILITY OAPproved Receipt UTL.TO.GAS: 6670 GAS: Procurrent (Sub & Materiat) UTL.XCEL-G-208.2200 Relocate Gas Line - XCEL-G-102 UTL.XCEL-G-224.2200 Relocate Gas Line - XCEL-G-224 UTL.XCEL-G-228.2200 Relocate Gas Line - XCEL-G-224 UTL.XCEL-G-228.2200 Relocate Gas Line - XCEL-G-225 UTL.XCEL-G-217.2200 Relocate Gas Line - XCEL-G-235 UTL.XCEL-G-217.2200 Relocate Gas Line - XCEL-G-235 UTL.XCEL-G-217.2200 Relocate Gas Line - XCEL-G-235 UTL.XCEL-G-217.2200 Relocate Gas Line - XCEL-G-217 UTL.XCEL-G-217.2200 Relocate Gas Line - XCEL-G-217 UTL.XCEL-G-217.2200 Relocate Gas Line - XCEL-G-217 UTL.XCEL-G-217.2200 Relocate Gas Line - XCEL-G-217 UTL.XCEL-G-217.2200 Relocate Gas Line - XCEL-G-217 UTL.XCEL-G-217.2200 Relocate Gas Line - XCEL-G-217 UTL.XCEL-G-217.2200 Relocate Gas Line - XCEL-G-217 UTL.XCEL-G-217.2200 Relocate Gas Line - XCEL-G-218 UTL.XCEL-G-26.2200 Relocate Ele							7 2018 2019 2020 2021 2022 2023 2
UTL.DWWMD-SS-211.2200 UTL.DWWMD-SS-216.2200 UTL.DWWMD-SS-217.2200 UTL.DWWMD-SS-219.2200 Relocate Sanitary Sewer Line - DW UTL.DWWMD-SS-219.2200 Relocate Sanitary Sewer Line - DW UTL.DWWMD-SS-219.2200 Relocate Sanitary Sewer Line - DW UTL.DWWMD-SS-301.2200 Relocate Sanitary Sewer Line - DW UTL.DWWMD-SS-202.2200 Relocate Sanitary Sewer Line - DW UTL.DWWMD-SS-207.2200 Relocate Sanitary Sewer Line - DW UTL.DWWMD-SS-207.2200 Relocate Sanitary Sewer Line - DW UTL.DWWMD-SS-207.2200 Relocate Sanitary Sewer Line - DW UTL.DWWMD-SS-101.2200 Relocate Sanitary Sewer Line - DW UTL.TO.GAS: 6620 GAS: Negotiate Work Order per L UTL.TO.GAS: 6630 GAS: Develop Utility Relocation Pictory UTL.TO.GAS: 6640 GAS: Utility Work Order (Negotiate Work Order (Negotiate Work Order (Negotiate Work Order (Negotiate Work Order (Negotiate Work Order (Negotiate Work Order (Negotiate Work Order (Negotiate Work Order UTL.TO.GAS: 6660 UTL.TO.GAS: 6660 GAS: Utility Relocation Work Order UTL.TO.GAS: 6660 GAS: Submit Utility Work Order (Negotiate Work Order UTL.TO.GAS: 6660 UTL.TO.GAS: 6660 GAS: Submit Utility Work Order (Negotiate Work Order UTL.TO.GAS: 6690 GAS: Submit Utility Work Order (Negotiate Work Order UTL.TO.GAS: 6690 GAS: Utility TO Approved Receipt UTL.TO.GAS: 6690 GAS: Submit Utility Work Order (Negotiate Work Order (Negotiate Work Order (Negotiate Work Order) (Negotiate Work Order) (Negotiate Work Order) (Negotiate Gas Line - XCEL-G-224 UTL.XCEL-G-224 (Negotiate Gas Line - XCEL-G-224 UTL.XCEL-G-228 (Negotiate Gas Line - XCEL-G-228 UTL.XCEL-G-235 (Negotiate Gas Line - XCEL-G-228 UTL.XCEL-G-235 (Negotiate Gas Line - XCEL-G-235 (UTL.XCEL-G-231 (Negotiate Gas Line - XCEL-G-231 (Negoti		830	830	23-Feb-18	28-Feb-22	23	
UTL.DWWMD-SS-216.2200 Relocate Sanitary Sewer Line - DW UTL.DWWMD-SS-219.2200 Relocate Sanitary Sewer Line - DW UTL.DWWMD-SS-228.2200 Relocate Sanitary Sewer Line - DW UTL.DWWMD-SS-208.2200 Relocate Sanitary Sewer Line - DW UTL.DWWMD-SS-208.2200 Relocate Sanitary Sewer Line - DW UTL.DWWMD-SS-208.2200 Relocate Sanitary Sewer Line - DW UTL.DWWMD-SS-207.2200 Relocate Sanitary Sewer Line - DW UTL.TO.GAS: 6620 GAS: Negotiate Work Order per L UTL.TO.GAS: 6630 GAS: Develop Utility Relocation Pie UTL.TO.GAS: 6660 GAS: Utility Work Order (Negotiat UTL.TO.GAS: 6660 GAS: Utility Work Order (Negotiat UTL.TO.GAS: 6660 GAS: Utility Relocation Work Orde UTL.TO.GAS: 6660 GAS: Utility Relocation Work Orde UTL.TO.GAS: 6670 GAS: Submit Utility Work Plans Pie UTL.TO.GAS: 6680 GAS: Submit Utility Work Order (Negotiat UTL.TO.GAS: 6680 GAS: Submit Utility Work Plans Pie UTL.TO.GAS: 6690 GAS: Utility To Approved Receipt UTL.TO.GAS: 6690 GAS: Utility To Approved Receipt UTL.TO.GAS: 6700 GAS: Procurrent (Sub & Material Case UTL.XCEL-G-102.2200 Relocate Gas Line - XCEL-G-208 UTL.XCEL-G-224.2200 Relocate Gas Line - XCEL-G-228 UTL.XCEL-G-224.2200 Relocate Gas Line - XCEL-G-228 UTL.XCEL-G-225.2200 Relocate Gas Line - XCEL-G-227 UTL.XCEL-G-225.2200 Relocate Gas Line - XCEL-G-228 UTL.XCEL-G-102.2200 Relocate Gas Line - XCEL-G-228 UTL.XCEL-G-1236.2200 Relocate Gas Line - XCEL-G-227 UTL.XCEL-G-1236.2200 Relocate Gas Line - XCEL-G-227 UTL.XCEL-G-1236.2200 Relocate Gas Line - XCEL-G-227 UTL.XCEL-G-1236.2200 Relocate Gas Line - XCEL-G-217 UTL.XCEL-G-1236.2200 Relocate Gas Line - XCEL-G-217 UTL.XCEL-G-1236.2200 Relocate Gas Line - XCEL-G-227 UTL.XCEL-G-1236.2200 Relocate Gas Line - XCEL-G-227 UTL.XCEL-G-1236.2200 Relocate Gas Line - XCEL-G-1237 UTL.XCEL-G-1236.2200 Relocate Gas Line - XCEL-G-1237 UTL.XCEL-G-1236.2200 Relocate Gas Line - XCEL-G-1236 UTL.XCEL-G-105.2200 Relocate Gas Li	VWMD-SS-209	80	80	23-Feb-18	09-Jul-18	357	Relocate Saritary Sewer Line - DWWMD-SS-209
UTL.DWWMD-SS-217.2200 Relocate Sanitary Sewer Line - DW UTL.DWWMD-SS-219.2200 Relocate Sanitary Sewer Line - DW UTL.DWWMD-SS-208.2200 Relocate Sanitary Sewer Line - DW UTL.DWWMD-SS-208.2200 Relocate Sanitary Sewer Line - DW UTL.DWWMD-SS-207.2200 Relocate Sanitary Sewer Line - DW UTL.DWWMD-SS-207.2200 Relocate Sanitary Sewer Line - DW UTL.DWWMD-SS-208.2200 Relocate Sanitary Sewer Line - DW UTL.DWWMD-SS-101.2200 Relocate Sanitary Sewer Line - DW UTL.DWWMD-SS-101.2200 Relocate Sanitary Sewer Line - DW UTL.DWWMD-SS-101.2200 Relocate Sanitary Sewer Line - DW UTL.TO.GAS: 6620 GAS: Negotiate Work Order per L UTL.TO.GAS: 6630 GAS: Develop Utility Relocation Pla UTL.TO.GAS: 6610 GAS: Utility Work Order (Negotiat UTL.TO.GAS: 6660 GAS: Utility Work Order (Negotiat UTL.TO.GAS: 6660 GAS: Utility Relocation Work Orde UTL.TO.GAS: 6660 GAS: Submit Utility WO & Plans Pla UTL.TO.GAS: 6660 GAS: Submit Utility WO & Plans Pla UTL.TO.GAS: 6650 GAS: Submit Utility WO & Plans Pla UTL.TO.GAS: 6650 GAS: CDOT / Utility Owner Review UTL.TO.GAS: 6650 GAS: Procurrment (Sub & Materiati Cas UTL.TO.GAS: 6650 GAS: Negotiate Gas Line - XCEL-G-102 UTL.XCEL-G-102.2200 Relocate Gas Line - XCEL-G-208 UTL.XCEL-G-208.2200 Relocate Gas Line - XCEL-G-208 UTL.XCEL-G-227.2200 Relocate Gas Line - XCEL-G-228 UTL.XCEL-G-228.2200 Relocate Gas Line - XCEL-G-228 UTL.XCEL-G-235.2200 Relocate Gas Line - XCEL-G-235 UTL.XCEL-G-101.2200 Relocate Gas Line - XCEL-G-236 UTL.XCEL-G-1236.2200 Relocate Gas Line - XCEL-G-236 UTL.XCEL-G-1236.2200 Relocate Gas Line - XCEL-G-236 UTL.XCEL-G-1236.2200 Relocate Gas Line - XCEL-G-236 UTL.XCEL-G-237.2200 Relocate Gas Line - XCEL-G-236 UTL.XCEL-G-236.2200 Relocate Gas Line - XCEL-G-236 UTL.XCEL-G-1236.2200 Relocate Gas Line - XCEL-G-236 UTL.XCEL-G-236.2200 Relocate Gas Line - XCEL-	VWMD-SS-211	10	10	23-Feb-18	12-Mar-18	264	☐ Relocate Sanitary Sewer Line - DWWMD-SS-211
UTL.DWWMD-SS-219.2200 UTL.DWWMD-SS-201.2200 UTL.DWWMD-SS-301.2200 Relocate Sanitary Sewer Line - DW UTL.DWWMD-SS-200.2200 Relocate Sanitary Sewer Line - DW UTL.DWWMD-SS-200.2200 Relocate Sanitary Sewer Line - DW UTL.DWWMD-SS-101.2200 Relocate Sanitary Sewer Line - DW UTL.DWWMD-SS-101.2200 Relocate Sanitary Sewer Line - DW UTL.DWWMD-SS-101.2200 Relocate Sanitary Sewer Line - DW UTL.TO.GAS: 6620 GAS: Negotiate Work Order per L UTL.TO.GAS: 6630 GAS: Develop Utility Relocation Pic UTL.TO.GAS: 6640 GAS: Utility Work Order (Negotiat UTL.TO.GAS: 6640 GAS: Utility Relocation Work Order UTL.TO.GAS: 6660 GAS: Utility Work Draw Proventies of the Stanitary Sewer Line - DW UTL.TO.GAS: 6670 GAS: CJV Document Processing UTL.TO.GAS: 6680 GAS: Submit Utility Work & Plans Proventies of the Stanitary Sewer Line - DW UTL.TO.GAS: 6690 GAS: Utility TO Approved Receipt UTL.TO.GAS: 6690 GAS: Utility TO Approved Receipt UTL.TO.GAS: 6700 GAS: Procurrent (Sub & Materiation of Stanitary Sewer Line - WCEL-G-102 UTL.XCEL-G-228.2200 Relocate Gas Line - XCEL-G-102 UTL.XCEL-G-228.2200 Relocate Gas Line - XCEL-G-224 UTL.XCEL-G-228.2200 Relocate Gas Line - XCEL-G-224 UTL.XCEL-G-228.2200 Relocate Gas Line - XCEL-G-228 UTL.XCEL-G-101.2200 Relocate Gas Line - XCEL-G-229 UTL.XCEL-G-102.2200 Relocate Gas Line - XCEL-G-229 UTL.XCEL-G-235.2200 Relocate Gas Line - XCEL-G-229 UTL.XCEL-G-277.2200 Relocate Gas Line - XCEL-G-229 UTL.XCEL-G-277.2200 Relocate Gas Line - XCEL-G-210 UTL.XCEL-G-101.2200 Relocate Gas Line - XCEL-G-210 UTL.XCEL-G-277.2200 Relocate Gas Line - XCEL-G-270 UTL.XCEL-G-277.2200 Relocate Gas Line - XCEL-G-101 UTL.TO.ELE: 6800 UTL.TO.ELE: 6800 ELECTRIC: Utility Wo	VWMD-SS-216	30	30	23-Feb-18	17-Apr-18	31	Rélócate Sanitary Sewer Line - DWWMD-SS-216
UTL.DWWMD-SS-228.2200 UTL.DWWMD-SS-201.2200 UTL.DWWMD-SS-208.2200 Relocate Sanitary Sewer Line - DW UTL.DWWMD-SS-208.2200 Relocate Sanitary Sewer Line - DW Relocate Sanitary Sewer Line - DW Relocate Sanitary Sewer Line - DW UTL.DWWMD-SS-207.2200 Relocate Sanitary Sewer Line - DW Relocate Sanitary Sewer Line - DW UTL.TO.GAS: 6620 GAS: Negotiate Work Order per L UTL.TO.GAS: 6630 GAS: Develop Utility Relocation Pl GAS: Utility Work Order (Negotiate UTL.TO.GAS: 6660 GAS: Utility Relocation Work Order UTL.TO.GAS: 6660 GAS: Utility Relocation Work Order UTL.TO.GAS: 6660 GAS: Utility Relocation Work Order UTL.TO.GAS: 6660 GAS: Utility Relocation Work Order UTL.TO.GAS: 6660 GAS: Utility Relocation Work Order UTL.TO.GAS: 6660 GAS: Utility Relocation Work Order UTL.TO.GAS: 6660 GAS: Utility Relocation Work Order UTL.TO.GAS: 6650 GAS: Utility Relocation Work Order UTL.XCEL-G-102.2200 Relocate Gas Line - XCEL-G-102 UTL.XCEL-G-224.2200 Relocate Gas Line - XCEL-G-224 UTL.XCEL-G-225.2200 Relocate Gas Line - XCEL-G-226 UTL.XCEL-G-235.2200 Relocate Gas Line - XCEL-G-228 UTL.XCEL-G-235.2200 Relocate Gas Line - XCEL-G-228 UTL.XCEL-G-237.2200 Relocate Gas Line - XCEL-G-101 UTL.XCEL-G-217.2200 Reloca	VWMD-SS-217	100	100	23-Feb-18	08-Aug-18	337	Relocate Sanitary Sewer Line - DWWMD-SS-217
UTL.DWWMD-SS-208.2200 UTL.DWWMD-SS-207.2200 UTL.DWWMD-SS-207.2200 UTL.DWWMD-SS-207.2200 UTL.DWWMD-SS-101.2200 UTL.DWWMD-SS-101.2200 UTL.DWWMD-SS-101.2200 Relocate Sanitary Sewer Line - DW Relocate Sanitary Sewer Line - DW Relocate Sanitary Sewer Line - DW UTL.TO.GAS: 6620 UTL.TO.GAS: 6620 GAS: Negotiate Work Order per UTL.TO.GAS: 6610 UTL.TO.GAS: 6610 GAS: Utility Work Order (Negotiate UTL.TO.GAS: 6610 UTL.TO.GAS: 6660 GAS: Utility Relocation Picture of GAS: Utility Work Order (Negotiate UTL.TO.GAS: 6670 UTL.TO.GAS: 6670 GAS: Utility Relocation Work Order UTL.TO.GAS: 6670 UTL.TO.GAS: 6680 GAS: Submit Utility Wo & Plans Picture of GAS: Utility Owner Review Of GAS: Utility To Approved Receipt UTL.TO.GAS: 6690 UTL.TO.GAS: 6700 GAS: Procurment (Sub & Materials Of GAS: UTILITY Owner Review Of GAS: UTILITY Owner Review Of GAS: UTILITY Owner Review Of GAS: UTILITY Owner Review Of GAS: Procurment (Sub & Materials Of GAS: UTILITY Owner Review Of GAS: Procurment (Sub & Materials Of GAS: UTILITY Owner Review Of GAS: Procurment (Sub & Materials Of GAS: UTILITY Owner Review Of GAS: Procurment (Sub & Materials Of GAS: Procurment (Sub & Materials Of GAS: UTILITY Owner Review Owner Revi	VWMD-SS-219	30	30	23-Feb-18	17-Apr-18	626	☐ Relocate Sanitary Sewer Line - DWWMD-SS-219
□ UTL.DWWMD-SS-207.2200 □ UTL.DWWMD-SS-101.2200 □ UTL.DWWMD-SS-101.2200 □ UTL.DWWMD-SS-101.2200 □ UTL.DWWMD-SS-101.2200 □ UTL.DWWMD-SS-101.2200 □ UTL.TO.GAS: 6620 □ GAS: Negotiate Work Order per L □ UTL.TO.GAS: 6630 □ UTL.TO.GAS: 6630 □ UTL.TO.GAS: 6660 □ UTL.TO.GAS: 6660 □ UTL.TO.GAS: 6660 □ UTL.TO.GAS: 6660 □ UTL.TO.GAS: 6660 □ UTL.TO.GAS: 6660 □ UTL.TO.GAS: 6660 □ UTL.TO.GAS: 6660 □ UTL.TO.GAS: 6670 □ UTL.TO.GAS: 6680 □ UTL.TO.GAS: 6680 □ UTL.TO.GAS: 6680 □ UTL.TO.GAS: 6680 □ UTL.TO.GAS: 6680 □ UTL.TO.GAS: 6680 □ UTL.TO.GAS: 6680 □ UTL.TO.GAS: 6680 □ UTL.TO.GAS: 6680 □ UTL.TO.GAS: 6690 □ UTL.TO.GAS: 6690 □ UTL.TO.GAS: 6690 □ UTL.TO.GAS: 6690 □ UTL.TO.GAS: 6690 □ UTL.TO.GAS: 6690 □ UTL.TO.GAS: 6690 □ UTL.TO.GAS: 6690 □ UTL.TO.GAS: 6690 □ UTL.TO.GAS: 6690 □ UTL.XCEL-G-102.2200 □ UTL.XCEL-G-208.2200 □ UTL.XCEL-G-208.2200 □ UTL.XCEL-G-227.2200 □ UTL.XCEL-G-228.2200 □ UTL.XCEL-G-227.2200 □ UTL.XCEL-G-227.2200 □ UTL.XCEL-G-235.2200 □ UTL.XCEL-G-235.2200 □ UTL.XCEL-G-235.2200 □ UTL.XCEL-G-235.2200 □ UTL.XCEL-G-237.2200 □ UTL.XCEL-G-277.2200 □ UTL.TO.ELE: 6810 □ UTL.TO.ELE: 6840 □ UTL.TO.ELE: 6840 □ UTL.TO.ELE: 6850 □ UTL.TO.ELE: 6860 □ UTL.TO.ELE: 6860 □ UTL.TO.ELE: 6890 □ UTL.TO.ELE: 6890 □ UTL.TO.ELE: 6890 □ UTL.TO.ELE: 6890 □ UTL.TO.ELE: 6890 □ UTL.TO.ELE: 6890 □ UTL.TO.ELE: 6890 □ UTL.XCEL-E-203.2200 □ UTL.XCEL-E-203.2200 □ UTL.XCEL-E-203.2200 □ UTL.XCEL-E-203.2200 □ UTL.XCEL-E-203.2200 □ UTL.XCEL-E-203.2200 □ UTL.XCEL-E-203.2200 □ UTL.XCEL-E-203.2200 □ UTL.XCEL-E-203.2200 □ UTL.XCEL-E-220.2200 □ UTL.XCEL-E-220.2200 □ UTL.XCEL-E-220.2200 □ UTL.XCEL-E-220.2200 □ UTL.XCEL-E-220.2200 □ UTL.XCEL-E-220.22	VWMD-SS-228	80	80	23-Feb-18	09-Jul-18	0	Relocate Sariitary Sewer Line - DWWMD-\$S-228
UTL.DWWMD-SS-207.2200 UTL.DWWMD-SS-101.2200 UTL.TO.GAS: 6620 UTL.TO.GAS: 6620 UTL.TO.GAS: 6630 UTL.TO.GAS: 6630 UTL.TO.GAS: 6610 UTL.TO.GAS: 6610 UTL.TO.GAS: 6660 UTL.TO.GAS: 6660 UTL.TO.GAS: 6660 UTL.TO.GAS: 6660 UTL.TO.GAS: 6660 UTL.TO.GAS: 6670 UTL.TO.GAS: 6680 UTL.TO.GAS: 6680 UTL.TO.GAS: 6680 UTL.TO.GAS: 6690 UTL.XCEL-G-102.2200 Relocate Gas Line - XCEL-G-102 UTL.XCEL-G-228.2200 Relocate Gas Line - XCEL-G-228 UTL.XCEL-G-228.2200 Relocate Gas Line - XCEL-G-228 UTL.XCEL-G-227.2200 Relocate Gas Line - XCEL-G-228 UTL.XCEL-G-235.2200 Relocate Gas Line - XCEL-G-228 UTL.XCEL-G-27-235.2200 Relocate Gas Line - XCEL-G-235 UTL.XCEL-G-101.2200 Relocate Gas Line - XCEL-G-235 UTL.XCEL-G-17-237.2200 Relocate Gas Line - XCEL-G-236 UTL.XCEL-G-17-237.2200 Relocate Gas Line - XCEL-G-102 UTL.XCEL-G-17-237.2200 Relocate Gas Line - XCEL-G-103 UTL.XCEL-G-17-237.2200 Relocate Gas Line - XCEL-G-103 UTL.XCEL-G-17-237.2200 Relocate Gas Line - XCEL-G-103 UTL.XCEL-G-105 UTL.TO.ELE: 6830 UTL.TO.ELE: 6840 UTL.TO.ELE: 6850 ELECTRIC: Utility Work Order (No. Construction) UTL.TO.ELE: 6880 ELECTRIC: Utility Work Order (No. Construction) UTL.TO.ELE: 6890 UTL.TO.ELE: 6890 UTL.TO.ELE: 6890 Relocate Electrical - XCEL-E-203 Relocate Electrical - XCEL-E-203 Relocate Electrical - XCEL-E-203 Relocate Electrical - XCEL-E-203 Relocate Electrical - XCEL-E-203 Relocate Electrical - XCEL-E-203 Relocate Electrical - XCEL-E-203 Relocate Electrical - XCEL-E-203 UTL.XCEL-E-220.0 Relocate Electrical - XCEL-E-203 UTL.XCEL-E-220.0	VWMD-SS-301	100	100	23-Feb-18	08-Aug-18	109	Relocate Sanitary Sewer Line - DWWMD-SS-301
UTL.DWWMD-SS-101.2200 UTLITO.GAS: 6620	VWMD-SS-208	120	120	25-May-18	10-Dec-18	258	Relocate Sanitary Sewer Line - DWWMD-SS-208
UTL.DWWMD-SS-101.2200 UTLITO.GAS: 6620	VWMD-SS-207	10	10	11-Dec-18	02-Jan-19	248	☐ Relocate Sanitary Sewer Line - DWWMD-SS-207
Utility Agreement - Gas UTL.TO.GAS: 6620 GAS: Negotiate Work Order per L GAS: Utility Relocation Picture of the Control of the		20	20	17-Jan-22	28-Feb-22	23	☐ Relocate Santary Sewer Line - DWWMD-SS
UTL.TO.GAS: 6620 GAS: Negotiate Work Order per L UTL.TO.GAS: 6630 GAS: Develop Utility Relocation Pic GAS: Utility Work Order (Negotiat UTL.TO.GAS: 6660 GAS: Utility Work Order (Negotiat UTL.TO.GAS: 6660 GAS: Utility Relocation Work Order UTL.TO.GAS: 6660 GAS: Utility Relocation Work Order UTL.TO.GAS: 6660 GAS: CJV Document Processing UTL.TO.GAS: 6680 GAS: Submit Utility Work Plans Pic UTL.TO.GAS: 6680 GAS: Submit Utility Work Plans Pic UTL.TO.GAS: 6690 GAS: Utility TO Approved Receipt UTL.TO.GAS: 6700 GAS: Procurment (Sub & Material) Gas UTL.XCEL-G-102.2200 Relocate Gas Line - XCEL-G-208 UTL.XCEL-G-208.2200 Relocate Gas Line - XCEL-G-228 UTL.XCEL-G-224.2200 Relocate Gas Line - XCEL-G-227 UTL.XCEL-G-227.2200 Relocate Gas Line - XCEL-G-227 UTL.XCEL-G-228.2200 Relocate Gas Line - XCEL-G-228 UTL.XCEL-G-228.2200 Relocate Gas Line - XCEL-G-227 UTL.XCEL-G-228.2200 Relocate Gas Line - XCEL-G-228 UTL.XCEL-G-228.2200 Relocate Gas Line - XCEL-G-228 UTL.XCEL-G-227.2200 Relocate Gas Line - XCEL-G-228 UTL.XCEL-G-235.2200 Relocate Gas Line - XCEL-G-235 UTL.XCEL-G-217.2200 Relocate Gas Line - XCEL-G-235 UTL.XCEL-G-217.2200 Relocate Gas Line - XCEL-G-235 UTL.XCEL-G-217.2200 Relocate Gas Line - XCEL-G-237 UTL.XCEL-G-217.2200 Relocate Gas Line - XCEL-G-237 UTL.XCEL-G-217.2200 Relocate Gas Line - XCEL-G-237 UTL.XCEL-G-217.2200 Relocate Gas Line - XCEL-G-217 UTL.XCEL-G-217.2200 Relocate Gas Line - XCEL-G-237 UTL.XCEL-G-217.2200 Relocate Gas Line - XCEL-G-237 UTL.XCEL-G-217.2200 Relocate Gas Line - XCEL-G-237 UTL.TO.ELE: 6830 LECTRIC: Utility Work Order (Neconstruction) UTL.TO.ELE: 6840 LECTRIC: Utility Relocation Worl UTL.TO.ELE: 6850 ELECTRIC: Submit Utility Work PReview UTL.TO.ELE: 6850 ELECTRIC: Utility Relocation Worl UTL.TO.ELE: 6890 ELECTRIC: Utility Relocation Worl UTL.TO.ELE: 6890 ELECTRIC: ODOT / Utility Owner UTL.XCEL-E-203.2200 Relocate Electrical - XCEL-E-205 UTL.XCEL-E-203.2200 Relocate Electrical - XCEL-E-205 UTL.XCEL-E-203.2200 Relocate Electri		268	268	03-Nov-17	29-Mar-19	387	
UTL.TO.GAS: 6610 GAS: Interdisciplinary / CJV / QC F UTL.TO.GAS: 6660 GAS: Interdisciplinary / CJV / QC F UTL.TO.GAS: 6660 GAS: Utility Relocation Work Order UTL.TO.GAS: 6670 GAS: CJV Document Processing UTL.TO.GAS: 6680 GAS: Submit Utility WO & Plans Processing UTL.TO.GAS: 6680 GAS: CDOT / Utility Owner Review UTL.TO.GAS: 6690 GAS: Utility TO Approved Receipt UTL.TO.GAS: 6690 GAS: Utility TO Approved Receipt UTL.TO.GAS: 6690 GAS: Procurment (Sub & Materials Gas UTL.XCEL-G-102.2200 Relocate Gas Line - XCEL-G-102 UTL.XCEL-G-224.2200 Relocate Gas Line - XCEL-G-224 UTL.XCEL-G-224.2200 Relocate Gas Line - XCEL-G-224 UTL.XCEL-G-228.2200 Relocate Gas Line - XCEL-G-228 UTL.XCEL-G-2235.2200 Relocate Gas Line - XCEL-G-228 UTL.XCEL-G-101.2200 Relocate Gas Line - XCEL-G-228 UTL.XCEL-G-101.2200 Relocate Gas Line - XCEL-G-228 UTL.XCEL-G-101.2200 Relocate Gas Line - XCEL-G-228 UTL.XCEL-G-235.2200 Relocate Gas Line - XCEL-G-228 UTL.XCEL-G-1237.2200 Relocate Gas Line - XCEL-G-237 UTL.XCEL-G-217.2200 Relocate Gas Line - XCEL-G-217 UTL.XCEL-G-217.2200 Relocate Gas Line - XCEL-G-217 UTL.XCEL-G-217.2200 Relocate Gas Line - XCEL-G-217 UTL.TO.ELE: 6820 ELECTRIC: Negotiate Work Order (Nonstruction) UTL.TO.ELE: 6830 ELECTRIC: Utility Work Order (Nonstruction) UTL.TO.ELE: 6840 ELECTRIC: Utility Relocation Worler UTL.TO.ELE: 6880 ELECTRIC: Utility Relocation Worler UTL.TO.ELE: 6890 ELECTRIC: Submit Utility Work Order UTL.TO.ELE: 6890 ELECTRIC: Dovelop Utility On Approved Receipt UTL.TO.ELE: 6890 ELECTRIC: Utility TO Approved Receipt UTL.TO.ELE: 6890 ELECTRIC: Procurment (Sub & Monstruct UTL.TO.ELE: 6890 UTL.XCEL-E-203.2200 Relocate Electrical - XCEL-E-105 UTL.XCEL-E-21.2200 Relocate Electrical - XCEL-E-203 UTL.XCEL-E-221.2200 Relocate Electrical - XCEL-E-203 UTL.XCEL-E-221.2200 Relocate Electrical - XCEL-E-203 UTL.XCEL-E-222.2200 Relocate Electrical - XCEL-E-220 UTL.XCEL-E-222.2200 Relocate Electrical - XCEL-E-220 UTL.XCEL-E-226.2200 Relocate Electrical - XCEL-E-	Jtility Relocation Agreement (URA)	20	20	03-Nov-17	04-Dec-17	177	☐ GAS: Negotiate Work Order per Utility Relocation:Agreement (URA)
UTL.TO.GAS: 6610 GAS: Utility Work Order (Negotiation of the construction) UTL.TO.GAS: 6660 GAS: Interdisciplinary / CJV / QC F UTL.TO.GAS: 6660 GAS: Utility Relocation Work Order UTL.TO.GAS: 6670 GAS: CJV Document Processing GAS: Submit Utility WO & Plans Processing UTL.TO.GAS: 6680 GAS: CDOT / Utility Owner Review UTL.TO.GAS: 6690 GAS: Utility TO Approved Receipt UTL.TO.GAS: 6690 GAS: Utility TO Approved Receipt GAS: UTIL.TO.GAS: 6700 GAS: Procurment (Sub & Materials of the construction) UTL.XCEL-G-102.2200 Relocate Gas Line - XCEL-G-102 UTL.XCEL-G-224.2200 Relocate Gas Line - XCEL-G-224 UTL.XCEL-G-227.2200 Relocate Gas Line - XCEL-G-224 UTL.XCEL-G-228.2200 Relocate Gas Line - XCEL-G-227 UTL.XCEL-G-228.2200 Relocate Gas Line - XCEL-G-228 UTL.XCEL-G-101.2200 Relocate Gas Line - XCEL-G-228 UTL.XCEL-G-101.2200 Relocate Gas Line - XCEL-G-228 UTL.XCEL-G-228.2200 Relocate Gas Line - XCEL-G-235 UTL.XCEL-G-101.2200 Relocate Gas Line - XCEL-G-235 UTL.XCEL-G-1237.2200 Relocate Gas Line - XCEL-G-237 UTL.XCEL-G-217.2200 Relocate Gas Line - XCEL-G-217 UTL.XCEL-G-217.2200 Relocate Gas Line - XCEL-G-217 UTL.XCEL-G-217.2200 Relocate Gas Line - XCEL-G-217 UTL.TO.ELE: 6820 UTL.TO.ELE: 6830 ELECTRIC: Negotiate Work Order (Nonstruction) UTL.TO.ELE: 6840 ELECTRIC: Utility Work Order (Nonstruction) UTL.TO.ELE: 6840 ELECTRIC: Utility Relocation Worl UTL.TO.ELE: 6850 ELECTRIC: Submit Utility Work Order (Nonstruction) UTL.TO.ELE: 6890 ELECTRIC: CDOT / Utility Onproved Recipied (Nonstruction) UTL.TO.ELE: 6890 ELECTRIC: Procurment (Sub & Monstruction) UTL.TO.ELE: 6890 Relocate Electrical - XCEL-E-105 UTL.XCEL-E-203.2200 Relocate Electrical - XCEL-E-203 UTL.XCEL-E-203.2200 Relocate Electrical - XCEL-E-203 UTL.XCEL-E-226.2200 Relocate Electrical - XCEL-E-203 UTL.XCEL-E-226.2200 Relocate Electrical - XCEL-E-203 UTL.XCEL-E-226.2200 Relocate Electrical - XCEL-E-226 UTL.XCEL-E-229.2200 Relocate Electrical - XCEL-E-226 UTL.XCEL-E-226.2200 Relocate Electrical - XCEL-E-226	lans	30	30	03-Nov-17	18-Dec-17	177	☐: GAS: Dévelop Utility Relocation Plans
UTL.TO.GAS: 6640 UTL.TO.GAS: 6670 UTL.TO.GAS: 6670 GAS: CJV Document Processing UTL.TO.GAS: 6680 GAS: Submit Utility WO & Plans Processing UTL.TO.GAS: 6680 GAS: CDOT / Utility Owner Review UTL.TO.GAS: 6690 GAS: Utility TO Approved Receipt UTL.TO.GAS: 6690 GAS: Procurment (Sub & Materials Gas UTL.XCEL-G-102.2200 Relocate Gas Line - XCEL-G-102 UTL.XCEL-G-228.2200 Relocate Gas Line - XCEL-G-224 UTL.XCEL-G-227.2200 Relocate Gas Line - XCEL-G-224 UTL.XCEL-G-228.2200 Relocate Gas Line - XCEL-G-227 UTL.XCEL-G-228.2200 Relocate Gas Line - XCEL-G-228 UTL.XCEL-G-228.2200 Relocate Gas Line - XCEL-G-228 UTL.XCEL-G-101.2200 Relocate Gas Line - XCEL-G-235 UTL.XCEL-G-101.2200 Relocate Gas Line - XCEL-G-235 UTL.XCEL-G-101.2200 Relocate Gas Line - XCEL-G-235 UTL.XCEL-G-101.2200 Relocate Gas Line - XCEL-G-235 UTL.XCEL-G-101.2200 Relocate Gas Line - XCEL-G-235 UTL.XCEL-G-101.2200 Relocate Gas Line - XCEL-G-235 UTL.XCEL-G-101.2200 Relocate Gas Line - XCEL-G-235 UTL.XCEL-G-1237.2200 Relocate Gas Line - XCEL-G-1237 UTL.XCEL-G-217.2200 Relocate Gas Line - XCEL-G-1237 UTL.XCEL-G-217.2200 Relocate Gas Line - XCEL-G-1237 UTL.XCEL-G-217.2200 Relocate Gas Line - XCEL-G-217 UTL.XCEL-G-217.2200 Relocate Gas Line - XCEL-G-1237 UTL.XCEL-G-8020 UTL.TO.ELE: 6820 ELECTRIC: Negotiate Work Order UTL.TO.ELE: 6840 ELECTRIC: Utility Work Order (No Construction) UTL.TO.ELE: 6840 ELECTRIC: Utility Relocation Worler UTL.TO.ELE: 6850 ELECTRIC: Submit Utility Wo & P Review UTL.TO.ELE: 6850 ELECTRIC: Utility TO Approved R ELECTRIC: Utility TO Approved R ELECTRIC: Utility TO Approved R ELECTRIC: Utility TO Approved R ELECTRIC: VILITY OApproved R ELECTRIC: V	te, Design & Procurement, Construction)	355	355	03-Nov-17	29-Mar-19	468	GAS: Utility/Work Order (Negotiate, Design & Procurement, Construction)
UTL.TO.GAS: 6670 UTL.TO.GAS: 6680 UTL.TO.GAS: 6680 UTL.TO.GAS: 6650 UTL.TO.GAS: 6690 UTL.TO.GAS: 6690 UTL.TO.GAS: 6690 UTL.TO.GAS: 6690 UTL.TO.GAS: 6700 GAS: Utility TO Approved Receipt UTL.TO.GAS: 6700 GAS: Procurment (Sub & Materials I Gas UTL.XCEL-G-102.2200 Relocate Gas Line - XCEL-G-102 UTL.XCEL-G-224.2200 Relocate Gas Line - XCEL-G-224 UTL.XCEL-G-224.2200 Relocate Gas Line - XCEL-G-224 UTL.XCEL-G-227.2200 Relocate Gas Line - XCEL-G-224 UTL.XCEL-G-227.2200 Relocate Gas Line - XCEL-G-227 UTL.XCEL-G-227.2200 Relocate Gas Line - XCEL-G-228 UTL.XCEL-G-228.2200 Relocate Gas Line - XCEL-G-228 UTL.XCEL-G-217.2200 Relocate Gas Line - XCEL-G-228 UTL.XCEL-G-101.2200 Relocate Gas Line - XCEL-G-235 UTL.XCEL-G-101.2200 Relocate Gas Line - XCEL-G-235 UTL.XCEL-G-217.2200 Relocate Gas Line - XCEL-G-237 UTL.XCEL-G-217.2200 Relocate Gas Line - XCEL-G-227 UTL.XCEL-G-217.2200 Relocate Gas Line - XCEL-G-227 UTL.XCEL-G-17.237.2200 Relocate Gas Line - XCEL-G-217 UTL.XCEL-G-17.230 UTL.XCEL-G-17.230 Relocate Gas Line - XCEL-G-217 UTL.XCEL-G-217.2200 Relocate Gas Line - XCEL-G-227 UTL.XCEL-G-217.2200 Relocate Gas Line - XCEL-G-227 UTL.XCEL-G-217.2200 Relocate Gas Line - XCEL-G-101 UTL.TO.ELE: 6830 ELECTRIC: Develop Utility Relocation Work Order UTL.TO.ELE: 6840 ELECTRIC: Utility Work Order (Nontruction) UTL.TO.ELE: 6860 ELECTRIC: Utility Relocation Work UTL.TO.ELE: 6880 ELECTRIC: Submit Utility Wo & PReview UTL.TO.ELE: 6890 ELECTRIC: ODOT / Utility Owner UTL.TO.ELE: 6890 UTL.TO.ELE: 6890 ELECTRIC: Utility TO Approved Relocate Electrical - XCEL-E-105 UTL.XCEL-E-203.2200 Relocate Electrical - XCEL-E-105 UTL.XCEL-E-203.2200 Relocate Electrical - XCEL-E-221 UTL.XCEL-E-226.2200 Relocate Electrical - XCEL-E-221 UTL.XCEL-E-229.2200 Relocate Electrical - XCEL-E-226 UTL.XCEL-E-229.2200 Relocate Electrical - XCEL-E-226 UTL.XCEL-E-229.2200 Relocate Electrical - XCEL-E-226	Review of Utility Relocation Plans	3	3	19-Dec-17	21-Dec-17	177	I. GAS: Interdisciplinary / ÇJV:/ QC Review of Útílitý Relocation Plans
UTL.TO.GAS: 6670 UTL.TO.GAS: 6680 UTL.TO.GAS: 6680 UTL.TO.GAS: 6680 UTL.TO.GAS: 6650 UTL.TO.GAS: 6690 UTL.TO.GAS: 6690 UTL.TO.GAS: 6690 UTL.TO.GAS: 6700 GAS: Utility TO Approved Receipt UTL.TO.GAS: 6700 GAS: Procurment (Sub & Materials GAS: Utility TO Approved Receipt UTL.XCEL-G-102.2200 Relocate Gas Line - XCEL-G-102 UTL.XCEL-G-208.2200 Relocate Gas Line - XCEL-G-208 UTL.XCEL-G-224.2200 Relocate Gas Line - XCEL-G-224 UTL.XCEL-G-227.2200 Relocate Gas Line - XCEL-G-227 UTL.XCEL-G-228.2200 Relocate Gas Line - XCEL-G-228 UTL.XCEL-G-227.2200 Relocate Gas Line - XCEL-G-228 UTL.XCEL-G-215.2200 Relocate Gas Line - XCEL-G-228 UTL.XCEL-G-210.2200 Relocate Gas Line - XCEL-G-235 UTL.XCEL-G-101.2200 Relocate Gas Line - XCEL-G-235 UTL.XCEL-G-101.2200 Relocate Gas Line - XCEL-G-235 UTL.XCEL-G-217.2200 Relocate Gas Line - XCEL-G-235 UTL.XCEL-G-217.2200 Relocate Gas Line - XCEL-G-217 UTL.XCEL-G-217.2200 Relocate Gas Line - XCEL-G-227 UTL.TO.ELE: 6830 ELECTRIC: Develop Utility Relocation Work Order UTL.TO.ELE: 6840 ELECTRIC: Utility Work Order (Nontruction) UTL.TO.ELE: 6860 ELECTRIC: Utility Relocation Work UTL.TO.ELE: 6870 ELECTRIC: Submit Utility Wo & P Review UTL.TO.ELE: 6850 ELECTRIC: CDOT / Utility Owner UTL.TO.ELE: 6890 ELECTRIC: Utility TO Approved Review UTL.TO.ELE: 6890 ELECTRIC: Utility TO Approved Relocate Electrical - XCEL-E-105 UTL.XCEL-E-203.2200 Relocate Electrical - XCEL-E-201 UTL.XCEL-E-226.2200 Relocate Electrical - XCEL-E-221 UTL.XCEL-E-226.2200 Relocate Electrical - XCEL-E-226 UTL.XCEL-E-229.2200 Relocate Electrical - XCEL-E-226	er Suhmittal	0	0		21-Dec-17	177	♦ GAS: Útility Relocation Work Order Submittal
□ UTL.TO.GAS: 6680 □ UTL.TO.GAS: 6650 □ UTL.TO.GAS: 6690 □ UTL.TO.GAS: 6690 □ UTL.TO.GAS: 6690 □ UTL.TO.GAS: 6700 □ GAS: Procurment (Sub & Materials of the procure of the	7 Judinillai	3	-	22 Dag 17		177	
□ UTL.TO.GAS: 6650 GAS: CDOT / Utility Owner Review □ UTL.TO.GAS: 6690 GAS: Utility TO Approved Receipt □ UTL.TO.GAS: 6700 GAS: Procurment (Sub & Materials □ GAS: UTL.XCEL-G-102.2200 Relocate Gas Line - XCEL-G-102 □ UTL.XCEL-G-208.2200 Relocate Gas Line - XCEL-G-208 □ UTL.XCEL-G-224.2200 Relocate Gas Line - XCEL-G-224 □ UTL.XCEL-G-227.2200 Relocate Gas Line - XCEL-G-227 □ UTL.XCEL-G-228.2200 Relocate Gas Line - XCEL-G-228 □ UTL.XCEL-G-235.2200 Relocate Gas Line - XCEL-G-228 □ UTL.XCEL-G-235.2200 Relocate Gas Line - XCEL-G-235 □ UTL.XCEL-G-101.2200 Relocate Gas Line - XCEL-G-235 □ UTL.XCEL-G-101.2200 Relocate Gas Line - XCEL-G-101 □ UTL.XCEL-G-101.2200 Relocate Gas Line - XCEL-G-101 □ UTL.XCEL-G-101.2200 Relocate Gas Line - XCEL-G-101 □ UTL.XCEL-G-101.2200 Relocate Gas Line - XCEL-G-101 □ UTL.XCEL-G-101.2200 Relocate Gas Line - XCEL-G-101 □ UTL.XCEL-G-101.2200 Relocate Gas Line - XCEL-G-101 □ UTL.XCEL-G-101.2200 Relocate Gas Line - XCEL-G-101 □ UTL.XCEL-G-101.2200 Relocate Gas Line - XCEL-G-101 □ UTL.TO.ELE: 6820 ELECTRIC: Negotiate Work Order □ UTL.TO.ELE: 6830 ELECTRIC: Utility Work Order (Nonstruction) □ UTL.TO.ELE: 6840 ELECTRIC: Utility Relocation Worl □ UTL.TO.ELE: 6840 ELECTRIC: Submit Utility Work Proce □ UTL.TO.ELE: 6850 ELECTRIC: Submit Utility Owner □ UTL.TO.ELE: 6850 ELECTRIC: Utility TO Approved Review □ UTL.TO.ELE: 6890 ELECTRIC: Procurment (Sub & M □ UTL.TO.ELE: 6900 ELECTRIC: Procurment (Sub & M □ UTL.XCEL-E-203.2200 Relocate Electrical - XCEL-E-105 □ UTL.XCEL-E-203.2200 Relocate Electrical - XCEL-E-203 □ UTL.XCEL-E-203.2200 Relocate Electrical - XCEL-E-203 □ UTL.XCEL-E-203.2200 Relocate Electrical - XCEL-E-203 □ UTL.XCEL-E-203.2200 Relocate Electrical - XCEL-E-203 □ UTL.XCEL-E-203.2200 Relocate Electrical - XCEL-E-203 □ UTL.XCEL-E-203.2200 Relocate Electrical - XCEL-E-203 □ UTL.XCEL-E-203.2200 Relocate Electrical - XCEL-E-203 □ UTL.XCEL-E-203.2200 Relocate Electrical - XCEL-E-203	Poolsone to CDOT/I Itility Owners for Docing		3	22-Dec-17	27-Dec-17	177	
UTL.TO.GAS: 6690 UTL.TO.GAS: 6700 GAS: Procurment (Sub & Materials Gas UTL.XCEL-G-102.2200 UTL.XCEL-G-208.2200 Relocate Gas Line - XCEL-G-102 UTL.XCEL-G-208.2200 Relocate Gas Line - XCEL-G-208 UTL.XCEL-G-224.2200 Relocate Gas Line - XCEL-G-208 UTL.XCEL-G-227.2200 Relocate Gas Line - XCEL-G-224 UTL.XCEL-G-227.2200 Relocate Gas Line - XCEL-G-224 UTL.XCEL-G-227.2200 Relocate Gas Line - XCEL-G-228 UTL.XCEL-G-228.2200 Relocate Gas Line - XCEL-G-228 UTL.XCEL-G-235.2200 Relocate Gas Line - XCEL-G-235 UTL.XCEL-G-35.2200 Relocate Gas Line - XCEL-G-235 UTL.XCEL-G-217.2200 Relocate Gas Line - XCEL-G-235 UTL.XCEL-G-237.2200 Relocate Gas Line - XCEL-G-236 UTL.XCEL-G-237.2200 Relocate Gas Line - XCEL-G-237 UTL.XCEL-G-237.2200 Relocate Gas Line - XCEL-G-217 UTL.XCEL-G-217.2200 Relocate Gas Line - XCEL-G-217 UTL.TO.ELE: 6820 ELECTRIC: Negotiate Work Order UTL.TO.ELE: 6830 ELECTRIC: Develop Utility Relocate UTL.TO.ELE: 6840 ELECTRIC: Utility Work Order (No. Construction) UTL.TO.ELE: 6860 ELECTRIC: Utility Relocation Worler UTL.TO.ELE: 6880 ELECTRIC: CJV Document Procer UTL.TO.ELE: 6880 ELECTRIC: Submit Utility Work Preview UTL.TO.ELE: 6890 ELECTRIC: Utility TO Approved Review UTL.TO.ELE: 6890 ELECTRIC: Utility TO Approved Review UTL.TO.ELE: 6900 ELECTRIC: Procurment (Sub & Mo. Mo. Mo. Mo. Mo. Mo. Mo. Mo. Mo. Mo.		0	0		27-Dec-17		◆ GAS: Submit; Utility WO & Plans Package; to CDÖT/Utility; Owner for Review:
□ UTL.TO.GAS: 6700 GAS: Procurment (Sub & Materials Gas □ UTL.XCEL-G-102.2200 Relocate Gas Line - XCEL-G-102 □ UTL.XCEL-G-208.2200 Relocate Gas Line - XCEL-G-208 □ UTL.XCEL-G-224.2200 Relocate Gas Line - XCEL-G-224 □ UTL.XCEL-G-227.2200 Relocate Gas Line - XCEL-G-224 □ UTL.XCEL-G-228.2200 Relocate Gas Line - XCEL-G-227 □ UTL.XCEL-G-235.2200 Relocate Gas Line - XCEL-G-228 □ UTL.XCEL-G-235.2200 Relocate Gas Line - XCEL-G-235 □ UTL.XCEL-G-101.2200 Relocate Gas Line - XCEL-G-235 □ UTL.XCEL-G-101.2200 Relocate Gas Line - XCEL-G-236 □ UTL.XCEL-G-217.2200 Relocate Gas Line - XCEL-G-101 □ UTL.XCEL-G-217.2200 Relocate Gas Line - XCEL-G-237 □ UTL.XCEL-G-217.2200 Relocate Gas Line - XCEL-G-217 □ UTL.XCEL-G-217.2200 Relocate Gas Line - XCEL-G-217 □ UTL.TO.ELE: 6820 ELECTRIC: Develop Utility Relocate UTL.TO.ELE: 6830 ELECTRIC: Utility Work Order (Nonstruction) □ UTL.TO.ELE: 6840 ELECTRIC: Utility Work Order (Nonstruction) □ UTL.TO.ELE: 6840 ELECTRIC: CJV Document Proce UTL.TO.ELE: 6870 ELECTRIC: Submit Utility Wo & PReview □ UTL.TO.ELE: 6880 ELECTRIC: Utility To Approved Review □ UTL.TO.ELE: 6890 ELECTRIC: Utility To Approved Review □ UTL.TO.ELE: 6890 ELECTRIC: Procurment (Sub & Monstruction) □ UTL.XCEL-E-105.2200 Relocate Electrical - XCEL-E-105 □ UTL.XCEL-E-203.2200 Relocate Electrical - XCEL-E-203 □ UTL.XCEL-E-226.2200 Relocate Electrical - XCEL-E-221 □ UTL.XCEL-E-229.2200 Relocate Electrical - XCEL-E-229		10	10	28-Dec-17	11-Jan-18	177	□ GAS∷ CDOT /:Utility Owner Review
□ UTL.XCEL-G-102.2200 Relocate Gas Line - XCEL-G-102 □ UTL.XCEL-G-208.2200 Relocate Gas Line - XCEL-G-208 □ UTL.XCEL-G-224.2200 Relocate Gas Line - XCEL-G-224 □ UTL.XCEL-G-227.2200 Relocate Gas Line - XCEL-G-224 □ UTL.XCEL-G-228.2200 Relocate Gas Line - XCEL-G-227 □ UTL.XCEL-G-235.2200 Relocate Gas Line - XCEL-G-228 □ UTL.XCEL-G-235.2200 Relocate Gas Line - XCEL-G-228 □ UTL.XCEL-G-7-101.2200 Relocate Gas Line - XCEL-G-235 □ UTL.XCEL-G-17-236.2200 Relocate Gas Line - XCEL-G-101 □ UTL.XCEL-G-237.2200 Relocate Gas Line - XCEL-G-1237 □ UTL.XCEL-G-17.2200 Relocate Gas Line - XCEL-G-1237 □ UTL.XCEL-G-17.2200 Relocate Gas Line - XCEL-G-217 □ UTL.XCEL-G-217.2200 Relocate Gas Line - XCEL-G-217 □ UTL.TO.ELE: 6820 ELECTRIC: Negotiate Work Order □ UTL.TO.ELE: 6830 ELECTRIC: Utility Work Order (Nonstruction) □ UTL.TO.ELE: 6840 ELECTRIC: Utility Work Order (Nonstruction) □ UTL.TO.ELE: 6840 ELECTRIC: Utility Relocation Worler UTL.TO.ELE: 6850 ELECTRIC: Submit Utility Work Processor UTL.TO.ELE: 6850 ELECTRIC: Utility TO Approved Review □ UTL.TO.ELE: 6890 ELECTRIC: Utility To Approved Review □ UTL.TO.ELE: 6890 ELECTRIC: Utility To Approved Review □ UTL.TO.ELE: 6900 ELECTRIC: Vitility To Approved Relocate Electrical - XCEL-E-105 □ UTL.XCEL-E-203.2200 Relocate Electrical - XCEL-E-203 □ UTL.XCEL-E-221.2200 Relocate Electrical - XCEL-E-221 □ UTL.XCEL-E-226.2200 Relocate Electrical - XCEL-E-226 □ UTL.XCEL-E-229.2200 Relocate Electrical - XCEL-E-229	of DRAL	0	0		11-Jan-18	177	◆ GAS: Utility TO Approved Receipt of DRAL
UTL.XCEL-G-102.2200 UTL.XCEL-G-208.2200 UTL.XCEL-G-224.2200 UTL.XCEL-G-224.2200 Relocate Gas Line - XCEL-G-228 UTL.XCEL-G-227.2200 Relocate Gas Line - XCEL-G-224 UTL.XCEL-G-227.2200 Relocate Gas Line - XCEL-G-227 UTL.XCEL-G-228.2200 Relocate Gas Line - XCEL-G-227 UTL.XCEL-G-235.2200 Relocate Gas Line - XCEL-G-228 UTL.XCEL-G-235.2200 Relocate Gas Line - XCEL-G-235 UTL.XCEL-G-1.101.2200 Relocate Gas Line - XCEL-G-235 UTL.XCEL-G-1.236.2200 Relocate Gas Line - XCEL-G-236 UTL.XCEL-G-1.237.2200 Relocate Gas Line - XCEL-G-210 UTL.XCEL-G-217.2200 Relocate Gas Line - XCEL-G-217 UTL.XCEL-G-217.2200 Relocate Gas Line - XCEL-G-237 Relocate Gas Line - XCEL-G-237 UTL.XCEL-G-217.2200 Relocate Gas Line - XCEL-G-217 UTL.TO.ELE: 6820 ELECTRIC: Negotiate Work Orde UTL.TO.ELE: 6830 ELECTRIC: Utility Work Order (Nonstruction) UTL.TO.ELE: 6840 UTL.TO.ELE: 6840 ELECTRIC: Utility Relocation Worle UTL.TO.ELE: 6870 ELECTRIC: Submit Utility Work PReview UTL.TO.ELE: 6880 ELECTRIC: Utility To Approved Review UTL.TO.ELE: 6890 UTL.TO.ELE: 6900 ELECTRIC: Utility To Approved Relocate Electrical - XCEL-E-105 UTL.XCEL-E-105.2200 Relocate Electrical - XCEL-E-203 UTL.XCEL-E-221.2200 Relocate Electrical - XCEL-E-221 UTL.XCEL-E-222.2200 Relocate Electrical - XCEL-E-226 UTL.XCEL-E-229.2200 Relocate Electrical - XCEL-E-229	is)	30	30	12-Jan-18	22-Feb-18	177	GAS: Procurment (Sub & Materials)
UTL.XCEL-G-208.2200 UTL.XCEL-G-224.2200 Relocate Gas Line - XCEL-G-224 UTL.XCEL-G-227.2200 Relocate Gas Line - XCEL-G-224 UTL.XCEL-G-227.2200 Relocate Gas Line - XCEL-G-227 UTL.XCEL-G-228.2200 Relocate Gas Line - XCEL-G-228 UTL.XCEL-G-235.2200 Relocate Gas Line - XCEL-G-228 UTL.XCEL-G-235.2200 Relocate Gas Line - XCEL-G-235 UTL.XCEL-G-101.2200 Relocate Gas Line - XCEL-GT-101 UTL.XCEL-GT-236.2200 Relocate Gas Line - XCEL-GT-236 UTL.XCEL-GT-237.2200 Relocate Gas Line - XCEL-GT-237 UTL.XCEL-G-217.2200 Relocate Gas Line - XCEL-GT-237 UTL.TO.ELE: 6820 ELECTRIC: Develop Utility Relocate UTL.TO.ELE: 6830 UTL.TO.ELE: 6840 ELECTRIC: Utility Work Order (No. Construction) UTL.TO.ELE: 6840 ELECTRIC: Utility Relocation Worle UTL.TO.ELE: 6870 ELECTRIC: Submit Utility Wo & PReview UTL.TO.ELE: 6880 ELECTRIC: Utility TO Approved Review UTL.TO.ELE: 6890 ELECTRIC: Utility TO Approved Relectrical UTL.TO.ELE: 6900 ELECTRIC: Utility TO Approved Relectrical UTL.TO.ELE: 6900 UTL.XCEL-E-105.2200 Relocate Electrical - XCEL-E-105 UTL.XCEL-E-221.2200 Relocate Electrical - XCEL-E-221 UTL.XCEL-E-222.2200 Relocate Electrical - XCEL-E-226 UTL.XCEL-E-229.2200 Relocate Electrical - XCEL-E-229		221	221	23-Feb-18	29-Mar-19	387	
□ UTL.XCEL-G-224.2200 Relocate Gas Line - XCEL-G-224 □ UTL.XCEL-G-227.2200 Relocate Gas Line - XCEL-G-227 □ UTL.XCEL-G-228.2200 Relocate Gas Line - XCEL-G-228 □ UTL.XCEL-G-235.2200 Relocate Gas Line - XCEL-G-235 □ UTL.XCEL-GT-101.2200 Relocate Gas Line - XCEL-G-235 □ UTL.XCEL-GT-236.2200 Relocate Gas Line - XCEL-GT-101 □ UTL.XCEL-GT-237.2200 Relocate Gas Line - XCEL-GT-237 □ UTL.XCEL-G-217.2200 Relocate Gas Line - XCEL-GT-237 □ UTL.XCEL-G-217.2200 Relocate Gas Line - XCEL-G-217 □ UTL.TO.ELE: 6820 ELECTRIC: Negotiate Work Order □ UTL.TO.ELE: 6830 ELECTRIC: Develop Utility Relocater UTL.TO.ELE: 6810 ELECTRIC: Utility Work Order (Notes) □ UTL.TO.ELE: 6840 ELECTRIC: Utility Relocation Worler UTL.TO.ELE: 6840 ELECTRIC: Submit Utility Work Proces □ UTL.TO.ELE: 6850 ELECTRIC: Submit Utility Work Proces □ UTL.TO.ELE: 6850 ELECTRIC: CDOT / Utility Owner Proces □ UTL.TO.ELE: 6850 ELECTRIC: Utility TO Approved Review UTL.TO.ELE: 6890 ELECTRIC: Utility TO Approved Review UTL.TO.ELE: 6890 ELECTRIC: Vitility To Approved Relocate Electrical - XCEL-E-105 □ UTL.XCEL-E-105.2200 Relocate Electrical - XCEL-E-203 □ UTL.XCEL-E-221.2200 Relocate Electrical - XCEL-E-221 □ UTL.XCEL-E-226.2200 Relocate Electrical - XCEL-E-226 □ UTL.XCEL-E-229.2200 Relocate Electrical - XCEL-E-226		40	40	23-Feb-18	03-May-18	465	. CEII Relocate Gas Line - XCEL-G-102
UTL.XCEL-G-227.2200 Relocate Gas Line - XCEL-G-227 UTL.XCEL-G-228.2200 Relocate Gas Line - XCEL-G-228 UTL.XCEL-G-235.2200 Relocate Gas Line - XCEL-G-235 UTL.XCEL-GT-101.2200 Relocate Gas Line - XCEL-G-235 UTL.XCEL-GT-101.2200 Relocate Gas Line - XCEL-GT-101 UTL.XCEL-GT-236.2200 Relocate Gas Line - XCEL-GT-236 UTL.XCEL-GT-237.2200 Relocate Gas Line - XCEL-GT-237 UTL.XCEL-G-217.2200 Relocate Gas Line - XCEL-G-217 UTL.TO.ELE: 6820 ELECTRIC: Negotiate Work Order UTL.TO.ELE: 6830 ELECTRIC: Utility Work Order (Notes) Construction) UTL.TO.ELE: 6860 ELECTRIC: Utility Work Order (Notes) UTL.TO.ELE: 6860 ELECTRIC: Utility Relocation Work UTL.TO.ELE: 6870 ELECTRIC: Submit Utility Work Preview UTL.TO.ELE: 6880 ELECTRIC: Submit Utility Work Preview UTL.TO.ELE: 6890 ELECTRIC: Utility TO Approved Relocate Electrical - XCEL-E-105 UTL.XCEL-E-105.2200 Relocate Electrical - XCEL-E-203 UTL.XCEL-E-221.2200 Relocate Electrical - XCEL-E-221 UTL.XCEL-E-226.2200 Relocate Electrical - XCEL-E-226 UTL.XCEL-E-229.2200 Relocate Electrical - XCEL-E-226		20	20	23-Feb-18	30-Mar-18	254	☐ Relocate Gas;Line - XCEL-G-208
UTL.XCEL-G-228.2200 Relocate Gas Line - XCEL-G-228 UTL.XCEL-G-235.2200 Relocate Gas Line - XCEL-G-235 UTL.XCEL-GT-101.2200 Relocate Gas Line - XCEL-G-235 UTL.XCEL-GT-236.2200 Relocate Gas Line - XCEL-GT-101 UTL.XCEL-GT-236.2200 Relocate Gas Line - XCEL-GT-236 UTL.XCEL-G-217.2200 Relocate Gas Line - XCEL-GT-237 UTL.XCEL-G-217.2200 Relocate Gas Line - XCEL-G-217 UTL.TO.ELE: 6820 ELECTRIC: Negotiate Work Orde UTL.TO.ELE: 6830 ELECTRIC: Develop Utility Relocate UTL.TO.ELE: 6810 ELECTRIC: Utility Work Order (Noted Construction) UTL.TO.ELE: 6860 ELECTRIC: Utility Relocation Worle UTL.TO.ELE: 6870 ELECTRIC: Utility Relocation Worle UTL.TO.ELE: 6880 ELECTRIC: Submit Utility WO & P Review UTL.TO.ELE: 6890 ELECTRIC: Utility TO Approved R UTL.TO.ELE: 6900 ELECTRIC: Procurment (Sub & M ELECTRIC: Procurment (Sub & M ELECTRIC: UTL.XCEL-E-203.2200 Relocate Electrical - XCEL-E-203 UTL.XCEL-E-221.2200 Relocate Electrical - XCEL-E-221 UTL.XCEL-E-226.2200 Relocate Electrical - XCEL-E-226 UTL.XCEL-E-229.2200 Relocate Electrical - XCEL-E-226		20	20	23-Feb-18	30-Mar-18	372	☐ Relocate Gas:Line - XCEL-G-224
□ UTL.XCEL-G-235.2200 Relocate Gas Line - XCEL-G-235 □ UTL.XCEL-GT-101.2200 Relocate Gas Line - XCEL-GT-101 □ UTL.XCEL-GT-236.2200 Relocate Gas Line - XCEL-GT-236 □ UTL.XCEL-GT-237.2200 Relocate Gas Line - XCEL-GT-237 □ UTL.XCEL-G-217.2200 Relocate Gas Line - XCEL-G-217 □ Utility Agreement - Electric □ UTL.TO.ELE: 6820 ELECTRIC: Negotiate Work Order □ UTL.TO.ELE: 6830 ELECTRIC: Develop Utility Relocate □ UTL.TO.ELE: 6810 ELECTRIC: Utility Work Order (Not Construction) □ UTL.TO.ELE: 6860 ELECTRIC: Utility Relocation Worler □ UTL.TO.ELE: 6870 ELECTRIC: CJV Document Procer □ UTL.TO.ELE: 6880 ELECTRIC: Submit Utility WO & PReview □ UTL.TO.ELE: 6890 ELECTRIC: Utility TO Approved Review □ UTL.TO.ELE: 6900 ELECTRIC: Procurment (Sub & Most Procer □ UTL.XCEL-E-105.2200 Relocate Electrical - XCEL-E-203 □ UTL.XCEL-E-203.2200 Relocate Electrical - XCEL-E-221 □ UTL.XCEL-E-226.2200 Relocate Electrical - XCEL-E-226 □ UTL.XCEL-E-229.2200 Relocate Electrical - XCEL-E-226		20	20	23-Feb-18	30-Mar-18	190	☐ Relocate Gas:Line - XCEL-G-227
□ UTL.XCEL-G-235.2200 Relocate Gas Line - XCEL-G-235 □ UTL.XCEL-GT-101.2200 Relocate Gas Line - XCEL-GT-101 □ UTL.XCEL-GT-236.2200 Relocate Gas Line - XCEL-GT-236 □ UTL.XCEL-GT-237.2200 Relocate Gas Line - XCEL-GT-237 □ UTL.XCEL-G-217.2200 Relocate Gas Line - XCEL-G-217 □ Utility Agreement - Electric □ UTL.TO.ELE: 6820 ELECTRIC: Negotiate Work Order □ UTL.TO.ELE: 6830 ELECTRIC: Develop Utility Relocate □ UTL.TO.ELE: 6810 ELECTRIC: Utility Work Order (Not Construction) □ UTL.TO.ELE: 6860 ELECTRIC: Utility Relocation Worler □ UTL.TO.ELE: 6870 ELECTRIC: CJV Document Procer □ UTL.TO.ELE: 6880 ELECTRIC: Submit Utility WO & PReview □ UTL.TO.ELE: 6890 ELECTRIC: Utility TO Approved Review □ UTL.TO.ELE: 6900 ELECTRIC: Procurment (Sub & Most Procer □ UTL.XCEL-E-105.2200 Relocate Electrical - XCEL-E-203 □ UTL.XCEL-E-203.2200 Relocate Electrical - XCEL-E-221 □ UTL.XCEL-E-226.2200 Relocate Electrical - XCEL-E-226 □ UTL.XCEL-E-229.2200 Relocate Electrical - XCEL-E-226		20	20	23-Feb-18	30-Mar-18	153	☐ Relocate Gas;Line - XCEL-G-228
UTL.XCEL-GT-101.2200 Relocate Gas Line - XCEL-GT-101 UTL.XCEL-GT-236.2200 Relocate Gas Line - XCEL-GT-236 UTL.XCEL-GT-237.2200 Relocate Gas Line - XCEL-GT-237 UTL.XCEL-G-217.2200 Relocate Gas Line - XCEL-GT-237 UTL.XCEL-G-217.2200 Relocate Gas Line - XCEL-G-217 UTL.XCEL-G-217.2200 Relocate Gas Line - XCEL-G-217 UTL.TO.ELE: 6820 ELECTRIC: Negotiate Work Order UTL.TO.ELE: 6830 ELECTRIC: Develop Utility Relocate UTL.TO.ELE: 6810 ELECTRIC: Utility Work Order (Not Construction) UTL.TO.ELE: 6860 ELECTRIC: Utility Relocation Worler UTL.TO.ELE: 6870 ELECTRIC: CJV Document Procer UTL.TO.ELE: 6880 ELECTRIC: Submit Utility WO & PReview UTL.TO.ELE: 6890 ELECTRIC: Utility TO Approved Review UTL.TO.ELE: 6900 ELECTRIC: Procurment (Sub & Most Construction) Relocate Electrical - XCEL-E-105 UTL.XCEL-E-203.2200 Relocate Electrical - XCEL-E-203 UTL.XCEL-E-221.2200 Relocate Electrical - XCEL-E-221 UTL.XCEL-E-226.2200 Relocate Electrical - XCEL-E-226 UTL.XCEL-E-229.2200 Relocate Electrical - XCEL-E-226		20	20	23-Feb-18	30-Mar-18	536	☐ Relocate Gas;Line - XCEL-G-285
UTL.XCEL-GT-236.2200 Relocate Gas Line - XCEL-GT-236 UTL.XCEL-GT-237.2200 Relocate Gas Line - XCEL-GT-237 Relocate Gas Line - XCEL-GT-237 Relocate Gas Line - XCEL-GT-237 Relocate Gas Line - XCEL-G-217 Tutility Agreement - Electric UTL.TO.ELE: 6820 ELECTRIC: Negotiate Work Order LECTRIC: Develop Utility Relocate LECTRIC: Utility Work Order (Not Construction) UTL.TO.ELE: 6810 ELECTRIC: Utility Work Order (Not Construction) UTL.TO.ELE: 6840 ELECTRIC: Utility Relocation Worler UTL.TO.ELE: 6870 ELECTRIC: CJV Document Procer LECTRIC: Submit Utility WO & Preview UTL.TO.ELE: 6880 ELECTRIC: Submit Utility Work Order UTL.TO.ELE: 6890 ELECTRIC: Utility TO Approved Review UTL.TO.ELE: 6900 ELECTRIC: Procurment (Sub & Motor Construction) Relocate Electrical - XCEL-E-203 UTL.XCEL-E-203.2200 Relocate Electrical - XCEL-E-203 UTL.XCEL-E-221.2200 Relocate Electrical - XCEL-E-221 UTL.XCEL-E-226.2200 Relocate Electrical - XCEL-E-226 UTL.XCEL-E-229.2200 Relocate Electrical - XCEL-E-226		40	40	23-Feb-18	03-May-18	455	Relocate Gas Line - XCEL-GT-101
UTL.XCEL-GT-237.2200 Relocate Gas Line - XCEL-GT-237 Utility Agreement - Electric UTL.TO.ELE: 6820 ELECTRIC: Negotiate Work Orde UTL.TO.ELE: 6810 ELECTRIC: Utility Work Order (Not Construction) UTL.TO.ELE: 6860 ELECTRIC: Utility Relocate Gas Line - XCEL-G-217 UTL.TO.ELE: 6810 ELECTRIC: Develop Utility Relocate UTL.TO.ELE: 6840 ELECTRIC: Utility Work Order (Not Construction) UTL.TO.ELE: 6870 ELECTRIC: Utility Relocation Worle UTL.TO.ELE: 6880 ELECTRIC: Submit Utility Wo & P Review UTL.TO.ELE: 6850 ELECTRIC: Submit Utility Wo & P Review UTL.TO.ELE: 6890 ELECTRIC: Utility TO Approved Review UTL.TO.ELE: 6900 ELECTRIC: Procurment (Sub & Motor Construction) Relocate Electrical - XCEL-E-105 UTL.XCEL-E-203.2200 Relocate Electrical - XCEL-E-203 UTL.XCEL-E-221.2200 Relocate Electrical - XCEL-E-221 UTL.XCEL-E-226.2200 Relocate Electrical - XCEL-E-226 UTL.XCEL-E-229.2200 Relocate Electrical - XCEL-E-226		20	20	23-Feb-18	30-Mar-18	536	Relocate Gas Line - XCEL-GT-236
UTL.XCEL-G-217.2200 Relocate Gas Line - XCEL-G-217 Utility Agreement - Electric UTL.TO.ELE: 6820 ELECTRIC: Negotiate Work Orde UTL.TO.ELE: 6830 ELECTRIC: Develop Utility Relocat ELECTRIC: Utility Work Order (Not Construction) UTL.TO.ELE: 6810 ELECTRIC: Utility Work Order (Not Construction) UTL.TO.ELE: 6840 ELECTRIC: Utility Relocation Worle UTL.TO.ELE: 6870 ELECTRIC: CJV Document Proce UTL.TO.ELE: 6880 ELECTRIC: Submit Utility WO & P Review UTL.TO.ELE: 6890 ELECTRIC: Utility TO Approved Review UTL.TO.ELE: 6900 ELECTRIC: Procurment (Sub & Moterial Processed Florical - XCEL-E-105) UTL.XCEL-E-203.2200 Relocate Electrical - XCEL-E-203 UTL.XCEL-E-221.2200 Relocate Electrical - XCEL-E-221 UTL.XCEL-E-226.2200 Relocate Electrical - XCEL-E-226 UTL.XCEL-E-229.2200 Relocate Electrical - XCEL-E-226		20	20	23-Feb-18	30-Mar-18	523	☐ Relocate GasiLine - XCEL-GT-237
UTL.TO.ELE: 6820 UTL.TO.ELE: 6830 UTL.TO.ELE: 6810 UTL.TO.ELE: 6810 UTL.TO.ELE: 6810 UTL.TO.ELE: 6810 UTL.TO.ELE: 6860 UTL.TO.ELE: 6860 UTL.TO.ELE: 6860 UTL.TO.ELE: 6870 UTL.TO.ELE: 6870 UTL.TO.ELE: 6880 UTL.TO.ELE: 6880 UTL.TO.ELE: 6880 UTL.TO.ELE: 6880 UTL.TO.ELE: 6850 UTL.TO.ELE: 6890 UTL.TO.ELE: 6890 UTL.TO.ELE: 6890 UTL.TO.ELE: 6900 Relocate Electrical - XCEL-E-105 UTL.XCEL-E-203.2200 Relocate Electrical - XCEL-E-221 UTL.XCEL-E-226.2200 Relocate Electrical - XCEL-E-226 UTL.XCEL-E-229.2200 Relocate Electrical - XCEL-E-226		40	40	02-Jan-19	29-Mar-19	387	Relocate Gas'Line - XCEL-G-217
UTL.TO.ELE: 6820 ELECTRIC: Negotiate Work Order UTL.TO.ELE: 6830 ELECTRIC: Develop Utility Relocate UTL.TO.ELE: 6810 ELECTRIC: Utility Work Order (Not Construction) UTL.TO.ELE: 6860 ELECTRIC: Interdisciplinary / CJV UTL.TO.ELE: 6840 ELECTRIC: Utility Relocation Work UTL.TO.ELE: 6870 ELECTRIC: CJV Document Procet UTL.TO.ELE: 6880 ELECTRIC: Submit Utility WO & Preview UTL.TO.ELE: 6850 ELECTRIC: Utility TO Approved Review UTL.TO.ELE: 6900 ELECTRIC: Procurment (Sub & Moterial Submit Construction) UTL.TO.ELE: 6900 ELECTRIC: DOT / Utility TO Approved Relocate Electrical - XCEL-E-105 UTL.XCEL-E-203.2200 Relocate Electrical - XCEL-E-203 UTL.XCEL-E-221.2200 Relocate Electrical - XCEL-E-221 UTL.XCEL-E-226.2200 Relocate Electrical - XCEL-E-226 UTL.XCEL-E-229.2200 Relocate Electrical - XCEL-E-226		387	387	03-Nov-17	09-Oct-19	450	100000 404-110 704-1 0 21/
UTL.TO.ELE: 6810 ELECTRIC: Utility Work Order (No Construction) UTL.TO.ELE: 6860 UTL.TO.ELE: 6840 UTL.TO.ELE: 6870 UTL.TO.ELE: 6870 UTL.TO.ELE: 6880 ELECTRIC: Utility Relocation World ELECTRIC: CJV Document Procedure World ELECTRIC: Submit Utility WO & Preview UTL.TO.ELE: 6880 ELECTRIC: Submit Utility WO & Preview UTL.TO.ELE: 6890 UTL.TO.ELE: 6890 UTL.TO.ELE: 6900 ELECTRIC: Utility TO Approved Relocate Electrical - XCEL-E-105 UTL.XCEL-E-105.2200 Relocate Electrical - XCEL-E-203 UTL.XCEL-E-221.2200 Relocate Electrical - XCEL-E-221 UTL.XCEL-E-226.2200 Relocate Electrical - XCEL-E-226 UTL.XCEL-E-229.2200 Relocate Electrical - XCEL-E-226	er per Utility Relocation Agreement (URA)	20	20	03-Nov-17	04-Dec-17	177	☐ ELECTRIC: Negotiate Work:Order per:Utility Relocation Agreement (URA)
UTL.TO.ELE: 6810 ELECTRIC: Utility Work Order (No Construction) UTL.TO.ELE: 6860 ELECTRIC: Interdisciplinary / CJV UTL.TO.ELE: 6840 UTL.TO.ELE: 6870 ELECTRIC: Utility Relocation Worl UTL.TO.ELE: 6880 ELECTRIC: Submit Utility WO & P Review UTL.TO.ELE: 6850 ELECTRIC: CDOT / Utility Owner UTL.TO.ELE: 6890 ELECTRIC: Utility TO Approved R UTL.TO.ELE: 6900 ELECTRIC: Procurment (Sub & M Electric UTL.XCEL-E-105.2200 Relocate Electrical - XCEL-E-105 UTL.XCEL-E-203.2200 Relocate Electrical - XCEL-E-203 UTL.XCEL-E-221.2200 Relocate Electrical - XCEL-E-221 UTL.XCEL-E-226.2200 Relocate Electrical - XCEL-E-226 UTL.XCEL-E-229.2200 Relocate Electrical - XCEL-E-226	ation Plans	30	30	03-Nov-17	18-Dec-17	177	🗀 : ELECTRIC : Develop Utility Relocation Plans
UTL.TO.ELE: 6860 ELECTRIC: Interdisciplinary / CJV UTL.TO.ELE: 6840 UTL.TO.ELE: 6870 ELECTRIC: CJV Document Proce. UTL.TO.ELE: 6880 ELECTRIC: Submit Utility WO & PReview UTL.TO.ELE: 6850 UTL.TO.ELE: 6890 UTL.TO.ELE: 6900 ELECTRIC: Utility TO Approved Relectric. Procurent (Sub & Mostantial Submit Sub		490	490	03-Nov-17	09-Oct-19	545	ELECTRIC: Utility Work Order (Negotiate, Design & Procurement, Construction)
UTL.TO.ELE: 6870 UTL.TO.ELE: 6880 UTL.TO.ELE: 6880 ELECTRIC: Submit Utility WO & PReview UTL.TO.ELE: 6850 UTL.TO.ELE: 6890 UTL.TO.ELE: 6900 ELECTRIC: Utility TO Approved RELECTRIC: Procurment (Sub & MILECTRIC) UTL.XCEL-E-105.2200 Relocate Electrical - XCEL-E-105 UTL.XCEL-E-203.2200 Relocate Electrical - XCEL-E-203 UTL.XCEL-E-221.2200 Relocate Electrical - XCEL-E-221 UTL.XCEL-E-226.2200 Relocate Electrical - XCEL-E-226 UTL.XCEL-E-229.2200 Relocate Electrical - XCEL-E-226	// QC Review of Utility Relocation Plans	3	3	19-Dec-17	21-Dec-17	177	I: ELECTRIC: Interdisciplinary /: CJV / QC Review of Utility Relocation Plans:
□ UTL.TO.ELE: 6870 ELECTRIC: CJV Document Proce □ UTL.TO.ELE: 6880 ELECTRIC: Submit Utility WO & P Review □ UTL.TO.ELE: 6850 ELECTRIC: CDOT / Utility Owner □ UTL.TO.ELE: 6890 ELECTRIC: Utility TO Approved R □ UTL.TO.ELE: 6900 ELECTRIC: Procurment (Sub & M □ Electric □ UTL.XCEL-E-105.2200 Relocate Electrical - XCEL-E-105 □ UTL.XCEL-E-203.2200 Relocate Electrical - XCEL-E-203 □ UTL.XCEL-E-221.2200 Relocate Electrical - XCEL-E-221 □ UTL.XCEL-E-226.2200 Relocate Electrical - XCEL-E-226 □ UTL.XCEL-E-229.2200 Relocate Electrical - XCEL-E-229	de Ouden Colemaia -				04 5	177	A FI FORDIO, MATELLED ALL AND AND AND AND AND AND AND AND AND AND
UTL.TO.ELE: 6880 ELECTRIC: Submit Utility WO & PReview UTL.TO.ELE: 6850 ELECTRIC: CDOT / Utility Owner UTL.TO.ELE: 6890 ELECTRIC: Utility TO Approved R UTL.TO.ELE: 6900 ELECTRIC: Procurment (Sub & M Electric UTL.XCEL-E-105.2200 Relocate Electrical - XCEL-E-105 UTL.XCEL-E-203.2200 Relocate Electrical - XCEL-E-203 UTL.XCEL-E-221.2200 Relocate Electrical - XCEL-E-221 UTL.XCEL-E-226.2200 Relocate Electrical - XCEL-E-226 UTL.XCEL-E-229.2200 Relocate Electrical - XCEL-E-229		0	0	00.5 :=	21-Dec-17	177	◆ ELECTRIC: Utility Relocation:Work Order Submittal:
UTL.TO.ELE: 6850 UTL.TO.ELE: 6890 UTL.TO.ELE: 6900 UTL.TO.ELE: 6900 UTL.TO.ELE: 6900 UTL.XCEL-E-105.2200 UTL.XCEL-E-203.2200 UTL.XCEL-E-221.2200 Relocate Electrical - XCEL-E-221 UTL.XCEL-E-226.2200 Relocate Electrical - XCEL-E-226 UTL.XCEL-E-229.2200 Relocate Electrical - XCEL-E-221 Relocate Electrical - XCEL-E-221 Relocate Electrical - XCEL-E-221	essing Plans Package to CDOT/Utility Owner for	0	0	22-Dec-17	27-Dec-17 27-Dec-17	177	II ELEÇTRIÇ: ÇJV. Document Prodessing:
UTL.TO.ELE: 6890 UTL.TO.ELE: 6900 ELECTRIC: Procurment (Sub & M) Electric UTL.XCEL-E-105.2200 Relocate Electrical - XCEL-E-105 UTL.XCEL-E-203.2200 Relocate Electrical - XCEL-E-203 UTL.XCEL-E-221.2200 Relocate Electrical - XCEL-E-221 UTL.XCEL-E-226.2200 Relocate Electrical - XCEL-E-226 UTL.XCEL-E-229.2200 Relocate Electrical - XCEL-E-226				00 5 :=	44		
UTL.TO.ELE: 6900 ELECTRIC: Procurment (Sub & M Electric UTL.XCEL-E-105.2200 Relocate Electrical - XCEL-E-105 UTL.XCEL-E-203.2200 Relocate Electrical - XCEL-E-203 UTL.XCEL-E-221.2200 Relocate Electrical - XCEL-E-221 UTL.XCEL-E-226.2200 Relocate Electrical - XCEL-E-226 UTL.XCEL-E-229.2200 Relocate Electrical - XCEL-E-229		10	10	28-Dec-17	11-Jan-18	177	ELECTRIC: CDOT://Utility Owner Review
Electric UTL.XCEL-E-105.2200 Relocate Electrical - XCEL-E-105 UTL.XCEL-E-203.2200 Relocate Electrical - XCEL-E-203 UTL.XCEL-E-221.2200 Relocate Electrical - XCEL-E-221 UTL.XCEL-E-226.2200 Relocate Electrical - XCEL-E-226 UTL.XCEL-E-229.2200 Relocate Electrical - XCEL-E-229	•	0	0		11-Jan-18	177	♦ ELECTRIC: Utility, TO Approved Receipt of DRAL
UTL.XCEL-E-105.2200 Relocate Electrical - XCEL-E-105 UTL.XCEL-E-203.2200 Relocate Electrical - XCEL-E-203 UTL.XCEL-E-221.2200 Relocate Electrical - XCEL-E-221 UTL.XCEL-E-226.2200 Relocate Electrical - XCEL-E-226 UTL.XCEL-E-229.2200 Relocate Electrical - XCEL-E-229	laterials)	30	30	12-Jan-18	22-Feb-18	177	ELECTRIC: Procurment (Sub & Materials)
UTL.XCEL-E-203.2200 Relocate Electrical - XCEL-E-203 UTL.XCEL-E-221.2200 Relocate Electrical - XCEL-E-221 UTL.XCEL-E-226.2200 Relocate Electrical - XCEL-E-226 UTL.XCEL-E-229.2200 Relocate Electrical - XCEL-E-229		340	340	23-Feb-18	09-Oct-19	450	
UTL.XCEL-E-221.2200 Relocate Electrical - XCEL-E-221 UTL.XCEL-E-226.2200 Relocate Electrical - XCEL-E-226 UTL.XCEL-E-229.2200 Relocate Electrical - XCEL-E-229		10	10	23-Feb-18	12-Mar-18	485	☐ Relocate Electrical -: XCEL-E-105
UTL.XCEL-E-226.2200 Relocate Electrical - XCEL-E-226 UTL.XCEL-E-229.2200 Relocate Electrical - XCEL-E-229		10	10	23-Feb-18	12-Mar-18	485	☐ Relocate Electrical -: XCEL-E-203
UTL.XCEL-E-229.2200 Relocate Electrical - XCEL-E-229		20	20	23-Feb-18	30-Mar-18	770	☐ Relocate Electrical - XCEL-E-221
		20	20	23-Feb-18	30-Mar-18	365	Relocate Electrical - XCEL-E-226;
■ LITE YOFL-E-231 2200 Relocate Flectrical - YOFL-E-231		15	15	23-Feb-18	22-Mar-18	465	□: Relocate: Electrical - XCEL-E-229:
Tielocate Liectrical - AOLL-L-201		40	40	23-Feb-18	03-May-18	170	Relocate Electrical - XCEL-E-231
■ UTL.XCEL-E-232.2200 Relocate Electrical - XCEL-E-232		40	40	23-Feb-18	03-May-18	397	Relocate Electrical - XCEL-E-232
UTL.XCEL-E-233.2200 Relocate Electrical - XCEL-E-233		10	10	23-Feb-18	12-Mar-18	427	☐ Relocate Electrical -: XCEL-E-283
UTL.XCEL-E-235.2200 Relocate Electrical - XCEL-E-235		20	20	23-Feb-18		180	Relocate Electrical - XCEL-E-235;

◆ Milestone

Actual Work

Page 276 of 399 TASK filter: All Activities





	Activity Name	Orgl Dur	Rem Dur	Start	Finish	Total	17 2018 2019 2020 2021 2022 2023
						Float 201	
UTL.XCEL-E-236.2200	Relocate Electrical - XCEL-E-236	20	20	23-Feb-18	30-Mar-18	286	Relocate Electrical - XCEL-E-236
UTL.XCEL-E-301.2200	Relocate Electrical - XCEL-E-301	20	20	23-Feb-18	30-Mar-18	153	□ Relocate Electrical - XCEL-E-301
UTL.XCEL-E-302.2200	Relocate Electrical - XCEL-E-302	20	20	23-Feb-18	30-Mar-18	189	☐ Relocate Electrical - XCEL-E-302
UTL.XCEL-ET-206.2200	Relocate Electrical - XCEL-ET-206	120	120	23-Feb-18	10-Sep-18	156	Relocate Electrical - XCEL-ET-206
UTL.XCEL-ET-211.2200	Relocate Electrical - XCEL-ET-211	120	120	23-Feb-18	10-Sep-18	302	Relocate Electrical - XCEL-ET-211
UTL.XCEL-ET-225.2200	Relocate Electrical - XCEL-ET-225	120	120	23-Feb-18	10-Sep-18	331	Relocate Electrical - XCEL-ET-225
UTL.XCEL-E-214.2200	Relocate Electrical - XCEL-E-214	60	60	09-Jul-19	09-Oct-19	148	Relocate Electrical; XCEL-E-2:14
Utility Agreement - Water		318	318	03-Nov-17	21-Jun-19	582	
■ UTL.DWD-W-6720	WATER: Negotiate Work Order per Utility Relocation Agreement (URA)	20	20	03-Nov-17	04-Dec-17	2	🗖 WATER: Negotiate Work Order per Utility Relocation Agreement (URA)
■ UTL.DWD-W-6730	WATER: Develop Utility Relocation Plans	30	30	03-Nov-17	18-Dec-17	2	□ WATER: Develop Utility Relocation Plans
■ UTL.DWD-W-6710	WATER: Utility Work Order (Negotiate, Design & Procurement, Construction)	414	414	03-Nov-17	21-Jun-19	709	WATER: Utility Work Order (Negotiate, Design & Procurement, Construction)
■ UTL.DWD-W-6760	WATER: Interdisciplinary / CJV / QC Review of Utility Relocation Plans	3	3	19-Dec-17	21-Dec-17	2	I. WATER:: Interdisciplinary / 다사 / QC Review of Utility Relocation Plans
= LITL DWD W 6740	WATER, Litility Releasting Weyl, Order Cylemittel	0	0		21-Dec-17	2	♦ WATER: Utility Relocation Work Order Submittal
UTL.DWD-W-6740	WATER: Utility Relocation Work Order Submittal WATER: CJV Document Processing	3	3	22-Dec-17	27-Dec-17 27-Dec-17	2	WATER: CJV Document Processinα WATER: CJV Document Processinα
UTL.DWD-W-6770	WATER: Cov Document Processing WATER: Submit Utility WO & Plans Package to CDOT/Utility Owner for Review	0	0	22-Dec-17		2	WATER: C3V Document Processing WATER: Submit!Utility WO,& Plans Package to CDQT/Utility Owner for Review
■ UTL.DWD-W-6780	WATER. Submit offiley wo & Plans Package to CDOT/Offiley Owner for Review	U	0		27-Dec-17	4	▼ WALER. Submit outly Wo & Flairs Package to CDO1/Othly Owner for neview
■ UTL.DWD-W-6750	WATER: CDOT / Utility Owner Review	10	10	28-Dec-17	11-Jan-18	2	☐: WATER::CDOT:/:Utility Owner Review
■ UTL.DWD-W-6790	WATER: Utility TO Approved Receipt of DRAL	0	0		11-Jan-18	2	◆ WATER: Utility TO Approved Receipt of DRAL
■ UTL.DWD-W-6800	WATER: Procurment (Sub & Materials)	30	30	12-Jan-18	22-Feb-18	2	□ WATER: Procurment (Sub & Materials)
■ Water		282	282	26-Jan-18	21-Jun-19	582	
UTL.DWD-W-204.2200	Relocate Water Line - DWD-W-204	100	100	26-Jan-18	09-Jun-18	3	Relocate Water Line - DWD-W-204
UTL.DWD-W-208.2200	Relocate Water Line - DWD-W-208	40	40	23-Feb-18	03-May-18	412	Relocate Water Liner - DWD-W-208
UTL.DWD-W-211.2200	Relocate Water Line - DWD-W-211	60	60	23-Feb-18	06-Jun-18	150	Relocate Water Line - DWD-W-211
UTL.DWD-WC-201.2200	Relocate Water Line - DWD-WC-201	60	60	23-Feb-18	06-Jun-18	508	Relocate Water Line ∹DWD-WC-201
UTL.DWD-W-210.2200	Relocate Water Line - DWD-W-210	120	120	10-Jul-18	18-Feb-19	0	Relocate Water Line - DWD: W-2:10
UTL.DWD-W-207.2200	Relocate Water Line - DWD-W-207	40	40	05-Oct-18	17-Dec-18	239	Relocate;Water;Line - DW:D-W-207
UTL.DWD-W-202.2200	Relocate Water Line - DWD-W-202	40	40	12-Feb-19	26-Apr-19	39	Relocatel Water Linie - DWD-W+202
■ UTL.DWD-W-103.2200	Relocate Water Line - DWD-W-103	10	10	07-Jun-19	21-Jun-19	582	□ Relocate: Water: Line - DWD-W-103
Area 3 - Sand Creek Bridge to West	of Havana St (Sta 2196+00 to Sta 2270+89.00)	88	88	10-Jan-18	22-Jun-18	112	
UTL.2040	Utility Investigation performed - Areas 3-5	30	30	10-Jan-18	20-Feb-18	126	□ Utility: Investigation performed - Areas 3-5
UTL.2050	Develop Utility Tracking Report - Areas 3-5	20	20	01-Mar-18	28-Mar-18	166	🗖 Develop: Utility Tracking Report:- Areas 3-5
MI2110	Areas 3-5 - Utility Relocates Complete	0	0		22-Jun-18	112	♦ Arelas 3-5 - Utility Relocates Complete
Utility Agreement - Electric UTL.XCEL-E.6520	XCEL-E.Negotiate Work Order per Utility Relocation Agreement (URA)	83 20	83 20	24-Jan-18 24-Jan-18	22-Jun-18 20-Feb-18	112 126	□ XCEL-E.Negotiate Work Order per Utility Relocation Agreement (URA)
	, , , , , , , , , , , , , , , , , , , ,						
UTL.XCEL-E.6530	XCEL-E.Develop Utility Relocation Plans	30	30	24-Jan-18	06-Mar-18	126	XCEL+E.Develop Utility Relocation Plans
UTL.XCEL-E.6510	XCEL-E.Utility Work Order (Negotiate, Design & Procurement, Construction)	107	107	24-Jan-18	22-Jun-18	133	: XCEL-E.Utility Work Order (Negotiate, Design & Procurement, Construction)
UTL.XCEL-E.6560	XCEL-E.Interdisciplinary / CJV / QC Review of Utility Relocation Plans	3	3	07-Mar-18	09-Mar-18	126	II XCEL-E Interdisciplinary / CJV / QC Review of Utility Relocation Plans
UTL.XCEL-E.6540	XCEL-E.Utility Relocation Work Order Submittal	0	0		09-Mar-18	126	♦ XGEL-E Utility Relocation Work Order Submittal
UTL.XCEL-E.6570	XCEL-E.CJV Document Processing	3	3	12-Mar-18	14-Mar-18	126	II. XCEL-E.CJV Document Processing:
UTL.XCEL-E.6580	XCEL-E.Submit Utility WO & Plans Package to CDOT/Utility Owner for Review	0	0		14-Mar-18	126	➤ XCEL-E.Submit Utility WO & Plans Package to CDOT/Utility Owner for Review
UTL.XCEL-E.6550	XCEL-E.CDOT / Utility Owner Review	10	10	15-Mar-18	28-Mar-18	126	D XCEL-E:CDOT:/Utility.Owner Review:
UTL.XCEL-E.6590	XCEL-E.Utility TO Approved Receipt of DRAL	0	0		28-Mar-18	126	◆ XCEL-E:Utility TO Approved Receipt of DRAL
UTL.XCEL-E.6600	XCEL-E.Procurment (Sub & Materials)	40	40	29-Mar-18	23-May-18	126	XCEL-E.Procurment (Sub & Materials)
Electric Relocation Xcel Energ	ıy	20	20	24-May-18	22-Jun-18	112	
UTL.XCEL-E-403.2200	Relocate Electrical - XCEL-E-403	20	20	24-May-18	22-Jun-18	112	□ Reloçate; Electrical + XCEL+E-403
Area 2 - Dahlia St to Sand Creek Bri	idge - Sta 2085+00 to 2192+37.89 (2.01 miles)	147	147	03-Nov-17	08-Aug-18	96	
UTL.2030	Utility Investigation performed - Area 2	30	30	03-Nov-17	09-Jan-18	96	Utility Investigation performed - Area 2
■ UTL.2070	Utility Tracking Report - Maintain & Issue Monthly - Area 2	193	193	03-Nov-17	08-Aug-18	127	Utility Tracking Report - Maintain & Issue Monthly - Area 2
■ UTL.0905	Develop Utility Tracking Report - Area 2	40	40	12-Jan-18	08-Mar-18	145	Develop Utility Tracking Report - Area 2
■ DAH.2465	Utility Relocates Dahlia Street	40	40	06-Feb-18	20-Apr-18	141	Utility:Relocates:Dahlia:Street
	Utility Relocates Holly Street	40	40	06-Feb-18	20-Apr-18	151	Utility:Relocates:Holly:Street:
HLY.SUB.1760	Utility Relocates Monaco Pkwy.	40	40	06-Feb-18	20-Apr-18	141	Utility Relocates Mohaco Pkwy.
■ HLY.SUB.1760 ■ MON.1760		10			20-Apr-18	141	Utility Relocates Quebec Street
MON.1760	·	40	4()	Ub-Feb-18			
MON.1760 QUE.1760	Utility Relocates Quebec Street	40	40	06-Feb-18	· · · · · · · · · · · · · · · · · · ·	141	
MON.1760	·	40 40 0	40 40 0	06-Feb-18	20-Apr-18 08-Aug-18	141 96	Utility Relocates Guese Street

Page 277 of 399 TASK filter: All Activities

Actual Work

♦ Milestone



UTL.FIBER.7130 UTL.FIBER.7110 UTL.FIBER.7160 UTL.FIBER.7140	FIBER: Negotiate Work Order per Utility Relocation Agreement (URA) FIBER:Develop Utility Relocation Plans	115 20	115	03-Nov-17	18-Jun-18	128	
UTL.FIBER.7130 UTL.FIBER.7110 UTL.FIBER.7160 UTL.FIBER.7140	FIBER:Develop Utility Relocation Plans	20	00				
UTL.FIBER.7110 UTL.FIBER.7160 UTL.FIBER.7140			20	03-Nov-17	04-Dec-17	145	☐ FIBER: Negotiate Work Order per Utility Relocation Agreement (URA)
UTL.FIBER.7110 UTL.FIBER.7160 UTL.FIBER.7140							
UTL.FIBER.7160		30	30	03-Nov-17	18-Dec-17	145	☐ FIBER: Develop Utility Relocation Plans
UTL.FIBER.7140	FIBER: Utility Work Order (Negotiate, Design & Procurement, Construction)	157	157	03-Nov-17	18-Jun-18	163	FIBER: Utiliity Work Order (Negotiate, Design & Produrement, Construction)
UTL.FIBER.7140	FIDED: Intendicate lineary / O. IV / O.C. Daviero of I. Itilia. Delegation Disease			10 D 17	01 Dec 17	145	
	FIBER: Interdisciplinary / CJV / QC Review of Utility Relocation Plans	3	3	19-Dec-17	21-Dec-17	145	I FIBER: Interdisciplinary / CJM / QC Review of Utility Relocation Plans
	FIBER: Utility Relocation Work Order Submittal	0	0		21-Dec-17	145	→ FIBER: Utility Relocation Work Order Submittal
	FIBER: CJV Document Processing	3	3	22-Dec-17	27-Dec-17	145	FIBER: CJV Document Processing
	FIBER: Submit Utility WO & Plans Package to CDOT/Utility Owner for Review	0	0		27-Dec-17	145	◆ FIBER: Submit Utility WO & Plans Package to CDOT/Utility Owner for Review
UTL.FIBER.7150	FIBER: CDOT / Utility Owner Review	10	10	28-Dec-17	11-Jan-18	145	□ FIBER: ¢ФФТ / Utility Owner Review
	FIBER: Utility TO Approved Receipt of DRAL	0	0		11-Jan-18	145	FIBER: Utility TO Approved Receipt of DRAL
	FIBER: Procurment (Sub & Materials)	30	30	12-Jan-18	22-Feb-18	155	: FIBER: Procurment (Sub &: Materials)
Fiber		60	60	09-Mar-18	18-Jun-18	128	
	Relocate Fiber - CNLK-C-302	10	10	09-Mar-18	27-Mar-18	178	☐ Refocate Fiber - CNLK-C-302
	Relocate Fiber - CNLK-C-304	60	60	09-Mar-18	18-Jun-18	126	Relocate Fiber - CNLK-C-304
	Relocate Fiber - CNLK-C-306	60	60	09-Mar-18	18-Jun-18	126	Relocate Fiber - CNLK-C-306;
Utility Agreement - Sanitary Sewer	DIAMAND CC: No actions World Order year Hills. Delegation Associated (HDA)	107	107	03-Nov-17	06-Jun-18	136	
UTL.TO.DWWMD-SS.7020	DWWMD-SS: Negotiate Work Order per Utility Relocation Agreement (URA)	20	20	03-Nov-17	04-Dec-17	145	DWWMD-SS: Negotiate Work Order per Utility Relocation Agreement (URA)
UTL.TO.DWWMD-SS.7030	DWWMD-SS: Develop Utility Relocation Plans	30	30	03-Nov-17	18-Dec-17	145	DWWMD-SS: Develop Utility Relocation Plans
	DWWMD-SS: Utility Work Order (Negotiate, Design & Procurement,	149	149	03-Nov-17	06-Jun-18	171	DWWMD-SS: Utility Work Order (Negotiate, Design & Procurement, Construction)
	Construction)						
UTL.TO.DWWMD-SS.7060	DWWMD-SS: Interdisciplinary / CJV / QC Review of Utility Relocation Plans	3	3	19-Dec-17	21-Dec-17	145	I DWWMD-SS: Interdisciplinary / CJV / QC Review of Utility Relocation Plans
	DWWMD-SS: Utility Relocation Work Order Submittal	0	0		21-Dec-17	145	◆ DWWMD-SS: Utilitý Relocation Work Order Submittal
	DWWMD-SS: CJV Document Processing	3	3	22-Dec-17	27-Dec-17	145	II DWWMD-SS; CJV:Document Processing
_	DWWMD-SS: Submit Utility WO & Plans Package to CDOT/Utility Owner for	0	0		27-Dec-17	145	
	Review	10	10	00 D 17	11 10	145	
	DWWMD-SS: CDOT / Utility Owner Review	10	10	28-Dec-17	11-Jan-18	145	DWWMD-SS: CDOT/ Utility Owner Review
	DWWMD-SS: Utility TO Approved Receipt of DRAL	30	30	12-Jan-18	11-Jan-18 22-Feb-18	145 157	DWWMD-SS: Utility TO Approved Receipt of DRAL DWWMD-SS: Utility TO Approved Receipt of DRAL DWWMD-SS: Utility TO Approved Receipt of DRAL
	DWWMD-SS: Procurment (Sub & Materials)	60	60	23-Feb-18	06-Jun-18	136	DWWMD-SS: Produrment (Súb & Materials)
Sanitary Sewer UTL.DWWMD-SS-302.2200	Relocate Sanitary Sewer Line - DWWMD-SS-302	60	60	23-Feb-18	06-Jun-18	136	Relocate Sanitary Sewer Line - DWWMD-SS-302
	Relocate Sanitary Sewer Line - DWWMD-SS-303	60	60	23-Feb-18	06-Jun-18	136	Relocate Sanitary Sewer Line - DWWMD-SS-303;
	Relocate Sanitary Sewer Line - DWWMD-SS-304	60	60	23-Feb-18	06-Jun-18	136	Relocate Sanitary Sewer Line - DWWMD-SS-304
Utility Agreement - Gas	The second control and a secon	67	67	03-Nov-17	30-Mar-18	176	
	GAS: Negotiate Work Order per Utility Relocation Agreement (URA)	20	20	03-Nov-17	04-Dec-17	145	☐ GAS: Negotiate Work Order per Utility Relocation Agreement (URA)
	g						
UTL.TO.DWWMD-SS.7230	GAS: Develop Utility Relocation Plans	30	30	03-Nov-17	18-Dec-17	145	☐ GAS: Develop Utility Relocation Plans
UTL.TO.DWWMD-SS.7210	GAS: Utility Work Order (Negotiate, Design & Procurement, Construction)	102	102	03-Nov-17	30-Mar-18	218	GAS; Utility, Work Order (Negotiate, Design & Procurement, Construction)
UTL.TO.DWWMD-SS.7260	GAS: Interdisciplinary / CJV / QC Review of Utility Relocation Plans	3	3	19-Dec-17	21-Dec-17	145	I. GAS: Interdisciplinary / CJV:/ QC Review of Utility Relocation Plans
= LITL TO DWWMD SS 7040	CAC, Hillity Palacation Wayle Orday Cylemittal		0		01 Dec 17	145	A CAR Chilit. Delegation West Order Ribertal
	GAS: Utility Relocation Work Order Submittal	3		00 Dec 17	21-Dec-17 27-Dec-17	145 145	◆ GAS: Utility Relocation Work Order Submittal It GAS: CJV Document Processing
	GAS: CJV Document Processing GAS: Submit Utility WO & Plans Package to CDOT/Utility Owner for Review	0	0	22-Dec-17	27-Dec-17 27-Dec-17	145	tr (GAS: Cyv Document Processing ◆ GAS: Submit:Utility WO/& Plans Package to CDOT/Utility/Owner for Review
61E.10.DWWWIND-33.7200	CAS. Submit office wo a rights rackage to ODO 1/Office Owner for Neview		0		27-Dec-17	143	→ CAO. Submit. Citilly Word Indias rackage to CDC Indiality. Cwiner to Interfer
UTL.TO.DWWMD-SS.7250	GAS: CDOT / Utility Owner Review	10	10	28-Dec-17	11-Jan-18	145	□ GAS::CDOT /:Utility Owner Review
	GAS: Utility TO Approved Receipt of DRAL	0	0		11-Jan-18	145	♦ GAS: Utility TO Approved Receipt of DRAL
	GAS: Procurment (Sub & Materials)	30	30	12-Jan-18	22-Feb-18	177	GAS: Procurment (Sub & Materials)
Gas		20	20	23-Feb-18	30-Mar-18	176	
	Relocate Gas Line - XCEL-G-302	20	20	23-Feb-18	30-Mar-18	176	☐ :Relocate Gas:Line - XCEL-G-302
UTL.XCEL-G-303.2200	Relocate Gas Line - XCEL-G-303	20	20	23-Feb-18	30-Mar-18	163	☐ :Relocate Gas:Line - XCEL-G-303
UTL.XCEL-G-304.2200	Relocate Gas Line - XCEL-G-304	20	20	23-Feb-18	30-Mar-18	153	☐ Relocate Gas:Line - XCEL-G-304
UTL.XCEL-G-308.2200	Relocate Gas Line - XCEL-G-308	20	20	23-Feb-18	30-Mar-18	176	☐ Relocate Gas Line - XCEL-G-308
Utility Agreement - Electric		147	147	03-Nov-17	08-Aug-18	96	
UTL.TO.DWWMD-SS.7420	ELECTRIC: Negotiate Work Order per Utility Relocation Agreement (URA)	20	20	03-Nov-17	04-Dec-17	112	□ :ELECTRIC: Negotiate Work;Order per Utility Relocation Agreement (URA)
UTL.TO.DWWMD-SS.7430	ELECTRIC: Develop Utility Relocation Plans	30	30	03-Nov-17	18-Dec-17	112	ELECTRIC: Develop Utility Relocation Plans

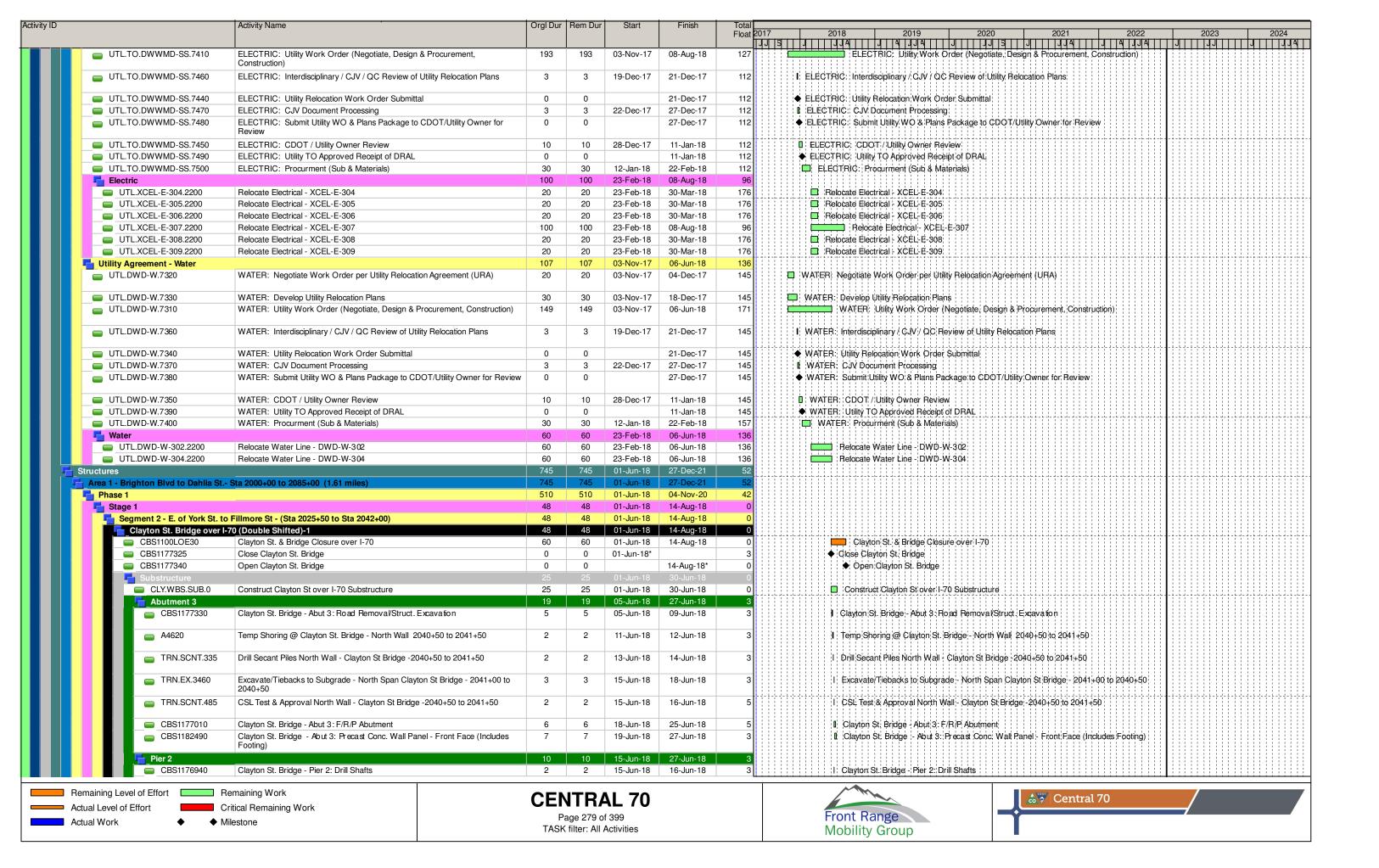
Actual Level of Effort Actual Work

Critical Remaining Work Milestone

Page 278 of 399 TASK filter: All Activities







Activity ID		Activity Name	Orgl Dur	Rem Dur	Start	Finish	Total	0017		2010 2010 2020 2021 2022 2024
							Float			2018 2019 2020 2021 2022 2023 2024
	TRN.SCNT.495	CSL Test & Approval Pier 2 - Clayton St Bridge	2	2	18-Jun-18	19-Jun-18	3	1441	11114111	:1: CSL Test; & Approval Pier 2 - Clayton; St Bridge
	CBS1176970	Clayton St. Bridge - Pier 2: F/R/P Pier Cap	6	6	21-Jun-18	27-Jun-18	3	111		1 Clayton St. Bridge + Pier (2: F/R/P: Pier Cap
		Glayton St. Bridge - Fier 2.1717/Firer Gap	25	25	01-Jun-18	30-Jun-18	0			B Clayton 3t. Dridge 1 res 2t. (11th Fried Cap
	Abutment 1	Clouten Ct. Dridge Abut 1 - Dood Demoval/Ctrust Expension					0			Policiado CA Dirigio Millia A Dolon Districio Molicia Turcia de la
	CBS1177230	Clayton St. Bridge - Abut 1: Road Removal/Struct. Excavation	5	5	01-Jun-18	06-Jun-18	3			I Clayton St. Bridge - Abut 1∷Road Remova/Struot∴Excavation
	■ A4640	Temp Shoring @ Clayton St. Bridge - South Wall 2040+50 to 2041+50	2	2	07-Jun-18	08-Jun-18	3			I Temp Shoring @ Çlayton St. Bridge - South Wall 2040∔50 to 2041∔50
	■ TRN.SCNT.415	Drill Secant Piles South Wall - Clayton St Bridge - 2040+50 to 2041+50	6	6	13-Jun-18	19-Jun-18	0			Ու Drill Secant Piles South Walli- Clayton St Bridge:- 2040+50 to 2041+50:
	☐ TRN.EX.3570	Excavate/Tiebacks to Subgrade - South Span Clayton St Bridge - 2041+00 to 2040+50	2	2	21-Jun-18	22-Jun-18	0			II Excavate/Tiebacks to Subgrade - South Span Clayton St Bridge - 2041+00 to 2040+50
	TRN.SCNT.505	CSL Test & Approval South Wall - Clayton St Bridge -2040+50 to 2041+50	2	2	21-Jun-18	22-Jun-18	1			II CSL Test & Approval South Wall - Clayton St Bridge -2040+50 to 2041+50
	■ CBS1177100	Clayton St. Bridge - Abut 1: F/R/P Abutment	6	6	23-Jun-18	29-Jun-18	1			I Clayton St. Bridge - Abut 1: F/R/P Abutment
	CBS1182500	Clayton St. Bridge - Abut 1: Precast Conc. Wall Panel - Front Face (Includes Footing)	7	7	23-Jun-18	30-Jun-18	0			II :Clayton St. Bridge :- Abut 1 : Precast Conc; Wall Panel - Front Face (Includes Footing)
	Superstructure	G/	32	32	26lun-18	14-Aua-18	0		<u> </u>	
	CBS1177050	Clayton St. Bridge - Abut 3: Structural Backfill Behind Abutment	2	2	26-Jun-18	27-Jun-18	34			t :Clayton St. Bridge - Abut 3: Structural Backfill Behind Abutment:
	CBS1177045	Construct Clayton St. Bridge over I-70 Superstructure	40	40	26-Jun-18	14-Aug-18	0			Construct Clayton St. Bridge over I-70 Superstructure
	CBS1177045						0			
		Clayton St. Bridge Span 2 - Set Girders & Brace	2	2	29-Jun-18	30-Jun-18	2			Clayton St. Bridge Span 2:- Set Girders & Brace
	CBS1177140	Clayton St. Bridge - Abut 1: Structural Backfill Behind Abutment	2	2	30-Jun-18	02-Jul-18	30			l Clayton St. Bridge - Abut 1: Strüctural Backfill Behind Abutment
	- CDC1177170	Clayton Ct. Dvidga Cnon 1 Cat Civdaya 9 Dygga			00 1.110	00 1.110	0			L Chicke C Patrick Care Chicker 9 Patrick
	CBS1177170	Clayton St. Bridge Span 1 - Set Girders & Brace	2	2	02-Jul-18	03-Jul-18	0			Clayton St. Bridge Span 1 - Set Girders & Brace
	☐ CBS1182420	Clayton St. Bridge Span 1&2 - Superstructure: F/R/P Center Splice	5	5	05-Jul-18	10-Jul-18	0	1 1 1		Il Clayton St. Bridge Span 1&2 - Superstructure: F/R/P Center Splice
	☐ CBS1182430	Clayton St. Bridge Span 1&2 - Superstructure: Longitudinal PT	2	2	11-Jul-18	12-Jul-18	0			I. Çlayton St. Bridge Span 1&2 - Superstructure: Longitudinal PT
	■ CBS1177180	Clayton St. Bridge Span 1&2 - Superstructure: Overhangs/Decking/Rebar	15	15	13-Jul-18	31-Jul-18	0			□ Clayton St. Bridge Span 1&2 - Superstructure: Overhangs/Decking/Rebar
	☐ CBS1177240	Clayton St. Bridge Span 1&2 - Superstructure: Bidwell dry run & Deck Pour	3	3	01-Aug-18	03-Aug-18	0			l Glayton St. Bridge Span 1&2 - Superstructure: Bidwellidry run & Deck Pour
										<u> </u>
	□ CBS1177060	Clayton St. Bridge - Abut 3: F/R/P North Approach Slab	4	4	04-Aug-18	09-Aug-18	4			1 Clavton St. Bridge - Abut 3: F/R/P North Approach Slab
	☐ CBS1177150	Clayton St. Bridge - Abut 1: F/R/P South Approach Slab	4	4	04-Aug-18	09-Aug-18	4			1 Clayton St. Bridge - Abut 1 F/R/P South Approach Slab
	☐ CBS1177250	Clayton St. Bridge Span 1&2 - Superstructure: F/R/P Sidewalk	4	4	04-Aug-18	09-Aug-18	0			1 Clayton;St.;Bridge;Span 1&2 - Superstructure::F/R/P Sidewalk;
	■ CBS1177190	Clayton St. Bridge Span 1&2 - Superstructure: Temp Barrier	1	1	10-Aug-18	10-Aug-18	0			I. Clayton St. Bridge Span 182 - Superstructure: Temp Barrier
	☐ CBS1177260	Clayton St. Bridge Span 1&2 - Superstructure: Waterproofing membrane	2	2	10-Aug-18	11-Aug-18	1			I Clayton St. Bridge Span 1&2 - Superstructure: Waterproofing membrane
	☐ CBS1182440	Clayton St. Bridge Span 1&2 - Superstructure: Striping / Complete Rdwy Ties-ins / Misc.	3	3	11-Aug-18	14-Aug-18	0			I Clayton;St.:Bridge;Span 1&2;-Superstructure::Striping / Complete; Rdwy Ties-ins / Misc.
	■ CBS1177270	Clayton St. Bridge Span 1&2 - Superstructure: Pave	1	1	12 Aug 19	13-Aug-18	1			:I: Clayton;St.;Bridge;Span 1&2;-Superstructure::Pave
	CBS1177270		0	0	13-Aug-16		1			Clayton, St., Bridge, Span 162, Superstructure: Bridge; Complete; Clayton, St., Bridge, Superstructure: Bridge; Complete;
		Clayton St. Bridge - Superstructure: Bridge Complete	249	249	04-Jun-18	14-Aug-18 19-Aug-19	302	111		▼ Clayton St. bridge - Superstructure . bridge Complete
	Stage 2	Filler Ot (Ota 000F F0 to Ota 0040 00)					302	111		
	,	Fillmore St - (Sta 2025+50 to Sta 2042+00)	48	48	03-Jun-19	19-Aug-19	15		 - - - - - - - - -	
	Columbine St. Bridge over		48	48		19-Aug-19	15			
	COL.WBS.0	Columbine St. & Bridge Closure over I-70	48	48	03-Jun-19	16-Aug-19	15			Columbine:St. & Bridge:Clasure lover I-70
	CBS1177350	Close Columbine St. Bridge	0	0	03-Jun-19*		15			
	CBS1177360	Open Columbine St. Bridge	0	0		19-Aug-19*	15			Mopen Columbine St. Bridge
	Substructure		25	25	03-Jun-19	03-Jul-19	18			
	CLY.WBS.SUB.0000	Construct Columbine St over I-70 Substructure	25	25	03-Jun-19	03-Jul-19	18			☐ Construct Columbine \$t over 1-70 Substructure
	Abutment 3		24	24	03-Jun-19	02-Jul-19	19			
	☐ CBS1176930	Columbine St. Bridge - Abut 3: Road Removal/Struct. Excavation (1st 10')	5	5	03-Jun-19	08-Jun-19	19			1 Columbine St. Bridge - Abut 3: Road Removal/Struct. Excavation (1st110")
	■ A3700	Temp Shoring @ Columbine St. Bridge - North Wall 2033+00 to 2032+50	2	2	10-Jun-19	11-Jun-19	19			l : Temp:Shoring @ Columbine St. Bridge - North Wall : 2033+00 to:2032+50
	TRN.SCNT.355	Drill Secant Piles North Wall - Columbine St. Bridge - 2032+00 to 2033+00	2	2	12-Jun-19	13-Jun-19	19			I Drill Secant Piles North Wall - Columbine St. Bridge - 2032+00 to 2033-00
	■ TRN.EX.3480	Excavate/Tiebacks to Subgrade - Columbine St. Bridge - 2033+00 to 2032+50	2	2	14-Jun-19	15-Jun-19	22			Excavate/Tiebacks to Subgrade - Columbine St. Bridge - 2033+00 to 2032+50
	TRN.SCNT.515	CSL Test & Approval North Wall - Clayton St Bridge -2040+50 to 2041+50	2	2	14-Jun-19	15-Jun-19	19			I. CSL Test:&Approval North Wall - Clayton St:Bridge:-2040+50;td 2041+50
	© CBS1176610	Columbine St. Bridge - Abut 3: F/R/P Abutment	6	6	17-Jun-19	24-Jun-19	19			IL Columbine St. Bridge - Abut 3: F/R/P Abutment
		1				_				······································
R	emaining Level of Effort Re	emaining Work	^	ITP 4	NI 70					A (COOT) O control 70
			CEN	IIK/	AL 70					© Central 70
									Í	Front Range
A	ctual Work ♦ M	lilestone		age 280 o filter: All						Mobility Group
			.,						ľ	

)	Activity Name	Orgl Dur	Rem Du	r Start	Finish	Total Float 20	2018 2019	2020 2021 2022 2023
■ CBS1176820	Columbine St. Bridge - Abut 3: Precast Conc. Wall Panel - Front Face	7	7	25-Jun-19	02-Jul-19	19	(I) Columb	oine St, Bridge - Abut 3: Precast Conc.:Wall Panel - Front Face
Pier 2		10	10	20-Jun-19	01-Jul-19	20		
☐ CBS1176540	Columbine St. Bridge - Pier 2: Drill Shafts	2	2	20-Jun-19	21-Jun-19	20	: : : : : : : : : : : : : : : : : : :	ine:St.:Bridge:-:Pier 2::Drill Shafts
TRN.SCNT.53	CSL Test & Approval Pier 2 - Clayton St Bridge -2040+50 to 2041+50	2	2	22-Jun-19	24-Jun-19	20	L CSLTe	st & Approval Pier 2 - Clayton St Bridge -2040+50 to 2041+50
ORDINATE OF THE PROPERTY OF TH								
■ CBS1176570	Columbine St. Bridge - Pier 2: F/R/P Pier Cap	6	6	25-Jun-19	01-Jul-19	20		oine St. Bridge - Pier 2: F/R/P:Pier Cap
Abutment 1		25	25	03-Jun-19	03-Jul-19	18		
■ A4630	Temp Shoring @ Columbine St. Bridge - South Wall 2033+00 to 2032+50	2	2	03-Jun-19	04-Jun-19	18	: : : : : : : : : : : : : : : : : ! : lemp Sh	noring @ Columbine St; Bridge - South Wall 2033+00 to 2032+50
□ CBS1176830	Columbias Ct. Dridge. About 4: Doord Demonstral (Obsert Function (4-14.0))		-	00 1 10	44 1 40	40	·	
GBS1176630	Columbine St. Bridge - Abut 1: Road Removal/Struct. Excavation (1st 10')	5	5	06-Jun-19	11-Jun-19	18	, , , , , , , , , , , , , , , , , , ,	ne St. Bridge - Abut 1: Road Removal/Struct. Excavation (1st:10)
TRN.SCNT.46	5 Drill Secant Piles South Wall - Columbine St. Bridge - 2032+00 to 2033+00	4	4	12-Jun-19	15-Jun-19	18	I Drill So	ant Piles South Wall - Columbine St. Bridge - 2032+00 to 2033-00
11111.50111.40	Drill Gecant Files Gouth Wall - Goldmone St. Bridge - 2002+00 to 2000+00	7	T	12-0011-13	13-0011-13	10	, , , , , , , , , , , , , , , , , , ,	
■ TRN.EX.3590	Excavate/Tiebacks to Subgrade - Columbine St. Bridge - 2033+00 to 2032+50	2	2	17-Jun-19	18-Jun-19	20	Excavat	re/Tiebacks to Subgrade - Columbine St. Bridge - 2033+00 to 2032+50
- 11	Zhouvato, Flobasito to Gasgitato Goldinisino Ga Zhago Zoochoo to Zoozhoo	_	_		10 00.11			3, 4994, 6, 6, 495, 496, 496, 496, 416, 416, 416, 416, 416, 416, 416, 41
TRN.SCNT.52	5 CSL Test & Approval South Wall - Clayton St Bridge -2040+50 to 2041+50	2	2	17-Jun-19	18-Jun-19	18	L CSL Tes	st & Approval South Wall - Clayton St Bridge -2040+50 to 2041-50
	, and the second of the second							
■ CBS1176700	Columbine St. Bridge - Abut 1: F/R/P Abutment	5	5	20-Jun-19	25-Jun-19	18	II Columb	nine St. Bridge - Abut 1: F/R/P Abutment
CBS1176810	Columbine St. Bridge - Abut 1: Precast Conc. Wall Panel - Front Face	7	7	26-Jun-19	03-Jul-19	18	(Columb	oine St. Bridge - Abut 1: Precast Conc. Wall Panel - Front Face
Superstructure Spa						15		
CBS1184745	Columbine St. Bridge - Abut 1: Structural Backfill Behind Abutment	2	2	25-Jun-19	26-Jun-19	55	l Columb	nine St.: Bridge -: Abut : 1: Structural Backfill Behind Abutment
CLY.WBS.SUP.00	00 Construct Columbine St. Bridge over I-70 Superstructure	43	43	25-Jun-19	19-Aug-19	18	Con	struct Columbine St. Bridge over I-70 Superstructure
☐ CBS1176740	Columbine St. Bridge - Abut 3: Structural Backfill Behind Abutment	2	2	26-Jun-19	27-Jun-19	54	I Columb	oine St. Bridge - Abut 3: Structural Backfill Behind Abutment
<u></u> CBS1176770	Columbine St. Bridge Span 2 - Set Girders & Brace	2	2	03-Jul-19	06-Jul-19	19		binė St. Bridgė Span 2:- Set Girders & Brace
<u></u> CBS1176910	Columbine St. Bridge Span 1 - Set Girders & Brace	2	2	06-Jul-19	08-Jul-19	18		binė St. Bridge Span 1:- Set Girders & Brade
■ CBS1182470	Columbine St. Bridge Span 1&2 - Superstructure: F/R/P Center Splice	5	5	09-Jul-19	13-Jul-19	18	i Collum	bine St. Bridge Span 1&2 - Superstructure: F/R/P Center Splice
☐ CBS1182480	Columbine St. Bridge Span 1&2 - Superstructure: Longitudinal PT	2	2	15-Jul-19	16-Jul-19	18	i i i i i i i i i i i i i i i i i i i	ıbine St. Bridge Span 1&2 - Superstructure: Longitudinal PT
☐ CBS1176780	Columbine St. Bridge Span 1&2 - Superstructure: Overhangs/Decking/Rebar	15	15	17-Jul-19	03-Aug-19	18		mbine St. Bridge Span 1&2 - Superstructure: Overhangs/Decking/Rebar
		_	_				! 	
TRN.390	Install Conduit/Casing into Columbine St Bridge	5	5	29-Jul-19	05-Aug-19	15		ll Conduit/Casing into Columbine St Bridge
■ CBS1176840	Columbine St. Bridge Span 1&2 - Superstructure: Bidwell dry run & Deck Pour	3	3	05-Aug-19	07-Aug-19	18	: ; ; ; ; ; ; ; ; ; ; ; ; ; ; ; ; ; ; ;	mbine St. Bridge Span 1&2 + Superstructure: Bidwell;dry;run & Deck Pour
- OPC4170000	Columbias Ct. Dridge. About 4: F/D/D Approach Clab	4		00 4 10	10 10 10		1 0-1	and the Cot Decident About 4. F/D/D Annua and Clabs
CBS1176660	Columbine St. Bridge - Abut 1: F/R/P Approach Slab	4	4	08-Aug-19		22		mbine St. Bridge - Abut 1::F/R/P Approach Slab
CBS1176750	Columbine St. Bridge - Abut 3: F/R/P Approach Slab	4	4	08-Aug-19		22		mbine St. Bridge - Abut 3: F/R/P Approach Slab
☐ CBS1176850	Columbine St. Bridge Span 1&2 - Superstructure: F/R/P Sidewalk	4	4	08-Aug-19	12-Aug-19	18		mbine St. Bridge Span 1&2 - Superstructure: F/R/P Sidewalk
CBS1176790	Columbine St. Bridge Span 1&2 - Superstructure: Temp Barrier	1	1	12 Aug 10	13-Aug-19	18	· · · · · · · · · · · · · · · · · · ·	mbine St. Bridge Span 1&2 - Superstructure: Temp Barrier
GB31176790	Columbine St. Bridge Span 182 - Superstructure. Temp Barrier	'	'	13-Aug-19	13-Aug-19	10		mbille St. Bildge Spati 182 - Superstructure, remp barner
CBS1176860	Columbine St. Bridge Span 1&2 - Superstructure: Waterproofing membrane	2	2	13-Aug-19	15-Aug-19	19	I Colu	mbine St. Bridge Span 1&2 - Superstructure: Waterproofing membrane
GB61176000	Columbine of Bridge opan raz Caperstructure: Waterprooning memorane		_	10 / lug 15	10 / 10 10	13		inibilities of Bridge Opar Fazz Capt stated a. Water probling in this table.
CBS1176890	Columbine St. Bridge Span 1&2 - Superstructure: Striping / Complete Rdwy	3	3	15-Aug-19	17-Aug-19	18	I Colu	ımbine St. Bridge Span 182 - Superstructure: Striping / Complete Rdwy Tie-ins / Misc.
0201170000	Tie-ins / Misc.			10 / 10	17 7tag 10	.0	90.0	
■ CBS1176870	Columbine St. Bridge Span 1&2 - Superstructure: Pave	1	1	16-Aug-19	16-Aug-19	19	i i i i i i i i i i i i i i i i i i i	mbline:St. Bridge:Span:1&2 - Superstructure: Pave
CBS1176800	Columbine St. Bridge - Superstructure: Bridge Complete	0	0		19-Aug-19	15		ımbine St. Bridge - Superstructure: Bridge Complete
	to Dahlia St (Sta 2042+00 to Sta 2085+00)	192	192	04-Jun-18	15-May-19	359	/- 1 - 1 - 1 - 1 - 1 - 1 - 1 - 1 - 1 - 1	
Steele/Vasquez St. Bri		74	74	11-Jun-18		292		
© CBS1177410	Shift Traffic to Temp Steele St./Vasquez Blvd. Detour	0	0	11-Jun-18	0.00.0	233	♦ Shift Traffic to Temp Steele St	/Vasquez Blvd Detqur
STL.WBS.0000	Construct Steele St./Vasquez Street Bridge over I-70	74	74	11-Jun-18	04-Oct-18	292		squez Street Bridge over II-70
CBS1177420	Open Steele St./Vasquez Street Bridge	0	0	3411 13	04-Oct-18	292	◆ Open Steele St./Vasqu	
Substructure	= p=== 0.0000 Oil Tadque Oil Oil Bridgo	38	38	_ 11-Jun-18	04-Oct-18 08-Aug-18	267	, , , , , , , , , , , , , , , , , , ,	TT TT TT TT TT TT TT TT TT TT TT TT TT
STL.WBS.SUB.00	000 Steele/Vasquez St. Substructure over I-70	38	38	11-Jun-18	08-Aug-18	267	Steele/Vasquez St. Substr	ucture over 1-70
Abutment 3	2.25.07 (4004002 04. 04004. 04011 170	32	32	11-Jun-18	30-Jul-18	273		
Abdtheft 3 CBS1136250	Steele/Vasquez St. Ph. 1 Stg. 1 - Abut 3: Shoring for Trench Exc.	6	6	11-Jun-18	18-Jun-18	233	Steele/Vascules St. Ph. 1 Stal	1 - Abut 3: Shoring for Trench Exc.
GB31130230	Stocio, vacquez et. 1 11. 1 otg. 1 - Abut o. Onoring for Helich Exc.			17-0011-10	10-0011-10	200	U Olegio, Vasquez Si. Fit. il Sigi	
☐ CBS1136280	Steele/Vasquez St. Ph. 1 Stg. 1 - Abut 3: Road Removal/Struct. Excavation	3	3	19-Jun-18	22-Jun-18	235	Steele/Washiliez St Ph 11 Std	. 1 - Abut 3: Road Rémoval/Struct. Excavation
GB31130280	Stocky radyudz St. 1 11. 1 Stg. 1 - Abut S. Hodu Hellioval/Struct. Excavation	3		13-0011-10	22-0011-10	200		
CBS1135950	Steele/Vasquez St. Ph. 1 Stg. 1 - Abut 3: Install Tangent Caissons	10	10	25-Jun-18	10-Jul-18	235	☐ Steele/Vasduled St. Ph. 1 St	g. 1: - Abut 3: Install Tangent Caissons
GB31133930	Gleeler Vasquez St. FTI. 1 Stg. 1 - Abut S. Ilistair langent Gaissons				10-00P 10	233	i diede wayuez du i i i i oli	g, ware notain tangent eared is
			1		1			· · · · · · · · · · · · · · · · · · ·
Remaining Level of Effort	Remaining Work	0 E	ITD	A 1 70				A coor Combined 70
Actual Level of Effort	Critical Remaining Work	CEN	NIK	AL 70				Ĉ ♥ Central 70
	5	Pa	age 281	of 399			Front Range	
Actual Work •	Milestone			Activities			Mobility Group	
							Widelinty Group	<u> </u>

	Activity Name	Orgl Dur	Tiom but	Start	Finish	Float 2017	2018 2019 2020 2021 2022 2023
CBS1135960	Steele/Vasquez St. Ph. 1 Stg. 1 - Abut 3: Structure Ex @ Abutment	1	1	11-Jul-18	11-Jul-18	235	
CBS1135970	Steele/Vasquez St. Ph. 1 Stg. 1 - Abut 3: F/R/P Abutment	5	5	12-Jul-18	19-Jul-18	239	II: Steele/Vasquez St. Ph. 1 Stg. 1 - Abut 3: F/R/P Abutment
GB01133370	Steele/ vasquez St. Fil. Folg. F - Abdi S. F/Fil/ Abdillient	3	3	12-001-10	13-3ul-10	239	B. Olecte 430402 Ot. 11. 1 Olg. 1 7 Aug. 0. 1 11. 1 Aug. 11.
CBS1135990	Steele/Vasquez St. Ph. 1 Stg. 1 - Abut 3: F/R/P Backwa ll/Wingwalls	5	5	20-Jul-18	26-Jul-18	275	It Steele/Vasquez:St. Ph.:1: Stg. 1 - Abut 3::F/R/P BackwallWingwalls
CBS1136170	Steele/Vasquez St. Ph. 1 Stg. 1 - Abut 3: Precast Conc. Wall Panel - Front Face	7	7	20-Jul-18	30-Jul-18	239	■ Steele/Vasquez;St.:Ph.; 1; Stg.:1:- Abut 3; Precast Conc. Wall Panel:- Front Face
GB31130170	Steele/ vasquez St. Fil. Folg. F - Abdt S. Fredast Sonic. Wairr and - Front Face	,	,	20-301-10	50-5ui-10	239	u otoele, vaaqueziat, ii., ii aya. ii r nouto, ii ekastoniat, valii tailei r ii oliti ace
Pier 2		16	16	12-Jul-18	03-Aug-18	235	
☐ CBS1178210	Steele/Vasquez St. Ph. 1 Stg. 1 - Pier 2: Structure Ex @ Abutment	2	2	12-Jul-18	13-Jul-18	235	: II Steele/Vasquez St. Ph. 1 Stg. 1 - Pier 2: Structure Ex @ Abutment
□ CBS1178180	Steele/Vasquez St. Ph. 1 Stg. 1 - Pier 2: Drill Shafts	3	3	16-Jul-18	19-Jul-18	235	II: Steele/Vasquez St. Ph. 1. Stg. 1 + Pier 2: Drill Shafts
CBS1178190	Steele/Vasquez St. Ph. 1 Stg. 1 - Pier 2: F/R/P Columns	4	4	20-Jul-18	25-Jul-18	235	Steele/Vasquez St. Ph.: 1 Stg. 1 - Pier 2: F/R/P Columns Steele/Vasquez St. Ph.: 1 Stg. 1 - Pier 2: F/R/P Columns
CBS1178200	Steele/Vasquez St. Ph. 1 Stg. 1 - Pier 2: F/R/P Pier Cap	7	7	26-Jul-18	03-Aug-18	235	Steele/Vasquez St. Ph. 1 Stg. 1 - Pier 2: F/R/P Pier Cap
Abutment 1	Oberland and Oberland Abeld Oberlands Treath Free	32	32	19-Jun-18	08-Aug-18	267	
CBS1178160	Steele/Vasquez St. Ph. 1 Stg. 1 - Abut 1: Shoring for Trench Exc.	6	6	19-Jun-18	27-Jun-18	233	II Steele/Vasquez;St. Ph.:1; Stg.:1 - Abut 1; Shpring;for Trench;Exc.
CBS1178170	Steele/Vasquez St. Ph. 1 Stg. 1 - Abut 1: Road Removal/Struct. Excavation	3	3	28-Jun-18	02-Jul-18	233	Steele/Vasquez;St.;Ph.; 1; Stg.:1;- Abut;1; Road Removal/Struct; Excavation
☐ CBS1178090	Steele/Vasquez St. Ph. 1 Stg. 1 - Abut 1: Install Tangent Caissons	10	10	03-Jul-18	19-Jul-18	233	Steele/Vasquez St. Ph. 1 Stg. 1 + Abut 1: Install Tangent Caissons
CBS1178100	Steele/Vasquez St. Ph. 1 Stg. 1 - Abut 1: Structure Ex @ Abutment	1	1	20-Jul-18	20-Jul-18	233	I: Steele/Vasquez St. Ph. 1 Stg. 1 + Abut 1: Structure Ex @: Abutment
	, ,						
CBS1178110	Steele/Vasquez St. Ph. 1 Stg. 1 - Abut 1: F/R/P Abutment	5	5	23-Jul-18	27-Jul-18	233	I Steele/Vasquez:St. Ph.:1: Stg. 1 - Abut 1::F/R/P Abutment
CBS1178120	Steele/Vasquez St. Ph. 1 Stg. 1 - Abut 1: F/R/P Backwall/Wingwalls	5	5	30-Jul-18	03-Aug-18	269	I Steele/Vasquez St. Ph. 1 Stg. 1;- Abut 1; F/R/P;BackwallWingwalls
0201170120	Clobby racquoz St. 1 II. 1 Stg. 1 7 Bat 1. 17101 Battina w 1 Ingilia is			00 001 10	00 / 10	200	
☐ CBS1178150	Steele/Vasquez St. Ph. 1 Stg. 1 - Abut 1: Precast Conc. Wall Panel - Front Face	7	7	30-Jul-18	08-Aug-18	233	I Steele/Vasquez \$t; Ph; 1 Stg.: 1; - Abut; 1; Precast; Conc.: Wall Panel; - Front Face
Superstructure		44	44	27-Jul-18	04-Oct-18	220	
CBS1136010	Steele/Vasquez St. Ph. 1 Stg. 1 - Abut 3: Structural Backfill Behind Abutment	3	3	27-Jul-18	31-Jul-18	275	I :Steele/Vasquez;St.:Ph.: 1: Stg.:1:- Abut 3: Structural;Backfill Behind Abutment
		_					
STL.WBS.SUP.0000	Steele/Vasquez St. Superstructure over I-70	44	44	27-Jul-18	04-Oct-18	239	Steele/Vasquez St.:Superstructure:over I-70
CBS1178130	Steele/Vasquez St. Ph. 1 Stg. 1 - Abut 1: Structural Backfill Behind Abutment	3	3	07-Aug-18	09-Aug-18	269	I Stèele/Vasquez St. Ph. 1 Stg. 1 - Abut 1: Structural Backfill Behind Abutment
CBS1136260	Steele/Vasquez St. Ph. 1 Stg. 1 - Spans 1 & 2: Set Girders & Brace	4	4	09-Aug-18	14-Aug-18	233	I Steele/Vasquez Stl. Ph. 1 Stg. 1 - Spans 1 & 2: Set Girders & Brace
	· · · ·						· · · · · · · · · · · · · · · · · · ·
■ CBS1178140	Steele/Vasquez St. Ph. 1 Stg. 1 - Abut 1: F/R/P Approach Slab	5	5	10-Aug-18	17-Aug-18	269	II Steele/Vasquez St. Ph. 1 Stg. 1 + Abut 1: F/R/P Approach Slab
CBS1136130	Steele/Vasquez St. Ph. 1 Stg. 1 - Spans 1 & 2: Superstructure:	15	15	16-Aug-18	07-Sep-18	233	Stéele/Vasquez St. Ph. 1 Stg. 1 - Spans 1 & 2: Superstructure: Overhands/Deckind/Relbar
0201100100	Overhangs/Decking/Rebar	10	10	10 Aug 10	07 CCP 10	200	
☐ CBS1136190	Steele/Vasquez St. Ph. 1 Stg. 1 - Spans 1 & 2: Superstructure: Bidwell dry run & Deck Pour	5	5	10-Sep-18	17-Sep-18	233	: Steele/Vasquez St. Ph. 1 Stg. 1 - Spans 1 & 2: Superstructure: Bidwell dry run & Deck Pour
☐ CBS1136020	Steele/Vasquez St. Ph. 1 Stg. 1 - Abut 3: F/R/P Approach Slab	5	5	19-Sep-18	25-Sep-18	246	II Stople//govers St. De. 11 Sta. 11 Mout 3: E/D/D Approach State
OBS1130020	Otobio, Vasquez Ot. 1 11. 1 Otg. 1 - Abut S. 1 / 11/1 Appl Odd 1 Sidb			19-0eh-10	20-0ch-10	240	. II. Steele/Vasquéz:St. Ph.:1: Stg.:1⊹ Abut 3::F/R/P Appròach Slab
■ CBS1136200	Steele/Vasquez St. Ph. 1 Stg. 1 - Span 1 & 2: Superstructure: Sidewalk	4	4	19-Sep-18	24-Sep-18	233	II. Steele/Vasquez St. Ph.:1.Stg. 1 - Span 1.& 2: Superstructure: Sidewalk
CBS1136140	Stoole/Apparez St. Dh. 1 Stg. 1 Coop. 1 9 2: Coperaturatura: Daidae Dail Tira- 7	5		25 Con 10	01 04 19	220	Charle March 147 Ct Dh 1 Ct 4 4 Charl 4 6 3 Charlette Heller Deliber D
<u></u> UDS1130140	Steele/Vasquez St. Ph. 1 Stg. 1 - Span 1 & 2: Superstructure: Bridge Rail Type 7	5	5	25-Sep-18	01-Oct-18	239	I Steele/Vasquéz St. Ph. 1 Stg.:1:- Span 1 & 2: Superstructure: Bridge Rail Type 7
CBS1136210	Steele/Vasquez St. Ph. 1 Stg. 1 - Span 1 & 2: Superstructure: Waterproofing	2	2	25-Sep-18	26-Sep-18	233	l Steele/Vasquez'St. Ph. 1 Stg. 1 - Span 1 & 2: Superstructure: Waterproofing membrane
— ODO4400000	membrane			07.0 - 10	04.0 : 140	100	
☐ CBS1136220	Steele/Vasquez St. Ph. 1 Stg. 1 - Span 1 & 2: Superstructure: Pave	2	2	27-Sep-18	01-Oct-18	169	l Steele/Vasquez St. Ph. 1 Stg.:1 - Span 1 & 2: Superstructure: Pave
■ CBS1136240	Steele/Vasquez St. Ph. 1 Stg. 1 - Span 1 & 2: Superstructure: Chain Link Fence	3	3	02-Oct-18	04-Oct-18	239	1 Steele/Vasquez St. Ph. 1 Stg. 1 - Spán 1 & 2: Superstructure: Chain Link Fénce on Bridge Rail
	on Bridge Rail		_				
CBS1136150	Steele/Vasquez St. Ph. 1 Stg. 1 - Complete	0	0 54	04-1-10-	04-Oct-18	239	. ♦ Steele/Vasquez St.:Ph.: 1 Stg.:1:- Complete
Cook St. over I-70 (All N. COOK.WBS.0000	Span & 1/2 S. Span) Construct Cook St. Bridge over I-70 (Cook St. Closure Period)	54 54	54 54	04-Jun-18 04-Jun-18	24-Aug-18 24-Aug-18	497 497	Construct Cook St.:Bridge; over:1-70 (Gook St. Closure Period)
	OSTITUTE OCON OF BINGE OVER 1770 (COOK OF CIUSUIE FEIIOU)	J-4	J-4	0 -1 -0011-10	277Aug-10	737	
COOK.MI.CLS.0000	Close Cook St.	0	0	04-Jun-18		497	◆ Close Cook St.:
COOK.MI.OPN.0000	Open Cook St. Bridge	0	0		24-Aug-18	497	◆ Open Cook St. Bridge
Substructure	00 Cook St Substructure over 170	19	19	04-Jun-18		511	Cobb St Substituting Study 170
COOK.WBS.SUB.000	00 Cook St. Substructure over I-70	19 15	19 15	04-Jun-18	29-Jun-18 25-Jun-18	511 501	Cook St. Substructure over I-70

◆ Milestone Actual Work

Page 282 of 399 TASK filter: All Activities



tivity ID Act	ivity Name	Orgl Dur	Rem Dur	Start	Finish	Total Float 2017	17 2018 2019 2020 2021 2022 2023 2024
CBS1178040 Co	ok St. Bridge - Abut 3: Road Removal/Struct Excavation	2	2	04-Jun-18	05-Jun-18	497	J Cook St. Bridge - Abut 3: Road Removal/Struct. Excavation
□ CBS1177810 Co	ok St. Bridge - Abut 3: Structure Ex@ Abutment	1	1	06-Jun-18	06-Jun-18	497	J : Cook St. Bridge ÷ Abut 3: Structure Ex.@ : Abutment:
	ok St. Bridge - Abut 3: F/R/P Abutment	5	5	07-Jun-18	13-Jun-18	501	1 Cook St. Bridge - Abut 3: F/R/P Abutment
□ CBS1177830 Co	ok St. Bridge - Abut 3: F/R/P Backwall/Wingwalls	5	5	14-Jun-18	21-Jun-18	503	III Cook/St.:Bridge:-'Abut 3: F/R/P Backwall/Wingwalls
	ok St. Bridge - Abut 3: Precast Conc. Wall Panel - Front Face	7	7	14-Jun-18	25-Jun-18	501	. II. Coφk St. Bridge - Abut 3. Precast Conc. Wall Panel - Front Face
Pier 2		16	16	07-Jun-18	29-Jun-18	497	
■ CBS1178080 Co	ok St. Bridge - Pier 2: Structure Ex @ Pier	1	1	07-Jun-18	07-Jun-18	497] Cook St. Bridge : Pier; 2; Structure; Ex;@ :Pier
□ CBS1177780 Co	ok St. Bridge - Pier 2: Drill Shafts	3	3	08-Jun-18	12-Jun-18	497	II. Cook St. Bridge - Pier 2: Drill Shafts
■ CBS1177790 Co	ok St. Bridge - Pier 2: F/R/P Columns	5	5	13-Jun-18	19-Jun-18	497	II. Cook St. Bridge - Pier 2: F/R/P Columns
□ CBS1177800 Co	ok St. Bridge - Pier 2: F/R/P Pier Cap	7	7	21-Jun-18	29-Jun-18	497	II Cook St∴Bridge - Pier 2: F/R/P Pier Cap
Abutment 1		17	17	04-Jun-18	27-Jun-18	513	
□ CBS1177970 Co	ok St. Bridge - Abut 1: Road Removal/Struct Excavation	2	2	04-Jun-18	05-Jun-18	515	I Cook St. Bridge - Abut 1: Road Removal/Struct. Excavation
□ CBS1177860 Co	ok St. Bridge - Abut 1: Structure Ex@ Abutment	1	1	08-Jun-18	08-Jun-18	513	Cook St. Bridge - Abut 1: Structure Ex.@ Abutment
□ CBS1177870 Co	ok St. Bridge - Abut 1: F/R/P Abutment	5	5	11-Jun-18	15-Jun-18	513	.10. Coqk St. Bridge - Abut 1: F/R/P Abutment
□ CBS1177880 Co	ok St. Bridge - Abut 1: F/R/P Backwall/Wingwalls	5	5	18-Jun-18	25-Jun-18	515	: II: Cook St.:Bridge:-:Abut:1: F/R/P:Backwall/Wingwalls
CBS1177950 Co	ok St. Bridge - Abut 1: Precast Conc. Wall Panel - Front Face	7	7	18-Jun-18	27-Jun-18	513	II. Cook St. Bridge - Abut 1: Precast Conc. Wall Pariel - Front Face
Superstructure		41	41	22-Jun-18	24- <u>Aug-18</u>	497	
	ok St. Bridge - Abut 3: Structural Backfill Behind Abutment	3	3	22-Jun-18	26-Jun-18	531	ll Cook St. Bridge - Abut 3: Structural Backfill Béhind Abutment
COOK.WBS.SUP.0000 Co	ok St. Superstructure over I-70	41	41	22-Jun-18	24-Aug-18	497	Cook St. Superstructure over I-70
	ok St. Bridge - Abut 1: Structural Backfill Behind Abutment	3	3	26-Jun-18	28-Jun-18	529	(Cook St. Bridge - Abut 1: Structural Backfill Behind Abutment
□ CBS1177910 Co	ok St. Bridge Span 1 -Set Girders & Brace	3	3	02-Jul-18	05-Jul-18	497	I Cook St. Bridge Span 1-Set Girders & Brace
	ok St. Bridge Span 1-3et Girders & Brace ok St. Bridge Span 1&2 - Superstructure: Overhangs/Decking/Rebar	15	15	09-Jul-18	30-Jul-18	497	ा Gook St; Bridge Span 1&2 - Superstructure: Overhangs/Decking/Rebar
GBS1178030 Co	ok St. Bridge Span 2 - Set Girders & Brace	2	2	09-Jul-18	10-Jul-18	508	;I. Çqok St. Bridge Span;2;-;Set Girders & Brace
	ok St. Bridge Span 1&2 - Set Gilders & Blace ok St. Bridge Span 1&2 - Superstructure: Bidwell dry run & Deck Pour	5	5	31-Jul-18	07-Aug-18	497	Cook St. Bridge Span 182 - Superstructure: Bidwell dry run & Deck Pour
□ CBS1177850 Co	ok St. Bridge - Abut 3: F/R/P North Approach Slab	4	4	08-Aug-18	13-Aug-18	505	II Cook St. Bridge - Abut 3: F/R/P North Approach Slab
	ok St. Bridge - Abut 1: F/R/P South Approach Slab	4	4	08-Aug-18	13-Aug-18	505	II Cook St. Bridge - Abut 1: F/R/P South Approach Slab
	ok St. Bridge Span 1&2 - Superstructure: F/R/P Sidewalk	4	4	08-Aug-18	13-Aug-18	497	Cook St. Bridge Span 1&2 - Superstructure: F/R/P Sidewalk
GB61177930	ok St. Blidge Spart 182 - Superstructure. 17171 Sidewalk	•	7	00-Aug-10	10-Aug-10	457	u Oook Ot. Dinge Opar rate - Ouperou bout e. 17171 Outowalk
☐ CBS1177930 Co	ok St. Bridge Span 1&2 - Superstructure: Bridge Rail Type 7	5	5	14-Aug-18	21-Aug-18	497	II: Cooki St. Bridge Span 1&2:- Superstructi⊎re: Bridge Rail Type 7
GBS1178000 Co	ok St. Bridge Span 1&2 - Superstructure: Waterproofing membrane	2	2	14-Aug-18	16-Aug-18	501	I. Cọok St. Bridge Spạn 1&2 Superstructurė: Waterproofing membrane
□ CBS1178010 Co	ok St. Bridge Span 1&2 - Superstructure: Pave	2	2	17-Aug-18	20-Aug-18	501	I. Cook St. Bridge Span 1&2 - Superstructure: Pave
	ok St. Bridge Span 1&2 - Superstructure: Chain Link Fence on Bridge Rail	3	3	22-Aug-18	24-Aug-18	497	l Cook St. Bridge Span 1&2 - Superstructure: Chain Link Fence on Bridge Rail
		_					
CBS1177940 Co	ok St. Bridge - Superstructure: Bridge Complete	0	0	00 lan 10	24-Aug-18	497	♦ Cook St. Bridge - Superstructure: Bridge Complete
	nstruct BNSF Railroad Bridge over I-70 (BNSF Line Closure Period)	59 59	59 59	28-Jan-19 28-Jan-19	15-May-19 15-May-19	359 359	Construct BNSF Railroad Bridge dver I-70 (BNSF Line:Cldsure Period)
	2007 2 10 10 10 10 10 10 10 10 10 10 10 10 10						
	se BNSF Railroad Bridge	0	0	28-Jan-19		329	♦ Close BNSF Railroad Bridge
	en BNSF Railroad Bridge	0	0	20 - 10 10	15-May-19	359	♦ Open BNSF Railroad Bridge
Substructure BNSE WRS SUB 0000 BN	SF Railroad Bridge Substructure over I-70	19	19 19	28-Jan-19 28-Jan-19	08-Mar-19 08-Mar-19	390	□ BNSF Railroad Bridge Substructure over 1-70
Abutment 3	Si Trailload Bridge Substructure over 1-70	15	15	28-Jan-19	28-Feb-19	394	Li piyai i talii pad Li juge awati uptipe pyet 1-70
	SF Railroad Bridge - Abut 3: Existing Rail Removal/Struct. Excavation	2	2	28-Jan-19	29-Jan-19	329	I. BNSF Railroad Bridge - Abut 3 : Existing Rail Removal/Struct. Excavation
☐ CBS1177520 BN	SF Railroad Bridge - Abut 3: Structure Ex @ Abutment	1	1	30-Jan-19	30-Jan-19	329	l BNSF Railroad Bridge, Abut 3: Structure Ex @: Abutment
G 000477500 PM	CC Dailyand Dridge Abut 2.5 /D/D Abut and	_		0E E-1-10	10 5-5-10	000	II DNOT Dational Daign Albinio T DID Albinion
	SF Railroad Bridge - Abut 3: F/R/P Abutment SF Railroad Bridge - Abut 3: F/R/P Backwall/Wingwalls	5	5 5	05-Feb-19 14-Feb-19	12-Feb-19 26-Feb-19	333	1 BNSF Railroad Bridge - Abut 3 : F/R/P Abutment 1 BNSF Railroad Bridge - Abut 3 : F/R/P Backwall/Wingwalls
GBS1177340 BIN	SF Hall oad Bridge - Abut 3. F/h/F backwall/Willigwalls	5	5	14-Feb-19	26-Feb-19	335	u binor railiuau biluge⊹ Abu 3.r/m/r backwall/wingwalls
■ CBS1177670 BN	SF Railroad Bridge - Abut 3: Precast Conc. Wall Panel - Front Face	7	7	14-Feb-19	28-Feb-19	333	☐ BNSF Railr¢ad Bridge:- Abut 3 : Precast Cond. Wall Panel - Front Face
☐ CBS1177550 BN	SF Railroad Bridge - Abut 3: Structural Backfill Behind Abutment	2	2	27-Feb-19	28-Feb-19	394	I BNSF 'Railróad Bridge'- Abut 3∶Structural Backfill Behind Abutment
Pier 2		16	16	05-Feb-19	08-Mar-19	329	
	sing Work	<u>'</u>		<u>'</u>			
· ·	ning Work	CEN	ITR/	AL 70			© Central 70
	Actual Level of Enort Childan Remaining Work						Front Range
Actual Work ◆ Mileston		age 283 o	Activities			Mobility Group	
		IAON	or. All	, 1011111103			

Control Process Proc		Activity Name	Orgi Dui	Rem Dur	Start	Finish	Total Float 2017	2018 2019 2020 2021 2022
CREATIFACE Mode Related Rodge - Place 2 Field Tourner 1	☐ CBS1178070	BNSF Railroad Bridge - Pier 2: Excavate for Pier Construction	1	1	05-Feb-19	05-Feb-19		
COST-1700	■ CBS1177490	BNSF Railroad Bridge - Pier 2: Drill Shafts	3	3	06-Feb-19	11-Feb-19	329	II BNSF Rajlroad Bridoe - Pier 2: Drill Shafts
DRS TABLE		Ţ	-	_				
CRESTITION UNIVERSAL PROVIDED IN THE PROVIDED BY AND AND AND AND AND AND AND AND AND AND	■ CBS1177510	BNSF Railroad Bridge - Pier 2: F/R/P Pier Cap	7	7	26-Feb-19	08-Mar-19	329	BNSF:Rallroad Bridge - Pier 2:F/R/P Pier Cap
CRESTITION RISP Rational Ricigs About 1: Shibura in right Approach 1 1 CR-Rich 10 OR-Pain 0 Shib 1 Shib Philanol Ricigs About 1: PRP Additional Project About 1 PRP Additional P	Abutment 1		17	17	28-Jan-19	05-Mar-19	392	
CBS117750 SISP Flatted Didge - Abu 1 Fift Assert S S CoFe-10 10-Fe-13 344 B SISP Estand Didge - Abu 1 Fift Assert CBS117750 SISP Flatted Ridge - Abu 1 Fift Assert S S CoFe-10 10-Fe-13 344 B SISP Flatted Didge - Abu 1 Fift Assert CBS117750 SISP Flatted Ridge - Abu 1 Fift Assert	CBS1177680	BNSF Railroad Bridge - Abut 1: Existing Rail Removal/Struct. Excavation	2	2	28-Jan-19	29-Jan-19	348	(⊟BNSF Railroad Bridge - Abut 1 Existing Rail Removal/Strud. Excavation
CSS117790 INSER Places Regs. And I FART Related Williams TAPE Places Core. Not Place re. Not Place Co	CBS1177570	BNSF Railroad Bridge - Abut 1: Structure Ex @ Abutment	1	1	06-Feb-19	06-Feb-19	346	;I. BNSF Rajlroad Bridge -'Albut;1; \$trudure;Ex.@ 'Albutment
CRESTITION PRISE Patrices (Rings - Aut. Familiar Authorises 7 7 7 7 7 7 7 7 7	CBS1177580	BNSE Bailroad Bridge - Abut 1 · F/B/P Abutment	5	5	08-Feb-19	18-Feb-19	346	II. BNSE Bailroad Bridge - Abut 1 · E/B/P Abutment
CRESTITATION CRES			-	-				
CRESTYTATION NRSS Patriced Serge, Abart 1 Streamlisquel Richard Abument 2								
Controlled States 1.2 Controlled Briggs Abstract Face	CBS1177660	BNSF Railroad Bridge - Abut 1: Precast Conc. Wall Panel - Front Face	7	7	20-Feb-19	05-Mar-19	346	🗓 BNSF:Railroad Bridge - Abut 1 Precast Con c. Wall Panel - Front Face
CSS1177300 NoF Fairward Drings - Aut a 2-F.F.P North Agrocant State 4	CBS1177600	BNSF Railroad Bridge - Abut 1: Structural Backfill Behind Abutment	2	2	01-Mar-19	05-Mar-19	392	I BNSF:Railroad:Bridge - Abut:1∶Structural Backfill Behind Abutment
DISTITUTION DISTITUTION	Superstructure Spans	s 1 & 2	39	39	01-Mar-19	07-Mav-19	359	
CRESTITATIO BMSF Rational Bridge Stant 1 - FMF South Agrorated Stable 4 4 0.6 Mart 19 12 Mart 19 326 CRESTITATION BMSF Rational Bridge Stant 1 - Girden's & Ballard Plate 15 15 11 Mart 19 0.3 Apr 19 326 CRESTITATION BMSF Rational Bridge Stant 2 - Girden's & Ballard Plate 15 15 15 11 Mart 19 0.3 Apr 19 326 CRESTITATION BMSF Rational Bridge Stant 2 - Superstructure: Wildertroording marborate 5 5 0.1 May 19 0.3 Apr 19 326 CRESTITATION BMSF Rational Bridge Stant 32 - Superstructure: Wildertroording marborate 5 5 0.1 May 19 0.3 Apr 19 326 CRESTITATION BMSF Rational Bridge Stant 32 - Superstructure: Wildertroording marborate 0.0 0.0 0.3 Apr 19 326 CRESTITATION BMSF Rational Bridge Stant 32 - Superstructure: Wildertroording marborate 0.0 0.0 0.3 Apr 19 326 CRESTITATION BMSF Rational Bridge Stant 32 - Superstructure: Wildertroording marborate 0.0	_			4			394	II : BNSF: Railroad Bridge -:Abut:3: F/R/P:North Approach Slab
CBS117700 RNSF Rainwald Bridge Span 1 Grater's & Balliane Place 15 15 11 Mar-19 326 1 RNSF Rainwald Bridge Span 1 Grater's & Balliane Place 15 15 11 Mar-19 324 18 329 18 RNSF Rainwald Bridge Span 1 Grater's & Balliane Place 15 15 11 Mar-19 324 18 RNSF Rainwald Bridge Span 1 Grater's & Balliane Place 15 15 11 Mar-19 324 329 18 RNSF Rainwald Bridge Span 1 Grater's & Balliane Place 15 15 11 Mar-19 324 329 18 RNSF Rainwald Bridge Span 1 Grater's & Balliane Place 15 15 11 Mar-19 324 329 18 RNSF Rainwald Bridge Span 1 Grater's Asiliane Place 18	BNSE WBS SUP000	00 BNSF Bailroad Bridge, Superstructure over I-70	39	39	01-Mar-19	07-May-19	359	BNSF Bailroad Bridge Superstructure over 1-70
CRS1177740 BNSF Rankoad Exiging Span 12 - Griders & Ballster Playe 15 15 0.4 Apr 19 0.7 Abr 19			_			,		
CBS1177740 BNSF Rational Fraging Span 2. Circlers & Ballet Plule 15 15 0.4 Apr. 19 0.50 1 SNSF Flational Fraging Span 3.2 Circlers & Ballet Plule 1 SNSF Flational Gring Span 182 - Supertructure: Charal Link Feroe on Bridge 1 SNSF Flational Gring Span 182 - Supertructure: Charal Link Feroe on Bridge 1 SNSF Flational Gring Span 182 - Supertructure: Charal Link Feroe on Bridge 1 SNSF Flational Gring Span 182 - Supertructure: Charal Link Feroe on Bridge 1 SNSF Flational Gring Span 182 - Supertructure: Charal Link Feroe on Bridge 1 SNSF Flational Gring Span 182 - Supertructure: Charal Link Feroe on Bridge 1 SNSF Flational Gring Span 182 - Supertructure: Charal Link Feroe on Bridge 1 SNSF Flational Gring Span 182 - Supertructure: Charal Link Feroe on Bridge 1 SNSF Flational Gring Span 182 - Supertructure: Charal Link Feroe on Bridge 1 SNSF Flational Gring Span 182 - Supertructure: Charal Link Feroe on Bridge 1 SNSF Flational Gring Span 182 - Supertructure: Charal Link Feroe on Bridge 1 SNSF Flational Gring Span 182 - Supertructure: Charal Link Feroe on Bridge 1 SNSF Flational Gring Span 182 - Supertructure: Charal Link Feroe on Bridge 1 SNSF Flational Gring Span 182 - Supertructure: Charal Link Feroe on Bridge 1 SNSF Flational Gring Span 182 - Supertructure: Charal Link Feroe on Bridge 1 SNSF Flational Gring Span 182 - Supertructure: Charal Link Feroe on Bridge 1 SNSF Flational Gring Span 182 - Supertructure: Charal Link Feroe on Bridge 1 SNSF Flational Gring Span 182 - Supertructure: Charal Link Feroe on Bridge 1 SNSF Flational Gring Span 182 - Supertructure: Charal Link Feroe on Bridge 1 SNSF Flational Gring Span 182 - Supertructure: Charal Link Feroe on Bridge 1 SNSF Flational Gring Span 182 - Supertructure: Charal Link Feroe on Bridge 1 SNSF Flational Gring Span 182 - Supertructure: Charal Link Feroe on Bridge 1 SNSF Flational Gring Span 182 - Supertructure: Charal Link Feroe on Bridge 1 SNSF Flation	■ CBS1177620	BNSF Railroad Bridge Span 1 - Girders & Ballast Plate	15	15	11-Mar-19	03-Apr-19	329	□ BNSF Railroad Bridge Span 1 - Girders & Ballast Plate
CBS1177700 DNSF Flatnoad Bridge Span 182 - Superstructure: Waterpooring membrane S S O1-May-19 O3-May-19 O3-May		0 1	_		04-Apr-19	· ·		
CBS117760 NNF Flational Bridge - Superstructure: Bridge Complete 0 0 0 0 0 0 0 0 0	■ CBS1177710	BNSF Railroad Bridge Span 1&2 - Superstructure: Waterproofing membrane	5	5	01-May-19	07-May-19	359	BNSF Railroad Bridge Span 1&2 - Superstructure: Waterproofing membrane
Montroe St. Bridge over 1-70 (All N. Span & 1/2 S. Span) ■ CBS1177400 Bigin Montroe St. Bridge over 1-70 (Montroe St. Closure Period) ■ CBS1177400 Montroe St. Bridge Complete ■ CBS1177400 Montroe St. Bridge Complete ■ CBS1177400 Montroe St. Bridge Complete ■ CBS1177400 Montroe St. Bridge Complete ■ CBS117740 Montroe St. Bridge Complete ■ CBS117400 Montroe St. Bridge Complete ■ CBS117400 Montroe St. Bridge Complete ■ CBS117400 Montroe St. Bridge Complete ■ CBS117400 Montroe St. Bridge Complete ■ CBS117400 Montroe St. Bridge Complete ■ CBS117400 Montroe St. Bridge Complete ■ CBS117400 Montroe St. Bridge Complete ■ CBS117400 Montroe St. Bridge Complete ■ CBS117400 Montroe St. Bridge Complete ■ CBS117400 Montroe St. Bridge Complete ■ CBS117400 Montroe St. Bridge Complete ■ CBS117400 Montroe St. Bridge Complete ■ CBS117400 Montroe St. Bridge Complete ■ CBS117400 Montroe St. Bridge Complete ■ CBS117400 Montroe St. Bridge Complete ■ CBS117400 Montroe St. Bridge Abut St. Bridge Complete ■ CBS117400 Montroe St. Bridge Abut St. Bridge Complete ■ CBS117400 Montroe St. Bridge Abut St. Bridge Complete ■ CBS117400 Montroe St. Bridge Abut St. Bridge Complete ■ CBS117400 Montroe St. Bridge Abut St. Bridge Complete ■ CBS117400 Montroe St. Bridge Abut St. Bridge Complete ■ CBS117400 Montroe St. Bridge Abut St. Bridge Complete ■ CBS117400 Montroe St. Bridge Abut St. Bridge Complete ■ CBS117400 Montroe St. Bridge Abut St. Bridge Complete ■ CBS117400 Montroe St. Bridge Abut St. Bridge Complete ■ CBS117400 Montroe St. Bridge Abut St. Bridge Complete ■ CBS117400 Montroe St. Bridge Abut St. Bridge Complete ■ CBS117400 Montroe St. Bridge Abut St. Bridge Complete ■ CBS117400 Montroe St. Bridge Abut St. Bridge Complete ■ CBS117400 Montroe St. Bridge Abut St. Bridge Complete ■ CBS117400 Montroe St. Bridge Abut St. Bridge Abut St. Bridge Abut St. Bridge Abut St. Bridge Abut St. Bridge Abut St. Bridge Abut St. Bridge Abut St. Bridge Abut St. Bridge Abut St. Bridge Abut St. Bridge Abut St. Bridge Abut St	■ CBS1177730	BNSF Railroad Bridge Span 1&2 - Superstructure: Chain Link Fence on Bridge	3	3	01-May-19	03-May-19	361	l BNSF Railroad Bridge Span 1&2⊹ Superstructure∷ Chain Link Fence on Bridge F
Morrow St. Bridge over 170 (All N. Span & 1/2 S. Span) GRS1177480 GRS1177490 GRS117490 GRS117490 GRS117490 GRS117490 GRS117490 GRS117490 GRS117490 GRS117490 GRS117490 GRS1187490 GRS118	CBS1177650	Rail RNSF Railroad Bridge - Superstructure: Bridge Complete	0	0		07-May-19	359	♣ BNSF Bailroad Bridge - Superstructure: Bridge Complete
Selection Sele					06-Jun-18			▼ Jino) Trailivad Dribge Juparstructure, Dribge Complete
CRESTITATION Montroon St. Bridge Complete O O O O O O O O O								Construct:Monroe St. Bridge over I-70 (Monroe St. Closure Period)
Substructure Substructure over I-70 S4 S4 Schunt II Sc	■ CBS1177480	Begin Monroe St. Bridge	0	0	06-Jun-18		30	♦ Begin Monroe St. Bridge
MRW WISS SUB 0000 Monroe St. Substructure over I-70 54 54 06-Jun-18 28-Aug-18 88 32 32 09-Jun-18 52-Jul-18 52 32 32 09-Jun-18 52 32 32 09-Jun-18 30 32 32 32 32 32 32 32	CBS1177470	Monroe St. Bridge Complete	0	0		01-Nov-18	56	◆ Monroe St. Bridge Complete
Abdument 3 32 06-but 16 25-but 18 52	Substructure						88	
□ CBS1160900 Monroe St. Bridge - Abut 3: Storing for Trench Exc. □ CBS1161790 Monroe St. Bridge - Abut 3: Road Removal/Studt. Excavation 3 3 14-Jun-18 18-Jun-18 30 1 Monroe St. Bridge - Abut 3: Road Removal/Studt. Excavation 3 3 14-Jun-18 18-Jun-18 30 1 Monroe St. Bridge - Abut 3: Road Removal/Studt. Excavation 1 10 19-Jun-18 52 1 Monroe St. Bridge - Abut 3: Install Tangent Caissons 5 10 10 10 Jun-18 52 1 Monroe St. Bridge - Abut 3: Install Tangent Caissons 5 10 10 Jun-18 52 1 Monroe St. Bridge - Abut 3: Install Tangent Caissons 5 10 Jun-18 52 1 Monroe St. Bridge - Abut 3: Install Tangent Caissons 5 10 Jun-18 52 1 Monroe St. Bridge - Abut 3: Install Tangent Caissons 5 10 Jun-18 52 1 Monroe St. Bridge - Abut 3: Install Tangent Caissons 5 10 Jun-18 52 1 Monroe St. Bridge - Abut 3: Install Tangent Caissons 5 10 Jun-18 52 1 Monroe St. Bridge - Abut 3: Install Tangent Caissons 5 10 Jun-18 52 1 Monroe St. Bridge - Abut 3: Install Tangent Caissons 5 10 Jun-18 52 1 Monroe St. Bridge - Abut 3: Install Tangent Caissons 5 10 Jun-18 52 1 Monroe St. Bridge - Abut 3: Install Tangent Caissons 5 10 Jun-18 52 1 Monroe St. Bridge - Abut 3: Install Tangent Caissons 5 10 Jun-18 52 1 Monroe St. Bridge - Abut 3: Prevait Conc. Wall Panel - Front Face 5 10 Jun-18 52 1 Monroe St. Bridge - Abut 3: Prevait Conc. Wall Panel - Front Face 5 10 Jun-18 52 1 Monroe St. Bridge - Per 2: Excavate down to middle pier/Access/Dewatering 1 12 12 20-Jul-18 10 Jun-18 10 Ju	_	Monroe St. Substructure over I-70					88	Monroe St. Substructure over 1-70
CBS1161190 Monroe St. Bridge - Abut 3: Road Removal/Struct. Excavation 3 3 14-Jun-18 18-Jun-18 30 1 Monroe St. Bridge - Abut 3: Install Tangent Caissons 10 10 10 19-Jun-18 03-Jul-18 52 1 Monroe St. Bridge - Abut 3: Install Tangent Caissons 10 10 10 19-Jun-18 05-Jul-18 52 1 Monroe St. Bridge - Abut 3: Install Tangent Caissons 10 10 10 19-Jun-18 52 1 Monroe St. Bridge - Abut 3: First Polar Ex@ Abutment 11 1 10-Jul-18 52 1 Monroe St. Bridge - Abut 3: First Polar Ex@ Abutment 15 5 5 09-Jul-18 13-Jul-18 52 1 Monroe St. Bridge - Abut 3: First Polar Ex@ Abutment 15 5 5 09-Jul-18 13-Jul-18 52 1 Monroe St. Bridge - Abut 3: First Polar Ex@ Abutment 15 5 5 16-Jul-18 23-Jul-18 54 1 Monroe St. Bridge - Abut 3: First Polar Ex@ Abutment 15 5 5 16-Jul-18 23-Jul-18 54 1 Monroe St. Bridge - Abut 3: First Polar Ex@ Abutment 15 5 5 16-Jul-18 25-Jul-18 52 1 Monroe St. Bridge - Abut 3: First Polar Ex@ Abutment 15 5 5 16-Jul-18 25-Jul-18 52 1 Monroe St. Bridge - Abut 3: First Polar Ex@ Abutment 15 5 5 16-Jul-18 25-Jul-18 52 1 Monroe St. Bridge - Abut 3: First Polar Ex@ Abutment 15 5 5 16-Jul-18 25-Jul-18 52 1 Monroe St. Bridge - Abut 3: First Polar Ex@ Abutment 15 5 5 16-Jul-18 25-Jul-18 52 1 Monroe St. Bridge - Abut 3: First Polar Ex@ Abutment 15 1 1 Jul-18 17-Aug-18 30 1 Monroe St. Bridge - Pier 2: Excavate down to middle pler/Abdess/Dewatering 15 1 Monroe St. Bridge - Pier 2: Excavate down to middle pler/Abdess/Dewatering 15 1 Monroe St. Bridge - Pier 2: First Polar Ex@ Abutment 15 1 Monroe St. Bridge - Pier 2: First Polar Ex@ Abutment 15 1 Monroe St. Bridge - Pier 2: First Polar Ex@ Abutment 15 1 Monroe St. Bridge - Abut 1: Road Removal/Struct. Excavation 15 1 Monroe St. Bridge - Abut 1: Install Tangent Caissons 10 10 25-Jun-18 30 1 Monroe St. Bridge - Abut 1: Install Tangent Caissons 10 Monroe St. Bridge - Abut 1: Install Tangent Caissons 10 Monroe St. Bridge - Abut 1: Install Tangent Caissons 10 Monroe St. Bridge - Abut 1: Install Tangent Caissons 10 Monroe St. Bridge - Abut 1: Install Tangent Caissons 10 Monroe St. Bridge - A							52	
CBS1161110 Monroe St. Bridge - Abut 3: Install Tangent Caissons □ CBS1161140 Monroe St. Bridge - Abut 3: Structure Ex. Abutment □ CBS1161150 Monroe St. Bridge - Abut 3: Structure Ex. Abutment □ CBS1161160 Monroe St. Bridge - Abut 3: Structure Ex. Abutment □ CBS1161170 Monroe St. Bridge - Abut 3: FIRP Abutment □ CBS1161180 Monroe St. Bridge - Abut 3: FIRP Abutment □ CBS1161190 Monroe St. Bridge - Abut 3: FIRP Abutment □ CBS1161190 Monroe St. Bridge - Abut 3: FIRP Abutment □ CBS1161190 Monroe St. Bridge - Abut 3: FIRP Abutment □ CBS1161190 Monroe St. Bridge - Abut 3: FIRP Abutment □ CBS1161190 Monroe St. Bridge - Abut 3: FIRP Abutment □ CBS1161190 Monroe St. Bridge - Abut 3: FIRP Abutment □ CBS1161190 Monroe St. Bridge - Abut 3: FIRP Abutment □ CBS1161190 Monroe St. Bridge - Pier 2: Excavate down to middle pier/Access/Dewatering □ CBS1161110 Monroe St. Bridge - Pier 2: Excavate down to middle pier/Access/Dewatering □ CBS1161190 Monroe St. Bridge - Pier 2: Drill Shafts □ CBS1161190 Monroe St. Bridge - Pier 2: Drill Shafts □ CBS1161190 Monroe St. Bridge - Pier 2: FiRP Columns □ CBS1161110 Monroe St. Bridge - Pier 2: FiRP Columns □ CBS1161210 Monroe St. Bridge - Pier 2: FiRP Columns □ CBS1161210 Monroe St. Bridge - Pier 2: FiRP Columns □ CBS1161210 Monroe St. Bridge - Pier 2: FiRP Columns □ CBS1161100 Monroe St. Bridge - Pier 2: FiRP Columns □ CBS1161100 Monroe St. Bridge - Abut 1: Road Removal/Struct. Excavation □ CBS1161000 Monroe St. Bridge - Abut 1: Install Tangent Caissons □ CBS1161000 Monroe St. Bridge - Abut 1: Install Tangent Caissons □ CBS1161000 Monroe St. Bridge - Abut 1: Install Tangent Caissons □ CBS1161000 Monroe St. Bridge - Abut 1: Install Tangent Caissons □ CBS1161000 Monroe St. Bridge - Abut 1: Install Tangent Caissons □ CBS1161000 Monroe St. Bridge - Abut 1: Install Tangent Caissons □ CBS1161000 Monroe St. Bridge - Abut 1: Install Tangent Caissons □ CBS1161000 Monroe St. Bridge - Abut 1: Install Tangent Caissons □ CBS1161000 Monroe St. Bridge - Abut 1: Install T			_	-			30	
© CBS1161140 Monroe St. Bridge - Abut 3: Structure Ex.@ Abutment 1 1 05-Jul-18 05-Jul	□ CBS1161790	Monroe St. Bridge - Abut 3: Hoad Removal/Struct. Excavation	3	3	14-Jun-18	18-Jun-18	30	I Monroe St. Brioge - Abut 3: Hoad Removal/Struct. Excavation
© CBS1161150 Monroe St. Bridge - Abut 3: F/R/P Abutment 5 5 5 09-Jul-18 13-Jul-18 52 I Monroe St. Bridge - Abut 3: F/R/P Backwall/Wingwalls 5 5 5 16-Jul-18 29-Jul-18 54 II Monroe St. Bridge - Abut 3: F/R/P Backwall/Wingwalls 5 5 5 16-Jul-18 29-Jul-18 54 II Monroe St. Bridge - Abut 3: F/R/P Backwall/Wingwalls 5 5 5 16-Jul-18 29-Jul-18 52 II Monroe St. Bridge - Abut 3: F/R/P Backwall/Wingwalls 6 II Monroe St. Bridge - Abut 3: Pecast Conc. Wall Panel - Front Face 7 7 7 16-Jul-18 29-Jul-18 30 II Monroe St. Bridge - Pier 2: Excavate down to middle pier/Access/Dewatering 12 12 20-Jul-18 07-Aug-18 30 II Monroe St. Bridge - Pier 2: Excavate down to middle pier/Access/Dewatering 12 12 20-Jul-18 07-Aug-18 30 II Monroe St. Bridge - Pier 2: F/R/P Columns 4 4 13-Aug-18 17-Aug-18 30 II Monroe St. Bridge - Pier 2: F/R/P Columns 4 4 13-Aug-18 17-Aug-18 30 II Monroe St. Bridge - Pier 2: F/R/P Columns 26 26 19-Jun-18 30 II Monroe St. Bridge - Pier 2: F/R/P Pier Cap 7 7 7 20-Aug-18 30 II Monroe St. Bridge - Pier 2: F/R/P Pier Cap 19-Jun-18 30 II Monroe St. Bridge - Pier 2: F/R/P Pier Cap 19-Jun-18 30 II Monroe St. Bridge - Pier 2: F/R/P Pier Cap 19-Jun-18 30 II Monroe St. Bridge - Pier 2: F/R/P Pier Cap 19-Jun-18 30 II Monroe St. Bridge - Pier 2: F/R/P Pier Cap 19-Jun-18 30 II Monroe St. Bridge - Pier 2: F/R/P Pier Cap 19-Jun-18 30 II Monroe St. Bridge - Pier 2: F/R/P Pier Cap 19-Jun-18 30 II Monroe St. Bridge - Pier 2: F/R/P Pier Cap 19-Jun-18 30 II Monroe St. Bridge - Pier 2: F/R/P Pier Cap 19-Jun-18 30 II Monroe St. Bridge - Pier 2: F/R/P Pier Cap 19-Jun-18 30 II Monroe St. Bridge - Pier 2: F/R/P Pier Cap 19-Jun-18 30 II Monroe St. Bridge - Pier 2: F/R/P Pier Cap 19-Jun-18 30 II Monroe St. Bridge - Pier 2: F/R/P Pier Cap 19-Jun-18 30 II Monroe St. Bridge - Pier 2: F/R/P Pier Cap 19-Jun-18 30 II Monroe St. Bridge - Pier 2: F/R/P Pier Cap 19-Jun-18 30 II Monroe St. Bridge - Pier 2: F/R/P Pier Cap 19-Jun-18 30 II Monroe St. Bridge - Pier 2: F/R/P Pier Cap 19-Jun-18 30 II Monroe St. Bridge - Pier 2: F/R/P Pier Cap 19-Jun-18 30 II	■ CBS1161110	Monroe St. Bridge - Abut 3: Install Tangent Caissons	10	10	19-Jun-18	03-Jul-18	52	□ Monroe St. Bridge - Abut 3: Install Tangent Caissons
© CBS1161180 Monroe St. Bridge - Abut 3: F/R/P Backwall/Wingwalls 5 5 16-Jul-18 23-Jul-18 54	■ CBS1161140	Monroe St. Bridge - Abut 3: Structure Ex@ Abutment	1	1	05-Jul-18	05-Jul-18	52	I Monroe St. Bridge - Abut 3: Structure Ex.@ Abutment
CBS1161190 Monroe St. Bridge - Abut 3: Precast Conc. Wall Panel - Front Face 7 7 16-Jul-18 25-Jul-18 52 IB Monroe St. Bridge - Abut 3: Precast Conc. Wall Panel - Front Face Pier 2 26 26 20-Jul-18 28-Aug-18 30 CBS11611140 Monroe St. Bridge - Pier 2: Excavate down to middle pier/Access/Dewatering 12 12 20-Jul-18 07-Aug-18 30 CBS1161130 Monroe St. Bridge - Pier 2: Drill Shafts 3 3 08-Aug-18 10-Aug-18 30 CBS1161170 Monroe St. Bridge - Pier 2: F/R/P Columns 4 4 13-Aug-18 17-Aug-18 30 CBS1161210 Monroe St. Bridge - Pier 2: F/R/P Pier Cap 7 7 20-Aug-18 30 Abuttment 1 Monroe St. Bridge - Pier 2: F/R/P Pier Cap 7 7 20-Aug-18 30 CBS1160910 Monroe St. Bridge - Abut 1: Road Removal/Struct. Excavation 3 3 19-Jun-18 20-Jun-18 30 CBS1161000 Monroe St. Bridge - Abut 1: Install Tangent Caissons 10 10 25-Jun-18 30 CBS116	CBS1161150	Monroe St. Bridge - Abut 3: F/R/P Abutment	5	5	09-Jul-18	13-Jul-18	52	
Pier 2		-		5	16-Jul-18	23-Jul-18	54	
CBS116H1140 Monroe St. Bridge - Pier 2: Excavate down to middle pier/Access/Dewatering 12 12 20-Jul-18 07-Aug-18 30	CBS1161190	Monroe St. Bridge - Abut 3: Precast Conc. Wall Panel - Front Face	7	7	16-Jul-18	25-Jul-18	52	II Monroe St. Bridge + Abut 3: Precast Conc.:Wall:Panel + Front Face:
□ CBS1161130 Monroe St. Bridge - Pier 2: Drill Shafts 3 3 3 08-Aug-18 10-Aug-18 30 1 Monroe St. Bridge - Pier 2: Drill Shafts 3 1 1 Monroe St. Bridge - Pier 2: Drill Shafts 3 1 1 Monroe St. Bridge - Pier 2: F/R/P Columns 4 4 4 13-Aug-18 17-Aug-18 30 1 Monroe St. Bridge - Pier 2: F/R/P Pier Cap 7 7 20-Aug-18 28-Aug-18 30 1 Monroe St. Bridge - Pier 2: F/R/P Pier Cap 7 7 20-Aug-18 30 1 Monroe St. Bridge - Pier 2: F/R/P Pier Cap 7 7 20-Aug-18 30 1 Monroe St. Bridge - Pier 2: F/R/P Pier Cap 9 26 26 19-Jun-18 30-Jul-18 107 26-Jun-18 30 1 Monroe St. Bridge - Abut 1: Road Removal/Struct. Excavation 3 3 19-Jun-18 22-Jun-18 30 1 Monroe St. Bridge - Abut 1: Road Removal/Struct. Excavation 9 10-Jun-18 22-Jun-18 30 1 Monroe St. Bridge - Abut 1: Install Tangent Caissons 10 10 25-Jun-18 10-Jul-18 30 1 Monroe St. Bridge - Abut 1: Bridge - Abut 1: Bridge - Abut 1: Structure Ex@ Abutment 1 1 11-Jul-18 11-Jul-18 30 1 Monroe St. Bridge - Abut 1: Structure Ex@ Abutment 1 1 11-Jul-18 11-Jul-18 30 1 Monroe St. Bridge - Abut 1: Structure Ex@ Abutment 1 1 11-Jul-18 19-Jul-18 30 1 Monroe St. Bridge - Abut 1: F/R/P Abutment 1 1 11-Jul-18 19-Jul-18 30 1 Monroe St. Bridge - Abut 1: F/R/P Abutment 1 1 11-Jul-18 19-Jul-18 30 1 Monroe St. Bridge - Abut 1: F/R/P Abutment 1 1 1 Monroe St. Bridge - Abut 1: F/R/P Abutment 1 1 1 Monroe St. Bridge - Abut 1: F/R/P Abutment 1 1 1 Monroe St. Bridge - Abut 1: F/R/P Abutment 1 1 1 Monroe St. Bridge - Abut 1: F/R/P Abutment 1 1 1 Monroe St. Bridge - Abut 1: F/R/P Abutment 1 1 1 Monroe St. Bridge - Abut 1: F/R/P Abutment 1 1 1 Monroe St. Bridge - Abut 1: F/R/P Abutment 1 1 1 Monroe St. Bridge - Abut 1: F/R/P Abutment 1 1 1 Monroe St. Bridge - Abut 1: F/R/P Abutment 1 1 1 Monroe St. Bridge - Abut 1: F/R/P Abutment 1 1 1 Monroe St. Bridge - Abut 1: F/R/P Abutment 1 1 1 Monroe St. Bridge - Abut 1: F/R/P Abutment 1 1 1 Monroe St. Bridge - Abut 1: F/R/P Abutment 1 1 1 Monroe St. Bridge - Abut 1: F/R/P Abutment 1 1 1 Monroe St. Bridge - Abut 1: F/R/P Abutment 1 1 Monroe St. Bridge - Abut 1: F/R/P Abutment 1 1								
□ CBS1161170 Monroe St. Bridge - Pier 2: F/R/P Columns 4 4 13-Aug-18 17-Aug-18 30	CBS116H1140	Monroe St. Bridge - Pier 2: Excavate down to middle pier/Access/Dewatering	12	12	20-Jul-18	07-Aug-18	30	. □ : Monroe:St.:Bridge:- Pier 2: Excavaté down to middlé pier/Access/Dewatering
□ CBS1161210 Monroe St. Bridge - Pier 2: F/R/P Pier Cap 7 7 20-Aug-18 28-Aug-18 30 □ CBS1160910 Monroe St. Bridge - Abut 1: Road Removal/Struct. Excavation 3 3 19-Jun-18 22-Jun-18 30 □ CBS1161000 Monroe St. Bridge - Abut 1: Install Tangent Caissons □ CBS1161000 Monroe St. Bridge - Abut 1: Install Tangent Caissons □ CBS1161020 Monroe St. Bridge - Abut 1: Structure Ex @ Abutment □ CBS1161030 Monroe St. Bridge - Abut 1: F/R/P Abutment □ CBS1161030 Monroe St. Bridge - Abut 1: F/R/P Abutment □ CBS1161050 Monroe St. Bridge - Abut 1: F/R/P Abutment □ CBS1161050 Monroe St. Bridge - Abut 1: F/R/P Backwall/Wingwalls □ CBS1161060 Monroe St. Bridge - Abut 1: F/R/P Backwall/Wingwalls □ CBS1161060 Monroe St. Bridge - Abut 1: F/R/P Backwall/Wingwalls □ CBS1161060 Monroe St. Bridge - Abut 1: Frecast Conc. Wall Panel - Front Face 7 7 20-Aug-18 28-Aug-18 30 □ If Monroe St. Bridge - Abut 1: Frecast Conc. Wall Panel - Front Face 8 10-Jul-18 30 □ If Monroe St. Bridge - Abut 1: Frecast Conc. Wall Panel - Front Face	☐ CBS1161130	Monroe St. Bridge - Pier 2: Drill Shafts	3	3	08-Aug-18	10-Aug-18	30	II Monroe St. Bridge - Pier 2: Drill Shafts
Abutment 1	CBS1161170	· ·	_	4				
CBS1160910 Monroe St. Bridge - Abut 1: Road Removal/Struct. Excavation 3 3 19-Jun-18 22-Jun-18 30 II Monroe St. Bridge - Abut 1: Road Removal/Struct. Excavation 3 3 19-Jun-18 30 II Monroe St. Bridge - Abut 1: Install Tangent Caissons 10 10 25-Jun-18 10-Jul-18 30 II Monroe St. Bridge - Abut 1: Install Tangent Caissons 10 11 11-Jul-18 11-Jul-18 30 II Monroe St. Bridge - Abut 1: Structure Ex@ Abutment 11 11-Jul-18 11-Jul-18 30 II Monroe St. Bridge - Abut 1: Structure Ex@ Abutment 11 11-Jul-18 19-Jul-18 30 II Monroe St. Bridge - Abut 1: F/R/P Abutment 19-Jul-18 30 II Monroe St. Bridge - Abut 1: F/R/P Abutment 19-Jul-18 30 II Monroe St. Bridge - Abut 1: F/R/P Backwall/Wingwalls 19-Jul-18 109 II Monroe St. Bridge - Abut 1: F/R/P Backwall/Wingwalls 19-Jul-18 30-Jul-18 49 II Monroe St. Bridge - Abut 1: Precast Conc. Wall Panel - Front Face 19-Jul-18 49		Monroe St. Bridge - Pier 2: F/R/P Pier Cap		7				
CBS1161000 Monroe St. Bridge - Abut 1: Install Tangent Caissons 10 10 25-Jun-18 10-Jul-18 30 II Monroe St. Bridge - Abut 1: Install Tangent Caissons 30 II Monroe St. Bridge - Abut 1: Install Tangent Caissons 30 II Monroe St. Bridge - Abut 1: Structure Ex @ Abutment 30 II Monroe St. Bridge - Abut 1: Structure Ex @ Abutment 30 II Monroe St. Bridge - Abut 1: F/R/P Abutment 30 II Monroe St. Bridge - Abut 1: F/R/P Abutment 30 II Monroe St. Bridge - Abut 1: F/R/P Backwall/Wingwalls 30 II Monroe St. Bridge - Abut 1: F/R/P Backwall/Wingwalls 30 II Monroe St. Bridge - Abut 1: F/R/P Backwall/Wingwalls 30 II Monroe St. Bridge - Abut 1: F/R/P Backwall/Wingwalls 30 II Monroe St. Bridge - Abut 1: Frecast Conc. Wall Panel - Front Face 30 II Monroe St. Bridge - Abut 1: Precast Conc. Wall Panel - Front Face 30 II Monroe St. Bridge - Abut 1: Precast Conc. Wall Panel - Front Face 30 II Monroe St. Bridge - Abut 1: Precast Conc. Wall Panel - Front Face 30 II Monroe St. Bridge - Abut 1: Precast Conc. Wall Panel - Front Face 30 II Monroe St. Bridge - Abut 1: Precast Conc. Wall Panel - Front Face 30 II Monroe St. Bridge - Abut 1: Precast Conc. Wall Panel - Front Face 30 II Monroe St. Bridge - Abut 1: Precast Conc. Wall Panel - Front Face 30 II Monroe St. Bridge - Abut 1: Precast Conc. Wall Panel - Front Face 30 II Monroe St. Bridge - Abut 1: Precast Conc. Wall Panel - Front Face 30 II Monroe St. Bridge - Abut 1: Precast Conc. Wall Panel - Front Face 30 II Monroe St. Bridge - Abut 1: Precast Conc. Wall Panel - Front Face 30 II Monroe St. Bridge - Abut 1: Precast Conc. Wall Panel - Front Face 30 II Monroe St. Bridge - Abut 1: Precast Conc. Wall Panel - Front Face 30 II Monroe St. Bridge - Abut 1: Precast Conc. Wall Panel - Front Face 30 II Monroe St. Bridge - Abut 1: Precast Conc. Wall Panel - Front Face 30 II Monroe St. Bridge - Abut 1: Precast Conc. Wall Panel - Front Face 30 II Monroe St. Bridge - Abut 1: Precast Conc. Wall Panel - Front Face 30 II Monroe St. Bridge - Abut 1: Precast Conc. Wall Panel - Front Face 30 II Monroe St. Bri		Manusa Ch Deidea Abet to Dead Davis a WOrld E constru						II Abaara On Daine Abaut A Daul Daras Jugara Establish
CBS1161020 Monroe St. Bridge - Abut 1: Structure Ex@ Abutment 1 11-Jul-18 11-Jul-18 30 II Monroe St. Bridge - Abut 1: Structure Ex@ Abutment Abutment □ CBS1161030 Monroe St. Bridge - Abut 1: F/R/P Abutment 5 5 12-Jul-18 19-Jul-18 30 II Monroe St. Bridge - Abut 1: F/R/P Abutment □ CBS1161050 Monroe St. Bridge - Abut 1: F/R/P Backwall/Wingwalls 5 5 20-Jul-18 26-Jul-18 109 II Monroe St. Bridge - Abut 1: Precast Conc. Wall Panel - Front Face □ CBS1161060 Monroe St. Bridge - Abut 1: Precast Conc. Wall Panel - Front Face 7 7 20-Jul-18 49 II Monroe St. Bridge - Abut 1: Precast Conc. Wall Panel - Front Face		ŭ						· · · · · · · · · · · · · · · · · · ·
CBS1161030 Monroe St. Bridge - Abut 1: F/R/P Abutment 5 5 12-Jul-18 19-Jul-18 30 II Monroe St. Bridge - Abut 1: F/R/P Abutment 5 5 20-Jul-18 19-Jul-18 109 II Monroe St. Bridge - Abut 1: F/R/P Backwall/Wingwalls		-	10	10				
CBS1161050 Monroe St. Bridge - Abut 1: F/R/P Backwall/Wingwalls 5 5 20-Jul-18 26-Jul-18 109 It Monroe St. Bridge - Abut 1: F/R/P Backwall/Wingwalls CBS1161060 Monroe St. Bridge - Abut 1: Precast Conc. Wall Panel - Front Face 7 7 20-Jul-18 30-Jul-18 49 It Monroe St. Bridge - Abut 1: Precast Conc. Wall Panel - Front Face		-	1 -	1 -				· · · · · · · · · · · · · · · · · · ·
CBS1161060 Monroe St. Bridge - Abut 1: Precast Conc. Wall Panel - Front Face 7 7 20-Jul-18 30-Jul-18 49 [I] Monroe St. Bridge - Abut 1: Precast Conc. Wall Panel - Front Face			-					
			-	-			49	
				,				אלא יוויים, ו' האייה יייים ביייים
Superstructure Spans 1 & 2 64 64 24-Jul-18 01-Nov-18 56	Superstructure Spans	s1&2	64	64	24-Jul-18	01-Nov-18	56	

♦ Milestone

Actual Work

Page 284 of 399 TASK filter: All Activities



	Activity Name	Orgi Dur	Rem Dur	Start	Finish	Float 2017	2018 2019 2020 2021 2022 2023
CBS1161240	Monroe St. Bridge - Abut 3: Structural Backfill Behind Abutment	3	3	24-Jul-18	26-Jul-18	112	I Monroe St. Bridge - Abrut 3: Structural Backfill Behind Abutment;
	Monroe St. Superstructure over I-70	64	64	24-Jul-18	01-Nov-18	56	:Monroe St. Superstructure over I-70
☐ CBS1161080	Monroe St. Bridge - Abut 1: Structural Backfill Behind Abutment	3	3	27-Jul-18	31-Jul-18	109	l :Monroe St. Bridge - Abut 1: Structural Backfill Behind Abutment
■ CBS1161250	Monroe St. Bridge Spans 1 & 2 - Set Girders & Brace	4	4	19-Sep-18	24-Sep-18	19	II. Monroe St. Bridge Spans 1 & 2 :- Set Girders & Brace :
☐ CBS1161260	Monroe St. Bridge Span 1&2 - Superstructure: Overhangs/Decking/Rebar	7	7	25-Sep-18	03-Oct-18	19	■ Montoe St. Bridge Span 182 - Súperstrúcturé: Overhangs/Decking/Rebar
CBS1161310	Monroe St. Bridge Span 1&2 - Superstructure: Bidwell dry run & Deck Pour	5	5	04-Oct-18	10-Oct-18	19	1 Monroe St. Bridge Span 1&2 - Superstructure: Bidwell dry run & Deck Pour
- OBOTTOTO	Worlde St. Bridge Sparr 142 Superstructure. Blawer dry 1411 & Beach 1641						a wow.go g.: 51 agg gpan faz longorgi addire. 51 anoli a y ilai a 50 can i ola
	Monroe St. Bridge - Abut 1: F/R/P Approach Slab	5	5	12-Oct-18	19-Oct-18	64	Monroe St. Bridge - Abut 11: F/R/P Approach Slab
	Monroe St. Bridge - Abut 3: F/R/P Approach Slab Monroe St. Bridge Span 1&2 - Superstructure: Sidewalk	5 5	5 5	12-Oct-18 12-Oct-18	19-Oct-18 19-Oct-18	64 19	Monroe St. Bridge - Abut 3: F/R/P Approach Slab Monroe St. Bridge Span 1 &2 - Superstructure: Sidewalk
	Monroe St. Bridge Span 1&2 - Superstructure: Bridge Rail Type 7	5	5	22-Oct-18	29-Oct-18	56	ווי אוסוזיספ אני אוקטפ אָנאמוי זאני - אַטויפּוּאמוי : אַני אַניאַ אַני אָניאָר אָני אָני אָני אָני אָני אָני אָ li :Monroe St. Bridge Span:182 - Superstructure: Bridge Rail Type 7
CBS1161340	Monroe St. Bridge Span 1&2 - Superstructure: Waterproofing membrane	2	2	22-Oct-18	24-Oct-18	19	I. Monnoe St. Bridge Span 182 - Superstructure: Waterproofing membrane
■ CBS1161350	Monroe St. Bridge Span 1&2 - Superstructure: Pave	2	2	25-Oct-18	29-Oct-18	14	It :Monroe St. Bridge Span;182 - Superstructure: Pave;
	Monroe St. Bridge Span 1&2 - Superstructure: Chain Link Fence on Bridge Rail	3	3	30-Oct-18	01-Nov-18	56	I :Monroe St. Bridge Span: 1:&2 - Superstructure: Chain Link: Fence on Bridge: Rail
■ CBS1161300	Monroe St. Bridge - Superstructure: Bridge Complete	0	0		01-Nov-18	56	♦ Monroe St. Bridge - Superstructure: Bridge Complete
Stage 3		357	357	02-Oct-18	07-Jul-20	118	
Segment 2 - E. of York St. to F	illmore St - (Sta 2025+50 to Sta 2042+00)	332	332	13-Nov-18	07-Jul-20	118	
	ll of Span 2 and 1/2 of Span 1) - East Half	75	75		07-Jul-20	42	
	Begin York Street Bridge over I-70 (East Half)	0	0	09-Mar-20	07.1.100	15	◆ Begin York Street Bridge over I-70 (East Half)
	Construct York Street Bridge over I-70 (East Half)	75	75	09-Mar-20	07-Jul-20	42	Construct York Street Bridge over I-70 (East Hair)
	York Street Bridge over I-70 (East Half) Complete Switch Traffic to New East Half of York	0	0	07-Jul-20	06-Jul-20	42	◆ York Street Bridge over I-70 (East Half) Comple e
	SWITCH TRAITIC TO NEW East Hall OF YORK	37	37		07-Jul-20 07-May-20	42	I Switch Traffic to New East Half of York
Substructure FILL.WBS.SUB.10	York Street over I-70 Substructure		<u> </u>	09-Mar-20 09-Mar-20	07-May-20 07-May-20	39	York Street;over:I-70 Substructure
Abutment 3	TOLK Street over 1-70 Substructure	37 29	37 29	09-Mar-20		47	tork greet over 1-70 Substituting
CBS1178300	York St. Bridge - Abut 3: Road Removal/Struct. Excavation	3	3	09-Mar-20	11-Mar-20	15	Il York St. Bridge - Abut 3: Road Removal/Struct. Excavation
	,	3		09-IVIAI -20	11-Wai-20		
■ A3720	York St. Bridge - Abut 3:Temp Shoring - @ North Wall Sta 2027+00 to Sta 2026+00	4	4	13-Mar-20	19-Mar-20	17	II Yórk St. Bridge - Abut 3:Temp Shoring - @ North Wall Sta 2027+00 to Sta∶
☐ CBS1178250	York St. Bridge - Abut 3: Structure Ex @ Abutment (1st 10')	2	2	20-Mar-20	23-Mar-20	17	ll York St. Bridge - Abut 3: Structure Ex @ Abutment (1st 10')
TRN.SCNT.395	Drill Secant Piles North Wall - York St Bridge - 2025+50 to 2026+00	8	8	25-Mar-20	03-Apr-20	17	□ Drill Secant Piles North Wall - York St Bridge - 2025+50 to 2026+00
- 0004470000	V 0 D 4 10 E/D/D 1 1	_		20.4.00	40.0.00		
CBS1178260	York St. Bridge - Abut 3: F/R/P Abutment	5	5	06-Apr-20	13-Apr-20	23	III York St. Bridge - Abut 3: F/R/P Abutment
TRN.EX.3520	Excavate/Tiebacks to Subgrade - York St Bridge - 2027+00 to 2026+00	3	3	06-Apr-20	09-Apr-20	17	I Excavate/Tiebacks to Subgrade - York St Bridge - 2027+00 to 2026+00
■ CBS1178270	York St. Bridge - Abut 3: F/R/P Backwall/Wingwalls	5	5	14-Apr-20	21-Apr-20	49	II. York St. Bridge - Abut 3: F/R/P Backwall/Wingwalls
CBS1178290	York St. Bridge - Abut 3: Precast Conc. Wall Panel - Front Face	7	7	14-Apr-20	24-Apr-20	23	II. York St. Bridge - Abut 3: Precast Conc. Wall Panel - Front Face
Pier 2		15	15	14-Apr-20	07-May-20	15	
■ CBS1178230	York St. Bridge - Pier 2: Excavate for Pier Construction	1	1	14-Apr-20	14-Apr-20	15	Il. Yark St. Bridge - Pier 2; Excavate for Pier Construction
CBS1081130	York St. Bridge - Pier 2: Drill Shafts	3	3	15-Apr-20	20-Apr-20	15	🖟 York St. Bridge - Pier'2: Drill Shafts:
CBS1081170	York St. Bridge - Pier 2: F/R/P Columns	4	4	21-Apr-20	27-Apr-20	15	■ York St. Bridge - Pier 2: F/R/P Columns
CBS1081210	York St. Bridge - Pier 2: F/R/P Pier Cap	7	7	28-Apr-20	07-May-20	15	Il York St. Bridge - Pier 2: F/R/P Pier Cap
Abutment 1		28	28	13-Mar-20		21	
CBS1080910	York St. Bridge - Abut 1: Road Removal/Struct. Excavation	3	3	13-Mar-20	17-Mar-20	15	I York St. Bridge - Abut 1: Road Rempval/Struct. Excavation
A3710	York St. Bridge - Abut 1:Temp Shoring - @ South Wall Sta 2027+00 to Sta 2026+00	4	4	19-Mar-20	25-Mar-20	15	ll York St. Bridge + Abut 1:Temp; Shoring - @ \$quth; Wall Sta; 2027+00 to; Sta;
	York St. Bridge - Abut 1: Structure Ex @ Abutment (1st 10')	1	1	26-Mar-20	26-Mar-20	15	l York St. Bridge - Abut 1 : Structure Ex @: Abutment (1st 10')
TRN.SCNT.455	Drill Secant Piles South Wall - York St Bridge -2025+50 to 2026+00	8	8	27-Mar-20	07-Apr-20	15	0 Drill Secant: Piles: South Wall - York: St Bridge :-2025+50 to:2026+00
	Ů				·	04	
	York St. Bridge - Abut 3: F/R/P Abutment Excavate/Tiebacks to Subgrade - York St Bridge - 2027+00 to 2026+00	5 3	5 3	09-Apr-20 09-Apr-20	15-Apr-20 13-Apr-20	15	.II. York St. Bridge - Abut;3: F/R/P Abutment; .II. Excavate/Tiebacks to Subgrade - York St Bridge - 20⊉7,+00 to 2026;+00
11114.27.0000	, and the second			00 / Npi - 20	10 / 101 / 20		
■ CBS1081050	York St. Bridge - Abut 3: F/R/P Backwall/Wingwalls			16-Apr-20	24-Apr-20	23	Il York St. Bridge - Abut 3::F/R/P Backwall/Wingwalls:

Page 285 of 399
TASK filter: All Activities

Actual Work

◆ Milestone



	CBS1081060 Superstructure - Spans CBS1081430 FILL.WBS.SUP.10 CBS1081260 CBS1081310 CBS1081080	York St. Bridge - Abut 3: Precast Conc. Wall Panel - Front Face 1 & 2 York St. Bridge Spans 1 & 2 - Set Girders & Brace York Street over I-70 Superstructure York St. Bridge Spans 1 & 2 - Superstructure: Overhangs/Decking/Rebar	7 37 4	7 37	16-Apr-20	28-Apr-20	21	S J J J J J A J J A J J A J J A J J A J J A J J A J J A J J A J J A J J A J J A J J A J J A J J A J J A J J A J J A J J A J A J J A J
	Superstructure - Spans CBS1081430 FILL.WBS.SUP.10 CBS1081260 CBS1081310 CBS1081080	1 & 2 York St. Bridge Spans 1 & 2 - Set Girders & Brace York Street over I-70 Superstructure	37 4		·	20-Αρι-20		i ibiri, or. piloge, pout our recast opilo, vi air taller. Total race
	CBS1081430 FILL.WBS.SUP.10 CBS1081260 CBS1081310 CBS1081080	York St. Bridge Spans 1 & 2 - Set Girders & Brace York Street over I-70 Superstructure	4	37				
	FILL.WBS.SUP.10 CBS1081260 CBS1081310 CBS1081080	York Street over I-70 Superstructure			08-May-20		15	
	CBS1081260 CBS1081310 CBS1081080	·		4	08-May-20	13-May-20	15	: II York St. Bridge Spans 1 & 2 + Set. Girders & Brace
	CBS1081310 CBS1081080	York St. Bridge Spans 1 & 2 - Superstructure: Overhangs/Decking/Rebar	37	37	08-May-20	06-Jul-20	15	York Street over 1-70 Superstructure
Ш	CBS1081080		15	15	14-May-20	08-Jun-20	15	□ York St. Bridge Spans 1 & 2 - Superstructure: Overhangs/Decking/Rebar
		York St. Bridge Spans 1 & 2 - Superstructure: Bidwell dry run & Deck Pour	5	5	09-Jun-20	16-Jun-20	15	II. York St; Bridge Spans 1 & 2 - Superstrücture: Bidvellidry run & Deck Pour
		York St. Bridge - Abut 3: Structural Backfill Behind Abutment	3	3	17-Jun-20	19-Jun-20	15	li York St. Bridge - Abut 3: Structural Backfill Behind Abutment
	CBS1178280	York St. Bridge - Abut 1: Structural Backfill Behind Abutment	3	3	17-Jun-20	19-Jun-20	15	l York St. Bridge - Abut 1: Structural Backfill Behind Abutment
	- CDC1100000	Voul. Ot Bridge Coars 1 0 0 Comparehousture. Cidencelli	4	4	47 has 00	00 1 00	10	
	CBS1182080	York St. Bridge Spans 1 & 2 - Superstructure: Sidewalk	4	4	17-Jun-20	22-Jun-20	16	I York St. Bridge Spans 1 & 2 - Superstructure: Sidewalk
	CBS1081090	York St. Bridge - Abut 3: F/R/P Approach Slab	10	10	22-Jun-20	06-Jul-20	15	1 York St. Bridge - Abut 3: F/R/P Approach Slab
	CBS1181980	York St. Bridge - Abut 1: F/R/P Approach Slab	10	10	22-Jun-20	06-Jul-20	15	York St. Bridge - Abut 1: F/R/P Approach Slab
-	■ CBS1182090	York St. Bridge Spans 1 & 2 - Superstructure: Bridge Rail Type 7	5	5	23-Jun-20	29-Jun-20	16	II. York St. Bridge Spans 1 & 2 - Superstructure: Bridge Rail Type 7
-	CBS1182100	York St. Bridge Spans 1 & 2 - Superstructure: Waterproofing membrane	2	2	23-Jun-20	24-Jun-20	20	Il York St. Bridge Spans 1 & 2 ⊰ Superstructure: Waterproofing membrane
	■ CBS1182110	York St. Bridge Spans 1 & 2 - Superstructure: Pave	2	2	25-Jun-20	26-Jun-20	19	t York St. Bridge Spans 1 & 2 - Superstructure: Paye
	CBS1182120	York St. Bridge Spans 1 & 2 - Superstructure: Chain Link Fence on Bridge Rail	3	3	30-Jun-20	02-Jul-20	16	I York St. Bridge Spans II & 2 - Superstructure: Chain Link Fence on Bridge Rai
	CBS1081300	York St. Bridge Spans 1 & 2 - Superstructure: East Half Complete	0	0		06-Jul-20	15	◆ York St. Bridge Spans 1 & 2 - Superstructure: East Half Complete
				194	10 Nov. 10			
		- York St. to Josephine St.	194			30-Oct-19	256	
-	46THN.MS.BGN.0000	Begin Construction - 46th Ave N. Ovhng York St. to Josephine St.:	0	0	13-Nov-18		340	➡ Begin Construction - 46th Ave N. Ovhng York St. to Josephine St.:
	46THN.WBS.0000	Construct 46th Ave N. Ovhng York St. to Josephine St.:	194	194	13-Nov-18	30-Oct-19	256	Construct 46th Ave N. Ovhng York St. to Josephine St.:
	46THN.MS.CMP.0000	46th Ave N. Ovhng York St. to Josephine St.: Complete	0	0		30-Oct-19	256	♦ 46th Ave N. Qvhng York St. to Josephine St.: Complete
	Straddle Bent W3		142		13-Nov-18	07-Aug-19	246	
	CBS1183990	46th Ave N. Ovhng York St. to Josephine St.: Road Demo & Removals @ W3	3	3	13-Nov-18	16-Nov-18	340	II. 46th Ave. N. Ovhng York St. to Josephine St.: Road Demb & Rembvals @ W3:
-	CBS1183985	Construct 46th Ave N. Ovhng York St. to Josephine St.: Straddle Beam W3	142	142	13-Nov-18	07-Aug-19	246	Construct: 46th Ave N. Ovhng York St. to Josephine St.: Straddle Beam W3
-	CBS1183970	46th Ave N. Ovhng York St. to Josephine St.: Temp Shoring @ W3	3	3	19-Nov-18	21-Nov-18	340	li 46th Ave;N. Ovhng;York;St.td Josephine St.: Temp;Shoring;@ W3;
-	CBS1183830	46th Ave N. Ovhng York St. to Josephine St.: Drill Shaft @ N. Trench Wall W3	4	4	27-Nov-18	30-Nov-18	349	I :46th Ave N.:Ovhng York St: to Josephine St.::Drill Shaft @ N.:Trench Wall W3
_	CBS1183840	46th Ave N. Ovhng York St. to Josephine St.: F/R/P Abutment W3	8	8	04-Dec-18	17-Dec-18	349	1 46th Ave; N. Ovhng; York; St. td Josephine St.: F/R/P Abutment; W3
		,	_					
	CBS1183850	46th Ave N. Ovhng York St. to Josephine St.: F/R/P Backwall W3	6	6	19-Dec-18	02-Jan-19	349	☐ 46th:Ave N.:Ovhng York St: to Josephine St.::F/R/P Backwall:W3
-	CBS1183810	46th Ave N. Ovhng York St. to Josephine St.: Drill Shaft at Median Column W3	4	4	26-Jun-19	01-Jul-19	240	ll ∶46th Ave N.:Ovhng York St. to Josephine St.:⊡rill Shaft∶at Median Column W3
-	CBS1184030	46th Ave N. Ovhng York St. to Josephine St.: F/R/P Median Column W3	8	8	02-Jul-19	16-Jul-19	246	☐ 46th Ave N. Ovhnig York St. to Josephine St.: F/R/P Median Column V 3
	CBS1183820	46th Ave N. Ovhng York St. to Josephine St.: F/R/P Straddle Beam W3	15	15	17-Jul-19	07-Aug-19	246	□ :46th;Ave N: Ovhng York St. to:Josephine:St.: F/R/P;Straddle:Beam W3:
	Straddle Bent W2		143	143	19-Nov-18	13-Aug-19	2/12	
	CBS1184120	46th Ave N. Ovhng York St. to Josephine St.: Road Demo & Removals @ W2	3	3	19-Nov-18	21-Nov-18	340	II. 46th Ave. N. Ovhrig York St. to Josephine St.: Road Demo & Removals @ W2
	CBS1184115	Construct 46th Ave N. Ovhng York St. to Josephine St.: Straddle Beam W2	143	143	19-Nov-18	13-Aug-19	242	Construct 46th Ave N. Ovhng York St. to Josephine St. Straddle Beam W2
						-		
	CBS1184110	46th Ave N. Ovhng York St. to Josephine St.: Temp Shoring @ W2	3	3	27-Nov-18	29-Nov-18	340	I 46th Ave N. Ovhng York St. to Josephine St.: Temp Shoring @ W2
-	CBS1184080	46th Ave N. Ovhng York St. to Josephine St.: Drill Shaft @ N. Trench Wall W2	4	4	30-Nov-18	07-Dec-18	346	II 46th Ave N. Ovhng York St. to Josephine St.: Drill Shaft @ N. Trench Wall W2:
-	CBS1184090	46th Ave N. Ovhng York St. to Josephine St.: F/R/P Abutment W2	8	8	10-Dec-18	21-Dec-18	346	II. 46th Ave N. O∨hrig York St. tó Josephiné St.: F/R/P Abutment W2
-	CBS1184100	46th Ave N. Ovhng York St. to Josephine St.: F/R/P Backwall W2	6	6	26-Dec-18	11-Jan-19	346	□ 46th Ave N. Qvhng York St. to:Josephine St.: F/R/P Backwall W2
-	CBS1184060	46th Ave N. Ovhng York St. to Josephine St.: Drill Shaft at Median Column W2	4	4	02-Jul-19	09-Jul-19	240	1 46th Ave N. Ovhng York St. to Josephirie St.: Drill Shaft at Median Column:W2

Remaining Level of Effort

Actual Level of Effort

Actual Work

Remaining Work
Critical Remaining Work

Milestone

CENTRAL 70

Page 286 of 399 TASK filter: All Activities



Central 7

Activity ID	ID Activity Name		Rem Dur	Start	Start Finish	Total	Total					
7 GOVEN ID	Notivity Nation	Orgi Bui	Tioni Bui	Otart	Tillion	Float		2018 2019 2020 2021 2022 2023 2024 				
☐ CBS1184	46th Ave N. Ovhng York St. to Josephine St.: F/R/P Median Column W2	8	8	11-Jul-19	22-Jul-19	242						
☐ CBS1184	46th Ave N. Ovhng York St. to Josephine St.: F/R/P Straddle Beam W2	15	15	23-Jul-19	13-Aug-19	242		☐ : 46th; Ave N. Ovhng York St. to: Josephine; St.: F/R/P; Straddle; Beam W2				
Straddle B	ent W1	144	144	27-Nov-18	20-Aug-19	240						
☐ CBS1184		3	3	27-Nov-18	29-Nov-18	340		I :46th Ave N.:Ovhng York St: to Jasephine St.::Road Dema & Remavals @ W1				
□ CBS1184	1195 Construct 46th Ave N. Ovhng York St. to Josephine St.: Straddle Beam W1	144	144	27-Nov-18	20-Aug-19	240		Construct 46th Ave N. Ovling York St. to Josephine St.: Straddle Beam W1				
CBS1184	46th Ave N. Ovhng York St. to Josephine St.: Temp Shoring for Straddle Beam	8	8	30-Nov-18	14-Dec-18	340		□ 46th Ave:NL Ovhng York St. to Josephine St.: Temp:Shoring for Straddle Beam W 1				
	W1		4			340						
CBS1184		4		17-Dec-18	21-Dec-18			: II: 46th Ave N. Ovhng:York:St.:to Josephine St.: Drill Shaft @ N. Trench Wall:W1				
□ CBS1184	46th Ave N. Ovhng York St. to Josephine St.: F/R/P Abutment W1	8	8	26-Dec-18	17-Jan-19	340		□: 46th Ave:N. Ovhng York:St. to Josephine St.: F/R/P Abutment:W1				
☐ CBS1184	46th Ave N. Ovhng York St. to Josephine St.: F/R/P Backwall W1	6	6	18-Jan-19	30-Jan-19	340		□ :46th Ave N.:Ovhng York St: to Josephine St::F/R/P Backwall W1				
☐ CBS1184	46th Ave N. Ovhng York St. to Josephine St.: Drill Shaft at Median Column W1	4	4	11-Jul-19	16-Jul-19	240		:II: 46th Ave N. Ovhng York St. to: Josephine St.: Drill:Shaft at Median Column W1				
□ CBS1184	46th Ave N. Ovhng York St. to Josephine St.: F/R/P Median Column W1	8	8	17-Jul-19	29-Jul-19	240		IL 46th Ave N. Ovhng York St. to Josephine St.: F/R/P Median Column W1				
□ CBS1184	46th Ave N. Ovhng York St. to Josephine St.: F/R/P Straddle Beam W1	15	15	30-Jul-19	20-Aug-19	240		□: 46th Ave:N. Ovhng:York St. td Josephine St.: F/R/P Straddle Beam W1				
- Superstance	struc Chana 1 9 0	170	170	03-Jan-19	30-Oct-19	256						
CBS1180	sture Spans 1 & 2 46th Ave N. Ovhng York St. to Josephine St.: Structural Backfill Behind Abutme		3	03-Jan-19	11-Jan-19	380		II : 46th Ave N. Ovnng York St. to Josephine St. Structural Backfill Behind Abutment W3				
□ CBS1180	Construct 46th Ave N. Ovhng York St. to Josephine St.: Superstructure	170	170	03-Jan-19	30-Oct-19	256		Construct 46th Ave N. Ownig York St. to Josephine St.: Superstructure				
CBS1184	46th Ave N. Ovhng York St. to Josephine St.: Structural Backfill Behind Abutme	nt 3	3	15-Jan-19	18-Jan-19	377		II 46th Ave N. Ovhng York St. to Josephine St.: Structural Backfill Berlind Abutment W2				
CBS1184	W2 46th Ave N. Ovhng York St. to Josephine St.: Structural Backfill Behind Abutme	nt 3	3	05-Feb-19	08-Feb-19	369		1 · 46th Ave N. Ovhng York St. to Josephine St.: Structural Backfill Behind Abutment W1				
CBS1180	W1 .	2				242						
			2	15-Aug-19	16-Aug-19			ll 46th Ave N. Ovhng York St. to Josephine St.: Span 1 - Set Girders & Brace				
© CBS1183	46th Ave N. Ovhng York St. to Josephine St.: Span 2 - Set Girders & Brace	2	2	21-Aug-19	22-Aug-19	240		l 46th Ave: N. Ovhrig: York St. to Josephine St.: Span 2 - Set Girders & Brace				
□ CBS1183	46th Ave N. Ovhng York St. to Josephine St.: Span 1&2 - Superstructure: Overhangs/Decking/Rebar	15	15	23-Aug-19	16-Sep-19	240		□ 46th Ave:N. Ovhng York St. to Josephine St.: Span:182 - Superstructure: Overhangs/Decking/Rebar				
☐ CBS1183	46th Ave N. Ovhng York St. to Josephine St.: Span 1&2 - Superstructure: Bidw dry run & Place Deck	ell 4	4	17-Sep-19	23-Sep-19	240		II. 46th Ave. N. Ovhng York St∴to Josephine St∴ Span 1&2 - Supers ructure: Bidwell dry run & Place Deck				
☐ CBS1183	46th Ave N. Ovhng York St. to Josephine St.: Span 1&2 - F/R/P Approach Slab W1	5	5	25-Sep-19	01-Oct-19	274		II :48th Ave N∴Ovhng York St. to Josephine St.::Span 1&2:-F/R/P Approach Slab.W1				
□ CBS1180	46th Ave N. Ovhng York St. to Josephine St.: Span 1&2 - Superstructure: Curb Gutter	& 6	6	25-Sep-19	02-Oct-19	240		II 45th Ave N. Ovhng York St. to Jdsephine St.: Span 1&2:- Superstructure: Curb & Gutter				
□ CBS1184	4260 46th Ave N. Ovhng York St. to Josephine St.: Span 1&2: F/R/P Approach Slab	5	5	25-Sep-19	01-Oct-19	274		II :46th Ave N.∶Ov'hng York St.; to Jdsephine St.∷Span 1&2; F/R/P;Approach Slab W1				
□ CBS1183		2	2	03-Oct-19	04-Oct-19	240		I 46th Ave N∵Ovhng York St; to Josephine St.∷Watterproofing membrahe				
□ CBS1184	46th Ave N. Ovhng York St. to Josephine St.: 1&2 - Superstructure: Sidewalk	6	6	03-Oct-19	11-Oct-19	256		□ 46th Ave N. Ovhng York St. to Josephine St.: 1&2:- Superstructure: Sidewalk				
□ CBS1180		. 2	2	08-Oct-19	09-Oct-19	166		II. 46th:Ave N. Ovhng York St. to Jøsephine St.: Span 1&2 - Superstructure: HMA øver Deck				
CBS1183	over Deck	3	3	14-Oct-19	17-Oct-19	256		II. 46th Ave N. Ovhng York St. to Josephine St.: Bridge Rail Type 7				
■ NSPN.11	Graffiti)	3	3	18-Oct-19	23-Oct-19	256		l' 46th Ave N. Ovhrig York St. to Joséphine St.: Paint / Coat Wall Panels (Anti Graffiti)				
□ CBS1183		5	5	24-Oct-19	30-Oct-19	256		II. 46th Ave N. Ovhng York St∴to Josephine St.∷Chain Link Fence on Bridge Rail				
■ RDW.14	46th Ave N. Ovhng York St. to Josephine St.: Span 1&2: Place MOT Signs / Striping	3	3	24-Oct-19	28-Oct-19	256		Il 46th Ave N.: Ovhng York St.: tó Joséphiné St:: Spán 182: Place MOT Signs / Striping				
■ RDW.14	46th Ave N. Ovhng York St. to Josephine St.: Span 1&2: Seeding/Mulching/Landscaping	2	2	29-Oct-19	30-Oct-19	256		l :46th Ave N.: Ovhng York St.: to Jdsephine St.::Spari 1&2: Seeding/Mülching/Landscaping				
□ CBS1183		4 0	0		30-Oct-19	256		♦ 46th Ave N. Ovhng York St. to Josephine St.: Complete Traffic Switch To Stage 4 Alignment				
Josephine St	Josephine St. Bridge over I-70					15						
Remaining Level of Effort	ıTP	A 1 = 2				C697						
Actual Level of Effort			AL 70				ch (a) Central 70					
Actual Work	◆ Milestone		age 287 (. filter: All	of 399 Activities				Front Range Mobility Group				



		Activity Name	Orgl Dur	Reili Dui	Start	Finish	Total Float 20		2019 2020 2021 2022 2023 2024
					10.1			J S J J J A	
	JOSE.WBS.0	Close Josephine St. & Bridge over I-70	89	89	19-Aug-19	28-Jan-20	15		Clase Josephine St. & Bridge over I-70
		Close Josephine St. Bridge Open Josephine St. Bridge	0	0	19-Aug-19	00 lon 00	15		Close Upsephine St. Bridge
	Substructure	Open Josephine St. Bridge	49	49	10 Aug 10	28-Jan-20 05-Nov-19	15		♦ Open Joséphine St. Bridgé
	_	Josephine Street over I-70 Substructure	49	49		05-Nov-19	15		Josephine Street over I-70 Substructure
	Abutment 3	Josephine Street over 1-70 Substructure	32	32	19-Aug-19	07-Oct-19	29		Jugospinine Street over 1-7 0 Spast active
		Josephine St. Bridge - Abut 1: Road Removal/Struct. Excavation/Shoring	5	5	19-Aug-19		15		Josephine St. Bridge - Abut 1: Road Removal/Struct. Excavation/Shoring
	920.101.700	Societies of English Andrews and English Englishing		Ū	107.09.0	20 7.09 .0			
	TRN.SCNT.375	Drill & Test Secant Piles North Wall - Josephine St Bridge - 2029+00 to 2030+00	6	6	26-Aug-19	03-Sep-19	20		I Drill & Test Secarit Piles North Wall-Josephine St Bridge - 2029+00 to 2030+00
	■ TRN.EX.3500	Excavate/Tiebacks to Subgrade - Josephine St Bridge - 2030+00 to 2029+50	8	8	04-Sep-19	16-Sep-19	20		☐: Excavate/Tiebacks to:Subgrade:- Josephine:St Bridge + 2030+00 o 2029+50
				_					
	CBS1101150	Josephine St. Bridge - Abut 1: F/R/P Abutment	6	6	17-Sep-19	26-Sep-19	29		St. Bridge - Abut 1: F/R/P Abutment
	CBS1101190	Josephine St. Bridge - Abut 1: Precast Conc. Wall Panel - Front Face (Pad / Panel & Coping)	7	7	27-Sep-19	07-Oct-19	29		. I Josephinė St. Bridge - Abut 1: Pre cast Conc. Wall Panel - Front Face (Pad / Panel & Coping)
	Pier 2	. and a coping)	22	22	17-Sep-19	23-Oct-19	20		
	CBS1101130	Josephine St. Bridge - Pier 2: Drill & Test Shafts	5	5	17-Sep-19	25-Sep-19	20		Josephine St. Bridge - Pier 2: Drilf & Test Shafts
	CBS1101170	Josephine St. Bridge - Pier 2: F/R/P Columns	7	7	26-Sep-19	04-Oct-19	20		Josephine St; Bridge - Pier 2: F/R/P Columns
	GBS1101210	Josephine St. Bridge - Pier 2: F/R/P Pier Cap	10	10	07-Oct-19		20		□ Josephine St. Bridge - Pier 2: F/R/P Pier Cap
	Abutment 1		44	44	26-Aug-19	05-Nov-19	15	, - + -;;; - ;;;;;;-	
	CBS1100910	Josephine St. Bridge - Abut 1: Road Removal/Strud. Excavation/Shoring	5	5		30-Aug-19	15		I Josephine St. Bridge - Abut 1: Road Removal/Struct. Excavation/Shoring
	TRN.SCNT.475	Drill & Test Secant Piles South Wall - Josephine St Bridge - 2029+00 to 2030+00	18	18	03-Sep-19	01-Oct-19	15		☐ Drill & Test Secant Piles South Walf - Josephine St Bridge - 2029-00 to 2030+00
					_				
	■ TRN.EX.3660	Excavate/Tiebacks to Subgrade South Wall - Josephine St Bridge - 2030+00 to 2029+50	8	8	02-Oct-19	14-Oct-19	15		Excavate/Tiebadks to Subgrade South Wall - Josephine St Bridge - 2030+00 to 2029+50
	□ CBS1101030		6	6	15-Oct-19	24-Oct-19	15		III Haabaliina VA Diidab Abista VA Diidab Abista III III Malabalat
	CBS1101030	Josephine St. Bridge - Abut 1: F/R/P Abutment Josephine St. Bridge - Abut 1: Precast Conc. Wall Panel - Front Face	7	7	25-Oct-19	05-Nov-19	15		ll Josephine St. Bridge - Abut 1.:F/R/P Abutment □ Josephine St. Bridge - Abut 11: Pre cast Cond. Wall Panel - Front Face
	CBS1101060	Josephine St. Bridge - Abut 1. Precast Conc. Wall Panel - Front Face	'	/	25-001-19	05-1100-19	13		U Josephine St. Bridge - Apptri: Fretasi Contr. Wall Paner-Profit Face
	Superstructure Spans 1	& 2	64	64	27-Sep-19	28-Jan-20	15		
	CBS1101240	Josephine St. Bridge - Abut 1: Structural Backfill Behind Abutment	3	3	27-Sep-19	01-Oct-19	69		I Josephine St. Bridge - Abut 1: Structural Backfill Behind Abutment
	_				,				
	JOSE.WBS.SUP.0000	Josephine Street over I-70 Superstructure	64	64	27-Sep-19	28-Jan-20	15		Josephine Street over I-70 Superstructure
	CBS1101250	Josephine St. Bridge Span 1 - Set Girders & Brace	3	3	24-Oct-19	28-Oct-19	20		l Josephine St. Bridge Span 1 - Set Girders & Brace
	CBS1101080	Josephine St. Bridge - Abut 3: Structural Backfill Behind Abutment	3	3	25-Oct-19	29-Oct-19	52		. I Josephine:St.:Bridge:-Abut3:Structural:Backfill Behind Abutment
				_					
	CBS1101430	Josephine St. Bridge Span 2 - Set Girders & Brace	3	3	06-Nov-19	12-Nov-19	15		:II Josephine St. Bridge Span 2:- Set Girdets & Brace:
	CBS1101260	Josephine St. Bridge Span 1&2 - Superstructure: Overhangs/Decking/Rebar & Diaphragms	20	20	14-Nov-19	19-Dec-19	15		Josephine St. Bridge Span 182 - Superstructure: Overhangs/Decking/Rebar & Diaphragms
	CBS1101310	Josephine St. Bridge Span 1&2 - Superstructure: Bidwell dry run & Deck Pour	5	5	20-Dec-19	02-Jan-20	15		□ Josephine St. Bridge Span 1&2 - Superstructure: Bidwell dry run & Deck Pour
	GBG1161616	Cooperation of Bridge opan rate Cooperation Blaws ary run a Book roun		Ū	20 200 10	oz dan zo			
	■ CBS1101090	Josephine St. Bridge - Abut 3: F/R/P Approach Slab	7	7	03-Jan-20	16-Jan-20	20		1 Josephine St. Bridge - Abut 3: F/R/P Approach Slab:
	GBS1101270	Josephine St. Bridge - Abut 1: F/R/P Approach Slab	7	7	03-Jan-20	16-Jan-20	20		II. Josephíne St. Bridge - Abut 1: F/R/P Approach Slab
	GBS1101320	Josephine St. Bridge Span 1&2 - Superstructure: Sidewalk	4	4	03-Jan-20	10-Jan-20	15		
	■ CBS1101290	Josephine St. Bridge Span 1&2 - Superstructure: Bridge Rail Type 7	5	5	13-Jan-20	20-Jan-20	15		II. Josephine St. Bridge Span 1&2 - Superstructure: Bridge Rail Type 7
	CDC1101040	Josephine Ct. Bridge Coop 100. Consentratives Westerness for according		2	10 10 00	16 lon 00			II Josephine Ct. Dride Committee Committee Committee
	CBS1101340	Josephine St. Bridge Span 1&2 - Superstructure: Waterproofing membrane	3	3	13-Jan-20	16-Jan-20	15		Josephíne St. Bridge Span 182 - Superstructure: Waterproofing membrane
	■ CBS1101350	Josephine St. Bridge Span 1&2 - Superstructure: Pave	2	2	17-Jan-20	20-Jan-20	15		I, Josephine St. Bridge Span 1&2 - Superstructure: Pave
	CBS1101370	Josephine St. Bridge Span 1&2 - Superstructure: Chain Link Fence on Bridge	3	3	22-Jan-20	28-Jan-20	15		I Josephine;St. Bridge;Span 1&2;-Superstructure∷Chain Lihk Fence on Bridge;Rail
		Rail							
	CBS1182450	Josephine St. Bridge Span 1&2 - Superstructure: Striping / Complete Rdwy	3	3	22-Jan-20	25-Jan-20	20		II; Josephine St. Bridge Span 1&2 - Superstructure: Striping / Complete Rdwy Ties-ins / Misc.
		Ties-ins / Misc.							
	CBS1182460	Josephine St. Bridge Span 1&2 - Superstructure: Set & Pin Temp Barrier	1	1	25-Jan-20	25-Jan-20	20		l: Josephine St. Bridge Span 1:82 : Superstructure::Set;& Pin Temp;Barrier
	— ODO!!!!!	Levelin Or Bills Organis in Bills Organis				00 1			
	CBS1101300	Josephine St. Bridge - Superstructure: Bridge Complete	0	0	00 0-1 10	28-Jan-20	15		♦ Josephine St. Bridge: Superstructure: Bridge: Complete:
		ahlia St (Sta 2042+00 to Sta 2085+00)	297	297	02-Oct-18	01-Apr-20	178		
		Fillmore St. to Milwaukee St. Begin Construction - 46th Ave N. Overhang Fillmore St. to Milwaukee St:	146	146		01-Apr-20	178		♦ Begin Construction - 46th Ave N. Overhang Fillmore St. to Milwaukee St:
	40 I FIN.IVIS.BGIN.0002	begin Construction - 4oth Ave N. Overnang Fillmore St. to Milwaukee St:	0	0	16-Jul-19		202		▼ begin gonstruction + 4oth Avena. Overnang Fillmore St. (0 Milwaukee St.
	46THN.WBS.0002	Construct 46th Ave N. Overhang Fillmore St. to Milwaukee St.	146	146	16-Jul-19	01-Apr-20	178		Construct 46th Ave N. Overhang Fillmore St. to Milwaukee St.
					2				
	:	·					LÍ I		······································
							1		
Remaining '	Level of Effort Ren	maining Work	CEN	ITP	AL 70				Central 70
Actual Laur	el of Effort Crit	tical Remaining Work						Fire	
Actual Leve								⊢r∩n	II P'ARIDA
Actual Work	rk ♦ Mile	estone		age 288 o	Activities				nt Range pility Group

	Activity Name	Orgribui	Rem Dur	Start	Finish	Float 2017	17 2018 2019 2020 2021 2022 2023	
■ 46THN.MS.CMP.0002	46th Ave. Overhang - Fillmore St. to Milwaukee St. Complete	0	0		01-Apr-20	178	J S J J J J A J A J J A J A J J A J A J J A J A J J A J A J J A J A J J A J J A J A J J A J A J J A J	
	,	77		16-Jul-19	18-Nov-19	105		
Straddle Bent E6 CBS1183100	46th Ave N. Ovhng Fillmore St. to Milwaukee St.: Road Demo & Removals @ E6	77 3	77 3	16-Jul-19	18-Nov-19	202	II. 46th Ave N. Ovhng Fillmore St. to Milwaukee St.: Road Demol & Removals @ E6	
CBS1183075	Construct 46th Ave N. Ovhng Fillmore St. to Milwaukee St.: Straddle Beam E6	77	77	16-Jul-19	18-Nov-19	185	Construct 46th Ave N. Ovhng Fillmore St. td Milwaukee St.: Straddle Beam E6	
	_					;;		
☐ CBS1183080	46th Ave N. Ovhng Fillmore St. to Milwaukee St.: Temp Shoring @ E6	3	3	19-Jul-19	23-Jul-19	202	. II: 46th Ave:N. Ovhng;Fillmbre;St.:td Milwaukee St.::Temp Shdring @:E6:	
CBS1182840	46th Ave N. Ovhng Fillmore St. to Milwaukee St.: Drill Shaft @ N. Trench Wall E6	4	4	25-Jul-19	30-Jul-19	202	II. :46th Avel N.:O∨hng Fillmore St.: to Milwaukee St.: Drill Shaft @ N. Trench:Wall E6	
CBS1182860	46th Ave N. Ovhng Fillmore St. to Milwaukee St.: F/R/P Abutment E6	8	8	15-Aug-19	26-Aug-19	192	. □: '46th Ave' N.:Ovhng Fillmore:St.:to Milwaukee 'St.::F/R/P 'Abutment E 6	
☐ CBS1182870	46th Ave N. Ovhng Fillmore St. to Milwaukee St.: F/R/P Backwall E6	6	6	27-Aug-19	04-Sep-19	192	II :46th Ave N: Ovhng Fillmore St: to Milwaukee St.: F/R/P Backwall E 6	
☐ CBS1182820	46th Ave N. Ovhng Fillmore St. to Milwaukee St.: Drill Shaft at Median Column	4	4	02-Oct-19	07-Oct-19	179	Il. 46th:A∨e N. Ovhng Fillmore St. to Milwaukee St.: Drill:Shaft at Median Column E6	
CBS1183130	E6 46th Ave N. Ovhng Fillmore St. to Milwaukee St.: F/R/P Median Column E6	8	8	08-Oct-19	21-Oct-19	185	.II: 46th Ave: N. Ovhng Fillmore St. to Milwaukee St.::F/R/P Median Column:E6:	
	· ·							
☐ CBS1182830	46th Ave N. Ovhng Fillmore St. to Milwaukee St.: F/R/P Straddle Beam E6	15	15	23-Oct-19	18-Nov-19	185	□: 46th Ave:N. Ovhng:Fillmore St. to Milwaukee St.::F/R/P Stradble Beam E6	
Straddle Bent E5 CBS1183200	46th Ave N. Ovhng Fillmore St. to Milwaukee St.: Road Demo & Removals @ E5	78 3	78 3	19-Jul-19 19-Jul-19	25-Nov-19 23-Jul-19	181 214	II∵ 46th Ave N. Ovhng Fillmore St. to Milwaukee St.∷Road Demo & Removals @ E5	
☐ CBS1183185	Construct 46th Ave N. Ovhng Fillmore St. to Milwaukee St.: Straddle Beam E5	78	78	19-Jul-19	25-Nov-19	181	Construct 46th Ave N. Ovhng Fillmore St. to Milwaukee St. Straddle Beam E5	
CBS1183190	46th Ave N. Ovhng Fillmore St. to Milwaukee St.: Temp Shoring @ E5	3	3	25-Jul-19	29-Jul-19	214	I 46th Ave N. Ovhng Fillmore St. to Milwaukee St. :Temp Shoring @ II5	
CBS1183160	46th Ave N. Ovhng Fillmore St. to Milwaukee St.: Drill Shaft @ N. Trench Wall	4	4	30-Jul-19	02-Aug-19	220	I ⊣46th Ave N∴Ovhng Fillmore St∶to Milwaukee St∴ Drill Shaft @ N. Trench Wall E5	
CBS1183170	46th Ave N. Ovhng Fillmore St. to Milwaukee St.: F/R/P Abutment E5	8	8	05-Aug-19	15-Aug-19	220	1 46th Ave N. Ovhng Fillmore St. to Milwaukee St.: F/R/P Abutment E5	: ! !
CBS1183180	46th Ave N. Ovhng Fillmore St. to Milwaukee St.: F/R/P Backwall E5	6	6	16-Aug-19	23-Aug-19	220	II∶ 46th Ave N. O∨hrig Fillmore St. to Milwaukee St.: F/R/P Backwall E5	
CBS1183140	46th Ave N. Ovhng Fillmore St. to Milwaukee St.: Drill Shaft at Median Column	4	4	08-Oct-19	14-Oct-19	179	II 46th Ave N. Ovhng Fillmore St. to Milwaukee St.: Drill Shaft at Median Column E5	
	E5					;;		
CBS1183210	46th Ave N. Ovhng Fillmore St. to Milwaukee St.: F/R/P Median Column E5	8	8	15-Oct-19	28-Oct-19	181	ß 46th Ave N. Ovhng Fillmore St. to Milwaukee St.: F/R/P Mediar Column E5	
CBS1183150	46th Ave N. Ovhng Fillmore St. to Milwaukee St.: F/R/P Straddle Beam E5	15	15	29-Oct-19	25-Nov-19	181	□ 46th Ave N. Ovhng Fillmore St. to Milwaukee St.: F/R/P Straodle Beam E5	
Straddle Bent E4		79	79	25-Jul-19	03-Dec-19	179		
_	46th Ave N. Ovhng Fillmore St. to Milwaukee St.: Road Demo & Removals @ E4	3	3	25-Jul-19	29-Jul-19	214	l 46th Αγe Ν. Ονhṇg Fillmore St∴to Milwaukee St∴Road Demo & Removals @ £4	
☐ CBS1183265	Construct 46th Ave N. Ovhng Fillmore St. to Milwaukee St.: Straddle Beam E4	79	79	25-Jul-19	03-Dec-19	179	Construct 46th Ave N. Ovhng Fillmore St∴to Milwaukee St∴ Straddle Beam E4	
	46th Ave N. Ovhng Fillmore St. to Milwaukee St.: Temp Shoring for Straddle Beam E4	8	8	30-Jul-19	08-Aug-19	214	🗓 46th Ave N. Ovhng Fillmore St. to Milwaukee St.: Temp Shoring for Straddle Beam E	ł i
	46th Ave N. Ovhng Fillmore St. to Milwaukee St.: Drill Shaft @ N. Trench Wall	4	4	09-Aug-19	15-Aug-19	214	il 46th Ave N. Ovhng Fillmore St. to Milwaukee St.: Drill Shaft @ N. Trench Wall E4	
☐ CBS1183250	E4 46th Ave N. Ovhng Fillmore St. to Milwaukee St.: F/R/P Abutment E4	8	8	16-Aug-19	27-Aug-19	214	II. 46th Ave N. Ovhng Fillmore St. to Milwaukee St.: F/R/P Abutment E4	
	46th Ave N. Ovhng Fillmore St. to Milwaukee St.: F/R/P Backwall E4	6	6	28-Aug-19	05-Sep-19	214] 46th Ave N. Ovhng Fillmore St. to Milwaukee St.: F/R/P Backwall E4	
	ū			_				
	46th Ave N. Ovhng Fillmore St. to Milwaukee St.: Drill Shaft at Median Column E4	4	4	15-Oct-19	21-Oct-19	179	II. 46th Ave N. Ovhng Fillmore St. to Milwaukee St.:Drill Shaft at Median Column E4	
CBS1183290	46th Ave N. Ovhng Fillmore St. to Milwaukee St.: F/R/P Median Column E4	8	8	23-Oct-19	01-Nov-19	179	🗓 46th Ave N. Ovhng Fillmore St. to Milwaukee St.: F/R/P Median Column E4	
CBS1183230	46th Ave N. Ovhng Fillmore St. to Milwaukee St.: F/R/P Straddle Beam E4	15	15	05-Nov-19	03-Dec-19	179	□ 46th Ave N. Ovhng Fillmore St. to Milwaukee St. F/R/P Stradolle Beam E4	
Superstructure Spans 1 8	§ 2	119	119	26-Aug-19	01-Apr-20	178		
	46th Ave N. Ovhng Fillmore St. to Milwaukee St.: Structural Backfill Behind Abutment E5	3	3	26-Aug-19	28-Aug-19	251	ll :46th Ave N. Ovhng Fillmore St. to Milwaukee St. : Structural Backfill Behind Abutmen	ιĖ5
CBS1182875	Construct 46th Ave N. Ovhng Fillmore St. to Milwaukee St. Superstructure	119	119	26-Aug-19	01-Apr-20	178	Construct 46th Ave N. Ovhng Fillmore St. to Milwaukee St. Superstructu	re

Actual Level of Effort Actual Work

Critical Remaining Work Milestone

Page 289 of 399 TASK filter: All Activities



Activity ID	vity ID Activity Name		Activity Name	Orgl Dur	Rem Dur	Start	Finish	Total Float 20	
								J	
		CBS1182880	46th Ave N. Ovhng Fillmore St. to Milwaukee St.: Structural Backfill Behind Abutment E6	3	3	05-Sep-19	09-Sep-19	244	1 46th Ave N. Övhng Fillmare St. to Milwaukee St.: Structural Backfill Behind Abutment E6
		CBS1183310	46th Ave N. Ovhng Fillmore St. to Milwaukee St.: Structural Backfill Behind Abutment E4	3	3	06-Sep-19	10-Sep-19	243	Il 46th Ave N; Ovhng Fillmare St; to Milwaukee St∴ Structural Backf∥l Behind Abutment E4
		CBS1182960	46th Ave N. Ovhng Fillmore St. to Milwaukee St: Span 1 - Set Girders & Brace	2	2	07-Jan-20	08-Jan-20	162	l : 46th Ave N; Ovhng Fillmare St; to Milwaukea St; Span 1 ÷ Set;Girders & Brace
	ш	CBS1183090	46th Ave N. Ovhng Fillmore St. to Milwaukee St: Span 2 - Set Girders & Brace	2	2	10-Jan-20	13-Jan-20	162	II 46th Ave N. Ovhng Filmore St. to: Milwaukee St; Span 2:- Set Girders;& Brace:
	ш	CBS1182970	46th Ave N. Ovhng Fillmore St. to Milwaukee St: Span 1&2 - Superstructure: Overhands/Decking/Rebar	15	15	14-Jan-20	11-Feb-20	162	□ 46th Ave N: Ovhng Fillmore St. to:Milwaukee St; Span 1&2 - Superstructure: Overhangs/Decking,
	ш	CBS1183030	46th Ave N. Ovhng Fillmore St. to Milwaukee St: Span 1&2 - Superstructure: Bidwell dry run & Place Deck	4	4	13-Feb-20	20-Feb-20	162	II. 46th Ave N. Ovhng Fillmore St. to Milwaukee St. Span 1 &2 - Superstructure: Bidwell dry run & Pla
	ш	CBS1182890	46th Ave N. Ovhng Fillmore St. to Milwaukee St.: Span 1&2 - F/R/P Approach Slab E6	5	5	24-Feb-20	02-Mar-20	196	Il. 46th Ave N. Ovhng Fillmore St. to Milwaukee St. Span II &2 - F/R/P Approach Slab E6
	ш	CBS1183040	46th Ave N. Ovhng Fillmore St. to Milwaukee St: Span 1&2 - Superstructure: Curb & Gutter	6	6	24-Feb-20	03-Mar-20	162	Il 46th Ave N∷Ovhng Fillmore St; to Milwaukee St; Span 1&2 - Superstructure: Curb & Gutter
	ш	CBS1183320	46th Ave N. Ovhng Fillmore St. to Milwaukee St. Span 1&2: F/R/P Approach Slab E4	5	5	24-Feb-20	02-Mar-20	196	II :46th Ave N.:Ovhng Fillmore St.; to Milwaukee; St.; Span 1&2; F/R/P; Approach Stab E4
	ш	CBS1183050	46th Ave N. Ovhng Fillmore St. to Milwaukee St: Waterproofing membrane	2	2	05-Mar-20	06-Mar-20	162	յ 46th Ave N. Ovhng Fillmore St; to Milwaukee St: Water proofing membrane
		☐ CBS1183330	46th Ave N. Ovhng Fillmore St. to Milwaukee St: 1&2 - Superstructure: Sidewalk	6	6	05-Mar-20	13-Mar-20	178	II 46th Ave N. Ovhng Fillmore St. to Milwaukee St. 182 - Superstructure: Sidewalk
		☐ CBS1182980	46th Ave N. Ovhng Fillmore St. to Milwaukee St: Bridge Rail Type 7	3	3	16-Mar-20	19-Mar-20	178	I. 46th Ave∶N. Ovhng;Fillmone St. tα Milwaukee St. Bridge Rait Type 7
ш	ш	CBS1183060	46th Ave N. Ovhng Fillmore St. to Milwaukee St: Span 1&2 - Superstructure: HMA over Deck	2	2	16-Mar-20	18-Mar-20	142	l: 46th Ave N. Ovhng Fillmore St. to Milwaukee St. Span 1&2 + Superstructure: HMA over Deck
	ш	■ NSPN.11110	46th Ave N. Ovhng Fillmore St. to Milwaukee St: Paint / Coat Wall Panels (Anti Graffiti)	3	3	20-Mar-20	25-Mar-20	178	I: 46th Ave; N. Ovhng; Fillmore: St. to Milwaukee St: 'Paint /:Coat; Wall; Panels; (Anti; Graffiti)
	ш	CBS1183070	46th Ave N. Ovhng Fillmore St. to Milwaukee St: Chain Link Fence on Bridge Rail	5	5	26-Mar-20	01-Apr-20	178	Il 46th Aye N., Ovhng Fillmore St., to Milwaukee St.; Chain Link Fence on Bridge Rail
	ш	RDW.14060	46th Ave N. Ovhng Fillmore St. to Milwaukee St. Span 1&2: Place MOT Signs / Striping	3	3	26-Mar-20	30-Mar-20	178	l 46th Ave N∷Ovhng Fillmore St∴to Milwaukee St. Span 1,82; Place MOT Signs / Striping
	ш	■ RDW.14070	46th Ave N. Ovhng Fillmore St. to Milwaukee St. Span 1&2: Seeding/Mulching/Landscaping	2	2	31-Mar-20	01-Apr-20	178	l 46th Ave N. Ovhng Fillmore St. to Milwaukee St. Span 1&2; Seeding/Mulching/Landscaping
	ш	☐ CBS1183035	46th Ave N. Ovhng Fillmore St. to Milwaukee St: Complete Traffic Switch To Stage 4 Alignment	0	0		01-Apr-20	178	◆ 46th Ave N. Ovhng Fillmore St. to Milwaukee St: Complete Traffic Switch To Stage 4 Alignment
		46th Avenue N. Overhang	- Clayton St. to Fillmore St.	209	209	18-Oct-18	30-Oct-19	256	
		■ 46THN.MS.BGN.0001	Begin Construction - 46th Ave N. Ovhng Clayton St. to Fillmore St.:	0	0	18-Oct-18		465	Begin Construction - 46th Ave N. Oving Clayton St. to Fillmore St.:
		46THN.WBS.0001 46THN.MS.CMP.0001	Construct 46th Ave N. Ovhng Clayton St. to Fillmore St. 46th Ave N. Ovhng Clayton St. to Fillmore St. Complete	209	209 0	18-Oct-18	30-Oct-19 30-Oct-19	256 256	Construct 46th Ave N. Ovhng Clayton St. to Fillmore St.: ◆ 46th Ave N. Ovhng Clayton St. to Fillmore St. Complete:
		Straddle Bent E3	40th Ave N. Ovning Clayton St. to Fillinore St. Complete	157	157	18-Oct-18		246	▼ 40th Ave N. Ovining Glaytotios, to Finitiote St. Gothpiete:
		CBS1183520	46th Ave N. Ovhng Clayton St. to Fillmore St.: Road Demo & Removals @ E3	3	3	18-Oct-18	22-Oct-18	355	I. 46th Ave N. Ovhng Clayton St. to Fillmore St.: Road Demo & Removals @ E3
		■ CBS1183335	Construct 46th Ave N. Ovhng Clayton St. to Fillmore St.: Straddle Beam E3	157	157	18-Oct-18	07-Aug-19	246	Çonstruct,46th Ave N. Ovhng Clayton St. to Fillmore St.: Straddle Beam E3
		☐ CBS1183500	46th Ave N. Ovhng Clayton St. to Fillmore St.: Temp Shoring @ E3	3	3	24-Oct-18	26-Oct-18	355	ll. 46th Ave, N. Ovhng Clayton St. to Fillmore, St. ; Temp Shoring @ Ę3
	ш	☐ CBS1183360	46th Ave N. Ovhng Clayton St. to Fillmore St.: Drill Shaft @ N. Trench Wall E3	4	4	29-Oct-18	01-Nov-18	364	I 46th Ave N. Ovhng Clayton St. to Fillmore St.; Drill Shaft @ N. Trench Wall EB
		☐ CBS1183370	46th Ave N. Ovhng Clayton St. to Fillmore St.: F/R/P Abutment E3	8	8	02-Nov-18	16-Nov-18	364	□: 46th Ave: N. Oyhng Clayton St. to Fillmore St.: F/R/P Abutment E3
		■ CBS1183380	46th Ave N. Ovhng Clayton St. to Fillmore St.: F/R/P Backwall E3	6	6	19-Nov-18	29-Nov-18	364	II 46th Aye N∵Ovhng Clayton St∴to Fillmore St∴ F/R/P Backwall E3
		☐ CBS1183340	46th Ave N. Ovhng Clayton St. to Fillmore St.: Drill Shaft at Median Column E3	4	4	26-Jun-19	01-Jul-19	240	0 ;46th Ave N.;Ovhng Clayton;St. tọ Fillmore St.; Drill;Shaft ạt Mediạn Column E3;
		☐ CBS1183560	46th Ave N. Ovhng Clayton St. to Fillmore St.: F/R/P Median Column E3	8	8	02-Jul-19	16-Jul-19	246	☐ 46th Ave N. Ovhng Clayton St; to Fillmore St.:F/R/P Median Column E3
		■ CBS1183350	46th Ave N. Ovhng Clayton St. to Fillmore St.: F/R/P Straddle Beam E3	15	15	17-Jul-19	07-Aug-19	246	🗖 :46th/Ave N; Ovhng Clayton St; to Fillmore St;: F/R/P Straddle Beam E3:
		Straddle Bent E2		158	158	24-Oct-18	13-Aug-19	242	
		CBS1183650	46th Ave N. Ovhng Clayton St. to Fillmore St.: Road Demo & Removals @ E2	3	3	24-Oct-18	26-Oct-18	355	l: 46th Ave; Ν. Ονhng Clayton St. to Fillmpre; St.: Road Demo & Removals @ E2
		CBS1183645	Construct 46th Ave N. Ovhng Clayton St. to Fillmore St.: Straddle Beam E2	158	158	24-Oct-18	13-Aug-19	242	Construct 46th; Ave N; Ovhng Clayton; St.; to Fillmore St;: Straddle Beam E2
	Domoinin	a Lovel of Effort				,			
	Remaining Level of Effort Remaining Work								contral 70 €
	Actual Level of Effort Childal Remaining Work					of 399			Front Range
	Actual Wo	ork ◆ Mil			Activities			Mobility Group	

DESTITUTE Comment Comp. Deptite to 1 among the process of the	Activity ID		Activity Name	Orgl Dur	Rem Dur	Start	Finish	Total	
COST 10400 CONTROLON CONTROL No. 15 No.								Float	t 2017 2018 2019 2020 2021 2022 2023 2024
## CEST 1885(2) ## ANTON NO COURT SLA P Root CLI PREP Number ES		CBS1183640	46th Ave N. Ovhng Clayton St. to Fillmore St.: Temp Shoring @ E2	3	3	29-Oct-18	31-Oct-18	355	
CLUTICOD Stahlman N. Chang Cagnaria Di Filhore S. 1-Hir Debrina L. Change Clutter Clutte		☐ CBS1183610	46th Ave N. Ovhng Clayton St. to Fillmore St.: Drill Shaft @ N. Trench Wall E2	4	4	01-Nov-18	07-Nov-18	361	II. 46th Ave N. Ovhng Clayton St∴to Fillmore St∷Drill Shaft @ N. Trench Walt E2:
### COST 19,000 ### CONTROLOGY Copyrin (b) for Ferror (b) for Ferror (c) for Ferr		☐ CBS1183620	46th Ave N. Ovhng Clayton St. to Fillmore St.: F/R/P Abutment E2	8	8	09-Nov-18	21-Nov-18	361	. 18: 46th Ave:N. Ovhng:Clayton St. to:Fillmone St.: F/R/P Abutment E2
CRESTRAND Color		CBS1183630	46th Ave N. Ovhng Clayton St. to Fillmore St.: F/R/P Backwall E2	6	6	27-Nov-18	05-Dec-18	361	l :46th:Ave N.:Ovhng Clayton St.;to Fillmore St.: F/R/P Backwall E2
CUSTINGSON COST No. N. Overg Capter (i) to 1 Filter St. Cost		CBS1183590	46th Ave N. Ovhng Clayton St. to Fillmore St.: Drill Shaft at Median Column E2	4	4	02-Jul-19	09-Jul-19	240	1 46th Ave N. Ovhng Clayton St.; to Fillmore St.: Drill Shaft at Median Column E2
### All Shirts N. Dung Culyon St. or Finners St. Was closes & February St. Dung St. or Finners St. Was closes & February St. Or Finners St. O		CBS1183660	46th Ave N. Ovhng Clayton St. to Fillmore St.: F/R/P Median Column E2	8	8	11-Jul-19	22-Jul-19	242	□ 46th Ave N. Ovhrig Clayton St. to Fillmore St; F/R/P Median Column E2
CRESTICATION Color Clayer St. Filtered St. Floor Delinaries of Street St. Floor St. Floor St. Flo		CBS1183600	46th Ave N. Ovhng Clayton St. to Fillmore St.: F/R/P Straddle Beam E2	15	15	23-Jul-19	13-Aug-19	242	□ 46th Ave N. Ovhng Clayton St; to Fillmore St;: F/R/P Straddle Beam €2
COSTILUZIO		Straddle Bent E1		159	159	29-Oct-18	20-Aug-19	240	
CS5193720 480 Ave N. Cohing Claston S. to Filtron S. Tierro Sharing for Strade Beam D		_	46th Ave N. Ovhng Clayton St. to Fillmore St.: Road Demo & Removals @ E1	3	3	29-Oct-18	31-Oct-18	355	I :46th'Ave N.:Ovhng Clayton:St.:to Fillmore St.: Road:Demb &:Rembvals:@ E1
CBS100396 dBit Ave N. Orley Clayer St. to Filtrore St. Drill State @ N. Trend Wall ET 4 4 10 New 14 27 New 14 355 1 dBit Ave N. Orley Clayer St. to Filtrore St. Filtr Residence ET 6 8 27 New 14 10 Dec 18 355 1 dBit Ave N. Orley Clayer St. to Filtrore St. Filtr Residence ET 6 8 27 New 14 10 Dec 18 355 1 dBit Ave N. Orley Clayer St. to Filtrore St. Filtr Residence ET 6 8 17 New 14 10 Dec 18 355 1 dBit Ave N. Orley Clayer St. to Filtrore St. Filtr Residence ET 4 4 11 Dec 18 355 1 dBit Ave N. Orley Clayer St. to Filtrore St. Filtr Residence ET 4 4 11 Dec 18 355 1 dBit Ave N. Orley Clayer St. to Filtrore St. Filtr Residence ET 4 4 11 Dec 18 355 1 dBit Ave N. Orley Clayer St. to Filtrore St. Filtr Residence ET 4 4 11 Dec 18 355 3 dBit Ave N. Orley Clayer St. to Filtrore St. Filtr Residence ET 4 4 11 Dec 18 355 3 dBit Ave N. Orley Clayer St. to Filtrore St. Filtr Residence ET 4 4 11 Dec 18 355 3 dBit Ave N. Orley Clayer St. to Filtrore St. Structure ET 4 4 11 Dec 18 3 4 4 4 4 4 4 4 4 4		CBS1183725	Construct 46th Ave N. Ovhng Clayton St. to Fillmore St.: Straddle Beam E1	159	159	29-Oct-18	20-Aug-19	240	Construct 46th Ave N. Ovhng Clayton St. to Fillmore St.::Straddle: Beam E1
CRESTREATION After No. Charge Clayer's St. to Finance St. FREFT Advantable S. 27 Nov-18 10-0p-16 355 1 - 460 Ae N Charge Clayer's St. to Finance St. FREFT Advantable S. 1 - 400 Ae N Charge Clayer's St. to Finance St. FREFT Advantable S. 1 - 400 Ae N Charge Clayer's St. to Finance St. FREFT Advantable S. 1 - 400 Ae N Charge Clayer's St. to Finance St. FREFT Advantable S. 1 - 400 Ae N Charge Clayer's St. to Finance St. FREFT Advantable S. 1 - 400 Ae N Charge Clayer's St. to Finance St. FREFT Advantable S. 1 - 400 Ae N Charge Clayer's St. to Finance St. FREFT Advantable S. 1 - 400 Ae N Charge Clayer's St. to Finance St. FREFT Advantable S. 1 - 400 Ae N Charge Clayer's St. to Finance St. FREFT Advantable S. 1 - 400 Ae N Charge Clayer's St. to Finance St. FREFT Advantable S. 1 - 400 Ae N Charge Clayer's St. to Finance St. FREFT Advantable S. 1 - 400 Ae N Charge Clayer's St. to Finance St. Special Ae N Charge Clayer's St. to		CBS1183720	46th Ave N. Ovhng Clayton St. to Fillmore St.: Temp Shoring for Straddle Beam E1	8	8	01-Nov-18	15-Nov-18	355	46th Ave:N. Ovhng Clayton St. to Fillmore St.: Temp Shoring for Straddle Beam; E1
CBS116270 48h-Are N. Oving Claylon St. or Filtrare St. FRP Standard E1 0 0 1 11-Dat 18 20 Dec 18 355		CBS1183690	46th Ave N. Ovhng Clayton St. to Fillmore St.: Drill Shaft @ N. Trench Wall E1	4	4	16-Nov-18	21-Nov-18	355	I. 46th Ave.N. Ovhrig Clayton St. to Fillmore St.: Drill Shaft @ N. Trench Wall E1.
CBS118370 48th Ave N. Oving Clayton St. Di Filmore St.: Drill Shaft at Median Column E1 4 4 11-Ab-19 290 250 21 48th Ave N. Oving Clayton St. Di Filmore St.: Fifty Median Column E1 5 5 50-Ab-19 290 25		CBS1183700	46th Ave N. Ovhng Clayton St. to Fillmore St.: F/R/P Abutment E1	8	8	27-Nov-18	10-Dec-18	355	□ 46th Ave N. Ovhng Clayton St. to Fillmore St.: F/R/P Abutment E1:
CBS1183740 48th Ave N. Oving Clayton St. to Filmore St. FRIP Median Column E1 8 0 17-Jul 19 30-Jul 19 240 8 8 ability with Column E1 8 0 17-Jul 19 30-Jul 19 240 8 8 ability with Column E1 9 15 30-Jul 19 25-Jul 19 240 8 8 ability with Column E1 9 15 30-Jul 19 25-Jul		CBS1183710	46th Ave N. Ovhng Clayton St. to Fillmore St.: F/R/P Backwall E1	6	6	11-Dec-18	20-Dec-18	355	II. 46th Ave:N. Ovhng:Clayton St. to:Fillmore St.::F/R/P Backwall:E1:
CSS118360 46th Ave N. Oving Caylon St. to Filtron St. Structural Backfill Behind 3 3 SN Nov. 18 05 Doc. 18 356 Control 46th Ave N. Oving Caylon St. to Filtron St. Structural Backfill Behind 3 3 SN Nov. 18 05 Doc. 18 356 Control 46th Ave N. Oving Caylon St. to Filtron St. Structural Backfill Behind 3 3 Or-Doc. 18 350 Oving St. 18 50 Doc. 19 256 Control 46th Ave N. Oving Caylon St. to Filtron St. Structural Backfill Behind 3 Or-Doc. 18 1-Doc. 10 300 Doc. 19 256 Control 46th Ave N. Oving Caylon St. to Filtron St. Structural Backfill Behind 3 Or-Doc. 18 1-Doc. 10 300 Doc. 19 256 Control 46th Ave N. Oving Caylon St. to Filtron St. Structural Backfill Behind 3 Or-Doc. 18 1-Doc. 10 300 Doc. 19 256 Control 46th Ave N. Oving Caylon St. to Filtron St. Structural Backfill Behind 3 Or-Doc. 18 1-Doc. 10 300 Doc. 19 256 Control 46th Ave N. Oving Caylon St. to Filtron St. Structural Backfill Behind 3 Or-Doc. 18 1-Doc. 10 300 Doc. 19 256 Control 46th Ave N. Oving Caylon St. to Filtron St. Structural Backfill Behind 3 Or-Doc. 18 1-Doc. 10 300 Doc. 19 256 Control 46th Ave N. Oving Caylon St. to Filtron St. Structural Backfill Behind 3 Or-Doc. 18 1-Doc. 10 300 Doc. 19 256 Control 46th Ave N. Oving Caylon St. to Filtron St. Structural Backfill Behind 3 Or-Doc. 18 1-Doc. 10 300 Doc. 19 256 Control 46th Ave N. Oving Caylon St. to Filtron St. Structural Backfill Behind 3 Or-Doc. 19 256 Control 46th Ave N. Oving Caylon St. to Filtron St. Span 12 Septemback Overland Backfill Behind Abdinant St. Span 12 Septemback Overland Backfill Behind Abdinant St. Span 12 Septemback Overland Backfill Behind Abdinant St. Span 12 Septemback Overland Backfill Behind Abdinant St. Span 12 Septemback Overland Backfill Behind Abdinant St. Span 12 Septemback Overland Backfill Behind Abdinant St. Span 12 Septemback Overland Backfill Behind Abdinant St. Span 12 Septemback Overland Backfill Behind Abdinant St. Span 12 Septemback Overland Backfill Behind Abdinant St. Span 12 Septemback Overland Backfill Behind Abdinant St. Span 12 Septemback Overland Backfill B		CBS1183670	46th Ave N. Ovhng Clayton St. to Fillmore St.: Drill Shaft at Median Column E1	4	4	11-Jul-19	16-Jul-19	240	. II: 46th Ave N. Ovhng Clayton St. to Fillmore St.::Drill Shaft at Median Column E1
### Superstructure Spans 8.2 ### Ave N. Oving Cityler St. to Filmore St. Structural Baskill Behind 3 3 30 Nov 16 30 Oct 19 256 ### CISS1153330 Adultiment E3 469 Ave N. Oving Cityler St. to Filmore St. Superstructure 165 165 30 Nov 16 30 Oct 19 256 ### CISS1153370 Adultiment E3 469 Ave N. Oving Cityler St. to Filmore St. Superstructure 165 165 30 Nov 16 30 Oct 19 256 ### CISS1153370 Adultiment E3 1 Adultiment E3		CBS1183740	46th Ave N. Ovhng Clayton St. to Fillmore St.: F/R/P Median Column E1	8	8	17-Jul-19	29-Jul-19	240	D: 46th Ave N. Ovhng Clayton St. to Fillmore St.: F/R/P Median Column E1:
## CBS1183790 Adth Ave N. Ovring Clayton St. to Filmore St.: Structural Backfill Behind 3 3 30-Nov-18 50-De-18 355		CBS1183680	46th Ave N. Ovhng Clayton St. to Fillmore St.: F/R/P Straddle Beam E1	15	15	30-Jul-19	20-Aug-19	240	□ 46th Ave N. Ovhng Clayton St. to Fillmore St.:F/R/P Straddle Beam E1
## CBS1183790 Adth Ave N. Ovring Clayton St. to Filmore St.: Structural Backfill Behind 3 3 30-Nov-18 50-De-18 355		Superstructure Spans	1 & 2	185	185	30-Nov-18	30-Oct-19	256	
CB5118385 Construct 46th Ave N. Ovhing Clayton St. to Fillmore St.: Superstructure 185 185 30-Nov-18 30-Oct-19 256 CB51183770 Author No Ovhing Clayton St. to Fillmore St.: Superstructure 185 185 30-Nov-18 30-Oct-19 30-Oct-19 256 CB51183780 Author No Ovhing Clayton St. to Fillmore St.: Superstructure 185 Author No Ovhing Clayton St. to Fillmore St.: Superstructure 185 Author No Ovhing Clayton St. to Fillmore St.: Superstructure 185 Author No Ovhing Clayton St. to Fillmore St.: Superstructure 185 Author No Ovhing Clayton St. to Fillmore St.: Superstructure: 15 15 23-Aug-19 16-Sep-19 240 CB51183400 Author No Ovhing Clayton St. to Fillmore St.: Span 1-Set Glidere & Brace 2 2 21-Aug-19 22-Aug-19 240 CB51183400 Author No Ovhing Clayton St. to Fillmore St.: Span 1-Set Glidere & Brace 2 22-Aug-19 240 CB51183400 Ovhing Clayton St. to Fillmore St.: Span 1-Set Glidere & Brace 2 22-Aug-19 240 CB51183400 Ovhing Clayton St. to Fillmore St.: Span 1-Set Glidere & Brace 2 22-Aug-19 240 CB51183400 Ovhing Clayton St. to Fillmore St.: Span 1-Set Glidere & Brace 2 22-Aug-19 240 CB51183400 Ovhing Clayton St. to Fillmore St.: Span 1-Set Glidere & Brace 2 22-Aug-19 240 CB51183400 Ovhing Clayton St. to Fillmore St.: Span 1-Set Glidere & Brace 2 22-Aug-19 240 CB51183400 Báth Ave N. Ovhing Clayton St. to Fillmore St.: Span 1-Set Glidere & Brace 2 22-Aug-19 240 CB51183400 Báth Ave N. Ovhing Clayton St. to Fillmore St.: Span 1-Set Span		_	46th Ave N. Ovhng Clayton St. to Fillmore St.: Structural Backfill Behind					395	I 46th Ave N. Ovhho Clayton St. to Fillmore St.: Structural Backfill Behind Abutment E3
Abdiment E2 CBS1183780 46th Ave N. Ovhing Clayton St. to Fillmore St. Span 1 - Set Girders & Brace 2 2 15 Aug-19 16 Aug 19 242 CBS1183410 46th Ave N. Ovhing Clayton St. to Fillmore St. Span 1 - Set Girders & Brace 2 2 2 15 Aug-19 22 Aug-19 24 CBS1183450 46th Ave N. Ovhing Clayton St. to Fillmore St. Span 1 - Set Girders & Brace 2 2 2 14 Aug-19 22 Aug-19 24 CBS1183450 46th Ave N. Ovhing Clayton St. to Fillmore St. Span 1 & 2 Superstructure: 15 15 23 Aug-19 16 Sep-19 240 CBS1183450 A6th Ave N. Ovhing Clayton St. to Fillmore St. Span 1 & 2 Superstructure: 15 15 23 Aug-19 16 Sep-19 240 CBS1183450 A6th Ave N. Ovhing Clayton St. to Fillmore St. Span 1 & 2 Superstructure: 15 15 25 Sep-19 240 CBS1183450 A6th Ave N. Ovhing Clayton St. to Fillmore St. Span 1 & 2 Superstructure: 15 15 25 Sep-19 240 CBS1183450 A6th Ave N. Ovhing Clayton St. to Fillmore St. Span 1 & 2 Superstructure: 2 Sep-18 25 Sep-19 240 CBS1183450 A6th Ave N. Ovhing Clayton St. to Fillmore St. Span 1 & 2 Superstructure: 2 Sep-18 25 Sep-19 240 CBS1183450 A6th Ave N. Ovhing Clayton St. to Fillmore St. Span 1 & 2 Superstructure: 3 Superstructure:		CBS1183385		185	185	30-Nov-18	30-Oct-19	256	Construct 46th Ave N. Ovhnig Clayton St. to Fillmore St. Superstructure
Abutment E1 CBS1183410 46th Ave N. Ovhing Clayton St. to Fillmore St.: Span 1 - Set Girders & Brace 2 2 15-Aug-19 16-Aug-19 242 CBS1183410 46th Ave N. Ovhing Clayton St. to Fillmore St.: Span 2 - Set Girders & Brace 2 2 21-Aug-19 22-Aug-19 240 CBS1183420 46th Ave N. Ovhing Clayton St. to Fillmore St.: Span 182 - Superstructure: 15 15 23-Aug-19 16-Sep-19 240 Overhange/Decking/Rebatr CBS1183450 46th Ave N. Ovhing Clayton St. to Fillmore St.: Span 182 - Superstructure: 4 1 17-Sep-19 23-Sep-19 240 CBS1183450 46th Ave N. Ovhing Clayton St. to Fillmore St.: Span 182 - Superstructure: 4 1 17-Sep-19 23-Sep-19 240 CBS1183450 46th Ave N. Ovhing Clayton St. to Fillmore St.: Span 182 - Superstructure: 4 1 17-Sep-19 23-Sep-19 240 CBS1183450 46th Ave N. Ovhing Clayton St. to Fillmore St.: Span 182 - FiRIP Approach Slab 5 5 25-Sep-19 02-Oct-19 240 CBS1183450 46th Ave N. Ovhing Clayton St. to Fillmore St.: Span 182 - Superstructure: Curb 6 6 25-Sep-19 02-Oct-19 240 CBS1183450 46th Ave N. Ovhing Clayton St. to Fillmore St.: Span 182 - Superstructure: Curb 6 6 25-Sep-19 02-Oct-19 240 CBS1183450 46th Ave N. Ovhing Clayton St. to Fillmore St.: Span 182 - Superstructure: Curb 6 6 25-Sep-19 02-Oct-19 240 CBS1183450 46th Ave N. Ovhing Clayton St. to Fillmore St.: Span 182 - Superstructure: Stewark 6 6 6 03-Oct-19 11-Oct-19 274 CBS1183450 46th Ave N. Ovhing Clayton St. to Fillmore St.: Span 182 - Superstructure: Stewark 6 6 03-Oct-19 11-Oct-19 256 CBS1183450 46th Ave N. Ovhing Clayton St. to Fillmore St.: Span 182 - Superstructure: Stewark 6 6 03-Oct-19 11-Oct-19 256 CBS1183450 46th Ave N. Ovhing Clayton St. to Fillmore St.: Span 182 - Superstructure: Stewark 6 6 03-Oct-19 11-Oct-19 256 CBS1183450 46th Ave N. Ovhing Clayton St. to Fillmore St.: Span 182 - Superstructure: Stewark 6 03-Oct-19 11-Oct-19 256 CBS1183450 46th Ave N. Ovhing Clayton St. to Fillmore St.: Span 182 - Superstructure: Stewark 7 03 03 04-Oct-19 17-Oct-19 256 CBS1183450 46th Ave N. Ovhing Clayton St. to Fillmore St.: Span 182 - Superstructure: Stew		CBS1183770		3	3	07-Dec-18	11-Dec-18	392	II. 46th Ave N. Ovhng Clayton St. to Fillmoré St.: Structural Backfill Behind Abutment E2
CBS118350 46th Ave N. Ovhng Clayton St. to Fillmore St.: Span 2 - Set Girders & Brace 2 2 21-Aug-19 240		CBS1183780		3	3	21-Dec-18	27-Dec-18	384	II. 46th Ave N. Ovhng Clayton St. to Fillmore St.: Structural Backfill Behind Abutment E1
CBS1183420		CBS1183410	46th Ave N. Ovhng Clayton St. to Fillmore St.: Span 1 - Set Girders & Brace	2	2	15-Aug-19	16-Aug-19	242	I 46th Ave N. Ovhng Clayton St. to Fillmore St.: Span 1 - Set Girdens & Brace
Overhangs/Decking/Rebar CBS1183450 48th Ave N. Ovhng Clayton St. to Fillmore St.: Span 182 - Superstructure: 4 4 17-Sep-19 23-Sep-19 240 il. 48th Ave N. Ovhng Clayton St. to Fillmore St.: Span 182 - Superstructure: 5 5 25-Sep-19 01-Oct-19 274 il. 48th Ave N. Ovhng Clayton St. to Fillmore St.: Span 182 - Superstructure: Curb & 6 6 25-Sep-19 02-Oct-19 240 il. 48th Ave N. Ovhng Clayton St. to Fillmore St.: Span 182 - Superstructure: Curb & 6 6 25-Sep-19 02-Oct-19 240 il. 48th Ave N. Ovhng Clayton St. to Fillmore St.: Span 182 - Superstructure: Curb & 6 6 25-Sep-19 01-Oct-19 274 il. 48th Ave N. Ovhng Clayton St. to Fillmore St.: Span 182 - Superstructure: Curb & 6 6 25-Sep-19 02-Oct-19 240 il. 48th Ave N. Ovhng Clayton St. to Fillmore St.: Span 182 - Superstructure: Curb & 6 6 25-Sep-19 01-Oct-19 274 il. 48th Ave N. Ovhng Clayton St. to Fillmore St.: Span 182 - Superstructure: Curb & 6 6 25-Sep-19 01-Oct-19 274 il. 48th Ave N. Ovhng Clayton St. to Fillmore St.: Span 182 - Superstructure: Curb & 6 6 25-Sep-19 01-Oct-19 274 il. 48th Ave N. Ovhng Clayton St. to Fillmore St.: Span 182 - Superstructure: St. Span 182 - Superstructure: St. Span 182 - Superstructure: St. Span 182 - Superstructure: St. Span 182 - Superstructure: St. Super		CBS1183510	46th Ave N. Ovhng Clayton St. to Fillmore St.: Span 2 - Set Girders & Brace	2	2	21-Aug-19	22-Aug-19	240	Il 46th Ave N. Ovhrig Clayton St. to Fillmore St.: Span 2 - Set Girders & Brace
Bidwell dry run & Piace Deck		☐ CBS1183420		15	15	23-Aug-19	16-Sep-19	240	□ 46th Ave N. Ovhng Clayton St. to Fillmore St.: Span 1&2:- Superstructure:: Overhangs/Decking/Rebar
E1 CBS1183460		☐ CBS1183450	46th Ave N. Ovhng Clayton St. to Fillmore St.: Span 1&2 - Superstructure: Bidwell dry run & Place Deck	4	4	17-Sep-19	23-Sep-19	240	II: 46th Ave N. Ovhng Clayton St. to Fillmore St.: Span 1&2 - Superstructure: Bidwell dry run & Place Deck
8. Gutter CBS1183790 46th Ave N. Ovhng Clayton St. to Fillmore St.: Span 1&2: F/R/P Approach Slab 5 5 25-Sep-19 01-Oct-19 274 1 1: 48th Ave N. Ovhng Clayton St. to Fillmore St.: Span 1&2: F/R/P Approach Slab 5 5 25-Sep-19 01-Oct-19 240 1: 48th Ave N. Ovhng Clayton St. to Fillmore St.: Waterproofing membrane 2 2 03-Oct-19 04-Oct-19 240 1: 48th Ave N. Ovhng Clayton St. to Fillmore St.: Waterproofing membrane 3 03-Oct-19 04-Oct-19 256 1: 48th Ave N. Ovhng Clayton St. to Fillmore St.: 1&2 - Superstructure: Sidewalk 6 6 03-Oct-19 11-Oct-19 256 1: 48th Ave N. Ovhng Clayton St. to Fillmore St.: 1&2 - Superstructure: Sidewalk 6 6 03-Oct-19 09-Oct-19 166 1: 48th Ave N. Ovhng Clayton St. to Fillmore St.: Span 1&2 - Superstructure: HMA 2 2 08-Oct-19 09-Oct-19 166 1: 46th Ave N. Ovhng Clayton St. to Fillmore St.: Span 1&2 - Superstructure	☐ CBS1183400	46th Ave N. Ovhng Clayton St. to Fillmore St.: Span 1&2 - F/R/P Approach Slab E1	5	5	25-Sep-19	01-Oct-19	274	I 46th Ave N∴Ovhng Clayton St. to Fillmore St.: Span 182 - F/R/P Approach Slab E1	
E1 CBS1183470 46th Ave N. Ovhng Clayton St. to Fillmore St.: Waterproofing membrane 2 2 03-Oct-19 04-Oct-19 240 CBS1183800 46th Ave N. Ovhng Clayton St. to Fillmore St.: 182 - Superstructure: Sidewalk 6 6 03-Oct-19 11-Oct-19 256 CBS1183480 46th Ave N. Ovhng Clayton St. to Fillmore St.: Span 182 - Superstructure: HMA 2 2 08-Oct-19 09-Oct-19 166 CBS1183430 46th Ave N. Ovhng Clayton St. to Fillmore St.: Bridge Rail Type 7 3 3 14-Oct-19 17-Oct-19 256 If 46th Ave N. Ovhng Clayton St. to Fillmore St.: Bridge Rail Type 7		☐ CBS1183460		6	6	25-Sep-19	02-Oct-19	240	l 46th Ave N.∶Ovhng Clayton⊱St.∶to Fillmore St.: Span 182 - Superstructure: Cùrb & Gutter
CBS1183800 46th Ave N. Ovhng Clayton St. to Fillmore St.: 1&2 - Superstructure: Sidewalk 6 6 03-Oct-19 11-Oct-19 256 CBS1183480 46th Ave N. Ovhng Clayton St. to Fillmore St.: Span 1&2 - Superstructure: HMA 2 2 08-Oct-19 09-Oct-19 166 CBS1183430 46th Ave N. Ovhng Clayton St. to Fillmore St.: Span 1&2 - Superstructure: HMA 2 1 09-Oct-19 166 CBS1183430 46th Ave N. Ovhng Clayton St. to Fillmore St.: Bridge Rail Type 7 3 3 14-Oct-19 17-Oct-19 256		☐ CBS1183790		5	5	25-Sep-19	01-Oct-19	274	I 46th Ave N. Ovhng Clayton St. to Fillmore St. t Span 182: F/R/P Approach Slab E1
GBS1183480 46th Ave N. Ovhng Clayton St. to Fillmore St.: Span 1&2 - Superstructure: HMA 2 2 08-Oct-19 09-Oct-19 166 II 46th:Ave N. Ovhng Clayton St. to Fillmore St.: Span 1&2 - Superstruct over Deck CBS1183430 46th Ave N. Ovhng Clayton St. to Fillmore St.: Bridge Rail Type 7 3 3 14-Oct-19 17-Oct-19 256 II 46th:Ave N. Ovhng Clayton St. to Fillmore St.: Bridge Rail Type 7		CBS1183470		2	2	03-Oct-19	04-Oct-19	240	l 46th'Avè N. Qvhhġ Clayton St. to Fillmore St.: Waterproofing membrane
over Deck CBS1183430 46th Ave N. Ovhng Clayton St. to Fillmore St.: Bridge Rail Type 7 3 3 14-Oct-19 17-Oct-19 256 11 46th Ave N. Ovhng Clayton St. to Fillmore St.: Bridge Rail Type 7		☐ CBS1183800	46th Ave N. Ovhng Clayton St. to Fillmore St.: 1&2 - Superstructure: Sidewalk	6	6	03-Oct-19	11-Oct-19	256	46th Ave N. Ovhing Clayton St. to Fillmore St.: 182 - Superstructure: Sidewalk:
□ CBS1183430 46th Ave N. Ovhng Clayton St. to Fillmore St.: Bridge Rail Type 7 3 3 14-Oct-19 17-Oct-19 256		CBS1183480		2	2	08-Oct-19	09-Oct-19	166	il 46th:Ave N. Ovhng Claytori St. to Fillmore St.: Span:1:82 - Supelstructure: HMA:over:Deck
Remaining Level of Effort Remaining Work		CBS1183430		3	3	14-Oct-19	17-Oct-19	256	I. 46th Ave N. Ovhng Clayton St. to Fillmore St.:Bridge Rall Type 7
Remaining Level of Effort Remaining Work Actual Level of Effort Critical Remaining Work CENTRAL 70		-	Remaining Work	CEN	ITR/	AL 70			co ♥ Central 70

Actual Work

Milestone

Page 291 of 399 TASK filter: All Activities



		ACTIVITY Name	Orgi Dur R	ioiii bai	Start	Finish	Float	017 2018 2019 2020 2021 2022 2023
Service Serv								
TOUR 1000	_		3	3	18-Oct-19	23-Oct-19		II. 46th Ave N. Ovhng Clayton St. to Fillmore St.: Paint / Coat Wal Panels (Anti Graffiti)
## State of Congression for Different St. Spenish (Congression St. Different St. Spenish (Congression St. Different St. Spenish (Congression St. Different St. Spenish (Congression St. Different St. Spenish (Congression St. Different St. Spenish (Congression St. Different St. Spenish (Congression St. Different St. Spenish (Congression St. Different St. Different St. Spenish (Congression St. Different St.	CBS1183490	46th Ave N. Ovhng Clayton St. to Fillmore St.: Chain Link Fence on Bridge Rail	5	5	24-Oct-19	30-Oct-19	256	II :46th Ave N.:Ovhng Clayton;St. td Fillmore St.: Chain Link:Fende on Bridge Rail
### Administration of Computer Computer Computer Trains Centre To Computer Trains Centre To Computer Trains Centre To Computer Trains Centre To Computer Trains Centre To Computer Trains Centre Trains Centre To Computer Trains Centre To Computer Trains Centre Trains Ce	■ RDW.14080		3	3	24-Oct-19	28-Oct-19	256	t 46th Ave N. Ovhng Clayton St. to Fillmore St.; Span 1&2: Place MOT Signs/ Striping
File Control File	■ RDW.14090		2	2	29-Oct-19	30-Oct-19	256	l :46th Ave N.:Ovhng Clayton:St. to Fillmore St.: Span:1&2: Seeding/Mulching/Landscap
Full Discourage Classes and Service (17)	CBS1183440		0	0		30-Oct-19	256	♦ 46th Ave N. Ovhng Clayton St. to Fillmore St.; Complete Traffid Switch To Stage 4 Alig
## PLL WISSO Document Service Color Color Document Document Color Document Documen	Fillmore St. Bridge over I-7	70 - Station 2044+50 to Station 2045+00	81	81	02-Oct-18	20-Mar-19	374	
FILL MSCIGN.COO Dispose Dispos			81					Close; Fillmore; Street; & Bridge; over; 1-70
First ACCURROON	FILL.MS.BGN.0000	Begin Fillmore St. Bridge	0	0	02-Oct-18		372	
FLLWES UNION Primor Spread on Final State of Section Fluw Fluorist State on Final State on Fluorist State Fluorist State on Fluorist State Fluorist State on Fluorist State Fluorist State on Fluorist State Fluorist State on Fluorist State Fluorist State on Fluorist State Fluorist State on Fluorist State Fluorist State on Fluorist State Fluorist State on Fluorist State Fluorist State on Fluorist State Fluorist State on Fluorist State Fluorist State on Fluorist State Fluorist State on Fluorist State Fluorist State on Fluorist State Fluorist Stat	FILL.MS.CMP.0000	Fillmore St. Bridge Complete	0	0		20-Mar-19	374	······································
Fig. Wide Sillation Fig. Prime Serve out 17 Secretary Fig. Prime Serve out 17 Secretary Fig. Sec. 18 S	Substructure		46	46	02-Oct-18	21-Dec-18	372	
CR5112000 Filtrane SL extgps - Anal 3 Storing for Treatment 6	_	Fillmore Street over I-70 Substructure	46	46	02-Oct-18	21-Dec-18	372	Filmore Street over I-70/Substructure
CBS112770	Abutment 3		32	32	02-Oct-18	27-Nov-18	384	
GSS1127100 Filtrone St. Bridge - Mark 1 Floor Removal/Strate Floor R	GBS1120900	Fillmore St. Bridge - Abut 3: Shoring for Trench Exc.	6	6	02-Oct-18	09-Oct-18	372	1 Fillmore St. Bridge - Abut 3: Shoring for Trench Exc.
CBS1121140 Filtrone S. Eridge - Aud S. Discuser E. De Austream CBS121190 Filtrone S. Eridge - Aud S. Discuser E. De Austream CBS121190 Filtrone S. Eridge - Aud S. Discuser E. De Austream CBS121190 Filtrone S. Eridge - Aud S. Discuser E. De Austream CBS121190 Filtrone S. Eridge - Aud S. Discuser E. De Austream CBS121190 Filtrone S. Eridge - Aud S. Discuser E. De Austream CBS121190 Filtrone S. Eridge - Aud S. Discuser E. De Austream CBS121190 Filtrone S. Eridge - Aud S. Discuser E. De Austream CBS121190 Filtrone S. Eridge - Aud S. Discuser E. De Austream CBS121190 Filtrone S. Eridge - Aud S. Discuser E. De Austream CBS121190 Filtrone S. Eridge - Aud S. Discuser E. De Austream CBS121190 Filtrone S. Eridge - Aud S. Discuser E. De Austream CBS121190 Filtrone S. Eridge - Aud S. Discuser E. De Austream CBS121190 Filtrone S. Eridge - Aud S. Discuser E. De Austream CBS121190 Filtrone S. Eridge - Part S. Discuser E. De Austream CBS121190 Filtrone S. Eridge - Part S. Discuser E. De Austream CBS121190 Filtrone S. Eridge - Part S. Discuser E. De Austream CBS121190 Filtrone S. Eridge - Part S. Discuser E. De Austream CBS121190 Filtrone S. Eridge - Part S. Discuser E. De Austream CBS121190 Filtrone S. Eridge - Part S. Discuser E. De Austream CBS121190 Filtrone S. Eridge - Part S. Discuser E. De Austream CBS121190 Filtrone S. Eridge - Part S. Discuser E. De Austream CBS121190 Filtrone S. Eridge - Part S. Discuser E. De Austream CBS121190 Filtrone S. Eridge - Part S. Discuser E. De Austream CBS121190 Filtrone S. Eridge - Part S. Discuser E. De Austream CBS121190 Filtrone S. Eridge - Part S. Discuser E. De Austream CBS121190 Filtrone S. Eridge - Part S. Discuser E. De Austream CBS121190 Filtrone S. Eridge - Part S. Discuser E. De Austream CBS121190 Filtrone S. Eridge - Part S. Discuser E. De Austream CBS121190 Filtrone S. Eridge - Part S. Discuser E. De Austream CBS121190 Filtrone S. Eridge - Part S. Discus	☐ CBS1121790	Fillmore St. Bridge - Abut 3: Ro ad Remov al/Struct. Excavation	3	3	10-Oct-18	15-Oct-18	372	
CBS1121140 Filtrone S. Eridge - Aud S. Discuser E. De Austream CBS121190 Filtrone S. Eridge - Aud S. Discuser E. De Austream CBS121190 Filtrone S. Eridge - Aud S. Discuser E. De Austream CBS121190 Filtrone S. Eridge - Aud S. Discuser E. De Austream CBS121190 Filtrone S. Eridge - Aud S. Discuser E. De Austream CBS121190 Filtrone S. Eridge - Aud S. Discuser E. De Austream CBS121190 Filtrone S. Eridge - Aud S. Discuser E. De Austream CBS121190 Filtrone S. Eridge - Aud S. Discuser E. De Austream CBS121190 Filtrone S. Eridge - Aud S. Discuser E. De Austream CBS121190 Filtrone S. Eridge - Aud S. Discuser E. De Austream CBS121190 Filtrone S. Eridge - Aud S. Discuser E. De Austream CBS121190 Filtrone S. Eridge - Aud S. Discuser E. De Austream CBS121190 Filtrone S. Eridge - Aud S. Discuser E. De Austream CBS121190 Filtrone S. Eridge - Aud S. Discuser E. De Austream CBS121190 Filtrone S. Eridge - Part S. Discuser E. De Austream CBS121190 Filtrone S. Eridge - Part S. Discuser E. De Austream CBS121190 Filtrone S. Eridge - Part S. Discuser E. De Austream CBS121190 Filtrone S. Eridge - Part S. Discuser E. De Austream CBS121190 Filtrone S. Eridge - Part S. Discuser E. De Austream CBS121190 Filtrone S. Eridge - Part S. Discuser E. De Austream CBS121190 Filtrone S. Eridge - Part S. Discuser E. De Austream CBS121190 Filtrone S. Eridge - Part S. Discuser E. De Austream CBS121190 Filtrone S. Eridge - Part S. Discuser E. De Austream CBS121190 Filtrone S. Eridge - Part S. Discuser E. De Austream CBS121190 Filtrone S. Eridge - Part S. Discuser E. De Austream CBS121190 Filtrone S. Eridge - Part S. Discuser E. De Austream CBS121190 Filtrone S. Eridge - Part S. Discuser E. De Austream CBS121190 Filtrone S. Eridge - Part S. Discuser E. De Austream CBS121190 Filtrone S. Eridge - Part S. Discuser E. De Austream CBS121190 Filtrone S. Eridge - Part S. Discuser E. De Austream CBS121190 Filtrone S. Eridge - Part S. Discus	CBS1121110	Fillmore St. Bridge - Abut 3: Install Tangent Caissons	10	10	16-Oct-18	31-Oct-18	372	☐ Fillmorte St. Bridge - Abut B: Install Tangent Caissons
CBS1121190 Finor S. Bridge - And 3 FINP Advanced 5 5 0.0 Nov.10 1.0 Nov.18 364 1. Finor S. Bridge - And 3 Fine Advanced 1. Finor S. Bridge - And 3 Fine Advanced 1.0 Nov.18 3. N		, , ,	1	1				
CREST121190		_	5	5				
C85121919 Filmore St. Bridge Abut 8 Procost Core. Wal Found Front Food 7 7 7 13 No. 18 27 No. 18 394 3 Filmore St. Bridge Abut 2 Procost Core. Wal Found Front Food 7 7 7 13 No. 18 27 No. 18 395 375 3 Filmore St. Bridge Abut 2 Procost Core. Wal Found per Access Development 7 7 7 2 No. 10 No. 18 375 3 Filmore St. Bridge Abut 2 Procost Core. Wal Found per Access Development 7 7 7 2 No. 10 No. 18 375 3 Filmore St. Bridge Abut 2 Procost Core. Wal Found per Access Development 7 7 7 2 No. 10 No. 18 375 3 Filmore St. Bridge Abut 2 Procost Core. Wal Found per Access Development 7 7 7 2 No. 10 No. 18 375 3 Filmore St. Bridge Abut 2 Procost Core. Wal Found per Access Development 7 7 7 2 No. 10 No. 18 375 3 Filmore St. Bridge Abut 2 Procost Core. Wal Found per Access Development 7 7 7 No. 10 No. 18 375 3 Filmore St. Bridge Abut 2 Procost Core. Wall Found per Access Development 7 8 No. 18 375 3 Filmore St. Bridge Abut 2 Procost Core. Wall Found per Access Development 7 8 No. 18 375 3 Filmore St. Bridge Abut 2 Procost Core. Wall Found per Access Development 7 8 No. 18 375 3 Filmore St. Bridge Abut 2 Procost Core. Wall Found per Access Development 7 8 No. 18 375 3 Filmore St. Bridge Abut 2 Procost Core. Wall Found 3 No. 18 No. 18 377 3 Filmore St. Bridge Abut 2 Procost Core. Wall Found 3 Procost Core. Wall Found 3 Procost Core. Wall			5	-				
Piers Pier			7	-				
CISTOCHITM Filmore SI, Bridge - Par 2: Executed down to middle plant/Access-Devoationing 4		Timble Gt. Bridge Float C. Freedst Gold. Wall failer Front Face	,	·				
GR\$1121100 Filmore S. Bridge - Per 2: FRIP Columns 7 7 16-Nov-18 29-Nov-18 375 1 Filmore S. Bridge - Per 2: FRIP Per Cap 7 7 30-Nov-18 375 1 Filmore S. Bridge - Per 2: FRIP Per Cap 7 7 30-Nov-18 372 1 Filmore S. Bridge - Per 2: FRIP Per Cap 7 7 30-Nov-18 372 1 Filmore S. Bridge - Per 2: FRIP Per Cap 7 7 30-Nov-18 372 1 Filmore S. Bridge - Per 2: FRIP Per Cap 7 7 30-Nov-18 372 1 Filmore S. Bridge - Per 2: FRIP Per Cap 7 30-Nov-18 372 1 Filmore S. Bridge - Per 2: FRIP Per Cap 7 30-Nov-18 372 1 Filmore S. Bridge - Per 2: FRIP Per Cap 372 1 Filmore S. Bridge - Per 2: FRIP Per Cap 372 3 3 3 3 3 3 3 3 3		Fillmore St. Bridge - Pier 2: Excavate down to middle pier/Access/Dewatering	4					I Filfmore St. Bridge - Pier 2: Excavate down to middle pier/Access/Dewatering
CBS112170 Fillmore St. Bridge - Pier 2: FRIP Columns 7 7 16-Nov-18 275 1 Fillmore St. Bridge - Pier 2: FRIP Pot Cap 7 7 30-Nov-18 375 1 Fillmore St. Bridge - Pier 2: FRIP Pot Cap 7 7 30-Nov-18 375 1 Fillmore St. Bridge - Pier 2: FRIP Pot Cap 7 7 30-Nov-18 372 1 Fillmore St. Bridge - Pier 2: FRIP Pot Cap 7 30-Nov-18 372 1 Fillmore St. Bridge - Abut 1: Read Fillmore St. Bridge - Abut 1: Read Fillmore St. Bridge - Abut 1: Read Fillmore St. Bridge - Abut 1: Bridge - Abut	CBS1121130	Fillmore St. Bridge - Pier 2: Drill Shafts	3	3	12-Nov-18	15-Nov-18	375	I Fillmore St. Bridge - Pier 2: Drill Shatts
CBS1121010 Filmore SI, Bridge - Pair 2; FRIP Pier Cap 7 7 30 Nov 18 13 Doc 18 375 1 Filmore SI, Bridge - Pair 2; FRIP Pier Cap 8 20 20 Nov 18 372 1 Filmore SI, Bridge - Pair 1; FRIP Pier Cap 1 7 7 7 7 7 7 7 7 7			7	7				······································
CBS1121001 Filmore St. Bridge - Abut 1: Road Removal Struct. Excavation 3 3 02-Nov-18 372 1 Filmore St. Bridge - Abut 1: Install Tangent Calastons 10 10 00-Nov-18 27-Nov-18 372 1 Filmore St. Bridge - Abut 1: Install Tangent Calastons 10 10 00-Nov-18 28-Nov-18 372 1 Filmore St. Bridge - Abut 1: Install Tangent Calastons 10 10 00-Nov-18 28-Nov-18 372 1 Filmore St. Bridge - Abut 1: Transar Ex & Abument 1 1 29-Nov-18 372 1 Filmore St. Bridge - Abut 1: First Packwall Miniment 5 5 5 5 11-Dec 18 19-Dec 18 372 1 Filmore St. Bridge - Abut 1: First Packwall Miniment 5 5 5 11-Dec 18 19-Dec 18 374 1 Filmore St. Bridge - Abut 1: First Packwall Miniment 5 5 5 11-Dec 18 19-Dec 18 374 1 Filmore St. Bridge - Abut 1: First Packwall Miniment 5 5 5 11-Dec 18 19-Dec 18 374 1 Filmore St. Bridge - Abut 1: First Packwall Miniment 5 5 11-Dec 18 19-Dec 18 374 1 Filmore St. Bridge - Abut 1: First Packwall Miniment 5 5 11-Dec 18 21-Dec 18 374 1 Filmore St. Bridge - Abut 1: First Packwall Miniment 5 5 11-Dec 18 21-Dec 18 374 1 Filmore St. Bridge - Abut 1: First Packwall Miniment 5 5 11-Dec 18 21-Dec 18 374 1 Filmore St. Bridge - Abut 1: First Packwall Miniment 5 5 11-Dec 18 21-Dec 18 374 1 Filmore St. Bridge - Abut 1: First Packwall Miniment 5 5 11-Dec 18 21-Dec 18 374 1 Filmore St. Bridge - Abut 1: First Packwall Miniment 5 5 21-Dec 18 374 1 Filmore St. Bridge - Abut 1: First Packwall Miniment 5 5 21-Dec 18 374 1 Filmore St. Bridge - Abut 1: First Packwall Miniment 5 5 21-Dec 18 374 1 Filmore St. Bridge - Abut 1: First Packwall Miniment 5 5 21-Dec 18 374 1 Filmore St. Bridge - Abut 1: First Packwall Miniment 3 3 20-Dec 18 20-D			7	7				
□ CBS112100 Fillmore St. Bridge - Abut 1. Road Femoval Struct. Exavation 3 3 0.2-Nov-18 07-Nov-18 372 □ Fillmore St. Bridge - Abut 1. Float Femoval Struct. Exclusion 10 0.9-Nov-18 29-Nov-18 272 □ Fillmore St. Bridge - Abut 1. First Femoval Struct. Exclusion 10 0.9-Nov-18 29-Nov-18 372 □ Fillmore St. Bridge - Abut 1. First Femoval Struct. Exclusion 10 0.9-Nov-18 29-Nov-18 372 □ Fillmore St. Bridge - Abut 1. First Femoval Struct. Exclusion 10 0.9-Nov-18 29-Nov-18		Time of the second of the seco						
□ CBS1121020 Fillmore St. Bridge - Abut 1: Structure Ex.@ Abutment 1 1 1 2 Parkov-18 29-Nov-18 372 □ Fillmore St. Bridge - Abut 1: Fill Pabliment 5 5 90-Nov-18 19-Dec-18 372 □ Fillmore St. Bridge - Abut 1: Fill Pabliment 5 5 90-Nov-18 19-Dec-18 374 □ Fillmore St. Bridge - Abut 1: Fill Pabliment 5 19-Dec-18 374 □ Fillmore St. Bridge - Abut 1: Fill Pabliment 6 19-Dec-18 374 □ Fillmore St. Bridge - Abut 1: Fill Pabliment 6 19-Dec-18 374 □ Fillmore St. Bridge - Abut 1: Fill Pabliment 6 19-Dec-18 372 □ Fillmore St. Bridge - Abut 1: Fill Pabliment 6 19-Dec-18 372 □ Fillmore St. Bridge - Abut 1: Fill Pabliment 6 19-Dec-18 372 □ Fillmore St. Bridge - Abut 1: Fill Pabliment 6 19-Dec-18 372 □ Fillmore St. Bridge - Abut 1: Fill Pabliment 7 19-Dec-18 374 □ Fillmore St. Bridge - Abut 1: Fill Pabliment 7 19-Dec-18 374 □ Fillmore St. Bridge - Abut 1: Fill Pabliment 7 19-Dec-18 375 □ Fillmore St. Bridge - Abut 1: Fill Pabliment 8 19-Dec-18 375 □ Fillmore St. Bridge - Abut 1: Fill Pabliment 8 19-Dec-18 375 □ Fillmore St. Bridge Span 1: Set Griders & Bridge - Abut 1: Fill Pabliment 8 19-Dec-18 375 □ Fillmore St. Bridge Span 1: Set Griders & Bridge - Abut 1: Fill Pabliment 8 19-Dec-18 375 □ Fillmore St. Bridge Span 1: Set Griders & Bridge - Abut 1: Fill Pabliment 8 19-Dec-18 375 □ Fillmore St. Bridge Span 1: Set Griders & Bridge - Abut 1: Fill Pabliment 8 19-Dec-18 375 □ Fillmore St. Bridge Span 1: Set Griders & Bridge Span 1: Set		Fillmore St. Bridge - Abut 1: Ro ad Remov al/Struct. Excavation						🛘 Fillmore St. Bridge - Abut 11 Road Removal/Struct Excavation
□ CBS1121030 Fillmore St. Bridge - Abut 1: FRIP Abutment 5 5 30-Nov-18 10-Dec-18 372 1 Fillmore St. Bridge - Abut 1: FRIP Abutment 5 5 30-Nov-18 10-Dec-18 374 1 Fillmore St. Bridge - Abut 1: FRIP Abutment 5 5 10-Dec-18 374 1 Fillmore St. Bridge - Abut 1: FRIP Abutment 5 5 10-Dec-18 372 1 Fillmore St. Bridge - Abut 1: FRIP Abutment 5 5 10-Dec-18 372 3 Fillmore St. Bridge - Abut 1: FRIP Abutment 5 5 10-Dec-18 372 3 Fillmore St. Bridge - Abut 1: Friesat Core. Wall Panel - Front Face 7 7 11-Dec-18 21-Dec-18 372 3 Fillmore St. Bridge - Abut 1: FRIP Abutment 3 3 21-Nov-18 22-Nov-18 417 1 Fillmore St. Bridge - Abut 1: Structural Backfill Behind Abutment 3 3 21-Nov-18 22-Nov-18 417 1 Fillmore St. Bridge - Abut 1: Structural Backfill Behind Abutment 3 3 21-Nov-18 22-Nov-18 417 1 Fillmore St. Bridge - Abut 1: Structural Backfill Behind Abutment 3 3 21-Nov-18 22-Nov-18 417 1 Fillmore St. Bridge - Abut 1: Structural Backfill Behind Abutment 3 3 20-Dec-18 27-Dec-18 374	■ CBS1121000	Fillmore St. Bridge - Abut 1: Install Tangent Caissons	10	10	09-Nov-18	28-Nov-18	372	□ Fillmore St. Bridge - Abut 1: Install Tangent Cáissons
□ CBS1121030 Fillmore St. Bridge - Abut 1: FRIP Abutment 5 5 30-Nov-18 10-Dec-18 372 1 Fillmore St. Bridge - Abut 1: FRIP Backwall Wingwalls 5 5 11-Dec-18 372 1 Fillmore St. Bridge - Abut 1: FRIP Backwall Wingwalls 5 5 11-Dec-18 372 1 Fillmore St. Bridge - Abut 1: FRIP Backwall Wingwalls 5 5 11-Dec-18 372 1 Fillmore St. Bridge - Abut 1: FRIP Backwall Wingwalls 5 5 11-Dec-18 372 1 Fillmore St. Bridge - Abut 1: FRIP Backwall Wingwalls 5 5 21-Nov-18 20-Mar-19 372 1 Fillmore St. Bridge - Abut 1: FRIP Backwall Wingwalls 5 5 21-Nov-18 20-Mar-19 372 1 Fillmore St. Bridge - Abut 1: FRIP Backwall Wingwalls 5 5 21-Nov-18 20-Mar-19 374 1 Fillmore St. Bridge - Abut 1: FRIP Backwall Wingwalls 5 5 21-Nov-18 20-Mar-19 374 1 Fillmore St. Bridge - Abut 3: Structural Backfill Behind Abutment 5 5 21-Nov-18 20-Mar-19 374 1 Fillmore St. Bridge - Abut 3: Structural Backfill Behind Abutment 5 5 21-Nov-18 20-Mar-19 374 1 Fillmore St. Bridge - Abut 1: Structural Backfill Behind Abutment 5 5 21-Nov-18 20-Mar-19 374 1 Fillmore St. Bridge - Abut 1: Structural Backfill Behind Abutment 5 5 21-Nov-18 20-Dec-18 372 1 Fillmore St. Bridge - Abut 1: Structural Backfill Behind Abutment 5 5 21-Nov-18 20-Dec-18 372 1 Fillmore St. Bridge - Abut 1: Structural Backfill Behind Abutment 5 5 20-Dec-18 372 1 Fillmore St. Bridge Span 12: Steperstructure: Overhange/Decking/Rebar 5 5 5 5 5 5 5 5 5	■ CBS1121020	Fillmore St. Bridge - Abut 1: Structure Ex @ Abutment	1	1	29-Nov-18	29-Nov-18	372	I Fillmore St. Bridge - Abut 1: Structure Ex. @ Abutment
□ CBS1121050 Fillmore St. Bridge - Abut 1: F/R/P Backwalk/Wingwalls 5 5 11-Dec-18 374 11-Bridge St. Bridge - Abut 1: F/R/P Backwalk/Wingwalls 12-Dec-18 374 12-Dec-18 374 13-Dec-18 13-Dec-	GBS1121030	-	5	5	30-Nov-18	10-Dec-18	372	······································
Superstructure Spans 1 & 2			5	5	11-Dec-18		374	
□ CBS1121245 Fillmore St. Bridge - Abut 3: Structural Backfill Behind Abutment 3 3 3 21-Nov-18 28-Nov-18 417 □ FIllLWBS.SUP.0000 Fillmore Street over I-70 Superstructure 51 51 51 21-Nov-18 20-Mar-19 374 □ CBS1121550 Fillmore St. Bridge Span 1 - Set Girders & Brace 2 2 1 14-Dec-18 375 □ Fillmore St. Bridge Span 1 - Set Girders & Brace 2 2 2 14-Dec-18 375 □ Fillmore St. Bridge Span 1 - Set Girders & Brace 2 2 2 14-Dec-18 375 □ Fillmore St. Bridge Span 1 - Set Girders & Brace 2 2 2 2-Dec-18 27-Dec-18 375 □ Fillmore St. Bridge Span 1 - Set Girders & Brace 2 2 2-Dec-18 27-Dec-18 372 □ Fillmore St. Bridge Span 1 - Set Girders & Brace 2 2 2-Dec-18 372 □ Fillmore St. Bridge Span 1 - Set Girders & Brace 2 2 2-Dec-18 372 □ Fillmore St. Bridge Span 1 - Set Girders & Brace 2 2 2-Dec-18 372 □ Fillmore St. Bridge Span 1 - Set Girders & Brace 2 2 2-Dec-18 372 □ Fillmore St. Bridge Span 1 - Set Girders & Brace 2 2 2-Dec-18 372 □ Fillmore St. Bridge Span 1 - Set Girders & Brace 3 27-Dec-18 372 □ Fillmore St. Bridge Span 1 - Set Girders & Brace 3 27-Dec-18 372 □ Fillmore St. Bridge Span 1 - Set Girders & Brace 3 27-Dec-18 372 □ Fillmore St. Bridge Span 1 - Set Girders & Brace 3 27-Dec-18 372 □ Fillmore St. Bridge Span 1 - Set Girders & Brace 3 27-Dec-18 372 □ Fillmore St. Bridge Span 1 - Set Girders & Brace 3 27-Dec-18 372 □ Fillmore St. Bridge Span 1 - Set Girders & Brace 3 27-Dec-18 372 □ Fillmore St. Bridge Span 1 - Set Girders & Brace 3 27-Dec-18 372 □ Fillmore St. Bridge Span 1 - Set Girders & Brace 3 27-Dec-18 372 □ Fillmore St. Bridge Span 1 - Set Girders & Brace 3 2 2-Dec-18 372 □ Fillmore St. Bridge Span 1 - Set Girders & Brace 4 2 2-Dec-18 372 □ Fillmore St. Bridge Span 1 - Set Girders & Brace 4 2 2-Dec-18 372 □ Fillmore St. Bridge Span 1 - Set Girders & Brace 4 2 2-Dec-18 372 □ Fillmore St. Bridge Span 1 - Set Girders & Brace 4 2-Dec-18 372 □ Fillmore St. Bridge Span 1 - Set Girders & Brace 4 2-Dec-18 372 □ Fillmore St. Bridge Span 1 - Set Girders & Brace 4 2-Dec-18 372 □ Fillmore St. Bridge Span 1 - Set Girders & Br	GBS1121060	Fillmore St. Bridge - Abut 1: Precast Conc. Wall Panel - Front Face	7	7	11-Dec-18	21-Dec-18	372	[0] Fillmore St. Bridge + Abut 1: Precast Conc.:Wall:Panel - Front Face:
□ CBS1121245 Fillmore St. Bridge - Abut 3: Structural Backfill Behind Abutment 3 3 3 21-Nov-18 28-Nov-18 417 □ FIllLWBS.SUP.0000 Fillmore Street over I-70 Superstructure 51 51 51 21-Nov-18 20-Mar-19 374 □ CBS1121550 Fillmore St. Bridge Span 1 - Set Girders & Brace 2 2 1 14-Dec-18 375 □ Fillmore St. Bridge Span 1 - Set Girders & Brace 2 2 2 14-Dec-18 375 □ Fillmore St. Bridge Span 1 - Set Girders & Brace 2 2 2 14-Dec-18 375 □ Fillmore St. Bridge Span 1 - Set Girders & Brace 2 2 2 2-Dec-18 27-Dec-18 375 □ Fillmore St. Bridge Span 1 - Set Girders & Brace 2 2 2-Dec-18 27-Dec-18 372 □ Fillmore St. Bridge Span 1 - Set Girders & Brace 2 2 2-Dec-18 372 □ Fillmore St. Bridge Span 1 - Set Girders & Brace 2 2 2-Dec-18 372 □ Fillmore St. Bridge Span 1 - Set Girders & Brace 2 2 2-Dec-18 372 □ Fillmore St. Bridge Span 1 - Set Girders & Brace 2 2 2-Dec-18 372 □ Fillmore St. Bridge Span 1 - Set Girders & Brace 2 2 2-Dec-18 372 □ Fillmore St. Bridge Span 1 - Set Girders & Brace 3 27-Dec-18 372 □ Fillmore St. Bridge Span 1 - Set Girders & Brace 3 27-Dec-18 372 □ Fillmore St. Bridge Span 1 - Set Girders & Brace 3 27-Dec-18 372 □ Fillmore St. Bridge Span 1 - Set Girders & Brace 3 27-Dec-18 372 □ Fillmore St. Bridge Span 1 - Set Girders & Brace 3 27-Dec-18 372 □ Fillmore St. Bridge Span 1 - Set Girders & Brace 3 27-Dec-18 372 □ Fillmore St. Bridge Span 1 - Set Girders & Brace 3 27-Dec-18 372 □ Fillmore St. Bridge Span 1 - Set Girders & Brace 3 27-Dec-18 372 □ Fillmore St. Bridge Span 1 - Set Girders & Brace 3 27-Dec-18 372 □ Fillmore St. Bridge Span 1 - Set Girders & Brace 3 2 2-Dec-18 372 □ Fillmore St. Bridge Span 1 - Set Girders & Brace 4 2 2-Dec-18 372 □ Fillmore St. Bridge Span 1 - Set Girders & Brace 4 2 2-Dec-18 372 □ Fillmore St. Bridge Span 1 - Set Girders & Brace 4 2 2-Dec-18 372 □ Fillmore St. Bridge Span 1 - Set Girders & Brace 4 2-Dec-18 372 □ Fillmore St. Bridge Span 1 - Set Girders & Brace 4 2-Dec-18 372 □ Fillmore St. Bridge Span 1 - Set Girders & Brace 4 2-Dec-18 372 □ Fillmore St. Bridge Span 1 - Set Girders & Br	Superstructure Spans 1	& 2	51	51	21-Nov-18	20-Mar-19	374	
CBS1121250 Fillmore St. Bridge Span 1 - Set Girders & Brace 2 2 14-Dec-18 17-Dec-18 375 I Fillmore St. Bridge Span 1 - Set Girders & Brace 2 2 14-Dec-18 26-Dec-18 403 I Fillmore St. Bridge - Abut 1: Structural Backfill Behind Abutment 3 3 20-Dec-18 26-Dec-18 403 I Fillmore St. Bridge Span 2 - Set Girders & Brace 2 2 26-Dec-18 372 I Fillmore St. Bridge Span 182 - Superstructure: Overhangs/Decking/Rebar 15 15 02-Jan-19 08-Feb-19 372 II Fillmore St. Bridge Span 182 - Superstructure: Bidwell dry run & Deck Pour 3 3 11-Feb-19 14-Feb-19 372 II. Fillmore St. Bridge Span 182 - Superstructure: Bidwell dry run & Deck Pour II. Fillmore St. Bridge Span 182 - Superstructure: Bidwell dry run & Deck Pour II. Fillmore St. Bridge Span 182 - Superstructure: Bidwell dry run & Deck Pour II. Fillmore St. Bridge Span 182 - Superstructure: Bidwell dry run & Deck Pour II. Fillmore St. Bridge Span 182 - Superstructure: Bidwell dry run & Deck Pour II. Fillmore St. Bridge Span 182 - Superstructure: Bidwell dry run & Deck Pour III. Fillmore St. Bridge Span 182 - Superstructure: Bidwell dry run & Deck Pour III. Fillmore St. Bridge Span 182 - Superstructure: Bidwell dry run & Deck Pour III. Fillmore St. Bridge Span 182 - Superstructure: Bidwell dry run & Deck Pour III. Fillmore St. Bridge Span 182 - Superstructure: Bidwell dry run & Deck Pour III. Fillmore St. Bridge Span 182 - Superstructure: Bridge Span 182 - Superstructure: Bridge Span 182 - Superstructure: Bridge Span 182 - Superstructure: Bridge Span 182 - Superstructure: Stevalk II. Fillmore St. Bridge Span 182 - Superstructure: Bridge Span 182 - Superstructure: Waterproofing membrane III. Fillmore St. Bridge Span 182 - Superstructure: Waterproofing membrane III. Fillmore St. Bridge Span 182 - Superstructure: Waterproofing membrane III. Fillmore St. Bridge Span 182 - Superstructure: On Bridge Rall III. Fillmore St. Bridge Span 182 - Superstructure: On Bridge Rall III. Fillmore St. Bridge Span 182 - Superstructure: On Bridge Rall III. Fillmore St. Bridge Span 182 - Superstructure: On			3	3			417	II ≔Fillmore St. Bridge - Abut 3∷Structurál Backfill Behind Abutment
CBS1121250 Fillmore St. Bridge Span 1 - Set Girders & Brace 2 2 14-Dec-18 17-Dec-18 375 I Fillmore St. Bridge Span 1 - Set Girders & Brace 2 2 14-Dec-18 26-Dec-18 403 I Fillmore St. Bridge - Abut 1: Structural Backfill Behind Abutment 3 3 20-Dec-18 26-Dec-18 403 I Fillmore St. Bridge Span 2 - Set Girders & Brace 2 2 26-Dec-18 372 I Fillmore St. Bridge Span 182 - Superstructure: Overhangs/Decking/Rebar 15 15 02-Jan-19 08-Feb-19 372 II Fillmore St. Bridge Span 182 - Superstructure: Bidwell dry run & Deck Pour 3 3 11-Feb-19 14-Feb-19 372 II. Fillmore St. Bridge Span 182 - Superstructure: Bidwell dry run & Deck Pour II. Fillmore St. Bridge Span 182 - Superstructure: Bidwell dry run & Deck Pour II. Fillmore St. Bridge Span 182 - Superstructure: Bidwell dry run & Deck Pour II. Fillmore St. Bridge Span 182 - Superstructure: Bidwell dry run & Deck Pour II. Fillmore St. Bridge Span 182 - Superstructure: Bidwell dry run & Deck Pour II. Fillmore St. Bridge Span 182 - Superstructure: Bidwell dry run & Deck Pour III. Fillmore St. Bridge Span 182 - Superstructure: Bidwell dry run & Deck Pour III. Fillmore St. Bridge Span 182 - Superstructure: Bidwell dry run & Deck Pour III. Fillmore St. Bridge Span 182 - Superstructure: Bidwell dry run & Deck Pour III. Fillmore St. Bridge Span 182 - Superstructure: Bidwell dry run & Deck Pour III. Fillmore St. Bridge Span 182 - Superstructure: Bridge Span 182 - Superstructure: Bridge Span 182 - Superstructure: Bridge Span 182 - Superstructure: Bridge Span 182 - Superstructure: Stewalk II. Fillmore St. Bridge Span 182 - Superstructure: Bridge Span 182 - Superstructure: Waterproofing membrane III. Fillmore St. Bridge Span 182 - Superstructure: Waterproofing membrane III. Fillmore St. Bridge Span 182 - Superstructure: Waterproofing membrane III. Fillmore St. Bridge Span 182 - Superstructure: On Bridge Rall III. Fillmore St. Bridge Span 182 - Superstructure: On Bridge Rall III. Fillmore St. Bridge Span 182 - Superstructure: On Bridge Rall III. Fillmore St. Bridge Span 182 - Superstructure: On	■ FILL WBS SUP 0000	Fillmore Street over I-70 Superstructure	51	51	21-Nov-18	20-Mar-19	374	Fillmore Street over I-70/Superstructure
CBS1121080 Fillmore St. Bridge - Abut 1: Structural Backfill Behind Abutment 3 3 20-Dec-18 26-Dec-18 403		·						
CBS1121310 Fillmore St. Bridge Span 1&2 - Superstructure: Overhangs/Decking/Rebar 15 15 02-Jan-19 08-Feb-19 372			3					
CBS1121310 Fillmore St. Bridge Span 1&2 - Superstructure: Overhangs/Decking/Rebar 15 15 02-Jan-19 08-Feb-19 372	— OD04404400	Filmer Or Birley Over C. Ort Order A Breez			00 D - 10	07 D	070	
CBS1121310 Fillmore St. Bridge Span 1&2 - Superstructure: Bidwell dry run & Deck Pour CBS1121310 Fillmore St. Bridge Span 1&2 - Superstructure: Bidwell dry run & Deck Pour		0 1						
CBS1121090 Fillmore St. Bridge - Abut 1: F/R/P Approach Slab 5 5 18-Feb-19 27-Feb-19 384 CBS1121270 Fillmore St. Bridge - Abut 3: F/R/P Approach Slab 5 5 18-Feb-19 27-Feb-19 384 CBS1121320 Fillmore St. Bridge Span 1&2 - Superstructure: Sidewalk 4 4 18-Feb-19 26-Feb-19 372 CBS1121290 Fillmore St. Bridge Span 1&2 - Superstructure: Bridge Rail Type 7 3 3 3 27-Feb-19 01-Mar-19 379 CBS1121340 Fillmore St. Bridge Span 1&2 - Superstructure: Waterproofing membrane 2 2 27-Feb-19 372 CBS1121370 Fillmore St. Bridge Span 1&2 - Superstructure: Chain Link Fence on Bridge Rail 3 3 05-Mar-19 08-Mar-19 379 I Fillmore St. Bridge Span 1&2 - Superstructure: Waterproofing membrane 3 3 3 05-Mar-19 08-Mar-19 379 I Fillmore St. Bridge Span 1&2 - Superstructure: Waterproofing membrane 3 3 3 05-Mar-19 08-Mar-19 379 I Fillmore St. Bridge Span 1&2 - Superstructure: Chain Link Fence on Bridge Rail 1			15	15	02-Jan- 19		3/2	
CBS1121270 Fillmore St. Bridge - Abut 3: F/R/P Approach Slab CBS1121320 Fillmore St. Bridge Span 1&2 - Superstructure: Sidewalk CBS1121320 Fillmore St. Bridge Span 1&2 - Superstructure: Bridge Rail Type 7 CBS1121340 Fillmore St. Bridge Span 1&2 - Superstructure: Waterproofing membrane CBS1121370 Fillmore St. Bridge Span 1&2 - Superstructure: Waterproofing membrane CBS1121370 Fillmore St. Bridge Span 1&2 - Superstructure: Chain Link Fence on Bridge Rail St. Fillmore St. Bridge Span 1&2 - Superstructure: Waterproofing membrane CBS1121370 Fillmore St. Bridge Span 1&2 - Superstructure: Waterproofing membrane CBS1121370 Fillmore St. Bridge Span 1&2 - Superstructure: Chain Link Fence on Bridge Rail St. Fillmore St. Bridge Span 1&2 - Superstructure: Waterproofing membrane CBS1121370 Fillmore St. Bridge Span 1&2 - Superstructure: Chain Link Fence on Bridge Rail	☐ CBS1121310	Fillmore St. Bridge Span 1&2 - Superstructure: Bidwell dry run & Deck Pour	3	3	11-Feb-19	14-Feb-19	372	II: Fillmare St. Bridge Span 1&2 - Superstructure: Bidwell dry run & Deck Pour
CBS1121270 Fillmore St. Bridge - Abut 3: F/R/P Approach Slab 5 5 18-Feb-19 27-Feb-19 384 CBS1121320 Fillmore St. Bridge Span 1&2 - Superstructure: Sidewalk 4 4 18-Feb-19 26-Feb-19 372 CBS1121290 Fillmore St. Bridge Span 1&2 - Superstructure: Bridge Rail Type 7 3 3 3 27-Feb-19 01-Mar-19 379 CBS1121340 Fillmore St. Bridge Span 1&2 - Superstructure: Waterproofing membrane 2 2 27-Feb-19 28-Feb-19 372 CBS1121370 Fillmore St. Bridge Span 1&2 - Superstructure: Chain Link Fence on Bridge Rail 3 3 05-Mar-19 08-Mar-19 379 I Fillmore St. Bridge Span 1&2 - Superstructure: Waterproofing membrane 1 Fillmore St. Bridge Span 1&2 - Superstructure: Waterproofing membrane 1 Fillmore St. Bridge Span 1&2 - Superstructure: Waterproofing membrane 1 Fillmore St. Bridge Span 1&2 - Superstructure: Chain Link Fence on Bridge Rail	CBS1121090	Fillmore St. Bridge - Abut 1: F/R/P Approach Slab	5	5	18-Feb-19	27-Feb-19	384	Il Fillmore St. Bridge - Abut 1: F/R/P Approach Slab
CBS1121320 Fillmore St. Bridge Span 1&2 - Superstructure: Sidewalk CBS1121320 Fillmore St. Bridge Span 1&2 - Superstructure: Sidewalk CBS1121320 Fillmore St. Bridge Span 1&2 - Superstructure: Sidewalk CBS1121320 Fillmore St. Bridge Span 1&2 - Superstructure: Sidewalk Fillmore St. Bridge Span 1&2 - Superstructure: Bridge Rail Type 7 CBS1121340 Fillmore St. Bridge Span 1&2 - Superstructure: Waterproofing membrane CBS1121370 Fillmore St. Bridge Span 1&2 - Superstructure: Chain Link Fence on Bridge Rail CBS1121370 Tillmore St. Bridge Span 1&2 - Superstructure: Chain Link Fence on Bridge Rail Tillmore St. Bridge Span 1&2 - Superstructure: Chain Link Fence on Bridge Rail Tillmore St. Bridge Span 1&2 - Superstructure: Chain Link Fence on Bridge Rail	■ CBS1121270	Fillmore St. Bridge - Abut 3: F/R/P Approach Slab	5	5	18-Feb-19	27-Feb-19	384	
CBS1121290 Fillmore St. Bridge Span 1&2 - Superstructure: Bridge Rail Type 7 3 3 27-Feb-19 01-Mar-19 379 CBS1121340 Fillmore St. Bridge Span 1&2 - Superstructure: Waterproofing membrane 2 2 27-Feb-19 372 CBS1121370 Fillmore St. Bridge Span 1&2 - Superstructure: Waterproofing membrane 3 3 05-Mar-19 08-Mar-19 379 I Fillmore St. Bridge Span 1&2 - Superstructure: Waterproofing membrane 1 Fillmore St. Bridge Span 1&2 - Superstructure: Waterproofing membrane 1 Fillmore St. Bridge Span 1&2 - Superstructure: Chain Link Fence on Bridge Rail	■ CBS1121320	Fillmore St. Bridge Span 1&2 - Superstructure: Sidewalk	4	4	18-Feb-19	26-Feb-19	372	
CBS1121370 Fillmore St. Bridge Span 1&2 - Superstructure: Chain Link Fence on Bridge Rail 3 3 05-Mar-19 08-Mar-19 379			3	3	27-Feb-19			
	CBS1121340	Fillmore St. Bridge Span 1&2 - Superstructure: Waterproofing membrane	2	2	27-Feb-19	28-Feb-19	372	I Fillmore St. Bridge Spán 182 - Súperstrúcturé: Waterproofing membráne:
	GBS1121370	Fillmore St. Bridge Span 1&2 - Superstructure: Chain Link Fence on Bridge Rail	3	3	05-Mar-19	08-Mar-19	379	1 Fillmore St. Bridge Span 1&2:- Superstructure: Chain Link Fence on Bridge Rail
CBS1121350 Fillmore St. Bridge Span 1&2 - Superstructure: Pave 2 2 18-Mar-19 19-Mar-19 284	CBS1121350	Fillmore St. Bridge Span 1&2 - Superstructure: Pave	2	2	18-Mar-19	19-Mar-19	284	Il Fillmore St. Bridge Span 1&2 - Superstructure: Pave

Orgl Dur Rem Dur Start Finish

Actual Work

◆ Milestone

Page 292 of 399 TASK filter: All Activities





	ACTIVITY Name					Float 2017	′	2018	2019	2020 202	1 2022	2023	20
070110100							SIIJ	JJA				JULIAN	J
	Fillmore St. Bridge - Superstructure: Bridge Complete	0	0	14 May 10	20-Mar-19	374			Fillmare St. Bridge	Superstructure: Bridge Cor	nplete::::::::::::		
94 smoot 2 Fillmore St. to Dob	hlio Ct. (Cto 2042, 00 to Cto 2005, 00)	154 154	154 154	14-Mar-19 14-Mar-19	25-Nov-19 25-Nov-19	91							
Colorado Blvd. Bridge - (We:	hlia St (Sta 2042+00 to Sta 2085+00)	154	154	14-Mar-19	25-Nov-19 25-Nov-19	91							
	Begin Colorado Blvd. Bridge (West Half)	0	0	14-Mar-19	25-1107-15	84			◆ Begin Colorado Blyo	l Bridge (West Half)			++++++
	Construct SB. Colorado Blvd. Bridge over I-70 (West Hal)	154	154	14-Mar-19	25-Nov-19	91				truct SB. Colorado Blvd. Brid	dge over I-70 (West Hal)		
	Relocate Xcel-E-230 12KV OH to UG. Electric Line into New W. Colo Bridge	60	60	24-May-19	27-Aug-19	143				Cel-E-230 12KV OH to UG.		Colla Bridge	
COBLVD.MS.CMP.0000	Colorado Blvd. Bridge (West Half) Complete	0	0		16-Jul-19	91			Colorado Blu	d. Bridge (West Half) Comp			
	Relocate Century Link C-205 into Colorado Bridge	80	80	17-Jul-19	25-Nov-19	91				ate Century Link C-205 into			
Substructure	Trotocate Contary Entry C 200 into Colorado Enago	38	38		15-May-19	84				Liliani di Liliani di	- Colorado Briago		
_	Construct SB. Colorado Blvd. Substructure over I-70 (West Half)	38	38	14-Mar-19	15-May-19	84			Construct SB. C	olorado Blvd. Substructure c	ver I-70 (West Half)		
Abutment 3		27	27	14-Mar-19	29-Apr-19	95							
CBS1170900	Colorado Blvd. Stage 4 - Abut 3: Shoring for Trench Exc.	6	6	14-Mar-19	22-Mar-19	84			Colorado Blvd. Sta	ge 4 - Albut 3: Shoring for Tro	enich Exc.		
☐ CBS1171790	Colorado Blvd. Stage 4 - Abut 3: Road Removal/Struct. Excavation	3	3	26-Mar-19	28-Mar-19	95			l Colorado Blvd. Sta	ge 4 - Abut 3: Road Remova	l/Struct. Excavation		
■ CBS1171110 (Colorado Blvd. Stage 4 - Abut 3: Install Tangent Piles	5	5	29-Mar-19	04-Apr-19	95			Colorado Blvd. Sta	ge 4 - Abut 3: Install Tangen	t Piles	-	
	Colorado Blvd. Stage 4 - Abut 3: Structure Ex@ Abutment	1	1	05-Apr-19	05-Apr-19	95				ge 4 - Abut 3: Structure Ex(
			·										
■ CBS1171150 (Colorado Blvd. Stage 4 - Abut 3: F/R/P Abutment	5	5	08-Apr-19	16-Apr-19	95			Colorado Blvd. St	age 4 - Abut 3: F/R/P Abutm	ent:		
☐ CBS1171180	Colorado Blvd. Stage 4 - Abut 3: F/R/P Backwall/Wingwalls	5	5	17-Apr-19	23-Apr-19	97			Colorado Blvd. St	age 4 - Abut 3: F/R/P Backv	vall/Wingwalls		
GBS1171190	Colorado Blvd. Stage 4 - Abut 3: Precast Conc. Wall Panel - Front Face	7	7	17-Apr-19	29-Apr-19	95			C Colorado Blvd. Si	age 4 - Abut 3: Precast Con	c. Wall Panel - Front Face		
Pier 2		18	18	17-Apr-19	15-May-19	84			·				
CBS117H1140	Colorado Blvd. Stage 4 - Pier 2: Excavate down to middle pier/Access/Dewatering	4	4	17-Apr-19	22-Apr-19	84			Colorado Blvd. St	age 4 - Pier 2: Excavate dov	vn to middle pier/Access/D	evratering	
	Colorado Blvd. Stage 4 - Pier 2: Drill Shafts	3	3	23-Apr-19	29-Apr-19	84			Colorado Blvd S	age 4 - Pier 2: Drill Shafts			
	Colorado Blvd. Stage 4 - Pier 2: F/R/P Columns	4	4	30-Apr-19	03-May-19	84				tage 4 - Pier 2: F/R/P Colum	nne		
	Colorado Blvd. Stage 4 - Pier 2: F/R/P Pier Cap	7	7	06-May-19	15-May-19	84				Stage 4 - Pier 2: F/R/P Pier (
Abutment 1	Sold and Elia Gage 1 The Eliannia Too Gap	21	21	26-Mar-19	29-Apr-19	95					PGP		
	Colorado Blvd. Stage 4 - Abut 1: Road Removal/Struct. Excavation	3	3	26-Mar-19	28-Mar-19	84			l Colorado Blvd. Sta	ge 4 - Abut 1: Road Remova	I/Struct. Excavation		
■ CBS1171000 (Colorado Blvd. Stage 4 - Abut 1: Install Tangent Piles	5	5	29-Mar-19	04-Apr-19	84			Colorado Blvd Sta	ge 4 - Abut 1: Install Tangen	t Piles		
	Colorado Blvd. Stage 4 - Abut 1: Structure Ex@ Abutment	1	1	05-Apr-19	05-Apr-19	84				ge 4 - Abut 1: Structure Ex(
■ CBS1171030	Colorado Blvd. Stage 4 - Abut 1: F/R/P Abutment	5	5	08-Apr-19	16-Apr-19	84			Colorado Blud, St.	age 4 - Ab ut 1: F/R/P Abutm	ont		
	Colorado Blvd. Stage 4 - Abut 1: F/R/P Backwall/Wingwalls	5	5	17-Apr-19	23-Apr-19	97				age 4 - Abut 1: F/R/P Backv	/		
		_		·	·								
CBS1171060	Colorado Blvd. Stage 4 - Abut 1: Precast Conc. Wall Panel - Front Face	7	7	17-Apr-19	29-Apr-19	95			🗓 Colorado Blyd. Si	age 4 - Abut 1: Precast Con	c. Wall Panel - Front Face		
Superstructure - Spans 1						91							
CBS1171080	Colorado Blvd. Stage 4 - Abut 3: Structural Backfill Behind Abutment	3	3	26-Apr-19	30-Apr-19	132			Colorado Blvd. S	tage 4 - Abut 3: Structural B	ackfill Behind Abutment		
CBS1171240	Colorado Blvd. Stage 4 - Abut 3: Structural Backfill Behind Abutment	3	3	26-Apr-19	30-Apr-19	132			I Colorado Blvd. S	tage 4 - Abut 3: Structural B	ackfill Behind Abutment		
	Construct SB. Colorado Blvd. Superstructure over I-70 (West Half)	49	49	26-Apr-19	16-Jul-19	91				3. (Colorado Blyd. Superstru			<u> </u>
	, ,												
	Colorado Blvd. Stage 4 - Span 1&2: Concrete Girders Colorado Blvd. Stage 4 - Span 1&2: Superstructure: Overhangs/Decking/Rebar	15	4 15	16-May-19	23-May-19	84				Stage 4 - Span 182: Concre		kind/Pohor	
				24-May-19	17-Jun-19					Stage 4 - Spari 182: Super			
CBS1171310	Colorado Blvd. Stage 4 - Span 1&2: Superstructure: Bidwell dry run & Deck Pour	5	5	18-Jun-19	25-Jun-19	84			I Colorado Bivo	l. Stage 4 - Span 1&2: Supe	rstructure: Bidwell dry run	& Deck:Pour:	
CBS1171090	Colorado Blvd. Stage 4 - Abut 1: F/R/P Approach Slab	5	5	26-Jun-19	02-Jul-19	98			☐ Colorado Blvo	Stage 4 - Abut 1: F/R/P Ar	proach Slab		
	Colorado Blvd. Stage 4 - Abut 3: F/R/P Approach Slab	5	5	26-Jun-19	02-Jul-19	98			Colorado Blvo	l. Stage 4 - Abut 3: F/R/P Ar	proach Slab		
CBS1171320	Colorado Blvd. Stage 4 - Span 1&2: Superstructure: Sidewalk	4	4	26-Jun-19	01-Jul-19	84			□ Colorado Blvo	d. Stage 4 - Span 1&2: Supe	rstructure: Sidewalk		
☐ CBS1171290	Colorado Blvd. Stage 4 - Span 1&2: Superstructure: Bridge Rail Type 7	5	5	02-Jul-19	11-Jul-19	91			I Colorado Blv	d. Stage 4 - Span 1&2: Supe	erstructure: Bridge Rail Typ	e 7	
CBS1171340	Colorado Blvd. Stage 4 - Span 1&2: Superstructure: Waterproofing membrane	2	2	02-Jul-19	03-Jul-19	84			l Colorado Blvo	d. Stage 4 - Span 1&2: Supe	rstructure: Waterproofing	membrane	
	Colorado Blvd. Stage 4 - Span 1&2: Superstructure: Pave	2	2	05-Jul-19	08-Jul-19	78			I Colorado Bly	d. Stage 4 - Span 1&2: Supe	erstructure: Pave		

Remair Actual I Actual Work

Activity ID

TASK filter: All Activities



	Activity Name	Orgl Dur	Rem Dur	Start	Finish	Total Float	eat 2017 2018 2019 2020 2021 2022 2023
CBS1171370	Colorado Blvd. Stage 4 - Span 1&2: Superstructure: Chain Link Fence on Bridge	3	3	12-Jul-19	16-Jul-19	91	J S J J J J J J J J J J J J J J J J J J
GB31171370	Rail	3	3	12-301-19	10-3ul-19	91	1. Colo ado pivo, Stage 4, Superstructure, Grant Link I Bride Di Dirige Hait
CBS1171300	Colorado Blvd. Stage 4 - Superstructure: Bridge Complete	0	0		16-Jul-19	91	91 🕩 Colorado Blv.d; Stage:4:-Superstructure: Bridge Complete:
Stage 5		328	328	30-Apr-19	04-Nov-20	42	12
	Blvd to York St (Sta 2000+00 to Sta 2025+50)	52	52	30-Apr-19	23-Jul-19	318	
Construct - I-70 WB	Bridge Over Brighton Blvd. Street (North 1/3rd)	52	52	30-Apr-19	23-Jul-19	318	8
BBLVD.0000	Start Construction - I-70 WB Bridge over Brighton Blvd.	0	0	30-Apr-19		318	
BBLVD.WBS.0000	Construct I-70 WB over Brighton Blvd	52	52	30-Apr-19	23-Jul-19	318	
BLVD.9999 Substructure	I-70 WB Bridge over Brighton Blvd. Construction Complete	22	22	30 Apr 19	23-Jul-19 04-Jun-19	318	18
	JB.0000 Construct I-70 WB Bridge over Brighton Blvd. Substructure	22	22	30-Apr-19		343	43 Construct:I-70 WB/Bridge:over/Brighton/Blvd/, Substructure:
				i i			
West Abutment		17	17	30-Apr-19	28-May-19	348	
■ BBLVD.WB.P	PH1.S5.2 Brighton Blvd. Bridge - Abut 1: Road Removal/Struct. Excavation	3	3	30-Apr-19	02-May-19	318	18
□ CRW1031000	0 Wall RW1.03: I-70WB West of Brighton Bridge	15	15	30-Apr-19	23-May-19	350	50 🔲 Wall RW:1:03: I-70WB West of Brighton Bridge
	PH1.S5.2 Brighton Blvd. Bridge - Abut 1: Structure Ex @ Abutment	2	2	03-May-19	-	318	
	PH1.St Brighton Blvd. Bridge - Abut 1: F/R/P Abutment	5	5	07-May-19	14-May-19	318	
BBLVD.WB.P	PH1.S5.2 Brighton Blvd. Bridge - Abut 1: F/R/P Backwall/Wingwalls	5	5	15-May-19	23-May-19	320	20 II; Brighton Blvd.:Bridge - Abut 1; F/R/P;Backwall/Wingwalls
■ BBLVD.WB.P	PH1.S5.2 Brighton Blvd. Bridge - Abut 1: Precast Conc. Wall Panel - Front Face	7	7	15-May-19	28-May-19	318	18 Li Brighton:Blvd.; Bridge - Abut:1: Precast; Conc. Wall Panel - Front Face
				,	,		
Pier 2		14	14	03-May-19		318	<mark>──</mark>
■ BBLVD.WB.P	PH1.S5.2 Brighton Blvd. Bridge - Pier 2: Road Removal/Struct. Excavation	2	2	03-May-19	06-May-19	318	18
■ BBLVD.WB.P	PH1.St Brighton Blvd. Bridge - Pier 2: Drill Shafts	3	3	07-May-19	10-May-19	318	18 1 Brighton Blvd. Bridge + Pier; 2: Dr;ill;Shafts;
	PH1.St Brighton Blvd. Bridge - Pier 2: F/R/P Columns	4	4	13-May-19	16-May-19	318	
■ BBLVD.WB.P	PH1.St Brighton Blvd. Bridge - Pier 2: F/R/P Pier Cap	5	5	20-May-19	28-May-19	318	
East Abutment	·	17	17	07-May-19		343	
BBLVD.WB.P	PH1.S5. & Brighton Blvd. Bridge - Abut 3: Road Removal/Struct. Excavation	2	2	07-May-19	09-May-19	326	26 I Brighton Blvd. Bridge - Abut 3: Road Removal/Struct. Excavation
□ CRW1061000	0 Wall RW1.06: I-70WB East of Brighton Bridge	15	15	07-May-19	31-May-19	345	45
BBLVD.WB.P	PH1.S5.2 Brighton Blvd. Bridge - Abut 3: Structure Ex @ Abutment	3	3	10-May-19	14-May-19	326	26 II Brighton Blvd. Bridge - Abut 3::Structure Ex @: Abutment
		_	_				_
	PH1.St Brighton Blvd. Bridge - Abut 3: F/R/P Abutment PH1.S5.2 Brighton Blvd. Bridge - Abut 3: F/R/P Backwall/Wingwalls	5	5	15-May-19 24-May-19	23-May-19 31-May-19	326 328	— <mark> </mark>
BBLVD.WB.F	Thi. 33.2 bilgitton bivd. Bridge - Abut 3. F/h/F backwall/Willigwalls	5	5	24-Iviay-19	31-iviay-19	320	.o. i originoti divo. diruge - Abut o. F/A/F datxwali/wingwalis
BBLVD.WB.P	PH1.S5.2 Brighton Blvd. Bridge - Abut 3: Precast Conc. Wall Panel - Front Face	7	7	24-May-19	04-Jun-19	326	26 I Brighton Blvdl. Bridge - Abut 3: Precast Conc. Wall Panel - Front Face
Com a water store		00	200	04 May 10	10 10 10	010	
Superstructure BBI VD WB PH1	.S5.100 Brighton Blvd. Bridge - Abut 1: Structural Backfill Behind Abutment	32	32	24-May-19 24-May-19	16-Jul-19 29-May-19	343	43
BBEVB.WB.ITTI				Z+ May 13	23 Way 13	040	
BBLVD.WBS.SU	JP.0000 Construct I-70 WB Bridge over Brighton Blvd. Superstructure	32	32	24-May-19	16-Jul-19	318	18 Construct I-70 WB Bridge over Brighton Blvd. Superstructure
C DDIVD WD DII4	CC 4/ Drinkton Dh.d Dridge Coop 4 Cot Circles 0 Droce	0	0	00 May 10	00 May 10	010	
	.S5.1(Brighton Blvd. Bridge Span 1 - Set Girders & Brace .S5.103 Brighton Blvd. Bridge Span 1&2 - Superstructure: Overhangs/Decking/Rebar	2 15	2 15	29-May-19 31-May-19	30-May-19 24-Jun-19	318 318	
	Solver and an arrange open real corporation of the hearty research			0 :ay : 0		0.0	— Aggivi, an Araba, 4pp, 4, Appl, 4th, principle (4)
BBLVD.WB.PH1	.S5.102 Brighton Blvd. Bridge - Abut 3: Structural Backfill Behind Abutment	3	3	03-Jun-19	06-Jun-19	338	38 Brighton Blvd. Bridge - Abut 3: Structural Backfill Behind Abutment
- PRIVE WE BUIL	.S5.1(Brighton Blvd. Bridge Span 1 - Set Girders & Brace	2		06 lun 10	07 lun 10	200	J. Beishte Blid Birde Coast Cidera & Brace
	.S5.105 Brighton Blvd. Bridge Span 1&2 - Superstructure: Bidwell dry run & Deck Pour	5	2 5	06-Jun-19 25-Jun-19	07-Jun-19 01-Jul-19	326 318	
BBEVB.WB.ITTI	200, 100 Drighton Diva. Brage Spain 142 Superstructure. Blawell ary 1411 a Deck 1 our			25 6411 15	01 001 13	010	o i i i i i i i i i i i i i i i i i i i
BBLVD.WB.PH1	.S5.106 Brighton Blvd. Bridge - Abut 1: F/R/P North Approach Slab	4	4	02-Jul-19	09-Jul-19	322	1 Brighton Blvd. Bridge + Abut 1: F/R/P North Approach Slab
DDIAND DIA	CC 403 Drinkton Dh. d. Dridge - Ab. d. O. E/D/D Co. db Aggregath Clab	4	4	00 1.140	00 1.1 10	000	
BRFAD:MR'SHI	.S5.107 Brighton Blvd. Bridge - Abut 3: F/R/P South Approach Slab	4	4	02-Jul-19	09-Jul-19	322	1 Brighton Blvd. Bridge - Abut 3: F/R/P South Approach Slab
■ BBLVD.WB.PH1	.S5.108 Brighton Blvd. Bridge Span 1&2 - Superstructure: Bridge Rail Type 7	5	5	02-Jul-19	11-Jul-19	318	18
■ BBLVD.WB.PH1	.S5.109 Brighton Blvd. Bridge Span 1&2 - Superstructure: Waterproofing membrane	2	2	02-Jul-19	03-Jul-19	324	1 Brighton Blvd, Bridge Span 1&2 - Superstructure; Waterproofing memorane
☐ RRI VD W/R PU1	.S5.110 Brighton Blvd. Bridge Span 1&2 - Superstructure: Chain Link Fence on Bridge	3	3	12-Jul-19	16-Jul-19	318	18 I Brighton Blvd. Bridge Span 1:82:- Superstructure: Chain Link Fence on Bridge Rail
DOLVO.WO.PHI	Rail			12-001-19	10-ขนา 18	310	- Pignion Diva. Divge Opan naz - Superstructure. Onain Film retice (πιστιυθε Πάπ
aining Level of Effort	Remaining Work	CEN	JTR	AL 70			Ĉ ♥ Central 70
al Level of Effort	Critical Remaining Work						
Work ♦	◆ Milestone		age 294 (Activities			Front Range Mobility Group



	Activity Name Brighton Blvd. Bridge - Superstructure: Bridge Complete	Orgl Dur	neili Dui	Start	Finish	Float 2					
BRIVD WR DH1 S5 11		0			16-Jul-19	318	JJ S J J J A J A J A J A J A J A J A J Brighton Blvd. Bridge;- Superstructure: Bridge;Complete				
	Fillmore St - (Sta 2025+50 to Sta 2042+00)	204	204	21-Nov-19		12	• phydito(i biyd. b) idge; - Superstructure, bridge; Gotriplete				
	West Half) - Station 2025+50 to Station 2026+00	76	76	08-Jul-20		42					
	Close & Construct York Street Bridge over I-70 (Westt Half)	75	75	08-Jul-20	03-Nov-20	42		d (Moo# Light)			
	Begin York Street Bridge over I-70 (West Half)	0	0	08-Jul-20	03-1100-20	42	Begin York Street Bridge over I-70 (West Halt)	U (West Hall)			
_	York Street Bridge over I-70 (West Half) Complete	0	0	00-301-20	03-Nov-20	42	♦ York; Street Bridge; over; I-70 (West Half) Com	ploto			
	Switch Traffic to New York St.	1	1	04-Nov-20	-	42	▼ 10/K Street Bridge; over 1-76 (west finally Control 1 Switch Traffic to New York St.	piete			
	SWIGHT HAIRCROTHEW FOLK St.	26	26	08-Jul-20		42	i Switch in anic to new fork St.				
Substructure YORK.WBS.SUB.0000	Construct York Street Bridge over I-70 (Westt Half) Substructure	26	26	08-Jul-20	17-Aug-20 17-Aug-20	42	Construct York Street Bridge over I-70 (Westt Half	Substructure			
Abutment 3		26	26	08-Jul-20	17-Aug-20	42					
CBS1081790	York St. Bridge - Abut 3: Road Removal/Struct. Excavation	3	3	08-Jul-20	10-Jul-20	42	Il York St. Bridge - Abut 3; Road Removal/Struct; Exca	vation			
■ CBS1081110	York St. Bridge - Abut 3: Install Secant Pile Wall	10	10	13-Jul-20	27-Jul-20	42	© York St. Bridge - Abut 3: Install Secant Pile Wall				
CBS1081140	York St. Bridge - Abut 3: Structure Ex @ Abutment	1	1	28-Jul-20	28-Jul-20	42	l York St. Bridge - Abut 3: Structure Ex @ Abutment				
	York St. Bridge - Abut 3: F/R/P Abutment	5	5	30-Jul-20	05-Aug-20	42	I York St. Bridge: Abut 3: F/R/P: Abutment				
	York St. Bridge - Abut 3: F/R/P Backwall/Wingwalls	5	5	06-Aug-20	13-Aug-20	44	1 York St. Bridge - Abut 3: F/R/P Backwall/Wingwalls				
	York St. Bridge - Abut 3: Precast Conc. Wall Panel - Front Face	7	7	06-Aug-20	17-Aug-20	42	Vork St. Bridge - Abut 3: Precast Conc. Wall Panel				
GB31001190	TOTA St. Bridge - Abut S. Fredasi Coric. Wairr aner - Front race	'	,	00-Aug-20	17-Aug-20	42	u Tork ot: priuge - Autro ot i regasi quite. Wallin anei	- i i oni i ace			
Pier 2		15	15	13-Jul-20	04-Aug-20	50					
CBS1182070	York St. Bridge - Pier 2: Excavate for Pier Construction	1	1	13-Jul-20	13-Jul-20	48		on:			
CBS1181990	York St. Bridge - Pier 2: Drill Shafts	3	3	14-Jul-20	17-Jul-20	50	I Yark St. Bridge - Pier 2: Drill Shafts				
CBS1182000	York St. Bridge - Pier 2: F/R/P Columns	4	4	20-Jul-20	23-Jul-20	50	II. York St. Bridge - Pier 2: F/R/P Columns				
■ CBS1182010	York St. Bridge - Pier 2: F/R/P Pier Cap	7	7	24-Jul-20	04-Aug-20	50	□ York St. Bridge - Pier 2: F/R/P Pier Cap				
Abutment 1		16	16	14-Jul-20	06-Aug-20	48					
CBS1182060	York St. Bridge - Abut 1: Road Removal/Struct. Excavation	3	3	14-Jul-20	17-Jul-20	48	I. York St. Bridge - Abut 1: Road Remoyal/Struct. Exca	vation			
CBS1182020	York St. Bridge - Abut 1: Structure Ex @ Abutment	1	1	20-Jul-20	20-Jul-20	48	ll York St. Bridge ; Abut 1: Structure Ex @ : Abutment				
■ CBS1182030	York St. Bridge - Abut 1: F/R/P Abutment	5	5	21-Jul-20	27-Jul-20	48	t York St. Bridge - Abut 1 : F/R/P Abutment				
CBS1182040	York St. Bridge - Abut 1: F/R/P Backwall/Wingwalls	5	5	28-Jul-20	04-Aug-20	50	■ York St. Bridge: - Abut it: F/R/P:Backwall/Wingwalls				
CBS1182050	York St. Bridge - Abut 1: Precast Conc. Wall Panel - Front Face	7	7	28-Jul-20	06-Aug-20	48	■ York St. Bridge: -Abut it: Précast Cond. Wall Panel	Front Face			
Superstructure - Spans 1	1 & 2	49	49	18-Aug-20	03-Nov-20	42					
■ CBS1121900	York St. Bridge Spans 1 & 2 - Set Girders & Brace	1	1	18-Aug-20	18-Aug-20	42	ll York St. Bridge Spans 1 & 2 - Set Girders & Brac	e : : : : : : : : : : : : : : :			
YORK.WBS.SUP.0000	Construct York Street Bridge over I-70 (Westt Half) Superstructure	49	49	18-Aug-20	03-Nov-20	42	Construct York Street Bridge over 1-70 (West	Half) Superstructure			
							<u> </u>				
CBS1121810	York St. Bridge Spans 1 & 2 - Superstructure: Overhangs/Decking/Rebar	15	15	19-Aug-20	10-Sep-20	42	🗎 York St; Bridge Spans 1 & 2 - Superstructure: O	verhangs/Decking/Rebar			
CBS1121840	York St. Bridge Spans 1 & 2 - Superstructure: Bidwell dry run & Deck Pour	5	5	11-Sep-20	18-Sep-20	42	. Il York St. Bridge Spans 1 & 2 - Superstructure; Bi	dwell dry run & Deck Pou			
CBS1081240	York St. Bridge - Abut 3: Structural Backfill Behind Abutment	3	3	21-Sep-20	24-Sep-20	42	II. York St. Bridge - Abut 3: Structural Backfill Behin	d Abutment			
■ CBS1121850	York St. Bridge Spans 1 & 2 - Superstructure: Sidewalk	4	4	21-Sep-20	25-Sep-20	58	Il York St. Bridge Spans 1 & 2 - Superstructule; S	idewalk			
	York St. Bridge - Abut 3: Structural Backfill Behind Abutment	3	3	21-Sep-20	24-Sep-20	52	U				
		-	-	17							
■ CBS1081270	York St. Bridge - Abut 3: F/R/P Approach Slab	10	10	25-Sep-20	09-Oct-20	42	🗓 York; \$t. Bridge - Abut;3; F/R/P; Approach; Slab				
	York St. Bridge Spans 1 & 2 - Superstructure: Bridge Rail Type 7	5	5	28-Sep-20	02-Oct-20	58	U	ridge Rail Type 7			
0004104000	Verl, Ct. Bridge Coare 1 0 0 Constitution West 7			00.0 00	00.0			Magazina Carana			
CBS1121860	York St. Bridge Spans 1 & 2 - Superstructure: Waterproofing membrane	2	2	28-Sep-20	29-Sep-20	59	l York St. Bridge Spans 1 & 2 + Superstructure: V	valerproofing membrane			
☐ CBS1182130	York St. Bridge - Abut 3: F/R/P Approach Slab	10	10	12-Oct-20	27-Oct-20	42	D: York:St. Bridge - Abut 3::F/R/P Approach Slab				
	York St. Bridge Spans 1 & 2 - Superstructure: Pave	2	2	28-Oct-20	29-Oct-20	42	VorkiSt. Bridge Spans 11 & 2 - Superstructure:				
	York St. Bridge Spans 1 & 2 - Superstructure: Chain Link Fence on Bridge Rail	3	3	30-Oct-20	03-Nov-20	42	Vork St. Bridge Spans 1 & 2 - Superstructure				
CBS1121830	York St. Bridge Spans 1 & 2 - Superstructure: Bridge Complete	0	0		03-Nov-20	42	♦ York St. Bridge Spans 1 & 2 - Superstructure	Bridge Complete			
46th Avenue N. Overbang	Josephine St. to Columbine St.	124	124	21-Nov-19	30-Jun-20	122					
,	Begin Construction - 46th Ave N. Ovhng Josephine St. to Columbine St:	0	0	21-Nov-19	00 0di1 20	152	* j - d - t - b - b - b - b - b - b - b - b - b	ne St:			
■ 46THN.WBS.0003	Construct 46th Ave N. Ovhng Josephine St. to Columbine St:	124	124	21-Nov-19	30-Jun-20	122	Construct 46th Ave N. Ovhng Josephine St. to Colum	nbine \$t:			
■ 46THN.MS.CMP.0003	46th Ave N. Ovhng Josephine St. to Columbine St: Complete	0	0		30-Jun-20	122	♦ :46th Ave N.: Qvhṇg Josephine \$t; to Columbine \$t; Q	omplete			

Actual Work ◆ Milestone

Page 295 of 399 TASK filter: All Activities

